Introduction

This appendix summarizes sediment toxicity listing decisions from the 2010 303(d) list of impaired waters and associated lines of evidence (LOE). The waterbodies for the assessment are listed in Table 1 and the monitoring sites are listed in Table 2. The locations of the streams and monitoring sites are mapped in Figures 1, 2, and 3. The toxicity assessments are based on standard sediment toxicity evaluations of a sediment sample to an aquatic invertebrate, *Hyalella azteca* at a survival (%) for 10 days. The monitoring samples were determined to be toxic based on the following definition from the state's Surface Water Ambient Monitoring Program (SWAMP):

Significant toxicity in the survival endpoint when compared to the negative control based on a statistical test with alpha of less than 5%, and less than the evaluation threshold (both criteria are met).

The *Hyalella azteca* sediment toxicity test compares the survival of a group in a sediment sample to a control group. The evaluation threshold for the toxicity comparison is 80% survival or more.

Data from three monitoring projects in the watershed were used as LOE for the waterbodies evaluated for the 2010 303(d) list. The three monitoring projects are the Cooperative Monitoring Program for Irrigated Agriculture Regulatory Northern Region (R3_CMPnorth), the Central Coast Ambient Monitoring Program and the State of California Surface Water Ambient Monitoring Program (CCAMP_SWAMP), and the Salinas monitoring study by Don Weston (R3_Weston). The Salinas monitoring study is described in Appendix B as *Patterns of Pyrethroid Contamination and Toxicity In Agricultural and Urban Stream Segments (Ng et al., 2008).* The monitoring data from the 2010 303(d) list is summarized below in Table 3.

Waterbodies, Decision IDs, and Lines of Evidence

Waterbody: Salinas River (Lower, estuary to near Gonzales Rd. crossing, watersheds 30910 and 30920)

Waterbody ID: CAR3091101020021007193102 Decision ID: <u>14037</u> **Do Not List on 303(d) list (TMDL required list)**

Four lines of evidence are available in the administrative record to assess this pollutant in sediment samples. One of the 5 samples were toxic to invertebrate test organisms

LOE: 24486

Data for this line of evidence for Salinas River (Lower) was collected at 1 monitoring site [309DAV-Salinas River at Davis Road] 3/29/2004

Number Samples/Exceedances: 1/1

Beneficial Use: Warm Freshwater Habitat

Data Reference: SWAMP Toxicity Data 2001-06

LOE: 24564

Data for this line of evidence for Salinas River (Lower) was collected at 2 monitoring sites [**309SAC**-Salinas River at Chualar bridge on River Road, **309SSP** - Salinas River at Spreckles] 4/14/2005-5/26/2006

Number Samples/Exceedances: 4/0

Beneficial Use: Cold Freshwater Habitat

Data Reference: Central Coast Water Quality Preservation Inc toxicity data 2005/06

LOE: 24565

Data for this line of evidence for Salinas River (Lower) was collected at 2 monitoring sites [**309SAC**-Salinas River at Chualar bridge on River Road, **309SSP** - Salinas River at Spreckles] 4/14/2005-5/26/2006

Number Samples/Exceedances: 4/0

Beneficial Use: Warm Freshwater Habitat

Data Reference: Central Coast Water Quality Preservation Inc toxicity data 2005/06

LOE: 24485

Data for this line of evidence for Salinas River (Lower) was collected at 1 monitoring site [**309DAV**-Salinas River at Davis Road] 3/29/2004

Number Samples/Exceedances: 1/1

Beneficial Use: Cold Freshwater Habitat

Data Reference: <u>SWAMP Toxicity Data 2001-06</u>

Waterbody: Old Salinas River

Decision ID 14845 List on 303(d) list (TMDL required list)

Four lines of evidence are available in the administrative record to assess this pollutant in sediment samples. Three of the 3 samples were toxic to invertebrate test organisms (exhibited a significant increase in mortality compared to the laboratory control) and therefore exceed the narrative General Objective for toxicity, set to protect for aquatic life beneficial uses.

LOE: 23962

Data for this line of evidence for Old Salinas River was collected at 1 monitoring site [**309OLD**-Old Salinas River at Monterey Dunes Way] 3/29/2004

Number Samples/Exceedances: 1/1

Beneficial Use: Warm Freshwater Habitat

Monitoring Project: CCAMP_SWAMP

Data Reference: SWAMP Toxicity Data 2001-06

LOE: 23702

Data for this line of evidence for Old Salinas River was collected at 1 monitoring site [**309OLD**-Old Salinas River at Monterey Dunes Way] 4/11/2005-5/25/2006

Number Samples/Exceedances: 2/2

Beneficial Use: Cold Freshwater Habitat

Monitoring Project R3_CMPnorth

Data Reference Central Coast Water Quality Preservation Inc toxicity data 2005/06

LOE: 23703

Data for this line of evidence for Old Salinas River was collected at 1 monitoring site [**309OLD**-Old Salinas River at Monterey Dunes Way] 4/11/2005-5/25/2006

Number Samples/Exceedances 2/2

Beneficial Use: Warm Freshwater Habitat

Monitoring Project: R3_CMPnorth

Data Reference: Central Coast Water Quality Preservation Inc toxicity data 2005/06

LOE: 23961

Data for this line of evidence for Old Salinas River was collected at 1 monitoring site [**309OLD**-Old Salinas River at Monterey Dunes Way] 3/29/2004

Number Samples/Exceedances: 1/1

Beneficial Use: Cold Freshwater Habitat

Monitoring Project: CCAMP_SWAMP

Data Reference: SWAMP Toxicity Data 2001-06

Waterbody: Tembladero Slough

Decision ID 12985 List on 303(d) list (TMDL required list)

Two lines of evidence are available in the administrative record to assess this pollutant in water samples. All 3 samples were toxic to invertebrate test organisms (exhibited a significant increase in mortality compared to the laboratory control) and therefore exceed the narrative General Objective for toxicity, set to protect for aquatic life beneficial uses.

LOE: 24642

Data for this line of evidence for Tembladero Slough was collected at 1 monitoring site [**309TEH** - Tembladero Slough at Haro] 4/12/2005-5/24/2006

Number Samples/Exceedances: 2/2

Beneficial Use: Warm Freshwater Habitat

Monitoring Project: R3_CMPnorth

Data Reference: Central Coast Water Quality Preservation Inc toxicity data 2005/06

LOE: 24643

Data for this line of evidence for Tembladero Slough was collected at 1 monitoring site [**309TDW**-Tembladero Slough at Monterey Dunes Way] 3/29/2004

Number Samples/Exceedances: 1/1

Beneficial Use: Warm Freshwater Habitat

Monitoring Project: CCAMP_SWAMP

Data Reference : <u>SWAMP Toxicity Data 2001-06</u>

Waterbody: Merrit Ditch

Decision ID 15306 List on 303(d) list (TMDL required list)

Two lines of evidence are available in the administrative record to assess this pollutant in sediment samples. Both of the 2 samples were toxic to invertebrate test organisms (exhibited a significant increase in mortality compared to the laboratory control) and therefore exceed the narrative General Objective for toxicity, set to protect for aquatic life beneficial uses.

LOE: 23873

Data for this line of evidence for Merritt Ditch was collected at 1 monitoring site [309MER - Merrit Ditch upstream Highway 183] 4/12/2005-5/24/2006

Number Samples/Exceedances: 2/2

Beneficial Use: Cold Freshwater Habitat

Monitoring Project: R_3CMPnorth

Data Reference: Central Coast Water Quality Preservation Inc toxicity data 2005/06

LOE: 23874

Data for this line of evidence for Merritt Ditch was collected at 1 monitoring site [309MER - Merrit Ditch upstream Highway 183] 4/12/2005-5/24/2006

Number Samples/Exceedances: 2/2

Beneficial Use: Warm Freshwater Habitat

Monitoring Project: R 3CMPnorth

Data Reference: Central Coast Water Quality Preservation Inc toxicity data 2005/06

Waterbody: Espinosa Slough

Decision ID 15915 List on 303(d) list (TMDL required list)

One line of evidence is available in the administrative record to assess this pollutant in sediment samples. Both of the 2 samples were toxic to invertebrate test organisms (exhibited a significant increase in mortality compared to the laboratory control) and therefore exceed the narrative General Objective for toxicity, set to protect for aquatic life beneficial uses.

LOE: 24213

Data for this line of evidence for Espinosa Slough was collected at 1 monitoring site [309ESP - Espinosa Slough up stream Highway 183] 4/12/2005-5/25/2006

Number Samples/Exceedances: 2/2

Beneficial Use: Warm Freshwater Habitat

Monitoring Project: R 3CMPnorth

Data Reference: Central Coast Water Quality Preservation Inc toxicity data 2005/06

Waterbody: Alisal Slough (Monterey County)

Decision ID 16289 List on 303(d) list (TMDL required list)

Two lines of evidence are available in the administrative record to assess this pollutant in sediment samples. Two of the 3 samples were toxic to invertebrate test organisms (exhibited a significant increase in mortality compared to the laboratory control) and therefore exceed the narrative General Objective for toxicity, set to protect for aquatic life beneficial uses.

LOE: 27949

Data for this line of evidence for Alisal Slough (Salinas) was collected at 1 monitoring site [**309ASB** - Alisal Slough at White Barn] 4/11/2005-5/24/2006

Number Samples/Exceedances: 3/2

Beneficial Use: Warm Freshwater Habitat

Monitoring Project: R3_CMPnorth

Data Reference: Central Coast Water Quality Preservation Inc toxicity data 2005/06

Note: Staff reviewed the data reference for the lines of evidence and found only 2 samples and exceedances for sediment toxicity at site 309ASB.

LOE: 27948

Data for this line of evidence for Alisal Slough (Salinas) was collected at 1 monitoring site [**309ASB** - Alisal Slough at White Barn] 4/11/2005-5/24/2006

Number Samples/Exceedances: 3/2

Beneficial Use: Warm Freshwater Habitat

Monitoring Project: R3_CMPnorth

Data Reference: Central Coast Water Quality Preservation Inc toxicity data 2005/06

Waterbody: Blanco Drain

Waterbody ID: CAR3091101019981209161509 Decision ID: <u>16070</u> **Do Not List on 303(d) list (TMDL required list)**

One line of evidence is available in the administrative record to assess this pollutant in sediment samples. Neither of the samples were toxic to invertebrate test organisms (exhibit a significant increase in mortality compared to the laboratory control) and therefore do not exceed the narrative General Objective for toxicity, set to protect for aquatic life beneficial uses.

LOE: 23626

Data for this line of evidence for Blanco Drain was collected at 1 monitoring site [**309BLA** - Blanco Drain below pump] 4/13/2005-5/24/2006

Number Samples/Exceedances: 2/0

Beneficial Use: Warm Freshwater Habitat

Monitoring Project: R3_CMPnorth

Data Reference: Central Coast Water Quality Preservation Inc toxicity data 2005/06

Waterbody: Salinas Reclamation Canal

Decision ID 14067 List on 303(d) list (TMDL required list)

Two lines of evidence are available in the administrative record to assess this pollutant in sediment samples. Eight of the 9 samples were toxic to invertebrate test organisms (exhibited a significant increase in mortality compared to the laboratory control) and therefore exceed the narrative General Objective for toxicity, set to protect for aquatic life beneficial uses.

LOE: 24484

Data for this line of evidence for Salinas Reclamation Canal was collected at 2 monitoring sites [**309ALG** - Salinas Reclamation Canal at La Guardia, **309JON** - Salinas Reclamation Canal at San Jon Road].

4/11/2005-5/25/2006

Number Samples/Exceedances: 4/3

Beneficial Use: Warm Freshwater Habitat

Monitoring Project: R3_CMPnorth

Data Reference: Central Coast Water Quality Preservation Inc toxicity data 2005/06

LOE: 24491

Data for this line of evidence for Salinas Reclamation Canal was collected at 5 monitoring sites [309SR1 - Salinas Reclamation Ditch at Moffett, 309SR2 - Salinas Reclamation Ditch at Caesar Chaves Park, 309SR3 - Salinas Reclamation Ditch at Sheerwood, 309SR4 - Salinas Reclamation Ditch at Victor Street, 309SR5 - Salinas Reclamation Ditch at San Jon Road] 9/23/2005

Number Samples/Exceedances: 5/5

Beneficial Use: Warm Freshwater Habitat

Monitoring Project: R3 Weston

Data Reference: <u>Don Westin Salinas Toxicity Data</u>

Waterbody: Natividad Creek

Waterbody: CAR3091101020050531125140 Decision ID: <u>15427</u> List on 303(d) list (TMDL required list)

Four lines of evidence are available in the administrative record to assess this pollutant in sediment samples. Five of the 5 samples were toxic to invertebrate test organisms (exhibited a significant increase in mortality compared to the laboratory control) and therefore exceed the narrative General Objective for toxicity, set to protect for aquatic life beneficial uses.

LOE: 23923

Data for this line of evidence for Natividad Creek was collected at 3 monitoring sites [309SN1 - Natividad Creek at Boranda, 309SN2 - Natividad Creek at Freedom Parkway, 309SN3 - Natividad Creek at Gee Street].

Number Samples/Exceedances: 3/3

Monitoring Project: R3_Weston

Data Reference: <u>Don Westin Salinas Toxicity Data</u>

LOE: 23930

Data for this line of evidence for Natividad Creek was collected at 3 monitoring sites [**309SN1** - Natividad Creek at Boranda, **309SN2** - Natividad Creek at Freedom Parkway, **309SN3** - Natividad Creek at Gee Street]

Number Samples/Exceedances: 3/3

Monitoring Project: R3_Weston

Data Reference: Don Westin Salinas Toxicity Data

LOE: 23922

Data for this line of evidence for Natividad Creek was collected at 1 monitoring site [**309NAD** - Natividad Creek up stream of Salinas Reclamation Canal] (R3 4/13/2005-5/25/2006

Number Samples/Exceedances: 2/2

Monitoring Project: R3_CMPnorth

Data Reference: Central Coast Water Quality Preservation Inc toxicity data 2005/06

LOE: 23921

Data for this line of evidence for Natividad Creek was collected at 1 monitoring site [**309NAD** - Natividad Creek up stream of Salinas Reclamation Canal] 4/13/2005-5/25/2006

Number Samples/Exceedances: 2/2

Monitoring Project: R3 CMPnorth

Data Reference: Central Coast Water Quality Preservation Inc toxicity data 2005/06

Waterbody: Gabilan Creek

Decision ID 15907 List on 303(d) list (TMDL required list)

Two lines of evidence are available in the administrative record to assess this pollutant in sediment samples. Four of the 5 samples were toxic to invertebrate test organisms (exhibited a significant increase in mortality compared to the laboratory control) and therefore exceed the narrative General Objective for toxicity, set to protect for aquatic life beneficial uses.

LOE: 24067

Data for this line of evidence for Gabilan Creek was collected at 1 monitoring site [**309GAB**-Gabilan Creek at Independence Road and East Boranda Road] 4/13/2005-5/25/2006

Number Samples/Exceedances: 2/2

Beneficial Use: Warm Freshwater Habitat

Monitoring Project: R3_CMPnorth

Data Reference: Central Coast Water Quality Preservation Inc toxicity data 2005/06

LOE: 24197

Data for this line of evidence for Gabilan Creek was collected at 3 monitoring sites [**309SG1** - Gabilan Creek at Old Stage Road, **309SG2** - Gabilan Creek at Boranda, **309SG3** - Gabilan Creek at Independence and Lexington Dr.]

Number Samples/Exceedances: 3/2

Beneficial Use: Warm Freshwater Habitat

Monitoring Project: R3_Weston

Data Reference: Don Westin Salinas Toxicity Data

Waterbody: Alisal Creek (Monterey County)

Waterbody ID: CAR3097009519990222130537

Decision ID: 16087 Do Not List on 303(d) list (TMDL required list

Two lines of evidence are available in the administrative record to assess this pollutant in sediment samples. One of the 2 samples were toxic to invertebrate test organisms (exhibit a significant increase in mortality compared to the laboratory control) and therefore do not exceed the narrative General Objective for toxicity, set to protect for aquatic life beneficial uses.

LOE: 23550

Data for this line of evidence for Alisal Creek (Salinas) was collected at 2 monitoring sites [**309SA1** - Alisal Creek at Old Stage Road, **309SA2** - Alisal Creek at Alisal Road] 9 /23/2005

Number Samples/Exceedances: 2/1

Beneficial Use: Cold Freshwater Habitat

Monitoring Project: R3_Weston

Data Reference: <u>Don Westin Salinas Toxicity Data</u>

LOE: 23551

Data for this line of evidence for Alisal Creek (Salinas) was collected at 2 monitoring sites [**309SA1** - Alisal Creek at Old Stage Road, **309SA2** - Alisal Creek at Alisal Road] 9/23/2005

Number Samples/Exceedances: 2/1

Beneficial Use: Warm Freshwater Habitat

Monitoring Project: R3_Weston

Data Reference: Don Westin Salinas Toxicity Data

Waterbody: Quail Creek

Waterbody ID: CAR3091101020021007193102 Decision ID: <u>14244</u> List on 303(d) list (TMDL required list)

Two lines of evidence are available in the administrative record to assess this pollutant in sediment samples. Both of the 2 samples were toxic to invertebrate test organisms (exhibited a significant increase in mortality compared to the laboratory control) and therefore exceed the narrative General Objective for toxicity, set to protect for aquatic life beneficial uses.

LOE: 24458

Data for this line of evidence for Quail Creek was collected at 1 monitoring site [**309QUI** - Quail Creek at HWY 101, between Spence and Potter Roads (trib. to Salinas R.)] 4/14/2005-5/25/2006

Number Samples/Exceedances: 2/2

Beneficial Use: Cold Freshwater Habitat

Monitoring Project: R3_CMPnorth

Data Reference: Central Coast Water Quality Preservation Inc toxicity data 2005/06

LOE: 24459

Data for this line of evidence for Quail Creek was collected at 1 monitoring site [**309QUI** - Quail Creek at HWY 101, btwn Spence and Potter Roads (trib. to Salinas R.)] 4/14/2005-5/25/2006

Number Samples/Exceedances: 2/2

Beneficial Use: Warm Freshwater Habitat

Monitoring Project: R3_CMPnorth

Data Reference: <u>Central Coast Water Quality Preservation Inc toxicity data 2005/06</u>

Waterbody: Chualar Creek

Waterbody ID: CAR3091900020080604161337 Decision ID: <u>15940</u> **Do Not List on 303(d) list (TMDL required list)**

Two lines of evidence are available in the administrative record to assess this pollutant in sediment samples. The single sample was toxic to invertebrate test organisms (exhibit a significant increase in mortality compared to the laboratory control) and therefore did not exceed the narrative General Objective for toxicity, set to protect for aquatic life beneficial uses.

LOE: 23841

Data for this line of evidence for Chualar Creek was collected at 1 monitoring site [**309CRR** - Chualar Creek at River Road] 5/25/2006

Number Samples/Exceedances: 1/1

Beneficial Use: Warm Freshwater Habitat

Monitoring Project: R3_CMPnorth

Data Reference: Central Coast Water Quality Preservation Inc toxicity data 2005/06

LOE: 23840

Data for this line of evidence for Chualar Creek was collected at 1 monitoring site [309CRR - Chualar

Creek at River Road] 5/25/2006

Number Samples/Exceedances: 1/1

Beneficial Use: Cold Freshwater Habitat

Monitoring Project: R3_CMPnorth

Data Reference: Central Coast Water Quality Preservation Inc toxicity data 2005/06

Tables and Figures

Table 1. 2010 303(d) list sediment toxicity listing decisions for surface waters in the lower Salinas River watershed and monitoring sites

| Waterbody Name | Monitoring Site ID | Exceedances/ Samples | Impairment for Sediment Toxicity | WBID |
|---------------------------------|--------------------------------|-------------------------|-------------------------------------|---------------------------|
| Alisal Creek | 309SA1-2 | 1/2 | No | CAR3097009519990222130537 |
| Alisal Slough | 309ASB | 2/3 | Yes | CAR3091101020090311204028 |
| Blanco Drain | 309BLA | 0/2 | No | CAR3091101019981209161509 |
| Espinosa Slough | 309ESP | 2/2 | Yes | CAR3091101019981230135152 |
| Gabilan Creek | 309GAB, 309SG1-3 | 4/5 | Yes | CAR3091900019990304092345 |
| Merrit Ditch | 309MER | 2/2 | Yes | CAR3091101020080604152147 |
| Natividad Creek | 309NAD, 309NAD1-3 | 5/5 | Yes | CAR3091101020050531125140 |
| Old Salinas River | 309OLD | 3/3 | Yes | CAR3091101020080611145518 |
| Quail Creek | 309QUI | 2/2 | Yes | CAR3091900020011227140647 |
| Salinas Reclamation Canal | 309ALG, 309JON, 309SR1-5 | 8/9 | Yes | CAR3091101019980828112229 |
| Salinas River (lower) | 309DAV, 309SAP, 309SSP | 1/5 | No | CAR3091101020021007193102 |
| Tembladero Slough | 309TEH, 309TDW | 3/3 | Yes | CAR3091101019981209131830 |

Table 2. Sites monitored for the 303(d) list assessment, site locations, and descriptions

| Site ID | N Latitude | W Longitude | Waterbody Name | Description |
|--------------------|------------|-------------|------------------------------|---|
| 309SA1 | 36.69238 | -121.56915 | Alisal Creek | Alisal Creek @ Old Stage Rd. |
| 309SA2 | 36.64567 | -121.57698 | Alisal Creek | Alisal Creek @ Alisal Rd. |
| 309ASB | 36.72545 | -121.73017 | Alisal Slough | Alisal Slough at white barn |
| 309BLA | 36.70852 | -121.7489 | Blanco Drain | Blanco Drain below pump |
| 309CRR | 36.56376 | -121.51393 | Chualar Creek | Chualar Creek at River Road |
| 309ESP | 36.73684 | -121.73386 | Espinosa Slough | Espinosa Slough upstream of Alisal Slough |
| 309GAB/309SG2 | 36.71553 | -121.61643 | Gabilan Creek | Gabilan Creek @ Boronda Rd. |
| 309SG1 | 36.78040 | -121.58541 | Gabilan Creek | Gabilan Creek @ Old Stage Rd. |
| 309SG3 | 36.70030 | -121.62196 | Gabilan Creek | Gabilan Creek @ Independence |
| 309MER | 36.75184 | -121.74208 | Merritt Ditch | Merritt Ditch upstream from Highway 183 |
| 309NAD | 36.70808 | -121.59958 | Natividad Creek | Natividad Creek upstream of Reclamation Ditch |
| 309SN1 | 36.70202 | -121.60262 | Natividad Creek | Natividad Creek @ Boronda Rd. |
| 309SN2 | 36.69887 | -121.61067 | Natividad Creek | Natividad Creek @ Freedom Pkwy. |
| 309SN3 | 36.6902 | -121.62151 | Natividad Creek | Natividad Creek @ Gee St |
| 309OLD | 36.77229 | -121.78785 | Old Salinas River | 309OLD-Old Salinas River at Monterey Dunes Way |
| 309QUI | 36.60956 | -121.56137 | Quail Creek | Quail Creek at Highway 101 |
| 309ALG, | 36.65683 | -121.6135 | Salinas Reclamation Canal | Reclamation Ditch at La Guardia |
| 309JON / 309SR5 | 36.70475 | -121.70525 | Salinas Reclamation Canal | Reclamation Ditch @ San Jon Rd |
| 309SR1 | 36.65858 | -121.61379 | Salinas Reclamation Canal | Reclamation Ditch @ Moffett St. |
| 309SR2 | 36.67978 | -121.63735 | Salinas Reclamation Canal | Reclamation Ditch @ Cesar Chavez Park |
| 309SR3 | 36.68507 | -121.64772 | Salinas Reclamation Canal | Reclamation Ditch @ Sherwood Dr. |
| 309SR4 | 36.68426 | -121.66735 | Salinas Reclamation Canal | Reclamation Ditch @ Victor |
| 309DAV | 36.646806 | -121.701385 | Salinas River | Salinas River at Davis Road |
| 309SAC | 36.55376 | -121.54774 | Salinas River | Salinas River at Chualar bridge |
| 309SSP | 36.62905 | -121.68815 | Salinas River | Salinas River at Sprekles |
| 309ТЕН, | 36.75932 | -121.75487 | Tembladero Slough | Tembladero Slough at Haro |
| 309TDW | 36.772183 | -121.786597 | Tembladero Slough | Tembladero Slough at Molera Rd |

Table 3. Water bodies and water quality monitoring data evaluated for the toxicity listings. Waterbodies in bold are on the 303(d) list as impaired / TMDL required

| Site ID | Waterbody | Project | Sample Date | Toxicity | Decision ID |
|---------|----------------------|-------------|----------------|----------|--------------|
| 309ASB | Alisal Slough | R3_CMPnorth | 04/11/05 | Yes | <u>16289</u> |
| 309ASB | Alisal Slough | R3_CMPnorth | 05/24/06 | Yes | <u>16289</u> |
| 309SA1 | Alisal Creek | R3_Weston | 09/23/05 | No | <u>16087</u> |
| 309SA2 | Alisal Creek | R3_Weston | 09/23/05 | Yes | <u>16087</u> |
| 309BLA | Blanco Drain | R3_CMPnorth | 04/13/05 | Yes | <u>16070</u> |
| 309BLA | Blanco Drain | R3_CMPnorth | 05/24/06 | No | <u>16070</u> |
| 309CRR | Chualar Creek | R3_CMPnorth | 05/25/06 | Yes | <u>15940</u> |
| 309ESP | Espinosa Slough | R3_CMPnorth | 04/12/05 | Yes | <u>15915</u> |
| 309ESP | Espinosa Slough | R3_CMPnorth | 05/25/06 | Yes | <u>15915</u> |
| 309GAB | Gabilan Creek | R3_CMPnorth | 04/13/05 | Yes | <u>15907</u> |
| 309GAB | Gabilan Creek | R3_CMPnorth | 05/25/06 | Yes | <u>15907</u> |
| 309SG1 | Gabilan Creek | R3_Weston | 09/23/05 | No | <u>15907</u> |
| 309SG2 | Gabilan Creek | R3_Weston | 09/23/05 | Yes | <u>15907</u> |
| 309SG3 | Gabilan Creek | R3_Weston | 09/23/05 | Yes | <u>15907</u> |
| 309MER | Merritt Ditch | R3_CMPnorth | 04/12/05 | Yes | <u>15306</u> |
| 309MER | Merritt Ditch | R3_CMPnorth | 05/24/06 | Yes | <u>15306</u> |
| 309NAD | Natividad Creek | R3_CMPnorth | 04/13/05 | Yes | <u>15427</u> |
| 309NAD | Natividad Creek | R3_CMPnorth | 05/25/06 | Yes | <u>15427</u> |
| 309SN1 | Natividad Creek | R3_Weston | 09/23/05 | Yes | <u>15427</u> |
| 309SN2 | Natividad Creek | R3_Weston | 09/23/05 | Yes | <u>15427</u> |
| 309SN3 | Natividad Creek | R3_Weston | 09/23/05 | Yes | <u>15427</u> |
| 309OLD | Old Salinas River | CCAMP_SWAMP | 03/29/04 | Yes | <u>14845</u> |
| 309OLD | Old Salinas River | R3_CMPnorth | 04/11/05 | Yes | <u>14845</u> |
| 309OLD | Old Salinas River | R3_CMPnorth | 05/25/06 | Yes | <u>14845</u> |
| 309QUI | Quail Creek | R3_CMPnorth | 04/14/05 | Yes | <u>14244</u> |

| Site ID | Waterbody | Project | Sample Date | Toxicity | Decision ID |
|---------|---------------------------------|-------------|----------------|----------|--------------|
| 309QUI | Quail Creek | R3_CMPnorth | 05/25/06 | Yes | <u>14244</u> |
| 309JON | Salinas Reclamation Canal | R3_CMPnorth | 04/11/05 | Yes | <u>14067</u> |
| 309ALG | Salinas Reclamation Canal | R3_CMPnorth | 04/13/05 | Yes | <u>14067</u> |
| 309SR1 | Salinas Reclamation Canal | R3_Weston | 09/23/05 | Yes | <u>14067</u> |
| 309SR2 | Salinas Reclamation Canal | R3_Weston | 09/23/05 | Yes | <u>14067</u> |
| 309SR3 | Salinas Reclamation Canal | R3_Weston | 09/23/05 | Yes | <u>14067</u> |
| 309SR4 | Salinas Reclamation Canal | R3_Weston | 09/23/05 | Yes | <u>14067</u> |
| 309SR5 | Salinas Reclamation Canal | R3_Weston | 09/23/05 | Yes | <u>14067</u> |
| 309JON | Salinas Reclamation Canal | R3_CMPnorth | 05/24/06 | Yes | <u>14067</u> |
| 309ALG | Salinas Reclamation Canal | R3_CMPnorth | 05/25/06 | Yes | <u>14067</u> |
| 309DAV | Salinas River (lower) | CCAMP_SWAMP | 03/29/04 | Yes | <u>14037</u> |
| 309SAC | Salinas River (lower) | R3_CMPnorth | 04/14/05 | No | <u>14037</u> |
| 309SSP | Salinas River (lower) | R3_CMPnorth | 04/14/05 | No | <u>14037</u> |
| 309SAC | Salinas River (lower) | R3_CMPnorth | 05/26/06 | No | 14037 |
| 309SSP | Salinas River (lower) | R3_CMPnorth | 05/26/06 | No | <u>14037</u> |
| 309TDW | Tembladero Slough | CCAMP_SWAMP | 03/29/04 | Yes | <u>12985</u> |
| 309TEH | Tembladero Slough | R3_CMPnorth | 04/12/05 | Yes | <u>12985</u> |
| 309TEH | Tembladero Slough | R3_CMPnorth | 05/24/06 | Yes | <u>12985</u> |

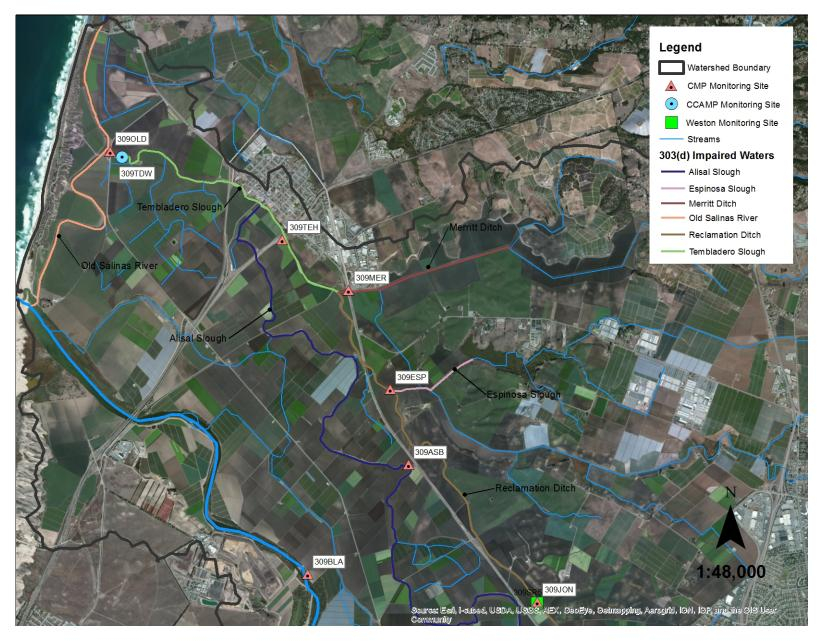


Figure 1. Tembladero Slough subwatershed and monitoring sites

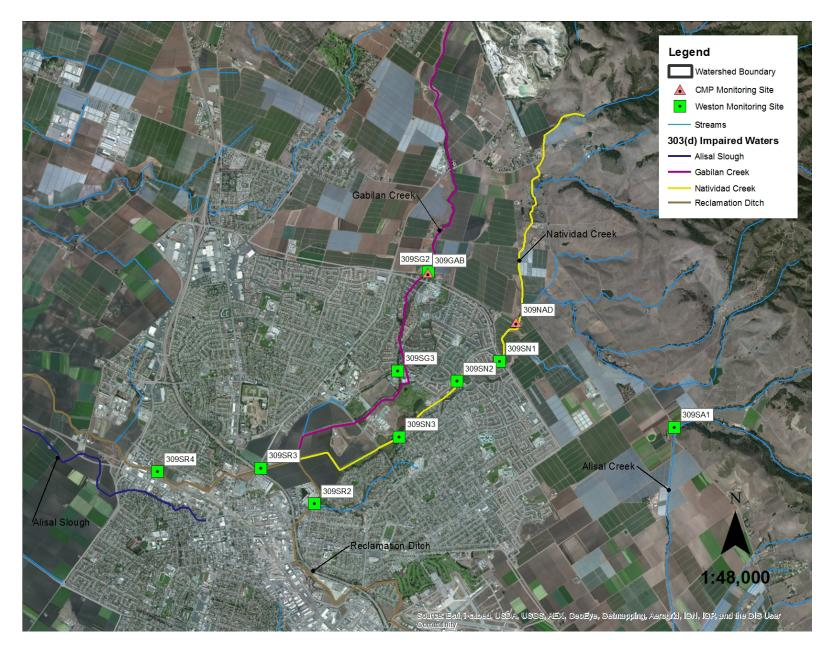


Figure 2. Gabilan and Natividad Creek watersheds and monitoring sites

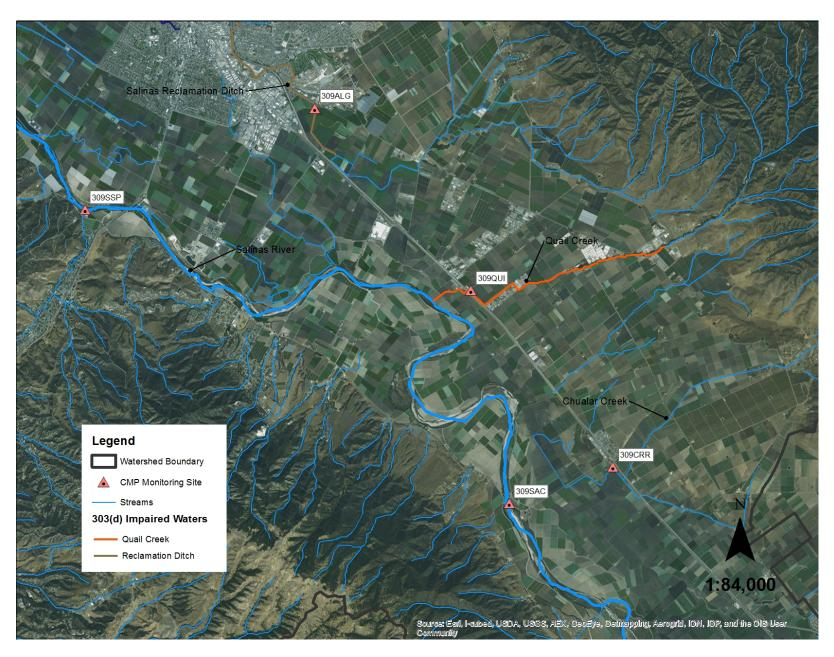


Figure 3. Salinas River, Quail Creek, and Chualar Creek watersheds and monitoring sites