California Environmental Quality Act Checklist and Analysis

For

Total Maximum Daily Loads for Turbidity in the Gabilan Creek Watershed,
Monterey County California
(Resolution No. R3 -2022-####)

A Proposed Amendment to the Water Quality Control Plan for the Central Coastal Basin

February 2022

Prepared under the California Environmental Quality Act (CEQA)
Requirements of a Certified Regulatory Program

CALIFORNIA REGIONAL WATER QUALITY CONTROL BOARD CENTRAL COAST REGION

895 Aerovista Place, Suite 101 San Luis Obispo, California 93401 Phone (805) 549-3147 http://www.waterboards.ca.gov/centralcoast/

A. PROJECT TITLE

Total Maximum Daily Loads for Turbidity in the Gabilan Creek Watershed, Monterey County California.

B. LEAD AGENCY NAME AND ADDRESS

California Regional Water Quality Control Board, Central Coast Region, 895 Aerovista Place, Suite 101, San Luis Obispo, CA. 93401

C. LEAD AGENCY CONTACT PERSON

Peter Meertens
Environmental Scientist
California Regional Water Quality Control Board, Central Coast Region
895 Aerovista Place, Suite 101, San Luis Obispo, CA. 93401
(804) 549-3869
Peter.Meertens@waterboards.ca.gov

D. PROJECT DESCRIPTION

This project establishes Total Maximum Daily Loads (TMDLs) for turbidity in the Gabilan Creek watershed and establishes a plan to restore the beneficial uses of turbidity impaired waterbodies. Multiple waterbodies in the watershed do not meet water quality standards (impaired) for turbidity and consequently are on the federal Clean Water Act section 303(d) List of impaired waters (303(d) List). Impaired waterbodies on the 303(d) List for turbidity in the watershed include: Gabilan Creek, Natividad Creek, Alisal Creek, Salinas Reclamation Canal, Tembladero Slough, Old Salinas River, Merritt Ditch, Espinosa Slough, Santa Rita Creek, and Alisal Slough. The Gabilan Creek watershed is located within the lower Salinas River watershed and therefore the CEQA analysis was extended to include lower Salinas River watershed. Staff broadened the analysis in part to consider the cumulative effects of existing and proposed TMDLs in the lower Salinas River watershed. In addition to turbidity TMDLs, staff are developing TMDLs for aquatic toxicity and organophosphate pesticides in the lower Salinas River watershed.

Turbidity is an optical measure of stream water clarity, reported in nephelometric turbidity units (NTU). Turbidity can be caused by suspended solids such as clay, silt, finely divided inorganic and organic matter, algae, and other microscopic organisms in water scatter light transmitted through the water and reduce clarity. Water quality monitoring data from the Gabilan Creek watershed indicates that turbidity is at levels that detrimentally impact aquatic ecosystems. The major sources of turbidity identified in the TMDL include irrigated agricultural lands, urban stormwater, rural roads, grazing, pumping, and stream bank and channel conditions. This project not only establishes TMDLs but also includes monitoring and implementation plans.

This TMDL Project proposes amending the Water Quality Control Plan for the Central Coastal Basin (Basin Plan). This Basin Plan amendment and the associated implementation measures could cause physical changes in the environment. An Environmental Checklist (below) has been completed as required by the Central Coast Water Board's section 207 Basin Planning Program and the California Environmental Quality Act. (Pub. Res. Code, div. 13, section 21065.)

E. PROJECT LOCATION

The lower Salinas River watershed is a coastal watershed within the northern portion of Monterey County in the Central Coast Region of California (refer to Figure 1). It has two major drainages the Salinas River and Gabilan Creek. The Gabilan Creek watershed drains from its headwaters in the Gabilan Mountains northwesterly across alluvial plain to the Pacific Ocean. The lower Salinas River watershed extends from the City of Gonzales in the south to Monterey Bay in the north where it enters the ocean at Moss Landing harbor, which in turn opens to Elkhorn Slough and Monterey Bay (refer to Figure 2).



Figure 1. A map showing the location of the lower Salinas River watershed, which is in the northwest corner of the Salinas Watershed and within the Central Coast Region of California.

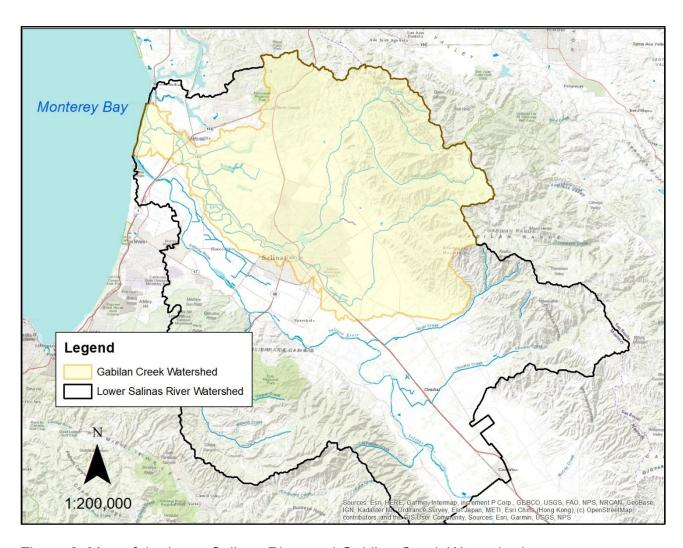


Figure 2. Map of the lower Salinas River and Gabilan Creek Watersheds.

F. REGULATORY REQUIREMENTS FOR ENVIRONMENTAL IMPACT ANALYSIS

This section presents the regulatory requirements for assessing environmental impacts of a TMDL implemented through a Basin Plan amendment by the Central Coast Water Board. The TMDL is evaluated at a programmatic level (e.g. a watershed or planning area) and not at the project level (e.g. a specific project site) of detail. As a Basin Plan amendment, the TMDL is considered a certified regulatory program and the information and analyses are presented in Substitute Environmental Documentation (SED). The SED is comprised of this CEQA checklist and analysis report along with the turbidity TMDL technical report and Implementation Plan, and a proposed Basin Plan amendment.

1. Exemption from Certain CEQA Requirements

The California Secretary of Resources has certified the State and Regional Water Boards' basin planning process as exempt from certain requirements of CEQA, including preparation of an initial study, negative declaration, and environmental impact report. (Cal. Code Regs, tit. 14, 15251(g).) As the proposed amendment to the Basin Plan is part of the basin planning process, the environmental information developed for and included with the amendment can substitute for an initial study, negative declaration, and/or environmental impact report.

2. California Code of Regulations and Resources Code Requirements

While the certified regulatory program of the Central Coast Water Board is exempt from certain CEQA requirements, it is subject to the substantive requirements of California Code of Regulations, title 23, section 3777(a), which requires a written report containing environmental analysis of the project and an Environmental Checklist (see Section I of this document). Further, section 3777(b) requires identification of any significant or potentially significant adverse environmental impacts of the project and analysis of reasonable alternatives to the project and mitigation measures to avoid or reduce significant impacts, and an analysis of the reasonably foreseeable methods of compliance with the TMDL Project.

In addition, the Central Coast Water Board must fulfill substantive obligations when adopting performance standards such as TMDLs, as described in Public Resources Code section 21159. Public Resources Code section 21159, which allows expedited environmental review for mandated projects, provides that an agency shall perform, at the time of the adoption of a rule or regulation requiring the installation of pollution control equipment, or a performance standard or treatment requirement, an environmental analysis of the reasonably foreseeable methods of compliance. Further, the Public Resources Code, section 21159(a) requires that the environmental analysis, at a minimum, include the following:

- 1. An analysis of the reasonably foreseeable environmental impacts of the methods of compliance.
- 2. An analysis of reasonably foreseeable feasible mitigation measures.
- 3. An analysis of reasonably foreseeable alternative means of compliance with the rule or regulation.

Public Resources Code section 21159(c) requires that the Environmental Analysis consider a reasonable range of:

- Environmental, economic, and technical factors,
- Population and geographic areas, and
- Specific sites.

3. Program and Project Level Analyses

Public Resources Code section 21159(d) states that agencies such as the Water Boards preparing SEDs are not required to conduct a project level analysis. Rather, if a project level analysis is required, it must be performed by the local agencies that are required to implement the requirements of the TMDL. (Pub. Res. Code, section 21159.2.) Notably, the Central Coast Water Board is prohibited from specifying the manner of compliance with its regulations (Wat. Code, section 13360), and accordingly, the actual environmental impacts will depend upon the compliance strategy selected by responsible parties.

4. Purpose of CEQA

CEQA's basic purposes (Cal. Code of Regs., tit. 14, section 15002(a)) are to:

- 1. inform the decision makers and public about the potential significant environmental effects of a proposed project,
- 2. identify ways that environmental damage may be avoided or significantly reduced,
- 3. prevent significant, avoidable damage to the environment by requiring changes in projects through the use of alternative or mitigation measures when feasible, and
- 4. disclose to the public why an agency approved a project if significant effects are involved.

To fulfill these functions, a CEQA review need not be exhaustive and CEQA documents need not be perfect. They need only be adequate, complete, and good faith efforts at full disclosure. (Cal. Code of Regs., tit. 14, section15151.) The court in *River Valley Preservation Project v. Metropolitan Transit Development Board* (1995) 37 Cal.App.4th 154, 178 noted:

[a]s we have stated previously, "[our] limited function is consistent with the principle that " ' "[t]he purpose of CEQA is not to generate paper, but to compel government at all levels to make decisions with environmental consequences in mind..." ' " [citations omitted] "We look 'not for perfection but for adequacy, completeness, and a good faith effort at full disclosure.' (Guidelines, 15151.)" [citation omitted]

Nor does a CEQA require unanimity of opinion among experts. The analysis is satisfactory if those opinions are considered. In this document, Central Coast Water Board staff has performed a good faith effort at full disclosure of the reasonably foreseeable environmental impacts that could be associated with the proposed TMDLs.

5. Determining Significant Impacts and Thresholds of Significance

A key component of CEQA is determining whether environmental impacts are significant. A significant effect on the environment is defined as a substantial or potentially substantial adverse change in the environment. (Pub. Res. Code sections 21068, 21100(d)); Cal. Code Regs., tit. 14, section 15382.) To assess the impact of a proposed project on the environment, the lead agency examines the changes to existing environmental conditions that would occur in the affected area if the proposed project were implemented. (Cal. Code Regs., tit. 14, section 15125.2(a); San Joaquin Raptor Rescue Center v. County of Merced (2007) 149 Cal.App.4th 645.)

The basis of determining whether an environmental impact is potentially significant is the comparison of project impacts to thresholds of significance for protecting the resource. Thresholds of significance are quantitative or qualitative analytical criteria used to determine the effects of a project on the environment. The thresholds may vary with the setting of the TMDL and may be developed for an individual project or the lead agency may have established thresholds. The lead agency can also consider thresholds of significance adopted for other projects or by other agencies (Cal. Code Regs., tit. 14, section 15064.7). For this TMDL, Central Coast Water Board staff considered thresholds of significance adopted in other TMDLs, along with ones used by other regulatory programs and public agencies.

G. ENVIRONMENTAL SETTING

This section describes the current environmental conditions of the lower Salinas River watershed, including the Gabilan Creek watershed. The regional geographic setting is described above in the project description section and the geographic and environmental settings are also more extensively described in the TMDLs for Turbidity in the Gabilan Creek Watershed Technical Report. The following are descriptions of the natural and built environments of the lower Salinas River watershed in the context of the TMDL.

1. Land use:

Cultivated cropland is the predominant land use in the lower Salinas River watershed. Cultivated crops and developed land uses dominate the valley floor of the watershed (refer to Figure 3 and Table 1). The surrounding foothills are much less developed and are covered with forests, grasslands, and native scrub. The City of Salinas is the largest developed area in the lower Salinas River watershed and has a population of just over 150,000. Other communities in the lower Salinas River watershed include the City of Gonzales and the unincorporated communities of Castroville, Chualar, and Spreckels with a combined population of over 16,000. The City of Salinas and the communities of Castroville are also within the Gabilan Creek watershed.

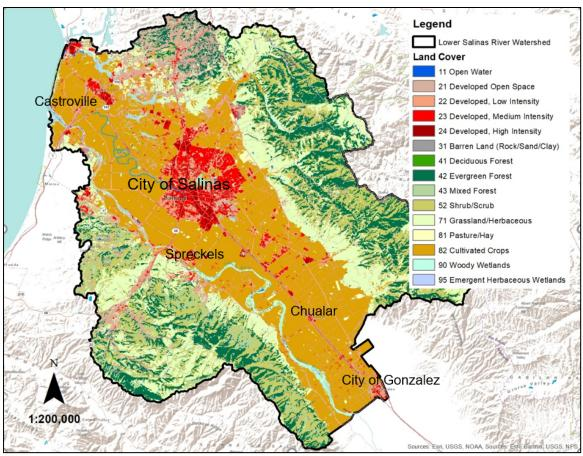


Figure 3. Map of land cover in the lower Salinas River watershed, (Source: National Land Cover Dataset, 2011).

Table 1. Table of land cover acreage and percentage in the lower Salinas River watershed.

Id Code	Land Cover	Percent	Acres
11	Open Water	0%	560
21	Developed Open Space	9%	23,276
22	Developed, Low Intensity	4%	11,557
23	Developed, Medium Intensity	4%	10,674
24	Developed, High Intensity	1%	2,234
31	Barren Land (Rock/Sand/Clay)	0%	577
41	Deciduous Forest	0%	5
42	Evergreen Forest	14%	35,273
43	Mixed Forest	3%	7,388
52	Shrub/Scrub	16%	42,428
71	Grassland/Herbaceous	17%	44,666
81	Pasture/Hay	1%	1,595
82	Cultivated Crops	29%	74,852
90	Woody Wetlands	1%	2,997

Id Code	Land Cover	Percent	Acres
95	Emergent Herbaceous Wetlands	0%	1,259
	Total	100%	259,342

Source: National Land Cover Dataset 2011

2. Agriculture: Done but need to review.

Monterey County is a highly productive agricultural area with crop production valued at over \$4.65 billion in 2019 (CMAC, 2019.). Some of the major crops grown in the county are lettuce, broccoli, and strawberry crops. Countywide crop values are summarized in Table 2. The lower Salinas River watershed is a very productive agricultural area due to its proximity to the coast and highly productive soils. The Pacific Ocean has a moderating influence on the climate making the lower Salinas River watershed highly suitable for vegetable and strawberry production. The alluvial valley soils are extremely rich and productive.

Table 2. Table of major crops grown in Monterey County and estimated 2019 crop values.

Crop	2019 Crop Value
Artichoke	\$53,152,000
Broccoli	\$457,390,000
Cauliflower	\$212,375,000
Celery	\$186,391,000
Head Lettuce	\$514,088,000
Leaf Lettuce	\$840,555,000
Spinach	\$127,120,000
Other Vegetable Crops	\$708,017,000
Strawberry total	\$732,761,000
Grapes (Wine)	\$186,096,000
Other Fruit and Nuts	\$481,481,000
Livestock and Poultry	\$110,580,000
Seed Production	\$3,449,000
Field Crops	\$24,554,000
Cut Flowers and Cut Foliage	\$12,568,000
Total	\$4,650,577,000

The California Department of Conservation's Farmland Mapping and Monitoring Program (FMMP) is responsible for evaluating the location and categorizing the conservation quality of agricultural lands in the state. The FMMP categorizes agricultural land according to soil quality and irrigation status; the best quality land is called Prime Farmland. The location and conservation quality of farmland in the watershed are mapped in Figure 4 and total acre of land in each conservation category are summarized in Table 3. The map and table show that Prime Farmland is the predominant farmland in the watershed with over 67,000 acres. To protect farmland, Monterey County has an agricultural preserve program that enrolls farmland in Williamson Act contracts that restrict changes in land use to agricultural only. In return, landowners receive property tax assessments based on agricultural uses only, instead of full potential market value; typically resulting in lower property taxes. Figure 5 shows parcels mapped under Williamson Act contracts. Almost 100,000 acres are enrolled in these contracts.

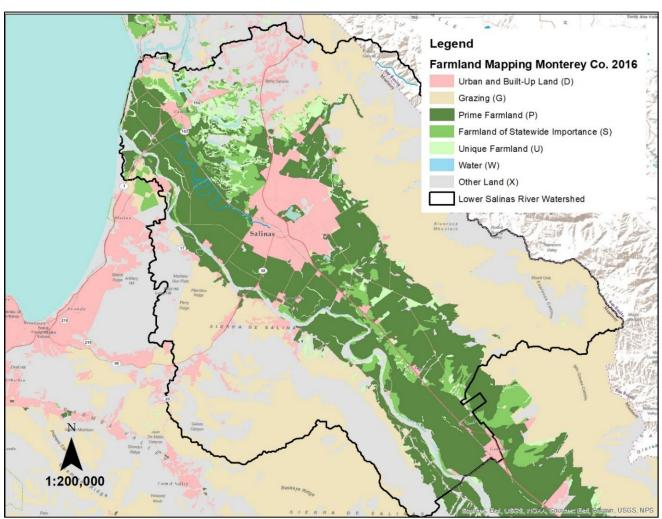


Figure 4. Map of farmland in the lower Salinas River watershed. The source of the map layer is the 2016 FMMP.

Table 3. Table summarizing categories of farmland in the lower Salinas River watershed as defined by FFMP (2016).

Description (Map Code)	Acres
Urban and Built-Up Land (D)	22,143
Grazing (G)	80,526
Prime Farmland (P)	67,377
Farmland of Statewide Importance (S)	12,086
Unique Farmland (U)	8,939
Other Land (X)	64,846
Water (W)	114
Total Acres	256,032

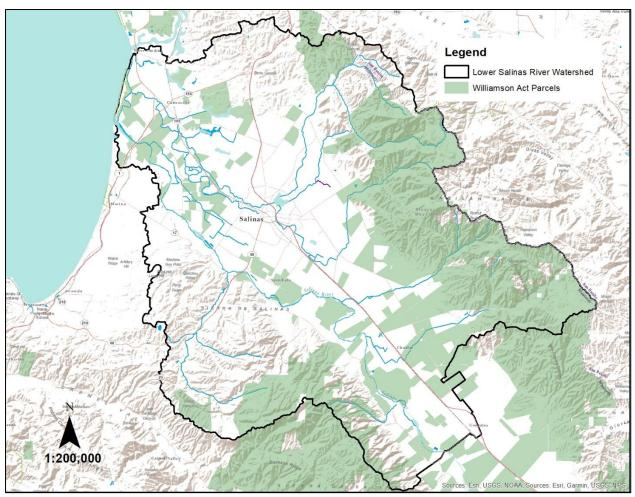


Figure 5. Map of parcels in the project area enrolled in the Monterey County Williamson Act contracts. Source County of Monterey 2011.

Soils and Geology:

The lower Salinas River watershed lies in a southeast to northwest-trending intermundane trough (lower Salinas's valley) filled principally by unconsolidated alluvial sediments (quaternary alluvium) (refer to Figure 6). The lower Salinas valley is bounded to the northeast by the Gabilan Mountains and to the southwest by the Santa Lucia Mountains, which are formed by uplift and transpressional tectonic forces and which are underlain by consolidated sedimentary assemblages, igneous rocks, and metamorphic rocks. The Salinian and the Franciscan are the major rock types in the mountain ranges. Erosion of the steep mountains surrounding the valley formed broad alluvial fans of nutrient rich soils that support the productive farmland. The valley overlies productive aquifers that provide groundwater for farms and communities in the watershed. The lower end of the watershed along the coast is bound by sand deposits (sand dunes) that separate the Salinas Valley from Monterey Bay.

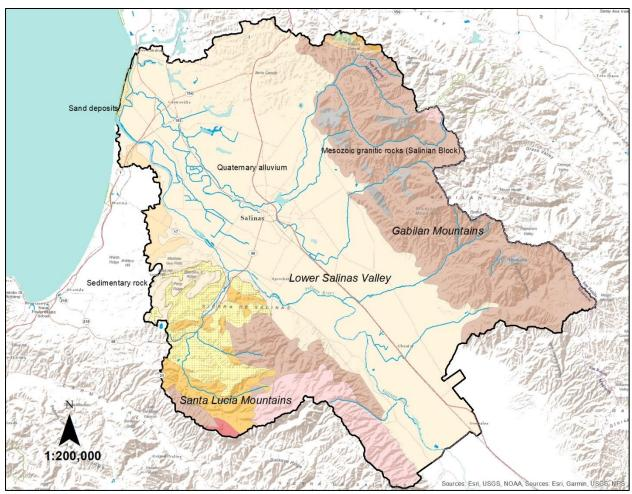


Figure 6. Map of geomorphic features in the lower Salinas River watershed.

3. Mineral Deposits:

Mineral resources are present in the lower Salinas River watershed as is evident by mineral extraction operations and abandoned mines in the hills. Active mining sites include the following: an active dolomitic lime quarry in the Gabilan Mountains near Gabilan Creek; two active sand and gravel operations along the Salinas River channel and one in the Santa Lucia Mountains. Inactive resource extraction sites include three abandoned oil wells as well as several mine and well sites located mainly in the foothills around the valley but not on the valley floor near farms or municipalities.

4. Biology (vegetation and wildlife):

The lower Salinas River watershed supports diverse natural vegetation communities and wildlife habitats. While the valley floor is mainly developed with irrigated agriculture and urban lands, the Salinas River and Gabilan Creek drainages are important wildlife and steelhead trout corridors. The Salinas River is a broad channel that transects the valley and the River provides riparian habitat and is a wildlife corridor to much less disturbed habitats in the hills that flank the valley. In the uplands around the valley there is a mix of less disturbed coastal plant communities including grasslands, chaparral, scrub, and oak and pine woodlands (refer to Figure 7). Grasslands are altered from historic and current cattle grazing and the plant community is dominated by non-native grasses, which have replaced native perennial grasses. Woodlands are characterized by coast live oak and include other species such as non-native eucalyptus and pines. Upland chaparral and scrub communities are dominated by a mixture of lower evergreen species such as manzanita, salvia, ceanothus, and coyote brush (ESF, 2002).

In addition to the Salinas River, there are many important wetland habitats including the Salinas River estuary, the Old Salinas River, and the slough systems in the lower Gabilan Creek watershed that flows from west of the City of Salinas to the coast. These wetlands support many rare and endangered species such as the California red-legged frog and the tiger salamander.

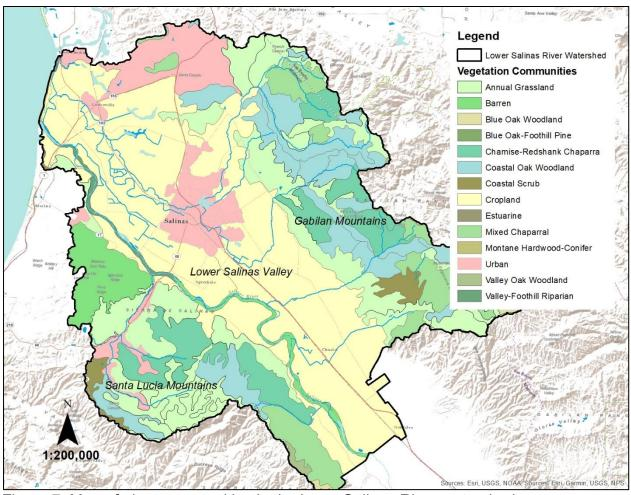


Figure 7. Map of plant communities in the lower Salinas River watershed.

The special status species known to occur within the lower Salinas River watershed are tabulated in Table 4; this information is based on data available from the California Departmentof Fish and Wildlife Via the California Natural Diversity Database tracks "special status species," which is a broad term used to refer to the list of "species at risk" or the "special animals" list. To be included on the "special status species" list, the animal or plant taxa must meet certain conditions indicating the species is rare, threatened, endangered, declining in population, sensitive, or otherwise meeting some level of conservation concern.

Note that the California Natural Diversity Database is a "positive detection" database, meaning that records of sensitive species only exist in the database where these species were observed. Geographic areas in the database that have no records simply mean there is limited information there, or that no organized surveys have taken place. One cannot conclude that there is less biological diversity in these places, simply due to lack of information. Therefore, these designations are not definitive and are to be supplemented with subsequent program and project level resource study and mapping.

Table 4. Table listing rare, sensitive, threatened, or endangered species in the vicinity of the TMDL Project area.

Scientific Name	Common Name	Federal Legal Status	California Legal Status	State Ranking Threat Designation
Accipiter cooperii	Cooper's hawk	None	None	S4
Agelaius tricolor	tricolored blackbird	None	Threatened	S1S2
Agrostis lacuna-vernalis	vernal pool bent grass	None	None	S1
Allium hickmanii	Hickman's onion	None	None	S2
Ambystoma californiense	California tiger salamander	Threatened	Threatened	S2S3
Ambystoma macrodactylum croceum	Santa Cruz long-toed salamander	Endangered	Endangered	S1S2
Anniella pulchra	Northern California legless lizard	None	None	S3
Arctostaphylos hookeri ssp. hookeri	Hooker's manzanita	None	None	S2
Arctostaphylos montereyensis	Toro manzanita	None	None	S2?
Arctostaphylos pajaroensis	Pajaro manzanita	None	None	S1
Arctostaphylos pumila	sandmat manzanita	None	None	S1
Asio flammeus	short-eared owl	None	None	S3
Astragalus tener var. tener	alkali milk-vetch	None	None	S1
Athene cunicularia	burrowing owl	None	None	S3
Bombus caliginosus	obscure bumble bee	None	None	S1,S2
Bombus crotchii	Crotch bumble bee	None	Candidate Endangered	S1,S2
Bombus occidentalis	western bumble bee	None	Candidate Endangered	S1
Castilleja ambigua var. insalutata	pink Johnny-nip	None	None	S2
Central Dune Scrub	Central Dune Scrub	None	None	S2.2
Central Maritime Chaparral	Central Maritime Chaparral	None	None	S2.2
Centromadia parryi ssp. congdonii	Congdon's tarplant	None	None	S1S2
Charadrius nivosus nivosus	western snowy plover	Threatened	None	S2
Chorizanthe minutiflora	Fort Ord spineflower	None	None	S1
Chorizanthe pungens var. pungens	Monterey spineflower	Threatened	None	S2

Scientific Name	Common Name	Federal Legal Status	California Legal Status	State Ranking Threat Designation
Chorizanthe robusta var. robusta	robust spineflower	Endangered	None	S1
Coastal and Valley Freshwater Marsh	Coastal and Valley Freshwater Marsh	None	None	S2.1
Coastal Brackish Marsh	Coastal Brackish Marsh	None	None	S2.1
Coelus globosus	globose dune beetle	None	None	S1, S2
Cordylanthus rigidus ssp. littoralis	seaside bird's-beak	None	Endangered	S2
Corynorhinus townsendii	Townsend's big-eared bat	None	None	S2
Coturnicops noveboracensis	yellow rail	None	None	S1, S2
Danaus plexippus pop. 1	monarch - California overwintering population	None	None	S2, S3
Dipodomys venustus venustus	Santa Cruz kangaroo rat	None	None	S1
Emys marmorata	western pond turtle	None	None	S3
Eremophila alpestris actia	California horned lark	None	None	S4
Ericameria fasciculata	Eastwood's goldenbush	None	None	S2
Eriogonum nortonii	Pinnacles buckwheat	None	None	S2
Erysimum ammophilum	sand-loving wallflower	None	None	S2
Eucyclogobius newberryi	tidewater goby	Endangered	None	S3
Falco peregrinus anatum	American peregrine falcon	Delisted	Delisted	S3, S4
Fritillaria liliacea	fragrant fritillary	None	None	S2
Gilia tenuiflora ssp. arenaria	Monterey gilia	Endangered	Threatened	S2
Horkelia cuneata var. sericea	Kellogg's horkelia	None	None	S1?
Lasthenia conjugens	Contra Costa goldfields	Endangered	None	S1
Lavinia exilicauda harengus	Monterey hitch	None	None	S2, S4
Legenere limosa	legenere	None	None	S2
Linderiella occidentalis	California linderiella	None	None	S2, S3
Microseris paludosa	marsh microseris	None	None	S2

Scientific Name	Common Name	Federal Legal Status	California Legal Status	State Ranking Threat Designation
Monolopia gracilens	woodland woollythreads	None	None	S3
Neotoma macrotis luciana	Monterey dusky- footed woodrat	None	None	S3
Northern Coastal Salt Marsh	Northern Coastal Salt Marsh	None	None	S3.2
Oncorhynchus mykiss	steelhead - south- central California coast DPS	Threatened	None	S2
Piperia yadonii	Yadon's rein orchid	Endangered	None	S1
Plagiobothrys chorisianus var. chorisianus	Choris' popcornflower	None	None	S1
Rallus obsoletus obsoletus	California Ridgway's rail	Endangered	Endangered	S1
Rana draytonii	California red-legged frog	Threatened	None	S2, S3
Reithrodontomys megalotis distichlis	Salinas harvest mouse	None	None	S1
Riparia riparia	bank swallow	None	Threatened	S2
Sorex ornatus salarius	Monterey shrew	None	None	S1, S2
Spea hammondii	western spadefoot	None	None	S3
Spirinchus thaleichthys	longfin smelt	Candidate	Threatened	S1
Taricha torosa	Coast Range newt	None	None	S4
Trifolium buckwestiorum	Santa Cruz clover	None	None	S2
Trifolium hydrophilum	saline clover	None	None	S2
Tryonia imitator	mimic tryonia (=California brackishwater snail)	None	None	S2

The State Rank (S-rank) is a ranking methodology which is intended to reflect of the overall conditions and conservation status of an element over its state distribution to inform biodiversity conservation.

State Ranking Threat Designations

- **S1** = Less than 6 Element Occurrences (Eos) OR less than 1,000 individuals OR less than 2,000 acres S1.1 = very threatened
- S1.2 = threatened
- S1.3 = no current threats known
- **S2** = 6-20 EOs OR 1,000-3,000 individuals OR 2,000-10,000 acres S2.1 = very threatened
- S2.2 = threatened
- S2.3 = no current threats known
- **S3** = 21-100 EOs or 3,000-10,000 individuals OR 10,000-50,000 acres S3.1 = very threatened
- S3.2 = threatened
- S3.3 = no current threats known
- **S4** Apparently secure within California; this rank is clearly lower than S3 but factors exist to cause some concern; i.e. there is some threat, or somewhat narrow habitat. NO THREAT

Source: CNDDB 2021.

5. Air Quality:

The lower Salinas River watershed is in the North Central Coast Air Basin and the Monterey Bay Unified Air Pollution Control District monitors and reports on air quality in the basin. The air quality is assessed by comparison of monitoring data to federal and state government air quality standards and is assessed for the following parameters: ozone, carbon monoxide, nitrogen dioxide, sulfur dioxide, carbon monoxide, inhalable fine particulate matter (PM_{2.5}), inhalable particulate matter (PM₁₀), and lead (Monterey Bay Unified Air Pollution Control District, 2007, 2015). As of January 2015, air quality standards in North Central Coast air basin were attained for all pollutants except the state standards for ozone and inhalable particulate matter (PM₁₀); however, the North Central Coast air basin meets the national PM₁₀ particulate matter standard – see Table 5.

Table 5. North Central Coast air basin air quality attainment status. January 2015.

Pollutant	State Standards	National Standards
Ozone (O3)	Nonattainment	Attainment/Unclassified
Inhalable Particulates (PM10)	Nonattainment	Attainment
Fine Particulates (PM 2.5)	Attainment	Attainment/Unclassified
Carbon Monoxide (CO)	Attainment	Attainment/Unclassified
Nitrogen Dioxide (NO2)	Attainment	Attainment/Unclassified

Pollutant	State Standards	National Standards
Sulfur Dioxide (SO2)	Attainment	Attainment
Lead	Attainment	Attainment/Unclassified

6. Water Resources:

Water is a critical resource in the lower Salinas River watershed for irrigated agriculture, municipal use, and aquatic habitats. Groundwater is the sole source of municipal water and the primary source for agricultural irrigation in the watershed. In addition to groundwater, recycled wastewater, through the Castroville Seawater Intrusion Project, is used to irrigate approximately 12,000 acres of farmland near Castroville. The recycled water is pumped to farms from Monterey Regional Water Pollution Control Agency. In addition to recycled waters, growers receive water delivered from the Salinas Valley Water Project's rubber dam on the Salinas River near the City of Marina. The rubber dam seasonally stores water on the Salinas River that is delivered to farms using the Castroville Seawater Intrusion Project pipelines.

Groundwater aquifers in the lower Salinas River watershed are recharged in most part from infiltration of stream flows along the Salinas River along with some agricultural return flows and rainfall. Recharge is from sources in the Salinas River watershed and no water is imported from outside sources. The major tributaries and sources of recharge to the Salinas River are the undeveloped Arroyo Seco River watershed and the Nacimiento and San Antonio watersheds which have reservoirs. Reservoir releases are managed to optimize groundwater recharge, while sustaining aquatic habitats and critical species such as endangered steelhead in the Salinas River. Reservoir releases are managed by the Monterey Water Resource Agency, which also reports on groundwater extraction from the basins.

The lower Salinas River watershed overlies two major hydrologic subareas, the Pressure (180- and 400-foot aquifers) and the East Side aquifer. The Forebay and the Upper Valley hydrologic subareas are up valley from the project area but are hydrologically linked as part of the broader Salinas River Groundwater Basin and are the primary water producing units of the Salinas Watershed in Monterey County. Within the project area the City of Salinas is the largest municipal water user and in 2019 it used 17,382 acre-feet (MCWRA, 2021). The next largest municipal user is the Castroville, which used 767 acre-feet in 2019. The Pressure and East Side aquifers are in overdraft and it along with seawater intrusion account for loss of aquifer storage. Seawater intrusion into groundwater wells has been identified in the Castroville area since the 1930 and is attributed to over pumping of groundwater. Aggressive measures have been recommended in the watershed to protect water supplies (Brown and Caldwell, 2014). Seawater intrusion has been observed moving further inland from original investigations in the 1940s.

Table 6. Table of total groundwater extraction by hydrologic subarea and type of use in 2019

Subarea	Agricultural Pumping (acre- feet)	Urban Pumping (acre-feet)	Total Pumping (acre-feet)
Pressure	93,829	15,885	109,714
East Side	73,006	12,822	85,828
Total	166,835	28,707	195,542
Percent of Total	85%	15%	100%

Source: MCWRA Groundwater Extraction Summary Report 2019.

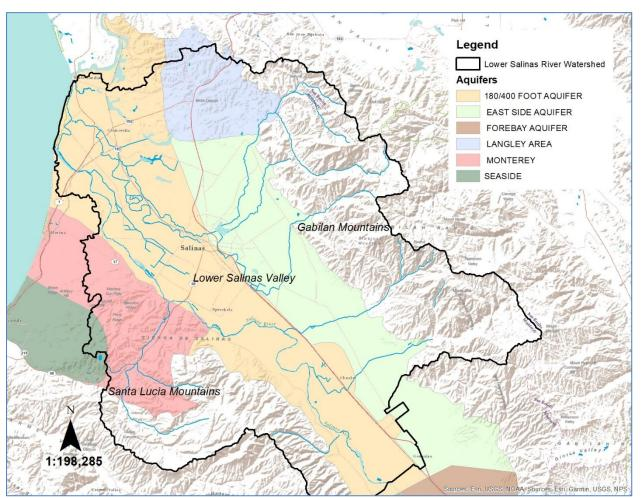


Figure 8. Map of groundwater aquifers in the lower Salinas River watershed. Source: DWR Bulletin 118.

7. Wastewater Treatment:

Monterey Regional Water Pollution Control Agency (MRWPCA) treats wastewater from communities in the southern Monterey Bay region at a centralized facility (refer to Figure 9). The communities of Salinas and Castroville area pump wastewater to the MRWPCA regional treatment plant. Farmlands in the lower watershed receive treated wastewater for irrigation. Wastewater is also discharged through an ocean outfall pipe to Monterey Bay.

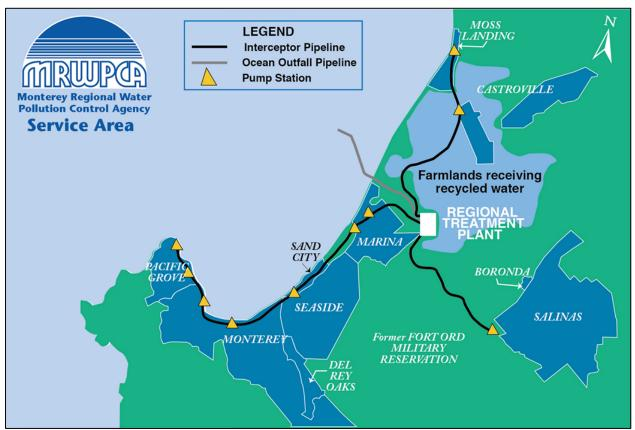


Figure 9. Map of areas served by MRWPCA, Source: MRWPCA

8. Flood Control/Drainage:

The lower Salinas River watershed drains to the ocean via two major streams, the Salinas River and the Salinas Reclamation Canal. The Salinas Reclamation Canal receives runoff out the three tributaries in the Gabilan Mountains including Gabilan Creek, Natividad Creek, and Alisal Creek. The Salinas River originates in many miles south in San Luis Obispo County. Three major tributaries drain to the Salinas River; the Nacimiento, San Antonio, and Arroyo Seco Rivers. The lower Salinas Valley floor is a broad alluvial plain with surface layers filled with sediments deposited from historic flooding. The valley floor has urban and agricultural development and is prone to flooding (MCWRA, 2015). Major flooding events occurred in 1983 during an El Niño period and again in 1995 when many homes and business in Castroville were damaged (refer to Figure 10).



Figure 10. Photos taken from the air of flooding in the lower Salinas River watershed after a large storm event, March 1995 (MCWRA, 2015).

Properties in the Salinas Reclamation Canal subwatershed are particularly susceptible to flooding. The Salinas Reclamation Canal is a major drainage artery for the City of Salinas and adjacent farms. It has been described by the Monterey County Water Resources Agency (MCWRA) as lacking sufficient hydrologic capacity to maintain watershed flood protection. The MCWRA maintains portions of the canal to optimize flow and free of debris and vegetation. MCWRA also operates drainage systems and pumps in areas such Blanco Drain and Merritt Lake that drain low lying historic lake beds for farming. MCWRA operates a series of tide gates in the lower part of the watershed to prevent inflows of high tides into the sloughs and channels and prevent flooding of farmland.

9. Transportation/Traffic:

The leading industry in Monterey County is agriculture, which is heavily dependent on the movement of products within and out of the county (MCRMA, 2007) The lower Salinas River watershed is the hub of agricultural production in the valley with many processing, cooling, packing, and transportation facilities for the region located in the City of Salinas. Tourism is the second largest industry in Monterey County and routes to major tourist attractions on the Monterey Peninsula are through the lower Salinas River watershed. The transportation system also functions to provide residents access to work, commercial services and centers, and recreational areas.

Major transportation system components in the lower Salinas River watershed include:

- <u>Regional Highways:</u> Four-lane U.S. Highway 101 is the major route north and south from the City of Salinas and it transects the project area. State Highway 183 connects the City of Salinas to Castroville. State Highway 1 crosses the northwestern edge of the watershed;
- Major County Roads: Blanco Road, River Road;

- Arterial and Local Roads: Boronda Road, Castroville Boulevard, Cooper Road, Espinosa Road, Jon Road;
- Regional Transit: Monterey-Salinas Transit service;
- Rail Services: Amtrak passenger service, Union Pacific freight; and
- Public Airport: Salinas Municipal Airport.

H. DESCRIPTION OF TMDL ALTERNATIVES

CEQA environmental analysis of the TMDL Project includes an analysis of potentially feasible alternatives that encompass actions within the jurisdiction of the Central Coast Water Board and implementing parties. During development of the TMDL Project, Central Coast Water Board staff considered several alternatives that are described below. The program alternatives considered are: a.) no action alternative, b.) sediment TMDL alternative, and c.) TMDLs on suspended sediment concentrations or total suspended solids.

a. No Action Alternative

The no action alternative compares the impacts of approving a proposed alternative and its components compared with the impacts of not approving a proposed alternative. Under the No Action Alternative, existing programs would be relied upon to address water quality impairments, but the Central Coast Water Board would not require standard TMDL components such as targets, TMDLs, allocations, implementation plans, time schedules, or monitoring. Existing efforts would continue to implement management practices and monitor water quality under existing programs, and it is likely that water quality would continue to improve. However, the efforts would not be directed towards the specific water quality impairments identified in the TMDL and progress towards meeting TMDL goals would not be monitored. This could leave designated beneficial uses of surface waters unprotected or unrestored for a longer period.

It is important to recognize that the no action alternative is inconsistent with federal law. The federal Clean Water Act requires states to establish lists of impaired waters and develop TMDLs (or alternative plans or actions) to restore those waters. Therefore, the failure to adopt and implement TMDLs for turbidity would be incompatible with statutory requirements.

b. Sediment TMDL Alternative

During the initial planning of this TMDL Project, staff considered development of a sediment TMDL to address turbidity water quality impairments. A sediment TMDL was considered as alternative because suspended sediment is a major component of turbidity and excessive sedimentation is apparent in stream channels in the lower watershed. Additionally, the Central Coast Water Board previously adopted and USEPA approved sediment TMDLs for the Pajaro River (2007) and one for the Morro Bay watershed (2004). These sediment TMDLs consider watershed erosion and sedimentation accelerated due anthropogenic watershed disturbances. The TMDLs for Pajaro project are based on modeling non-point sources of sediment broadly throughout the watershed. These methods are appropriate for non-point sources of sediment driven by rainfall; however,

water quality monitoring data indicates that in the lower Gabilan Creek watershed turbidity is a year-round water quality problem. In the Gabilan Creek watershed discharges of water from sources such as pumping and irrigation runoff contribute to turbidity throughout the year, regardless of rainfall. These types of discharge are not characterized in standard watershed erosion models. Setting TMDLs for turbidity and monitoring turbidity provides a direct indication of discharge and the TMDLs based on turbidity directly set levels for achieving targets and meeting water quality objectives. Therefore, setting levels based on turbidity was deemed more appropriate for controlling types of discharges occurring in the Gabilan Creek watershed.

c. TMDLs on Suspended Sediment Concentrations or Total Suspended Solids.

Since many TMDLs are based on concentrations of pollutants in water, staff considered establishing turbidity TMDLs in the Gabilan Creek watershed based on suspended sediment concentrations (SSC) in water or concentrations of total suspended solids (TSS). The SSC monitoring method is most appropriate for measuring concentrations of suspended sediment in natural waterbodies. SSC monitoring is the most accurate method to measure the entire mass of suspended sediment in a sample from the flow in open channels and is the method historically used by the USGS. TSS monitoring was developed for wastewater monitoring and is regularly used for stream samples. It is suitable for monitoring well-mixed very fine particles. Relationships between turbidity and TSS can be developed using site specific regression model and TSS could be a surrogate for turbidity and used for mass-based loading calculations and predictions to achieve turbidity targets.

SSC and TSS could be potential surrogates for turbidity because concentrations of suspended sediments can be correlated to turbidity. However, doing so would require extensive watershed specific monitoring of comparable turbidity and suspended sediment data. This would take additional time and cost to develop the TMDL and the results would then need comparisons to the turbidity targets and water quality objectives. TMDLs based on SSC or TSS would also be more costly and complicated to implement because they typically require laboratory analysis while turbidity can be measured in the field. Turbidity can be measured through a variety of inexpensive field measurements (cost savings compared to laboratory analysis for TSS or SCC) and provide more immediate feedback to implementing parties on compliance with allocations. This type of feedback could expedite the restoration of water quality in the watershed. SSC and TSS are also more expensive parameters for laboratory analysis than turbidity.

I. REASONABLY FORESEEABLE METHODS OF COMPLIANCE

This section summarizes the reasonably foreseeable methods of compliance that implementing programs would use to achieve turbidity TMDLs in the watershed. The foreseeable methods of compliance are summarized into the following categories:

1. Irrigated Agricultural Practices

- 2. Stormwater Management Practices
- 3. Regional Stormwater Management Practices
- 4. Grazing Management Practices
- 5. Roads and Highway Management Practices
- 6. Lift Station and Agricultural Drainage Pump Improvements

1. Irrigated Agricultural Practices

Owners and operators of irrigated agricultural land (growers) must comply with the General Waste Discharge Requirements for Discharges from Irrigated Lands (Order No. R3-2021-0040; the "Agricultural Order"). The Agricultural Order requires growers to implement sediment and erosion control management practices to protect water quality. Growers must report practices they implement in an annual compliance form that is submitted to the Central Coast Water Board.

Currently growers report management practices for over 300,000 irrigated agricultural acres on the central coast and the results are summarized in Table 7 (from Agricultural Order CEQA environmental impact report (Horizon, 2020)). Table 7Table 7 summarizes grower implementation of sediment and erosion control management practices, methods used by growers to assess the effectiveness of management practice implementation, and the level that growers adjust management practices implementation based on the assessments (outcomes).

The summary table indicates that sediment management practices are not implemented on the majority of acreage in the Central Coast Region. For example:

- Only 47% of the total reported acreage minimized presence of bare soil non-cropped areas;
- Only 58% of the total reported acreage planted cover crops; and
- Only 61% of the total reported acreage controlled concentrated drainage on roads by grading to reduce erosion or installing culverts, rolling dips, underground outlet pipe(s).
- Only 17% of the total reported acreage installed filter strips, vegetated treatment or other systems to remove sediment and other pollutants from runoff; and
- Only 23% of the total reported acreage installed sediment basin(s), pond(s), reservoir(s) or other sediment trapping structures to remove sediments from discharge.

Although around three quarters of the total acreage is inspected for sediment leaving fields during rain events, very few operations analyze the water quality of stormwater runoff or calculate sediment loading. However, growers farming around 50% of the total reported acreage have consulted with qualified professionals to assess practice implementation.

The assessment outcomes do not appear to result in improvements in sediment management practice implementation. For example:

 Only 30% of the total reported acreage increased soil coverage and reduced the amount of bare soil;

- Only 12% of the total reported acreage reduced turbidity or sediment load in irrigation runoff;
- Only 9% of the total reported acreage reduced in turbidity or sediment load in stormwater runoff; and
- Only 2% of the total reported acreage reduced turbidity or sediment load in surface receiving waters.

Table 7. Table of irrigated agricultural management practice implementation, effectiveness assessment methods, and outcomes of assessments for the Central Coast Region.

Management Practice / Monitoring Action (March 2018)	Total Irrigated Acres N: 314,814	Percent of Total Reporting
Implementation		
Avoided disturbance of soils adjacent to streams, creeks, and other surface water bodies.	213,046	66%
Minimized presence of bare soil non-cropped areas.	146,921	47%
Minimized presence of bare soil in cropped areas.	152,761	49%
Minimized tillage to protect soil structure and cover soil.	176,517	56%
Used soil amendments to protect soil structure.	186,553	59%
Planted cover crops.	182,278	58%
Aligned rows for proper drainage and to reduce erosion.	220,266	70%
Diverted runoff and concentration flows to grassed areas	53,338	17%
Controlled concentrated drainage on roads by grading to reduce erosion or installing culverts, rolling dips, underground outlet pipe(s).	193,205	61%
Installed filter strips, vegetated treatment or other systems to remove sediment and other pollutants from runoff.	53,976	17%
Installed sediment basin(s), pond(s), reservoir(s) or other sediment trapping structures to remove sediments from discharge.	72,957	23%
Applied Polyacrylamide (PAM) in irrigation water.	1,414	0%
Assessment		
Walked the perimeter of the property to verify erosion controls and that sediment doesn't leave the ranch/farm during irrigation events and/or storm events.	231,615	74%

Management Practice / Monitoring Action (March 2018)	Total Irrigated Acres N: 314,814	Percent of Total Reporting
Conducted laboratory analysis, field quick tests or used handheld meters to measure turbidity in irrigation runoff.	7,535	2%
Estimated sediment load in irrigation and/or stormwater runoff.	5,103	2%
Conducted laboratory analysis, field quick tests or used handheld meters to measure turbidity in stormwater runoff.	11,979	4%
Modeled or studied sediment load in surface water.	2,680	1%
Conducted photo monitoring before and after practice implementation.	11,202	4%
Consulted with a qualified professional to assess practice implementation (e.g., CCA, PCA, UCCE Specialist, NRCS, RCD, agronomist, or other).	156,480	50%
Outcome(s)		
Soil coverage increased and amount of bare soil reduced.	95,452	30%
Reduction in turbidity or sediment load in irrigation runoff.	37,804	12%
Reduction in turbidity or sediment load in stormwater runoff.	29,313	9%
Reduction in turbidity or sediment load in surface receiving water.	6,571	2%
Reduction in stormwater flow and/or volume.	40,509	13%
Water quality standards achieved.	25,495	8%

In addition to the management practices reported in the annual compliance forms, the Agricultural Order CEQA document identifies additional reasonably foreseeable management practices as determined from available literature. The following are identified as practices to retain sediment onsite:

- Reduce/eliminate irrigation discharge
- Reduce/eliminate stormwater discharge

- Treat irrigation discharge
- Plant cover crops; use them and manage them appropriately
- Rotate crops
- Manage irrigation, examples include:
 - Irrigation distribution uniformity
 - Reduce irrigation water applied
 - Use micro-irrigation
 - Maintain irrigation system; check for leaks and broken emitters, and fix/replace as needed
- Install buffer strip, vegetated filter strip, or swale
- Install constructed wetlands or other vegetated treatment system
- Minimize bare soil
- Limit movement of water to surface waters
- Minimize tillage
- Install and maintain sediment trapping measures
- Conservation tillage
- Conservation cover
- Critical area planting
- Mulching
- Contour farming
- Contour buffer strips
- Grassed waterway
- Terrace
- Maximize irrigation efficiency
- Avoid fall tillage
- Properly construct and maintain roads
- Out-slope roads

Based on the low level of sediment management practice implementation reported by growers in the annual compliance forms and the extent of turbidity pollution at agricultural monitoring sites in the watershed, it is reasonable to assume that a significant increase of sediment and erosion control management practice implementation is necessary to achieve the turbidity TMDLs.

2. Stormwater Management Practices

Municipal, construction, and industrial permittees are required to implement stormwater management practices to achieve TMDLs. The methods of compliance involve practices that reduce, slow, and/or collect stormwater runoff and improve the water quality of runoff. Methods of compliance include the following specific management practices:

- Bioretention
- Buffer Strips
- Filter Strips
- Vegetated Swales
- Straw Waddles

- Rain Gardens
- Green Roofs
- Detention Ponds
- Infiltration
- Low-Impact Development (LID)
- Vegetated Treatment Systems
- Media/Sand Filtration
- Local Infiltration Systems

3. Regional Stormwater Management

Stakeholders in the lower Salinas River watershed have developed a comprehensive regional stormwater resource management plan (Regional Plan) to improve stormwater. The Regional Plan is an integrated approach to be implemented by collaborating stormwater management agencies and stakeholders to optimize their stormwater planning and implementation efforts. The Regional Plan includes the following types of stormwater management projects:

- Constructing managed wetlands
- Restoring wetlands
- Armoring and vegetating stream channels
- Restoring riparian areas

4. Pump Stations and Agricultural Drainage Pumping

The discharge of high velocity water to creeks can cause bed sediment resuspension and is a source of turbidity in the watershed. Lift stations are operated in stream channels throughout the lower watershed for flood control. Many lift stations are old and potential sources of turbidity impairments. Replacing or updating existing lift stations is a potential method of compliance with TMDL allocations.

Agricultural drainage pumps that drain farm fields and discharge to streams are also common. Agricultural drain pumps may also need diffusers and armoring added to points of discharge to prevent channel erosion and to meet turbidity TMDL allocations and turbidity water quality objectives.

5. Grazing

Grazing livestock on rangeland in the watershed is a potential source of turbidity in the Gabilan Creek watershed and ranchers would implement management practices to reduce erosion and movement of sediment into streams. TMDL implementation includes practices to control animal grazing and movement to avoid or minimize discharges runoff of sediment to water bodies. Specific practices mentioned include:

- excluding animals from an area to protect, maintain, or improve the quantity and quality of riparian vegetation;
- constructing animal trails to provide movement of livestock through difficult or ecologically sensitive terrain;
- developing grazing and riparian area management plans; and

• installing linear barriers to exclude livestock or other domestic animals from riparian areas.

6. Roads and Highways

To achieve turbidity TMDL allocations management practices are necessary that reduce or improve the quality of road runoff. Additionally, practices are necessary to mitigate increased runoff from these impervious surfaces. Specific practices include:

- Paving or graveling unpaved roads;
- Dust and erosion controls on unpaved roads or trails; and
- Improved/expanded street sweeping.

J. CEQA CHECKLIST

The CEQA Checklist is a series of questions grouped by subject that identify different types of potential environmental impacts that a project may cause. CEQA analysis considers what are the existing conditions of the physical project site (baseline conditions). It then compares how much change will occur to the site if the project is implemented. Based on the CEQA Guidelines, the impact severity is rated on a scale of four impact levels: potentially significant impact, less than significant with mitigation incorporated, less than significant impact, or no impact.

1. Aesthetics

The level of impacts to aesthetics are evaluated based on the following questions posed under impact description in the matrix below, except as provided in Public Resources Code section 21099, will the project:

No.	Impact Description	Potentially Significant Impact	Less Than Significant With Mitigation Incorporated	Less Than Significant Impact	No Impact
A	Have a substantial adverse effect on a scenic vista?				No Impact
В	Substantially damage scenic resources, including, but not limited to, trees, rock outcroppings, and historic buildings within a state scenic highway?				No Impact
С	Substantially degrade the existing visual character or quality of public views of the site and its surroundings? (Public views are those that are experienced from publicly accessible vantage point). If the project is in an urbanized area, would the project conflict with applicable zoning and other regulations governing scenic quality?				No Impact
D	Create a new source of substantial light or glare which would adversely affect day or nighttime views in the area?				No Impact

2. Agriculture and Forestry Resources
The level of impacts to agriculture and forestry resources are evaluated based on the following questions posed under impact description in the matrix below as to whether the project will:

No.	Impact Description	Potentially Significant Impact	Less Than Significant With Mitigation Incorporated	Less Than Significant Impact	No Impact
A	Convert Prime Farmland, Unique Farmland or Farmland of Statewide Importance (Farmland), as shown on the maps prepared pursuant to the Farmland Mapping and Monitoring Program of the California Resources Agency, to non-agricultural use?	Potentially Significant Impact			
В	Conflict with existing zoning for agricultural use, or a Williamson Act contract?				No Impact
С	Conflict with existing zoning for, or cause rezoning of, forest land (as defined in Public Resources Code section 12220(g)), timberland (as defined by Public Resources Code section 4526), or timberland zoned Timberland Production (as defined by Government Code section 51104(g))?				No Impact
D	Result in the loss of forest land or conversion of forest land to non-forest use?				No Impact
E	Involve other changes in the existing environment which, due to their location or nature, could result in conversion of Farmland, to non-agricultural use or conversion of forest land to non-forest use?	Potentially Significant Impact			

3. Air Quality
The level of impacts to air quality are evaluated based on the following questions posed under impact description in the matrix below as to whether the project will:

No.	Impact Description	Potentially Significant Impact	Less Than Significant With	Less Than Significant Impact	No Impact
	Conflict with or obstruct implementation of the				No Impact
Α	applicable air quality plan?				impact
В	Result in a cumulatively considerable net increase of any criteria pollutant for which the project region is non-attainment under an applicable federal or state ambient air quality?				No Impact
С	Expose sensitive receptors to substantial pollutant concentrations?			Less Than Significant Impact	
D	Result in other emissions (such as those leading to odors) adversely affecting a substantial number of people?				No Impact

4. Biological Resources

The level of impacts to biological resources are evaluated based on the following questions posed under impact description in the matrix below as to whether the project will:

WIII.	T		Г		
No.	Impact Description	Potentially Significant Impact	Less Than Significant With Mitigation Incorporated	Less Than Significant Impact	No Impact
Α	Have a substantial adverse effect, either directly or through habitat modifications, on any species identified as a candidate, sensitive, or special status species in local or regional plans, policies, or regulations, or by the California Department of Fish and Wildlife or U.S. Fish and Wildlife Service?		Less Than Significant With Mitigation Incorporated		
В	Have a substantial adverse effect on any riparian habitat or other sensitive natural community identified in local or regional plans, policies, regulations or by the California Department of Fish and Wildlife or U.S. Fish and Wildlife Service?			Less Than Significant Impact	
С	Have a substantial adverse effect on state or federally protected wetlands (including, but not limited to, marsh, vernal pool, coastal, etc.) through direct removal, filling, hydrological interruption, or other means?			Less Than Significant Impact	
D	Interfere substantially with the movement of any native resident or migratory fish or wildlife species or with established native resident or migratory wildlife corridors, or impede the use of native wildlife nursery sites?		Less Than Significant With Mitigation Incorporated		

No.	Impact Description	Potentially Significant Impact	Less Than Significant With Mitigation Incorporated	Less Than Significant Impact	No Impact
E	Conflict with any local policies or ordinances protecting biological resources, such as a tree preservation policy or ordinance?	Шраос	moorporatoa	Прасс	No Impact
F	Conflict with the provisions of an adopted Habitat Conservation Plan, Natural Community Conservation Plan, or other approved local, regional, or state habitat conservation plan?				No Impact

5. Cultural Resources

The level of impacts to cultural resources are evaluated based on the following questions

posed under impact description in the matrix below as to whether the project will:

No.	Impact Description	Potentially Significant Impact	Less Than Significant With Mitigation Incorporated	Less Than Significant Impact	No Impact
A	Cause a substantial adverse change in the significance of a historical resource pursuant to section 15064.5?		Less Than Significant With Mitigation Incorporated		•
В	Cause a substantial adverse change in the significance of an archaeological resource pursuant to section 15064.5?		Less Than Significant With Mitigation Incorporated		
С	Disturb any human remains, including those interred outside of dedicated cemeteries?				No Impact

6. Energy

The level of impacts to energy are evaluated based on the following questions posed

under impact description in the matrix below as to whether the project will:

No.	Impact Description	Potentially Significant Impact	Less Than Significant With Mitigation Incorporated	Less Than Significant Impact	No Impact
A	Result in potentially significant environmental impact due to wasteful, inefficient, or unnecessary consumption of energy resources, during project construction or operation?			Less Than Significant Impact	
В	Conflict with or obstruct a state or local plan for renewable energy or energy efficiency?			Less Than Significant Impact	

7. Geology and Soils
The level of impacts to geology and soils are evaluated based on the following questions posed under impact description in the matrix below as to whether the project will:

poseu	under impact description in the ma	TILLY DEIOW as		project will.	
			Less Than		
		.	Significant		
		Potentially	With	Less Than	
		Significant	Mitigation	Significant	No
No.	Impact Description	Impact	Incorporated	Impact	Impact
	Directly or indirectly cause				
	potential substantial adverse				
	effects, including the risk of				
	loss, injury or death involving				
	rupture of known earthquake				
	fault, as delineated on the most recent Alquist-Priolo				
	Earthquake Fault Zoning Map,				No
	issued by the State Geologist				Impact
	for the area or based on other				
	substantial evidence of a known				
	fault? Refer to Division of Mines				
	and Geology Special				
Α	Publication 42.				
	Directly or indirectly cause				
	potential substantial adverse				
	effects, including the risk of				No
	loss, injury or death involving				Impact
В	strong seismic ground shaking?				
	Directly or indirectly cause				
	potential substantial adverse				
	effects, including the risk of				No
	loss, injury or death involving				Impact
	seismic-related ground failure,				
С	including liquefaction?				
	Directly or indirectly cause				
	potential substantial adverse				No
	effects, including the risk of				Impact
D	loss, injury or death involving landslides?				
	Result in substantial soil				No
E	erosion or the loss of topsoil?				Impact
	orcolori or the loss of topsoil:				πηρασι

No.	Impact Description	Potentially Significant Impact	Less Than Significant With Mitigation Incorporated	Less Than Significant Impact	No Impact
F	Be located on a geologic unit or soil that is unstable, or that would become unstable as a result of the project, and potentially result in on- or offsite landslide, lateral spreading, subsidence, liquefaction, or collapse?				No Impact
G	Be located on expansive soil, as defined in Table 18-1-B of the Uniform Building Code (1994), creating substantial direct or indirect risks to life or property?				No Impact
Н	Have soils incapable of adequately supporting the use of septic tanks or alternative wastewater disposal systems where sewers are not available for the disposal of wastewater?				No Impact
1	Directly or indirectly destroy a unique paleontological resource or site or unique geologic feature?				No Impact

8. Greenhouse Gas Emissions

The level of impacts to greenhouse gas emissions are evaluated based on the following questions posed under impact description in the matrix below as to whether the project will:

			Less Than Significant		
		Potentially	With	Less Than	
		Significant	Mitigation	Significant	No
No.	Impact Description	Impact	Incorporated	Impact	Impact
	Generate greenhouse gas emissions, either directly or indirectly, that may have a significant impact on the			Less Than Significant Impact	
Α	environment?				

No.	Impact Description	Potentially Significant Impact	Less Than Significant With Mitigation Incorporated	Less Than Significant Impact	No Impact
В	Conflict with an applicable plan, policy or regulation adopted for the purpose of reducing the emissions of greenhouse gases?	,	•	,	No Impact

9. Hazards and Hazardous Materials

The level of impacts to hazards and hazardous materials are evaluated based on the following questions posed under impact description in the matrix below as to whether the project will:

projec	t WIII.		T		
No.	Impact Description	Potentially Significant Impact	Less Than Significant With Mitigation Incorporated	Less Than Significant Impact	No Impact
A	Create a significant hazard to the public or the environment through the routine transport, use, or disposal of hazardous materials?				No Impact
В	Create a significant hazard to the public or the environment through reasonably foreseeable upset and accident conditions involving the release of hazardous materials into the environment?				No Impact
С	Emit hazardous emissions or handle hazardous or acutely hazardous materials, substances, or waste within one-quarter mile of an existing or proposed school?				No Impact
D	Be located on a site which is included on a list of hazardous materials sites compiled pursuant to Government Code section 65962.5 and, as a result, would it create a significant hazard to the public or the environment?				No Impact
E	For a project located within an airport land use plan or, where such a plan has not been adopted, within two miles of a public airport or public use airport, would the project result in a safety hazard or excessive noise for people residing or working in the project area?				No Impact

No.	Impact Description	Potentially Significant Impact	Less Than Significant With Mitigation Incorporated	Less Than Significant Impact	No Impact
F	Impair implementation of or physically interfere with an adopted emergency response plan or emergency evacuation plan?				No Impact
G	Expose people or structures, either directly or indirectly, to a significant risk of loss, injury or death involving wildland fires?				No Impact

10.Hydrology and Water Quality
The level of impacts to hydrology and water quality are evaluated based on the following questions posed under impact description in the matrix below as to whether the project will:

WIII.	1		I	T	1
			Less Than		
			Significant		
		Potentially	With	Less Than	
		Significant	Mitigation	Significant	No
No.	Impact Description	Impact	Incorporated	Impact	Impact
	Violate any water quality				
	standards or waste discharge				No
	requirements or otherwise				Impact
_	substantially degrade surface or				'
Α	ground water quality?				
	Substantially decrease				
	groundwater supplies or				
	interfere substantially with				No
	groundwater recharge such that the project may impede				Impact
В	sustainable groundwater management of the basin?				
	Substantially alter the existing				
	drainage pattern of the site or				
	area, including through the				
	alteration of the course of a				
	stream or river or through the				No
	addition of impervious surfaces,				Impact
	in a manner which would result				
	in a substantial erosion or				
С	siltation on- or off-site?				
	Substantially alter the existing				
	drainage pattern of the site or				
	area, including through the				
	alteration of the course of a				
	stream or river or through the				No
	addition of impervious surfaces,				
	in a manner which would				Impact
	substantially increase the rate				
	or amount of surface runoff in a				
	manner which would result in				
D	flooding on- or offsite?				

			Less Than		
		Potentially	Significant With	Less Than	
		Significant	Mitigation	Significant	No
No.	Impact Description	Impact	Incorporated	Impact	Impact
	Substantially alter the existing				
	drainage pattern of the site or				
	area, including through the				
	alteration of the course of a stream or river or through the				
	addition of impervious surfaces,				
	in a manner which would create				No
	or contribute runoff water which				Impact
	would exceed the capacity of				
	existing or planned stormwater				
	drainage systems or provide				
_	substantial additional sources				
E	of polluted runoff? Substantially alter the existing				
	drainage pattern of the site or				
	area, including through the		Less Than		
	alteration of the course of a		Significant With		
	stream or river or through the		Mitigation		
	addition of impervious surfaces,		Incorporate		
_	in a manner which would		missips ats		
F	impede or redirect flood flows? In flood hazard, tsunami, or				
	seiche zones, risk release of				No
	pollutants due to project				Impact
G	inundation?				
	Conflict with or obstruct				
	implementation of a water				No
	quality control plan or				Impact
1	sustainable groundwater				
Н	management plan?				

11.Land Use and PlanningThe level of impacts to land use and planning are evaluated based on the following questions posed under impact description in the matrix below as to whether the project will:

No	Impact Description	Potentially Significant		Less Than Significant	No
No.	Impact Description	Impact	Incorporated	Impact	Impact
	Physically divide an established				No
Α	community?				Impact
В	Cause a significant environmental impact due to a conflict with any land use plan, policy, or regulation adopted for the purpose of avoiding or mitigating an environmental effect?				No Impact

12.Mineral Resource

The level of impacts to mineral resources are evaluated based on the following questions

posed under impact description in the matrix below as to whether the project will:

			Less Than Significant		
		Potentially	With	Less Than	
		Significant	Mitigation	Significant	No
No.	Impact Description	Impact	Incorporated	Impact	Impact
	Result in the loss of availability				
	of a known mineral resource				No
	that would be a value to the				Impact
	region and the residents of the				impact
Α	state?				
	Result in the loss of availability				
	of a locally important mineral				
	resource recovery site				No
	delineated on a local general				Impact
	plan, specific plan or other land				
В	use plan?				

13.Noise

The level of impacts to noise are evaluated based on the following questions posed under

impact description in the matrix below as to whether the project will:

			Less Than Significant		
		Potentially	With	Less Than	
		Significant	Mitigation	Significant	No
No.	Impact Description	Impact	Incorporated	Impact	Impact
	Generate a substantial				
	temporary or permanent				
	increase in ambient noise levels				
	in the vicinity of the project in			Less Than	
	excess of standards			Significant	
	established in the local general			Impact	
	plan or noise ordinance, or				
	applicable standards of other				
Α	agencies?				
	-		Less Than		
	Generate excessive		Significant		
	groundborne vibration or		With		
	groundborne noise levels?		Mitigation		
В			Incorporated		

No.	Impact Description	Potentially Significant Impact	Less Than Significant With Mitigation Incorporated	Less Than Significant Impact	No Impact
С	For a project located within the vicinity of a private airstrip or an airport land use plan or, where such a plan has not been adopted, within two miles of a public airport or public use airport, would the project expose people residing or working in the project area to excessive noise levels?			Less Than Significant Impact	

14.Population and Housing

The level of impacts to population and housing are evaluated based on the following questions posed under impact description in the matrix below as to whether the project will:

No.	Impact Description	Potentially Significant Impact	Less Than Significant With Mitigation Incorporated	Less Than Significant Impact	No Impact
A	Induce substantial unplanned population growth in an area, either directly (for example, by proposing new homes and businesses) or indirectly (for example, through extension of roads or other infrastructure)?		nico por acco		No Impact
В	Displace substantial numbers of existing people or housing, necessitating the construction of replacement housing elsewhere?				No Impact

15. Public Services

The level of impacts to public services are evaluated based on the following questions posed under impact description in the matrix below as to whether the project will result in substantial adverse physical impacts associated with the provision of new or physically altered governmental facilities, need for new or physically altered governmental facilities, the construction of which could cause significant environmental impacts, in order to maintain acceptable service ratios, response times, or other performance objectives for any of the following public services:

			Less Than Significant		
		Potentially	With	Less Than	
		Significant	Mitigation	Significant	No
No.	Impact Description	Impact	Incorporated	Impact	Impact
	Fire protection?				No
Α	File protection?				Impact
	Police protection?				No
В	Police protection?				Impact
	Schools?				No
С	Schools?				Impact
	Parks?				No
D	rains!				Impact
	Other public facilities?				No
E	Other public facilities?				Impact

16.Recreation

The level of impacts to recreation are evaluated based on the following questions posed

under impact description in the matrix below as to whether the project will:

No.	Impact Description	Potentially Significant Impact	Less Than Significant With Mitigation Incorporated	Less Than Significant Impact	No Impact
A	Increase the use of existing neighborhood and regional parks or other recreational facilities such that substantial physical deterioration of the facility would occur or be accelerated?				No Impact
В	Does the project include recreational facilities or require the construction or expansion of recreational facilities which might have an adverse physical effect on the environment?				No Impact

17. Transportation

The level of impacts to transportation are evaluated based on the following questions posed under impact description in the matrix below as to whether the project will:

			Less Than		
			Significant	Less	
		Potentially	With	Than	
		Significant	Mitigation	Significant	No
No.	Impact Description	Impact	Incorporated	Impact	Impact
	Conflict with a program, plan,				
	ordinance or policy addressing				No
	the circulation system, including				
	transit, roadway, bicycle and				Impact
Α	pedestrian facilities?				
	Conflict or be inconsistent with				No
	CEQA Guidelines section				
В	15064.3, subdivision (b)?				Impact
	Substantially increase hazards				
	due to a geometric design				
	feature (e.g., sharp curves or				No
	dangerous intersections) or				Impact
	incompatible uses (e.g., farm				
С	equipment)?				

			Less Than		
			Significant	Less	
		Potentially	With	Than	
		Significant	Mitigation	Significant	No
No.	Impact Description	Impact	Incorporated	Impact	Impact
	Result in inadequate				No
D	emergency access?				Impact

18. Tribal Cultural Resources

The level of impacts to tribal cultural resources are evaluated based on the following questions posed under impact description in the matrix below as to whether the project will cause a substantial adverse change in the significance of a tribal cultural resource, defined in Public Resources Code section 21074 as either a site, feature, place, cultural landscape that is geographically defined in terms of the size and scope of the landscape, sacred place, or object with cultural value to a California Native American tribe, and that is:

place,	or object with cultural value to a C	allionna mati	ve American u	ibe, and mai	15.
		Potentially Significant	Less Than Significant With Mitigation	Less Than Significant	No
No.	Impact Description	Impact	Incorporated	Impact	Impact
A	Listed or eligible for listing in the California Register of Historical Resources, or in a local register of historical resources as defined in Public Resources Code section 5020.1(k)?	•	·	•	No Impact
В	A resource determined by the lead agency, in its discretion and supported by substantial evidence, to be significant pursuant to criteria set forth in subdivision (c) of Public Resources Code section 5024.1? In applying the criteria set forth in subdivision (c) of Public Resource Code section 5024.1, the lead agency shall consider the significance of the resource to a California Native American tribe.		Less Than Significant With Mitigation Incorporated		

19.Utilities and Service Systems
The level of impacts to utilities and service systems are evaluated based on the following questions posed under impact description in the matrix below as to whether the project will

questi					
No.	Impact Description	Potentially Significant Impact	Less Than Significant With Mitigation Incorporated	Less Than Significant Impact	No Impact
A	Require or result in the relocation or construction of new or expanded water, wastewater treatment or storm water drainage, electric power, natural gas, or telecommunications facilities, the construction or relocation of which could cause significant environmental effects?		Less Than Significant With Mitigation Incorporated		
В	Have sufficient water supplies available to serve the project and reasonably foreseeable future development during normal, dry and multiple dry years?				No Impact
С	Result in a determination by the wastewater treatment provider, which serves or may serve the project that it has adequate capacity to serve the project's projected demand in addition to the provider's existing commitments?				No Impact
D	Generate solid waste in excess of state or local standards, or in excess of the capacity of local infrastructure, or otherwise impair the attainment of solid waste reduction goals?				No Impact
E	Comply with federal, state, and local management and reduction statutes and regulations related to solid waste?				No Impact

20.Wildfire

The level of impacts to wildfire are evaluated based on the following questions posed under impact description in the matrix below as to whether the project is located in or near state responsibility areas or lands classified as very high fire hazard severity zones will the project:

			Less Than		
			Significant	Less	
		Potentially	With	Than	
		Significant	Mitigation	Significant	No
No.	Impact Description	Impact	Incorporated	Impact	Impact
	Substantially impair an adopted	•	'	•	•
	emergency response plan or				No
Α	emergency evacuation plan?				Impact
	Due to slope, prevailing winds,				
	and other factors, exacerbate				
	wildfire risks, and thereby				No
	expose project occupants to				Impact
	pollutant concentrations from a				mpaot
	wildfire or the uncontrolled				
В	spread of a wildfire?				
	Require the installation or				
	maintenance of associated				
	infrastructure (such as roads,				
	fuel breaks, emergency water				No
	sources, power lines or other utilities) that may exacerbate				Impact
	fire risk or that may result in				
	temporary or ongoing impacts				
С	to the environment?				
	Expose people or structures to				
	significant risks, including				
	downslope or downstream				No
	flooding or landslides, as a				
	result of runoff, post-fire slope				Impact
	instability, or drainage				
D	changes?				

21.Mandatory Findings of SignificanceThe level of impacts to mandatory findings of significance are evaluated based on the following questions posed under impact description in the matrix below as to whether the project will:

	WIII.		T	ı	
No	Impact Description	Potentially Significant	Less Than Significant With Mitigation	Less Than Significant	No
No.	Impact Description	Impact	Incorporated	Impact	Impact
Α	Does the project have the potential to substantially degrade the quality of the environment, substantially reduce the habitat of a fish or wildlife species, cause a fish or wildlife population to drop below self-sustaining levels, threaten to eliminate a plant or animal community, substantially reduce the number or restrict the range of a rare or endangered plant or animal or eliminate important examples of the major periods of California history or prehistory?				No Impact
В	Does the project have impacts that are individually limited, but cumulatively considerable? ("Cumulatively considerable" means that the incremental effects of a project are considerable when viewed in connection with the effects of past projects, the effects of other current projects, and the effects of probable future projects.)?	Potentially Significant Impact			
C	Does the project have environmental effects which will cause substantial adverse effects on human beings, either directly or indirectly?				No Impact

L. ENVIRONMENTAL CHECKLIST DISCUSSION

The Environmental Substitute Document must include an analysis of the reasonably foreseeable environmental impacts of the methods of compliance/management practices, and the reasonably foreseeable mitigation measures relating to those impacts.

A significant effect on the environment is defined in regulation (Cal. Code Regs., tit. 14 (CEQA Guidelines), section 15382) as:

a substantial, or potentially substantial, adverse change in any of the physical conditions within the area affected by the project, including land, air, water, minerals, flora, fauna, ambient noise, and objects of historic or aesthetic significance. A social or economic change by itself shall not be considered a significant effect on the environment. A social or economic change related to a physical change may be considered in determining whether the physical change is significant.

Also noteworthy, CEQA Guidelines section 15064(b) states that:

The determination of whether a project may have a significant effect on the environment calls for careful judgment on the part of the public agency involved, based to the extent possible on scientific and factual data. An ironclad definition of significant effect is not always possible because the significance of an activity may vary with the setting. For example, an activity which may not be significant in an urban area may be significant in a rural area.

The following includes Central Coast Water Board staff's environmental evaluation discussion on the basis of the CEQA Environmental Checklist presented previously in Section CEQA checklistJ.

This section provides detailed discussions on the items listed in the environmental checklist above.

1. Aesthetics Discussion

Will the project:

1A. Have any substantial adverse effect on a scenic vista?

Impact: No impact.

Discussion: None of the reasonably foreseeable management practices identified in Section **0**of this report are expected to have an adverse impact on a scenic vista. None of them would either block a scenic vista or substantially degrade a scenic vista.

1B. Substantially damage scenic resources, including, but not limited to, trees, rock outcroppings, and historic buildings within a state scenic highway?

Impact. No impact.

Discussion: There are several scenic highways in the lower Salinas River watershed, Highway 68 and Highway 156 (refer to Figure 11). These highways have views of farms and drainages that could implement management practices for the TMDL. The types of management practices that could be implemented are consistent with existing agricultural and drainage management practices and would not be a substantial change in scenic resources.

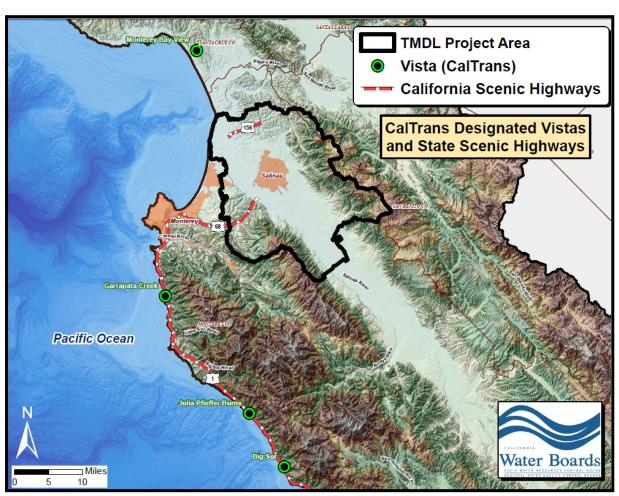


Figure 11. Map of State scenic highways and scenic vistas in the lower Salinas River watershed.

1C. Substantially degrade the existing visual character or quality of public views of the site and its surroundings? (Public views are those that are experienced from publicly accessible vantage point). If the project is in an urbanized area, would the project conflict with applicable zoning and other regulations governing scenic quality?

Impact. No impact.

Discussion: Public areas have views of farms and drainages that could implement management practices for the TMDL. The types of practices potentially implemented for the TMDL are consistent with existing agricultural practices and should not impact aesthetic resources.

1D. Create a new source of substantial light or glare which would adversely affect day or nighttime views in the area?

Impact. No impact.

Discussion: Reasonably foreseeable management practices identified in Section I of this report are of a nature such that they would not create new sources of substantial light or glare which adversely affect day or nighttime views in the TMDL area.

2. Agriculture and Forestry Resources Discussion.

Will the project:

2A. Convert Prime Farmland, Unique Farmland or Farmland of Statewide Importance (Farmland), as shown on the maps prepared pursuant to the Farmland Mapping and Monitoring Program of the California Resources Agency, to non-agricultural use?

Impact: Potentially significant impact.

Discussion: The proposed TMDL does not propose or require any person to take agricultural lands out of production. Rather, the proposed TMDL relies on implementation requirements defined in the Agricultural Order, which is an existing regulatory program adopted by the Central Coast Water Board. The Agricultural Order requires growers to comply with the Water Code and the Basin Plan by implementing management practices to reduce or eliminate discharges of pollutants into surface and groundwater to the extent that water quality objectives are achieved, and beneficial uses protected.

Staff concludes that there could be potentially significant impacts to agricultural lands from the loss of productive farmland. Agricultural management practices to meet the TMDL could be constructed on existing farmland, which could result in growers taking land out of production. Some practices that could impact farmland include the construction of sediment basins and vegetative filter strips. In addition to the agricultural management practices impacting farmland, regional stormwater treatment systems could remove farmland for large treatment basins and wetlands. The TMDL identifies several regional stormwater treatment projects that would help achieve TMDLs and some of these projects are proposed in areas currently under agricultural production.

2B. Conflict with existing zoning for agricultural use, or a Williamson Act contract?

Impact: No impact.

Discussion: None of the reasonably foreseeable non-structural or structural management practices identified in Section I of this report would be expected to conflict with existing zoning for agricultural uses or a Williamson Act contract. Agricultural management practices are consistent with agricultural zoning and would not change the land use designation.

2C. Conflict with existing zoning for, or cause rezoning of, forest land (as defined in Public Resources Code section 12220(g)), timberland (as defined by Public Resources Code section 4526), or timberland zoned Timberland Production (as defined by Government Code section 51104(g))?

Impact. No impact.

Discussion: None of the reasonably foreseeable methods of compliance would be expected to conflict with existing zoning or cause rezoning.

2D. Result in the loss of forest land or conversion of forest land to nonforest use?

Impact. No impact.

Discussion: None of the reasonably foreseeable methods of compliance would be expected to result in the loss of forest land or conversion of forest land to non-forest use.

2E. Involve other changes in the existing environment which, due to their location or nature, could result in conversion of Farmland, to non-agricultural use or conversion of forest land to non-forest use?

Impact. No impact.

Discussion: None of the reasonably foreseeable methods of compliance would be expected to cause changes in the environment, which would result in the conversion of farmland to non-agricultural use or conversion of forest land to non-forest use. The reasonably foreseeable methods of compliance are common agricultural practices, and many have been adopted by the NRCS for agricultural use with the goal of protecting agricultural soil resources.

3. Air Quality Discussion

Will the project:

- 3A. Conflict with or obstruct implementation of the applicable air quality plan?
- 3B. Result in a cumulatively considerable net increase of any criteria pollutant for which the project region is non-attainment under an applicable federal or state ambient air quality?

Impact. No impacts for either of the two above questions on impacts to air quality.

Discussion: None of the reasonably foreseeable management practices identified in Section I would be expected to result in any conflicts with or obstruction to the implementation of an applicable air quality plan. The implementation measures do not result in changes in traffic that could cause an increase in emission, therefore the TMDL is consistent with plans such as the Air Quality Management Plan (MBUAPCD, 2017) The Air Quality Management Plan is the County's plan to attain the state ozone standard and the plan accounts for construction and agricultural emissions, such as would be generated by implementing the TMDL.

3C. Expose sensitive receptors to substantial pollutant concentrations?

Impact: Less than significant impact.

Discussion: Construction of structural management practices could potentially expose sensitive receptors such as schools, residences, apartments, and hospitals to temporary increased levels of fine particulate matter. In the lower Salinas River watershed, urban areas are in close proximity to irrigated agricultural land uses and drainage channels that may be subject to excavation and grading for the construction of structural management practices identified in Section I of this report.

Standard dust control construction management practices would address fine particulate pollutions from soil disturbance activities such as grading and excavating basins or tilling for vegetation plantings. For most construction projects in Monterey County and within the City of Salinas, grading ordinances require standard dust control measures.

3D. Result in other emissions (such as those leading to odors) adversely affecting a substantial number of people?

Impact: No impact.

Discussion: Reasonably foreseeable management practices identified in Section I of this report should not generate odors affecting a substantial number of people.

4. Biological Resources Discussion

Will the project:

4A. Have a substantial adverse effect, either directly or through habitat modifications, on any species identified as a candidate, sensitive, or special status species in local or regional plans, policies, or regulations, or by the California Department of Fish and Wildlife or U.S. Fish and Wildlife Service?

Impact. Less than significant with mitigation incorporation.

Discussion: Reasonably foreseeable management practices identified in Section **0**of this report could have potentially significant impacts on special status species. Impacts to identified species could occur when installing structural management practices that involve significant earth-moving or land disturbance. Staff queried digital map files available from the California Natural Diversity Database (refer to Table 1) and identified 65 rare, sensitive, threatened or endangered species in the TMDL Project area. Because potential implementation sites are in and along riparian and aquatic areas, these habitats for endangered California red-legged frog, *Rana draytonii*; tidewater goby, *Eucyclogobius newberryi*; and steelhead trout, *Oncorhynchus mykiss* are of special concern.

In areas where sensitive species are located, the California Department of Fish and Wildlife, National Marine Fisheries Service, and the U.S. Fish and Wildlife Service should be consulted prior to implementation. It is anticipated that in most cases installation of structural compliance measures would be of relatively small scale and any impacts could be avoided by adjusting the timing and/or location of the compliance measures to take into account rare, sensitive, threatened or endangered species or their habitats. Additionally, it may be necessary to monitor sites during construction for the presence of species of concern.

Staff concludes that there are potentially significant impacts from implementation of the TMDL but notes that there are mitigation measures available to reduce the potentially significant environmental impacts. Implementation of these mitigation measures are within the jurisdiction of the responsible parties listed in this TMDL. (Cal. Code Regs., tit. 14, section 15091(a)(2).) These parties have the ability to implement these mitigation measures, can and should implement these mitigation measures, and are required under CEQA to implement mitigation measures unless mitigation measures are deemed infeasible through specific considerations. (Cal. Code Regs., tit. 14, section 15091(a)(3).)

4B. Have a substantial adverse effect on any riparian habitat or other sensitive natural community identified in local or regional plans, policies, regulations or by the California Department of Fish and Wildlife or U.S. Fish and Wildlife Service?

Impact: Less than significant impact.

Discussion: Substantial adverse effects on any riparian habitat or other sensitive natural community are not anticipated. The management practices identified in Section I of this report promote the protection of riparian areas and are expected to be a net benefit to these sensitive communities. None of the reasonably foreseeable compliance methods would have the potential to adversely affect any riparian habitat or other sensitive natural community of plants identified in local or regional plans, policies, regulations, or by the California Department of Fish and Wildlife or U.S. Fish and Wildlife Service.

4C. Have a substantial adverse effect on state or federally protected wetlands (including, but not limited to, marsh, vernal pool, coastal, etc.) through direct removal, filling, hydrological interruption, or other means?

Impact: Less than significant impact.

Discussion: The management practices identified in Section **0**of this report are not anticipated to have a substantial adverse impact on state or federally protected wetlands. The compliance methods identified would promote the protection of existing wetlands and the construction of new, engineered wetlands to protect water quality. The application of compliance measures in federally protected wetland areas would not be allowed if doing so would affect the beneficial uses associated with that wetland. Activities in federally protected wetlands require the responsible party to obtain a federal Clean Water Act 404 permit. The federal permit must include compliance measures that ensure that all water quality objectives for the wetland are protected.

4D. Interfere substantially with the movement of any native resident or migratory fish or wildlife species or with established native resident or migratory wildlife corridors, or impede the use of native wildlife nursery sites?

Impact. Less than significant impact

Discussion: Management practices identified in Section **0**of this report could involve construction within stream channels and riparian corridors and interfere with movement of migratory fish or wildlife species or with native resident or migratory wildlife species. However potential impacts would be mitigated by measures such as preconstruction surveys, timing work to avoid migration periods, and biological monitoring during construction. Overall, the TMDL has long term benefits to sensitive species because many

of the manage practices are designed for riparian and wetland protection, restoration, and enhancement, which would enhance native resident populations and wildlife corridors.

4E. Conflict with any local policies or ordinances protecting biological resources, such as a tree preservation policy or ordinance?

Impact: No impact.

Discussion: None of the reasonably foreseeable non-structural or structural compliance methods identified in Section **0**of this report would be expected to conflict with ordinances protecting biological resources, such as a tree preservation policy or ordinance.

4F. Conflict with the provisions of an adopted Habitat Conservation Plan, Natural Community Conservation Plan, or other approved local, regional, or state habitat conservation plan?

Impact: No impact.

Discussion: Based on available data there are no adopted Habitat Conservation Plans (HCPs) or Natural Community Conservation Plans (NCCPs) currently located in the TMDL Project area; therefore, there are no impacts to HCPs or NCCPs. The watershed is located within a steelhead recovery planning area; however, the goals of the TMDL are consistent with steelhead recovery goals (NMFS, 2013).

5. Cultural Resources Discussion

Will the project:

5A. Cause a substantial adverse change in the significance of a historical resource pursuant to section 15064.5?

Impact: Less than significant with mitigation incorporated.

Discussion: Implementation of most management practices is not expected to cause a substantial adverse change in the significance of a historical resources in the project area as defined in CEQA regulations. Non-structural management practices do not involve land-disturbance or physical effects, which could impact historical resources. Similarly, staff concludes it is unlikely that implementation of structural management practices would result in a substantial adverse change in the significance of a historical resource. Most structural management practices do not involve substantial or large-scale disturbance to land which has not been disturbed previously (e.g., irrigated cropland or urban stormwater conveyance structures). If the installation of any structural management practices involves large scale excavation or land-disturbance activities, a cultural resources investigation should be conducted beforehand. The cultural resources investigation should include, at a minimum, a records search for previously identified cultural resources and previously conducted cultural resources investigations of the project parcel and vicinity. As an additional mitigation measure during construction, onsite monitoring by a cultural resource specialist should occur.

Figure 12 depicts the existing known historical resources in the TMDL Project area, which number approximately two dozen sites. Notable historic resources in the TMDL Project area include the Site of the Battle of Natividad near Salinas and the Jose Eusebio Boronda Adobe Casa in Boronda (Monterey County 2007 General Plan).

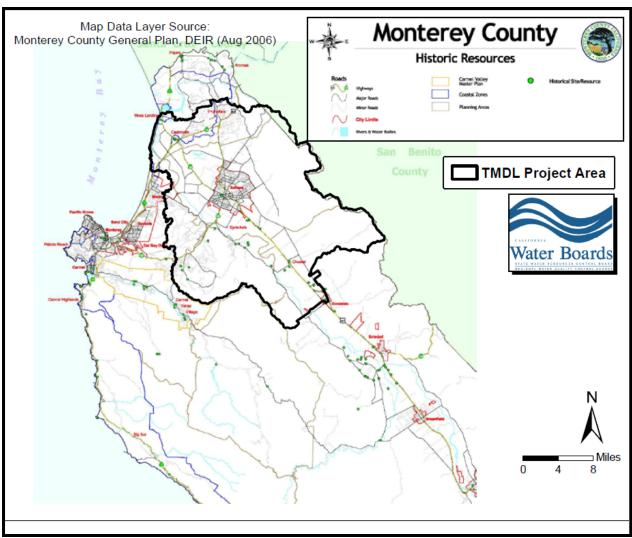


Figure 12. A map showing the location of historic resources in the vicinity of the project area.

5B. Cause a substantial adverse change in the significance of an archaeological resource pursuant to section 15064.5?

Impact. Less than significant with mitigation incorporation.

Discussion: With mitigation, the implementation of management practices in the TMDL Project area is not expected to result in substantial, or potentially substantial, adverse changes to the significance of archeological resources as defined in CEQA regulations. Installation of structural management practices may involve large scale excavation or landdisturbance activities and therefore a cultural resources investigation should be conducted beforehand. The cultural resources investigation should include, at a minimum, a records search for previously identified cultural resources in the vicinity of the site. The record search should also include, at a minimum, contacting the appropriate information center of the California Historical Resources Information System, operated under the auspices of the California Office of Historic Preservation. In coordination with the information center or a qualified archaeologist, a determination regarding whether previously identified cultural resources would be affected by the proposed project must be made. The investigation should determine if previously conducted investigations were performed to satisfy the requirements of CEQA. If not, a cultural resources survey would need to be conducted. The purpose of this investigation is to identify resources before they are affected by a proposed project and avoid the impact. If the impact is unavoidable, mitigation will be determined, as warranted, on a case-by-case basis.

For informational purposes, Figure 13 **Error! Not a valid bookmark self-reference.**depicts zones of estimated archeological sensitivity in Monterey County and the TMDL Project area (Monterey County 2007 General Plan). Sensitivity zones are based on several considerations and assumptions. Some considerations include known archeological resources, such as well-founded observations by archeologists that stream courses and drainages are common historical locations of human occupation or use.

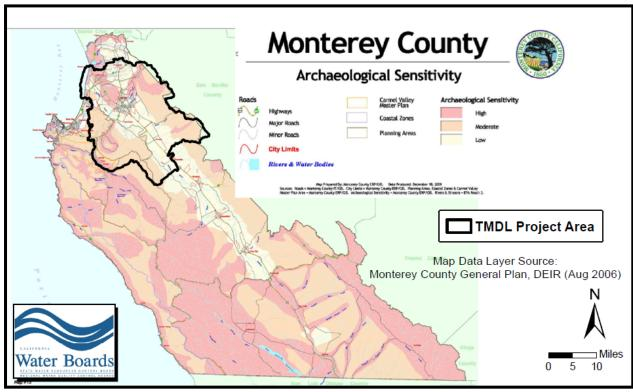


Figure 13. Map of estimated archeological sensitivity in Monterey County.

5C. Disturb any human remains, including those interred outside of dedicated cemeteries?

Impact. No impact.

Discussion: Staff concludes that management practices identified in Section I of this report are not expected to disturb any human remains, including those interred outside of formal cemeteries. Most of these compliance methods do not involve substantial or large-scale land disturbance to land which has not been disturbed previously (e.g., irrigated cropland or urban stormwater conveyance structures). If installation does involve large scale excavation or land-disturbance activities on previously undisturbed land, or if the construction of a large scale infrastructure is to be conducted that could result in the accidental discovery or recognition of any human remains in any location other than a dedicated cemetery, the steps identified in CEQA Guidelines section 15064.5(e) will be taken.

6. Energy Resources Discussion

Will the project:

6A. Result in potentially significant environmental impact due to wasteful, inefficient, or unnecessary consumption of energy resources, during project construction or operation?

Impact: Less Than significant impact.

Discussion: The management practices identified in Section **0**of this report will require the consumption of energy during construction and for maintenance. Construction of management practices can involve large earthmoving equipment along with the transportation of workers, materials, and equipment to project sites. Due to these types of construction related activities, staff anticipates that energy inefficiencies will occur but anticipates that they will be less than occurs during normal construction and therefore will have a less than significant impact.

The anticipated management practices generally operate passively and do not require additional energy inputs. Energy will be expended to maintain the practices. For example, vegetation may need to be mowed or trimmed but these activities should not consume unnecessary amounts of energy resources.

6B. Conflict with or obstruct a state or local plan for renewable energy or energy efficiency?

Impact. Less than significant impact

Discussion: The State has several plans and policies in place that support renewable energy and energy efficiency. For example, Assembly Bill No. 32, the "California Global Warming Solution Act of 2006," (Health & Saf. Code, sections 38500 *et seq.*) requires the California Air Resources Board to set energy efficiency goals to reduce emissions of greenhouse gasses. California's Renewables Portfolio Standard (RPS), updated in 2018, sets a goal of obtaining 100 percent zero-carbon electricity for the state by 2045 and an interim goal of 50 percent by 2026 (CPUC 2019).

The operation of heavy equipment is essential for construction and the issues of energy efficiency and renewable alternatives to diesel engines are fundamental issues to be addressed to meet the goals of State policies and plans. These issues are not isolated to this project and staff anticipates that the construction industry will broadly address them.

7. Geology and Soils Discussion

Will the project:

- 7A. Directly or indirectly cause potential substantial adverse effects, including the risk of loss, injury or death involving rupture of known earthquake fault, as delineated on the most recent Alquist-Priolo Earthquake Fault Zoning Map, issued by the State Geologist for the area or based on other substantial evidence of a known fault? Refer to Division of Mines and Geology Special Publication 42.
- 7B. Directly or indirectly cause potential substantial adverse effects, including the risk of loss, injury or death involving strong seismic ground shaking?
- 7C. Directly or indirectly cause potential substantial adverse effects, including the risk of loss, injury or death involving seismic-related ground failure, including liquefaction?
- 7D. Directly or indirectly cause potential substantial adverse effects, including the risk of loss, injury or death involving landslides?

Impact. Answer to all the above questions having to do with Geology and Soils: No impact.

Discussion: The management practices identified in Section **0**of this report will not expose people or structures to seismic or other geologic hazards. Although some of the mitigation measures involve excavation, they are not to such a depth or on such a slope, or at such a scale as to result in the ground failure and liquefaction, nor would the compliance methods substantially increase the risk of loss, injury, or death of people or structures due to seismic activity above and beyond seismic risks that already exist.

To determine earthquake hazards, recent seismic activity of faults in the vicinity of the project area were evaluated. The Alquist-Priolo Earthquake Fault Zones Maps show active faults in California and around the TMDL Project area, the active faults are the San Andreas Fault in southeastern Monterey County and faults to the north in Santa Cruz County. These active faults are outside the project area and it is not considered an active earthquake hazard risk area (refer to Figure 14).

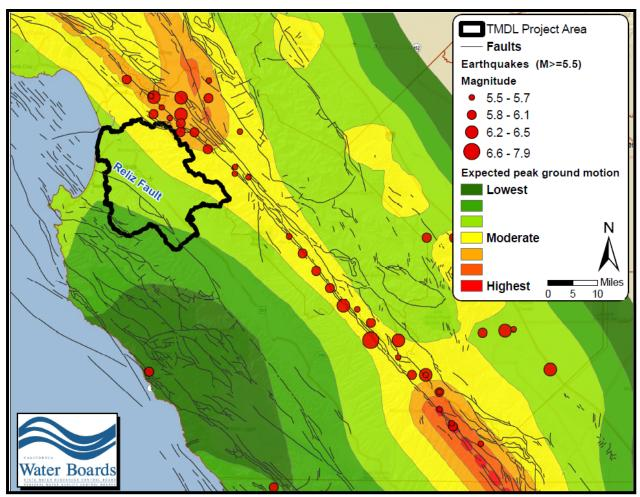


Figure 14. Map of California historical earthquakes – Monterey, Santa Cruz, and San Benito counties (1800 to 2000) and seismic risk (ground acceleration).

7E. Result in substantial soil erosion or the loss of topsoil?

Impact: No impact.

Discussion: The TMDL Project addresses turbidity and many of the management practices identified in Section **0**of this report reduce soil erosion and loss of topsoil, therefore the implementation of management practices should protect soil resources and there should be no impacts.

7F. Be located on a geologic unit or soil that is unstable, or that would become unstable as a result of the project, and potentially result in onor off-site landslide, lateral spreading, subsidence, liquefaction, or collapse?

Impact: No impact.

Discussion: The management practices identified in Section **0**of this report do not occur at such a scale as to cause a substantial, or potentially substantial risk to soil instability, landslides, subsidence, liquefaction, or collapse.

Although some implementation strategies could potentially occur below ground or involve land disturbance, they are not constructed at such a depth or on such a slope, or at such a scale as to result or expose people and structures to substantial risk of ground failure, liquefaction conditions, or landslides. Furthermore, the TMDL Project area is located in a region which the U.S. Geological Survey has delineated as being at low and moderate risk for landslide incidence and susceptibility (http://www.nationalatlas.gov/mld/lsoverp.html) – refer to Figure 15.

.

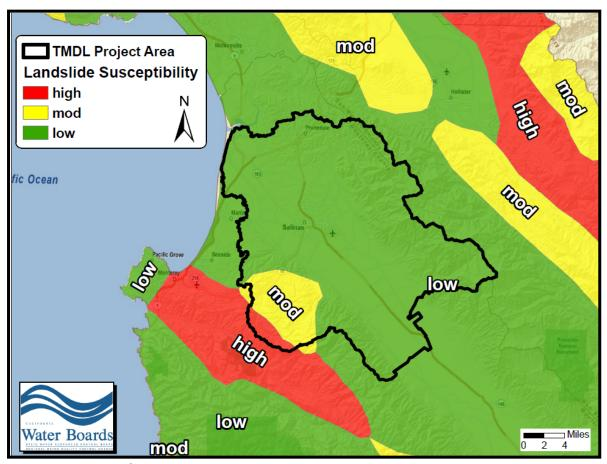


Figure 15. Map of landslide incidence and susceptibility in the project area.

7G. Be located on expansive soil, as defined in Table 18 1 B of the Uniform Building Code (1994), creating substantial direct or indirect risks to life or property?

Impact: No impact.

Discussion: Implementation of this project should not result in building new structures intended for human occupancy.

7H. Have soils incapable of adequately supporting the use of septic tanks or alternative wastewater disposal systems where sewers are not available for the disposal of wastewater?

Impact: No impact.

Discussion: The implementation of management practices will not increase development or housing that would need septic tanks or other waste-water disposal systems.

71. Directly or indirectly destroy a unique paleontological resource or site or unique geologic feature?

Impact: No impact.

Discussion: Direct or indirect destruction of a unique paleontological resource or site or unique geologic feature is not expected to result from the implementation of management practices identified in Section I of this report. Most of these compliance methods do not involve substantial or large-scale land disturbance to land that has not been disturbed previously (e.g., irrigated cropland or urban stormwater conveyance structures). However, in cases where the installation of structural management practices may involve excavation activities of land that has not been previously disturbed, a trained professional may need to conduct a paleontological resource investigation.

In addition, paleontological sites are in the mountains around the watershed and not in proximity of impaired waters in the valley, where implementation of management practices would occur. Figure 16 depicts the approximate locations of paleontological sites considered by paleontologists to have outstanding scientific value in vicinity of the TMDL. (Monterey County 2007 General Plan).

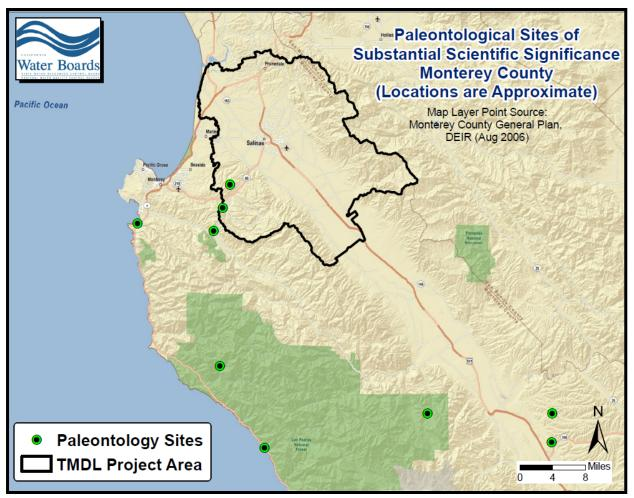


Figure 16. Map of paleontological resources in Monterey County.

8. Greenhouse Gas Emissions Discussion

Will the project:

8A. Generate greenhouse gas emissions, either directly or indirectly, that may have a significant impact on the environment?

Impact: Less than significant.

Discussion: Substantial, or potentially substantial, adverse changes to the environment due to generation of greenhouse gas emissions are not expected to result from the TMDL. There could be short term increases in traffic during the construction and installation of structural management practices. However, these activities would be the same as typical construction and maintenance activities in urbanized or rural areas.

8B. Conflict with an applicable plan, policy or regulation adopted for the purpose of reducing the emissions of greenhouse gases?

Impact: No impact.

Discussion: The management practices identified in Section I of this report do not conflict with implementation of statewide plans to reduce the greenhouse gases that cause climate change (ARB, 2017).

9. Hazards and Hazardous Materials Discussion

Will the project:

- 9A. Create a significant hazard to the public or the environment through the routine transport, use, or disposal of hazardous materials?
- 9B. Create a significant hazard to the public or the environment through reasonably foreseeable upset and accident conditions involving the release of hazardous materials into the environment?
- 9C. Emit hazardous emissions or handle hazardous or acutely hazardous materials, substances, or waste within one-quarter mile of an existing or proposed school?
- 9D. Be located on a site which is included on a list of hazardous materials sites compiled pursuant to Government Code section 65962.5 and, as a result, would it create a significant hazard to the public or the environment?
- 9E. For a project located within an airport land use plan or, where such a plan has not been adopted, within two miles of a public airport or public use airport, would the project result in a safety hazard or excessive noise for people residing or working in the project area?
- 9F. Impair implementation of or physically interfere with an adopted emergency response plan or emergency evacuation plan?
- 9G. Expose people or structures, either directly or indirectly, to a significant risk of loss, injury or death involving wildland fires?

Impact: Answer to all the above questions having to do with Hazards and Hazardous Materials: No impact.

Discussion: Staff determined that here are no management practices identified in Section I of this report that would be expected to use or produce hazardous waste, or that would generate hazardous conditions. Therefore, staff determined there would be no impact in terms of Hazards and Hazardous Materials.

10. Hydrology and Water Quality Discussion

Will the project:

10A. Violate any water quality standards or waste discharge requirements or otherwise substantially degrade surface or ground water quality?

Impact: No impact.

Discussion: The management practices identified in Section 0of this report should address the turbidity TMDL impairments and result in overall water quality improvement. For example, sediment basins and cover crops used to control turbidity runoff would also reduce pesticide and reduce nutrient loading.

10B. Substantially decrease groundwater supplies or interfere substantially with groundwater recharge such that the project may impede sustainable groundwater management of the basin?

Impact: No impact

Discussion: The reasonably foreseeable methods should not result in an increase in groundwater pumping or interfere with recharge. The implementation of the TMDL should improve groundwater supplies by encouraging practices such as cover crops, vegetative ditches and basins that increase infiltration and groundwater recharge.

- 10C. Substantially alter the existing drainage pattern of the site or area, including through the alteration of the course of a stream or river or through the addition of impervious surfaces, in a manner which would result in a substantial erosion or siltation on or off site?
- 10D. Substantially alter the existing drainage pattern of the site or area, including through the alteration of the course of a stream or river or through the addition of impervious surfaces, in a manner which would substantially increase the rate or amount of surface runoff in a manner which would result in flooding on or off site?
- 10E. Substantially alter the existing drainage pattern of the site or area, including through the alteration of the course of a stream or river or through the addition of impervious surfaces, in a manner which would create or contribute runoff water which would exceed the capacity of existing or planned stormwater drainage systems or provide substantial additional sources of polluted runoff?

Impact: Answers to the three above questions on impacts to hydrology and water quality are no impact.

Discussion: Reasonably foreseeable structural methods of compliance identified in Section I of this report such as low impact development reduce impervious surfaces and encourage infiltration of runoff to reduce impacts to streams. Potential practices would not result in increased stormflows and flooding or additional sources of polluted runoff.

10F. Substantially alter the existing drainage pattern of the site or area, including through the alteration of the course of a stream or river or through the addition of impervious surfaces, in a manner which would impede or redirect flood flows?

Impact: Less than significant with mitigation incorporation.

Discussion: Implementation of the management practices identified in Section 0of this report could potentially increase the risk of flooding. For example, increasing stream channel vegetation could impede channel flows and cause water to flood adjacent lands. However, the potential for flooding could be mitigated by properly sizing channels and by implementing practices in the watershed such as cover crops, basins, and vegetative ditches that increase infiltration and reduce runoff into drainage systems.

10G. In flood hazard, tsunami, or seiche zones, risk release of pollutants due to project inundation?

Impact. No impact.

Discussion: None of the management practices identified in Section I of this report would cause inundation by seiche, tsunami, or mudflow.

10H. Conflict with or obstruct implementation of a water quality control plan or sustainable groundwater management plan?

Impact: No impact.

Discussion: None of the management practices identified in Section I of this report would conflict with or obstruct implementation of a water quality control plan or sustainable groundwater management. The potential management practices are designed to improve water quality and address water quality impairment. In addition to protecting water quality some of the potential management practices such as sediment basins enhance groundwater recharge, which is a goal of sustainable groundwater management plans.

11.Land Use and Planning Discussion

Will the project:

11A. Physically divide an established community?

Impact: No impact.

Discussion: Management practices identified in Section 0of this report that could potentially physically divide an established community would be physical measures of compliance, such as constructed wetlands, sediment basins and vegetative treatment systems. However, these management practices do not constitute the risk of a substantial, or potentially substantial, adverse change that would divide a community, because they would be dispersed, not contiguous, and would not be at a large geographic (community-sized) scale.

11B. Cause a significant environmental impact due to a conflict with any land use plan, policy, or regulation adopted for the purpose of avoiding or mitigating an environmental effect?

Impact: No impact.

Discussion: Based on available data there are no adopted Habitat Conservation Plans (HCPs) or Natural Community Conservation Plans (NCCPs) currently located in the TMDL Project area; therefore, there are no impacts to HCPs or NCCPs. The lower Salinas River watershed is included in the South-Central California Coast Steelhead recovery planning area, which extends from the Pajaro River south to just above the Santa Maria River and the San Luis Obispo/Santa Barbara County line (NMFS, 2013). The TMDL is not in conflict with the steelhead recovery plan and it supports the goals of the steelhead recovery plan. The Salinas River and the Gabilan Creek/Salinas Reclamation Canal watersheds are identified as key steelhead habitat watersheds in need of protection from agricultural runoff and the TMDL addresses this issue.

12.Mineral Resources Discussion

Will the project:

12A. Result in the loss of availability of a known mineral resource that would be a value to the region and the residents of the state?

Impact: No impact.

Discussion: None of the management practices identified in Section 0of this report would result in the loss of availability of a known mineral resource that would be of value to the region and the residents of the state.

12B. Result in the loss of availability of a locally important mineral resource recovery site delineated on a local general plan, specific plan or other land use plan?

Impact: No Impact.

Discussion: None of the management practices identified in Section 0of this report would result in the loss of availability of a locally-important mineral resource recovery site delineated on a local general plan, specific plan or other land use plan.

13. Noise Discussion

Will the project:

13A. Generate a substantial temporary or permanent increase in ambient noise levels in the vicinity of the project in excess of standards established in the local general plan or noise ordinance, or applicable standards of other agencies?

Impact: Less than significant.

Discussion: The Monterey County general plan specifies compliance with land use compatibility noise exposure standards to assure a compatible noise level for various land uses. Thus, the foreseeable structural compliance methods identified in Section I of this report would be expected to conform to land use compatibility noise standards established in the local general plan or noise ordinance, or applicable standards of other agencies.

13B. Generate excessive groundborne vibration or groundborne noise levels?

Impact: Less than significant with mitigation incorporation.

Discussion: Section I of this report includes management practices such as sediment basins and constructed wetlands that would generate noise from excavation and grading during construction. A review of similar projects within the project area found that these types of projects had potential noise impacts that were mitigated. Construction mitigation measures used included: restricting hours of operation, siting and staging portable equipment away from noise sensitive locations, notifying adjacent residences and business in advance of construction work, and requiring all equipment to have noise abating measures.

13C. For a project located within the vicinity of a private airstrip or an airport land use plan or, where such a plan has not been adopted, within two miles of a public airport or public use airport, would the project expose people residing or working in the project area to excessive noise levels?

Impact: Less than significant impact.

Discussion: Reasonably foreseeable management practices identified in Section I of this report could be implemented within two miles of the Salinas Municipal Airport. However, implementation is consistent with the County General Plan, which has policies in place to avoid and minimize adverse aviation noise impacts (County of Monterey, 2010).

14.Population and Housing Discussion

Will the project:

14A. Induce substantial unplanned population growth in an area, either directly (for example, by proposing new homes and businesses) or indirectly (for example, through extension of roads or other infrastructure)?

Impact: No impact.

Discussion: None of the management practices identified in Section 0of this report would induce substantial population growth in an area, either directly (for example, by proposing new homes and businesses) or indirectly (for example, through extension of roads or other infrastructure).

14B. Displace substantial numbers of existing people or housing, necessitating the construction of replacement housing elsewhere?

Impact. No impact.

Discussion: None of the management practices identified in Section 0of this report would displace substantial numbers of existing housing, necessitating the construction of replacement housing elsewhere.

15. Public Services Discussion

Will the project create impacts to:

- 15A. Fire protection?
- 15B. Police protection?
- 15C. Schools?
- 15D. **Parks?**
- 15E. Other public facilities?

Impact: Answer to all the questions to do with public services is no impact.

Discussion: None of the management practices identified in Section I of this report would have an effect upon, or result in a need for new or altered fire protection services, schools, parks, or other public facilities.

16. Recreation Discussion

Will the project:

16A. Increase the use of existing neighborhood and regional parks or other recreational facilities such that substantial physical deterioration of the facility would occur or be accelerated?

Impact: No impact.

Discussion: None of the management practices identified in Section 0of this report would increase the use of existing neighborhood and regional parks or other recreational facilities such that substantial physical deterioration of the facility would occur or be accelerated.

16B. Does the project include recreational facilities or require the construction or expansion of recreational facilities which might have an adverse physical effect on the environment?

Impact: No impact.

Discussion: None of the management practices identified in Section 0of this report would require the construction or expansion of recreational facilities which might have an adverse physical effect on the environment.

17. Transportation Discussion

Will the project:

17A. Conflict with a program, plan, ordinance or policy addressing the circulation system, including transit, roadway, bicycle and pedestrian facilities?

Impact: No impact.

Discussion: None of the reasonably foreseeable compliance methods identified in Section 0of this report conflict with a program, plan, ordinance or policy addressing the circulation system, including transit, roadway, bicycle and pedestrian facilities.

17B. Conflict or be inconsistent with CEQA Guidelines section 15064.3, subdivision (b)?

Impact: No impact.

Discussion: None of the reasonably foreseeable compliance methods identified in Section 0 of this report increase the amount and distance automobiles or other vehicles travel.

17C. Substantially increase hazards due to a geometric design feature (e.g., sharp curves or dangerous intersections) or incompatible uses (e.g., farm equipment)?

Impact: No impact.

Discussion: None of the reasonably foreseeable compliance methods identified in Section 0 of this report contemplate the use of structural management practices that would substantially increase hazards due to a design feature (e.g., sharp curves or dangerous intersections) or incompatible uses.

17D. Result in inadequate emergency access?

Impact: No impact.

Discussion: None of the reasonably foreseeable compliance methods identified in Section I of this report contemplate the use of structural management practices that would affect emergency access.

18. Tribal Cultural Resources Discussion

Will the project:

18A. Listed or eligible for listing in the California Register of Historical Resources, or in a local register of historical resources as defined in Public Resources Code section 5020.1(k)?

Impact: No impact.

Discussion: To our knowledge, none of the reasonably foreseeable compliance methods identified in Section I of this report contemplate the use of structural BMPs that would cause a substantial adverse change in the significance of a tribal cultural resource, defined in Public Resources Code section 21074 as either a site, feature, place, cultural landscape that is geographically defined in terms of the size and scope of the landscape, sacred place, or object with cultural value to a California Native American tribe.

18B. A resource determined by the lead agency, in its discretion and supported by substantial evidence, to be significant pursuant to criteria set forth in subdivision (c) of Public Resources Code section 5024.1? In applying the criteria set forth in subdivision (c) of Public Resource Code section 5024.1, the lead agency shall consider the significance of the resource to a California Native American tribe.

Impact. Less than significant with mitigation incorporated

Discussion: With the mitigation, the implementation of management practices in the TMDL Project area is not expected to result in substantial, or potentially substantial, adverse changes to the significance of tribal archeological resources as defined in public resources code. Installation of structural management practices may involve large scale excavation or land-disturbance activities and therefore a tribal archeological resources investigation should be conducted beforehand. Agencies approving projects in shall perform a cultural investigation to identify resources before they are affected by a proposed project and avoid impacts. If the impact is unavoidable, mitigation will be determined, as warranted, on a case-by-case basis.

19. Utilities and Service Systems Discussion

Will the project:

19A. Require or result in the relocation or construction of new or expanded water, wastewater treatment or storm water drainage, electric power, natural gas, or telecommunications facilities, the construction or relocation of which could cause significant environmental effects?

Impact: Less than significant with mitigation incorporated.

Discussion: Implementation of management practices in the TMDL Project area could result in the City of Salinas or the County of Monterey constructing new stormwater drainage facilities to control stormwater runoff, reduce sediment, or to increase infiltration. The construction of new facilities (stormwater management practices) could have potentially significant impacts on environment. For example, the excavation and grading of drainage basins and channels could be a potential short-term source of fine particulates matter in the air and effect air quality. Construction could also affect noise levels. When lead agencies review projects, they should develop mitigation measure to offset potentially significant environmental impacts.

19B. Have sufficient water supplies available to serve the project and reasonably foreseeable future development during normal, dry and multiple dry years?

Impact: No impact.

Discussion: None of the reasonably foreseeable compliance methods identified in Section I of this report would require new or expanded entitlements for water supplies. Instead management practices increase infiltration of rainfall, which could reduce water use and recharge groundwater basins.

19C. Result in a determination by the wastewater treatment provider, which serves or may serve the project that it has adequate capacity to serve the project's projected demand in addition to the provider's existing commitments?

Impact: No impact.

Discussion: None of the reasonably foreseeable compliance methods identified in Section I of this report would result in a wastewater treatment provider needing to expand existing treatment facilities.

19D. Generate solid waste in excess of state or local standards, or in excess of the capacity of local infrastructure, or otherwise impair the attainment of solid waste reduction goals?

Impact: No impact.

Discussion: Reasonably foreseeable compliance methods identified in Section 0 of this report should generate solid waste in excess of state or local standards, or in excess of the capacity of local infrastructure, or otherwise impair the attainment of solid waste reduction goals.

19E. Comply with federal, state, and local management and reduction statutes and regulations related to solid waste?

Impact: No impact.

Discussion: Reasonably foreseeable compliance methods identified in Section 0 of this report should generate little, if any, solid waste disposal nor would cause significant adverse effects with respect to compliance with federal, state, or local statutes related to solid waste disposal.

20. Wildfire Discussion

Will the project:

20A. Substantially impair an adopted emergency response plan or emergency evacuation plan?

Impact. No impact.

Discussion: Reasonably foreseeable compliance methods identified in Section 0of this report should not substantially impair an adopted emergency response plan or emergency evacuation plan.

20B. Due to slope, prevailing winds, and other factors, exacerbate wildfire risks, and thereby expose project occupants to pollutant concentrations from a wildfire or the uncontrolled spread of a wildfire?

Impact: No impact.

Discussion: Reasonably foreseeable compliance methods identified in Section 0of this report should not exacerbate wildfire risks, and thereby expose project occupants to pollutant concentrations from a wildfire or the uncontrolled spread of a wildfire.

20C. Require the installation or maintenance of associated infrastructure (such as roads, fuel breaks, emergency water sources, power lines or other utilities) that may exacerbate fire risk or that may result in temporary or ongoing impacts to the environment?

Impact. No impact.

Discussion: Reasonably foreseeable compliance methods identified in Section 0should not require the installation or maintenance of associated infrastructure that may exacerbate fire risk or that may result in temporary or ongoing impacts to the environment.

20D. Expose people or structures to significant risks, including downslope or downstream flooding or landslides, as a result of runoff, post-fire slope instability, or drainage changes?

Impact: No impact.

Discussion: Reasonably foreseeable compliance methods identified in Section 0should not expose people or structures to significant risks, including downslope or downstream flooding or landslides, as a result of runoff, post-fire slope instability, or drainage changes.

21. Mandatory Findings of Significance Discussion

21A. Does the project have the potential to substantially degrade the quality of the environment, substantially reduce the habitat of a fish or wildlife species, cause a fish or wildlife population to drop below self-sustaining levels, threaten to eliminate a plant or animal community, substantially reduce the number or restrict the range of a rare or endangered plant or animal or eliminate important examples of the major periods of California history or prehistory?

Impact: No impact.

Discussion: Attaining the TMDLs will result in attainment of water quality standards and restoration of beneficial uses such as supporting aquatic and riparian habitats important to fish and wildlife. All the compliance measures identified in this environmental analysis are designed to improve water quality of turbidity impaired waters. Attainment of water quality standards and restoration of designated beneficial uses are expected to result in a net benefit for the quality of the environment. As previously discussed, under Biological Resources - Category IV(a), there are endangered species in proximity to potential sites and the construction of management practices could impact them. However, any potential impacts to species would be mitigated and would not reduce populations or reduce habitats.

21B. Does the project have impacts that are individually limited, but cumulatively considerable? ("Cumulatively considerable" means that the incremental effects of a project are considerable when viewed in connection with the effects of past projects, the effects of other current projects, and the effects of probable future projects.)?

Impact: Potentially significant impact.

Discussion: Cumulative impacts, defined in section 15355 of the CEQA Guidelines, refer to two or more individual effects, that when considered together, are considerable or that compound or increase other environmental impacts. Cumulative impact assessment must consider not only the impacts of the proposed TMDL implementation plan, but also the impacts from other Basin Plan amendments and municipal and private projects that have occurred in the past, are presently occurring, or may occur in the future in the TMDL Project area during the period of implementation.

There are several TMDLs established to address water quality impairments in the lower Salinas River watershed and staff assessed the potential for these projects to cumulatively impact the environment. Additional TMDLs in the lower Salinas River watershed are:

- TMDLs for Chlorpyrifos and Diazinon
- TMDLs for Fecal Coliform
- TMDLs for Nitrogen Compounds and Orthophosphate
- TMDLs for Sediment Toxicity and Pyrethroids in Sediment
- TMDLs for Organophosphate Pesticides and Toxicity

Implementation of the TMDL in connection to the other approved TMDLs could have potentially significant impacts on the environment due to overlapping implementation schedules and milestones that could precipitate the implementation of management practices in the watershed. With multiple TMDLs being implemented in the watershed, there could be an increase in funding available for implementation which could accelerate activities to address management practices. Additionally, the approval of the TMDLs could increase regulatory activity in the watershed, which may lead to increased response by dischargers to implement management practices and subsequently more potential impacts to the environment.

21C. Does the project have environmental effects which will cause substantial adverse effects on human beings, either directly or indirectly?

Impact: No impact.

Discussion: The goal of the proposed TMDLs and associated actions are intended to improve long-term water quality by providing a program designed to protect and restore beneficial uses of surface waters in the TMDL Project area. The net result of these actions is anticipated to be improvements to drinking water quality and improvements to aquatic habitat beneficial uses. Therefore, there should be no substantial adverse effects on human beings.

M. REFERENCES

Brown and Caldwell. 2014. Executive Summary, State of the Salinas Groundwater Basin Report

California Air Resource Board (ARB). 2017. California's 2017 Climate Change Scoping Plan

California Natural Diversity Database (CNDDB). 2011. CNDDB Data Use Guidelines State of California Department of Fish and Game, Biogeographic Data Branch http://www.dfg.ca.gov/biogeodata/cnddb/

California Public Utilities Commission (CPUC). 2019 Renewables Portfolio Standard Annual Report November 2019

California State Water Resources Control Board (CSWRCB). 2020. Proposed Final Staff Report, Including Substitute Environmental Documentation for the Proposed Establishment of the Water Quality Control Plan for Inland Surface Waters, Enclosed Bays, and Estuaries of California; and Toxicity Provisions

Central Coast Water Quality Preservation, Inc. (CMP). 2009. Final Follow-up Water Quality Monitoring Report: Continuous Monitoring of Flows. Central Coast Region Conditional Waiver Cooperative Monitoring Program

County of Monterey. 2010. 2010 Monterey County General Plan Adopted October 26, 2010

County of Monterey Agricultural Commissioner (CMAC). 2019. Monterey County 2019 Crop Report

Elkhorn Slough Foundation (ESF). 2002. Changes in a California Estuary, A Profile of Elkhorn Slough.

Horizon Water and Environment, LLC (Horizon). 2020. Draft General Waste Discharge Requirements for Discharges from Irrigated Lands (Agricultural Order), Draft Environmental Impact Report

Monterey Bay Unified Air Pollution Control District (MBUAPCD). 2017. 2012 - 2015 Air Quality Management Plan.

Monterey County. 2007. 2007 General Plan Draft EIR, County of Monterey Resource Management Agency Planning

Monterey County. 2010. 2010 Monterey County General Plan

Monterey County Water Resource Agency (MCWRA). 2021. Groundwater Extraction Summary Report 2019

Monterey County Water Resource Agency (MCWRA). 2015. Draft Monterey County Floodplain Management Plan (FMP) 2014 Update.

Monterey County Resource Management Agency – Planning (MCRMA). 2007. 2007 General Plan Draft EIR.

Multi-Resolution Land Characteristics Consortium (MRLC). 2011. 2011 National Land Cover Data.

National Marine Fisheries Services, Southwest Regional Office (NMFS). 2013. South-Central California Steelhead Recovery Plan

United States Department of Agriculture, Natural Resource Conservation Service, 2012 National Conservation Practice Standards