MONITORING AND REPORTING PROGRAM R7-2014-0061 AND CLOSURE/POST-CLOSURE MAINTENANCE FOR IMPERIAL COUNTY, OWNER/OPERATOR BRAWLEY CLASS III MUNICIPAL SOLID WASTE MANAGEMENT FACILITY

Brawley – Imperial County

CONSISTS OF:

PART I – GENERAL REQUIREMENTS PART II – MONITORING REQUIREMENTS PART III – STATISTICAL AND NON-STATISTICAL ANALYSIS PART IV-SUMMARY OF SELF-MONITORING AND REPORTING REQUIREMENTS

# <u>PART I</u>

## GENERAL REQUIREMENTS

## A. GENERAL

A discharger who owns or operates a Waste Management Facility (WMF) is required to comply with the provisions of Title 27, Division 2, Chapter 3, Subchapter 3, Article 1 of the California Code of Regulations for the purpose of detecting, characterizing, and responding to releases to the groundwater. Section 13267, California Water Code (CWC) gives the Regional Water Board authority to require monitoring program reports for discharges that could affect the quality of waters within its region. State Water Resources Control Board Resolution No. 93-062 requires the Regional Water Board to implement the federal Municipal Solid Waste Regulations that are contained in Title 40, Code of Federal Regulations, Parts 257 and 258. In addition, the Discharger shall enter all required information, monitoring data and reports into the online GeoTracker database as required by Chapter 30, Division 3 of Title 27.

This Monitoring and Reporting Program (MRP) is issued pursuant to CWC Section 13267 and Provision 1 of Colorado River Basin Water Board Order R7-2014-0061. The principal purposes of a self-monitoring program by a waste discharger are:

- 1. To document compliance with discharge requirements and prohibitions established by the Regional Board;
- 2. To facilitate self-policing by the waste discharger in the prevention and abatement of pollution arising from waste discharge;
- 3. To prepare water quality analyses;
- 4. To prepare vadose zone (unsaturated zone) gas, if applicable, and liquid quality analyses.

## **B. DEFINITION OF TERMS**

- 1. <u>Affected Persons</u> all persons who either own or occupy land outside the boundaries of the parcel upon which the landfill is located that has been or may be affected by the release of leachate or waste constituents (in gas or liquid phase) from an MSW landfill.
- <u>Background Monitoring Point</u> a device (e.g. well) or location (e.g. a specific point along a lakeshore) that is upgradient or sidegradient from the landfill, assigned by this MRP, where water quality samples are taken that are not affected by any release from the landfill and that are used as a basis of comparison against samples taken from downgradient Monitoring Points.
- <u>Constituents of Concern (COCs)</u> those constituents which are likely to be in the waste in the WMF or which are likely to be derived from waste constituents in the event of a release. The COCs for this facility are listed in the Summary of Self-Monitoring and Reporting Requirements.

- <u>Matrix Effect</u> refers to any change in the Method Detection Limit (MDL) or Practical Quantitation Limit (PQL) for a given constituent as a result of the presence of other constituents - either of natural origin or introduced through a spill or release - that are present in the sample being analyzed.
- Method Detection Limit (MDL) the lowest constituent concentration that can support a non-zero analytical result with 99 percent reliability. The MDL is laboratory specific and should reflect the detection capabilities of specific procedures and equipment used by the laboratory.
- 6. <u>Monitored Media</u> those water and/or gas-bearing media that are monitored pursuant to this Monitoring and Reporting Program. The Monitored Media may include: (1) groundwater in the uppermost aquifer, in any other portion of the zone of saturation (as defined in Title 27, Section 20164) in which it would be reasonable to anticipate that waste constituents migrating from the WMF could be detected, and in any perched zones underlying the WMF, (2) any bodies of surface water that could be measurably affected by a release, (3) soil-pore liquid beneath and/or adjacent to the WMF, and (4) soil-pore gas beneath and/or adjacent to the WMF.
- 7. <u>Monitoring Parameters</u> the short list of constituents and parameters used for the majority of monitoring activity. Monitoring for the short list of Monitoring Parameters constitutes "indirect monitoring" in that the results are used to indicate indirectly whether the longer list of COCs are being adequately contained.
- 8. <u>Monitoring Point</u> a device (e.g. well) or location (e.g. a specific point along a lakeshore) that is downgradient from the landfill, assigned by this MRP, at which samples are collected for the purpose of detecting a release by comparison with samples collected at Background Monitoring Points.
- Practical Quantification Limit (PQL) the lowest constituent concentration at which a numerical concentration can be assigned with a 99 percent certainty that its value is within ∓10 percent of the actual concentration in the sample. The PQL is laboratory specific and should reflect the detection capabilities of specific procedures and equipment used by the laboratory.
- <u>Reporting Period</u> the duration separating the submittal of a given type of monitoring report from the time the next iteration of that report is scheduled for submittal. Unless otherwise stated, the due date for any given report shall be 30 days after the end of its Reporting Period.
- 11. <u>Sample Size</u>
  - a. <u>For Monitoring Points</u> the number of data points obtained from a given Monitoring Point during a given Reporting Period – used for carrying out the statistical or non-statistical analysis of a given analyte during a given Reporting Period.
  - b. <u>Background Monitoring Points</u> the number of new and existing data points from all applicable Background Monitoring Points in a given Monitored Medium – used to collectively represent the background concentration and variability of a given analyte in carrying out a statistical or non-statistical analysis of that analyte during a given Reporting Period.
- 12. <u>Standard Observations</u> –

- a. For Receiving Waters
  - i. Floating and suspended materials of waste origin: presence or absence, source, and size of affected area;
  - ii. Discoloration and turbidity: description of color, source, and size of affected area;
  - iii. Evidence of odors: presence or absence, characterization, source, and distance of travel from source;
  - iv. Evidence of beneficial use: presence of water-associated wildlife;
  - v. Flow rate; and
  - vi. Weather conditions: wind direction and estimated velocity, total precipitation during the previous five (5) days and on the day of observation.
- b. Along the perimeter of the Landfill:
  - i. Evidence of liquid leaving or entering the Landfill, estimated size of affected area, and flow rate (show affected area on map);
  - ii. Evidence of odors: presence or absence, characterization, source, and distance of travel from source; and
  - iii. Evidence of erosion and/or of exposed refuse.
- c. For the Landfill:
  - i. Evidence of ponded water at any point on the waste management facility(show affected area on map);
  - ii. Evidence of odors: presence or absence, characterization, source, and distance of travel from source;
  - iii. Evidence of erosion of Final Cover and Sideslopes and/or of daylighted refuse; and
  - iv. Standard Analysis and Measurements, which refers to:
    - 1. Turbidity (only for water samples) in NTU:
    - 2. Water elevation to the nearest 1/100th foot above mean sea level (only for groundwater monitoring); and
    - 3. Sampling and statistical/non-statistical analysis of the Monitoring Parameters.
- <u>Uppermost Aquifer</u> the geologic formation nearest the natural ground surface that is an aquifer, as well as, lower aquifers that are hydraulically interconnected with this aquifer within the facility's property boundary.
- <u>Volatile Organic Constituents (VOCs)</u> the suite of organic constituents having a high vapor pressure. The term includes at least the 47 organic constituents listed in Appendix I to 40 CFR Part 258.
- 15. <u>VOCwater</u> the composite monitoring parameter that includes all VOCs that are detectable in less than 10 percent of the applicable background samples. This

parameter is analyzed, using the non-statistical method described in Part III.A.2. of this MRP, to identify releases of VOCs that are detected too infrequently in background samples to allow for statistical analysis.

## C. SAMPLING AND ANALYTICAL METHODS

Sample collection, storage, and analysis shall be performed according to the most recent version of Standard USEPA methods, and in accordance with an approved sampling and analysis plan. Water and waste analysis shall be performed by a laboratory approved for these analyses by the State of California. Specific methods of analysis must be identified. If methods other than USEPA-approved methods or Standard Methods are used, the exact methodology must be submitted for review and approval by the Regional Board Executive Officer prior to use. The director of the laboratory whose name appears on the certification shall supervise all analytical work in his/her laboratory and shall sign all reports of such work submitted to the Regional Board. All monitoring instruments and equipment shall be properly calibrated and maintained to ensure accuracy of measurements. In addition, the Discharger is responsible for seeing that the laboratory analysis of all samples from Monitoring Points and Background Monitoring Points meets the following restrictions:

- The methods and analysis and the detection limits used must be appropriate for the expected concentrations. For detection monitoring of any constituent or parameter that is found in concentrations which produce more than 90% non-numerical determinations (i.e. "trace" or "ND") in data from Background Monitoring Points for that medium, the analytical methods having the lowest "facility-specific method detection limit (MDL)", defined in Part I.B.7., shall be selected from among those methods which would provide valid results in light of any "Matrix Effects" (defined in Part I.B.6.) involved.
- 2. Analytical results falling between the MDL and the PQL shall be reported as "trace", and shall be accompanied both by the estimated MDL and PQL values for that analytical run and by an estimate of the constituent's concentration.
- 3. MDLs and PQLs shall be derived by the laboratory for each analytical procedure, according to State of California laboratory accreditation procedures. These MDLs and PQLs shall reflect the detection and quantitation capabilities of the specific analytical procedure and equipment used by the lab, rather than simply being quoted from USEPA analytical method manuals. If the lab suspects that, due to a change in matrix or other effects, the true detection limit or quantitation limit for a particular analytical run differs significantly from the laboratory-derived MDL/PQL values, the results shall be flagged accordingly, along with an estimate of the detection limit and quantitation limit actually achieved.
- 4. All QA/QC data shall be reported, along with the sample results to which it applies, including the method, equipment, and analytical detection limits, the recovery rates, an explanation of any recovery rate that is less than 80%, the results of equipment and method blanks, the results of spiked and surrogate samples, the frequency of quality control analysis, and the name and qualifications of the person(s) performing the analyses. Sample results shall be reported unadjusted for blank results or spike recovery.

- 5. Upon receiving written approval from the Regional Board Executive Officer, an alternative statistical or non-statistical procedure can be used for determining the significance of analytical results for a constituent that is a common laboratory contaminant (i.e., methylene chloride, acetone, diethylhexyl phthalate, and di-n-octyl phthalate) during any given Reporting Period in which QA/QC samples show evidence of laboratory contamination for that constituent. Nevertheless, analytical results involving detection of these analytes in any background or downgradient sample shall be reported and flagged for easy reference by Regional Board staff.
- 6. Unknown chromatographic peaks shall be reported, along with an estimate of the concentration of the unknown analyte. When unknown peaks are encountered, second column or second method confirmation procedures shall be performed to attempt to identify and more accurately quantify the unknown analyte.
- 7. In cases where contaminants are detected in QA/QC samples (i.e. field, trip, or lab blanks), the accompanying sample results shall be appropriately flagged.
- 8. The MDL shall always be calculated such that it represents a concentration associated with a 99% reliability of a non-zero result.

## D. RECORDS TO BE MAINTAINED

Written reports shall be maintained by the Discharger or laboratory, and shall be retained for a minimum of five (5) years. This period of retention shall be extended during the course of any unresolved litigation regarding this discharge or when requested by the Regional Board. Such records shall show the following for each sample

- 1. Identity of sample and of the Monitoring Point or Background Monitoring Point from which it was taken, along with the identity of the individual who obtained the sample;
- 2. Date and time of sampling;
- 3. Date and time that analyses were started and completed, and the name of the personnel performing each analysis;
- 4. Complete procedure used, including method of preserving the sample, and the identity and volumes of reagents used;
- 5. Calculations of results; and
- 6. Results of analyses, and the MDL and PQL for each analysis.

#### E. REPORTS TO BE FILED WITH THE BOARD

 <u>Detection Monitoring Reports</u> – For each Monitored Medium, all Monitoring Points and Background Monitoring Points that are assigned to detection monitoring under Part II.A.7 of this MRP shall be monitored semi-annually for the Monitoring Parameters (Part II.A.4), and every fifth year, alternating between fall and spring, for the direct analysis of all COCs (Part II.A.5). A "Detection Monitoring Report" and a "Constituents of Concern Monitoring Report" shall be submitted to the Regional Board in accordance with the schedule contained in the Summary of Self-Monitoring and Reporting Requirements and shall include the following:

- a. A Letter of Transmittal summarizing the essential points in each report. The letter of transmittal shall be signed by a principal executive officer at the level of vice- president or above, or by his/her duly authorized representative, if such representative is responsible for the overall operation of the facility from which the discharge originates. The letter of transmittal shall include:
  - A discussion of any violations noted since the previous report submittal and a description of the actions taken or planned for correcting those violations. If no violations have occurred since the last submittal, that should be so stated;
  - ii. If the Discharger has previously submitted a detailed time schedule or plan for correcting any violations, a progress report on the time schedule and status of the corrective actions being taken; and
  - iii. A statement by the official, under penalty of perjury, that to the best of the signer's knowledge the report is true, complete, and correct.
- b. A Compliance Evaluation Summary shall be included in each Detection Monitoring Report and each COC Report. The compliance evaluation summary shall contain at least:
  - The velocity and direction of groundwater flow for each monitored groundwater body under and around the WMF based upon the water level elevations taken during the collection of the water quality data. A description and graphical presentation (e.g., arrow on a map) shall be submitted;
  - ii. The methods used for water level measurement and pre-sampling purging of each monitoring well including:
    - 1. The method, time, and equipment used for water level measurement;
    - 2. The type of pump used for purging, the placement of the pump in the well, the pumping rate, and the well recovery rate;
    - 3. The methods and results of field testing for pH, temperature, electrical conductivity, and turbidity;
    - 4. Equipment calibration methods; and
    - 5. The method of disposing of purge water
  - iii. The methods used for sampling each Monitoring Point and Background Monitoring Point addressed by the report including:
    - 1. A description of the type of pump or other device used, and its placement for sampling;
    - A detailed description of the sampling procedure (number and description of the samples, field blanks, travel blanks, and duplicate samples taken, the type of containers and preservatives used, the date and time of sampling, the name and qualifications of the person actually taking the samples, and any other observations);

- c. A map or aerial photograph showing the locations of observation stations, Monitoring Points, and Background Monitoring Points;
- d. For each Detection Monitoring Report and each COC Report, include laboratory statements of results of all analyses demonstrating compliance with Part I.C.;
- e. An evaluation of the effectiveness of the run-off/run-on control facilities;
- f. A summary and certification of completion of all Standard Observations (Partl.B.12.) for the WMF, for the perimeter of the WMF, and for any receiving waters.
- 2. <u>Annual Summary Report</u> The Discharger shall submit an annual report covering the period from January 1 through December 31 to the Regional Board by February 15 of the following year. The "Annual Summary Report" shall include the following:
  - a. A graphical presentation of analytical data for each Monitoring Point and Background Monitoring Point (Title 27, Section 20415(e)(14)). The Discharger shall submit, in graphical format, the laboratory analytical data for all samples taken within at least the previous five (5) calendar years. Each such graph shall plot the concentration of one (1) or more constituents over time for a given Monitoring Point and Background Monitoring Point, at a scale appropriate to show trends or variations in water quality. The graphs shall plot each datum, rather than plotting mean values. For any given constituent or parameter, the scale for background plots shall be the same as that used to plot downgradient data. On the basis of any aberrations noted in the plotted date, the Regional Board Executive Officer may direct the Discharger to carry out a preliminary investigation (Title 27, Section 20080(d)(2)), the results of which will determine whether or not a release is indicated;
  - b. A tabular presentation of all monitoring analytical data obtained during the previous two Monitoring and Reporting Periods, submitted on hard copy within the annual report as well as digitally on electronic media in Geotracker in a file format acceptable to the Regional Board Executive Officer (Title 27, Division 3 and Section 20420(h)). The Regional Board regards the submittal of data in hard copy and on diskette CD-ROM as "...a form necessary for..." statistical analysis in that this facilitates periodic review by the Regional Board's statistical consultant;
  - c. A comprehensive discussion of the compliance record and of any corrective actions taken or planned needed to bring the Discharger into full compliance with the Waste Discharge Requirements;
  - d. A written summary of the groundwater and soil-pore gas analyses, indicating any changes made since the previous annual report; and
  - e. An evaluation of the effectiveness of the run on/run-off control facilities, pursuant to Title 27, Section 20365.
- 3. <u>Contingency Reporting</u>
  - a. The Discharger shall report by telephone any seepage observed from the disposal area immediately after it is discovered. A written report shall be filed

with the Regional Board within seven (7) days, containing at least the following information:

- i. A map showing the location(s) of seepage;
- ii. An estimate of the flow rate;
- iii. A description of the nature of the discharge (e.g., all pertinent observations and analyses); and
- iv. Corrective measures underway or proposed.
- b. Should the initial statistical comparison (Part III.A.1.) or non-statistical comparison (Part III.A.2.) indicate, for any Constituents of Concern or Monitoring Parameter, that a release is tentatively identified, the Discharger shall immediately notify the Regional Board verbally as to the Monitoring Point(s) and constituent(s) or parameter(s) involved, shall provide written notification by certified mail within seven (7) days of such determination (Title 27, Section 20420(j)(1)), and shall carry out a discrete retest in accordance with Part III.A.3. If the retest confirms the existence of a release, the Discharger shall inform the Regional Board of the outcome of the retest as soon as the results are available, following up with written results submitted by certified mail within seven (7) days of completing the retest.
- c. If either the Discharger or the Regional Board determines that there is significant physical evidence of a release (Title 27, Section 20385(a)(3)), the Discharger shall immediately notify the Regional Board by certified mail (or acknowledge the Regional Board's determination) and shall carry out the requirements of Part I.E.3.d. for all potentially-affected monitored media.
- d. If the Discharger concludes that a release has been discovered:
  - i. If this conclusion is <u>not</u> based upon "direct monitoring" of the Constituents of Concern, pursuant to Part II.A.5., then the Discharger shall, within thirty days, sample for all Constituents of Concern at all Monitoring Points and submit them for laboratory analysis. Within seven (7) days of receiving the laboratory analytical results, the Discharger shall notify the Regional Board, by certified mail, of the concentration of all Constituents of Concern at each Monitoring Point. Because this scan is not to be tested against background, only a single datum is required for each Constituent of Concern at each Monitoring Point (Title 27 Section 20420(k)(1));
  - ii. The Discharger shall, within 90 days of discovering the release (Title 27, Section 20420(k)(5)), submit a Revised Report of Waste Discharge proposing an Evaluation Monitoring Program meeting the requirements of Title 27, Section 20425; and
  - iii. The Discharger shall, within 180 days of discovering the release (Title 27, Section 20420(k)(6), submit a preliminary engineering feasibility study meeting the requirements of Title 27, Section 20430.

- e. Any time the Discharger concludes or the Regional Board Executive Officer directs the Discharger to conclude - that a liquid- or gaseous-phase release from the WMF has proceeded beyond the facility boundary, the Discharger shall so notify all persons who either own or reside upon the land that directly overlies any part of the plume (Affected Persons).
  - i. Initial notification to Affected Persons shall be accomplished within 14 days of making this conclusion and shall include a description of the Discharger's current knowledge of the nature and extent of the release; and
  - ii. Subsequent to initial notification, the Discharger shall provide updates to all Affected Persons, including any persons newly affected by a change in the boundary of the release, within 14 days of concluding there has been any material change in the nature or extent of the release.

#### 4. Responses to VOCs Detected in Background Monitoring Points

- a. Except for VOCs validated as not having come from the landfill as determined under Part I.4.b, any time the laboratory analysis of a sample from a Background Monitoring Point, sampled for VOCs under Part II.A.4, shows <u>either</u> (a) two or more VOCs at-or-above their respective MDL, or (b) one (1) VOC above its respective PQL, then the Discharger shall immediately notify the Regional Board by phone that possible background contamination has occurred, shall follow up with written notification by certified mail within seven (7) days, and shall obtain two (2) new independent VOC samples from that Background Monitoring Point and send them for laboratory analysis of all detectable VOCs within thirty (30) days. If either or both of the retest samples validate the presence of VOC(s) at that Background Monitoring Point, the Discharger shall:
  - i. Immediately notify the Regional Board regarding the VOC(s) verified to be present at that Background Monitoring Point, and follow up with written notification submitted by certified mail within seven (7) days of validation; and
  - ii. Within 180 days of validation, submit a report, acceptable to the Regional Board Executive Officer, which examines the possibility that the detected VOC(s) originated from the Unit and proposing appropriate changes to the Monitoring Program.
- b. If after reviewing the report submitted under Part I.E.4.a.ii, the Regional Board Executive Officer determines that the VOC(s) detected originated from a source other than the WMF, the Executive Officer will make appropriate changes to the monitoring program.
- c. If after reviewing the report submitted under Part I.E.4.a.ii, the Regional Board Executive Officer determines that the detected VOC(s) most likely originated from the WMF, the Discharger shall conclude that a release has been detected and shall immediately begin carrying out the requirements of Part I.E.3.d.

# <u>PART II</u>

## **MONITORING REQUIREMENTS**

# A. WATER AND SOIL-PORE GAS SAMPLING/ANALYSIS FOR DETECTION MONITORING

- <u>Thirty-Day Sample Procurement Limitation</u> For any given monitored medium, the samples taken from all Monitoring Points and Background Monitoring Points to satisfy the data analysis requirements for a given reporting period, shall all be taken within a span not exceeding 30 days, and shall be taken in a manner that insures sample independence to the greatest extent feasible (Title 27, Section 20415(e)(12)(B)).
- <u>Groundwater Surface Elevation and Field Parameters</u> Groundwater sampling shall include an accurate determination of the groundwater surface elevation and field parameters (temperature, electrical conductivity, turbidity) for that Monitoring Point or Background Monitoring Point (Title 27, Section 20415(e)(13)). Groundwater elevations taken prior to purging the well and sampling for Monitoring Parameters shall be used to fulfill the semi-annual groundwater flow rate/direction analyses required under Part I.E.1.b.i.
- 3. <u>Data Analysis</u> Statistical or non-statistical analysis shall be carried out as soon as the data is available, in accordance with Part III of this monitoring program.
- 4. <u>Indirect Monitoring of Monitoring Parameters</u> All Monitoring Points and Background Monitoring Points assigned to Detection Monitoring (Part II.A.7 below) shall be sampled semi-annually during June and December of each year in accordance with Part I of this MRP. Results of the Indirect Monitoring shall be reported in the semi- annual Detection Monitoring.
- 5. <u>Direct Monitoring of COCs</u> In the absence of a release being indicated as a result of (a) Monitoring Parameters (Parts II.A.4. and III.A.), (b), physical evidence (Part I.E.3.c.), or (c), a study required by the Regional Board Executive Officer based upon anomalies noted during visual inspection of graphically-depicted analytical data (Part I.E.2.a.); the Discharger shall sample all Monitoring Points and Background Monitoring Points of water-bearing media (not including soil-pore gas), for all Constituents of Concern every fifth year with successive direct monitoring of COCs being carried out alternately in the Spring of year one (Reporting Period ends June 30), and the Fall of the fifth year thereafter (Reporting Period ends December 31). The last COC monitoring for this facility was performed in 2012 making the next COC monitoring event required in 2017. Direct Monitoring for COCs shall be carried out in accordance with Part I of this MRP, and shall encompass only those Constituents of Concern that do not also serve as a Monitoring Parameter. Results of the Direct Monitoring shall be reported in the COC Monitoring Report submitted every five (5) years.
- 6. <u>Soil Pore Gas Monitoring</u> Soil Pore Gas Monitoring shall be done in accordance with the field sampling protocol described in the Summary of Self-Monitoring and Reporting Programs, Section B.

- Monitoring Points and Background Monitoring Points The Discharger shall sample the following Monitoring Points and Background Monitoring Points in accordance with the sampling schedule given under Parts II.A.4 and II.A.5. (Immediately foregoing), taking enough samples to qualify for the most appropriate test under Part III.
  - a. For groundwater in the upper most aquifer the Monitoring Points shall be:
    - i. Background Monitoring Well
      - 1. B-WW-3/3R
    - ii. Point of Compliance
      - 1. Monitoring Well B-WW-1
      - 2. Monitoring Well B-WW-4/4R
      - 3. Monitoring Well B-WW-5
  - b. The soil pore gas perimeter probe monitoring points consist of landfill gas probes extraction wells EW-2, EW-3, and EW-4, located around the perimeter of the landfill as shown on Attachment B.
- 8. <u>Initial Background Determination</u>: For the purpose of establishing an initial pool of background data for each Constituent of Concern at each Background Monitoring Point in each monitored medium (Title 27, Section 20415(e)(6)):
  - a. Whenever a new Constituent of Concern is added to the Water Quality Protection Standard, including any added by the adoption of this Board Order, the Discharger shall collect at least one (1) sample quarterly for at least one (1) year from each Background Monitoring Point in each monitored medium and analyze for the newly-added constituent(s); and
  - b. Whenever a new Background Monitoring Point is added, including any added by this Board Order, the Discharger shall sample it at least quarterly for at least one (1) year, analyzing for all Constituents of Concern and Monitoring Parameters.
- 9. <u>Semi-annual Determination of Groundwater Flow Rate/Direction (Title 27, Section 20415(e)(15)</u>: The Discharger shall measure the water level in each well and determine groundwater flow rate and direction in each groundwater body described in Part II.A.1. at least semi-annually, including the times of expected highest and lowest elevations of the water level for the respective groundwater body. This information shall be included in the semi-annual Detection Monitoring Reports required under Part I.E.1.

# <u>PART III</u>

# STATISTICAL AND NON-STATISTICAL ANALYSES

## A. STATISTICAL AND NON-STATISTICAL ANALYSIS

The Discharger shall use the most appropriate of the following methods to compare the downgradient concentration of each monitored constituent or parameter with its respective background concentration to determine if there has been a release from the WMF. For any given data set, proceed sequentially down the list of statistical analysis methods listed in Part III.A.1., followed by the non-statistical method in Part III.A.2., using the first method for which the data qualifies. If that analysis tentatively indicates the detection of a release, implement the retest procedure under Part III.A.3.

- 1. <u>Statistical Methods</u>. The Discharger shall use one (1) of the following statistical methods to analyze Constituents of Concern or Monitoring Parameters that exhibit concentrations exceeding their respective MDL in at least ten percent of the background samples taken during that Reporting Period. Each of these statistical methods is more fully described in the Statistical Methods discussion below. Except for pH, which uses a two-tailed approach, the statistical analysis for all constituents and parameters shall be a one-tailed (testing only for statistically significant increase relative to background) approach:
  - a. One-Way Parametric Analysis of Variance (ANOVA) followed by multiple comparisons (Title 27, Section 20415(e)(8)) - This method requires at least four (4) independent samples from each Monitoring Point and Background Monitoring Point during each sampling episode. It shall be used when the background data for the parameter or constituent obtained during a given sampling period, has not more than 15% of the data below PQL. Prior to analysis, replace all 'trace' determinations with a value halfway between the PQL and the MDL values reported for that sample run, and replace all "non-detect" determinations with a value equal to half the MDL value reported for that sample run. The ANOVA shall be carried out at the 95% confidence level. Following the ANOVA, the data from each downgradient Monitoring Point shall be tested at a 99% confidence level against the pooled background data. If these multiple comparisons cause the Null Hypothesis (i.e., that there is no release) to be rejected at any Monitoring Point, the Discharger shall conclude that a release is tentatively indicated from that parameter or constituent; or
  - b. <u>One-Way Non-Parametric ANOVA (Kruskal-Wallis Test)</u>, followed by <u>multiple comparisons</u> This method requires at least nine (9) independent samples from each Monitoring Point and Background Monitoring Point; therefore, the Discharger shall anticipate the need for taking more than four (4) samples per Monitoring Point, based upon past monitoring results. This method shall be used when the pooled background data for the parameter or constituent, obtained within a given sampling period, has not more than 50% of the data below the PQL. The ANOVA shall be carried out at the 95% confidence level. Following the ANOVA, the data

from each downgradient Monitoring Point shall be tested at a 99% confidence level against the pooled background data. If these multiple comparisons cause the Null Hypothesis (i.e., that there is no release) to be rejected at any Monitoring Point, the Discharger shall conclude that a release is tentatively indicated for that parameter or constituent; or

- c. <u>Method of Proportions</u> This method shall be used if the "combined data set" the data from a given Monitoring Point in combination with the data from the Background Monitoring Points has between 50% and 90% of the data below the MDL for the constituent or parameter in question. This method; (1) requires at least nine (9) downgradient data points per Monitoring Point per Reporting Period, (2) requires at least thirty data points in the combined data set, and (3) requires that n \* P > 5 (where n is the number of data points in the combined data set and P is the proportion of the combined set that exceeds the MDL); therefore, the Discharger shall anticipate the number of samples required, based upon past monitoring results. The test shall be carried out at the 99% confidence level. If the analysis results in rejection of the Null Hypothesis (i.e., that there is no release), the Discharger shall conclude that a release is tentatively indicated for that constituent or parameter; or
- d. <u>Other Statistical Methods</u> These include methods pursuant to Title 27, Section 20415(e)(8)(c-e).
- 2. Non-Statistical Method. The Discharger shall use the following non-statistical methods for all constituents that are not amenable to statistical analysis by virtue of having been detected in less than 10% of applicable background samples. A separate variant of this test is used for the VOCwater Composite Monitoring Parameters. Regardless of the test variant used, the method involves a two-step process: (1) from all constituents to which the test variant applies, compile a list of those constituents which equal or exceed their respective MDL in the downgradient sample from a given Monitoring Point, then (2) evaluate whether the listed constituents meet either of the test variant's two possible triggering conditions. For each Monitoring Point, the list described above shall be compiled based on either the data from a single sample taken during the Monitoring Period for that Monitoring Point, or (where several independent samples have been analyzed for that constituent at a given Monitoring Point) from the sample that contains the largest number of detected constituents. Background shall be represented by the data from all samples taken from the appropriate Background Monitoring Points during that Reporting Period (at least one (1) sample from each Background Monitoring Point). The method shall be implemented as follows:
  - a. <u>VOC<sub>water</sub> Composite Monitoring Parameter</u> For any given Monitoring Point, the VOC<sub>water</sub> Monitoring Parameter is a composite parameter addressing all detectable VOCs including at least all 47 VOCs listed in Appendix I to 40 CFR 258 and all unidentified peaks. The Discharger shall compile a list of each VOC which: (1) exceeds its MDL in the Monitoring Point sample (an unidentified peak is compared to its presumed (MDL), and also (2) exceeds its MDL in less than ten percent of the samples taken during that Reporting Period from that medium's Background Monitoring Points. The Discharger shall conclude that a

release is tentatively indicated for the VOC<sub>water</sub> composite Monitoring Parameter if the list either (1) contains two or more constituents, <u>or</u> (2) contains one constituent that exceeds its PQL;

- b. <u>Constituents of Concern</u> As part of the COC monitoring required under Part 2.A.5 of this MRP, for each Monitoring Point, the Discharger shall compile a list of COCs that exceed their respective MDL at the Monitoring Point, yet do so in less than ten percent of the background samples taken during that Reporting Period. The Discharger shall conclude that a release is tentatively indicated if the list <u>either:</u> (1) contains two or more constituents, <u>or</u> (2) contains one constituent that exceeds its PQL.
- 3. <u>Discrete Retest</u>. In the event that the Discharger concludes that a release has been tentatively indicated (under Parts III.A.1. or III.A.2.), the Discharger shall, within 30 days of that conclusion, collect two (2) new suites of samples for the indicated Constituent(s) of Concern or Monitoring Parameter(s) at each indicated Monitoring Point, collecting at least as many samples per suite as were used for the initial test. Re-sampling of the Background Monitoring Points is optional. As soon as the retest data is available, the Discharger shall use the same statistical method or non-statistical comparison separately on each suite of retest data. For any indicated Monitoring Point, if the test results of either (or both) of the retest data suites confirms the original indication, the Discharger shall conclude that a release has been discovered. All retests shall be carried out only for the Monitoring Point(s) for which a release is tentatively indicated, and only for the Constituent of Concern or Monitoring Parameter that triggered the indication there, as follows:
  - a. If an ANOVA method was used in the initial test, the retest shall involve only a repeat of the multiple comparison procedure, carried out separately on each of the two (2) new suites of samples taken from the indicating Monitoring Point;
  - b. If the Method of Proportions statistical test was used, the retest shall consist of a full repeat of the statistical test for the indicated constituent or parameter, carried out separately on each of the two (2) new sample suites from the indicating Monitoring Point;
  - c. the non-statistical comparison was used:
    - i. Because the VOC Composite Monitoring parameters (VOCwater or VOC<sub>spg</sub>) each address, as a single parameter, an entire family of constituents which are likely to be present in any landfill release, the scope of the laboratory analysis for each retest sample shall include all VOCs detectable in that retest sample. Therefore, a confirming retest for either parameter shall have validated the original indication even if the suite of constituents in the confirming retest sample(s) differs from that in the sample that initiated the retest;
    - ii. Because all Constituents of Concern that are jointly addressed in the non- statistical testing under Part III.A.2. remain as individual

MRP R7-2014-0061

County of Imperial, Owner/Operator Brawley Class III Landfill

> Constituents of Concern, the scope of the laboratory analysis for the non-statistical retest samples shall be narrowed to involve only those constituents detected in the sample which initiated the retest.

# PART IV

# SUMMARY OF SELF-MONITORING AND REPORTING REQUIREMENTS

## A. GROUNDWATER MONITORING

1. The groundwater monitoring wells shall be sampled semi-annually. The samples shall be analyzed for the following:

Parameters and_ Constituent		<u>Unit</u>	Type of <u>Sample</u>	Reporting <u>Frequency</u>
1.	рН	pH units	Field Measurement	Semi-Annually
2.	Total Dissolved	l mg/L	Grab	Semi-Annually
3.	Solids Chloride	mg/L	Grab	Semi-Annually
4.	Sulfate	mg/L	Grab	Semi-Annually
5.	Nitrate (as N)	mg/L	Grab	Semi-Annually
6.	Groundwater	feet	Measurement	Semi-Annually
7.	elevation (USGS Datum)			
8.	Volatile Organics	ug/L	Grab	Semi-Annually
9.	(EPA Methods	6		
10	8260) . Specific	Microhms/cm	Field Measurement	Semi-Annually
11.	Conductance Dissolved Oxygen	i mg/L	Field Measurement	Semi-Annually
12	. Temperature	٥F	Field Measurement	Semi-Annually
13	. Turbidity	NTU	Field Measurement	Semi-Annually

2. The groundwater shall be sampled every five (5) years, with the next monitoring event to be performed in the Spring of 2017, and alternating between Fall and Spring of each five (5) year reporting period thereafter, for the following:

#### Constituents of Concern:

- 1. Total Dissolved Solids 4. Total Alkalinity
- 2. Bicarbonate (HCO3)
- 3. Carbonate (CaCO3)

- 5. Hydroxide
- 6. Fluoride

7. Dissolved Oxygen	28. Mercury	
8. Phosphate	29. Nickel	
9. Total Phosphate	30. Selenium	
10. Chemical Oxygen	31. Silver	
Demand	32. Thallium	
11. Total Hardness	33. Tin	
12. Boron	34. Vanadium	
13. Calcium	35. Chromium, hexavalent	
14. Magnesium	36.40 CFR, Appendix II	
15. Potassium	Pesticides	
	37.40 CFR, Appendix II	
16. Sodium	Herbicides	
17. Iron	38. Volatiles (Method 8260)	
18. Manganese	39. 40 CFR, Appendix II Semi	
19. Zinc	Volatiles	
20. Antimony	40. Sulfide	
21. Arsenic	41. pH	
22. Barium	42. Specific Conductance	
	43. Chloride	
23. Beryllium	44. Nitrate (as Nitrogen)	
24. Cadmium		
25. Chromium, Total	45. Phenols (EPA Method 8270)	
26. Cobalt	46. Cyanide	
27. Lead		

3. The collection, preservation, and holding times of all samples shall be in accordance with the U.S. Environmental Protection Agency approved procedures. All analyses shall be conducted by a laboratory certified for such analyses by the California Environmental Laboratory Accreditation Program (ELAP) within the State Water Resources Control Board Division of Drinking Water.

## **B. GAS MONITORING**

The Discharger shall monitor the vadose zone perimeter monitoring system, as described in Part II.A.7., semi-annually and report the findings to the Regional Board. The Discharger shall use a field screening protocol for soil gas monitoring at the site. A calibrated field instrument, such as a Landtec GEM 500 or equivalent, shall be used to measure total organic compounds as methane at each of the monitoring probes. If a field measurement of 5% or greater methane is detected, a soil pore gas

sample will be collected in accordance with acceptable standard procedures and submitted for laboratory analysis of VOC's by EPA method TO-1 5 and methane by ASTM D1946.

## C. REPORTING

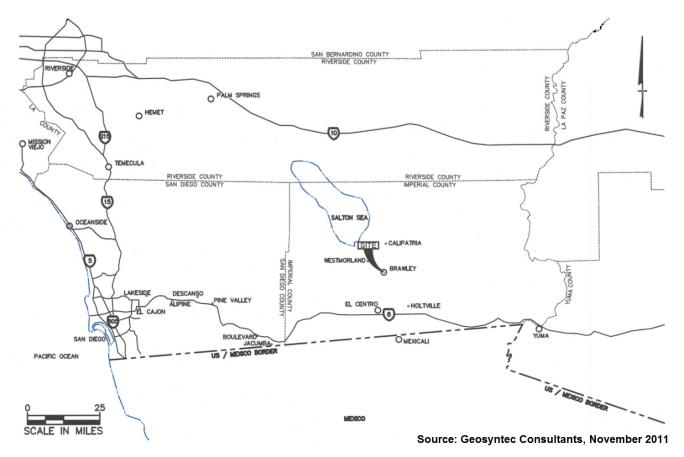
- 1. The Discharger shall arrange the data in tabular form so that the specified information is readily discernible. The data shall be summarized in such a manner as to clearly illustrate whether the facility is operating in compliance with waste discharge requirements.
- 2. Records of monitoring information shall include:
  - a. The date, exact place, and time of sampling or measurement(s);
  - b. The individual(s) who performed the sampling or measurement(s);
  - c. The date(s) analyses were performed;
  - d. The individual(s) who performed the analyses;
  - e. The analytical techniques or method used; and
  - f. The results of such analyses.
- 3. Each report shall contain the following statement:

"I declare under the penalty of law that I have personally examined and am familiar with the information submitted in this document, and that based on my inquiry of those individuals immediately responsible for obtaining the information, I believe that the information is true, accurate, and complete. I am aware that there are significant penalties for submitting false information, including the possibility of a fine and imprisonment for knowing violations."

- 4. A duly authorized representative of the Discharger may sign the documents if:
  - a. The authorization is made in writing by the person described in Part I.1.a;
  - b. The authorization specifies an individual or person having responsibility for the overall operation of the regulated disposal system; and
  - c. The written authorization is submitted to the Regional Board Executive Officer.
- 5. Report immediately any failure in the waste disposal system to the Regional Board Executive Officer and the Director of the County Environmental Health Department by telephone with a follow-up letter.
- 6. Monitoring reports shall be certified under penalty of perjury to be true and correct, and shall contain the required information at the frequency designated in this monitoring report.
- 7. Semi-Annual monitoring reports shall be submitted to the Regional Board in accordance with the following schedule.

- a. First semiannual report (January through June) report due by July 31
- b. Second semiannual report (July through December) report due by February 15
- 8. Annual monitoring reports shall be submitted to the Regional Board by February 15 of each year.
- 9. Five (5} year reports shall be submitted to the Regional Board, commencing in the Spring of 2017 and every five (5} years after that, in accordance with the following schedule:
  - a. Reports due by July 31 for testing done in the Spring
  - b. Reports due by February 15 for testing done in the Fall.
- 10. During the post closure maintenance period, the Discharger shall report annually to the Regional Board the following, to be included in the Annual Summary Report:
  - a. The physical status of all drainage features including surrounding embankments, roadway, and drainage channels.
  - b. The physical integrity of the final cover and all graded surfaces within the WMF, including any cracks, irregularities, and settlement.
  - c. A survey of the horizontal and vertical locations of the installed monuments and a calculation of the annual settlement.
  - d. Physical inspection records of all monitoring wells.
- 11. Submit Monitoring Reports according to Chapter 30, Division 3, Title 27 of the CCR, as raw data uploads electronically over the internet into the State Water Board's GeoTracker https://geotracker.waterboards.ca.gov/ database. Documents that are normally mailed by the Discharger, such as regulatory documents, submissions, materials, data, and correspondence should also be uploaded into the Geotracker database. Documents that are normally mailed by the Discharger, such as regulatory documents, narrative technical monitoring program reports, and such reports submissions, materials, data, and correspondence, to the Colorado River Basin Water Board shall also be uploaded into GeoTracker in the appropriate Microsoft software application, such as word, excel, or an Adobe Portable Document Format (PDF) file. Documents that are too large or that cannot be easily converted to an electronic format or cannot be transferred to a disk and emailed to RB7-wdrs paperless@waterboards.ca.gov or otherwise hard copy mailed to the Colorado River Basin Water Board office 73720 Fred Waring Drive, Suite 100, Palm Desert, CA 92260. Note that the Facility is identified in GeoTracker by the Global ID L10006582911 and in the California Integrated Water Quality Systems (CIWQS) database by WDID No. 7A 1303031011.

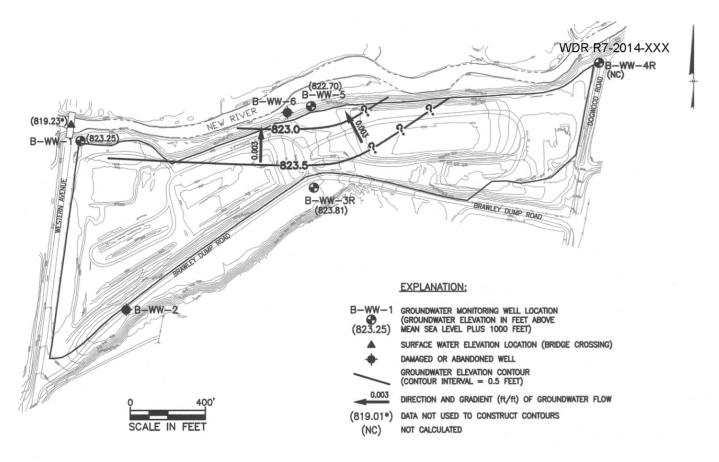
Ordered by <u>original ordered by</u> ROBERT PERDUE Executive Officer



# ATTACHMENT A

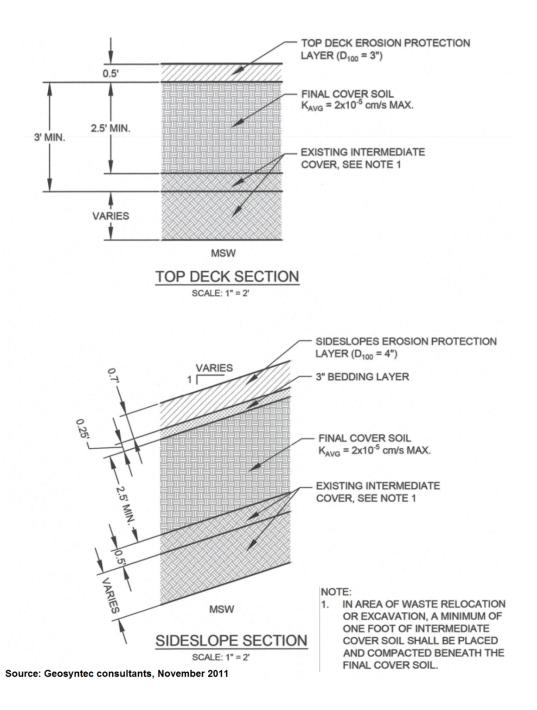
LOCATION MAP IMPERIAL COUNTY, OWNER/OPERATOR BRAWLEY CLASS III MUNICIPAL SOLID WASTE MANAGEMENT FACILITY Brawley – Imperial County





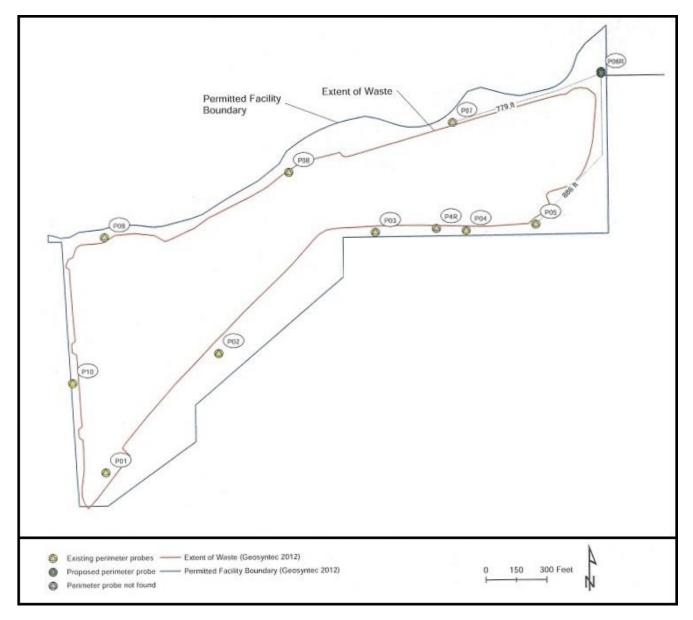
Source: Geo-Logic Associates, September 2011

GROUNDWATER CONTOURS AND MONITORING WELL LOCATIONS IMPERIAL COUNTY, OWNER/OPERATOR BRAWLEY CLASS III MUNICIPAL SOLID WASTE MANAGEMENT FACILITY Brawley – Imperial County



## ATTACHMENT C

FINAL COVER CROSS SECTIONS IMPERIAL COUNTY, OWNER/OPERATOR BRAWLEY CLASS III MUNICIPAL SOLID WASTE MANAGEMENT FACILITY Brawley – Imperial County



# ATTACHMENT D

LANDFILL PERIMETER GAS PROBES IMPERIAL COUNTY, OWNER/OPERATOR BRAWLEY CLASS III MUNICIPAL SOLID WASTE MANAGEMENT FACILITY Brawley – Imperial County