

HUMBOLDT

REDWOOD

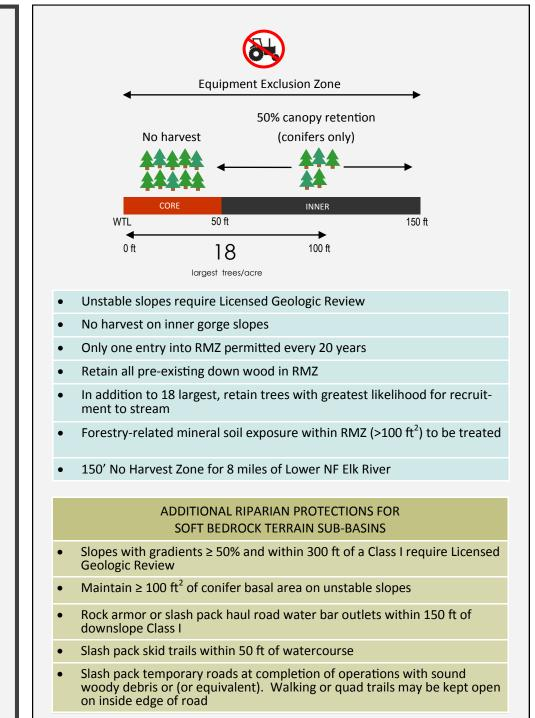
COMPANY

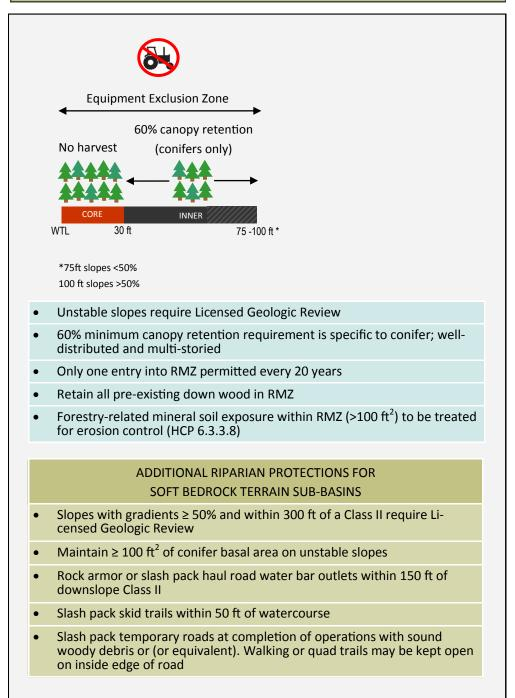
ELK RIVER ROWD

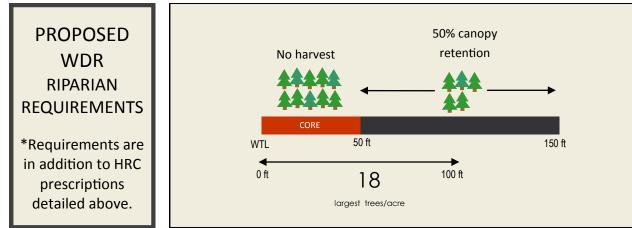
SEPTEMBER 2015

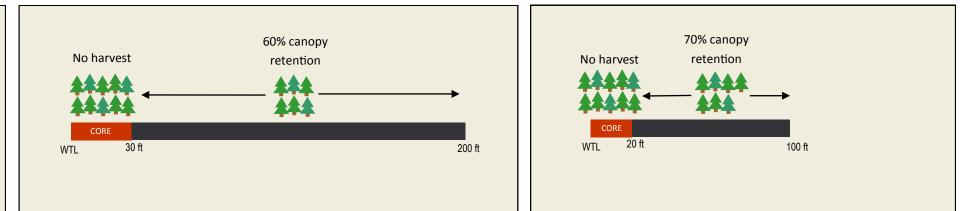
## CLASS I

## **CLASS II**









## **CLASS III**



\*50ft slopes <50% 100 ft slopes >50 %

- Unstable slopes require Licensed Geologic Review
- Retain channel trees
- No harvest within 10 ft of erosive channel banks
- Retain all pre-existing down wood in RMZ
- Forestry-related mineral soil exposure within RMZ (>100 ft<sup>2</sup>)
- Minimum 50% conifer canopy retention required for headwall swales

## ADDITIONAL RIPARIAN PROTECTIONS FOR

- No harvest within 10 feet of a Class III
- Maintain  $\ge$  100 ft<sup>2</sup> of conifer basal area on unstable slopes.
- Retain 150 ft<sup>2</sup> basal area/acre (of any commercial species) on headwall swales that envelope Class III source areas
- Slash pack skid trails within 50 ft of watercourse
- Slash pack temporary roads at completion of operations with sound woody debris or (or equivalent). Walking or quad trails may be kept open on inside edge of road