# Staff Report

Including the Substitute Environmental Documentation

# State Policy for Water Quality Control: State Wetland Definition and Procedures for Discharges of Dredged or Fill Material to Waters of the State

[Also for Inclusion in the Water Quality Control Plan for Ocean Waters of California, and the Water Quality Control Plan for Inland Surface Waters and Enclosed Bays and Estuaries for Waters of the United States]



# Staff Report

Including the Substitute Environmental Documentation

# State Policy for Water Quality Control: State Wetland Definition and Procedures for Discharges of Dredged or Fill Material to Waters of the State

[Also for Inclusion in the Water Quality Control Plan for Ocean Waters of California, and the Water Quality Control Plan for Inland Surface Waters and Enclosed Bays and Estuaries for Waters of the United States]

SCH#: 2011012009

#### Final: Adopted April 2, 2019, and Revised April 6, 2021

Cover page photo credit: State Water Board Staff, Mather Field vernal pool, April 2009



**Contact:** Elizabeth Payne Senior Environmental Scientist Certification and Wetland Program Phone: (916) 341-5579 Email: <u>Elizabeth.Payne@waterboards.ca.gov</u>

# CONTENTS

1.	ACR	ONYMS AND ABBREVIATIONS	IX
2.	EXEC	CUTIVE SUMMARY	1
	2.1	Program Background	2
		Description of Procedures	
		Wetland Definition	3
		Jurisdictional Framework for Wetlands	3
		Delineation Procedures for Wetlands	
		Dredge or Fill Procedures for All Waters of the State	
		Compliance under the Procedures	5
	2.2	Environmental Impacts	5
	2.3	Analysis of Alternatives to the Procedures	6
	2.4	Economic Considerations	6
3. 4.		ANIZATION OF DOCUMENT RODUCTION Purpose of Staff Report	2
	4.2		2
	4.2	CEQA Scoping	
		Technical Advisory Team	
		Interagency Coordinating Committee Informal Stakeholder Outreach	
		Next Steps in the Public Process	
	4.3	State Clearinghouse	7
	4.4	Peer Review	8
	4.5	Economic Considerations	9
	4.6	Approval by OAL	9
	4.7	Submittal of Notice of Decision and Filing Fees	10
	4.8	Submittal to U.S. EPA	11
	4.9	Effective Date of the Procedures	11

5.1	Regulatory Background	1
5.1	Clean Water Act	
	Definition of Terms	
	Porter-Cologne Water Quality Control Act	
	Key Regulatory Differences between the Clean Water Act and the Porter-Cologne Water Quality Control A	Act
	Regulation of Discharges of Dredged or Fill Material in California	
5.2	Overview of the Water Boards' Dredge or Fill Program	2
	Fill & Excavation Projects	
	Dredging Projects	
	Ecological Restoration and Enhancement Projects	
	Compensatory Mitigation Project Type	
5.2.1	Wetland Importance and Current Status	2
	National Wetland Status	2
	California Wetland Status	2
	Impact of Compensatory Mitigation	3
	Stressors to Existing Wetlands	
5.3	Regional Board Basin Plan Provisions Regarding Wetlands	3
5.4	Statewide Initiatives for Wetland Protection	4
	1993: Executive Order W-59-93	4
	1994: Hydromodification, Wetlands and Riparian Technical Advisory Committee	4
	2003: State Water Board Report to Legislature	4
	2004: Workplan for Wetland Protection	4
	2004: General Order for Discharge of Dredged or Fill Materials to Waters Outside of Federal Jurisdiction	4
	2007: Memorandum of Understanding for Water Quality Monitoring	
	2008: State Water Board's Wetlands Resolution	4
	2008: Development of Technical Advisory Team-TAT	4
	2010: Agency Endorsement of Statewide Wetland and Riparian Area Monitoring Program	4
PRO.	ECT DESCRIPTION	4
6.1	Project Objectives	4
6.2	Project Need	4
	Lack of Federal Protection for Some Waters	4
	Inconsistent Wetland Definition and Dredge or Fill Regulation	5
	Performance of Compensatory Mitigation	5
6.3	Policy Changes since January 2019	
	Fields Used for the Cultivation of Rice	5
	Fields Used for the Cultivation of Rice	

	Procedural Exclusion for the Routine and Emergency Operation and Maintenance Activities	
	Procedural Exclusion for Prior Converted Cropland (PCC)	
	Procedural Exclusion for Features used for Agricultural Purposes	
	Definition of a Watershed Plan	
	Climate Change	53
6.4	Wetland Definition	53
6.5	Jurisdictional Framework for Wetlands	55
6.6	Wetland Delineation Procedures	63
6.7	Procedures for Regulation of Dredged or Fill Material to Waters of the State	64
	Project Application Submittal for Individual Orders	65
	Alternatives Analysis Requirement	68
6.8	Water Boards' Review and Approval for Applications for Individual Orders	79
	Application Approval Criteria	
6.9	General Orders	90
6.10 Dredg 6.11	Activities and Areas Excluded from the Application Procedures for Regulation of Discharges ged or Fill Material to Waters of the State Definitions	90
0.11	Ecological Restoration and Enhancement Project	
	Watershed Profile	
	Watershed Plan	
	Watershed Approach	
6.12	Appendix A: State Supplemental Dredge or Fill Guidelines	95
6.13	Project Location	95
	North Coast Region	98
	San Francisco Bay Region	100
	Central Coast Region	
	Los Angeles Region	
	Central Valley Region	
	Lahontan Region	
	Colorado River Basin Region	
	Santa Ana Region	
	San Diego Region	114
6.14	State Hydrologic Regions	
	North Coast Hydrologic Region	
	San Francisco Bay Hydrologic Region	
	Central Coast Hydrologic Region	
	South Coast Hydrologic Region	116

		Central Valley Hydrologic Region	
		Lahontan Hydrologic Region	
		Colorado River Hydrologic Region	
7.	ENVI	RONMENTAL SETTING	119
	7.1	Bioregions	119
	/•1	Modoc Bioregion	
		Klamath/North Coast Bioregion	
		Sacramento Valley Bioregion	
		Bay Area/Delta Bioregion	
		Sierra Bioregion	
		San Joaquin Valley Bioregion	
		Central Coast Bioregion	
		Mojave Desert Bioregion	
		Colorado Desert Bioregion	
		South Coast Bioregion	
	7.2	California Ecosystems	135
	/ • =	Coast Range	
		Cascades	
		Sierra Nevada	
		Central California Foothills and Coastal Mountains	
		Central California Valley	
		Southern California Mountains	
		Eastern Cascade Slopes and Foothills	
		Central Basin and Range	
		Mojave Basin and Range	
		Klamath Mountains and California High North Coast Range	
		Northern Basin and Range	
		Sonoran Basin and Range	
	7.3	General Hydrology	
		Precipitation	
		Runoff	
		Water Surplus and Deficit	
	7.4	Hydrologic Regions of California	
		North Coast Hydrologic Region	
		San Francisco Bay Hydrologic Region	
		Central Coast Hydrologic Region	
		South Coast Hydrologic Region	
		Central Valley Hydrologic Region	
		Lahontan Hydrologic Region	

8.	ENVI	RONMENTAL IMPACTS	152
	8.1	Aesthetics	
	8.2	Agriculture and Forest Resources	
	8.3	Air Quality	
	8.4	Biological Resources	
		Wetland Habitats	
		Biodiversity and Special Status Species	
		Significance Determination	
	8.5	Cultural Resources	
	8.6	Geology and Soils	
	8.7	Greenhouse Gas Emissions	
	8.8	Hazards and Hazardous Materials	
		Methylmercury Exposure	
		Wildlife Hazards to Aircraft	
		Wildfire Hazards to Populated Areas	
		Significance Determination	
	8.9	Hydrology and Water Quality	
	8.10	Land Use and Planning	
	8.11	Mineral Resources	
	8.12	Noise	
	8.13	Population and Housing	
	8.14	Public Health and Vector Control	
	8.15	Public Services	
	8.16	Recreation	
	8.17	Transportation/Traffic	
	8.18	Utilities and Service Systems	
9.	СИМ	ULATIVE IMPACTS	194
	9.1	Cumulative Impacts from Two or More Individual Effects	

	9.2	Past, Present, and Reasonably Foreseeable Future Projects	
10.	ISSUI	ES AND PROCEDURES ALTERNATIVES	196
	10.1	Issue: Applicability of Procedures	
		No-Project Alternative: Do Not Adopt Procedures	
		Adopt Procedures for Non-federal Waters ("Gap") Only	
		Administer CWA Section 404 Program for All State Waters	
		Preferred Alternative: Adopt Uniform Procedures for All State Waters	
	10.2	Issue: Wetlands Definition	
		Do Not Define Wetlands	
		Apply a One-Criterion Test	
		Apply a Two-Criteria Test	
		Apply a Three-Criteria Test	
		Preferred Alternative: Apply a Modified Three-Criteria Test	
	10.3	Issue: Wetlands Delineation Methods	
		Rely on the Corps' Delineation Methods	
		Preferred Alternative: Use Modified Corps' Delineation Methods	
	10.4	Issue: Defining Wetland Waters of the State	
		Include All Areas Meeting the Wetland Definition as Wetland Waters of the State	
		Include Only Natural Areas Meeting the Wetland Definition as Wetland Waters of the State	
		Determine Wetland Waters of the State on a Case-by-case Basis	
		Preferred Alternative: Jurisdictional Framework for Determining Wetland Waters of the State	
	10.5	Issue: Procedures for Regulation of Discharges of Dredged or Fill Material	
		Do Not Provide Uniform Procedures	
		Establish Uniform Permitting Procedures Modeled on Federal Permitting Procedures	
		Preferred Alternative: Establish Uniform Procedures Modeled on Federal Procedures, but Provide Ad Guidance and Requirements	
		Guidance and Requirements	
	10.6	Issue: Exclusions	
		Do Not Exclude Any Activities or Areas	
		Preferred Alternative: Exclude All CWA Section 404(f)(1) Activities and Areas	
11.	ECON	IOMIC CONSIDERATIONS	207
	11.1	Baseline for the Analysis	
	11.2	Estimated Extent of Current Consistency with Procedures	
	11.3	Compliance Methods and Costs	216
12.	REFE	RENCES	228

# TABLES

Table 4-1: Interagency Coordination Committee Meetings and Key Agenda Topics	5
Table 4-2: Outreach Meetings and Presentations with Interested Groups	5
Table 7-1: Area of Wetlands and other waters (in acres) by Water Board Region	
Table 8-1. Aesthetics Categorical Impacts and Significance Determinations	
Table 8-2. Agriculture and Forestry Impacts and Significance Determinations	
Table 8-3. Air Quality Categorical Impacts and Significance Determinations	
Table 8-4. Summary of Acreage by Wetland Type in California	
Table 8-5. Biological Resources Categorical Impacts and Significance Determinations	
Table 8-6. Cultural Resources Categorical Impacts and Significance Determination	164
Table 8-7. Geology and Soils Categorical Impacts and Significance Determinations	
Table 8-8. Greenhouse Gas Emissions Categorical Impacts and Significance Determinations	168
Table 8-9. Hazards and Hazardous Materials Categorical Impacts and Significance Determinations	172
Table 8-10. Hydrology and Water Quality Categorical Impacts and Significance Determinations	
Table 8-11. Land Use and Planning Categorical Impacts and Significance Determinations	178
Table 8-12. Mineral Resources Categorical Impacts and Significance Determinations	179
Table 8-13. Noise Categorical Impacts and Significance Determinations	
Table 8-14: California County Growth Projections	
Table 8-15. Population and Housing Categorical Impacts and Significance Determinations	
Table 8-16. Public Health and Vector Control Categorical Impacts and Significance Determinations	
Table 8-17. Public Services Categorical Impacts and Significance Determinations	
Table 8-18. Recreation Categorical Impacts and Significance Determinations	
Table 8-19. Transportation/Traffic Categorical Impacts and Significance Determinations	190
Table 8-20. Utilities and Service Systems Categorical Impacts and Significance Determinations	192

# FIGURES

Figure 1: Fill & Excavation Projects by Project Type	23
Figure 2. Wetlands of the Central Valley of California, circa 1820 (left) and 1990 (right) (Dahl and Allord, 19	
Figure 3: Informational Flowchart for Determining if a Wetland is a Water of the State	62
Figure 4: Regional Water Board Jurisdictional Boundaries	97
Figure 5: North Coast Region	99
Figure 6: San Francisco Bay Region	101
Figure 7: Central Coast Region	103
Figure 8: The Los Angeles Region	105
Figure 9: Central Valley Region	107
Figure 10: Lahontan Region	109
Figure 11: Colorado River Basin Region	111
Figure 12: Santa Ana Region	113
Figure 13: San Diego Region	115
Figure 14. California Bioregions (California Department of Forestry and Fire Protection (CDF), 2011)	120
Figure 15: Level III Ecoregions of California (U.S. EPA, 2013a)	137
Figure 16. Annual Precipitation Rates in California (CDF, 2011)	146
Figure 17. Hydrologic Regions and Groundwater in California (California DWR, 2003)	148
Figure 18. Important Farmland in California, 2010 (Source: Farmland Mapping and Monitoring Program)	155
Figure 19. Federal Lands and Indian Reservations in California	156
Figure 20. Distinguishing features and examples of habitats in the Palustrine System (Cowardin et al., 1979)	161
Figure 21: Year 2060 Population Projections (California Department of Finance, 2013)	183

# **1.** ACRONYMS AND ABBREVIATIONS

APA	Administrative Procedure Act
BU	Beneficial Use
CALFED	California Bay-Delta Program
CBC	California Biodiversity Council
CCC	California Coastal Commission
CCR	California Code of Regulations
CDF	California Department of Forestry and Fire Protection
CDFW	California Department of Fish and Wildlife
CEQA	California Environmental Quality Act
CERES	California Environmental Resources Evaluation System
CIWQS	California Integrated Water Quality System
CNDDB	California Natural Diversity Database
Corps	United States Army Corps of Engineers
CRAM	California Rapid Assessment Method
CWA	Clean Water Act
CWMW	California Wetland Monitoring Workgroup
DPW	Department of Public Works
DWR	Department of Water Resources
EIR	Environmental Impact Report
ELI	Environmental Law Institute
ESA	Endangered Species Act
FAA	Federal Aviation Administration
FY	Fiscal Year
GHG	Greenhouse Gas
НСР	Habitat Conservation Plan
Hydromod TAC	Hydromodification Technical Advisory Committee
ICC	Interagency Coordinating Committee

IPCC	Intergovernmental Panel on Climate Change
LCP	Local Coastal Program
LEDPA	least environmentally damaging practicable alternative
LTS	Less Than Significant
MOU	Memorandum of Understanding
NCCP	Natural Community Conservation Plan
NI	No Impact
NOD	Notice of Determination
NOP	Notice of Preparation
NPDES	National Pollutant Discharge Elimination System
NRCS	Natural Resource Conservation Service
NWP	Corps Nationwide Permit
OAL	Office of Administrative Law
SCH	State Clearinghouse
SCWRP	Southern California Wetlands Recovery Project
SED	Substitute Environmental Documentation
SEZs	Stream Environment Zones
SFEI	San Francisco Estuary Institute
SWANCC	Solid Waste Agency of Northern Cook County v. U.S. Army Corps of Engineers
SWRCB	California State Water Resources Control Board
T&E	Threatened and Endangered
ТАТ	Technical Advisory Team
U.S. EPA	United States Environmental Protection Agency
USFWS	United States Fish and Wildlife Service
USGS	United States Geological Survey
WDR	Waste Discharge Requirements
WEF	Water Education Fund

# **2. EXECUTIVE SUMMARY**

The State Water Resources Control Board (State Water Board) prepared this Staff Report, including Substitute Environmental Documentation (SED) (Staff Report) to evaluate the potential environmental effects of adopting the State Wetland Definition and Procedures for Dredged or Fill Material to Waters of the State (Procedures) and comply with other requirements related to the development and adoption of water quality control plans and policies for water quality control. Previous drafts of the Procedures have been referred to by the State Water Board as the Water Quality Control Policy for Wetland Area Protection and Dredged or Fill Permitting. However, the decision was made to also adopt the Procedures as a plan amendment to both the existing Water Quality Control Plan for Ocean Waters of California, and the forthcoming Water Quality Control Plan for Inland Surface Waters and Enclosed Bays and Estuaries of California for waters of the United States. The title was shortened to better communicate the dredge or fill procedures apply to all waters of the state, including both waters of the United States (used interchangeably with "waters of the U.S.") and waters of the state outside of federal jurisdiction, regardless of whether they meet the definition of a "wetland." In addition, by adopting the Procedures as amendments to water quality control plans, they will automatically supersede any conflicting provisions in the Regional Water Quality Control Boards' (Regional Water Boards) water quality control plans for waters of the United States. Further, as state policy for water quality control, the Procedures will also apply to the State and Regional Water Boards (collectively, Water Boards) for all waters of the state.<sup>1,2</sup>

The Procedures consist of the following components: (1) a wetland definition (2) a framework for determining if a feature that meets the wetland definition is a water of the state, (3) wetland delineation procedures, and (4) procedures for application submittal, and the review and approval of water quality certifications, waste discharge requirements, and waivers of waste discharge requirements for dredge or fill activities (henceforth collectively referred to as Orders). The State Water Board has developed the Procedures and this report in compliance with existing regulatory requirements.

The State Water Board developed the Procedures to address several important issues. First, there is need to strengthen protections for waters of the state that are no longer protected under the Clean Water Act (CWA) due to U.S. Supreme Court decisions, since the Water Boards have historically relied on CWA protections in dredge or fill discharge permitting practices. Second, there is inconsistency

<sup>&</sup>lt;sup>1</sup> Water Code section 13170.

<sup>&</sup>lt;sup>2</sup> The Procedures will be incorporated into the water quality control plans for (1) Inland Surface Waters Enclosed Bays and Estuaries for waters for which water quality standards are required by the Federal Water Pollution Control Act and acts amendatory thereof or supplementary thereto and (2) Ocean Waters of California. Future incorporation of the Procedures, as adopted, into the water quality control plans will be considered nonsubstantive amendments. At that time, formatting and other organizational edits necessary for incorporation into the water quality control plans will be addressed.

across the Water Boards in requirements for discharges of dredged or fill material into waters of the state, including wetlands. There is no single accepted definition of wetlands at the state level, and the Water Boards may have different requirements and levels of analysis with regard to the issuance of dredge or fill Orders. Third, current regulations have not been adequate to prevent losses in the quantity and quality of wetlands in California, where there have been especially profound historical losses of wetlands.

# 2.1 Program Background

The State Water Board has developed the Procedures in the context of existing regulatory framework for the discharge of dredged or fill material to waters of the state. At the federal level, the CWA is the primary mechanism by which agencies regulate discharges to waters of the United States. The primary framework for protecting water quality at the state level is the Porter-Cologne Water Quality Control Act at Water Code section 13000 et seq. (Porter-Cologne Act), which requires waste discharge requirements (WDRs) for any discharge of waste, which includes discharges of dredged or fill material, that could affect the quality of waters of the state.<sup>3</sup>

Under the CWA, in order to discharge dredged or fill material into waters of the United States, applicants must obtain a CWA section 404 permit from the U.S. Army Corps of Engineers (Corps) and a section 401 water quality certification (401 certification) from the State Water Board or one of nine Regional Water Quality Control Boards (collectively, Water Boards) verifying that the project will comply with state water quality standards. In California, the Porter-Cologne Act requires that any discharge that could affect the quality of waters of the state, including waters that are not under federal jurisdiction, be permitted through WDRs. 401 certifications issued by the Water Boards also serve as WDRs under State Water Board Water Quality Order 2003-0017-DWQ.

When the Corps issues individual section 404 permits, applicants are subject to comprehensive review under the U.S. EPA's 404(b)(1) (40 CFR part 230) "Guidelines for Specification of Disposal Sites for Dredge or Fill Material (federal Guidelines)." Under these regulations, the applicant must demonstrate that the following three sequential steps have been taken to reduce impacts to federal waters: 1) all practicable measures to avoid impacts must be exhausted; 2) minimization measures must be incorporated into the project design to further reduce any remaining impacts; and 3) if after all practicable avoidance and minimization measures have been applied, the applicant must provide compensatory mitigation for any unavoidable impacts. One of the requirements set forth by the federal Guidelines is that the applicant is required to provide an alternative analysis which is used by the Corps to select the least environmentally damaging practicable alternative (LEDPA) for the project. General

<sup>&</sup>lt;sup>3</sup> Water Code §§ 13260, 13263.

permits issued by the Corps address specific classes of dredge or fill discharge activities that are similar in nature and/or involve the same or similar types of possible adverse effects which would cause only minimal environmental effects. The Corps issues a variety of general permits, including regional general permits (which cover a specific geographic area), programmatic general permits (for existing local, state or other federal programs) that protect waters of the United States to the standards of the CWA section 404 program, and nationwide general permits which cover types of activities such as linear transportation crossings, bank stabilization activities, and aquatic habitat restoration, establishment, and enhancement projects.

For Corps-issued general permits, an applicant need only qualify for the permit since the permit is already issued. For some general permits, the applicant notifies the Corps before initiating dredge or fill activities to waters of the U.S. (notification is not required for select permits), and for others, the applicant can notify the Corps after initiating activities. When the Corps issues a general permit, all project review requirements of the federal Guidelines, including the alternatives analysis requirement, are satisfied for the applicant at a programmatic level.

The Water Boards have issued 401 certifications for some general permits issued by the Corps. These include, but are not limited to, regional general permits for emergency projects and some classes of nationwide permits that are exempt for review under California's Environmental Quality Act (CEQA). If an applicant believes a project qualifies to enroll under a 401 certification for a Corps general permit, the applicant need only file a Notice of Intent (NOI) for review by the Water Boards. Otherwise, the project proponent would submit an application for an individual 401 certification.

## **Description of Procedures**

The Procedures consist of the following main components: (1) a statewide wetland definition; (2) a framework for determining if a feature that meets the wetland definition is a water of the state; (3) wetland delineation procedures; and (4) procedures for regulation of discharges of dredged or fill material that apply to all waters of the state (including wetlands).

#### **Wetland Definition**

The statewide wetland definition is intended to provide clear and consistent direction for determining whether an aquatic feature is a wetland. This definition does not affect the meaning of "waters of the state" as it pertains to the Water Boards' jurisdiction pursuant to the Porter-Cologne Act, nor does it modify the current authorities of the Water Boards to protect water quality. Rather, a statewide wetland definition would provide consistent identification standards for certain types of aquatic features that are sometimes difficult to identify in the field, and for which current policy does not provide adequate guidance.

## **Jurisdictional Framework for Wetlands**

The Water Code defines "waters of the state" broadly to include "any surface water or groundwater, including saline waters, within the boundaries of the state." The Procedures include a jurisdictional

framework for determining if a feature that meets the wetland definition is a water of the state. If an aquatic feature meets the wetland definition, the burden is on the applicant to demonstrate that the wetland is not a water of the state. The jurisdictional framework considers all natural wetlands, wetlands created by modification of waters of the state, and wetlands that meet current or historic definitions of "waters of the U.S.," to be waters of the state. In addition, the jurisdictional framework considers artificial wetlands that meet specific criteria to be waters of the state. An artificial wetland would be considered a water of the state if it was 1) created as mitigation for impacts to other waters of the state; 2) identified in a water quality control plan as a water of the state; 3) a result of historic human activity and has become a relatively permanent part of the natural landscape; or 4) greater than or equal to one acre in size with exceptions for artificial wetlands that were constructed for certain purposes.

#### **Delineation Procedures for Wetlands**

The Procedures provide wetland delineation procedures, by incorporating the established delineation procedures set forth by the Corps. The Corps' delineation procedures will be used to determine if an area meets the wetland definition in the Procedures.

The Procedures do not include definitions or delineation procedures for non-wetland aquatic features.

#### Dredge or Fill Procedures for All Waters of the State

The Procedures supplement existing application submittal and review requirements for the regulation of discharges of dredged or fill material into all waters of the state (regardless of whether the waters of the state in question also meet the definition of wetlands). It would establish procedures for the Water Boards' review and approval of individual 401 certifications and WDRs (collectively, Orders) for these discharges. The Water Boards may issue an Order if, in general, an applicant has shown that:

- A sequence of actions was taken to first avoid, then to minimize, and lastly mitigate for adverse impacts to waters of the state;
- The potential impacts will not contribute to a net loss of the overall abundance, diversity, and condition of aquatic resources in a watershed;
- The discharge of dredged or fill material will not violate water quality standards and will be consistent with all applicable water quality control plans and policies for water quality control; and
- The discharge of dredged or fill material will not cause or contribute to significant degradation of the waters of the state.

The Water Boards would require an applicant to comply with the "State Supplemental Dredge or Fill Guidelines" (State Guidelines), included in Appendix A of the Procedures. The State Guidelines include relevant portions of the federal Guidelines. Full integration of the federal Guidelines was not possible

due to jurisdictional and procedural differences. Therefore, relevant sections of the federal Guidelines were retained, and non-applicable sections were excluded. Global changes and/or deletions were made to translate federal terms to the state equivalent, and account for existing state regulations.

#### **Compliance under the Procedures**

On average, 80 percent of dredge or fill Orders issued by the Water Boards are individual section 401 water quality certifications for Corps' section 404 permits. Since the Procedures largely incorporate the federal Guidelines, much of the avoidance, minimization and mitigation requirements of the Procedures are already applied under the federal Guidelines and the Corps' current practices.

Another 19 percent of projects are regulated by general orders issued by the Water Boards for discharges that impact waters of the state that are also under federal jurisdiction or discharges to waters of the state only. When developing general orders, the Water Boards conduct programmatic analyses and include requirements to ensure that discharges that qualify for coverage under the general orders have only minimal impacts on aquatic resources. The Water Boards also review individual projects to determine whether they qualify for enrollment under these general orders. The Procedures do not include any new requirements for general orders issued by the Water Boards.

The remaining one percent of Orders are WDRs for discharges to waters of the state that are not under federal jurisdiction. The Procedures include requirements that apply to individual WDRs for discharges of dredged or fill material to waters of the state that are outside of federal jurisdiction.

Finally, all of the Water Boards are currently applying all or some of the elements of the Procedures to individual Orders. However, it is not possible to determine the full extent of each of the Water Boards' requirements simply by reviewing Basin Plans and existing Orders. This inconsistency, which creates uncertainty for the regulated community, is one of the main reasons for these Procedures – to make regulation of dredged or fill material to waters of the state consistent across the Water Boards.

# 2.2 Environmental Impacts

The environmental impacts associated with the Procedures are evaluated in this Staff Report on a programmatic level. As such, this Staff Report is not as detailed as an environmental document that would be used to analyze an individual discharge of dredged or fill material project that would be regulated under the Procedures. The State Water Board expects future environmental reviews of projects that are subject to the Procedures to identify project-specific environmental effects. At that time, the lead agency must identify any project-specific significant environmental effects and adopt all feasible alternatives and mitigation for these effects. If no feasible mitigation or alternatives are available, the lead agency must adopt a statement of overriding considerations before approving the project, as required by CEQA.

Staff cannot predict the exact nature of environmental effects associated with future individual projects because such forecasting would require knowledge of future projects (e.g., scope, scale, location, and

design) throughout the state.<sup>4</sup> However, the programmatic environmental impacts assessment may be representative of the types and magnitude of project-specific environmental effects. The State Water Board intends for the Procedures to provide consistent identification of wetlands, and to strengthen efforts to avoid and minimize impacts to all waters of the state, through consistent application submittal and review requirements. This consistency may result in a greater avoidance, minimization, and compensation for impacts to waters of the state and reduction of discharges of dredged or fill material, potentially resulting in the protection and retention of a greater proportion of aquatic resources relative to existing regulatory practice.

Further, given the relatively small number of projects that might be regulated significantly differently under the Procedures, compared to the existing regulatory framework, the State Water Board has determined that the programmatic environmental effect on all environmental impact categories will be less than significant, or there will be no impact. As such, the Procedures will not result in any cumulatively considerable impacts when combined with other past, present, or reasonably foreseeable related projects.

## 2.3 Analysis of Alternatives to the Procedures

Although the Procedures would not have any significant effects, the State Water Board considered a range of alternatives to the Procedures. These alternatives address applicability of the Procedures (no procedures, adoption of procedures for non-federal waters only, and administration of CWA section 404 program for all waters), the wetland definition (no statewide wetland definition, one two or three parameter definition), jurisdictional framework for determining whether a wetland is a water of the state (case-by-case determinations, all wetlands, all natural wetlands, categorical inclusions and exclusions), wetland delineation methods, procedures for the regulation of discharges of dredged or fill material (no uniform permitting procedures, uniform permitting procedures based on Corps procedures). Ultimately, however, the requirements of the Procedures represent the best option for meeting the objectives of the Water Boards while avoiding significant impacts.

## 2.4 Economic Considerations

This Staff Report analyzes and explains potential costs of implementing the Procedures. The Procedures provide flexibility as to the extent of the required environmental analysis associated with application submittal and review requirements. Under existing regulatory practice, applicants are likely to compile

<sup>&</sup>lt;sup>4</sup> According to 23 CCR § 3777(c), the "environmental analysis shall take into account a reasonable range of environmental, economic, and technical factors, population and geographic areas, and specific sites, but the board shall not be required to conduct a site-specific project level analysis of the methods of compliance, which CEQA may otherwise require of those agencies who are responsible for complying with the plan or policy when they determine the manner in which they will comply."

extensive documentation of environmental impacts, site design, stormwater controls, mitigation strategies, and other relevant factors, especially if the project is subject to review under CEQA. As such, analysis to examine alternatives that would avoid or minimize impacts to waters of the state may represent a small portion of the costs of the existing analysis. Projects that are less complex may not be subject to CEQA review. As such, the level of effort that would be needed would likely be commensurate with the scope and potential for adverse environmental impacts on the aquatic environment.

An environmental analysis for an individual project may or may not result in identifying alternate project designs that avoid or minimize adverse environmental impacts, including cumulative impacts. Whether such analysis leads to project design alterations with implications for overall project costs is also unknown. Design changes associated with avoiding areas recurrently inundated with water could lead to costs (e.g., if permit applicants are required to move the project to a more expensive upland lot away from wetlands) or cost savings (e.g., if design or site alterations lead to less extensive alterations or construction).

Since impacts to waters of the state are currently subject to compensatory mitigation requirements, the Procedures are not likely to significantly change compensatory mitigation requirements on a statewide basis. However, there may be some minor increases or decreases in compensatory mitigation project requirements at the project level. For example, if the Procedures result in a decrease of impacts to waters of the state for an individual project, there may be a decrease in the quantity of compensatory mitigation that would be required for those impacts. As such, there may be some indirect cost savings to project developers due to avoided compensatory mitigation requirements. For some individual projects, the converse may be true.

# **3.** ORGANIZATION OF DOCUMENT

This Staff Report identifies and evaluates potential adverse impacts to the environment from adoption of the Procedures and proposes necessary measures to reduce any potential adverse impacts to a less than significant level. This Staff Report includes the following sections:

- Section 4: Introduction provides an overview of the purpose of the report and a discussion of the regulatory requirements fulfilled by this Staff Report.
- Section 5: Project Background provides background information for the Procedures, including the regulatory background, Water Board program information, wetland importance and trends, and existing wetland regulations and initiatives in California.
- Section 6: Project Description provides an overview of the project need, objectives, location, and methods of compliance with the Procedures.
- Section 7: Environmental Setting provides a description of California's bioregions, ecosystems, hydrology, and hydrologic regions.
- Section 8: Environmental Impacts describes the potential environmental impacts of the Procedures.
- Section 9: Cumulative Impacts describes the potentially cumulatively considerable impacts of the Procedures in combination with past, present, and reasonably foreseeable future projects.
- Section 10: Alternatives describes a reasonable range of potentially feasible alternatives that would attain the basic objectives of the Procedures.
- Section 11: Economic Considerations provides an analysis of compliance with the Procedures, methods for achieving compliance, and the cost of those methods.

# 4. INTRODUCTION

This section provides an overview of the steps necessary for adoption of the Procedures. Section 4.1 provides the purpose of the Staff Report for the Procedures. Section 4.2 outlines the scoping process for the Procedures. Section 4.3 describes the State Water Board's compliance with the California Environmental Quality Act (CEQA) and public noticing requirements. Steps taken to obtain scientific peer review for specific elements of the Procedures are outlined in section 4.4. The rationale for providing an economic analysis as part of the Staff Report is described in section 4.5. Sections 4.6 - 4.8 describes the Procedures adoption process. Section 4.9 sets timing for implementation of the Procedures after adoption.

## 4.1 Purpose of Staff Report

The State Water Board must comply with CEQA<sup>5</sup> when adopting water quality control plans and policies. CEQA, adopted as state law in 1970, is meant to inform citizens and decision makers about all potential significant environmental impacts of a project (e.g., water and air quality, wildlife and habitats, public health and safety). The CEQA process also includes a thorough public review of the project and its potential impacts.

State Water Board staff prepared this Staff Report in compliance with the California Code of Regulations (CCR), title 23, §3775, et. seq. to identify, evaluate, and minimize potential adverse impacts to the environment from adoption of the Procedures. The Secretary for Natural Resources has certified the State Water Board's water quality planning process as an environmental regulatory program<sup>6</sup> meeting the requirements of CEQA and Public Resources Code section 21080.5. The CCR<sup>7</sup> requires the State Water Board to prepare a report that, at a minimum, contains:

- (1) A brief description of the proposed project (Procedures);
- (2) An identification of any significant or potentially significant adverse environmental impacts of the Procedures;
- (3) An analysis of reasonable alternatives to the Procedures, and mitigation measures to avoid or reduce any significant or potentially significant adverse environmental impacts; and
- (4) An environmental analysis of the reasonably foreseeable methods of compliance.

This Staff Report fulfills the State Water Board's requirements for preparation of an environmental document for public review and is part of the substitute environmental documentation required to support the

<sup>&</sup>lt;sup>5</sup> Pub. Res. Code, CWC §13147 et seq.

<sup>&</sup>lt;sup>6</sup> Cal. Code Regs. tit. 14, §15251(g).

<sup>&</sup>lt;sup>7</sup> 23 CCR §3775 et seq.

Procedures. Other relevant documents used in the development of the Procedures will be included in the administrative record, and will be made available on the <u>State Water Board's website</u> for the Procedures.<sup>8</sup>

## 4.2 CEQA Scoping

Public participation is an essential part of the CEQA process. Early consultation with the public and other agencies, also called scoping, provides the opportunity to identify the range of actions, alternatives, mitigation measures, and significant effects to be analyzed in depth in the environmental document.

The State Water Board held a public CEQA scoping meeting for the Procedures on April 5, 2007. That initial effort was subsequently abandoned, and a new approach was developed (initiated by Resolution 2008-0026 in April 2008). New scoping sessions were held on August 18 and 20, 2008.<sup>9</sup>

On January 5, 2011, the State Water Board released an initial study of potential environmental impacts (State Water Board, 2011), and posted notice of its intent to hold a second round of scoping meetings on January 31, 2011 and February 8, 2011. Scoping also included formal consultation with agency and academic wetland scientists who were convened as a Technical Advisory Team (TAT); consultation with representatives from other regulatory agencies with authorities related to surface water permitting; and various informational stakeholder outreach meetings. These scoping efforts are described in more detail below.

The State Water Board received comment letters from 66 individuals or agencies during the noticed comment period from January 5, 2011 through May 20, 2011 as follows:<sup>10</sup> sixteen from business and industry interest groups; sixteen from environmental advocacy groups; two from federal agencies; twenty-five from regulated California state and local agencies; and three from other California state regulatory agencies. The State Water Board staff has since regularly consulted with various groups of interested parties, and other state and federal agencies. In addition, 8,023 form letters were received in September 2011, from members or supporters of environmental advocacy groups. The alternatives to the Procedures that the State Water Board considered were largely based upon comments and alternative proposals received from various stakeholder groups and interested persons as an early part of the public process.

## **Technical Advisory Team**

Water Board staff recognized very early in the Procedures development process that independent scientific analysis would be needed to support key policy elements, especially the consideration of a wetland definition for use in the Water Quality Certification program, statewide. In the summer of 2008, the San Francisco Estuary

<sup>&</sup>lt;sup>8</sup> The State Water Board's website can be accessed at: <u>http://www.waterboards.ca.gov/</u>

<sup>&</sup>lt;sup>9</sup> Information about the scoping meetings are located on the State Water Board's web site at

http://www.waterboards.ca.gov/water\_issues/programs/cwa401/wrapp.shtml#historical

<sup>&</sup>lt;sup>10</sup> Notices, the initial study, presentations, public comments, and other Information about the 2011scoping meetings and public comments are posted on the State Water Board's web site at <a href="http://www.waterboards.ca.gov/water\_issues/programs/cwa401/wrapp.shtml#recent">http://www.waterboards.ca.gov/water\_issues/programs/cwa401/wrapp.shtml#recent</a>

Institute (SFEI) was contracted to convene a TAT whose purpose would be to recommend a wetland definition and wetland delineation methods to Water Board staff. This TAT was given the mission to:

"...compare existing alternative wetland definitions, classification systems, and delineation methods in terms of their ability to protect the State's wetland resources, beneficial uses, and ecological services...[and] to (1) assemble existing definitions, classification systems, and delineation methods; (2) compare them in terms of comprehensive wetland protection; (3) recommend choices; and (4) illustrate our deliberations with case studies."

SFEI appointed Josh Collins, PhD, to lead this effort. Dr. Collins in turn recruited a team of respected scientists with extensive experience in wetland science and policy. Team members were drawn from research institutes, private consulting practice, and from state, federal and local agencies, including senior staff of the Corps. Water Board staff liaisons from the State Water Board and the San Francisco Bay Regional Water Quality Control Board were assigned to the TAT to participate in the deliberations and to provide a communication channel between the TAT and Water Board staff.

The TAT fulfilled its assigned duties through a well-documented process in which existing wetland definitions from around the U.S. and the world were compared. Special attention was given to definitions in use for wetland regulatory programs. The TAT found that creation of a new definition would better serve the purposes of the Procedures than existing definitions. After the TAT recommended a definition to Water Board staff, it turned its attention to wetland delineation methods, and ultimately recommended the Corps' wetland delineation methods to the Water Board for application under the Procedures.

The TAT's methods and results are presented in a series of four technical memoranda to the Water Board. These memoranda were released and revised between June 2009 and September 2012. The final versions of these memoranda were published after consultation with Water Board staff and consideration of peer review comments. Water Board staff have used these memoranda in the development of the Procedures.

#### **Interagency Coordinating Committee**

Water Board staff conducted routine consultation with other regulatory agencies with authorities pertaining to wetlands in the development of the Procedures. This consultation was conducted through an Interagency Coordinating Committee (ICC) that was convened for this purpose. The ICC consisted of senior staff representatives from the agencies listed in Table 4-1 below, including the Assistant Deputy Director for the Division of Water Quality at the State Water Board and the Assistant Executive Officer of the San Francisco Bay Regional Water Quality Control Board, and senior scientists from SFEI. Six meetings of the ICC were convened, as shown in **Table 4-1**.

Table 4-1: Agencies Participating in the Interagency Coordination Committee		
State Agencies	Federal Agencies	
California Department of Fish and Wildlife (formerly	U.S. Army Corps of Engineers, Sacramento, San	
Fish and Game)	Francisco and Los Angeles Districts	

California Department of Forestry and Fire Protection	U.S. Environmental Protection Agency – Region 9
California Coastal Commission	U.S. Fish and Wildlife Service
	U.S. Department of Agriculture – Natural Resources Conservation Service

Table 4-1: Interagency Coordination Committee Meetings and Key Agenda Topics			
Meeting Dates	Key Agenda Topics		
November 21, 2008	Presentation of procedures development goals and ideas; Introduction of draft wetland definition		
August 27, 2009	Discuss first draft definition		
May 20, 2010	Summary of procedures; Presentation of delineation method		
Nov. 18, 2011	Presentation of TAT Memo 4 – Delineation; Summary of Water Boards steering committee decisions on development of procedures		
March 15, 2012	Presentation of wetland definition as revised in response to peer review; Summary of current proposals		
August 16, 2012	Review key provisions; Comparison to Corps regulations; implementation strategy		

The ICC members provided many helpful and informative recommendations to Water Board staff. Most comments were focused on how implementation of the Procedures might conflict with those agencies existing regulatory programs. These comments were carefully considered by Water Board staff in the drafting of the Procedures.

#### **Informal Stakeholder Outreach**

Opportunities for outreach occurred when various organizations invited State Water Board staff to make presentations on the Procedures and its development process. Individuals and representatives of interest groups also requested meetings with staff to present concerns, ideas, and opinions regarding the Procedures. These are listed in Table 4-2.

Table 4-2: Outreach Meetings and Presentations with Interested Groups				
Date	Group/Event	Topics		
May 20, 2008	Northern California Conservation Partners meeting with staff	Advocates for mitigation planning and banking businesses met with staff to describe concerns and ideas from the mitigation banking industry		

July 23, 2008	Bay Planning Council regular meeting and workshop	Staff delivered a presentation on the Procedures as one agenda item
October 30, 2008	Urban Water Institute 7 <sup>th</sup> Annual Clean Water Conference	Staff delivered a presentation on the Procedures as one program topic
February 26, 2009	Road Ecology Management Conference for Caltrans staff	Staff delivered a presentation on the Procedures as one program topic
February 7, 2010	San Francisco Bay Wetlands Monitoring Group – Volunteer Monitoring Workshop	Staff delivered a presentation on aspects of the Procedures pertaining to wetland monitoring
June-July 2010	Informal stakeholder meetings	Meetings to hear comments on potential procedure issues with stakeholders representing: (1) agriculture, timber and range; (2) business; (3) environmental; (4) federal and tribal; (5) public health; and (6) local agencies
Oct-Nov 2012	Informal stakeholder meetings	Meetings to hear comments on Procedures with stakeholders representing (1) Corps and (2) wetland restoration
April 2013	Informal stakeholder meetings	Meetings to hear comments on Procedures with stakeholders representing: (1) business; (2) utilities; (3) environmental; and (4) wetland restoration
April-May 2016	Informal stakeholder meetings	Meetings to discuss any outstanding issues prior to public release
June-July 2016	Staff Workshops	Meetings to discuss Procedures and answer any questions prior to submission of written comments
July 19, 2016	Board Hearing	Hearing held for the State Water Board to hear comments on the Procedures
August 2017	Staff Workshops	Meetings to discuss Procedures and answer any questions prior to submission of written comments
September 6, 2017	Board Hearing	Hearing held to for the State Water Board to hear comments on the Procedures
January 9, 2019	Staff Workshop	Staff delivered a presentation on the Procedures, and answered any questions
January 22, 2019	Board Workshop	Workshop held for the State Water Board to hear comments on the Procedures

February 6, 2019	Staff Workshop	Staff delivered a presentation on clarifying language in the Procedures, answered any questions, and identified stakeholders' remaining policy concerns
March 5, 2019	Board Workshop	Workshop held for the State Water Board to hear comments on the clarifying language in the Procedures, and stakeholders' remaining policy concerns

#### **Next Steps in the Public Process**

A revised version of the Procedures, draft Staff Report, and other relevant information was circulated for public comment on July 21, 2017. A revised version of the draft Procedures, draft Staff Report, response to comments received, and other relevant information was noticed on January 3, 2019. At the January 22 State Water Board Workshop, staff received direction to work with stakeholders and identify areas of the Procedures that could be clarified and remaining policy concerns. As a result of this additional stakeholder outreach, staff released two documents on February 22, 2019: 1) State Wetland Definition and Procedures for Discharges of Dredged or Fill Material to Waters of the State – Clarifications made to the January 2019 Version; and 2) Stakeholder Requested Policy Changes. The State Water Board held a Board Workshop on March 5, 2019 to discuss the two documents and receive feedback from stakeholders. Revised documents, including the Procedures, the Staff Report, and Response to Comments received on the 2017 draft Procedures, were released to the public on March 22, 2019. The revised documents will be presented and considered for adoption by the State Water Board at a public meeting on April 2, 2019. If adopted, the regulatory provisions of the Procedures must be approved by the Office of Administrative Law (OAL), and a Notice of Decision and fees must be submitted to the California Resources Agency. The State Water Board would also submit the adopted Procedures and supporting documentation to the United States Environmental Protection Agency (U.S. EPA) for informational purposes.

## 4.3 State Clearinghouse

The State Clearinghouse was established in 1973, as a division of the Governor's Office of Planning and Research. The State Clearinghouse coordinates the distribution and State-level review of CEQA documents,<sup>11</sup> and provides information and assistance on the environmental review process. Public agencies that are responsible for preparing CEQA environmental documents for proposed projects must make those documents available for public review. All Notices of Preparations (NOPs), draft Environmental Impact Reports (EIRs), and draft Negative Declarations for projects that involve a California state agency or area of statewide,

<sup>&</sup>lt;sup>11</sup> The CEQA Guidelines, Cal. Code Regs. tit. 14, §15000 et seq., describes the State Clearinghouse's roles and responsibilities regarding environmental review.

regional, or area-wide significance must be submitted to the State Clearinghouse.<sup>12</sup> The State Clearinghouse distributes these documents to relevant California state agencies and coordinates the transmittal of California state comments back to the Lead Agency. The minimum review period for EIRs is 45 days. If a project requires discretionary approval from a State agency, a Notice of Determination (NOD) must also be filed with the State Clearinghouse.<sup>13</sup> The filing of the NOD begins a 30-calendar-day statute of limitations on court challenges to the project approval under CEQA. The State Clearinghouse maintains a searchable computerized information system ("CEQAnet") of all environmental documents it processes, which is available for use by other State agencies, local governments, and project applicants.<sup>14</sup>

Exempt regulatory programs, such as the Water Boards' water quality planning process, are not required to use the State Clearinghouse. The Water Boards are independently responsible for noticing, posting, and circulating environmental documents to the public and relevant state and federal agencies. However, exempt regulatory programs may submit documents to the State Clearinghouse in order to widen the circulation of the documents and ensure broader public participation. Accordingly, the State Clearinghouse was used for the posting and circulation of environmental documents for the Procedures, in addition to posting the documents on the State Water Board's program website<sup>15</sup> and emailing interested parties. The State Water Board has filed a NOP (1/7/2011) for an initial study checklist and a draft EIR<sup>16</sup> with the State Clearinghouse, and has posted notice of CEQA scoping meetings through the State Clearinghouse.

## 4.4 **Peer Review**

State law (Health and Safety Code §57004) requires that when departments in the California Environmental Protection Agency (including the State Water Board) adopt plans, policies, amendments or regulations that have a scientific basis, the scientific data and analysis which serve as the basis for the regulation must undergo peer review. The State Water Board provides strict guidelines for these peer reviews.<sup>17</sup> The peer reviewer's responsibility is to determine whether the scientific findings, conclusions, and assumptions are based upon sound scientific knowledge, methods, and practices. Peer reviewers must not have been involved in any way with the development of the state agency proposal. The number of reviewers and the specialties represented should be appropriate to the complexity of the issue.

The State Water Board has contracted with the University of California to provide independent scientific peer review services prior to adoption of any regulation. The results of the peer review, along with staff

 $<sup>^{\</sup>rm 12}$  Cal. Code Regs. tit. 14, §15205 and §15206.

<sup>&</sup>lt;sup>13</sup> Cal. Code Regs. tit. 14, §15075.

<sup>&</sup>lt;sup>14</sup> See http://www.ceqanet.ca.gov/.

<sup>&</sup>lt;sup>15</sup> See <u>http://www.waterboards.ca.gov/water\_issues/programs/cwa401/wrapp.shtml</u>.

<sup>&</sup>lt;sup>16</sup> See SCH # 2011012009.

<sup>&</sup>lt;sup>17</sup> See <u>http://www.waterboards.ca.gov/water\_issues/programs/peer\_review/</u>

analysis of the reviews, are made available to the public and become part of the administrative record of the regulatory action.

The Procedures largely includes dredge or fill permitting procedures that are based on policy considerations, not scientific considerations. However, the wetland definition and delineation methods are based on scientific findings, conclusions, or assumptions. The State Water Board submitted the wetland definition and delineation methods for external scientific peer review to verify that the scientific findings, conclusions, and assumptions are based upon sound scientific knowledge, methods, and practices. The peer review was successfully accomplished in 2011.

Peer review of the Water Board wetland definition and delineation methods<sup>18</sup> is focused on its application under the section 401 certification program in California and associated state regulatory efforts under The Porter-Cologne Act. The definition and delineation methods draw upon CWA rules and procedures, but add considerations for application under the Porter-Cologne Act and for California's unique ecological conditions.

Peer reviewers' comments provided many helpful recommendations that were used to revise and improve the definition and delineation methods.

## 4.5 Economic Considerations

As discussed in section 11, a formal economic analysis is not required for the Procedures. Nevertheless, this Staff Report contains an analysis of possible costs to implement the Procedures. This analysis is contained in section 11 of this document.

#### 4.6 Approval by OAL

The Administrative Procedures Act (APA)<sup>19</sup> establishes rulemaking procedures and standards for state agencies in California. The requirements set forth in the APA are designed to provide the public with a meaningful opportunity to participate in the adoption of state regulations and to ensure that regulations are clear, necessary, and legally valid. A regulation is a rule or standard of general application that implements, interprets, or makes specific the law enforced or administered by the agency that adopted the regulation. Substantial portions of the Procedures meet the definition of a "regulation." Government Code section 11353 sets forth specific procedures for the adoption or revision of water quality control plans, and exempts the adoption or revision of such plans from the remainder of the APA.

State regulations must be adopted in compliance with regulations of OAL.<sup>20</sup> OAL reviews regulatory provisions of Water Quality Control Plans, Policies, and Guidelines for compliance with six standards set out in the APA.<sup>21</sup> These six standards are necessity, authority, reference, consistency, clarity, and non-duplication.<sup>22</sup>

<sup>&</sup>lt;sup>18</sup> http://www.waterboards.ca.gov/water\_issues/programs/peer\_review/wetl\_def\_del/index.shtml

<sup>&</sup>lt;sup>19</sup> Govt. Code §11340 et seq.

<sup>&</sup>lt;sup>20</sup> California Code of Regulations, tit. 1, §1-§280.

<sup>&</sup>lt;sup>21</sup> Govt. Code §11353(b).

<sup>&</sup>lt;sup>22</sup> Govt. Code §11349(a) through §11349(f).

To satisfy the "necessity" standard, the record for the Procedures must contain substantial evidence demonstrating the need for the regulatory provisions, including a description of the public problem or other condition that each provision of the regulatory action is intended to address and the data that supports proposing the action. "Authority" is the provision of law which permits or obligates an agency to adopt, amend, or repeal a regulation. "Reference" means the statute, court decision, or other provision of law which an agency implements, interprets, or makes specific by adopting, amending or repealing a regulation. "Consistency" means being in harmony with, and not in conflict with or contradictory to, existing statutes, court decisions, or other provisions of law. "Clarity" is defined as "written or displayed so that the meaning of regulations will be easily understood by those persons directly affected by them." "Non-duplication" means a regulation may duplicate or overlap a state or federal statute or regulation where necessary to satisfy the clarity standard, or where mandated or authorized by federal law.

OAL must decide within 30 calendar days of receiving a complete administrative record if the Procedures follow OAL regulations. OAL does not generally accept comments on proposed regulations during the review process. After OAL approves a proposed regulation adopted by a state agency, it files the regulation with the California Secretary of State and publishes it in the CCR.<sup>23</sup>

# 4.7 Submittal of Notice of Decision and Filing Fees

CEQA<sup>24</sup> requires state agencies and departments to submit a Notice of Decision to the Office of the Secretary for the California Natural Resources Agency for projects approved under a certified regulatory program. The CEQA Checklist with findings, adopted Resolution, final regulatory language, and proof of OAL approval are generally submitted with the Notice of Decision. The Notice of Decision is posted for public inspection for a period of not less than 30 days. Filing a Notice of Decision will result in a shorter statute of limitation for CEQA lawsuits.

The California Department of Fish and Wildlife (CDFW)<sup>25</sup> is a department within the California Natural Resources Agency that manages and protects the state's diverse fish, wildlife, plant resources, and native habitats. CDFW is responsible for consulting with agencies and providing the requisite biological expertise to review and comment on CEQA documents, and recommend mitigation measures. CDFW must be notified when a CEQA project involves fish and wildlife of the state, rare, and endangered native plants, wildlife areas, and ecological reserves. CDFW collects a filing fee<sup>26</sup> for Certified Regulatory Programs to offset the costs of reviewing environmental documents (e.g., the Procedures, Staff Report, and CEQA Checklist). The filing fee must be paid to the Secretary for Resources before the respective Notice of Decision is submitted to the California Natural Resources Agency.

<sup>&</sup>lt;sup>23</sup> The CCR is available online at <u>http://ccr.oal.ca.gov/</u>

<sup>&</sup>lt;sup>24</sup> 23 CCR §3781; Public Resources Code §21080.5

<sup>&</sup>lt;sup>25</sup> See <u>http://www.dfg.ca.gov/</u>

 $<sup>^{\</sup>rm 26}$  Fish and Game Code §711.4

## 4.8 Submittal to U.S. EPA

Section 303(c) of the CWA requires U.S. EPA to review and approve or disapprove new or revised state-adopted water quality standards. For purposes of §303(c) of the CWA, water quality standards generally include designated beneficial uses, water quality criteria, and antidegradation policies. U.S. EPA has 60 days to approve or 90 days to disapprove water quality standards submitted by states. In certain cases, U.S. EPA may conditionally approve a state's standards.

U.S. EPA reviews a state submittal to ensure that new or revised state-adopted water quality standards meet the requirements of the CWA. Before approving any state-adopted water quality standards, U.S. EPA must first consult with the United States Fish and Wildlife Service (USFWS) to ensure that the action will not jeopardize the continued existence of any endangered or threatened species or result in the destruction or adverse modification of critical habitat.<sup>27</sup>

Once adopted by the State Water Board and approved by OAL, the State Water Board will submit the Procedures to U.S. EPA with all required documentation in accordance with the federal CWA.<sup>28</sup> In the view of the State Water Board, however, there are no changes to surface water quality standards in the Procedures that would be subject to U.S. EPA approval.

Implementation of the Procedures through section 401 certification and WDRs permitting is part of the continuing planning process, but does not require U.S. EPA approval. To the extent that the Procedures address matters outside the scope of the CWA, the Procedures will be provided to U.S. EPA for its information only.

# 4.9 Effective Date of the Procedures

In the absence of explicit effective dates, adopted policies and plans go into effect on the date of approval by the final approving authority (if the CDFW filing fee has been paid). In most cases (surface water quality standards actions), the final approving authority is U.S. EPA. For regulatory actions that do not require U.S. EPA approval (e.g., groundwater standards), OAL's approval is final. Amendments that do not have a regulatory component (e.g., administrative changes) are in effect when approved by the State Water Board. The State Water Board recognizes that once the final Procedures are adopted, it would be reasonable to allow time for applicants to come into compliance and become familiar with the Procedures. As specified in the Procedures, the Procedures would apply to all applications for discharges of dredged or fill material to waters of the state submitted nine months after final approval by the OAL. The Procedures do not apply to applications that are submitted prior to [insert date that is nine months after approval by the Office of Administrative Law]." was added to the Procedures in an attempt to make it clear that, so long as a dredge or fill discharge application is submitted prior to the effective date of the Procedures, sections IV.A (project applications) and IV.B (Water Board review and approval) do not apply to that application. Instead, project application and Water Board review and approval will follow the policies and procedures in place at the permitting authority prior to the

<sup>&</sup>lt;sup>27</sup> As required by §7(a)(2) of the Endangered Species Act.
<sup>28</sup> 33 U.S.C. §1251, et seq.

effective date of the Procedures. This is true whether or not the application is ultimately deemed to be a "complete" application by the Water Board. If the application is so obviously deficient that it is clear that it was submitted prematurely to avoid having to comply with the Procedures, however, then the Water Boards' recourse would be to deny the application without prejudice. The applicant could then finish the application and re-submit it. That resubmission of the application would have to be in accordance with the Procedures if the Procedures have taken effect by the time that the application is re-submitted.

# 5. **PROJECT BACKGROUND**

Wetland protection has been a focus of California and State Water Board policy development activities since the 1970s. This section reviews the current regulatory programs in place to protect water quality and wetlands from dredge or fill impacts. Section 5.1 provides state and federal regulatory background for the Procedures. Section 5.2 provides an overview of the Waters Boards' Water Quality Certification program, with representative data on different types of projects, impacts and mitigation required for waters of the state. Section 5.3 provides an overview of the importance and status of wetlands both nationally and in California, with consideration to compensatory mitigation and environmental stressors. Section 5.4 provides Regional Board Basin Plan provisions regarding wetlands. Section 5.5 describes some of the main regulations and legal initiatives that have shaped wetland policy in California.

# 5.1 Regulatory Background

This section provides an overview of the relevant federal and state regulations governing discharges of dredged or fill material to waters of the state.

#### **Clean Water Act**

In 1972, Congress enacted the CWA to restore and maintain the chemical, physical, and biological integrity of the Nation's waters.<sup>29</sup> The CWA<sup>30</sup> is the primary federal law controlling water pollution in the United States, which applies to all "waters of the United States," including many wetlands. Waters of the United States are defined<sup>31</sup> by U.S. EPA and the Corps in federal regulations and roughly comprise the nation's navigable waters, and tributaries to those waters, that have a connection to interstate commerce.

Under CWA section 303(c), the states are primarily responsible for the adoption and periodic review of water quality standards for all waters within their boundaries, with oversight by the U.S. EPA. Water quality standards consist of designated beneficial uses of waters, water quality objectives to protect beneficial uses, and an antidegradation policy.<sup>32</sup> The State Water Board is designated as the state water pollution control agency for all purposes under the CWA.<sup>33</sup>

Section 301 of the CWA prohibits the discharge of any pollutant except in accord with certain other provisions of the Act, including the permit program under CWA section 404 that authorizes the issuance of permits by the

<sup>&</sup>lt;sup>29</sup> 33 United States Code (U.S.C.) §1251 et seq.

<sup>&</sup>lt;sup>30</sup> 33 U.S.C. §1251 et seq.

 $<sup>^{\</sup>rm 31}$  33 C.F.R. §328.3(a) and 40 C.F.R. §230.3(s).

<sup>&</sup>lt;sup>32</sup> See 33 U.S.C. §1313(c); 40 C.F.R. §131.6.

<sup>&</sup>lt;sup>33</sup> Wat. Code § 13160

Corps for the discharge of dredged or fill material. Section 502 of the CWA defines "pollutant" as "dredged spoil, solid waste, incinerator residue, sewage, garbage, sewage sludge, munitions, chemical wastes, biological materials, radioactive materials, heat, wrecked or discarded equipment, rock, sand, cellar dirt, and industrial, municipal, and agricultural waste discharged into water." Dredged or fill material is thus considered a pollutant under the CWA.

Under section 404 of the CWA, the Corps and U.S. EPA regulate discharges of dredged or fill material to waters of the United States, pursuant to the federal Guidelines.<sup>34</sup> In addition, under section 401 of the CWA, applicants for section 404 permits must also receive a section 401 water quality certification from the state from which the discharge originates to ensure that the project will comply with all applicable provisions of the CWA and state water quality standards.

#### **Definition of Terms**

The CWA does not define either dredged or fill material; however, the U.S. EPA and the Corps have agreed on regulatory definitions for these terms. The U.S. EPA and the Corps defines "dredged material" to mean material that is excavated or dredged from waters of the United States. The term "discharge of dredged material" means any addition of dredged material into, including redeposit of dredged material (other than incidental fallback) within the waters of the United States. The term includes, but is not limited to, the following:

- (i) The addition of dredged material to a specified discharge site located in waters of the United States;
- (ii) The runoff or overflow, associated with a dredging operation, from a contained land or water disposal area; and
- (iii) Any addition, including redeposit other than incidental fallback, of dredged material, including excavated material, into waters of the United States which is incidental to any activity, including mechanized land clearing, ditching, channelization, or other excavation.

The term "discharge of dredged material" does not include the following:

- (1) Discharges of pollutants resulting from the onshore subsequent processing of dredged material that is extracted for any commercial use (other than fill);
- (2) Activities that involve only the cutting or removing of vegetation above the ground (e.g., mowing, rotary cutting, and chain sawing) where the activity neither substantially disturbs the root system nor involves mechanized pushing, dragging, or other similar activities that redeposit excavated soil material; or
- (3) Incidental fallback.

<sup>&</sup>lt;sup>34</sup> U.S. EPA issued interim final Guidelines in 1975 and the final Guidelines in 1980 following consultation with the Corps and public notice and comment (45 Fed. Reg. 85,336, Dec. 24, 1980). On March 31, 2008, U.S. EPA and the Corps amended the Guidelines (Subpart J) with revised regulations governing compensatory mitigation for authorized impacts to wetlands, streams, and other waters of the United States under section 404 of the Clean Water Act (73 Fed. Reg. 19687, Apr. 10, 2008).

Examples of dredging activities include stream widening or deepening, channel relocation, and mining. Note that suction dredge mining for mineral recovery is regulated primarily under CWA section 402, not section 404.

The U.S. EPA and the Corps defines "fill material" to mean material placed in waters of the United States where the material has the effect of replacing any portion of a water of the U.S. with dry land; or changing the bottom elevation of any portion of a water of the United States. For example, dirt, sand, gravel, rocks, shells, pilings, mulch and concrete are all considered fill if they are placed in a wetland or other surface water. Note that fill material does not include trash or garbage regardless of the purpose for their deposit.

The term "discharge of fill material" means the addition of fill material into waters of the United States. The term generally includes, without limitation, the following activities: placement of fill that is necessary for the construction of any structure or infrastructure in a water of the United States; the building of any structure, infrastructure, or impoundment requiring rock, sand, dirt, or other material for its construction; site-development fills for recreational, industrial, commercial, residential, or other uses; causeways or road fills; dams and dikes; artificial islands; property protection and/or reclamation devices such as riprap, groins, seawalls, breakwaters, and revetments; beach nourishment; levees; fill for structures such as sewage treatment facilities, intake and outfall pipes associated with power plants and subaqueous utility lines; placement of fill material for construction or maintenance of any liner, berm, or other infrastructure associated with solid waste landfills; placement of overburden, slurry, or tailings or similar mining-related materials; and artificial reefs. The term does not include plowing, cultivating, seeding and harvesting for the production of food, fiber, and forest products, but does include projects involving stream bank stabilization and stream crossings.

#### **Porter-Cologne Water Quality Control Act**

The Porter-Cologne Act provides a framework to protect water quality in California. The Porter-Cologne Act was enacted in 1969 as Division 7 of the Water Code,<sup>35</sup> and is the primary water quality law in California. The Porter-Cologne Act addresses two primary functions: water quality control planning and waste discharge regulation. The State Legislature, in adopting the Porter-Cologne Act, directed that California's waters "shall be regulated to attain the highest water quality which is reasonable" and charges the Water Boards with protecting all waters of California, defined as "any surface water or groundwater, including saline waters, within the boundaries of the State."<sup>36</sup> This encompasses all waters of the state, including those not under federal jurisdiction.

This statute identifies the nine major hydrologic basins in the state, establishes the Regional Water Boards with responsibility for each basin, and directs that each Regional Water Board adopt a water quality control plan (basin plan). <sup>37</sup> Each basin plan identifies the beneficial uses of all waters in the basin, specifies numeric and narrative water quality objectives needed to protect the uses, and presents an implementation strategy. The Porter-Cologne Act further requires that anyone who plans to discharge waste where it might affect waters of the state must first notify the Water Boards. The Water Boards identify the sources of pollutants that threaten

<sup>35</sup> Wat. Code §13000 et seq.

<sup>&</sup>lt;sup>36</sup> Wat. Code §13050, subd. (e).

<sup>&</sup>lt;sup>37</sup> Basin Plans and state plans are available on the State Water Board's website at: http://www.waterboards.ca.gov/plans policies/#plans

the quality of the state's waters and regulate those sources by imposing requirements to control the discharge of pollutants in permits. The Porter-Cologne Act also provides a variety of civil and criminal enforcement tools.

Under the Porter-Cologne Act, the Water Boards regulate waste discharges that could affect water quality by issuing WDRs. Discharges of dredged or fill material have historically been treated as discharges of waste by the Water Boards. It is the longstanding interpretation of the State Water Board that the definition of "waste" set forth in Water Code section 13050(e) includes dredged or fill material. (Mem. from William R. Attwater, State Water Resources Control Board, to Danny Walsh, Board member (July 28, 1987).) In 1972, the California Legislature amended the Porter-Cologne Act to provide the state the necessary authority to implement CWA section 402, or the National Pollutant Discharge Elimination System (NPDES), in lieu of a U.S. EPA-administered program under the CWA. The Water Boards issue some WDRs that also serve as NPDES permits. Subsequent amendments have allowed the Water Boards to assume most of the responsibilities of the CWA, including the CWA section 404 permit program. To date, California has not applied for the 404 program.

The State Water Board oversees and guides the Regional Water Boards through several activities, including the adoption of regional water quality control plans and policies for water quality control. The State Water Board is also charged with adopting state plans and policies for water quality control, which may consist of principles or guidelines deemed essential by the State Water Board for water quality control. State policies<sup>38</sup> address water quality concerns for surface and groundwater that overlap regional board boundaries, are statewide in scope, or are otherwise considered significant.

The Water Boards require that discharges to high quality waters<sup>39</sup> comply with State Water Board Resolution No. 68-16, "Statement of Policy with Respect to Maintaining High Quality of Waters in California," which generally requires that high quality waters be protected. The California antidegradation policy also incorporates the federal antidegradation policy which requires the maintenance and protection of existing uses and water quality conditions necessary to support such uses. In addition, the federal antidegradation policy maintains and protects water quality in outstanding national resource waters.

## Key Regulatory Differences between the Clean Water Act and the Porter-Cologne Water Quality Control Act

The CWA regulates proposed discharges into waters of the U.S. The term "waters of the U.S." defines the extent of federal jurisdiction under the CWA. The definition uses explicit physical terms which include only surface waters, such as "navigable waters," the boundaries of which establish federal jurisdictional limits that apply to the Corps' section 404 permitting. Those limits include a requirement that each "water of the U.S." have a connection to interstate commerce. The Porter-Cologne Act, on the other hand, regulates discharges that could

<sup>&</sup>lt;sup>38</sup> Adopted State policies are available on the State Water Board's website at: <u>http://www.waterboards.ca.gov/plans\_policies/#policies</u>

<sup>&</sup>lt;sup>39</sup> "high quality waters" refers to waters that have quality higher than necessary to be protective of state-designated beneficial uses.

affect the quality of water of surface or ground waters, wherever those discharges may occur. Also, the Porter-Cologne Act defines "waters of the state" very broadly, with no physical descriptors, and no interstate commerce limitation. This means that the Water Boards' jurisdiction is over any proposed activity which could affect the quality of waters of the state regardless of the specific location of the proposed activity, while federal jurisdiction is generally limited to the discharge site, and within the defined boundaries of "waters of the U.S." In regulating discharges of dredged or fill material, therefore, the Water Boards' jurisdiction is more broad than federal jurisdiction.

## **Regulation of Discharges of Dredged or Fill Material in California**

The regulation of dredged or fill material is accomplished through federal and state regulations. Applicants must comply with section 404 and section 401 of the CWA as well as the Porter-Cologne Act. In California, applicants must obtain a 401 certification for projects that receive a federal license or permit, such as a section 404 permit from the Corps, if waters that would be impacted fall under federal jurisdiction. If a project impacts waters of the state that do not fall under federal jurisdiction, the applicant need not obtain a section 404 permit or a 401 certification, but instead must receive approval from the Water Boards through the adoption of WDRs. Lastly, if a project would impact both waters inside and outside of federal jurisdiction an applicant would obtain a combination 401 certification/WDRs from the Water Boards and a section 404 permit from the Corps.

#### Federal and State Regulatory Framework for Dredge or Fill Discharges under Individual Orders

Discharges of dredged or fill material to waters of the state must comply with federal and state requirements (tables 5-1 and 5-2, respectively). The Corps has primary permitting authority for CWA section 404, subject to U.S. EPA approval, and issues individual and general permits. The Corps issues individual permits for specific discharges, and general permits for classes of activities on a regional, programmatic or nationwide basis. An applicant must obtain a section 404 permit from the Corps before discharging dredged or fill material into waters of the United States.

When applying for individual section 404 permits, applicants are subject to comprehensive review under the federal Guidelines. Under these regulations, the applicant must demonstrate that three steps, in the following sequence, have been taken to reduce impacts to federal waters: first, all practicable measures to avoid impacts to federal waters must be exhausted; second, minimization measures must be incorporated into the project design to further reduce any remaining impacts; and lastly, if after all practicable avoidance and minimization measures have been applied, the applicant must provide compensatory mitigation for any unavoidable impacts. The applicant is required to provide this information as an "alternatives analysis" when applying for an individual permit. Under the federal Guidelines, the Corps is required to select the least environmentally damaging practicable alternative (LEDPA) for the project.

For projects that impact waters of the state that are also under federal regulation, an applicant must obtain a section 404 permit from the Corps and a section 401 water quality certification from the Water Boards verifying that the project will comply with state water quality standards. For projects that would impact waters of the state that are outside federal jurisdiction, applicants must obtain WDRs from the Water Boards. In cases when a project may impact waters of the state that include waters both inside and outside of federal jurisdiction, an

applicant must obtain a section 404 permit from the Corps, and a combination section 401 certification and WDRs from the Water Boards.

Table 5-1: Federal RegulatoryStates, Including Wetlands40	Framework for Discharges of Dredged or Fill Material to Waters of the United
Authority	Provisions and Requirements
Clean Water Act (1972)	<ul> <li>Protects quality of waters of the United States, including wetlands;</li> <li>Requires a permit for discharge of dredge or fill material to waters of the United States (section 404);</li> <li>Requires state certification for section 404 permits (section 401)</li> </ul>
Federal Guidelines (40 CFR Part 230; 1980, 2008)	<ul> <li>Prohibits discharge of dredged or fill material if there is a practicable alternative that has less adverse impact on the aquatic environment and does not have other significant adverse environmental consequences;</li> <li>Requires consideration of practicable alternatives, which include activities that do not involve discharge of dredged or fill material into waters of the United States, or activities that discharge at other locations in waters of the United States;</li> <li>Defines alternative as practicable if it is available and capable of being done considering cost, existing technology, and logistics in light of overall project purposes;</li> <li>Prohibits violation of state water quality standards, toxicity standards, endangered species protection, or requirements designed to protect federally designated marine sanctuaries;</li> <li>Requires consideration of cumulative and secondary effects on aquatic ecosystem; and</li> <li>Additional projection for "special aquatic sites" defined as including wetlands, mudflats, vegetated shallows, and riffle and pool complexes</li> </ul>
Corps/U.S. EPA Compensatory Mitigation Rule (April 10, 2008)	<ul> <li>Specifies requirements for mitigation when impacts are unavoidable; these requirements have been added to the federal Guidelines; and</li> <li>Rule was adopted as Subpart J in the federal Guidelines</li> </ul>
MOU between Dept. of Army and U.S. EPA on	• Provides guidance for U.S. EPA and the Corps in use of discretion in implementing federal Guidelines in standard permits; and

<sup>&</sup>lt;sup>40</sup> The table does not include all federal regulations that address or provide protection to wetlands.

the Determination of Mitigation under the federal Guidelines (1990)	<ul> <li>Sets policy of "avoid, minimize, compensate" sequence for impacts to wetlands</li> </ul>
Corps Standard Operating Procedures (2009)	Guidance for the Corps in issuing permits
Corps Regulatory Guidance Letters	• System for written guidance from the Corps to field agencies to clarify or interpret existing policy, judicial decisions or federal regulations
Decision in Solid Waste Agency of Northern Cook County v. Corps (2001)	• Certain "isolated" waters, including wetland and riparian areas, do not fall under Corps jurisdiction
Decisions in <i>Rapanos v.</i> <i>United States</i> and <i>Carabell v.</i> <i>United States</i> (2006)	• Two definitions for waters of the United States: (1) the CWA covers "relatively permanent, standing, or continuously flowing bodies of water" that are connected to traditional navigable waters, as well as wetlands with a continuous surface connection to such water bodies and (2) the CWA covers wetlands that "possess a 'significant nexus' to waters that are or were navigable in fact or that could reasonably be so made."
Corps Wetlands Delineation Manual (1987)	General methods for delineating wetlands
Regional Wetland Delineation Supplements: Arid West Region (2008) and Western Mountains, Valleys, and Coast Region (2010)	<ul> <li>Identifies California-specific plants, hydric soils, and wetland hydrology indicators for the Arid West Region; and</li> <li>Identifies California-specific plants, hydric soils, and wetland hydrology indicators for the Western Mountains, Valleys, and Coast Region</li> </ul>

Table 5-2: State Regulatory Framework for Permitting Discharges of Dredged or Fill Material to Waters ofthe State, Including Some Wetlands41				
Authority	Provisions and Requirements			
California Code of Regulations Title 23	• Requires any person discharging waste, or proposing to discharge waste, within any region that could affect the waters of the state to file a report of waste discharge (application for WDRs)			

<sup>&</sup>lt;sup>41</sup> The exhibit does not include all state regulations that address or provide protection to wetlands.

California Coastal Act (1976)	<ul> <li>Coastal permits from the California Coastal Commission (CCC) are required for all new development proposed on tide and submerged lands, and other public trust lands;</li> <li>Requires coastal development permit from CCC for development within a wetland located in the coastal zone (defined as lands within the coastal zone that may be covered periodically or permanently with shallow water and include saltwater marshes, freshwater marshes, open or closed brackish water marshes, swamps, mudflats, or fens); and</li> <li>The CCC reviews all section 404 permits for activities affecting the coastal zone to ensure consistency with the federally approved</li> </ul>
California Wetlands Conservation Policy (1993)	California Coastal Management Program Establishes goal of ensuring no overall net loss of wetlands and achieving a long-term gain in the quantity, quality, and permanence of wetlands acreage and values
State Water Board Water Quality Order No. 2004-004 DWQ (2004)	<ul> <li>Requires applicants to avoid, minimize, and then mitigate for adverse impacts to wetlands;</li> <li>Requires mitigation for unavoidable impacts; monitoring and reporting; and</li> <li>General WDRs for dredge or fill discharges of less than 0.2 acre, 400 linear feet, or 50 cubic yards to waters of the state that are not waters of the United States</li> </ul>
State Water Board 401 Certifications for other Corps General Permits	• Certifies other activities, such as small habitat restoration, invasive exotic plant removal, Corps regional general permits for emergency projects, and in the Lahontan Region, small construction projects outside the Lake Tahoe area.
CDFW Lake and Streambed Alteration Program (section 1600 – 1616 of the Fish and Game Code)	<ul> <li>Requires notification for activities that substantially divert or obstruct the natural flow of any river, stream, or lake; change or use material from the bed, channel, or bank of, any river, stream, or lake; or deposit or disposal of debris, waste, or other material containing crumbled, flaked, or ground pavement where it may pass into any river, stream, or lake; and</li> <li>Requires a Lake and Streambed Alteration Agreement for activities that may affect fish and wildlife resources</li> </ul>
Local Coastal Plan (LCP) Certification and Amendments	<ul> <li>Directs each of the 73 cities and counties lying wholly or partly within the coastal zone to prepare an LCP; and</li> <li>Requires local jurisdictions containing wetlands to include regulatory policies in their LCPs to ensure consistency with the Coastal Act</li> </ul>

•

State Water Board 401 Water Quality Certification for Corps NWPs (2017) Certifies NWPs 1, 4, 5, 6, 9, 10, 11, 12, 20, 22, 28, 32, 36, and 54 and finds that these activities are exempt from review under CEQA

#### Federal and State Regulatory Framework for Dredge or Fill Discharges under General Orders

General permits issued by the Corps address specific classes of dredge or fill activities that are similar in nature and/or involve the same or similar types of adverse effects. The purpose of these general permits is to simplify the project review and approval process for both the Corps and the applicant, thereby streamlining the permitting process. Regional General Permits cover a specific geographic area, such as a watershed, city or district. The Corps also issues nationwide general permits every five years to cover dredge or fill activities that are similar and/or involve the same or similar types of discharges and possible adverse impacts to water quality, such as linear transportation crossings, bank stabilization activities, and aquatic habitat restoration, establishment, and enhancement projects.

To comply with Corps general permits, an applicant need only qualify for the permit since the general permit is already issued, and for most permits, notify the Corps either before or after initiating dredge or fill activities into water of the U.S. (notification is not required for select permits). In effect, the Corps satisfies all project review requirements under the federal Guidelines for the applicant, including the requirement to submit an alternatives analysis to identify the LEDPA.

The Water Boards have issued some 401 certifications for general permits issued by the Corps, while others have been denied certification, necessitating that those activities receive individual review at the state level. Examples of 401 certifications issued by the Water Boards are regional general permits for emergency projects and some classes of nationwide permits that are exempt from review under CEQA. If an applicant believes a project qualifies to enroll under a 401 certification already issued by the Water Boards, the applicant need only file a Notice of Intent (NOI) for review by the Water Boards. In all other instances, the project proponent would apply for an individual Order.

#### 5.2 Overview of the Water Boards' Dredge or Fill Program

Through the Water Boards, a number of different classes of projects are regulated under the dredge or fill program. Types of projects and activities that are certified and regulated through the program include deep water dredging, flood control maintenance projects, sand and gravel extraction, fill and excavation for development projects, compensatory mitigation projects, and ecological restoration and enhancement projects. Below is a description and summary of different types of projects that includes data from the California Integrated Water Quality System (CIWQS) for fiscal year 14-15 (FY 14-15) (July 1, 2014, through June 30, 2015). Data and information displayed here is representative of a typical year of regulation for the program.

#### **Fill & Excavation Projects**

Fill and excavation projects represent the largest portion of projects that are regulated through the program. In FY 14-15, the Waters Boards issued 734 Orders for Fill & Excavation Projects, representing 82 percent of projects

certified through the program. As described in section 5.1, fill material is material that can replace any portion of waters with dry land or changes the bottom elevation of waters. In contrast, excavation is the removal of sediment or soil in shallow waters. Figure 1 displays a comparison of different types of fill and excavation projects that have been certified through the program in FY 14-15. This data represents a typical year of the programs permitting for the following project types:

Transportation Projects include roads, highways, airport facilities, bridges, overpasses, crossings, and railroads.

Bank and Channel Modification Projects include non-restoration bank stabilization, bio-engineered bank stabilization projects, beach nourishment, temporary diversion structures, dams, permanent diversion structures, channel construction and maintenance, outfall structures, and flood control and maintenance projects.

Boating and navigation projects include construction, maintenance, modification, and removal of marina facilities, boat slips, boat ramps, moorings, piles, piers, wharves, buoys, and other navigation aids.

Development projects include residential, commercial, mixed use, and industrial construction.

Utility projects include the construction, maintenance, modification and/or removal of overhead, underground utilities, including support facilities and large integrated power developments. Utility projects also include alternative energy such as solar, wind & hydroelectric facilities.

Agriculture, Ranch, Forestry, Fish and Wildlife Harvesting projects include agricultural conversations of use from undeveloped to agriculture, industrial ranching, irrigated lands, aquaculture projects, and silvicultural activities.

Recreation projects includes construction, maintenance, modification, and removal or recreation facilities including campgrounds, trails, golf courses, ski facilities, and event venues.

Oil and gas projects include projects with the purpose of installing drilling pads, exploration, hydraulic fracturing, and production wells.

Other Dredge or Fill sites include projects for the installation of data collection devices to measure and record scientific data or for survey activities. This category also includes projects with the purpose of cleanup of hazardous or toxic waste or projects that do not fit in any other category.

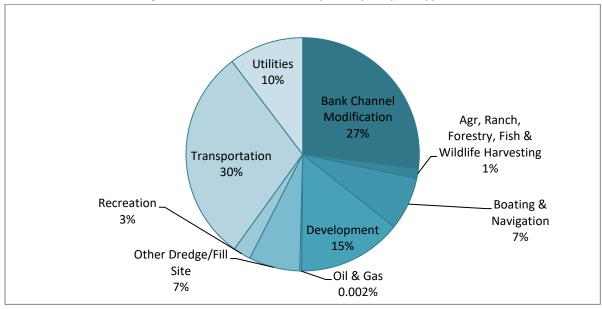


Figure 1: Fill & Excavation Projects by Project Type

#### Impacts from Fill & Excavation Projects

Table 5-3 displays the total quantity of impacts for projects that have been certified by the Water Boards in FY 14-15 and is representative of a typical year. This table displays the impact quantity by water body type. Impact types are defined as follows:

Temporary impacts are impacts that temporarily cause a physical loss or ecological degradation of an aquatic resource. The impact must be restored to pre-project condition through natural ecological processes or active restoration in order to be classified as temporary. If the impact is not restored to pre-project condition, it is classified as permanent.

Permanent impacts will permanently change an aquatic resource to a non-aquatic habitat type or permanently changes the bottom elevation of an aquatic resource. Permanent impacts can result in physical loss of area and ecological degradation.

Table 5-3: Fill & Excavation Impacts in FY 14-1542				
Aquatic Resource Type         Temporary Impacts (Acres)         Permanent Impacts (Acres)				
Lake	7.90	2.35		
Ocean/Bay/Estuary	15.57	17.48		
Riparian	15.62	8.42		

<sup>&</sup>lt;sup>42</sup> This data excludes impacts from flood control and maintenance projects.

Streambed	297.97	64.75
Vernal Pool	2.93	2.84
Non-Vernal Pool	52.67	100.92
Wetlands		
Total	392.67	196.76

#### **Compensatory Mitigation Required for Fill & Excavation Impacts**

Compensatory mitigation means the re-establishment, establishment (creation), rehabilitation, enhancement, and in some circumstances, preservation, of aquatic resources for the purpose of offsetting unavoidable temporary and permanent adverse impacts which remain after all appropriate and practicable avoidance and minimization has been achieved. Compensatory mitigation required for certified impacts quantified in Table 5-3 (above) are displayed in Table 5-4. There are six different types of compensatory mitigation methods, including unknown, described as follows:

Establishment (or creation) means the manipulation of the physical, chemical, or biological characteristics present to develop an aquatic resource that did not previously exist at a site. Establishment results in a gain of aquatic resource area and function (+/+)

Re-Establishment means the manipulation of the physical, chemical, or biological characteristics of a site with the goal of returning natural/historic functions to a former aquatic resource. Re-establishment results in rebuilding a former aquatic resource and results in a gain in aquatic resource area and functions (+/+)

Rehabilitation means the manipulation of the physical, chemical, or biological characteristics of a site with the goal of repairing natural/historic functions to a degraded aquatic resource. Rehabilitation results in a gain in aquatic resource function, but does not result in a gain in aquatic resource area (0/+)

Enhancement means the manipulation of the physical, chemical, or biological characteristics of an aquatic resource to heighten, intensify, or improve a specific aquatic resource function(s). Enhancement results in the gain of selected aquatic resource functions(s), but may also lead to a decline in other aquatic resource function(s). Enhancement does not result in a gain in aquatic resource area (0/+)

Preservation means the removal of a threat to, or preventing the decline of, aquatic resources by an action in or near those aquatic resources. This term includes activities commonly associated with the protection and maintenance of aquatic resources through the implementation of appropriate legal and physical mechanisms. Preservation does not result in the gain of aquatic resource area or function(s) (0/0)

Unknown Compensatory Mitigation methods represent compensatory mitigation that is unknown at the time of certification. The compensatory mitigation method would be unknown at the time of

## certification when the approved mitigation is through an in-Lieu fee program that has not yet financed a project for that area.

Compensatory mitigation type is the manner in which the permittee will carry out the compensatory mitigation that is required for unavoidable adverse impacts associated with the project. Compensatory mitigation types are defined as follows:

Mitigation banks are aquatic resource areas that have been restored, established, enhanced, or in certain circumstances, preserved for the purpose of providing compensation for impacts to aquatic resources in the form of mitigation credits. Aquatic resources areas are restored, established or enhanced in advance of credits being made available for purchase.

In-Lieu Fee Programs are mitigation instruments which operate by making mitigation credits available for purchase to compensate for impacts to aquatic resources through an in-lieu-fee sponsor. Fees collected from the purchase of mitigation credits are used for the restoration, establishment, and/or enhancement of aquatic resource areas, in the same service area as the impacts once enough funds have been collected to finance a project in that area.

Permittee responsible is mitigation which is carried out by the discharger. Permittee responsible mitigation can be carried out at the same location as the impacts (on-site) or carried out at a different location (off-site).

Unknown Compensatory Mitigation types represent compensatory mitigation that is unknown at the time of certification.

Table 5-4: Com	able 5-4: Compensatory mitigation required for certified impacts in FY 14-15						
Aquatic	Compensatory	Compensatory Mitigation Method					
Resource Type	mitigation Type	Established	Reestablished	Rehabilitated	Enhanced	Preserved	Unknown
Lake	Mitigation Bank	0.00	0.00	0.00	0.00	0.00	0.00
	In-Lieu	0.00	0.00	0.00	0.02	0.00	0.00
	Permittee Responsible	2.38	0.00	9.27	3.86	0.00	0.00
Ocean/Bay/ Estuary	In-Lieu	0.00	0.00	0.00	0.16	0.00	0.00
	Permittee Responsible	0.50	5.76	1.30	11.09	0.00	0.00
Riparian	Mitigation Bank	0.22	1.78	0.12	5.52	0.00	0.00
	In-Lieu	0.00	0.78	0.87	0.00	0.00	0.00

	Permittee Responsible	9.08	6.55	15.92	11.26	4.71	2.67
Streambed	Mitigation Bank	0.79	0.93	1.00	5.27	1.08	0.22
	In-Lieu	4.25	0.86	2.16	3.22	0.04	0.69
	Permittee Responsible	8.29	3.24	36.24	12.11	5.45	0.00
Unknown	In-Lieu	0.00	0.00	0.00	0.00	0.42	0.00
	Permittee Responsible	0.77	1.28	0.00	0.00	0.00	0.00
Vernal Pool	Mitigation Bank	5.47	0.00	0.11	0.13	13.98	0.00
	In-Lieu	0.00	0.00	0.03	0.00	0.00	0.00
	Permittee Responsible	0.41	0.00	2.90	0.00	0.00	0.00
Non-Vernal Pool Wetlands	Mitigation Bank	14.53	3.32	0.83	32.10	4.80	9.05
	In-Lieu	14.71	0.64	0.20	0.06	0.00	0.68
	Permittee Responsible	44.16	19.28	33.24	12.48	82.10	0.00

#### **Dredging Projects**

Dredging projects are carried out with the purpose of removing sediment in deeper water to increase depth. In FY 14-15, the Water Boards' program certified 50 dredging projects with the approximate cumulative total of 2,876,624 cubic yards of sediment reported to be removed from waters of the state. This is representative of a typical year of dredging activity. Examples of dredging projects certified through the Water Boards' program include maintenance dredging programs in which dischargers remove sediment regularly. These projects report to the Regional Boards on an annual basis the amount of sediment that is removed, as well as to the status of monitoring and mitigation conditions, if any.

#### **Ecological Restoration and Enhancement Projects**

Ecological restoration and enhancement projects (restoration projects) are projects that are voluntarily undertaken for the purpose of assisting or controlling the recovery of an aquatic ecosystem that has been degraded, damaged or destroyed to restore some measures of its natural condition and to enhance the beneficial uses of potential beneficial uses of waters of the state. Restoration projects are undertaken voluntarily in accordance with the terms and conditions of a binding stream or wetland enhancement or restoration agreement, or a wetland establishment agreement. In FY 14-15, the Water Board program certified 84 restoration projects across the state. These types of projects are carried out for a number of reasons, such as to improve or create habitat for threatened and/or endangered species, improve spawning habitat for salmonids, or facilitate passage for anadromous fish (to name a few). For example, each year the State Water Board certifies restoration projects for the Fisheries Restoration Grant Program.<sup>43</sup> This program is funded by the California Department of Fish and Wildlife to restore and enhance fish habitat in California.

#### **Compensatory Mitigation Project Type**

This project type includes projects that establish mitigation banks, in-lieu fee programs and permitteeresponsible mitigation (located outside of the originally permitted discharge site). It includes projects that reestablish, establish (create), rehabilitate, enhance, and in some circumstances, preserve, aquatic resources for the purposes of providing compensatory mitigation. Mitigation credits are purchased by permittees from mitigation banks and in-lieu fee programs approved by the Corps to satisfy compensatory mitigation requirements for adverse impacts to aquatic resources. Whereas mitigation bank project activity is confined to one location, in-lieu fee programs sponsor restoration activities in designated service areas, carrying out individual projects once sufficient funds have been collected through the sale of credits. The compensatory mitigation project type also includes permittee responsible compensatory mitigation to satisfy the compensatory mitigation requirements for a project permitted separately in a different location. In FY 14-15, the Water Board program certified nine compensatory mitigation projects: four mitigation banks, four permittee-responsible projects, and one in-lieu fee project.

#### 5.2.1 Wetland Importance and Current Status

Due to the numerous functions and services wetlands provide, these areas are among the world's most important ecosystems. These functions and services include the provision of habitat and conservation of biodiversity, recreational opportunities (such as hunting, fishing, wildlife viewing, and others), water supply, floodplain protection, water quality maintenance and purification, carbon sequestration, erosion control, oxygen provision, nutrient cycling, and many others. Of course, not all wetlands provide all of these functions; the set of functions provided by a particular wetland is highly site-and water body-specific.

The Water Education Fund (WEF, 2000) provides an overview of the major values of wetlands to California.<sup>44</sup> Wetlands are essential to maintaining water quality, as pollutants that would otherwise degrade groundwater and surface waters are routinely filtered by wetland vegetation. The wetland areas of the San Francisco Bay and San Joaquin Delta Estuary are key components of the waterway complex that provides two thirds of the drinking water for the state. Wetlands also provide flood control, mitigating potentially serious impacts on downstream resources by temporarily storing flood waters and detaining water flow. By stabilizing the banks of waterbodies

<sup>&</sup>lt;sup>43</sup> <u>https://www.wildlife.ca.gov/Grants/FRGP</u>

<sup>&</sup>lt;sup>44</sup> This discussion is not a comprehensive evaluation of wetland functions and services. For more information on wetlands and their benefits, see U.S. EPA (2001a) and California Natural Resources Agency (1998; 2010).

and coastal areas they border, wetlands are also vital erosion control and shoreline stabilization mechanisms. In addition, these ecosystems are important for recharging aquifers.

As noted by California Natural Resource Agency (2010), wetlands are a blend of terrestrial and aquatic characteristics, which provide diverse habitats and serve as critical nursery areas for many birds, fish, and invertebrates. As such, habitat provision is another key function of wetlands. The 110 billion-dollar fishing industry in the state is heavily reliant on wetlands, which are the spawning and nursery habitats that sustain many freshwater and marine fisheries (WEF, 2000).

The Humboldt Bay tidal lands, for example, produce 90 percent of all oysters harvested in California. Beyond sustaining these and other economically valuable species, wetlands support 55 percent of endangered animal and 25 percent of endangered plant species in California. Taken together, wetlands in California support more species of plants and animals than any other habitat type in the state (California Natural Resource Agency, 2010). The Central Valley, home to a large share of the remaining wetlands in the state, is the most important waterfowl wintering area in the Pacific Flyway, supporting 60 percent of the total wintering population (WEF, 2000; California Natural Resource Agency, 2010).

Due to these and other functions, wetlands are fundamental to the economic health of the state. Although accurate economic valuations of these diverse ecosystems are difficult to produce, South Bay Restoration (n.d.) has estimated the annual recreational value of wetlands in California at between 6.3 and 22.9 billon dollars. However, recreational value is a significant underestimate of the total economic benefit, because it does not include the value of the myriad of other functions wetlands provide, such as water filtration, flood control, wildlife habitat, carbon sequestration, and others.

#### **National Wetland Status**

Despite the valuable functions and services provided by wetlands, the nation and the state of California have sustained substantial wetland losses over time, primarily due to conversion of wetland areas to other uses. U.S. EPA (2001b) estimates that over 220 million acres of wetlands originally existed in the conterminous United States. Today, over half of those original wetlands have been lost. The USFWS (2011) estimates that there are approximately 110.1 million acres of wetlands within the conterminous United States (as of 2009).

USFWS (2011) began systematically monitoring wetlands in the early 1970s, when wetland loss in the United States averaged approximately 458,000 acres annually. Since then, wetland losses have slowed; in the mid-1970s to the mid-1980s, losses were approximately 290,000 per year, and by 1998, they were about 59,000 per year. The period between 1998 and 2004 saw the first net wetlands gain of approximately 32,000 acres per year.

However, the most recent data documented by USFWS (2011) indicate a reversal of this gain. Approximately 13,800 acres of wetlands were lost in the conterminous United States between 2004 and 2009. Gains in some wetland types (via compensatory mitigation) were offset by losses in others. For example, over 489,000 acres of forested wetlands were lost during the 4.5-year period, while gains in freshwater ponds were considerable.

On May 11, 2016 the U.S. EPA released the *National Wetland Condition Assessment, 2011* (NWCA).<sup>45</sup> The NWCA is a collaborative survey the evaluation of the ecological condition of wetlands in the United States. The survey assessed vegetation, soil, hydrology, chemistry, algae, and buffer metrics at tidal and non-tidal wetlands. Survey results found that 48 percent of the country's wetlands are in good condition, while 20 percent are fair, and 32 percent are in poor condition. Of the national totals, 146 randomly selected sites were assessed in the Western United States which represents the condition or 3,647,060 acres of wetlands. Of this subset it was found that 21 percent of wetlands were in good condition, 18 percent fair, and 43 percent in poor condition. It was observed that major indicators of stress in the west are ditching, damming, nonnative vegetation, surface hardening, and vegetation removal (U.S. EPA, 2016).

#### **California Wetland Status**

Relative to the rest of the nation, especially profound historical wetland losses have occurred in California. Over 90 percent of the wetlands that existed at the time of European settlement are now gone (California Natural Resources Agency, 2010) – a higher rate of loss than any other state. Most wetland destruction has been the result of conversion of wetland areas to agriculture or urban uses. Central Valley wetlands are an example of this conversion (California Natural Resources Agency, 2010). The Central Valley originally contained over 4 million acres of wetlands, or over 30 percent of the total 13 million acres in the region. However, since the mid-1800s, over 95 percent of these wetlands have been destroyed. Today, just over 205,000 acres of wetlands remain in the region, and two-thirds of them are under private ownership. Figure 2 shows this historical loss (Dahl and Allord, 1997).

As with the rest of the nation, wetland loss in California has slowed in recent years. Primary causes of these recent wetland losses are land cover change, hydrological modification, biological invasion (i.e., invasive species), pollution, and climate change (California Natural Resources Agency, 2010). As noted in Table 5.3 above, approximately 104 acres of wetlands were lost by fill and excavation activities in FY 14-15.

Today, there are approximately 2.9 million acres of wetlands in California (California Natural Resources Agency, 2010). Of those, 38 percent are concentrated in the San Francisco Bay Delta and Central Valley regions, while another 36 percent are in the Sierra and Modoc regions, and 26 percent are in the North, Central, and South Coasts and the Colorado and Mojave Deserts. A majority of wetlands in the state (60 percent) are freshwater vernal pools, marshes, wet meadows, fens, playas, seeps and springs, bogs, swamps, and shallow ponds. Lakes are associated with 25 percent, and 15 percent are associated with river channels, intertidal beaches, rocky shorelines, and estuaries (California Natural Resources Agency, 2010).

<sup>&</sup>lt;sup>45</sup> <u>https://www.epa.gov/national-aquatic-resource-surveys/national-wetland-condition-assessment-2011-results</u>

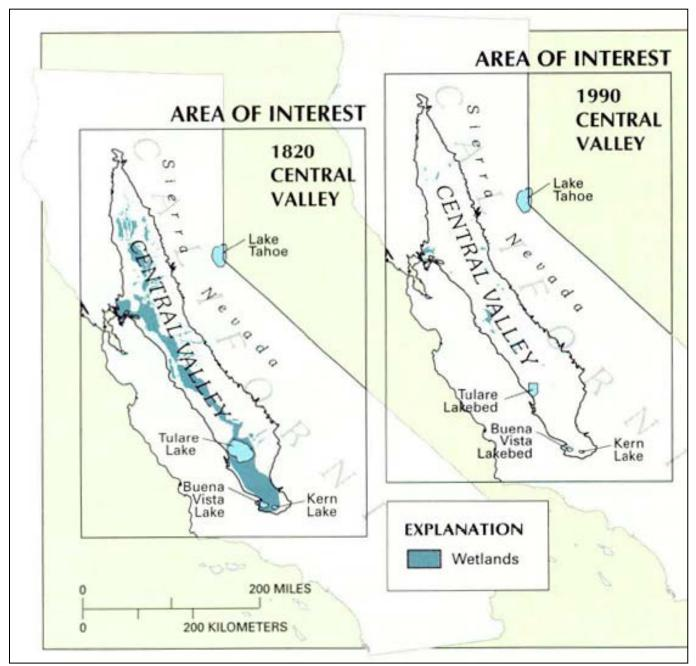


Figure 2. Wetlands of the Central Valley of California, circa 1820 (left) and 1990 (right) (Dahl and Allord, 1997)

#### **Impact of Compensatory Mitigation**

The regulatory requirement of compensatory mitigation<sup>46</sup> has significantly contributed to the reported decreasing rates of net wetland loss over recent decades. However, these estimates of decreasing net wetland losses may be overly optimistic when considering that mitigation wetlands in some cases are not ecologically equivalent to the natural wetlands they are intended to replace. For example, the USFWS (2011) points out that, although there have been net wetland gains in recent years, there is a "non-parity between wetland types that have been lost and subsequent wetland mitigation...the net effect has been the loss of wetland diversity, hydrologic function, biological communities, and a 'homogenization of wetland landscapes.'"

Wetlands such as freshwater emergent and open water ponds have been preferentially established as mitigation wetlands, with an area of deeper open water surrounded by shallow water and a band of emergent vegetation being the most common hydrologic pattern. Meanwhile, replacement of ecosystems such as forested wetlands has substantially lagged behind, despite sustaining significantly higher losses (Kihslinger, 2008; USFWS, 2011). As such, many compensatory mitigation wetlands may not sufficiently replace the functions of lost natural wetlands, and estimates of net acreage gains and losses are not fully reflective of the true losses and gains in the nation's wetlands.

This trend is also apparent in California. Ambrose et al. (2007) conducted a study of compensatory mitigation wetlands throughout the state, and found that, although they are largely meeting their permit requirements in terms of area and/or establishment of wetland vegetation, most sites do not achieve stated ecological performance goals. The authors visited 129 sites with compensatory mitigation permits, and assessed them according to the California Rapid Assessment Method (CRAM), which is a rapid assessment method for monitoring the conditions of wetlands in California. The method includes evaluations of 1) buffer and landscape context, 2) hydrology, 3) physical structure, and 4) biotic structure.

According to these criteria, the average mitigation site scored a 59 percent or "suboptimal" score (where a score of 70 to 100 percent represents an "optimal" wetland). Only 19 percent of the mitigation wetlands were ecologically successful, and 27 percent did not meet the federal definition of wetlands. Given these results, the authors conclude that "it seems likely that many mitigation projects did not replace the functions lost when wetlands were impacted, and hence the goal of 'no net loss' of wetland functions was not met," and that "this is partly due to regulatory agencies approving mitigation projects with conditions or criteria that are too heavily focused on the vegetation component of wetland function, with inadequate emphasis on hydrological and biogeochemical conditions and their associated functions and services." Table 5-5 below summarizes the extent of compensatory mitigation in California from 2004 to 2008.

<sup>&</sup>lt;sup>46</sup> Whereby project developers use wetland establishment, restoration, enhancement, or preservation to offset losses to wetlands, as required by §401 certifications and/or WDRs.

Year	Permanent Fill (acres)	Compensatory Mitigation (acres)			
2004	500	960			
2005	600	1,426			
2006	588	1,729			
2007	479	1,873			
2008	602	1,059			
Sum 2,769 7,047					
Source: CWA §401 Water Quality Certification Program, Division of Water Quality, Annual					

## \_ . . . \_ . .

#### **Stressors to Existing Wetlands**

In addition to historic and continued losses of natural wetlands, and compounded by the effects of suboptimal compensatory mitigation, many of the remaining wetlands in California are subject to a wide variety of potential stressors. These stressors can include habitat fragmentation, altered hydrology and flood control structures, reduced water supply, altered sediment transport and organic matter loading, physical barriers to movement of water, sediment, dredging, filling, diking, and ditching, shoreline hardening, engineered channels, beds, and banks, human land uses in wetland buffers, toxic contaminations, nutrient over-enrichment, pathogenic bacteria, invasive plants and animals, excessive human visitation, predation from feral animals and domestic pets, compaction and trampling by livestock, and removal of vegetation. According to the California Natural Resources Agency (2010), "a fundamental challenge facing entities entrusted with protecting wetlands in the state is the lack of an integrated, comprehensive wetland monitoring and assessment program and the associated data management infrastructure to support it."

#### 5.3 **Regional Board Basin Plan Provisions Regarding Wetlands**

As shown in Table 5-6, a number of the Regional Water Boards, including the North Coast and San Francisco Bay Regions, reference the U.S. EPA and Corps wetland definition and/or the Corps 1987 Manual in their basin plans. Outside of the CWA section 401 program, however, basin plans generally acknowledge that more flexible wetland identification criteria may be needed to protect wetlands that qualify as waters of the state. For example, the San Francisco Bay Basin Water Quality Control Plan (Basin Plan) notes that:

Identifying wetlands may be complicated by such factors as the seasonality of rainfall in the Region. Therefore, in identifying wetlands considered waters of the United States, the [Regional] Water Board will consider such indicators as hydrology, hydrophytic plants, and/or hydric soils for the purpose of mapping and inventorying wetlands. (Basin Plan section 2.2.3; emphasis added.)

Despite a somewhat broader recognition of wetlands shown in Table 5-6, and discussed in more detail below, the Regional Water Boards do not have specific wetland definitions or regional delineation standards for wetland identification.

Regional Water Board	Wetland Definition	Delineation Procedures	Beneficial Uses (BUs) and/or Water Quality Objectives for Wetlands
North Coast (Chapter 2.15-2.18)	Relies on the federal wetland definition to generally define wetlands. Identifies other wetlands based on judgment of the Regional Board.	Relies on Corps delineation manuals to identify wetland boundaries. If U.S. EPA disagrees with Corps' determination, will rely on U.S. EPA determination.	Establishes the following wetland BUs: Wetland Habitat; Flood Peak Attenuation/Flood Water Storage; Water Quality Enhancement; assigns other surface water BUs to wetlands.
San Francisco Bay (Chapters 2.2.3 & 4.23.2)	Relies on the federal wetland definition to generally define wetlands. Identifies other wetlands based on the presence of wetland hydrology, hydric soils, and/or hydrophytic vegetation. Provides a list of wetland types including mudflats.	Relies on U.S. EPA and Corps delineation procedures for CWA section 401. Relies on U.S. EPA or CDFW delineations when U.S. EPA disagrees with Corps' determination.	Assigns a number of BUs to wetlands including Wildlife Habitat.
Central Coast	None specified.	None specified.	None specified.
Los Angeles (Chapter 2.4 and 3.17)	Relies on Saint, et al. (1993) as an inventory and description of major regional wetlands. Freshwater, estuarine, and saltwater marshes, swamps, mudflats, and riparian areas are specifically identified as wetlands. Identifies other wetlands based on the presence of wetland hydrology, hydric soils,	None specified.	Establishes the following wetland BUs: Wetland Habitat; assigns other surface water BUs to wetlands. Establishes two water quality objectives for the protection of wetlands: Wetland Hydrology and Wetland Habitat.

Table 5-6: Wetland Definitions/Procedures and Wetland Beneficial Uses Contained in Regional Water

	and/or hydrophytic vegetation.		
Central Valley (Chapter 2)	None specified.	None specified.	Identifies the following wetland BUs: Wildlife Habitat; assigns other surface water BUs to wetlands; BUs in the Delta assigned on a case by case basis.
Lahontan (Chapter 2.1, 2.5 and 4.9-8)	Relies on the federal wetland definition to generally define wetlands. Uses primary and secondary indicators of hydrology, vegetation, and soils to identify "Stream Environment Zones" (includes wetlands and riparian areas; Lake Tahoe Basin only).	Provides a wetlands protection and management implementation plan. Determines site-specific boundaries of wetland areas on an as-needed basis using methods in the current federal Wetlands Delineation Manual (Corps, 1987).	Establishes the following wetland BUs: Flood Peak Attenuation/Flood Water Storage and Water Quality Enhancement (applies to all surface waters, but only assigned to wetlands currently); assigns other surface water BUs to wetland waterbodies via the tributary rule. Establishes a narrative wetland water quality objective for non- degradation of Aquatic Communities and Populations; assigns other surface water quality objectives to wetlands but notes that a case by case determination may be needed where the water quality objective is naturally out of range.
Colorado River	None specified	None specified.	None specified.
Santa Ana (Chapter 3.4- 3.5)	Identifies wetland types: swamps, marshes, bogs, sloughs, mangroves, wet meadows, savannas, wet tundra, playa lakes and vernal pools.	Uses the Corps' wetland definition as general reference only. Specific boundaries of each wetland area are determined on an as- needed basis using the federal Wetland	Assigns BUs to a partial listing of wetlands in the Basin Plan; not all wetlands in the Region have been identified by the Regional Board to date.

		Delineation Manual (Corps 1987) or other accepted techniques.	
San Diego	None specified.	None specified.	None specified.

#### North Coast Regional Water Quality Control Board

The North Coast Regional Water Quality Control Board Basin Plan (2011) (Basin Plan) refers to the definition of wetlands found in federal regulations, which is "those areas that are inundated or saturated by surface or groundwater at a frequency and duration sufficient to support, and that under normal circumstances do support, a prevalence of vegetation typically adapted for life in saturated soil conditions. Wetlands generally include swamps, marshes, bogs, and similar areas (40 CFR 116.3)."

The Basin Plan also acknowledges that state wetland requirements under the Water Code can differ from the CWA and federal regulations. The Basin Plan states that the "definition of Waters of the state is broader than the definition of Waters of the United States" and that under state law "wetlands are waters of the state and wetland water quality control is within the jurisdiction of the state and Regional Boards independent of federal law, and need not meet federal jurisdictional requirements under the CWA to trigger regulatory controls (Basin Plan 2011, p 2-16)." The North Coast Region recognizes wetlands as a broad category of waters of the state, in addition to other categories such as bays, estuaries, ocean waters, and groundwater. The North Coast Region protects three beneficial use categories for wetlands in its Basin Plan:

- Water Quality Enhancement: Uses of waters, including wetlands and other waterbodies, that support natural enhancement or improvement of water quality in or downstream of a waterbody including, but not limited to, erosion control, filtration and purification of naturally occurring water pollutants, streambank stabilization, maintenance of channel integrity, and siltation control;
- Flood Peak Attenuation/Flood Water Storage: Uses of riparian wetlands in flood plain areas and other wetlands that receive natural surface; and
- Wetland Habitat: Uses of water that support natural and man-made wetland ecosystems, including, but not limited to, preservation or enhancement of unique wetland functions, vegetation, fish, shellfish, invertebrates, insects, and wildlife habitat.

The Basin Plan further states:

The regional board recognizes that wetlands are frequently referred to under the following names (or classifications): saltwater marshes, freshwater marshes, open or closed brackish water marshes, swamps, mudflats, sandflats, un-vegetated seasonal ponded areas, vegetated shallows, sloughs, wet meadows, fens, playa lakes, natural ponds, vernal pools, diked baylands, seasonal wetlands, and riparian woodlands; and

# In general, the Regional Water Board relies on the federal Wetlands Delineation Manual (Corps 1987) for determining wetland areas subject to the CWA. In the rare cases where the U.S. EPA and Corps Guidelines disagree, the Regional Water Board relies on the wetlands delineation made by U.S. EPA.

The North Coast Region states in its Basin Plan that staff will "prepare and implement a plan to identify and delineate wetlands with the Region when funding becomes available." The Region admits that it may not be practical to delineate and specify beneficial uses for every wetland area because there are a large number of small and contiguous wetlands and those wetlands and their beneficial uses may continue to be determined on a site-specific basis, as necessary.

The North Coast Region describes Constructed Treatment Wetlands as wetlands built and managed to provide wastewater or stormwater treatment to achieve protection or improvement in receiving water quality, that can have additional benefits such as supporting waterfowl, and providing opportunities for education and recreation. The Region does not consider Constructed Treatment Wetlands mitigation for projects that impact naturally-occurring wetlands.

Finally, wetlands are addressed in several of the Region's implementation plans. In the "Action Plan for the Garcia River Watershed Sediment TMDL," wetlands are specifically mentioned in the land management measures that apply to floodplain gravel mining in the Garcia River watershed. It is noted that the maximum depth of floodplain gravel extraction should remain above the channel thalweg, and that shallow excavations (above the water table) would provide depressions that would fill with water part of the year and develop seasonal wetland habitat. In addition, it is noted that side slopes of floodplain excavations should range from 3:1 to 10:1, which would allow for a range of vegetation from wetland to upland. Also, it is noted that floodplain pits should be restored to wetland habitat or reclaimed to agriculture.

#### San Francisco Bay Regional Water Quality Control Board

The San Francisco Bay Regional Water Quality Control Board includes wetlands as one of the types of surface waters in the region and clearly recognizes its authority to regulate wetlands (Basin Plan, 2013). The Basin Plan states that wetland water quality control is "clearly within the jurisdiction of the State Water Board and Regional Water boards" because the Porter-Cologne Act defines waters of the state as "any water, surface or underground, including saline waters, within the boundaries of the State (Cal. Wat. Code§13050(e))." The Regional Board recognizes mudflats, which would fail the three-of-three wetland parameter test since they are unvegetated, as one of the most important wetland types in the San Francisco Bay Region. The Basin Plan also asserts the Regional Water Board's independent authority to regulate discharges of waste to wetlands in situations where there is a conflict with the Corps over a jurisdictional determination or in instances where the Corps may not have jurisdiction.

The San Francisco Regional Basin Plan lists many beneficial uses of wetlands: wildlife habitat; preservation of rare and endangered species; shellfish harvesting; water contact recreation; noncontact water recreation; ocean, commercial, and sport fishing; marine habitat; fish migration; fish spawning; estuarine habitat; and groundwater recharge. In addition to these beneficial uses, the Basin Plan recognizes that wetlands that provide groundwater recharge also provide flood control, pollution control, erosion control, and stream baseflow. The

Basin Plan identifies 34 significant wetland areas within the Region, although the Basin Plan states that the list is not comprehensive. Most of the identified wetlands in the Basin Plan are saltwater marshes.

The Basin Plan indicates that the San Francisco Bay Regional Water Quality Control Board has participated in several efforts to provide guidance on wetland restoration. The Region participated in the Baylands Ecosystem Habitat Goals Report (1999) and the Baylands Ecosystem Species and Community Profiles (2000). The Region has also assisted efforts to identify wetland sites, such as the SFEI's EcoAtlas Baylands Maps and Bay Area Wetlands Project Tracker.

The San Francisco Bay Basin Plan identifies "wetland protection and management" as one of the general categories of the watershed management framework for regulating water quality. In terms of identifying and delineating wetlands, the San Francisco Bay Regional Water Quality Control Board states in its Basin Plan that:

The [Regional] Water Board will, in general, rely on the federal manual for wetland delineation in the Region when issuing Clean Water Act §401 water quality certifications (US Army Corps of Engineers (Corps) Wetlands Delineation Manual 1987). (Basin Plan for the San Francisco Bay Region section 2.2.3.)

The San Francisco Bay Basin Plan also notes that:

Identifying wetlands may be complicated by such factors as the seasonality of rainfall in the Region. Therefore, in identifying wetlands considered waters of the United States, the [Regional] Water Board will consider such indicators as hydrology, hydrophytic plants, <u>and/or</u> hydric soils for the purpose of mapping and inventorying wetlands. (Basin Plan for the San Francisco Bay Region section 2.2.3.)

The San Francisco Regional Water Quality Control Board Basin Plan requires that the following be considered when permitting or otherwise acting on wetland issues:

- Governor's Executive Order W-59-93 (signed August 23, 1993; also known as the California Wetlands Conservation Policy, or the "No Net Loss" policy);
- California State Senate Concurrent Resolution No. 28 that states, "It is the intent of the legislature to preserve, protect, restore, and enhance California's wetlands and the multiple resources which depend on them for the benefit of the people of the State";
- Water Code §13142.5 (applies to coastal marine wetlands) that states: "Highest priority shall be given to improving or eliminating discharges that adversely affect ... wetlands, estuaries, and other biologically sensitive sites";
- Estuary Project's Comprehensive Conservation and Management Plan (June 1994) for recommendations on how to effectively participate in a Region-wide, multiple-agency wetlands management program;
- Two planning documents for wetland restoration for the Estuary baylands: Baylands Ecosystem Habitat Goals (1999) and Baylands Ecosystem Species and Community Profiles (2000), together known

as the Habitat Goals reports. The Habitat Goals reports identify and specify the beneficial uses and/or functions of existing wetlands and suggest wetland habitat goals for the baylands;

- CWA section 401 water quality certification requirements for dredge or fill impacts to waters of the state;
- The federal Guidelines, which are incorporated by reference into the basin plan;
- 1987 Corps wetland delineation manual, and/or U.S. EPA or CDFW wetland delineation method;
- Mapping and inventorying uses protocols and naming conventions in the NWI prepared by the USFWS;
- Order 2004-0004-DWQ, General WDRs for dredge or fill discharges to waters deemed by the Corps to be outside of federal jurisdiction; and
- The use of established wetland compliance and ecological assessment methods, such as the Wetland Ecological Assessment and CRAM, for mitigation projects.

#### **Central Coast Regional Water Board**

This Regional Water Board states in the Water Quality Control Plan for the Central Coast Basin (Basin Plan), that it will be "developing management practices for marinas and recreational boating; hydromodification facilities; and wetlands, riparian areas, and vegetated treatment systems at a later date." In the Basin Plan, "constructed wetlands" are mentioned as a best management practice for removing pollutants from a discharge before it reaches surface or ground waters. As of 1988, the Region has about 59 wetlands and estuaries comprising about 8,387 acres (Basin Plan 2011). This Region does not identify beneficial uses that are specific to wetlands.

#### Los Angeles Regional Water Quality Control Board

The Water Quality Control Plan: Los Angeles Region Basin Plan for the Coastal Watersheds of Los Angeles and Ventura Counties (1994) (Basin Plan) for this Region describes wetlands as "freshwater, estuarine, and saltwater marshes, swamps, mudflats, and riparian areas." The Regional Water Board identifies wetlands using indicators such as hydrology, presence of hydrophytic plants, and/or hydric soils (Basin Plan 1994). In 1993, the Regional Water Board contracted with Dr. Saint, et al., to inventory and describe major regional wetlands.

In terms of regulating wetlands, the Regional Water Board recognizes its right to regulate natural wetlands under the Water Code. The Basin Plan also acknowledges Executive Order W-59-03, or the "No Net Loss" Policy approved in 1993. The Regional Water Board identifies three regulatory tools for wetland protection:

1. Wetland beneficial use designation: The Basin Plan defines wetland beneficial use designations as "uses of water that support wetland ecosystems, including, but not limited to, preservation or enhancement of wetland habitats, vegetation, fish, shellfish, or wildlife, and other unique wetland functions which enhance water quality, such as providing flood and erosion control, stream bank stabilization, and filtration and purification of naturally occurring contaminants." However, the Basin Plan also lists other beneficial uses relevant to wetlands, including wildlife habitat; preservation of rare and endangered species; shellfish harvesting; water contact recreation; noncontact water recreation; ocean, commercial, and sport fishing; marine habitat; fish migration; fish spawning; estuarine habitat; groundwater recharge; preservation of biological habitats; warm freshwater habitat; and cold freshwater habitat.

- 2. Water Quality Objective: The Basin Plan has a narrative objective which addresses the protection of hydrologic conditions and physical habitats to sustain the functional values of wetlands.
- 3. Water Quality Certification (section 401) Program: According to the Watershed Management Initiative Chapter, the Water Quality Certification (section 401) Program is one of the most effective tools available for regulating hydrologic modification projects, especially those which directly impact the region's diminishing acres of wetlands and riparian areas.

#### **Central Valley Regional Water Quality Control Board**

The Central Valley Region has two Basin Plans, the Water Quality Control Plan for Tulare Lake Basin and the Water Quality Control Plan for the Sacramento and San Joaquin River Basins. The Basin Plans do not describe any specific wetland beneficial uses, but they do ascribe the beneficial use of wildlife habitat to wetlands, including uses of water that support terrestrial or wetland ecosystems including, but not limited to, preservation and enhancement of terrestrial habitats or wetlands, vegetation, wildlife (e.g., mammals, birds, reptiles, amphibians, invertebrates), or wildlife water and food sources. Both Basin Plans also state that the region provides critically important wetland habitat for wintering waterfowl of the Pacific Flyway.

The Basin Plans generally require that wetlands meet water quality objectives and also specifically require that activities related to wetland restoration or establishment not contribute additional levels of methylmercury and other pollutants to certain mercury impaired watersheds.

#### Lahontan Regional Water Quality Control Board

The Water Quality Control Plan for the Lahontan Region (Basin Plan) identifies two wetland beneficial uses – water quality enhancing and flood attenuation. The Basin Plan states that "All wetlands shall be free from substances attributable to wastewater or other discharges that produce adverse physiological responses in humans, animals, or plants; or which lead to the presence of undesirable or nuisance aquatic life" and that "All wetlands shall be free from activities that would substantially impair the biological community as it naturally occurs due to physical, chemical and hydrologic processes."

The Basin Plan uses some of the narrative objectives and numerical criteria developed for surface waters to measure water quality objectives for wetlands, but acknowledge that natural water quality characteristics of some wetlands may not be within the range for which the objectives and criteria were developed. The Regional Water Board notes that it will consider developing site-specific objectives for wetlands on a case-by-case basis.

The Basin Plan also includes considerations for protecting wetlands that are used to slow stormwater runoff into surface waters and act as a final treatment of pre-treated discharges are discussed. Additionally, the Plan has a section titled "Constructed Wetlands" that discusses the Regional Water Board's approach to constructed wetlands. Finally, the Plan includes a section titled "Wetland Protection and Management" which includes many specific measures for wetland protection.

Except for the Lake Tahoe Basin where broader wetland identification procedures apply (see discussion below), the Lahontan Regional Water Board relies on the U.S. EPA and Corps wetland definition and the 1987 Manual for wetland delineations. Delineations must be performed by certified wetland delineators (certification program established in accordance with section 307[e] of the Water Resources Development Act of 1990) or by other qualified professionals.

For the Lake Tahoe Basin only, the Lahontan Regional Water Board has adopted a specific wetland and riparian identification standard. For this designated area, wetland and riparian area identification is essentially a one-of-three parameter test, similar to the USFWS and CCC standards. The Lahontan Regional Water Board's standard here is used to identify "stream environment zones" (SEZs), which "are generally synonymous with 'wetlands' and 'riparian areas.'" (Basin Plan for the Lake Tahoe Region section 5.7.) These areas may be identified using either "key indicators" or "secondary indicators." Key indicators of SEZs include indicators of hydrology, soils, and vegetation and are:

- Evidence of surface water flow, including perennial, ephemeral, and intermittent streams, but not including rills or man-made channels; or
- Primary riparian vegetation; or
- Near surface groundwater; or
- Lakes or ponds; or
- Beach soils; or
- One of the following alluvial soils: (i) Elmira loamy coarse sand, wet variant; (ii) Marsh. (Basin Plan for the Lake Tahoe Region, section 5.7.)

In the Lake Tahoe Basin, the presence of any one key indicator in an area is sufficient to classify the area as an SEZ. Where key indicators of SEZs are absent, the Lahontan Regional Water Board also considers a number of secondary indicators, including:

- Designated floodplain;
- Groundwater between 20-40 inches;
- Secondary riparian vegetation; and
- One of the following alluvial soils: (i) Loamy alluvial land; or (ii) Celio gravelly loamy coarse sand; or (iii) Gravelly alluvial land. (Basin Plan for the Lake Tahoe Region, section 5.7.)

The presence of any three of these secondary indicators are sufficient to identify an area as a wetland or riparian area. While this standard sounds similar to the more restrictive three-of-three approach used by federal regulatory standards, it is important to note that the secondary indicators of hydrology, soils, and vegetation are substantially broader than those provided in the Corps' manual. Also of note is the secondary

indicator of "designated floodplain." As noted above, many floodplains and other riparian areas do not satisfy the three-of-three indicator tests used by U.S. EPA and the Corps.

#### **Colorado River Regional Water Board**

The Water Quality Control Plan, Colorado River Basin Plan for this Region does not describe any specific wetland protection measures.

#### Santa Ana Regional Water Board

In the 1995 Water Quality Control Plan for the Santa Ana River Basin (Basin Plan), the Regional Water Board recognizes wetlands as serving a number of important functions, such as absorption of floodwaters, shoreline erosion control, water quality improvement by the removal of pollutants, habitat for wetland species, aesthetics, recreation, research, and educational values. The Basin Plan also recognizes that the definitions of wetlands vary widely among federal agencies, but states that "wetlands are general agreed to have three characteristics: hydrophytic vegetation, hydric soils; and wetland hydrology."

The Basin Plan lists certain waters known to be wetlands and designates their beneficial uses. Although these specific wetlands are identified in the Region's Basin Plan, all wetlands in the Region are protected. It is noted that additional narrative objectives for wetlands will be developed in the future. The Basin Plan cites the U.S. EPA and Corps wetland definition "as general reference and not as guidance." The Basin Plan provides for constructed wetlands for wastewater treatment purposes. Finally, the Basin Plan cites the objectives of the 1993 California Wetlands Conservation Policy.

#### San Diego Regional Water Board

The Water Quality Control Plan for the San Diego Basin (Basin Plan) (1994) contains a section describing how the Regional Water Board meets the objectives of the No Net Loss Policy. The section describes statewide policy initiatives and regional strategies. Statewide policy initiatives include inventorying wetlands, supporting wetland planning and protection, improving and enhancing wetland regulatory programs, integrating wetland regulations with other programs. Regional Water Board strategies include the participation in a "Southern California Joint Venture" that would set goals and priorities for protecting wetlands. Also noted in the Basin Plan is the detrimental effect of marinas on wetlands, and how the restoration and enhancement of wetlands is likely to be more successful than creation of new wetland where none had existed previously. The Basin Plan does not list any beneficial uses that are specific to wetlands.

#### 5.4 Statewide Initiatives for Wetland Protection

This section provides an overview of recent wetland initiatives and events, as summarized in Table 5-7.

Table 5-7: Timeline of Recent California Wetland Initiatives		
Date	Initiative	
1993	Executive Order W-59-93, commonly referred to as the State "No Net Loss Policy" for wetlands	
1994	Recommendations from Hydromod TAC	

2001	First US Supreme Court case to limit scope of federal jurisdiction of waters under the Clean Water Act (CWA; <i>SWANCC</i> )
2003	State Water Board report to California Legislature detailing steps needed to protect and conserve wetlands not subject to the CWA
2004	State Water Board workplan for addressing limited scope of federal jurisdiction over waters of the state General Order 2004-0004-DWQ adopted to cover dredge or fill discharges to waters deemed outside of federal jurisdiction by the Corps
2006	Second Supreme Court case to limit scope of federal jurisdiction of waters under the CWA ( <i>Rapanos</i> )
2007	MOU between Secretaries of California EPA and California Natural Resources Agency to form California Water Quality Monitoring Council Scoping meetings for State Water Board Policy
2008	California Water Quality Monitoring Council's initial recommendations for water quality and ecosystem monitoring and assessment Resolution 2008-0026 by State Water Resources Control Board to direct the development of the Policy Public workshops held for phase 1 of Policy
2009	State Water Board Technical Advisory Team Memoranda 1, 2, and 3 released regarding research on the State Water Board wetland definition and a landscape framework
2010	California Water Quality Monitoring Council's recommendations for comprehensive monitoring in California California Water Quality Monitoring Council approval of CWMW WRAMP framework
2011	State Water Board Technical Advisory Team Memorandum 4 released regarding research on identifying and delineating wetlands

#### **1993: Executive Order W-59-93**

California Governor Pete Wilson adopted the California Wetlands Conservation Policy in 1993 as Executive Order W-59-93.<sup>47</sup> Commonly referred to as the "No Net Loss Policy" for wetlands, Executive Order W-59-93

<sup>47</sup> The executive order can be accessed at <u>http://www.waterboards.ca.gov/water\_issues/programs/cwa401/docs/wrapp2008/executive\_order\_w59\_93.pdf</u> establishes the intent of the state to develop and adopt a policy framework and strategy to protect the state's wetland ecosystems. The goals of this policy are to:

- Ensure no overall net loss and achieve a long-term net gain in the quantity, quality, and permanence of wetlands acreage and values in California in a manner that fosters creativity, stewardship and respect for private property;
- Reduce procedural complexity in the administration of state and federal wetlands conservation programs; and
- Encourage partnerships to make landowner incentive programs and cooperative planning efforts the primary focus of wetlands conservation and restoration.

To achieve these goals, the No Net Loss Policy establishes a number of tasks and criteria for state agencies in developing a state wetland program, including recognizing diverse wetlands, developing and adopting a consistent wetland definition for state regulatory purposes, improving permitting efficiency, and coordinating federal, state, and local wetland protection efforts. In its task to develop and adopt a consistent wetlands definition for state regulatory purposes, the No Net Loss Policy specifically establishes that:

"Because of the lack of consistency in the existing definitions of wetlands definitions used by State agencies, the State will work toward the adoption of a single definition for regulatory purposes. The definition will, to the greatest extent possible, be consistent with the definition and wetlands delineation manual used by the Federal government."

#### 1994: Hydromodification, Wetlands and Riparian Technical Advisory Committee

In 1994, the Hydromodification Technical Advisory Committee (Hydromod TAC, 1994) presented a report with recommendations for "identifying program changes to decrease the impacts of hydromodification and wetlands and riparian destruction on the beneficial uses of water." The Hydromod TAC was a multi-agency panel convened by the State Water Board and consisted of representatives from a variety of different agencies and organizations, including the U.S. EPA; US Department of Agriculture Soil Conservation Service; CDFW; and the Los Angeles, San Francisco, and Lahontan Regional Water Boards. In its 1994 recommendations, the Hydromod TAC noted the need for a state wetland definition and coordination with state and federal agencies to improve project planning and permitting. It also recommended that the State Water Board:

"Focus its mitigation strategy to protect areas that are not addressed by other agencies, integrate mitigation with watershed planning, adhere to the federal Guidelines, work towards functional assessment for determining mitigation obligation, encourage mitigation banking with adequate environmental safeguards, and improve monitoring."

#### 2003: State Water Board Report to Legislature

In 2003, in response to *Solid Waste Agency of Northern Cook County v. U.S. Army Corps of Engineers, 2011* (*SWANCC*),<sup>48</sup> the State Water Board submitted a report to the California Legislature titled "Regulatory Steps Needed to Protect and Conserve Wetlands Not Subject to the Clean Water Act (State Water Board 2003)." This report reviews the critical role that wetlands and riparian areas have in protecting the beneficial uses of waters of the state. It further recognizes that a watershed-level approach is most effective in protecting wetlands and riparian areas and their associated water quality functions. The regulatory steps identified in the report include:

Steps Needed to Protect Waters Not Subject to the CWA:

- Explicitly mandate wetland protection;
- Focus on protecting wetland function rather than on discharges of pollutants;
- Recognize and protect landscape-level wetland functions; and
- Protect wetland functions from all types of activities.

#### Steps Needed to Establish a State Water Board Wetland Permitting Program:

- Adopt a State Water Board wetlands policy;
- Enhance interagency communication and coordination;
- Adopt beneficial use designations for wetland functions;
- Advise project proponents of their state responsibilities;
- Encourage local land use/water quality linkage;
- Mandate protection of wetland functions; and
- Use best available science.

#### Steps Needed to Protect "Isolated" Wetlands:

- Advise dischargers of need to report discharges;
- Develop and implement endangered species coordination;
- Adopt a state wetland definition;

<sup>&</sup>lt;sup>48</sup> See section 6.2 for further discussion of the case and its implications for wetland protections.

- Adopt a state analog of the federal Guidelines; and
- Implement permitting for "isolated" waters.

#### **2004: Workplan for Wetland Protection**

In 2004, the State Water Board developed a document titled "Workplan: Filling the Gaps in Wetland Protection" (State Water Board, 2004a), in response to a California Environmental Protection Agency request that the State Water Board address waters of the state no longer protected under the CWA, as well as some of the policy needs outlined in the 2003 Report to the Legislature. Tasks 3 and 4 of the 2004 Workplan are "Develop Beneficial Use Definitions for Wetland-Related Functions" and "Adopt State Wetland Definition... [To] provide a standard metric to help determine compensatory mitigation requirements and compliance with [the] 'no net loss' policy" (State Water Board, 2004a). In addition, the 2004 Workplan included a task to develop a statewide policy/plan for wetland protection "at least as protective as the federal requirements."

## 2004: General Order for Discharge of Dredged or Fill Materials to Waters Outside of Federal Jurisdiction

In response to reduced federal authorities, the State Water Board adopted Water Quality Order 2004-0004-DWQ, "Statewide General Waste Discharge Requirements (WDRs) for Dredged or Fill Discharges to Waters Deemed by the Corps to Be Outside of Federal Jurisdiction."<sup>49</sup> These general WDRs reflect that streams and wetlands are waters of the state under the Porter-Cologne Act regardless of whether or not they are also waters of the United States under the CWA. The general WDRs provide a tool to regulate some impacts to non-federal state waters; however, the general WDRs applies only to minor discharges of dredged or fill material to these waters. Impacts larger than two-tenths (0.2) of an acre or 400 linear feet for fill and excavation discharges, or of more than 50 cubic yards for dredging discharges are not covered by the general WDRs, nor are any impacts that do not involve discharges of dredged or fill material (e.g., discharge of stormwater or wastewater; State Water Board, 2004b).

#### 2007: Memorandum of Understanding for Water Quality Monitoring

In November 2007, the Secretaries of the California EPA and the California Natural Resources Agency signed a Memorandum of Understanding (MOU), mandated by California Senate Bill 1070 (Wat. Code section 13167 and section 13181), to establish the California Water Quality Monitoring Council (Monitoring Council).<sup>50</sup> The MOU requires the boards, departments, and offices within the California EPA and the California Natural Resources Agency to integrate and coordinate their water quality and related ecosystem monitoring, assessment, and reporting.

California Senate Bill 1070 and the MOU require that the Monitoring Council develop specific recommendations to improve the coordination and cost-effectiveness of water quality and ecosystem monitoring and assessment,

 <sup>&</sup>lt;sup>49</sup> <u>http://www.waterboards.ca.gov/board\_decisions/adopted\_orders/water\_quality/2004/wqo/wqo2004-0004.pdf</u>
 <sup>50</sup> <u>http://www.mywaterquality.ca.gov/monitoring\_council/index.shtml</u>

enhance the integration of monitoring data across departments and agencies, and increase public accessibility to monitoring data and assessment information. While the Monitoring Council may recommend new monitoring or management initiatives, it builds on existing effort to the greatest extent possible. The Monitoring Council published its initial recommendations in December 2008, and its recommendations for a comprehensive monitoring in California in December 2010. The main products of the Monitoring Council are the "My Water Quality" internet portals, which are sources of information about various aspects of water quality, such as wetland health, safety of water for swimming, and bioaccumulation of contaminants in fish and shellfish. To date, the Monitoring Council has produced three internet portals.

The Monitoring Council has several workgroups, including the California Wetland Monitoring Workgroup (CWMW). The CWMW evolved from a statewide steering committee formed to coordinate agencies' wetland regulatory activities and to provide advice on development, implementation, and routine use of standardized wetland and riparian monitoring tools. The objectives of the CWMW include developing and guiding a comprehensive wetland monitoring program for the state of California, enhancing the California Wetlands Portal, compiling information on existing wetland monitoring programs and activities, and developing agreements among partner agencies on data sharing.<sup>51</sup>

#### 2008: State Water Board's Wetlands Resolution

In 2008, the State Water Board adopted Resolution 2008-0026, which provides the course of development for the Procedures. The 2008 resolution directs State Water Board staff to address policy directives and recommendations of the State's No Net Loss Policy, Hydromod TAC, the State Water Board 2003 Report to the Legislature, and 2004 Workplan.

Resolution 2008-0026 directs work to be performed in three phases. The objectives of Phase 1 constitute the Procedures. Phase 2 requirements are to expand the scope of the Procedures to protect wetlands from all other activities impacting water quality (i.e. other than dredge or fill activities) by defining wetland beneficial uses and water quality objectives, along with a program of implementation to achieve the water quality objectives. Phase 3 requirements are to extend the Procedures to identifying and protecting water quality benefits provided by riparian areas. The State Water Board considers Phases 2 and 3 to be separate projects, and will address the environmental impacts of them in future environmental documents.

#### 2008: Development of Technical Advisory Team-TAT

As noted in section 4.2 above, in 2008, through U.S. EPA grant funding, the State Water Board worked with the SFEI to form a TAT to "provide the breadth and depth of scientific understanding about wetlands and riparian areas needed to assure the scientific credibility of the policy [Wetland and Riparian Area Protection Policy]" (TAT Memo 1). In 2009, TAT released its second memo, *Wetland Definition*, and its third memo, *Landscape* 

<sup>&</sup>lt;sup>51</sup> For more information, see the website:

http://www.waterboards.ca.gov/mywaterquality/monitoring\_council/wetland\_workgroup/http://www.waterboards.ca.gov/ mywaterquality/monitoring\_council/wetland\_workgroup/

## *Framework for Wetlands and Other Aquatic Areas.* In 2011, TAT released its fourth memo, *Wetland Identification and Delineation.*

The TAT studied existing wetland definitions and found that existing definitions do not fully reflect the variety of wetlands found in California (TAT, 2009). Some definitions are either too general to cover California wetlands without ambiguity, while others are too narrow and exclude some California wetlands. The State Water Board used existing definitions to develop the wetland definition in the Procedures, which is:

An area is wetland if, under normal circumstances, (1) the area has continuous or recurrent saturation of the upper substrate caused by groundwater, or shallow surface water, or both; (2) the duration of such saturation is sufficient to cause anaerobic conditions in the upper substrate; and (3) the area's vegetation is dominated by hydrophytes or the area lacks vegetation.

#### 2010: Agency Endorsement of Statewide Wetland and Riparian Area Monitoring Program

In 2010, the Monitoring Council formally endorsed the *Tenets of a State Wetland and Riparian Area Monitoring Plan,* developed by the CWMW (Monitoring Council, 2010). The Monitoring Council has recommended that state agencies incorporate these goals into their activities related to wetlands.

### 6. **PROJECT DESCRIPTION**

This section provides a discussion of the project objectives, need and a brief description of the Procedures. For a complete description of the Procedures, please refer directly to the Procedures.

#### 6.1 **Project Objectives**

The objectives of the Procedures are to:

- 1. Advance statewide efforts to ensure no overall net loss and a long-term net gain in the quantity, quality and sustainability of wetlands in California in a manner that fosters creativity, stewardship, and respect for private property (Executive Order W-59-93-Calfiornia's "No Net Loss" Policy).
- 2. Support the Water Boards' environmental priorities for protecting and enhancing California's vital wetland areas through watershed-based regulatory and monitoring strategies.
- **3.** Establish a uniform regulatory approach consistent with the federal CWA section 404 program for the discharge of dredged or fill material into all waters of the state, including wetland areas that qualify as waters of the state.
- 4. Enhance the Water Boards' capabilities to support efforts of other agencies and groups in the conservation planning of watersheds, wetlands, and other aquatic resources (e.g., watershed plans such as habitat conservation plans and national community conservation plans).
- 5. Strengthen regulatory effectiveness and improve consistency across all Water Boards.
- 6. Streamline the 401 certification process.
- 7. Establish procedures for regulation of dredge or fill discharges to all waters of the state, including those outside of federal jurisdiction.

#### 6.2 Project Need

Resolution No. 2008-0026, adopted by the State Water Board on April 15, 2008, directed staff to develop the Procedures. The Resolution identifies the following elements to be included in the Procedures: "(a) a wetland definition that would reliably define the diverse array of California wetlands based on the United States Army Corps of Engineers' wetland delineation methods to the extent feasible, (b) a wetland regulatory mechanism based on the federal Guidelines (40 C.F.R. parts 230-233) that includes a watershed focus, and (c) an assessment method for collecting wetland data to monitor progress toward wetland protection and to evaluate program development." The Procedures establish a wetland definition and a state version of the federal Guidelines to protect all waters of the state,

including wetlands, which are subject to potential dredge or fill impacts. Development of an assessment method will be addressed separately from the Procedures. The Procedures, as discussed in more detail below, will ensure the protection of wetlands that qualify as waters of the state but are not under federal jurisdiction. The Procedures also provide consistency for the Water Boards regulation of discharges of dredged or filled material to all waters of the state. Finally, the Procedures will ensure that compensatory mitigation is sufficient to offset impacts to the quantity and quality of wetlands that qualify as waters of the state.

#### Lack of Federal Protection for Some Waters

Certain waters of the state have lost protection under the CWA due to U.S. Supreme Court decisions regarding the definition of waters of the United States. In 2001 and 2006, two U.S. Supreme Court decisions, SWANCC and Rapanos, had important implications for the definition of "waters of the United States." The Supreme Court cases clarified this definition to include the following types of waters (U.S. EPA and Corps, 2007):

- Traditional navigable waters;
- Wetlands adjacent to traditional navigable waters (including wetlands without a continuous surface connection to traditional navigable waters);
- Relatively permanent non-navigable tributaries to traditional navigable waters;
- Wetlands with a continuous surface connection to relatively permanent non-navigable tributaries of traditional navigable waters; and
- Non-navigable, not relatively permanent tributaries and their adjacent wetlands where such tributaries and wetlands have a significant nexus to traditional navigable water.

Some waterbodies in California do not conform to the types of waters listed above, such as waters that are non-navigable, are not "relatively permanent," and do not have a significant nexus to traditional navigable waters. Consequently, federal jurisdiction and CWA protection does not apply to these waters. In California, such waterbodies typically include ephemeral streams, headwaters, and wetlands such as vernal pools, playas, prairie potholes, and alpine wet meadows (National Research Council, 1995). A study by Comer et al. (2005) names more than 13 wetland ecological systems within California that occur in partial or total isolation from other waterbodies, including Northern California Claypan and Volcanic Vernal Pools, South Coastal California Vernal Pools, Central Valley Alkali Sinks, and the California Mediterranean Alkali Marshes.

Prior to the U.S. Supreme Court decisions in 2001 and 2006, the permits issued by the federal government under CWA section 404 had a wider jurisdictional reach over waters of the state. Following the decisions, the applicability of federal law to state waters has been reduced, and is now insufficient

to protect the full extent of waters in the state. The Water Boards protect waters of the state that are not waters of the United States under the authority of the Porter-Cologne Act alone.

#### **Inconsistent Wetland Definition and Dredge or Fill Regulation**

There is no single accepted definition of wetlands at the state level. In other words, the determination of whether a water is a wetland is based on different standards by different agencies in California. The definition of wetlands even differs amongst the Water Boards (as shown in section 5.3). Some Water Boards have adopted the federal wetland definition and delineation methods, but others have not. The Procedures establish a wetland definition for the Water Boards.

In addition, the Water Boards do not have consistent dredge or fill application submittal and approval procedures. Prior to development of the Procedures, the Water Boards relied on the California Code of Regulations, title 23, section 3856 "Contents of a Complete Application" as well as requirements set forth in the federal 404(b)(1) guidelines on a case-by-case or regional basis. For example, based on the review of current practices, some Regional Boards may require an applicant to conduct an alternatives analysis and others may not require an alternatives analysis. The Procedures establish consistency in regulating discharges of dredged or fill material to waters of the state, including wetlands that qualify as waters of the state, by adopting wetland delineation methods and uniform dredge or fill application submittal and approval procedures for use by the Water Boards. In addition, establishing Procedures that are applicable to both federal and non-federal waters of the state will help ensure that Water Board actions are consistent regardless of whether the Orders are 401 certifications, waste discharge requirements, or a combination thereof.

#### **Performance of Compensatory Mitigation**

Finally, as discussed in Section 5.2, "Impact of Compensatory Mitigation," compensatory mitigation throughout the state has not been adequate to prevent loss in the quantity and quality of wetlands that qualify as waters of the state, and other waters of the state, in California. The second component of the Procedures, the requirements applicable to discharges of dredged or fill material based on the federal Guidelines, includes clarification of compensatory mitigation requirements with the intent of making compensatory mitigation more robust and successful in California.

#### 6.3 Policy Changes since January 2019

As discussed in section 4.2 "Next Steps in the Public Process" State Water Board staff provided clarifications to the January 2019 Procedures, as well as a number of Stakeholder Requested Policy Options. The two documents were released for public review on February 22, 2019, and were discussed at a Board Workshop on March 5, 2019. This section responds to comments made at the Board workshop and during stakeholder discussions since January 2019, and describes the changes to the Procedures.

#### Fields Used for the Cultivation of Rice

During the Board and staff workshops held in 2019, staff received feedback concerning how rice fields would be regulated under the Procedures. Rice requires wetland conditions to grow. Accordingly, rice fields will often meet the Water Boards' wetland definition. In some cases, part or all of the rice field that is reliant on artificial irrigation may not meet the definition of wetland because the hydrology that is causing the wetland characteristics is not part of the normal circumstances. Where a rice field does exhibit wetland characteristics under normal circumstances, there was concern that the Procedures would regulate discharges to the rice field itself. In the past, the Water Boards have typically focused regulations on discharges from the rice field to surface or ground waters of the state, not on the water quality in the rice field itself. Specifically, there was a concern that rice fields would typically not qualify for a jurisdictional exclusion, and if considered a water of the state, State Water Board Order 88-63, Sources of Drinking Water, would extend certain beneficial uses, such as MUN, to the rice field water. In addition, through collaboration between farmers, conservation groups, and regulatory agencies, rice fields are sometimes used to provide valuable habitat for wildlife and other beneficial uses in between growing seasons. The Procedures were revised in response to these concerns to prevent beneficial uses from applying to the rice fields themselves and to ensure that the Procedures did not create additional regulatory burdens that would disincentivize rice cultivation and collaboration to provide wildlife habitat.

Two sections of the Procedures were revised to provide regulatory relief for rice fields: 1) the jurisdictional framework (section II, footnote 5), and 2) the areas and activities excluded from the application procedures (section IV.D.3). In the jurisdictional framework, an additional type of artificial wetland feature was excluded ("fields flooded for rice growing"), and a footnote was added to include provisions related to beneficial uses of rice fields and abandonment. In the procedural exclusions, an exclusion was added to exclude from the application procedures wetlands that meet criteria specific to rice cultivation. Staff did not identify any significant adverse impacts from these revisions. See section 6.10.

#### **Review and Approval of Restoration Plans for Temporary Impacts**

The timing of when the permitting authority may approve a restoration plan for temporary impacts was revised to allow for approval after an Order is issued, but prior to the initiation of temporary impacts (Procedures section IV.B.4). This revision is consistent with the process for the permitting authority's approval of compensatory mitigation plans, and staff has identified no significant adverse impacts from this revision.

#### Procedural Exclusion for the Routine and Emergency Operation and Maintenance Activities

An exclusion for routine and emergency operation and maintenance activities for certain projects was added as a result of negotiations between a workgroup of water and stormwater agencies and environmental advocacy groups. The language is limited to certain entities and types of facilities. The exclusion does not limit the permitting authority's current regulation of dredge or fill activities, nor does it relieve the permittees of their obligation to avoid and minimize adverse impacts from the activities. The exclusion gives the Regional Boards the discretion to determine the scope of the exclusion, including what constitutes existing, artificial waters. Staff did not identify any significant adverse impacts from these revisions. See section 6.10 below.

Instead of these Procedures, the specified operation and maintenance activities may be regulated using existing policies and procedures. For projects in waters of the U.S. that need a Clean Water Act section 404 permit or other federal permit, applicants must apply for a section 401 Water Quality certification, prepared in accordance with California Code of Regulations title 23, section 3830 et seq. Note that section 3836 allows the permitting authority to request further information in addition to what is required for a complete application under section 3856. In the case of projects that are exclusively in non-federal waters of the state, Orders would be developed in accordance with Porter-Cologne, section 13260 et seq., which requires a report of waste discharge. In either case, the information requested may be substantially equivalent, or even identical, to the information required under the Procedures.

#### **Procedural Exclusion for Prior Converted Cropland (PCC)**

The procedural exclusion for PCC was revised to state that the exclusion applies to wetland areas that qualify as PCC within the meaning of federal regulations because not all areas that qualify as PCC will have a PCC certification. There was a concern that applicants without a PCC certification would be unable to avail themselves of this exclusion. Under the revised language, an applicant may present a PCC certification as evidence that the area qualifies as PCC. The applicant may also present other documentary evidence that the area qualifies as PCC where a certification has not been obtained. The revised language also specifies that qualifying as PCC means that the area has not been abandoned through five consecutive years of non-use for agricultural purposes. Federal regulations have been interpreted as requiring that PCC is not abandoned. Although there are a number of different formulations of the abandonment principle, the preamble language to the 1993 regulations states that PCC that now meets the wetland criteria is considered abandoned unless "[f]or once in every five years, the area has been used for the production of an agricultural commodity, or the area has been used or will continue to be used for the production of an agricultural commodity in a commonly used rotation with aquaculture, grasses, legumes or pasture production." (58 Fed. Reg. 45034.) It is expected that the scope of PCC, including interpretations of abandonment, would be interpreted consistently with how the Corps and EPA are defining PCC. Staff did not identify any significant adverse impacts from these revisions. See section 6.10 below.

#### **Procedural Exclusion for Features used for Agricultural Purposes**

There was concern that there were certain areas used for agriculture that would not qualify for a jurisdictional exclusion or procedural exclusions under section 404(f) or PCC. The preamble to the 1986 waters of the U.S. regulations included a list of features that were generally not considered waters of the U.S., but that could be considered waters of the U.S. on a case-by-case basis. The 2015 Clean Water

Rule codified these general exclusions into regulatory language. The Procedures were revised to include procedural exclusions for certain features used for agricultural purposes consistent with exclusions under the 2015 Clean Water Rule. It is appropriate to exclude these types of features from the Procedures because these features are also not typically regulated by the federal section 404 program. In addition, some of these wetlands may already be excluded by the jurisdictional framework. Staff did not identify any significant adverse impacts from these revisions. See section 6.10 below.

#### **Definition of a Watershed Plan**

The definition of a watershed plan was revised to allow for more flexibility and to avoid duplicative planning efforts. Staff recognized that the requirements of a watershed plan may be satisfied by a set of documents, rather than a singular document, and added other examples of plans that might meet the specific requirements of a watershed plan. In an aim to avoid duplication with other planning efforts, the definition was also revised to allow permittees to use certain HCPs and NCCPs as watershed plans, unless the permitting authority determines that the plan does not substantially meet the requirements of a watershed plan as defined in the Procedures. Staff did not identify any significant adverse impacts from these revisions. See section 6.11 below.

#### **Climate Change**

There was concern that it was not clear how to conduct a climate change analysis required by the Procedures. The relevant factors to consider and the appropriate level of analysis is case-dependent. The Board Resolution adopting the Procedures directs staff to work with stakeholders, relevant state agencies, and scientific organizations to develop best practices for conducting a climate change analysis.

#### 6.4 Wetland Definition

The first element of the Procedures is a wetland area definition. As discussed in section 5.4, many Regional Water Boards recognize a variety of wetland types, including some non-vegetated areas such as mudflats. However, not all Water Boards have definitions that clearly encompass all areas that would be identified as wetlands under the Procedures. The Procedures establish a standard wetland definition for use by the Water Boards. The definition recognizes the diversity of wetlands in this state created by the varied climate, geologic, and cultural influences. It can also be translated into a standard field-based set of delineation procedures to identify the extent of the wetland area.

The Water Board wetland definition is intended to provide clear and consistent direction for determining whether an aquatic feature is a wetland. The wetland definition would provide consistent identification standards for certain types of aquatic features that are sometimes difficult to identify in the field, and for which current policy does not provide adequate guidance. It is important to note, however, that regardless of whether an aquatic feature meets the wetland definition, it may not qualify as a water of the state under the jurisdiction of the Water Boards. Whether a wetland feature is also a

water of the state under the jurisdiction of the Water Boards must be decided by applying a jurisdictional framework as discussed in section 6.5.

#### The Water Boards define an area as wetland as follows:

An area is wetland if, under normal circumstances, (1) the area has continuous or recurrent saturation of the upper substrate caused by groundwater, or shallow surface water, or both; (2) the duration of such saturation is sufficient to cause anaerobic conditions in the upper substrate; and (3) the area's vegetation is dominated by hydrophytes or the area lacks vegetation.

This definition reflects current scientific understanding<sup>52</sup> of the formation and functioning of wetlands. Hydrology is the dominant factor in wetland formation because it controls the development of anaerobic substrate conditions that create wetland soils. Wetland soils, in turn, influence the occurrence of wetland plants that tolerate anaerobic conditions. The Procedures wetland definition incorporates these three characteristics of hydrology, wetland soils, and wetland vegetation.

The Corps also defines wetlands using a "three parameter" definition.<sup>53</sup> The Water Board wetland definition in the Procedures differs slightly from the Clean Water Act definition in that, under the Water Board's definition, an area can also be classified as a wetland if it is devoid of any vegetation, but wetland hydrology <u>and</u> soils are present. Such areas provide the hydrological and ecological functions and beneficial uses that distinguish wetlands from other places. Wetlands can naturally lack vegetation for many reasons such as aridity and intolerable physiochemical or biotic conditions. Tidal flats, playas, some river bars, and shallow non-vegetated ponds are common kinds of non-vegetated wetlands that could meet the Procedures' definition of wetlands, but not the federal definition of wetlands.

However, it is important to note that the Corps regulates some non-vegetated areas as wetlands, or as special aquatic sites with the same protections. As to the latter, tidal flats, and some river bar areas that exhibit pools and riffles, qualify as special aquatic sites and are afforded the same protections as wetlands under the Corps' regulations. Also, the Corps delineation manuals provide methods for delineating areas that exhibit indicators of hydric soils and wetland hydrology, but lack wetland plants. These areas are referred to as "problematic hydrophytic situations" in the delineation manuals and require delineators to investigate whether the absence of vegetation is temporal due to such conditions as drought, shifts in vegetation, or ephemeral water sources. Areas devoid of vegetation, or patchy areas within a wetland, may still qualify as waters of the United States. Therefore, the scope of waters

<sup>&</sup>lt;sup>52</sup> See Water Board response to peer review of wetland definition and delineation procedure.

<sup>&</sup>lt;sup>53</sup> Corps defines wetlands as "Those areas that are inundated or saturated by surface water or ground water at a frequency and duration sufficient to support, and under normal circumstances do support, a prevalence of vegetation typically adapted for life in saturated soil conditions. Wetlands generally include swamps, marshes, bogs and similar areas." (33 CFR 328.3(b); 40 CFR 230.3(t)).

identified by the Water Boards definition of wetlands will not differ greatly from the federal definition of wetlands and special aquatic sites. The overall effect of having a different Water Board definition is minor. Further, because the Procedures adopts the Corps' delineation methods, and because the definitions are functionally similar based on the three parameters of wetland plants, soils and hydrology, the identification of the boundaries of these areas will generally be the same under both the federal and Water Boards' definitions.

The wetland definition, like the federal definition, also incorporates the concept of "normal circumstances." This provides that if the wetland hydrology or hydrophytic vegetation normally present is physically altered by a natural, inadvertent or purposeful event, the area should be evaluated as it existed before the event. This is important because determining whether normal circumstances are present is one of the first steps in and is essential for wetland identification and delineation for disturbed sites.<sup>54</sup> In these cases, an evaluation of normal circumstances is necessary to determine or reasonably infer whether the purpose of the physical alteration of hydrology or hydrophytic vegetation was to avoid regulation. If this is the case, the Water Boards may assert regulatory jurisdiction over the site if the wetland would also qualify as a water of the state. The Corps' 1987 wetland delineation manual provides specific procedures to be followed in delineating wetlands when disturbed conditions exist.

The wetland definition has been peer reviewed and is based on the recommendation from the Technical Advisory Team (TAT), which was comprised of distinguished wetland scientists and practitioners (see section 4.2). The TAT, in consultation with Water Board staff, developed the Water Board wetland definition and provided the scientific rationale. Upon comparison of existing wetland definitions, the TAT found that "a new wetland definition is needed because none of the existing, candidate definitions fully represent all the various forms or kinds of landscape areas in California that are very likely to provide wetland functions, beneficial uses, or ecological services."<sup>55</sup> The proposed wetland definition, by including substrates that may not be addressed by NRCS Hydric Soil standards and by allowing for naturally unvegetated wetlands, succeeds in fully addressing California wetlands. Analysis of alternative wetland definitions is presented in section 10.2.

### 6.5 Jurisdictional Framework for Wetlands

The Procedures include a jurisdictional framework that applies to aquatic features that meet the technical wetland definition. The jurisdictional framework is intended to exclude artificially-created, temporary features, such as tire ruts or other transient depressions caused by human activity from regulation, while still capturing smaller, naturally-occurring features, such as seasonal wetlands and

<sup>&</sup>lt;sup>54</sup> TAT Memorandum No. 4: Wetland identification and Delineation Version 14, Revised September 1, 2012.

<sup>&</sup>lt;sup>55</sup> TAT Memorandum No. 2: Wetland Definition Revised September 1, 2012.

small vernal pools that may be outside of federal jurisdiction. Note that this jurisdictional framework applies only to features meeting the technical definition of a wetland. If an aquatic feature does not meet the definition of a wetland, it may nonetheless be a different type of aquatic feature that may still be regulated as a water of the state (e.g., lake, streams, and ocean waters). The Procedures do not include guidance for jurisdictional determinations for other waters of the state, but the State Water Board may consider such guidance as a future project. Applicants are encouraged to consult with the Water Boards about whether a feature is a water of the state.

The discussion below provides additional explanation for the language in the Procedures. The actual language used in the Procedures is provided in **bold italics**. The non-italicized text below is explanation. In addition, Figure 3 below provides a flow chart to assist the reader in understanding the framework.

### "The Water Code defines "waters of the state" broadly to include "any surface water or groundwater, including saline waters, within the boundaries of the state." "Waters of the state" includes all "waters of the U.S."

California Code of Regulations, title 23, section 3831(w) states that "[a]ll waters of the United States are also 'waters of the state.'" This regulation has remained in effect despite Supreme Court decisions such as *Rapanos* and *SWANCC* added limitations to what could be considered a water of the U.S. Therefore, the regulation reflects an intention by the Water Boards to include a broad interpretation of waters of the United States into the definition of waters of the state. Waters of the state includes features that have been determined by the U.S. EPA or the U.S. Army Corps of Engineers to be "waters of the U.S." in an approved jurisdictional determination; "waters of the U.S." identified in an aquatic resource report certified by the Corps upon which a permitting decision was based; and features that are consistent with any current or historic final judicial interpretation of "waters of the U.S." or any current or historic federal regulation defining "waters of the U.S."

Because the interpretation of waters of the U.S. in place at the time section 3831(w) was adopted was broader than any post-*Rapanos* or post-*SWANCC* regulatory definitions that incorporated more limitations into the scope of federal jurisdiction, it is consistent with the Water Boards' intent to include both historic and current definitions of waters of the United States into the Water Boards' wetland jurisdictional framework. Further, the people of California have a reasonable expectation that a wetland will continue to be protected when it has been regulated in the past as a water of the U. S. regardless of any subsequent changes in federal regulations. The inclusion of both current and historic definitions of "waters of the U. S." will help ensure some regulatory stability in an area that has otherwise been in flux. Like the other categories of the Water Boards' wetland jurisdictional framework, the definition of waters of the U. S. may only be used to establish that a wetland qualifies as a water of the state; it cannot be used to exclude a wetland from qualifying as a water of the state. In other words, wetlands that are categorically excluded from as a water of the U. S. may nevertheless qualify as waters of the state under another jurisdictional category. In cases of uncertainty regarding the interpretation of a "current or historic waters of the U.S.," such as when there is no applicable jurisdictional determination for that wetland, it is advisable to first analyze whether the wetland would fit within another jurisdictional category.

### The following wetlands are waters of the state: 1. Natural wetlands,

Natural wetlands are wetlands that exist independent of anthropogenic assistance, in normal circumstances. This category includes small, vulnerable features, such as seasonal wetlands or vernal pools that are outside of federal jurisdiction.

#### 2. Wetlands created by modification of a surface water of the state,

Wetlands can be created by modifying stream channels lakes and coastal areas or converting a wetland from one type to another. Modification means that the wetland that is being evaluated was created by modifying an area that was a surface water of the state at the time of such modification. It does not include a wetland that is

created in a location where a water of the state had existed historically, but had already been completely eliminated at some time prior to the creation of the wetland. The wetland being evaluated does not become a water of the state due solely to a diversion of water form a different waters of the state. By way of example, if a water is converted to dry land, and subsequently wetland features develop on that dry land, those wetlands would not be considered "created by modification of a water of the state." To determine if a wetland was created by modification of a water of the state, an applicant should research historical site conditions to determine whether any portion of the wetland was created in a pre-existing water of the state. The following sources could be used to make this determination:

- Maps that show a channel flowing through, into or out of the wetland;
- Historical aerial photos that show a waterbody or inundation;
- National Wetland Inventory of California Aquatic Resource Inventory maps that show a wetland or other water of the state;
- Hydric soil maps;
- Evidence of springs, seeps or wetlands upslope of the site;
- Evidence of a channel flowing into the site.

#### 3. Artificial wetlands that meet any of the following criteria:

#### a. Approved by an agency as compensatory mitigation for impacts to other waters of the state, except where the approving agency explicitly identifies the mitigation as being of limited duration;

Wetlands created to mitigate for an impact to waters of the state will always be a wetland water of the state unless the agency that approved the mitigation indicated that the site was not intended to function as permanent wetlands. This language includes impacts where the permitting agency determines that a temporal loss will occur and requires mitigation. This category also includes mitigation approved by any local, state, or federal agency, including but not limited to, the State or Regional Boards.

#### b. Specifically identified in a water quality control plan as a wetland or other water of the state;

The jurisdictional framework provides greater clarity and certainty about how to determine if a wetland is a water of the state. However, it is infeasible within a statewide water quality control plan to encompass every possible situation that could occur. Thus, some element of site-specific discretion is necessary and appropriate. Therefore, the Procedures provide that if a Water Board includes specific wetlands in its water quality control plan, those identified wetlands are waters of the state. For example, the Water Quality Control Plan for the San

Francisco Bay<sup>56</sup> expressly identifies 34 significant wetlands. These wetlands shall always be protected as waters of the state, even if the wetlands might otherwise qualify for one of the exclusions discussed below. This provides the Water Boards with the flexibility necessary to address site-specific conditions, while ensuring opportunities for stakeholder involvement through a public process.

## c. Resulted from historic human activity, is not subject to ongoing operation and maintenance, and has become a relatively permanent part of the natural landscape; or

Human activity can cause changes to the surrounding landscape (e.g., grading activities, road construction, direct hydromodification) such that wetlands form where wetlands did not previously exist. Where such artificial wetlands are now a relatively permanent part of the natural landscape, and are not subject to ongoing operation and maintenance, they are waters of the state. By requiring that the wetlands are relatively permanent, the framework excludes wetlands that are temporary or transitory. That they are part of the natural landscape also indicates the relative permanence of the wetlands and suggests that the wetland is selfsustaining without ongoing operation and maintenance activities, and provides similar ecosystem services as natural wetlands. By way of example, this category of wetlands includes situations where water flow is permanently redirected as the result of human activity, such as grading in another area, such that new wetlands form in areas that were previously dry. These wetlands may not be natural wetlands because they result from human activity and they were not formed by modifying a water of the state (rather they were an indirect result), but nevertheless they take on the function of natural wetlands such that they should be considered waters of the state. This category would not include artificial wetlands constructed for specific purposes listed in section II.4.d because the construction of the artificial wetlands would be too recent to be deemed "historic" and the artificial wetland would likely require ongoing maintenance such that they would not be deemed "relatively permanent," and/or the artificial wetland is not part of the "natural landscape."

- d. Greater than or equal to one acre in size, unless the artificial wetland was constructed and is currently used and maintained, primarily for one or more of the following purposes (i.e., the following artificial wetlands are not waters of the state unless they also satisfy the criteria set forth in 2, 3a, or 3b):
- i. Industrial or municipal wastewater treatment or disposal,
- ii. Settling of sediment,

<sup>&</sup>lt;sup>56</sup> Water Quality Control Plan for the San Francisco Bay Basin, <u>Section 4.23.2: Determination of Applicable Beneficial Uses</u> for Wetlands.

- *iii.* Detention, retention, infiltration, or treatment of stormwater runoff and other pollutants or runoff subject to regulation under a municipal, construction, or industrial permitting program, <sup>57</sup>
- iv. Treatment of surface waters,
- v. Agricultural crop irrigation or stock watering,
- vi. Fire suppression,
- vii. Industrial processing or cooling water,
- viii. Active surface mining even if the site is managed for interim wetlands functions and values,
- ix. Log storage,
- x. Treatment, storage, or distribution of recycled water,
- *xi.* Maximizing groundwater recharge (this does not include wetlands that have incidental groundwater recharge benefits), or
- xii. Fields flooded for rice growing.

# All artificial wetlands that are less than an acre in size and do not satisfy the criteria set forth in 2, 3.a, 3.b, or 3.c are not waters of the state. If an aquatic feature meets the wetland definition, the burden is on the applicant to demonstrate that the wetland is not a water of the state."

Some artificial wetlands are important to include as waters of the state because they provide beneficial functions and services for people and wildlife comparable to natural wetlands. The definition of artificial is very broad and if left without qualification could inappropriately exclude a number of wetlands that are of legitimate concern ecologically and to the people of the state of California. These artificial wetlands protect and improve water quality, provide fish and wildlife habitat, store floodwaters, maintain surface water flows in dry periods, and provide other valuable wetland beneficial functions and services. Thus, regulating some artificial wetlands supports one of the Procedures' objectives, as described in section 6.1, to "support the Water Boards' environmental priorities for protecting and enhancing California's vital wetland areas through watershed-based regulatory and monitoring strategies."

However, the Water Boards have generally not asserted jurisdiction over small temporary features or small permanent features like ornamental ponds, as long as they do not meet any of the other proposed

<sup>&</sup>lt;sup>57</sup> This includes retention basins that were designed to fit the Notice of Non-Applicability requirements set forth in the general permit for storm water discharges associated with industrial activities.

jurisdictional categories. Using a specific size limitation will help provide regulatory certainty about whether any given wetland is a water of the state under this category. The Procedures specify that artificial wetlands that are greater than or equal to one acre in size will be considered a water of the state unless the applicant can show that the wetland was created, and is currently used and maintained, for any of the purposes listed above. In considering the appropriate size threshold, the Water Boards considered the wetlands proportional effect on the overall health of the watershed. The larger the wetland, the more difficult it would be to replace lost functions and services. The Water Boards have an interest in protecting large artificially-created wetlands because the wetlands are more likely to confer environmental benefits that reach beyond the boundary of the wetland. Setting a smaller threshold would capture more features that potentially provide ecological benefit, but could also include features that the Water Boards have historically not regulated (e.g., tire ruts). Ultimately, the Procedures set the size threshold at greater than or equal to one acre as a reasonable balance of interests.

For any aquatic feature that meets the technical definition of a wetland, the applicant has the burden of demonstrating that the wetland does not meet any of the other listed criteria (e.g., created by modification of a water of the state, meets current or historic definitions of "waters of the U.S.," created as mitigation, or identified in a water quality control plan). The burden of proof is placed on the applicant because the applicant is in a better position to provide accurate information to the Water Boards to demonstrate that the jurisdictional exclusion applies.

Note that even if a wetland is not a water of the state as per any of the framework outlined above, the Water Boards may still regulate discharges from the wetland where those discharges are to a water of the state. For example, while a municipal treatment wetland may not be a water of the state and may not require a dredge or fill permit for modifications to the wetland, discharges from that wetland may still require a Water Board Order. Specifically, discharges from a treatment wetland to a water of the state typically require a National Pollutant Discharge Elimination System permit from the Water Boards. Moreover, discharges from the treatment wetland that may affect other waters of the state, such as groundwater, may require a WDR.

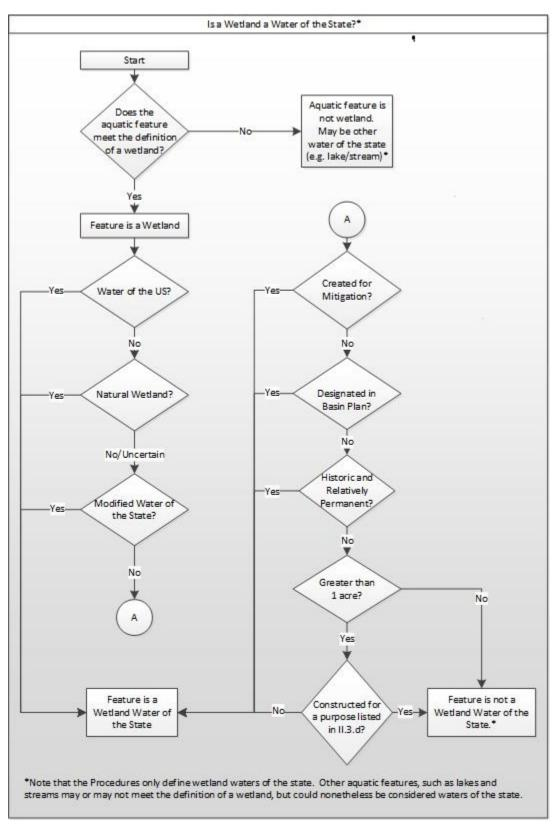


Figure 3: Informational Flowchart for Determining if a Wetland is a Water of the State.

### 6.6 Wetland Delineation Procedures

The third element of the Procedures is the wetland delineation procedures. The Procedures adopt the Corps' wetland delineation manual and regional supplements for use in determining the extent of a wetland area that meets the criteria of the wetland definition as follows:

The permitting authority shall rely on any wetland area delineation from a final aquatic resource report verified by the U.S. Army Corps of Engineers (Corps) for the purposes of determining the extent of wetland waters of the U.S. A delineation of any wetland areas potentially impacted by the project that are not delineated in a final aquatic resource report verified by the Corps shall be performed using the methods described in the three federal documents listed below (collectively referred to as "1987 Manual and Supplements") to determine whether the area meets the state definition of a wetland as defined above. As described in the 1987 Manual and Supplements, an area "lacks vegetation" if it has less than 5 percent areal coverage of plants at the peak of the growing season. The methods shall be modified only to allow for the fact that the lack of vegetation does not preclude the determination of such an area that meets the definition of wetland. Terms as defined in these Procedures shall be used if there is conflict with terms in the 1987 Manual and Supplements.

- Environmental Laboratory. 1987. U.S. Army Corps of Engineers Wetlands Delineation Manual. Technical Report Y-87-1. U.S. Army Engineer Waterways Experiment Station, Vicksburg, MS.
- U.S. Army Corps of Engineers. 2008. Regional Supplement to the Corps of Engineers Wetland Delineation Manual: Arid West Region (Version 2.0). ed. J.S. Wakeley, R.W. Lichvar, and C.V. Noble. ERDC/EL TR-08-28. Vicksburg, MS: U.S. Army Engineer Research and Development Center.
- U.S. Army Corps of Engineers. 2010. Regional Supplement to the Corps of Engineers Wetland Delineation Manual Western Mountains, Valleys, and Coast Region (Version 2.0). ed. J.S. Wakeley, R.W. Lichvar, and C.V. Noble. ERDC/EL TR-10-3. Vicksburg, MS: U.S. Army Engineer Research and Development Center.

Under the Procedures, the Water Boards rely on delineations from a final aquatic resource report verified by the Corps within the boundaries of waters of the U.S. Where federal jurisdiction does not extend to state waters (e.g., isolated waters and some non-vegetated wetlands) the Procedures direct applicants to use the methods described in the 1987 Manual and Supplements. In some cases, the Water Boards may require supplemental field data from the wet season to substantiate wetland delineations conducted in the dry season, equivalent to the requirements of the Arid West Supplements, for areas where wetland indicators are especially difficult to resolve, or where the delineations are potentially contentious. As noted by the TAT, there are no, or minor, effects on methodology when applying the Corps' delineation procedures to the Water Board wetland definition. See TAT Memo No. 2: Wetland Definition 25 June 2009 (revised September 1, 2012), and TAT Memo No. 4: Wetland Identification and Delineation Version 14, March 1, 2011.

# 6.7 Procedures for Regulation of Dredged or Fill Material to Waters of the State

In line with stated objectives, the Procedures establish application and review procedures for the discharge of dredged or fill material to waters of the state. These Procedures apply to all waters of the state, which includes both federal and non-federal waters of the state as well as wetlands and other aquatic resource types. These Procedures include Appendix A, which contains relevant portions of the U.S. EPA's Section 404(b)(1) "Guidelines for Specification of Disposal Sites for Dredge or Fill Material," 1980, with minor modifications that make them applicable to the state's dredge or fill program. Appendix A: State Supplemental Dredge or Fill Guidelines, is described in more detail in section 6.12.

Applicants must file an application for an individual order with the Water Boards for any activity that could result in the discharge of dredged or fill material to waters of the state in accordance with California Code of Regulations, title 23, section 3855 unless any of the following occurs:<sup>58</sup>

- The Water Boards have confirmed that the wetland is not a water of the state as per the wetland jurisdictional framework (section 6.5);
- The area or activity is excluded by Procedures section IV.D (section 6.8); or
- The project meets the terms and conditions of a Water Board general order (section 6.8).

In some cases, it may be appropriate for the State Water Board to allow for alternative application submittal, review and approval procedures in instances where the applicant is another state agency and that state agency acts as lead agency under CEQA for one or more projects subject to the Procedures. These Procedures recognize such cases where there already exists a written agreement with the State Board that sets out alternative procedures and requirements for State Board review or approval of projects that will govern in lieu of Section IV of the Procedures. Further, these Procedures recognize potential future agreements that may be entered into by the State Water Board and other state agencies acting as CEQA lead agencies that will similarly act in lieu of Section IV after consideration at a public meeting. The Procedures provide that such agreements may be modified at any time by joint agreement and that those amendments will govern in lieu of Section IV.

Once there is an activity that results in the discharge of dredged or fill material to waters of the state, the Water Boards may also regulate activities that could affect the water quality of waters of the state. For example, section IV.A.1(f) of the Procedures requires applicants to describe potential direct and indirect impacts. An order may include conditions that help avoid or minimize potential indirect impacts. In contrast, where there is only a

<sup>&</sup>lt;sup>58</sup> Note that California Code of Regulations, title 23, section 3855 applies only to individual water quality certifications, but these Procedures extend the application of section 3855 to individual waste discharge requirements for discharges of dredged or fill material to waters of the state that are outside of federal jurisdiction, and waivers thereof.

discharge of waste to land that could affect the quality of waters of the state, such discharges are not subject to the Procedures, but may be regulated by other Water Board regulatory programs. For example, the disposal of dredged or fill material to land may be regulated by the issuance of waste discharge requirements if the disposal could affect the quality of waters of the state.

The following section describes the application submittal Procedures in more detail. Section 6.8 describes how the Water Boards' will use information submitted by applicants to review and approve applications.

### **Project Application Submittal for Individual Orders**

Application requirements for water quality certifications are outlined in the California Code of Regulations, title 23, section 3856; however, the information required by section 3856 does not include all necessary information to make a regulatory decision, which has led to delays in processing applications. To address this, the Procedures outline the materials that are routinely requested by Water Board staff during the application process to fully analyze project impacts on water quality. By making these items procedural requirements, applicants may prepare materials ahead of their initial submittal, thereby reducing the number of information requests and reduce the amount of time to determine that an application is complete. Some items would be required for all applications; while other items could be required on a case-by-case basis depending on project characteristics. If an application for a license or permit to another state or federal agency includes any of the information required for a complete water quality certification application, the applicant may submit those materials to satisfy the corresponding Procedures application requirement. Applicants may also consult with the appropriate Water Board regarding case-by-case determinations before application submittal.

Items required for a complete application are outlined and explained in more detail below. The actual language used in the Procedures is provided in **bold italics**. The non-italicized text is additional explanation. For the purposes of the description provided below, the Procedures define the permitting authority as the entity or person issuing the Order (i.e., the applicable Water Board, Executive Director or Executive Officer, or his or her designee). In addition, certain definitions are discussed in section 6.9 and may be useful for understanding the following sections. Lastly, the requirements for a complete application set forth in sections IV.A and IV.B of the Procedures apply only to individual Orders.

#### 1. Items required for a complete application:

## a. All items listed in California Code of Regulations, title 23, section 3856 "Contents of a Complete Application."

California Code of Regulations section 3856 requires the following items:

- Name, address, and telephone number of applicant and applicant's agent (if applicable)
- A full, technically accurate description, including the purpose and final goal, of the entire activity
- Identification and copies of federal licenses/permits
- Copy of draft or final CEQA documents
- Fee deposit
- Location of activity in latitude and longitude

- Name of receiving water bodies
- Types of receiving water bodies, and total estimated quantity of waters of the U.S., by type, that may be adversely impacted temporarily or permanently by a discharge or by dredging
- Total estimated quantity (in acres and, where appropriate, linear feet) of waters of the United States, by type, proposed to be created, restored, enhanced, purchased from a mitigation or conservation bank, set aside for protection, or otherwise identified as compensatory mitigation for any anticipated adverse impacts
- Description of steps taken to avoid, minimize, and compensate for a loss of significant impacts to beneficial uses of waters of the state
- Cumulative impacts from projects within the last five years, or planned within the next five years, that are related to the proposed project

## b. If the Corps requires an aquatic resource delineation report, a copy of the report verified by the Corps.

The Procedures indicate that the Water Boards will rely on aquatic resource delineation reports that are verified by the Corps. This requirement is in line with Corps practices and Corps RGL 16-01, which indicates that the Corps may not require a jurisdictional determination for all permits. As per the California Code of Regulations, title 23, section 3856, an applicant must identify, and provide copies of, any federal applications associated with the project. If the Corps does not require an aquatic resource delineation report, an applicant must submit a delineation of all waters, but the delineation need not be verified by the Corps.

# c. A delineation of any waters that are not delineated in an aquatic resource delineation report verified by the Corps. If such waters include wetlands, the wetlands must be delineated as described in section III.

A delineation of potentially impacted wetland areas using the U.S. Army Corps of Engineers Wetland Delineation Manual and Supplements (1987, 2008, and 2010) is required. The delineation report must include any wetlands that are waters of the state, including wetlands that are also waters of the U.S. Any final wetland or aquatic resource delineation report submitted by the applicant to the Corps for the project site may suffice provided it includes all affected waters of the state. If applicants are unsure if wetlands are jurisdictional under state law (that is, whether they qualify as waters of the state), they should contact the Water Boards for a pre-application consultation.

## d. The dates upon which the overall project activity will begin and end; and, if known, the date(s) upon which the discharge(s) will take place.

A timeline of the proposed project is required; including the estimated start and end dates for the project as a whole, and the estimated dates of the proposed dredge or fill discharge activities.

e. Map(s) with a scale of at least 1:24000 (1" = 2000') and of sufficient detail to accurately show (1) the boundaries of the lands owned or to be utilized by the applicant in carrying out the proposed activity, including the grading limits, proposed land uses, and the location,

dimensions and type of any structures erected (if known) or to be erected and (2) all aquatic resources that may qualify as waters of the state, within the boundaries of the project, and all aquatic resources that may qualify as waters of the state outside of the boundary of the project that could be impacted by the project. A map verified by the Corps may satisfy this requirement if it includes all potential waters of the state. The Permitting Authority may require that the map(s) be submitted in electronic format (e.g., GIS shapefiles).

Detailed maps will allow Water Board staff to analyze potential direct and indirect impacts to waters of the state and impacts to their beneficial uses. Applicants are encouraged to submit maps using the USACE South Pacific Division Map and Drawing Standards.<sup>59</sup> When applicants submit maps and drawings that are consistent with these standards, the application review and approval process will be simplified and improved because the quality and consistency of maps and drawings will also be improved.

f. A description of the waters proposed to be impacted by the dredge or fill activity. The description should include the beneficial uses as listed in the applicable water quality control plan; a description of the activity at each individual discharge or dredge location, quantity of impacts to waters proposed to receive a discharge of dredged or fill material at each location rounded to at least the nearest one-hundredth (0.01) of an acre, nearest linear foot, and quantity of impacts to waters proposed to be dredged at each dredging location to the nearest cubic yard (as applicable), assessment of potential direct and indirect impacts resulting from the discharge or dredging activity and potential mitigation measures for those potential impacts, identification of existing water quality impairment(s); the source of water quality impairment(s), if known; and the presence of rare, threatened or endangered species habitat.

A description of waters should include enough information on the waters that will be impacted by the dredge or fill activity sufficient to allow the permitting authority to make a determination of the potential impacts of the project to waters of the state. Applicants should refer to the appropriate water quality control basin plan for information about beneficial uses designated to receiving waters that may receive a discharge of dredge or fill material.

Impact measurements should be made and reported for every discharge or dredge impact location. This requirement allows applicants to round impacts to the nearest one-hundredth (0.01) of an acre or to a smaller quantity, one-thousandth (0.001) of an acre, to more precisely characterize impacts related to dredge or fill activities. This impact measurement is necessary for determining fees, analyzing the level of threat and complexity, and determining the amount of compensatory mitigation required, if applicable.

Once there is an activity proposed that would result in the discharge of dredged or fill material to waters of the state, it may be appropriate for the Water Boards to also regulate activities that could indirectly affect water quality; therefore, an assessment of the potential direct and indirect impacts is appropriate. If the project is

<sup>&</sup>lt;sup>59</sup> <u>http://www.spd.usace.army.mil/Missions/Regulatory/Public-Notices-and-References/Article/651327/updated-map-and-drawing-standards/</u>

approved, the Water Boards may require additional conditions that help avoid or minimize potential direct or indirect impacts. Indirect impacts are those that are reasonably foreseeable outside of the direct impact area, or that can occur later in time, that will have an adverse effect on water quality. Examples of indirect impacts could include fluctuating or disturbed water levels, climate change adaptation, and disturbed habitat connectivity corridors. Similarly, the identification of existing water quality impairment(s) and the source of those impairment(s), if known, will allow Water Board staff to make the appropriate assessment of potential threats to water quality.

Finally, applicants should disclose the presence of rare, threatened, or endangered species habitat, if known. This information requirement is will also help Water Board staff assess the potential for adverse impacts to beneficial uses that are designated to protect rare, threatened, or endangered species habitat. Please note, that information submitted to state or federal agencies that are consistent with this requirement may also be submitted to the Water Boards, thereby reducing duplicative application requirements.

Applicants are strongly encouraged to discuss impact assessments associated with their project with the appropriate Water Board before submittal of an application.

### **Alternatives Analysis Requirement**

This section generally matches the organization of the Procedures and includes a discussion of information applicants should provide for an alternatives analysis. Portions of the Procedures that apply to Water Board review and approval of an alternatives analysis is discussed in section 6.8. To help understand the overall framework of an alternatives analysis, it is necessary to consider both the Procedures and the staff report, together.

Under the U.S. EPA's 404(b)(1) Guidelines, the Corps is required analyze project alternatives and select the least environmentally damaging practicable alternative (LEDPA). An alternatives analysis conducted by the Corps generally will not consider impacts to non-federal waters of the state. In addition, for Corps' Nationwide Permits, the Corps conducts a programmatic alternatives analysis, rather than a project-specific alternatives analysis.

In cases when the Corps requires an alternatives analysis, the Water Boards will defer to the Corps' determination, where possible. Where there is no project-specific alternatives analysis or where the Corps' alternatives analysis did not consider impacts to non-federal waters of the state, it is not feasible to defer to the Corps' alternatives analysis. Instead, the applicant must prepare a project-specific alternatives analysis or a supplemental alternatives analysis to consider non-federal state waters. An alternatives analysis as required by the Procedures refers to the analysis required by section IV.A.1.h and is a means to comply with the State Supplemental Dredge or Fill Guidelines, section 230.10(a).

Where a separate alternatives analysis is required by the Water Boards, the Procedures provide applicants quantitative and qualitative guidance to determine the appropriate level of analysis. The tiered approach will allow a more in-depth analysis for projects with more impacts and allow for less analysis for minimally impacting projects. A more detailed discussion of the tiers and appropriate level of analysis is found below.

This alternatives analysis may be similar to, but is distinct from, an alternative analysis required to comply with other statutory or regulatory requirements, such as CEQA, the National Environmental Policy Act (NEPA), or a Regional Board water quality control plan discharge prohibition. The exemptions and requirements described below do not affect any alternatives analysis conducted pursuant to another statutory or regulatory requirement. In addition, to the extent that the Water Boards are acting as the lead agency under CEQA, it may be necessary for the Water Boards to conduct further analysis to comply with CEQA.

- g. An alternatives analysis, unless any of the following exemptions apply. The exemption from the alternatives analysis requirement does not preclude a permitting authority from requiring the applicant to demonstrate in its application that the project complies with section IV.B.1.a.
  - i. The project includes discharges to waters of the state outside of federal jurisdiction, but the entire project would meet the terms and conditions of one or more Water Board-certified Corps' General Permits, including any Corps District's regional terms and conditions, if all discharges were to waters of the U.S. The permitting authority will verify that the entire project would meet the terms and conditions of the Corps' General Permit(s) if all discharges, including discharges to waters of the state outside of federal jurisdiction, were to waters of the U.S. based on information supplied by the applicant.

The alternatives analysis requirement does not apply to applications for general orders because the requirements set forth in section IV.A and IV.B of the Procedures apply only to individual Orders. Applicants applying for coverage under a State Water Board General Order, such as certain certified Nationwide Permits, are not subject to the alternatives analysis requirement. <sup>60</sup> In all cases, the Water Boards will verify that the entire project meets the terms and conditions of the general order, including any Corps District's regional terms and conditions, and those terms and conditions will be imposed.

In addition, the Procedures set forth a number of express exemptions from the alternatives analysis requirement (listed above). Projects that meet the terms and conditions for coverage under uncertified Corps' general Orders are also exempt from the alternatives analysis requirement, subject to several restrictions. Projects do not qualify for the exemption if the discharge of dredge or fill material will directly impact: more than two-tenths (0.2) of an acre or 300 linear feet of waters of the state, or directly impact rare, threatened, or endangered species habitat in waters of the state, wetlands, eel grass beds, Outstanding National Resource Waters (ONRWs), or Areas of Special Biological Significance (ASBS). These criteria allow the Water Boards to focus resources on large projects or projects that propose to impact difficult to replace resources, such as wetlands.

<sup>&</sup>lt;sup>60</sup> State Water Board Certification of the 2017 nationwide permits is the current State Water Board General Order certifying certain nationwide permits. This Order is publicly available on the State Water Board's website.

ii. The project includes only discharges to waters of the U.S. and meets the terms and conditions for coverage under an uncertified Corps' General Permit, including any Corps District's regional terms and conditions. This exemption does not apply if the discharge of dredge or fill material will directly impact:

- a) more than two-tenths (0.2) of an acre or 300 linear feet of waters of the state;
- b) rare, threatened, or endangered species habitat in waters of the state;
- c) wetlands or eel grass beds; or
- d) Outstanding National Resource Waters or Areas of Special Biological Significance.

In developing the criteria above, Water Board staff reviewed three years of impact data statewide to estimate how many projects would be required to prepare an alternatives analysis. The impact threshold of two-tenths (0.2) of an acre or 300 linear feet would potentially subject approximately 65 percent of projects seeking an individual order to an alternatives analysis. Increasing the threshold to five-tenths (0.5) of an acre would decrease the number of projects required to prepare an alternatives analysis by eight percent; however, it would nearly double the number of acres of project impacts that could be authorized without the benefit of an alternatives analysis.

Projects that propose to impact hard to replace resources, such as rare, threatened, or endangered species habitat in waters of the state, wetlands or eel grass beds, will also trigger the alternatives analysis requirement, unless an exemption applies. Applicants can determine whether their project impacts such resources by checking the applicable basin plan for their region. As discussed in section 5.1., the Porter-Cologne Act identifies the nine major hydrologic basins in the state, establishes the Regional Water Boards with the responsibility for each basin, and directs that each Regional Water Board adopt basin plan. <sup>61</sup> Each basin plan identifies the beneficial uses of all waters in the basin, which includes the protection of beneficial uses associated with rare, threatened, or endangered species habitat in waters of the state. Also, as discussed in section 5.2.1, wetlands are among the world's most important ecosystems due to the numerous functions and services they provide. Because wetlands have experienced historic and continued losses, it is appropriate that the Water Boards impose a requirement to ensure that proposed impacts to wetlands, and other hard to replace resources, are avoided and minimized to the extent practicable. Eel grass beds (aggregations of aquatic plants) are also designated as sensitive habitat in need of special protection.<sup>62</sup>

<sup>&</sup>lt;sup>61</sup> Basin Plans and state plans are available on the State Water Board's website at: <u>http://www.waterboards.ca.gov/plans\_policies/#plans</u> <sup>62</sup> The 2015 Water Quality Control Plan for Ocean Waters of California is available on the State Water Board's Website at: https://www.waterboards.ca.gov/water\_issues/programs/ocean/docs/cop2015.pdf

The requirements for an alternatives analysis would also be triggered if a project proposed to impact ONRWs or ASBS. ONRWs are areas of exceptional water quality or recreational/ecological significance and are designated for special protection against degradation by the U.S. EPA.<sup>63</sup> In California, these areas include Lake Tahoe and Mono Lake. ASBS in California consist of thirty-four ocean areas that are monitored and maintained for water quality by the State Water Board.<sup>64</sup> ASBS cover much of the length of California's coastal waters, support an unusual variety of aquatic life, and are basic building blocks for a sustainable, resilient coastal environment and economy. Therefore, requiring that impacts to these areas are avoided and minimized to the extent practicable ensures that the Procedures are in line with other federal and state antidegradation goals.

In all cases, applicants are encouraged to contact the appropriate Water Board for a pre-application consultation to determine if an alternatives analysis is required; however, applicants should also perform their due diligence to assess whether their projects trigger any of the criteria described above.

*iii.* The project would be conducted in accordance with a watershed plan that has been approved for use by the permitting authority and analyzed in an environmental document that includes a sufficient alternatives analysis, monitoring provisions, and guidance on compensatory mitigation opportunities.

#### iv. The project is an Ecological Restoration and Enhancement Project.

A project may also be exempt from the alternatives analysis requirement if they are an EREP or planned in accordance with a watershed plan approved for use by the Water Boards. EREPs are those projects that are voluntarily undertaken for the purposes of assisting or controlling the recovery of an aquatic ecosystem that has been degraded, damaged, or destroyed to restore some measure of its natural condition and to enhance the beneficial uses. Similarly, watershed plans are prepared with the specific goal of aquatic resource restoration, establishment, enhancement, and preservation within a watershed and will prioritize sites for aquatic resource restoration and protection. EREPs and watershed plans typically undergo a separate screening process involving input from multiple agencies; therefore, it is appropriate to provide regulatory relief through an alternatives analysis exemption. Complete definitions for EREPs and watershed plans are included in Procedures section V.

### v. The project has no permanent impacts to aquatic resources and no impacts to rare, threatened or endangered species habitat in waters of the state, wetlands or eel grass beds, Outstanding National Resource Waters or Areas of Special Biological Significance, and all implementation actions in the restoration plan can reasonably be concluded within one year.

The impact thresholds that trigger an alternatives analysis include the quantification of permanent and temporary impacts. However, if an applicant can demonstrate that the project would not result in permanent

<sup>&</sup>lt;sup>63</sup> "National Guidance Water Quality Standards for Wetlands." Appendix D to the Water Quality Standards Handbook. July 1990. U.S. Environmental Protection Agency. https://www.epa.gov/cwa-404/national-guidance-water-quality-standards-wetlands.

<sup>&</sup>lt;sup>64</sup> More information about Areas of Special Biological Significance is available on the State Water Board's Website at: https://www.waterboards.ca.gov/water\_issues/programs/ocean/asbs.html

impacts, and all actions needed to restore temporarily impacted areas to pre-project conditions can be implemented in one year, an alternatives analysis may not be required. Temporary impacts are commonly understood as those which eventually reverse, allowing the affected resource to return to its natural state through natural processes or active restoration. Actions needed to restore temporarily impacted areas include regrading, revegetation, and active management. Successful restoration of temporary impacts is dependent on on-site specific information including the type of aquatic resources, the severity and duration of the impact, type of equipment, and environmental conditions. In order to demonstrate that a project would qualify for this exemption, an applicant should submit a draft assessment plan consistent with the requirement set forth in section IV.2(d) of the Procedures.

Note that, even when an alternatives analysis is not required, all applicants are required to demonstrate that a sequence of actions has been taken to first avoid and then to minimize adverse impacts to waters of the state.

- h. If none of the above exemptions apply, the applicant must submit an alternatives analysis consistent with the requirements of section 230.10 of the State Supplemental Dredge or Fill Guidelines that allows the permitting authority to determine whether the proposed project is the Least Environmentally Damaging Practicable Alternative (LEDPA). If the applicant submitted information to the Corps to support an alternatives analysis, the applicant shall provide that information to the permitting authority. Such information may satisfy some or all of the following requirements in accordance with section IV.B.3. Alternatives analyses shall be completed in accordance with the following tiers. The level of effort required for an alternatives analysis within each of the three tiers shall be commensurate with the significance of the impacts resulting from the discharge.
- i. Tier 3 projects include any discharge of dredged or fill material that directly impacts more than two-tenths (0.2) of an acre or 300 linear feet of waters of the state, rare, threatened or endangered species habitat in waters of the state, wetlands or eel grass beds, or Outstanding National Resource Waters or Areas of Special Biological Significance, and is not a project that inherently cannot not be located at an alternate location. Tier 3 projects shall provide an analysis of off-site and on-site alternatives.
- ii. Tier 2 projects include any discharge of dredged or fill material that directly impacts more than one tenth (0.1) and less than or equal to two tenths (0.2) of an acre or more than 100 and less than or equal to 300 linear feet of waters of the state unless it meets the criteria for a Tier 3 project, or any project that inherently cannot be located at an alternate location (unless it meets the size requirements set forth in Tier 1). Tier 2 projects shall provide an analysis of only on-site alternatives. For routine operation and maintenance of existing facilities, analysis of on-site alternatives is limited to operation and maintenance alternatives for the facility.
- iii. Tier 1 projects include any discharge of dredged or fill material that directly impacts less than or equal to one tenth (0.1) of an acre or less than or equal to 100 linear feet of waters of the state, unless it meets the criteria for a Tier 3 project. Tier 1 projects shall provide a description

## of any steps that have been or will be taken to avoid and minimize loss of, or significant adverse impacts to, beneficial uses of waters of the state.

If the Corps requires information in support of an alternatives analyses, the applicant is required to provide a copy of same information to the Water Boards in order for an application to be complete. An applicant may engage with the Corps much earlier than it applies for a 401 certification. In such cases, applicants are encouraged to contact the Water Boards for a pre-application consultation when it first engages the Corps, to maximize the agencies' ability to collaborate on the preparation of an alternatives analysis that would satisfy both agencies.

In cases when the Corps does not require an alternatives analysis, an applicant must prepare a project specific alternatives analysis. The alternatives analysis should be consistent with the requirements of section 230.10(a) of the State Guidelines that allows the Water Boards to determine whether the proposed project is the LEDPA. Consistent with federal guidelines, the State Guidelines prohibit discharge of dredged or fill material if there is a practicable alternative to the proposed discharge to waters of the state that would have a less adverse impact on the aquatic ecosystem, so long as the alternative does not have other significant adverse environmental consequences. An alternative is practicable if it is available and capable of being done after taking into consideration logistics, technology, other adverse environmental consequences, and cost, in consideration of the overall project purpose. In addition, the State Guidelines afford Special Aquatic Sites a higher level of analysis and protection. Special Aquatic Sites, defined in section 230.10 of the State Guidelines, include sanctuaries and refuges, wetlands, mudflats, vegetated shallows, and riffle and pool complexes. Special Aquatic Sites are considered to be rare, difficult to replace, or in need of additional protection; therefore, the State Guidelines require that applicants must rebut the presumption that a project does not need to be in a Special Aquatic Site to meet its basic purpose and that there is a practicable alternative located outside of the Special Aquatic Site.

The level of effort required in developing an alternatives analysis should be commensurate with the significance of the project's potential threats to water quality and beneficial uses (Procedures section IV.A.1(h)). Where an alternatives analysis is required, the Procedures provide applicants with quantitative and qualitative guidance to determine the appropriate level of analysis via a tiered approach. A tiered approach allows for a more in-depth analysis of projects with more impacts or risk of impacts, including consideration of indirect project impacts. For projects with minimal impacts, or risk of direct or indirect impacts, less analysis is required. To determine impact quantities, an applicant should first assess the impacts as per Procedures section IV.A.1(f).

Tier 3 projects may result in significant impacts or impacts to sensitive habitat types; therefore, analysis of Tier 3 projects shall include a comparison of on-site and off-site practicable alternatives. Tier 2 projects may result in moderate impacts or cannot inherently be in an alternate location; therefore, analysis of Tier 2 projects need only include a comparison of practicable on-site alternatives because off-site alternatives are not logistically feasible. Evaluation of Tier 1 projects requires a description of steps that have been or will be taken to avoid and minimize the loss of, or significant adverse impacts to, beneficial uses of waters of the state. Note that impacts, as used in the size criteria, include both permanent and temporary impacts.

#### 2. Additional Information Required for a Complete Application

The Procedures identify additional information that may also be required by the permitting authority on a caseby-case basis before an application will be considered complete. This is information that is not listed in California Code of Regulations title 23, section 3856 "Contents of a Complete Application," but that Water Board experience has demonstrated is critical information, without which a final Order cannot be issued. The additional information is required on a case-by case basis because the information may not be applicable to all situations. For example, supplemental wet season delineation would not be required if the initial delineation was conducted during the wet season, or if the permitting agency determined that the dry season delineation was sufficient to preclude the need for supplemental information.

# a. If required by the permitting authority on a case-by-case basis, supplemental field data from the wet season to substantiate dry season delineations, as is consistent with the 1987 Manual and Supplements.

For areas where wetland indicators are especially difficult to resolve, or where the delineations are potentially contentious, supplemental field data may be needed to confirm, or deny, dry season delineations. Note that this is also a recommended procedure for "difficult situations" as described in the Corps' delineation supplements for California (Corps 2008).

b. If compensatory mitigation is required by the permitting authority, on a case-by-case basis, a draft compensatory mitigation plan developed using a watershed approach containing the items listed below. Compensatory mitigation plans are not required for Ecological Restoration and Enhancement Projects. For permittees who intend to fulfill their compensatory mitigation obligations by securing credits from approved mitigation banks or in-lieu fee programs, their mitigation plans need include only items i, ii, and iii, as described below, as well as information required in the State Supplemental Dredge or Fill Guidelines, section 230.94 (c)(5) and (c)(6), and the name of the specific mitigation bank or in-lieu fee program to be used. Draft compensatory mitigation plans shall comport with the State Supplemental Dredge or Fill Guidelines, Subpart J, and include the items listed below.

Subpart J of the State Guidelines, Compensatory Mitigation for Loss of Aquatic Resources, defines compensatory mitigation as follows: the restoration (re-establishment or rehabilitation), establishment (creation), enhancement, and/or in certain circumstances preservation of aquatic resources, for the purposes of off-setting unavoidable adverse impacts which remain after all appropriate and practicable avoidance and minimization has been achieved.

Compensatory mitigation projects that are certified separately from the project's discharge of dredged or fill material, and if they do not meet the terms and conditions of a General Order, are required to follow sections IV.A and IV.B of the Procedures. However, in most cases, it is expected that standalone compensatory mitigation projects would be able to demonstrate that the project satisfies the requirements in IV.B.1 without much difficulty. For example, avoidance and minimization requirements may focus primarily on wetland functions or beneficial uses, recognizing that complete avoidance may not be possible for water dependent mitigation projects.

Projects that qualify as EREPs are exempt from compensatory mitigation and alternatives analyses requirements. Because these projects are planned in accordance with wetland development grants with natural resource agencies or state/federal agencies that are statutorily tasked with resource protection, the Water Boards will defer to the agency's determination of what constitutes appropriate mitigation and alternatives analyses.

## *i.* A watershed profile for the project evaluation area for both the proposed dredge or fill project and the proposed compensatory mitigation project.

A complete definition of a watershed profile can be found in section V of the Procedures and section 6.9, below. The scope and the detail of a watershed profile should be commensurate magnitude of impact associated with the proposed project. Sources for information needed for a watershed profile could include online searches, maps, watershed plans, and field work. Much of this information could be obtained from a watershed plan, if one is available.

# ii. An assessment of the overall condition of aquatic resources proposed to receive a discharge of dredged or fill material and their likely stressors, using an assessment method approved by the permitting authority.

When a project includes unavoidable impacts to waters requiring mitigation, the permitting authority will require an assessment of the overall condition of those waters using an assessment method approved by the Water Boards. CRAM is one such assessment method that is likely appropriate for assessing overall condition because it has been peer reviewed and has been used to assess various wetland types common in California. CRAM has been proven to be cost effective and scientifically defensible when used for monitoring ecological conditions and assessing the performance of compensatory mitigation projects and is widely used in California for these purposes.

CRAM is a component of the Wetland and Riparian Area Monitoring Plan (WRAMP)<sup>65</sup> endorsed by the California Water Quality Monitoring Council. CRAM is a Level 2 assessment method within the U.S. EPA's 3 Level framework for wetland monitoring where Level 1 includes mapping information and Level 3 consists of intensive quantitative data collected to validate Level 1 and Level 2 assessments. In approving assessment methods, the Water Boards will cooperate in achieving goals of the California Water Quality Monitoring Council (Monitoring Council) in the collection and reporting of water quality data and information pursuant to Water Code section 13181. This includes implementing guidance, methods, and plans endorsed or directed by the Monitoring Council for monitoring and assessment of aquatic resources.

<sup>&</sup>lt;sup>65</sup> WRAMP is a plan for comprehensive monitoring and assessment of aquatic resources using a watershed or landscape context. WRAMP, like U.S.EPA's three-tier monitoring and assessment framework, includes three levels of assessment and analysis, and provides the framework for making these three levels of assessment work together in the analysis of the overall condition and viability of aquatic resources within a watershed. See <a href="http://www.mywaterguality.ca.gov/monitoring\_council/wetland\_workgroup/#frame">http://www.mywaterguality.ca.gov/monitoring\_council/wetland\_workgroup/#frame</a> for more information

iii. A description of how the project impacts and compensatory mitigation would not cause a net loss of the overall abundance, diversity, and condition of aquatic resources, based on the watershed profile. If the compensatory mitigation is located in the same watershed as the project, no net loss will be determined on a watershed basis. If the compensatory mitigation and project impacts are located in multiple watersheds, no net loss will be determined considering all affected watersheds collectively. The level of detail in the plan shall be sufficient to accurately evaluate whether compensatory mitigation offsets the adverse impacts attributed to a project.

The purpose of this information is to provide sufficient information to evaluate direct, secondary, and cumulative impacts of a proposed project on aquatic resources in the project evaluation area and to determine if the compensatory mitigation alternatives adequately compensate for these impacts within the evaluation area. This analysis ensures that a watershed approach is being taken in developing a compensatory mitigation plan. A watershed approach is an analytical process for evaluating the environmental effects of a proposed project and promotes decisions that support the sustainability or improvement of aquatic resources in the watershed.

## *iv.* Preliminary information about ecological performance standards, monitoring, and long-term protection and management, as described in the State Supplemental Dredge or Fill Guidelines.

If proposed compensatory mitigation is permittee responsible, the draft compensatory mitigation plan should include information about how ecological-based performance standards will be used to determine when and how the proposed compensatory mitigation project will achieve its objectives. The plan should include parameters to be monitored throughout the monitoring period to determine if the compensatory mitigation project is on track to meet performance standards. Long-term protection and management strategies are needed to determine how the compensatory mitigation project will be managed after performance standards have been achieved and to ensure the long-term sustainability of the resource. More information on this item can be found in Appendix A: State Supplemental Dredge or Fill Guidelines, Subpart J- Compensatory Mitigation for Losses of Aquatic Resources, section 230.94: Planning and Documentation.

#### v. A timetable for implementing the compensatory mitigation plan.

A timetable for implementation of permittee-responsible mitigation includes time frames for all planned project activities, including performance monitoring.

# vi. If the compensatory mitigation plan includes buffers, design criteria and monitoring requirements for those buffers.

Buffers to an aquatic resource could be required as part of compensatory mitigation. Buffers are important to ensure the long-term viability of aquatic resources, and provide habitat corridors necessary for the full ecological services of the aquatic resources. If buffers are an element of required compensatory mitigation, design criteria information, including boundaries and other pertinent ecological information, as well as monitoring to ensure the success of buffer areas will be needed.

vii. If the compensatory mitigation involves restoration or establishment as the form of mitigation, applicants shall notify, as applicable, state and federal land management agencies, airport land use commission, fire control districts, flood control districts, local mosquito-vector control district(s), and any other interested local entities prior to initial site selection. These entities should be notified as early as possible during the initial compensatory mitigation project design stage.

Coordination with local, state, and federal agencies (e.g., airport land use commissions and local mosquitovector control districts) will help ensure the consideration public health and safety issues when designing the mitigation project. Collaboration with these agencies early on in the planning process can be beneficial to both the applicant and the agencies by identifying potential compensatory mitigation locations early on.

# viii. If required by the permitting authority, an assessment of reasonably foreseeable impacts to the compensatory mitigation associated with climate change, and any measures to avoid or minimize those potential impacts.

Climate change should be taken into consideration when planning compensatory mitigation. Project proponents should take into consideration potential impacts on the project's viability and success. A climate change analysis should address how climate change may impact the hydrology of the site, e.g., changes in magnitude, duration and intensity of water movement through the site, and how those climate change effects are addressed to ensure the viability of the compensatory mitigation. For instance, a compensatory mitigation project that is subject to sea level rise should consider the need for transition zones that allow for successful succession of wetlands to ensure long term viability.

c. If required by the permitting authority on a case-by-case basis, if the project activities include in-water work or water diversions, a proposed water quality monitoring plan to monitor compliance with water quality objectives of the applicable water quality control plan. At a minimum, the plan should include type and frequency of sampling for each applicable parameter.

In-water work and water diversions could result in water quality impairments. An applicant may need to demonstrate that a plan to monitor water quality to ensure that objectives such as turbidity, oil and grease, pH, and dissolved oxygen are not exceeded during project activities.

d. In all cases where temporary impacts are proposed, a draft restoration plan that outlines design, implementation, assessment, and maintenance for restoring areas of temporary impact to pre-project conditions. The design components shall include the objectives of the restoration plan; grading plan of disturbed areas to pre-project contours; a planting palette with plant species native to the area; seed collection locations; and an invasive species management plan. The implementation component shall include all proposed actions to implement the plan (e.g., re-contouring, initial planting, site stabilization, removal of temporary structures) and a schedule for completing those actions. The maintenance and assessment components shall include a description of performance standards used to evaluate attainment of objectives; the timeframe for determining attainment of performance standards; and maintenance requirements (e.g., watering, weeding, replanting and invasive species control). If temporary impacts are proposed to be restored through passive restoration, the draft restoration plan shall include an explanation of how passive restoration will restore the area to pre-project conditions, assessment components, and an estimated date for expected restoration. The level of detail in the restoration plan shall be sufficient to accurately evaluate whether the restoration addresses the adverse temporary impacts attributed to a project. The applicant shall submit a final restoration plan that describes the restoration of all temporarily disturbed areas to pre-project conditions, consistent with section IV.B.4.

For Ecological Restoration and Enhancement Projects, a restoration plan for temporary impacts provided as part of the binding stream or wetland enhancement or restoration agreement or wetland establishment agreement may satisfy this requirement.

Temporary impacts are impacts that can temporarily cause a physical loss and/or degradation of an aquatic resource. Temporary impacts can include areas such as temporary material staging areas, parking lots, or access roads. For an impact to be considered temporary, it needs to be restored to pre-project conditions. To ensure that these areas are successfully restored to pre-project condition a draft restoration plan is required in order to deem an application complete. Water Board staff will review the draft plan that is submitted and will require that a final plan is submitted before issuing an Order for the proposed project, or prior to initiation of temporary impacts, consistent with section IV.B.4 of the Procedures. The extent and level of detail in a draft restoration plan should be commensurate with the size and the scope of the proposed temporary impacts. If an applicant is unsure about the level of detail that will be sufficient for a restoration plan, they should contact the Water Boards for pre-application consultation. For Ecological Restoration and Enhancement Projects, note that "restoration plan" refers to the restoration of temporary impacts such as staging areas and access roads, not a plan covering all restoration activities.

e. For all Ecological Restoration and Enhancement Projects, a draft assessment plan including the following: project objectives; description of performance standards used to evaluate attainment of objectives; protocols for condition assessment; the timeframe and responsible party for performing condition assessment; and assessment schedule. A draft assessment plan shall provide for at least one assessment of the overall condition of aquatic resources and their likely stressors, using an appropriate assessment method approved by the permitting authority, prior to restoration and/or enhancement and two years following restoration and/or enhancement to determine success of the restoration and/or enhancement. An assessment plan approved by a federal or state agency, or a local agency with the primary function of managing land or water for wetland habitat purposes in accordance with a binding stream or wetland enhancement agreement, restoration agreement, or establishment agreement, will satisfy these requirements. An assessment plan approved by a non-governmental conservation organization or a state or federal agency that is statutorily tasked with natural resource management may satisfy some or all of these requirements

A draft assessment plan is required for Ecological Restoration and Enhancement Projects. Generally, binding agreements are prepared when project proponents are applying for grant funding for the project. To the extent

possible, applicants are encouraged to use the information provided for grant application, or required by the binding agreement, to meet the requirements of these Procedures. However, plans approved by non-governmental conservation organizations, or state or federal agencies statutorily tasked with natural resource management, may need to be supplemented to ensure that the project would comply with state water quality standards. The extent and level of detail in the plan should be commensurate with the size and the scope of the proposed temporary impacts. If an applicant is unsure about the level of detail that will be sufficient for an assessment plan, they should contact the Water Boards for pre-application consultation.

In addition, a minimum of one condition assessment (using a condition assessment method subject to the approval of the Water Boards) before and one after restoration activities take place is needed to measure and document the success of the project. CRAM is an example of a method that the Water Boards would approve in such situations.

### 6.8 Water Boards' Review and Approval for Applications for Individual Orders

This section reviews the criteria and requirements under the Procedures associated with approving an application submitted to the Water Boards for the discharge of dredged or fill material to waters of the state, including wetlands.

### **Application Approval Criteria**

The Procedures specify environmental criteria that would be used in evaluating applications. These criteria are consistent with State Water Board Resolution 68-16, "Statement of Policy with Respect to Maintaining High Quality of Waters in California," all discharges of waste would be regulated by the Water Boards to achieve the highest quality consistent with the maximum benefit to the people of the state.

The following four environmental criteria, which are set forth in section IV.B, are the prerequisites that the Water Boards consider under the Procedures when approving applications for individual Orders.

- 1. The permitting authority will evaluate the potential impacts on the aquatic environment from the proposed project and determine whether the proposed project complies with these Procedures. The permitting authority has discretion to approve a project only if the applicant has demonstrated the following:
  - a. A sequence of actions has been taken to first avoid, then to minimize, and lastly compensate for adverse impacts that cannot be practicably avoided or minimized to waters of the state;
  - b. The potential impacts will not contribute to a net loss of the overall abundance, diversity, and condition of aquatic resources in a watershed (or multiple watersheds when compensatory mitigation is permitted in another watershed as set forth in section IV.B.5(d));

- *c.* The discharge of dredged or fill material will not violate water quality standards and will be consistent with all applicable water quality control plans and policies for water quality control;
- *d.* The discharge of dredged or fill material will not cause or contribute to significant degradation of the waters of the state.

Noncompliance with any of these four requirements would provide the Water Boards with sufficient basis to deny an application. The applicant may be required to submit an alternatives analysis to establish that a sequence of actions have been taken to first avoid, then to minimize adverse impacts to waters of the state, and to ensure that the proposed project is the LEDPA.

2. The permitting authority shall rely on any final aquatic resource report verified by the Corps to determine boundaries of waters of the U.S. For all other wetland area delineations, the permitting authority shall review and approve delineations that are performed using the methods described in section III.

The Water Boards will rely on the Corps' final aquatic resource report to determine boundaries of waters of the U.S. The applicant should consult with the Water Board to determine if any wetland features on the project site would be regulated by the Water Boards as non-federal waters of the state. Water Board staff may request the applicant to delineate aquatic resources that were not delineated in an aquatic resource delineation report verified by the Corps. When wetland areas are present, an applicant must delineate the wetland area using wetland delineation procedures (see section 6.6).

- 3. Alternatives Analysis Review Requirements:
  - a. The purpose of the alternatives analysis is to identify the LEDPA. The permitting authority will be responsible for determining the sufficiency of an alternatives analysis except as described in 3(b) below. In all cases, the alternatives analysis must establish that the proposed project alternative is the LEDPA in light of all potential direct, secondary (indirect), and cumulative impacts on the physical, chemical, and biological elements of the aquatic ecosystem.
  - b. Discharges to Waters of the U.S.

In reviewing and approving the alternatives analysis for discharges of dredged or fill material that impact waters of the U.S., the permitting authority shall defer to the Corps' determinations on the adequacy of the alternatives analysis, or rely on a draft alternatives analysis if no final determination has been made, unless the Executive Officer or Executive Director determines that (1) the permitting authority was not provided an adequate opportunity to collaborate in the development of the alternatives analysis, (2) the alternatives analysis does not adequately address aquatic resource issues identified in writing by the Executive Officer or Executive Director to the Corps during the development of the alternatives analysis, or (3) the proposed project and all of the identified alternatives would not comply with water quality standards.

If the project also includes discharges to waters of the state outside of federal jurisdiction, the permitting authority shall require the applicant to supplement the alternatives analysis to include waters of the state outside of federal jurisdiction unless the applicant has consulted with the permitting authority and the alternatives analysis addresses all issues identified by the permitting authority during the consultation process. If an alternatives analysis is not required by the Corps for discharges of dredged or fill material to waters of the U.S., the permitting authority shall require an alternatives analysis for the entire project in accordance with the State Supplemental Dredge or Fill Guidelines, unless the project is exempt under section IV.A.1(g) above.

The permitting authority shall not apply the presumption set forth in the State Supplemental Dredge or Fill Guidelines, section 230.10(a)(3) to any non-vegetated waters of the U.S. that the Corps does not classify as a special aquatic site (as defined in subpart E of U.S. EPA's section 404(b)(1) Guidelines).

In cases where the Water Boards requires an alternatives analysis, Water Board staff will review and approve an alternative analysis to ensure that practicable alternatives have been considered and adverse impacts have been avoided and minimized to the extent practicable.

In cases where the Corps requires an alternatives analysis, as discussed in Procedures section IV.B.3.b, the Water Boards will defer to the Corps as to the adequacy of the alternatives analysis for waters of the state that are also waters of the U.S., except under certain circumstances. These circumstances are necessary to ensure that both federal and non-federal state waters are adequately protected. Situations where it would be inappropriate to defer to the Corps include the following:

# The Project is covered under an individual Corps permit and includes impacts to both waters of the U.S. and non-federal waters of the state, but the Corps alternatives analysis only considers impacts to waters of the U.S. The following are two examples:

- A project includes replacing two culverts. One culvert crosses a stream channel that is a water of the U.S. The other culvert crosses a headwater swale that is a non-federal water of the state. The Corps' alternatives analysis would only consider alternatives to the culvert located in the water of the U.S., and therefore the Water Boards will require that the alternatives analysis be supplemented to consider alternatives to the other culvert.
- A Corps' alternative analysis proposes relocating a project to avoid impacts to a stream channel that is a Water of the U.S. without considering that the alternative location is an isolated wetland that is a non-federal water of the state. In this case, the Water Boards may require the alternatives analysis be supplemented to consider a location that avoids or minimizes impacts to the isolated waters of the state.

The Executive Officer or Executive Director determines:

- a. The Corps did not provide the permitting authority with an adequate opportunity to collaborate in the development of an alternatives analysis;
- b. The Corps' alternatives analysis does not adequately address issues identified in writing by the Executive Officer or Executive Director to the Corps during the development of the Corps' alternatives analysis; or
- c. The project, and all the identified alternatives, would not comply with water quality standards.

In cases where the Corps requires an alternatives analysis for an individual 404 permit, an applicant must submit the same documentation to the Water Boards that is submitted to the Corps. However, applicants are encouraged to engage the Water Boards early in the alternatives analysis process to increase the likelihood that the Water Boards has an adequate opportunity to collaborate with the Corps on the development of the alternatives. Giving the Water Boards an opportunity to collaborate in the development of an alternatives analysis will help ensure that the LEDPA complies with state water quality standards, which will help avoid application approval delays.

In addition, there may be rare instances when an aquatic resource *does not* meet the definition of a wetland or special aquatic site under the federal Guidelines, but meets the Water Boards' definition of a wetland special aquatic site, creating the potential for conflicting outcomes when applying the rebuttable presumption set forth in State Supplemental Guidelines section 230.10(a)(3). In these rare instances, the Water Boards will not apply the presumption so that the Water Boards and the Corps will not identify different LEDPAs due to differences in wetland definitions.

4. Prior to or concurrent with issuance of the Order, the permitting authority will approve the final restoration plan for temporary impacts. Generally, the permitting authority will approve the final restoration plan when it issues the Order. The permitting authority may approve the final restoration plan after it issues the Order. In such cases the permitting authority shall include as a condition of the Order that the applicant receive approval of the final restoration plan prior to initiating the temporary impacts and shall specify a process for approving the final restoration plan.

If an applicant has proposed to temporarily impact waters of the state, a restoration plan to return those waters to pre-project conditions is required as part of a complete application, and the Water Boards will incorporate the approved restoration plan as part of the final Order. Where the Water Board approves a final restoration plan after it issues an Order, consistent with section IV.B.4 of the Procedures, the approval must occur prior to the initiation of temporary impacts.

#### 5. Compensatory Mitigation

The Procedures require that the Water Boards consider the following items when determining compensatory mitigation requirements and the sufficiency of a draft compensatory mitigation plan. In general, the Procedures adopt criteria used by the Corps in the federal Guidelines for making compensatory mitigation determinations.

a. Compensatory mitigation, in accordance with the State Supplemental Dredge or Fill Guidelines, Subpart J, may be required to ensure that an activity complies with these Procedures. Consistent with section 230.93(a)(2) of the State Supplemental Guidelines, subject to the permitting authority's approval, compensatory mitigation may be performed using methods of restoration, enhancement, establishment, and in certain circumstances preservation. Restoration should generally be the first option considered because the likelihood of success is greater and the impacts to potentially ecologically important uplands are reduced compared to establishment, and the potential gains in terms of aquatic resource functions are greater, compared to enhancement and preservation.

Subpart J of the State Guidelines, Compensatory Mitigation for Losses of Aquatic Resources, defines Compensatory mitigation as follows: the restoration (re-establishment or rehabilitation), establishment (creation), enhancement, and/or in certain circumstances preservation of aquatic resources for the purposes of offsetting unavoidable adverse impacts which remain after all appropriate and practicable avoidance and minimization has been achieved.

b. Where feasible, the permitting authority will consult and coordinate with any other public agencies that have concurrent mitigation requirements in order to achieve multiple environmental benefits with a single mitigation project, thereby reducing the cost of compliance to the applicant.

In some cases, an applicant may need to comply with compensatory mitigation requirements from a number of different agencies. Compensatory mitigation required by the Waters Boards and Corps compensate for impacts to waters of the state and/or waters of the U.S. Compensatory mitigation required by the California Department of Fish and Wildlife or the U.S. Fish and Wildlife Service compensate for potential impacts to threatened or endangered species and critical habitat for those species. In some cases, when threatened or endangered species are known to be present in aquatic resources, compensatory mitigation requirements could overlap. In these instances, the Water Boards would facilitate interagency collaboration to align compensatory mitigation requirements with other agencies, if possible.

c. <u>Amount:</u> The amount of compensatory mitigation will be determined on a project-by-project basis in accordance with the State Supplemental Dredge or Fill Guidelines, section 230.93(f). The permitting authority may take into account recent anthropogenic degradation to the aquatic resource and the potential and existing functions and conditions of the aquatic resource. The permitting authority may reduce the amount of compensatory mitigation if buffer areas adjacent to the compensatory mitigation are also required to be maintained as

# part of the compensatory mitigation management plan. The amount of compensatory mitigation required by the permitting authority will vary depending on which of the following strategies the applicant uses to locate the mitigation site within a watershed.

The amount of compensatory mitigation required by the Water Boards would be the amount necessary to compensate for aquatic resource losses that is sufficient in replacing the full range of aquatic resources and/or functions of the aquatic resource. Functions are the physical, chemical, and biological processes that occur in ecosystems. In general, compensatory mitigation projects that are fully established prior to the adverse impacts to aquatic resource(s) will require a lower amount of compensatory mitigation because there will be no temporal losses in aquatic functions and greater certainty in the success of the compensatory mitigation project. Similarly, compensatory mitigation projects that are implemented prior to or concurrent with the adverse impacts to aquatic resource(s) will generally require a lower amount of compensatory mitigation because temporal losses in aquatic functions will be lower and certainty in the success in the compensatory mitigation project will be greater. In addition, compensatory mitigation projects that take a relatively long time to develop a full range of functions will require a greater amount of compensatory mitigation to account for temporal losses in aquatic functions.

The ability to adjust the required mitigation ratio to account for recent anthropogenic degradation of an aquatic resource creates a disincentive for an applicant to intentionally degrade an aquatic resource in advance of a project so that less compensatory mitigation would be required. When recent anthropogenic degradation occurs that is wholly independent of the project applicant's activity, a higher mitigation ratio would likely not be appropriate.

In-kind mitigation is preferred and will generally require a lower amount of compensatory mitigation because it provides greater assurance that the full range of lost aquatic resource(s) and/or functions will be replaced. Locational factors, such as proximity to the impact site, hydrological conditions, soil characteristics, adjacent land uses, and biological conditions, will affect the level of certainty that a compensatory mitigation project will replace lost acres, functions, and services (i.e., likelihood of success).

Compensatory mitigation projects with a high likelihood for success will generally require a lower amount of compensatory mitigation because a high likelihood of success will ensure no overall net loss and achieve a long-term net gain in the aquatic resource acres, functions and services. For instance, mitigation projects located in close proximity and within the same watershed as the impacted aquatic resources will generally require a lower amount of mitigation. Lastly, impacts to aquatic resources with potentially medium to high level of aquatic functions will require a greater amount of compensatory mitigation.

Compensatory mitigation projects that include buffers will generally require a lower amount of compensatory mitigation because risk and failure will be lower when buffers are provided. The Procedures allow for buffer areas to be included as a component of compensatory mitigation, to ensure the ecological sustainability of a compensatory mitigation site, when necessary. Buffers are important to ensuring the long-term viability of aquatic resources and may provide habitat and wildlife corridors that improve the ecological functioning of an

aquatic resource. For buffer areas to be considered as a component of compensatory mitigation, buffer areas need to be maintained and protected in long-term management plans.

In addition to condition assessments and buffer area components, the Water Boards will take into consideration the application of the watershed approach. As a component of a draft compensatory mitigation plan, an applicant must submit a watershed profile which contains data on the abundance, diversity and condition of aquatic resources in a project evaluation area sufficient to provide information to evaluate direct, secondary (indirect), and cumulative impacts of a project and compensatory mitigation alternatives on sustaining and enhancing the aquatic resources in the watershed. The Water Boards will take into consideration the following two strategies when determining compensatory mitigation amounts based on the applicant submittal of a watershed profile.

<u>Strategy 1:</u> Applicant locates compensatory mitigation using a watershed approach based on a watershed profile developed from a watershed plan that: (1) has been approved for use by the permitting authority and analyzed in an environmental document, (2) includes monitoring provisions, and (3) includes guidance on compensatory mitigation opportunities.

<u>Strategy 2:</u> Applicant locates compensatory mitigation using a watershed approach based on a watershed profile developed for a project evaluation area, and demonstrates that the mitigation project will contribute to the sustainability of watershed functions and the overall health of the watershed area's aquatic resources.

Generally, the amount of compensatory mitigation required under Strategy 1 will be less than the amount of compensatory mitigation required under Strategy 2 since the level of certainty that a compensatory mitigation project will meet its performance standards increases if the compensatory mitigation project complies with a watershed plan as described above. Certainty increases when there is a corresponding increase in understanding of watershed conditions, which is increased when using a watershed plan as described above to determine compensatory mitigation requirements. A minimum of one-to-one mitigation ratio, measured as area or length, is required to compensate for wetland or stream losses whenever compensatory mitigation is required. Subject to the permitting authority's approval, the ratio may be satisfied using any of the methods identified in section IV.V.5(a). A higher overall mitigation ratio shall be used where necessary to ensure replacement of lost aquatic resource functions, as described in the State Supplemental Dredge or Fill Guidelines, section 230.93(f). Where temporary impacts will be restored to pre-project conditions, the permitting authority may require compensatory mitigation for temporal loss from the temporary impacts.

The Water Boards aim to sustain and enhance the quality and quantity of aquatic resources within watersheds by applying the watershed approach to strategically select compensatory mitigation sites. As stated above, by relying on a Water Board approved watershed plan, compensatory mitigation quantities for the applicant could be reduced due to a higher level of certainty that the compensatory mitigation project would improve the overall health of the watershed. The minimum mitigation ratio of one-to-one for wetland or stream losses establishes the baseline ratio which can then be increased based on such factors mentioned above (e.g., risk, type, method, and location of compensatory mitigation). Given the uncertainties associated with mitigation (as described in section 5.2 Impact of Compensatory Mitigation), there is a relatively heavy burden on applicants to clearly demonstrate that a minimum mitigation of one-to-one would compensate for the proposed impacts. Examples of factors that individually, or in combination with other factors, may lead to consideration of a minimum of one-to-one mitigation ratio by the Water Boards, include:

- Where compensatory mitigation includes maintenance and long-term management of substantial buffers to protect the mitigation as part of the mitigation plan, because those buffers are not included in the calculation of the ratio.
- Where compensatory mitigation includes multiple benefits, such as addressing climate change, sea level rise, or similar issues, as long as those issues are not related to project impacts.
- Where compensatory mitigation is part of a watershed plan and is evaluated in conjunction with other nearby mitigation projects in the watershed plan, has additional cumulative watershed benefits.

The Water Boards intend to implement standardized procedures to determine compensatory mitigation ratios which are open and transparent to the applicant. It will be consistent with the procedures developed by the South Pacific Division of the Corps for determining and documenting mitigation ratios (Regulatory Program Standard Operating Procedures for Determination of Mitigation Ratios<sup>66</sup>), but will also include consideration of the additional factors discussed above. In the Corps procedures, the following factors are evaluated using a "checklist" approach to adjust the mitigation ratio:

- Quantitative or qualitative impact-mitigation comparison The mitigation ratio is adjusted based on the degree of gain in aquatic resource function and condition. A comparison of the sites is made quantitatively based on field scores from an approved function/condition assessment method, or qualitatively by assessing the functional loss at the impact site verses expected functional gain at the mitigation site.
- Mitigation site location Generally, a lower ratio is prescribed when mitigation is located within the same watershed as the impacted aquatic resource since to would replace the permanent loss of aquatic resource functions and beneficial uses. An increase in the mitigation ratio would be justified if the mitigation was located outside of the watershed to account for permanently removing the aquatic resource unless it is determined that the proposed mitigation is ecologically preferable.

<sup>&</sup>lt;sup>66</sup> Special Public Notice: "Standard Operating Procedure for Determination of Mitigation Ratios" U.S. Army Corps of Engineers, South Pacific Division, February 20, 2012

- Net loss of aquatic resource surface area The mitigation ratio is adjusted based on the compensatory mitigation method since compensatory mitigation in the form of establishment (creation) or re-establishment results in a gain of area and a gain in function; compensatory mitigation in the form of rehabilitation or enhancement results in a gain of function only; mitigation in the form of preservation results in neither a gain of area or a gain in function. Thus, the latter method of compensatory mitigation would require the highest increase in the mitigation ratio, while the first method would result in the least increase.
- Type conversion Out-of-kind mitigation is compensatory mitigation that replaces a resource that is
  structurally and functionally different from the impacted aquatic resource. For out-of-kind mitigation
  generally a higher mitigation ratio is prescribed unless the mitigation is ecologically preferable based on
  aquatic resource needs in the greater ecoregion.
- Risk and uncertainty The ratio are adjusted to reflect the uncertainty mitigation success. Factors considered include, but are not limited to, whether the mitigation is permittee responsible, difficulty of replacement (e.g., vernal pools, streams) modified hydrology or artificial hydrology, supporting structures requiring long-term maintenance (e.g., bank stabilization, outfalls), planned vegetation maintenance, and absence of a long-term preservation mechanism.
- Temporal loss Temporal loss describes the time lag between the loss of aquatic resource functions caused by permanent or temporary impacts and the timing of the replacement of aquatic resource functions at the compensatory mitigation site. If temporal loss is expected, a higher mitigation ratio is prescribed. If compensatory mitigation is established before a proposed impact, such as at a mitigation bank, temporal loss would not be considered.

Where temporary impacts will be restored to pre-project conditions, the permitting authority may require compensatory mitigation for temporal loss due to delayed restoration of temporarily impacted areas. In addition, the minimum one-to-one mitigation ratio for wetland or stream losses is not applicable to compensatory mitigation required for temporal loss. In other words, the permitting authority may approve compensatory mitigation to mitigate for temporal loss at a less than one-to-one ratio. Also see section 6.7 above.

d. <u>Type and Location</u>: The permitting authority will evaluate the applicant's proposed mitigation type and location based on the applicant's use of a watershed approach based on a watershed profile. The permitting authority will determine the appropriate type and location of compensatory mitigation based on watershed conditions, impact size, location and spacing, aquatic resource values, relevant watershed plans and other considerations.

In general, the required compensatory mitigation should be located within the same watershed as the impact site, but the permitting authority may approve compensatory mitigation in a different watershed. For example, if a proposed project may affect more than one watershed, then the permitting authority may determine that locating all required project

## mitigation in one area is ecologically preferable to requiring mitigation within each watershed.

The Procedures would require that the Water Boards determine that the compensatory mitigation type and location is the most environmentally-preferable by applying the watershed approach to the extent appropriate and practicable. The Procedures provide that the Water Boards may approve all required compensatory mitigation in one area within the larger region if the proposed project impacts more than one watershed while taking into consideration watershed conditions, impact size, location and spacing, aquatic resource values, watershed plans and other considerations. Compensatory mitigation should be located where it is most likely to successfully replace the lost functions and services of the impact site, taking into account the watershed profile.

As described in the State Guidelines, the following compensatory mitigation types would be considered: 1) mitigation banks, 2) In-Lieu fee programs, and 3) permittee responsible. The State Guidelines further provide for a preference hierarchy, with the highest preference given to mitigation banks, and then in-lieu fee programs; permittee-responsible under a watershed approach; permittee-responsible through on-site and in-kind mitigation; and lastly, permittee-responsible off-site and/or out-of-kind. This is considered a "soft preference" because any mitigation type may override the preferred type if that mitigation type will result in greater benefits to the condition of aquatic resources in the watershed.

e. <u>Final Compensatory Mitigation Plan</u>: The permitting authority will review and approve the final compensatory mitigation plan submitted by the applicant to ensure mitigation comports with the State Supplemental Dredge or Fill Guidelines, Water Code requirements, applicable water quality standards, and other appropriate requirements of state law. The level of detail in the final plan shall be sufficient to accurately evaluate whether compensatory mitigation offsets the adverse impacts attributed to a project considering the overall size and scope of impact. The compensatory mitigation plan shall be sufficient to provide the permitting authority with a reasonable assurance that replacement of the full range of lost aquatic resource(s) and/or functions will be provided in perpetuity.

Generally, the permitting authority will approve the final compensatory mitigation plan when it issues the Order. Where compliant with CEQA, the permitting authority may approve the final compensatory mitigation plan after it issues the Order. In such cases the permitting authority shall include as a condition of the Order that the applicant receive approval of the final mitigation plan prior to discharging dredged or fill material to waters of the state and shall specify a process for approving the final mitigation plan.

As part of a complete application, the applicant would have already submitted a draft compensatory mitigation plan. Water Board staff will review the draft mitigation plan to ensure all components have been addressed and finalized, including the amount, type, and location of compensatory mitigation. A final compensatory mitigation plan will be adopted as part of the final Order issued by the Water Boards.

Where compliant with CEQA, the permitting authority may approve the final compensatory mitigation plan after it issues the Order. In such cases, the permitting authority will include as a condition of the Order that the applicant receive approval of the final mitigation plan prior to discharging dredged or fill material to waters of the state and shall specify a process for approving the final mitigation plan.

f. <u>Financial Security:</u> Where deemed necessary by the permitting authority, provision of a financial security (e.g., letter of credit or performance bond) shall be a condition of the Order. In this case, the permitting authority will approve the financial security to ensure compliance with compensatory mitigation plan requirements. The financial security shall be in a form consistent with the California Constitution and state law.

In some cases, the Water Boards may require the applicant provide financial security to ensure a high level of confidence that the compensatory mitigation project will be completed, successfully. Financial assurances could be provided in the form of a letter of credit, a performance bond, escrow accounts, or casualty insurance.

g. <u>Term of Mitigation Obligation</u>: The permitting authority may specify in the Order the conditions that must be met in order for the permitting authority to release the permittee from the mitigation obligation, including compensatory mitigation performance standards and long-term management funding obligations.

The Water Boards may include conditions in an Order that would release the permittee from any further compensatory mitigation obligations. A release may be considered by the Water Boards after a real-estate instrument is in place to protect the site in perpetuity, all performance standards agreed to in the compensatory mitigation plan have been met, and an endowment fund has been provided to ensure the long-term management and protection of the aquatic resource site in perpetuity. If site-specific environmental factors are present that may jeopardize the condition of the mitigation site, then these concerns must be addressed in the compensatory mitigation plan prior to releasing the permittee from the mitigation obligation.

6. The permitting authority shall provide public notice in accordance with Water Code section 13167.5 for waste discharge requirements. The permitting authority shall provide public notice of an application for water quality certification in accordance with California Code of Regulations, title 23, section 3858. If the permitting authority receives comments on the application or there is substantial public interest in the project, the permitting authority shall also provide public notice of the draft Order, or draft amendment of the Order, unless circumstances warrant otherwise.

Water Code section 13167.5 requires that a draft WDR is made available to the public for a 30-day comment and review period before the draft Order is taken in front of the Board for adoption. The California Code of Regulations, title 23, section 3858 requires that applications for 401 certifications are made available to the public for a 21-day public review and comment period.

7. The permitting authority will review and approve the final monitoring and reporting requirements for all projects. Monitoring and reporting may be required to demonstrate compliance with the terms of the Order.

Monitoring and reporting requirements will be included in Orders to ensure that dischargers are complying with conditions set forth on an approved Order. In addition, monitoring and reporting allows the Water board to track the status of project requirements that could take a number of years to complete.

# 6.9 General Orders

General orders are designed to regulate activities that are similar in nature and have minimal impacts to aquatic resources. General orders serve to streamline application procedures for the applicant and to reduce staff workload for the Water Boards. For dredge or fill projects, the Water Boards have issued certifications for a number of Corps general permits. Examples include certifications for regional general permits, emergency projects, and a subset of Nationwide Permits that the State Water Board determined are exempt from review under CEQA.

Discharges of dredged or fill material to waters of the state that are regulated under a general order are not subject to the requirements set forth in sections IV.A and IV.B of the Procedures.

Applicants that wish to enroll under a general order would follow current practice and follow the directions specified in the general order for obtaining coverage and abide by conditions outlined in that specific general order.

# 6.10 Activities and Areas Excluded from the Application Procedures for Regulation of Discharges of Dredged or Fill Material to Waters of the State

Section IV.D of the Procedures generally excludes certain areas and activities from the application procedures in order to better align the Water Boards' dredge or fill program with the federal CWA section 404 program. In addition, Section IV.D. includes an exclusion for certain operation and maintenance activities that may be more appropriately regulated through other processes. It is important to note that these activities and areas, although exempt from these application procedures, are not exempt from other Water Board regulatory authorities. Therefore, discharges into waters of the state within these areas or through these activities may be regulated under other Water Board policies, plans, or Orders.

- 1. Activities excluded from application procedures in sections IV.A and IV.B:
  - a. Activities that are exempt under CWA section 404(f) (33 USC § 1344(f)). The permitting authority shall use 33 CFR 323.4 (1986) and 40 CFR 232.3 (1988) to determine whether certain activities are exempt under CWA section 404(f). These regulations are hereby incorporated by reference and shall apply to all waters of the state. Consistent with CWA section 404(f)(2) and 40 CFR section 232.3, any discharge of dredged or fill material to a water of the state incidental to any of these activities is not exempt under CWA section 404(f) and shall be subject to the application procedures set forth in sections IV.A and IV.B, if (1) the purpose of the activity is bringing a water of the state into a use to which it was not previously subject,

# where the flow or circulation of water of the state may be impaired or the reach of such waters be reduced, or (2) the discharge contains any toxic pollutant listed in CWA section 307.

Certain activities described in CWA section 404(f) are exempted from the Corps' permit requirements under CWA section 404. These same activities would be exempt from the application submittal, review and approval process set forth in the Procedures. Examples of activities include, but are not limited to, normal farming, ranching and silviculture activities; constructing and maintaining stock or farm ponds and irrigation ditches; constructing or maintaining farm, forest, or mining roads; maintaining or reconstructing structures that are currently serviceable; and constructing temporary sedimentation basins for construction. Section IV.D.1.a includes the federal regulations that will be used when determining whether certain activities are excluded from the application procedures.

#### b. Suction dredge mining activities for mineral recovery regulated under CWA section 402.

Suction dredge mining activities for mineral recovery regulated under section 402 of the CWA would be exempt from the application procedures.

- c. Routine and emergency operation and maintenance activities conducted by public agencies, water utilities, or special districts that result in discharge of dredged or fill material to artificial existing waters of the state:
  - *i.* currently used and maintained primarily for one or more of the purposes listed in section II.3.d. (*ii*), (*iv*), or (*xi*); or
  - *ii. for the purpose of preserving the line, grade, volumetric or flow capacity within the existing footprint of a flood control or stormwater conveyance facility.*

This exclusion does not relieve public agencies, water utilities or special districts of their obligation to submit an application for a water quality certification consistent with California Code of Regulations, title 23, section 3856 or waste discharge requirements consistent with Water Code section 13260, whichever is applicable, to the permitting authority for these activities; or their responsibility to avoid and minimize adverse impacts to aquatic resources and beneficial uses from these activities. The permitting authority has full discretion to determine whether an activity described above qualifies for this exclusion based on the application submitted and other relevant information. If the permitting authority and discretion under the Porter-Cologne Water Quality Control Act to determine how to regulate the discharge of dredged or fill material. Where a permitting authority has already determined it appropriate to regulate these types of activities. This exclusion does not apply to the discharge of dredged or fill material to a water of the state approved by an agency as compensatory mitigation.

d. Routine operation and maintenance activities that result in discharge of dredged or fill material to artificially-created waters currently used and maintained primarily for one or more of the purposes listed in section II. 3.d. (i), (ii), (iii), (vi), (vii), (x), or (xi). This exclusion does not apply to the discharge of dredged or fill material to (a) a water of the U.S., (b) a water specifically identified in a water quality control plan, (c) a water created by modification of a water of the state, or (d) a water approved by an agency as compensatory mitigation.

Routine emergency operation and maintenance activities that result in a discharge of dredged or fill material to artificial waters of the state currently used and maintained primarily for one or more of the listed purposes are excluded from the Procedures. The exclusion does not apply to the discharge of dredged or fill material to a water of the state approved by an agency as compensatory mitigation. Note that this exclusion would not prevent the Water Boards from regulating routine operation and maintenance activities when an artificial feature is initial created.

- 2. Areas excluded from application procedures in sections IV.A and IV.B:
  - a. Wetland areas that qualify as prior converted cropland (PCC), and has not been abandoned due to five consecutive years of non-agricultural purposes, within the meaning of 33 CFR section 328.3(b)(2). The applicant may establish that the area is PCC by providing relevant documentary evidence that the area qualifies as PCC and has not been abandoned due to five consecutive years of non-use for agricultural purposes, or by providing a current PCC certification by the Natural Resources Conservation Service, the Corps, or the U.S. EPA to the permitting authority.
  - b. This exclusion does not apply to discharges of dredged or fill material that convert the wetland areas to a non-agricultural use.
  - c. Wetlands that meet all of the following criteria:
    - *i.* Are, or have been, in rice cultivation (including wild rice) within the last five years April 2, 2019:
    - *ii.* Have not been abandoned due to five consecutive years of non-use in rice production; and,
    - *iii.* are not being converted to a non-agricultural use.

# The exclusions in section IV.D.2 do not apply to discharges of dredged or fill material that convert wetland areas to a non-agricultural use.

A PCC is an area that was cleared, drained, or otherwise manipulated for cropland use prior to December 23, 1985. PCC is not considered "waters of the United States" for purposes of the CWA, and accordingly are not regulated under CWA section 404. The application procedures set forth in sections IV.A and IV.B do not apply to areas that qualify as PCC. Applicants may provide a certification that the land is PCC from the Natural Resources Conservation District, the Corps, or the U.S. EPA, which are the three federal agencies that make PCC determinations. Where the applicant does not have a certification, the applicant may also provide other documentary evidence that the area qualifies as PCC. However, if the wetland area in the PCC changes to a non-agricultural use, the PCC exclusion will no longer apply. In this case, the discharge of dredged or fill material to areas exhibiting wetland characteristics would be subject to the Procedures.

For requests for approvals from the Division of Water Rights for activities associated with (1) an appropriation of water subject to Part 2 (commencing with section 1200) of Division 2 of the Water Code, (2) a hydroelectric facility where the proposed activity requires a Federal Energy Regulatory Commission (FERC) license or amendment to a FERC license, or (3) any other diversion of water for beneficial use where

# approval by the Division of Water Rights is required, the Division of Water Rights will inform the applicant whether the application procedures in sections IV.A and IV.B will apply to the application.

Activities associated with an appropriation of water, a hydroelectric facility which requires a Federal Energy Regulatory Commission (FERC) license, or amendment to a FERC license, or any other diversion of water for beneficial use *could* be exempt from the application procedures outlined in the Procedures. The Division of Water Rights retains the discretion to apply the Procedures to projects that fall under its regulatory authority.

# 6.11 **Definitions**

The Procedures contain three sets of definitions: one pertains to the body of the Procedures (section V), and the second (section 230.3) and third (section 230.92) pertain to the State Guidelines. Many of the definitions found in the State Guideline are retained from the federal Guidelines. In addition, if there is a term not defined in the Procedures, but is defined in the Water Code and/or the California Code of Regulations, then the definitions in those regulations would apply to the Procedures. The following are a subset of definitions presented in the main body of the Procedures (section V) that inform the application submittal, review, and approval requirements. For a complete list of definitions, please refer to the sections listed above.

## **Ecological Restoration and Enhancement Project**

An Ecological Restoration and Enhancement Project (EREP) is one that is undertaken voluntarily for the purposes of assisting or controlling the recovery of an aquatic ecosystem that has been degraded, damaged, or destroyed to restore some measure of its natural condition. A project qualifies as an EREP if it is undertaken in accordance with the terms and conditions of a binding stream or wetland enhancement agreement, restoration agreement, or a wetland establishment agreement between the real property interest owner or the entity conducting the habitat restoration or enhancement project and a federal or state resource agency, a local agency with the primary function of managing land or water for wetland habitat purposes, or a non-governmental conservation organization. An EREP may also be undertaken by a state or federal agency that is statutorily tasked with natural resource management.

There are some incentives outlined in the Procedures for projects that qualify as an EREP. They are exempt from an alternatives analysis and compensatory mitigation requirements. This regulatory relief aims to help incentivize the creation of projects that qualify as an EREP. Instead of an alternatives analysis and a compensatory mitigation plan, EREP applicants are required to provide a draft assessment plan, which includes information used to assess the long-term viability of the project, performance standards, and condition assessment requirements that will be used to evaluate attainment of project objectives (Procedures section IV.A.2(e)).

Due to the regulatory relief discussed above, an EREP do not include actions required under a Water Board Order for compensatory mitigation, actions to service required mitigation, or actions undertaken for the primary purpose of land development. In addition, EREPs do not include the conversion of a stream or natural wetland to uplands or stream channelization.

# **Watershed Profile**

Section IV.A.2(b)(i) of the Procedures requires an applicant to submit a watershed profile with a draft compensatory mitigation plan in order for an application to be deemed complete. A watershed profile is a compilation of data or information on the abundance, diversity, and condition of aquatic resources in a project evaluation area. The watershed profile shall include a map and a report characterizing the location, abundance, and diversity of aquatic resources in the project evaluation area, assessing the condition of aquatic resources in the project evaluation area, and describing the environmental stress factors affecting that condition. The project evaluation area is an area that includes the project impact site, and/or the compensatory mitigation site, and is sufficiently large to evaluate the effects of the project. The project evaluation area should comprise of an ecologically meaningful unit based on reasonable rational.

The watershed profile shall include information sufficient to evaluate direct, secondary (indirect), and cumulative impacts of a project and factors that may favor or hinder the success of compensatory mitigation projects and help define watershed goals. A watershed profile may include such things as current trends in habitat loss or conservation, cumulative impacts of past development activities, current development trends, the presence and need of sensitive species habitat, and chronic environmental problems or site conditions such as flooding or poor water quality.

The scope and the detail of the watershed profile shall be commensurate with the magnitude of impact associated with the proposed project. Information sources include online searches, maps, watershed plans, and possibly some fieldwork, if necessary. In some cases, some or all of the information may be obtained from a watershed plan. Information required in a watershed profile is consistent with information requirements outlined in the federal Guidelines, and described in the State Guidelines, Subpart J: section 230.93(c)(3)(i).

## Watershed Plan

There are some incentives outlined in the Procedures for applicants that plan projects and proposed compensatory mitigation in accordance with a watershed plan that has been approved for use by the Water Boards. Applicants may be exempt from the alternatives analysis requirement or they may be eligible for a reduced compensatory mitigation ratio.

A watershed plan is a document, or a set of documents, that was developed in consultation with relevant stakeholders, a specific goal of which is aquatic resource restoration, establishment, enhancement, and preservation within a watershed. A watershed plan addresses aquatic resource conditions in the watershed, multiple stakeholder interests, and land uses. Watershed plans should include information about implementing the watershed plan. Watershed plans may also identify priority sites for aquatic resource restoration and protection. Examples of watershed plans include special area management plans, advance identification programs, and wetland management plans. The Water Boards may also approve the use of other plans, including for example, habitat conservation plans, natural community conservation plans, or municipal stormwater permit watershed management programs as watershed plans, if they substantially meet the specific requirements stated above. Any NCCP approved by the California Department of Fish and Wildlife before December 31, 2020, and any regional HCP approved by the United States Fish and Wildlife Service before

December 31, 2020, which includes biological goals for aquatic resources, shall be used by the permitting authority as a watershed plan for such aquatic resources, unless the permitting authority determines in writing that the HCP or NCCP does not substantially meet the definition of a watershed plan for such aquatic resources.

# Watershed Approach

By requiring a watershed profile and creating incentives for applicants to use watershed plans allows for the Water Boards, and applicants, to consider impacts and compensatory mitigation using a watershed approach. As defined in the Procedures, the watershed approach is an analytical process for evaluating the environmental effects of a proposed project and making decisions that support the sustainability or improvement of aquatic resources in a watershed. The watershed approach recognizes that the abundance, diversity and condition of aquatic resources in a watershed support beneficial uses. Diversity of aquatic resources includes both the types of aquatic resources and the locations of those aquatic resources in a watershed. Consideration is also given to understanding historic and potential aquatic resource conditions, past and projected aquatic resource impacts in the watershed, and terrestrial connections between aquatic resources. The watershed approach can be used to evaluate avoidance and minimization of direct, indirect, secondary, and cumulative project impacts. It also can be used in determining compensatory mitigation requirements.

# 6.12 Appendix A: State Supplemental Dredge or Fill Guidelines

The Procedures include the State Supplemental Dredge or Fill Guidelines (State Guidelines) as an appendix. The intent of the State Guidelines is to align Water Board dredge or fill requirements with federal requirements, to the extent practicable. The text in the State Guidelines is retained from the U.S. EPA's 404(b)(1) Guidelines (federal Guidelines) to avoid conflicting regulations. Full integration of the federal Guidelines was not possible due to jurisdictional and procedural differences. In creating the State Guidelines, the approach used was generally to limit changes to omissions of portions of the federal Guidelines that provided illustrative examples or other non-binding descriptions, did not reflect state practice or conflicted with state law, and were redundant with the Procedures. In addition, global edits were made to the federal Guidelines to change federal terms to the state equivalent. For example, "District engineer" was changed to "permitting authority." However, the integrity of the State Guidelines is maintained because it includes only text from the federal Guidelines; minimal language was added.

The State Supplemental Dredge or Fill Guidelines have been carefully reviewed to ensure that they are consistent with, and do not conflict with, the Procedures. In the event that there are any unforeseen implied inconsistencies, the State Guidelines shall be applied in a manner most consistent with the Procedures.

# 6.13 Project Location

Compliance with the Procedures will be carried out in the state of California and will be implemented through the Regional Water Quality Control Boards or the State Water Board, if the project would cross Regional Board boundaries. The Regional Water Boards are defined (for the most part<sup>67</sup>) by the boundaries of hydrologic regions, as described in Water Code section 13200. The Water Code divides the state into nine hydrologic regions (Figure 4): 1) North Coast Region, 2) San Francisco Bay Region, 3) Central Coast Region, 4) Los Angeles Region, 5) Central Valley Region, 6) Lahontan Region, 7) Colorado River Basin Region, 8) Santa Ana Region and 9) San Diego Region.

<sup>&</sup>lt;sup>67</sup> The South Coast hydrologic region is divided among 3 Regional Water Boards (Los Angeles, Santa Ana, and San Diego) because it is the most populous area of the state.



Figure 4: Regional Water Board Jurisdictional Boundaries

# **North Coast Region**

The North Coast Region (Figure 5) encompasses a total area of approximately 19,390 square miles, including 340 miles of coastline and remote wilderness areas, as well as urbanized and agricultural areas. The North Coast Region comprises all regional basins, including Lower Klamath Lake and Lost River Basins, draining into the Pacific Ocean from the California-Oregon state line southern boundary and includes the watershed of the Estero de San Antonio and Stemple Creek in Marin and Sonoma Counties. Two natural drainage basins, the Klamath River Basin and the North Coastal Basin divide the region. The region covers all of Del Norte, Humboldt, Trinity, and Mendocino Counties, major portions of Siskiyou and Sonoma Counties, and small portions of Glenn, Lake, and Marin Counties.

Beginning at the Smith River in northern Del Norte County and heading south to the Estero de San Antonio in northern Marin County, the Region encompasses a large number of major river estuaries. Other north coast streams and rivers with significant estuaries include the Klamath River, Redwood Creek, Little River, Mad River, Eel River, Noyo River, Navarro River, Elk Creek, Gualala River, Russian River and Salmon Creek (this creek mouth also forms a lagoon). Northern Humboldt County coastal lagoons include Big Lagoon and Stone Lagoon. The two largest enclosed bays in the North Coast Region are Humboldt Bay and Arcata Bay (both in Humboldt County). Another enclosed bay, Bodega Bay, is located in Sonoma County near the southern border of the Region.

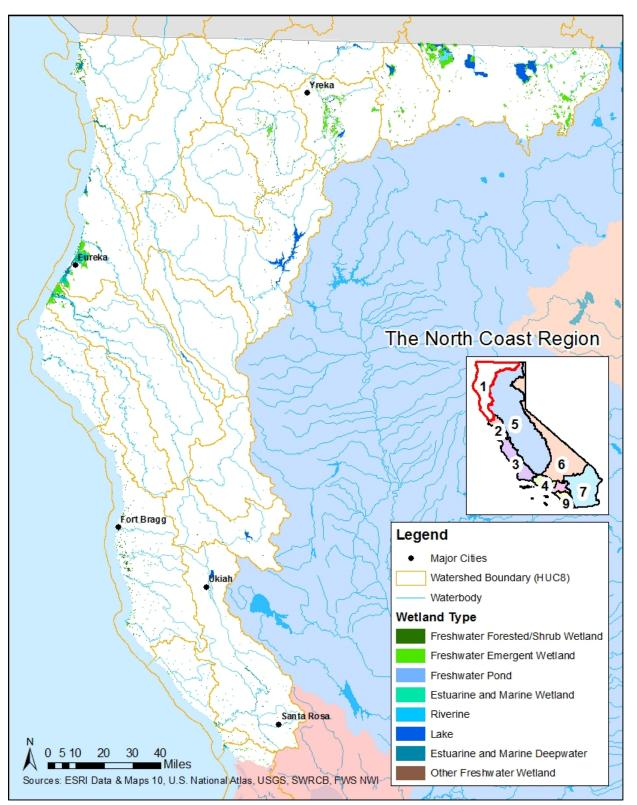


Figure 5: North Coast Region

# San Francisco Bay Region

The San Francisco Bay Region (Figure 6) has jurisdiction over the part of San Francisco Estuary that includes all of San Francisco Bay segments extending east to the Delta (Winter Island near Pittsburg). The San Francisco Estuary marks a natural topographic separation between the northern and southern coastal mountain ranges.

The Region comprises San Francisco Bay, Suisun Bay beginning at the Sacramento River, and San Joaquin River westerly, from a line which passes between Collinsville and Montezuma Island. The Region's boundary follows the borders common to Sacramento and Solano counties and Sacramento and Contra Costa counties west of the Markely Canyon watershed in Contra Costa County. All basins west of the boundary, described above, and all basins draining into the Pacific Ocean between the southern boundary of the North Coast Region and the southern boundary of the watershed of Pescadero Creek in San Mateo and Santa Cruz counties are included in the Region.

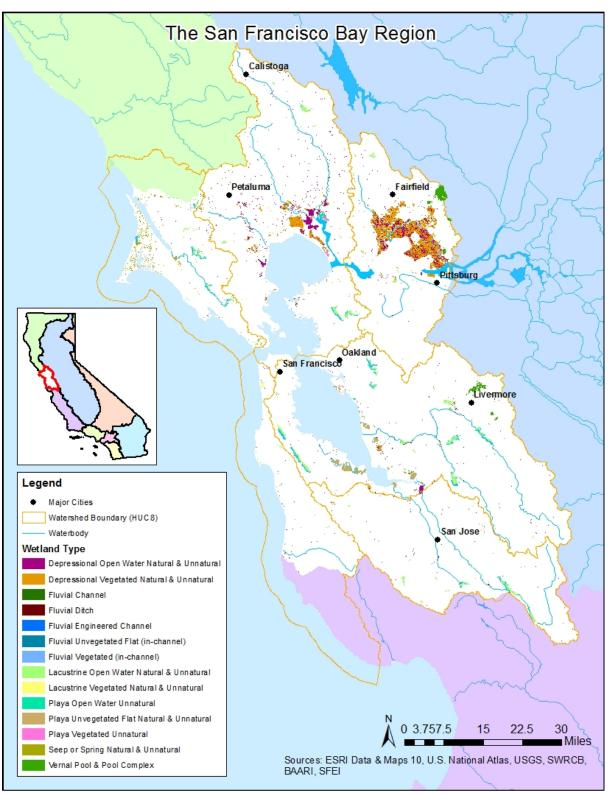


Figure 6: San Francisco Bay Region

# **Central Coast Region**

The Central Coast Region (Figure 7) comprises all basins (including Carrizo Plain in San Luis Obispo and Kern Counties) draining into the Pacific Ocean from the southern boundary of the Pescadero Creek watershed in San Mateo and Santa Cruz Counties to the southeastern boundary of the Rincon Creek watershed, located in western Ventura County. The Region extends over a 300-mile long by 40-mile wide section of the State's central coast.

This Region's geographic area encompasses all of Santa Cruz, San Benito, Monterey, San Luis Obispo, and Santa Barbara Counties as well as the southern one-third of Santa Clara County, and small portions of San Mateo, Kern, and Ventura Counties. Included in the Region are urban areas such as the Monterey Peninsula and the Santa Barbara coastal plain; prime agricultural lands such as the Salinas, Santa Maria, and Lompoc Valleys; National Forest lands; extremely wet areas such as the Santa Cruz Mountains; and arid areas such as the Carrizo Plain.

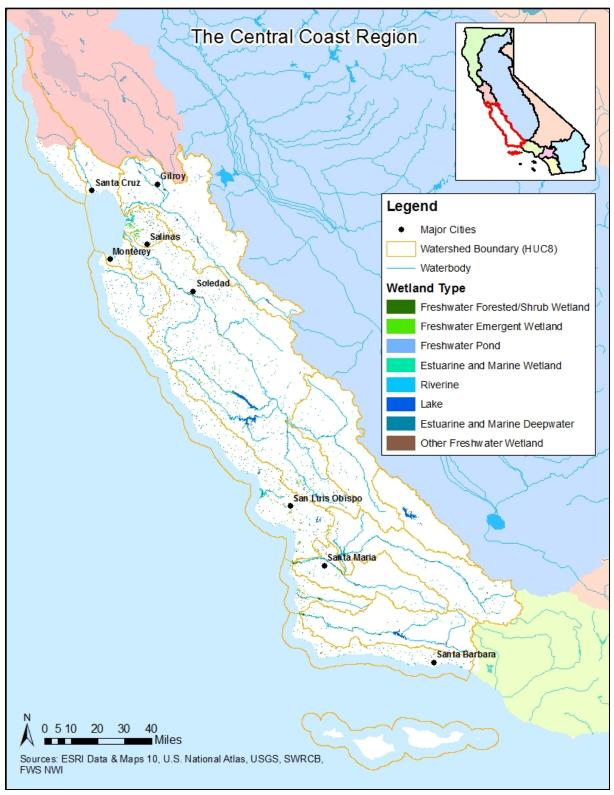


Figure 7: Central Coast Region

# **Los Angeles Region**

The Los Angeles Region (Figure 8) comprises all basins draining into the Pacific Ocean between the southeastern boundary of the watershed of Rincon Creek, located in western Ventura County, and a line which coincides with the southeastern boundary of Los Angeles County, from the Pacific Ocean to San Antonio Peak, and follows the divide, between the San Gabriel River and Lytle Creek drainages to the divide between Sheep Creek and San Gabriel River drainages. It also includes the drainages of five coastal islands (Anacapa, San Nicolas, Santa Barbara, Santa Catalina and San Clemente). In addition, the Region includes all coastal waters within three miles of the continental and island coastlines.

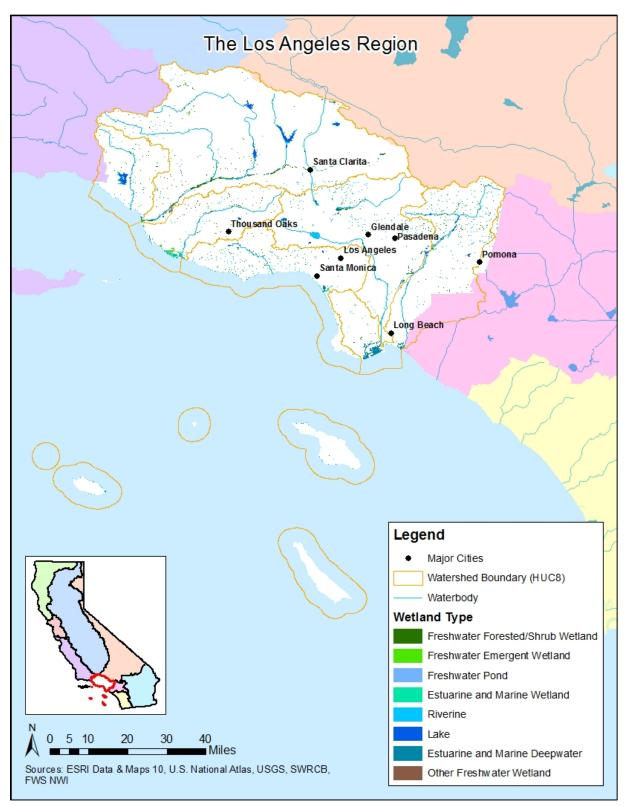


Figure 8: The Los Angeles Region

# **Central Valley Region**

The Central Valley Region (Figure 9) is divided into three basins: Sacramento River, San Joaquin River, and Tulare Lake. For planning purposes, the Sacramento River Basin and the San Joaquin River Basin are covered under one Basin Plan and the Tulare Lake Basin is covered under a separate Basin Plan.

The Sacramento River Basin covers 27,210 square miles and includes the entire area drained by the Sacramento River. The principal streams are the Sacramento River and its larger tributaries: the Pitt, Feather, Yuba, Bear, and American Rivers to the east; and Cottonwood, Stony, Cache, and Putah Creek to the west. Major reservoirs and lakes include Shasta, Oroville, Folsom, Clear Lake, and Lake Berryessa.

The San Joaquin River Basin covers 15,880 square miles and includes the entire area drained by the San Joaquin River. Principal streams in the basin are the San Joaquin River and its larger tributaries: the Consumnes, Mokelumne, Calaveras, Stanislaus, Tuolumne, Merced, Chowchilla, and Fresno Rivers. Major reservoirs and lakes include Pardee, New Hogan, Millerton, McClure, Don Pedro, and New Melones.

The Tulare Lake Basin covers approximately 16,406 square miles and comprises the drainage area of the San Joaquin Valley south of the San Joaquin River. The planning boundary between the San Joaquin River Basin and the Tulare Lake Basin is defined by the northern boundary of Little Pinoche Creek basin eastward along the channel of the San Joaquin River to Millerton Lake in the Sierra Nevada foothills, and then along the southern boundary of the San Joaquin River drainage basin. Main rivers within the basin include the King, Kaweah, Tule, and Kern Rivers, which drains the west face of the Sierra Nevada Mountains. Imported surface water supplies enter the basin through the San Luis Drain- California Aqueduct System, Friant- Kern Channel and the Delta Mendota Canal.

The two northern-most basins are bound by the crests of the Sierra Nevada on the east and the Coast Range and Klamath Mountains on the west. They extend about 400 miles from the California-Oregon border southward to the headwaters of the San Joaquin River. Surface water from the two drainage basins meets and forms the Delta, which ultimately drains into the San Francisco Bay. The legal boundary of the Delta is described in California Water Code section 12220.

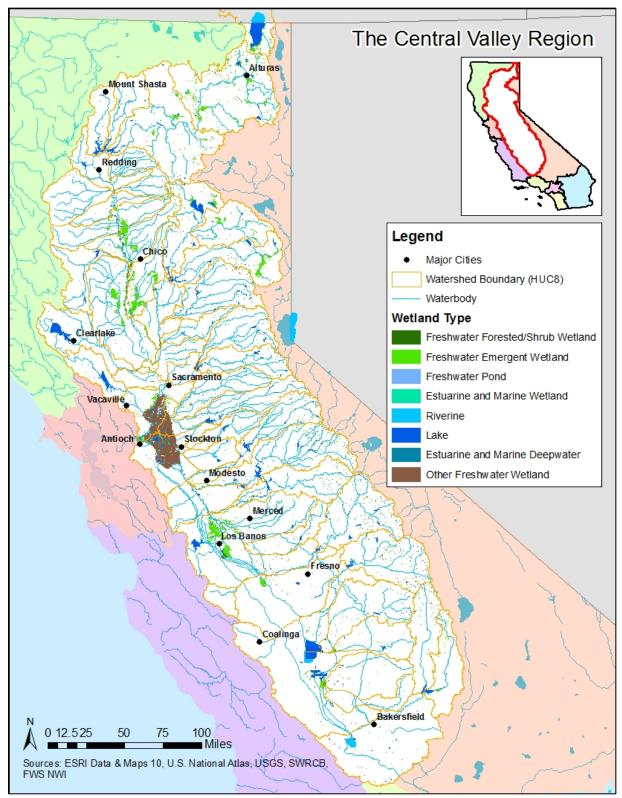


Figure 9: Central Valley Region

# Lahontan Region

The Lahontan Region (Figure 10) has historically been divided into North and South Lahontan Basins at the boundary between the Mono Lake and East Walker River watersheds. It is about 570 miles long and has a total area of 33,131 square miles. The Region includes the eastern slopes of the Warner, Sierra Nevada, San Bernardino, Tehachapi and San Gabriel Mountains, and all or part of other ranges including the White, Providence, and Granite Mountains. Topographic depressions include the Madeline Plains, Surprise, Honey Lake, Bridgeport, Owens, Antelope, and Victor Valleys.

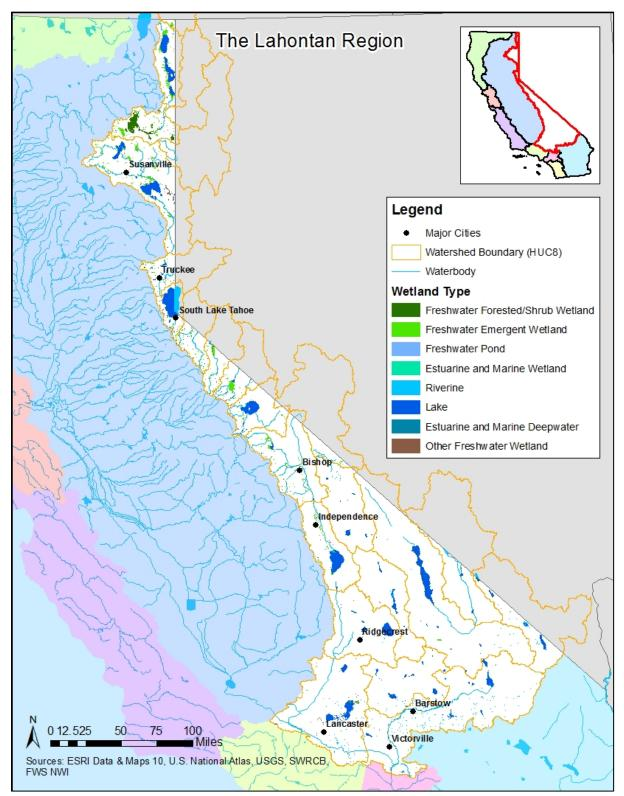


Figure 10: Lahontan Region

# **Colorado River Basin Region**

The Colorado River Basin Region (Figure 11) covers approximately 13 million acres (20,000 square miles) in the southeastern portion of California. It includes all of Imperial County and portions of San Bernardino, Riverside, and San Diego Counties. It shares a boundary for 40 miles on the northeast with the State of Nevada, on the north by the New York, Providence, Granite, Old Dad, Bristol, Rodman, and Ord Mountain ranges, on the west by the San Bernardino, San Jacinto, and Laguna Mountain ranges, on the south by the Republic of Mexico, and on the east by the Colorado River and State of Arizona.

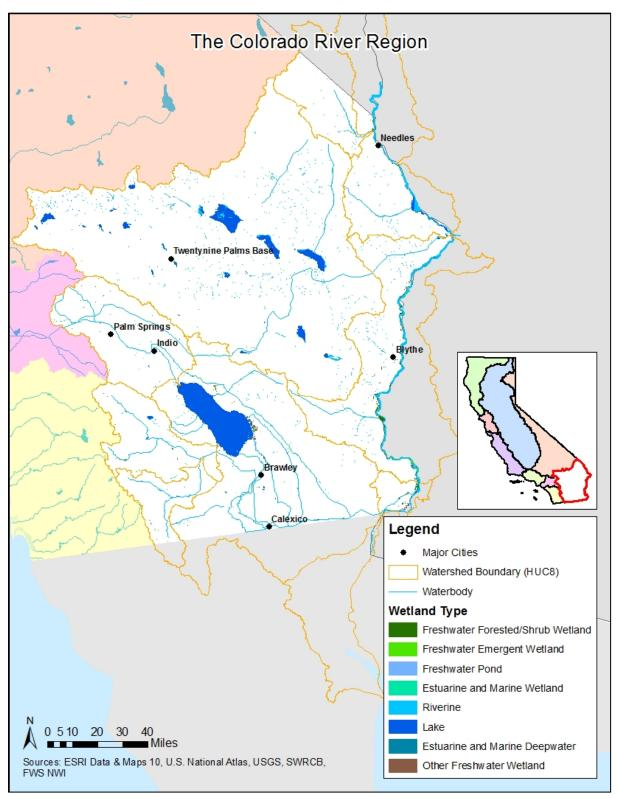


Figure 11: Colorado River Basin Region

# Santa Ana Region

The Santa Ana Region (Figure 12) comprises all basins draining into the Pacific Ocean between the southern boundary of the Los Angeles Region and the drainage divide between Muddy and Moro Canyons, from the ocean to the summit of San Joaquin Hills; along the divide between lands draining into Newport Bay and Laguna Canyon to Niguel Road; along Niguel Road and Los Aliso Avenue to the divide between Newport Bay and Aliso Creek drainages; and along the divide and the southeastern boundary of the Santa Ana River drainage to the divide between Baldwin Lake and Mojave Desert drainages; to the divide between the Pacific Ocean and Mojave Desert drainages.

The Santa Ana Region is the smallest of the nine regions in the state (2,800 square miles) and is located in southern California, roughly between Los Angeles and San Diego.

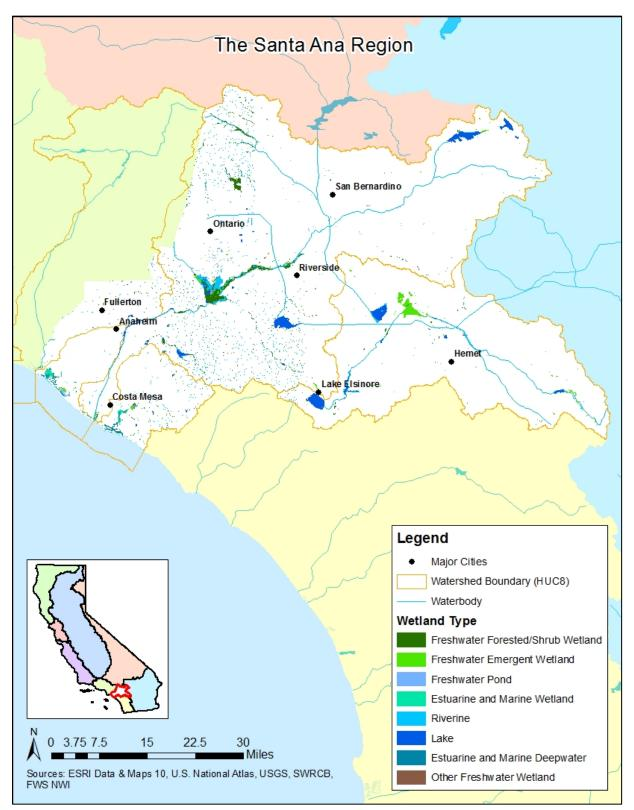


Figure 12: Santa Ana Region

# San Diego Region

The San Diego Region (Figure 13) comprises all basins draining into the Pacific Ocean between the southern boundary of the Santa Ana Region and the California-Mexico boundary. The San Diego Region is located along the coast of the Pacific Ocean from the Mexican border to north of Laguna Beach. The Region is rectangular in shape and extends approximately 80 miles along the coastline and 40 miles east to the crest of the mountains. The Region includes portions of San Diego, Orange, and Riverside Counties.

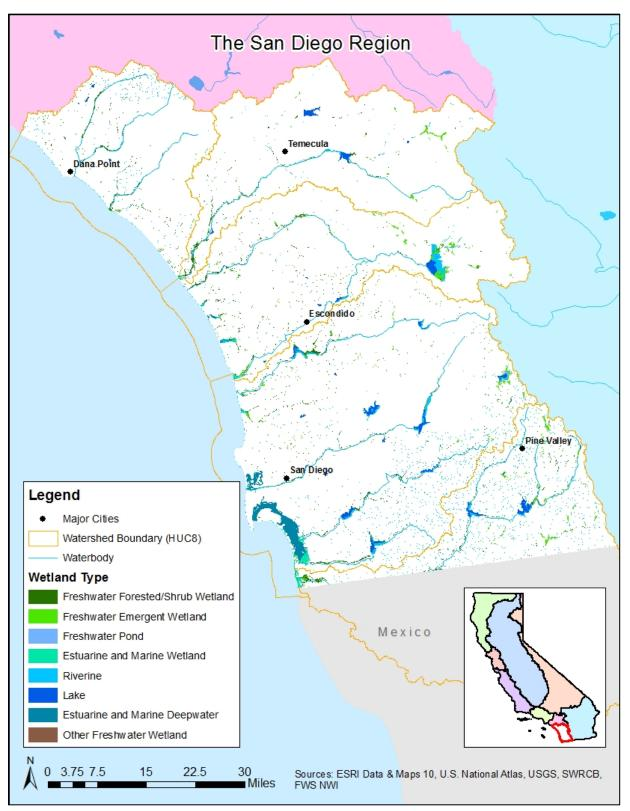


Figure 13: San Diego Region

# 6.14 State Hydrologic Regions

## North Coast Hydrologic Region

A majority of the surface water in the North Coast hydrologic region is committed to environmental uses because of the "wild and scenic" designation of most of the region's rivers. Average annual precipitation in this hydrologic region ranges from 100 inches in the Smith River drainage to 29 inches in the Santa Rosa area.

Waterbodies that provide municipal water include the Smith, Mad, and Russian Rivers. Areas providing agricultural water are more widespread than those for domestic, municipal and industrial use, as they occur in all of the hydrologic units within the region. Many of the smaller communities and rural areas are generally supplied by small local surface water and groundwater systems. Water recreation occurs in all hydrologic units on both fresh and salt water, attracting over ten million people annually. Coastal areas receiving the greatest recreational use are the ocean beaches, the lower reaches of rivers draining to the ocean, and Humboldt and Bodega Bays. The Russian, Eel, Mad, Smith, Trinity, and Navarro Rivers and Redwood Creek provide the most freshwater recreational use.

Groundwater aquifers in the northeastern portion of the North Coast hydrologic region consist primarily of volcanic rock aquifers and some basin-fill aquifers. Coastal basin aquifers are predominantly found in the southern portion of this hydrologic region and along the northern coast. In general, though, a large percentage of this region is underlain by fractured hard rock zones that may contain localized sources of groundwater.

## San Francisco Bay Hydrologic Region

Major rivers in the San Francisco Bay hydrologic region include the Napa and Petaluma, which drain to San Francisco Bay. Although this is the smallest hydrologic region in the state, it contains the second largest human population. Coastal basin aquifers are the primary type of aquifer system in this region. These aquifers can be found along the perimeter of San Francisco Bay extending southeast into the Santa Clara Valley, as well as in the Livermore Valley. The northeastern portion of this region, which includes the eastern Sacramento–San Joaquin Delta, is underlain by a portion of the Central Valley aquifer system. The remaining areas in this region are underlain by fractured hard rock zones.

## **Central Coast Hydrologic Region**

Groundwater is the primary source of water in the Central Coast hydrologic region, accounting for approximately 75% of the annual supply. Most of the freshwater in this region is found in coastal basin aquifers, with localized sources of groundwater also occurring in fractured hard rock zones throughout the region.

## South Coast Hydrologic Region

The South Coast hydrologic region is divided among 3 Regional Water Boards because it is the most populous area of the state: Los Angeles, Riverside, and San Diego. Groundwater supplies approximately 23% of the region's water in normal years and about 29% in drought years. Like the Central Coast hydrologic region, the majority of aquifers in this region are coastal basin aquifers. In the eastern central portion of the region includes lies a small section of basin and range aquifer and the remainder of the region is comprises fractured hard rock zones.

# **Central Valley Hydrologic Region**

The Central Valley hydrologic region is the largest in California, and encompasses the three subregions described below.

#### Sacramento River Hydrologic Subregion

The Sacramento River hydrologic subregion includes the entire drainage area of the Sacramento River, the largest river in California, and its tributaries. Groundwater in the northern half of this hydrologic subregion is, for the most part, contained in volcanic rock aquifers and some basin-fill aquifers. The southwestern half of this subregion is underlain by part of the Central Valley aquifer system. The remaining areas that comprise the southeastern half of the subregion and portions of the northern half of the subregion are underlain by fractured hard rock zones. Surface water quality in this hydrologic subregion is generally good. Groundwater quality in the Sacramento River subregion is also generally good, although there are localized problems.

#### San Joaquin River Hydrologic Subregion

A portion of the Central Valley aquifer system underlies nearly all of the eastern half of the San Joaquin River subregion, while the western half of this subregion consists of fractured hard rock zones. The groundwater quality throughout this hydrologic region is generally good and usable for most urban and agricultural uses, although localized problems occur.

#### Tulare Lake Hydrologic Subregion

A small area at the southern end of the Tulare Lake subregion is underlain by basin and range aquifers, while a majority of the western half is underlain by a portion of the Central Valley aquifer system. The eastern half, once again, consists of fractured hard rock zones.

# Lahontan Hydrologic Region

The Lahontan hydrologic region encompasses two subregions: the North Lahontan and the South Lahontan.

The North Lahontan hydrologic subregion consists of the western edge of the Great Basin, and water in the region drains eastward toward Nevada. Groundwater in the northern half of this subregion is primarily contained in basin-fill and volcanic rock aquifers, with some fractured hard rock zones. The southern half of this region is dominated by fractured hard rock zones, but small segments of basin and range aquifers also exist in this part of the subregion.

In general, the water quality in the North Lahontan hydrologic region is good. In basins in the northern portion of the region, groundwater quality is widely variable. The groundwater quality along these basin margins tends to be of higher quality, but the potential for future groundwater pollution exists in urban and suburban areas where single-family septic systems have been installed, especially in hard rock areas. Groundwater quality in the alpine basins ranges from good to excellent.

The South Lahontan hydrologic subregion is bounded on the west by the crest of the Sierra Nevada and on the north by the watershed divide between Mono Lake and East Walker River drainages; on the east by Nevada and the south by the crest of the San Gabriel and San Bernardino mountains and the divide between watersheds

draining south toward the Colorado River and those draining northward. The subregion includes all of Inyo County and parts of Mono, San Bernardino, Kern, and Los Angeles Counties.

The South Lahontan hydrologic subregion contains numerous basin and range aquifers, separated by fractured hard rock zones. Although the quantity of surface water is limited in the South Lahontan hydrologic subregion, the quality is very good, being greatly influenced by snowmelt from the eastern Sierra Nevada. However, at lower elevations, groundwater and surface water quality can be degraded, both naturally from geothermal activity, and as a result of human-induced activities. Drinking water standards are most often exceeded for TDS, fluoride, and boron content. Groundwater near the edges of valleys generally contains lower TDS content than water beneath the central part of the valleys or near dry lakes.

# **Colorado River Hydrologic Region**

The southeast portion of California consists of the Colorado River hydrologic region. It includes a large portion of the Mojave Desert and has variable arid desert terrain that includes many bowl-shaped valleys, broad alluvial fans, sandy washes, and hills and mountains.

# 7. ENVIRONMENTAL SETTING

# 7.1 **Bioregions**

The California Biodiversity Council has divided California into ten bioregions: Modoc, Klamath/North Coast, Sacramento Valley, Bay Area/Delta, Sierra, San Joaquin Valley, Central Coast, Mojave Desert, South Coast, and Colorado Desert (Figure 14). The bioregions were based on the state's major physiographic provinces and were defined in order to improve communication and coordination among public and private organization (California Biodiversity Council (CBC), 2008). The bioregions contain unique mixes of biodiversity and public agency responsibilities (CBC, 2008).



Figure 14. California Bioregions (California Department of Forestry and Fire Protection (CDF), 2011)

# **Modoc Bioregion**

The Modoc bioregion, an area of stark contrast to the rest of the state, extends across northeast corner of the state from Oregon to Nevada, and south to the southern border of Lassen County (California Environmental Resources Evaluation System (CERES), 2011a). From many vantage points, the view to the west is of forests and mountains, while the vista to the east is high desert characteristic of Nevada. Much of this sparsely populated bioregion of forests, mountains, high desert, valleys, piney woodlands, and volcanic remains in its natural state.

#### Location, People, Cities

Bounded by Oregon on the north and Nevada on the east, the Modoc bioregion extends westward across the Modoc Plateau, encompassing the Lassen and Modoc national forests. It includes all or part of seven counties: Modoc, Lassen, the eastern end of Shasta, Siskiyou and Tehama, and the northern edges of Butte and Plumas. Because bioregions have only fuzzy lines and can take in portions of several counties, it is difficult to estimate their populations precisely, but the rural nature of the Modoc Bioregion is reflected in the populations of the two counties totally contained within its boundaries: Modoc (10,700) and Lassen (29,800). According to 1990 census figures, the Modoc bioregion has the smallest population of all ten bioregions, with fewer than 81,000 people. The largest cities are Alturas, the Modoc County seat; Susanville, the Lassen County seat; Burney in eastern Shasta County; and Maglia in northern Butte County.

The Northern Paiute and the Paiute-Shoshone tribes are native to this bioregion. Indian reservations include Fort Bidwell, Alturas, Cedarville, Likely, and Lookout Rancherias; and Pit River, all in Modoc County. Main highways are U.S. Highway 395 and state routes 299, 139, 89, 44, and 36.

#### Industries

Ranching is the major agricultural industry, and timber is a significantly large employer.

#### Climate and Geography

The climate features hot, dry summers and cold, moist winters with snow at higher elevations. Geography is varied in the Modoc bioregion, with volcanic areas and wetlands to the west and high desert to the east. Lassen Volcanic National Park is studded with lakes and crowned by 10,457-foot Lassen Peak; Tule Lake, and Clear Lake National Wildlife Refuges. Ahjumawi Lava Springs State Park and Lava Beds National Monument are on the western side. The eastern side, which resembles its neighbor, Nevada, has desert alkali lakes, Honey Lake Valley, and Modoc National Wildlife Refuge. The last volcanic activity at Mount Lassen was in 1915.

The bioregion includes Modoc and Lassen National Forests and part of the Klamath National Forest. The largest lakes are Lake Almanor in Plumas County, Eagle Lake in Lassen County, Lower Klamath Lake in Siskiyou County, and Goose Lake in Modoc County. The Pit River flows southwest from the rugged Warner Mountains in eastern Modoc and Lassen counties across the Modoc Plateau and into the Sacramento River.

#### Plants and Wildlife

Juniper and sagebrush cover much of the eastern side of the Modoc bioregion, while yellow and Jeffrey pine, white fir, mixed conifer, cedar, and aspen are common in the more mountainous and forested areas to the west. Rare plants include yellow arrowleaf, balsam root, long-haired star tulip, spiny milkwort, Ash Creek ivesia, Raven's lomatium, and woolly stenotus.

Wildlife include bald eagles, antelope, greater sandhill cranes, ospreys, Canada geese, black-crowned night herons, mule deer, muskrats, pronghorn, cinnamon teal, northern pintails, Swainson's hawks, sage grouse, rainbow trout, marmots, hummingbirds, great horned owls, black bears, coyotes, porcupine, Modoc sucker, goshawk, bank swallow, Shasta crayfish, sage grouse, and Lost River sucker.

## Klamath/North Coast Bioregion

The Klamath/North Coast bioregion in the northwestern corner of the state extends roughly one-quarter of the way down the 1,100-mile coast and east across the Coastal Range and into the Cascades (CERES, 2011b). This bioregion is famous for its rocky coastline, salmon fishing, and lush mountain forests of spectacular ancient redwoods and Douglas fir. Redwood National Park and numerous state parks, rivers, wilderness areas, and four national forests are in this bioregion.

#### Location, Cities, People

Ten counties make up the Klamath/North Coast Bioregion: Del Norte, most of Siskiyou, Humboldt, Trinity, Mendocino, Lake, and the northwestern portions of Shasta, Tehama, Colusa, and Glenn. Its boundaries are the Oregon border on the north, and the southern borders of Lake and Mendocino counties on the south. Despite the huge area of this bioregion, its population is only about 410,000 according to 1990 census figures. The bioregion extends from the Pacific Coast eastward more than halfway across California to the Modoc Plateau and the Sacramento Valley floor. The Hoopa Valley, Yurok, Karok, Paiute-Shoshone, and Pomo-Kato Indians are native to various parts of this bioregion.

The largest cities are Redding – a Northern California crossroad on Interstate 5 – and Eureka, a Humboldt County seaport. Smaller cities include Clearlake, Ukiah, Arcata, Fort Bragg, Yreka, Mendocino, and Crescent City. Main highways are I-5, U.S. 101, and state Highways 36, 299, 96, and 3, which cross mountains and can be steep and winding.

#### Industries

Along the coast, redwood trees hundreds or thousands of years old are a cherished natural resource and major tourist attraction. These forests are home to the endangered marbled murrelet, a seabird that nests in old-growth, and the threatened northern spotted owl, whose decline prompted severe reductions in federal timber harvest sales to preserve its habitat. Listing of the owl under the federal Endangered Species Act (ESA) and other 1990s environmental actions caused economic impacts upon the once-booming timber industry, such as forcing closure of many sawmills and dislocation of workers. Communities once dependent on timber activities are being forced to diversify their economies, and are encouraging the growth of tourism, improving infrastructure, and seeking ways to attract and

accommodate new businesses. Cattle ranching, dairy farming, and fishing are popular traditional industries of the bioregion.

#### Climate and Geography

Much of the Klamath/North Coast bioregion is covered by forest: the Klamath, Shasta-Trinity, Six Rivers, and Mendocino National Forests, Jackson State Forest, and private forests, including the famous Headwaters ancient redwood forest in Humboldt County. This mountainous bioregion includes the North Coast Range and the Klamath, Siskiyou, Marble, Salmon, Trinity, and Cascade mountains. The Klamath/North Coast is the state's wettest climate, with rainfall distribution varying widely from an average annual 38 inches at Fort Bragg to 80 or more inches in the King Range National Conservation Area. The coastal climate is cool, moist, and often foggy, with rainy winters at lower elevations and snow in the higher mountains. Inland the climate is drier with low rainfall in winter and hot, dry summers.

Major rivers include the Eel, Trinity, Klamath, Russian, Smith, Salmon, Scott, Mad, and Mattole, which flows into the Pacific Ocean near seismically active Cape Mendocino. Clear Lake, Whiskeytown Lake, Clair Engle, and the western part of Shasta are the largest lakes in the bioregion.

#### Plants and Wildlife

Vegetation includes mixed conifer habitat of white fir, Douglas fir, ponderosa pine, Sierra lodgepole pine, incense cedar, sugar pine, red pine, Jeffrey pine, mountain hemlock, knobcone pine, western red cedar, red alder, redwood, tanoak, Pacific madrone, and chaparral. Rare plants include Sebastopol meadowfoam, Burke's goldfields, Humboldt Bay owl's clover, Calistoga ceanothus, Baker's navarretia, coast lily, swamp harebell, Tracy's sanicle, Snow Mountain willowherb, marsh checkerbloom, pale yellow stonecrop, Scott Mountain phacelia, McDonald's rock cress, Klamath Mountain buckwheat, Oregon fireweed, Adobe lily, dimorphic snapdragon, Colusa layia, Indian Valley brodiaea, and Stebbins' lewisia.

Wetlands provide places for resting, nesting, feeding and breeding for native and migrating birds and waterfowl. Wildlife in the bioregion includes deer, fox, black bear, mountain lion, California clapper rail, Aleutian Canada geese, Roosevelt elk, osprey, fisher, bank swallow, Coho salmon, king salmon, otis blue butterfly, bald eagle, Point Arena mountain beaver, Swainson's hawk, willow flycatcher, western sandpiper, and Oregon silverspot butterfly. Rare species include northern spotted owl, marbled murrelet, American peregrine falcon, Lotis blue butterfly, Trinity bristle snail, red-legged frog, Siskiyou Mountains salamander, Pacific fisher, Del Norte salamander, Karok Indian snail, wolverine, goshawk, and Chinook salmon.

## **Sacramento Valley Bioregion**

The Sacramento Valley bioregion, a watershed of the Sierra Nevada, is rich in agriculture, but is also significant as the seat of state government (CERES, 2011c). Lying halfway between the Pacific Ocean and the Sierra Nevada, the Sacramento Valley affords convenient travel time to San Francisco and Lake Tahoe. The bioregion encompasses the northern end of the great Central Valley, stretching from

Redding to the southeast corner of Sacramento County. Its southern boundary borders the northern edge of the Sacramento-San Joaquin River Delta. Sacramento, the home of the state Capitol, sits at the confluence of the Sacramento and American Rivers.

#### Location, Cities, People

The broad, flat valley that comprises this bioregion touches nine counties, including all of Sutter, most of Sacramento and Yolo, and portions of Butte, Colusa, Glenn, Placer, Shasta, Tehama, and Yuba counties. Sacramento, with a population of about 400,000, is the bioregion's largest city and ranks seventh in the state behind Fresno, Long Beach, San Francisco, San Jose, San Diego, and Los Angeles. Other large cities include Redding, Chico, Davis, West Sacramento, and Roseville. More than 1.5 million people inhabit this bioregion, making it the fourth most populous of the ten bioregions, based on 1990 census figures. The cultural roots of the region date from Native American inhabitants, such as the Wintun Indians, to 19th century settlers who established and worked farms and ranches.

Two of the state's major interstate highways, I-5, the state's main north-south artery, and transcontinental I-80, intersect in Sacramento. Other main highways include U.S. Highway 50, and State Highways 99, 44, 113, 70, and 20.

#### Industries

Agriculture and state government are important industries in the Sacramento Valley bioregion, but only three of the counties – Sutter, Yolo, and Colusa – rank among California's top 20 agricultural producers. Still, the valley is known for tomatoes, rice, and olives, among other prominent crops produced in the plentiful fields and orchards. Food canneries, high-technology, and biotechnology play a significant role. The bioregion once had a substantial military presence with three Air Force bases, but downsizing changed the picture, closing Mather, then adding McClellan to the closure list, but sparing Beale. Shipping is important in the port of West Sacramento.

#### Climate and Geography

The changing of the seasons is more evident in the Sacramento Valley than in the coastal regions to the west. Summer hot spells that drive daytime temperatures into triple digits are relieved by cooling "Delta breezes" that carry moist air from San Francisco Bay eastward through the Delta and into the Sacramento area. The brief, mild autumn ends when tule fog blankets the valley for much of the winter season from December into February, keeping temperatures chilled. Except during droughts, rainfall is frequent in winter, but snowfall is unusual because temperatures, particularly in the daytime, normally remain well above freezing.

The Sacramento Valley is flat for the most part, but is situated within view of mountains, which are particularly visible on clear days. To the west, the coastal range foothills loom on the horizon, while the snow-capped peaks of the Sierra Nevada can be seen to the east.

The valley's two major rivers, the Sacramento and American, carry water that originates in the Sierra Nevada south and west into the Sacramento-San Joaquin River Delta. The Delta supplies water to about

two-thirds of the 32 million residents of the state. Other rivers include the Cosumnes – the largest freeflowing river in the Central Valley – the lower Feather, Bear, and Yuba Rivers.

#### Plants and Wildlife

Oak woodlands, riparian forests, vernal pools, freshwater marshes, and grasslands provide the major natural vegetation of the Sacramento Valley bioregion. The Sacramento Valley is the most prominent wintering site for waterfowl, attracting more than 1.5 million ducks and 750,000 geese to its seasonal marshes along the Pacific Flyway. Species include northern pintails, snow geese, tundra swans, sandhill cranes, mallards, grebes, peregrine falcons, heron, egrets, and hawks. Black-tailed deer, coyotes, river otters, muskrats, beavers, ospreys, bald eagles, salmon, steelhead, and swallowtail butterflies are just some of the wildlife that abounds in this bioregion. Species on the endangered species list include the winter-run Chinook salmon, delta smelt, giant garter snake, and the western yellow-billed cuckoo.

## **Bay Area/Delta Bioregion**

The Bay Area/Delta bioregion is one of the most populous, encompassing the San Francisco Bay Area and the Sacramento-San Joaquin River Delta (CERES, 2011d). Environmentally, the bioregion is the focus of debate over conflicting demands for the water that flows through the Delta, supplying two-thirds of the drinking water in the state, irrigating farmland, and sustaining fish and wildlife and their habitat. Under a historic accord in 1994, competing interests initiated a process for working together to "fix" the Delta.

#### Location, Cities, People

The bioregion fans out from San Francisco Bay in a jagged semi-circle that takes in all or part of 12 counties, including the state's top six in family income: Marin, Contra Costa, Santa Clara, Alameda, Solano, San Mateo, as well as the counties of San Francisco, Sonoma, Napa, San Joaquin, and parts of Sacramento, and Yolo. Major cities include San Francisco, Santa Rosa, Oakland, Berkeley, Vallejo, Concord, and San Jose. Though of moderate size, the Bay-Delta bioregion is the second most populous bioregion, next to the South Coast, with 6.6 million people, based on the 1990 census.

The Bay Area/Delta bioregion extends from the Pacific Ocean to the Sacramento Valley and San Joaquin Valley bioregions to the northeast and southeast, and a short stretch of the eastern boundary joins the Sierra bioregion at Amador and Calaveras counties. The bioregion is bounded by the Klamath/North Coast bioregion on the north and the Central Coast bioregion to the south.

Major highways are Interstate 80, which concludes its transcontinental journey in San Francisco, I-280, I-580 and I-680, U.S. 101. State highways include 1, 12, 24, 29, 84, 92, 113, 116, 121, and 128.

#### Industries

Prominent industries of this bioregion include banking, high-technology and biotechnology, winemaking, fishing, shipping, oil refining, dairy farming, beer brewing, and fruit ranching. The Pacific coastal area of this bioregion features Point Reyes National Seashore, John Muir Woods National Monument, Golden Gate National Recreation Area, and numerous state parks and state beaches.

#### Climate and Geography

The temperatures in this Mediterranean climate don't vary much year-around. The coast experiences relatively cool, often foggy summers, mild falls, and chilly, rainy winters. Further inland, hot dry summers and warm autumns are followed by mild, wet winters. Snowfall is rare. The bioregion is mostly hilly with low coastal mountains and several peaks rising above 3,000 feet, including Mt. Diablo at 3,849 feet, in a state park. Coastal prairie provides grazing for wild and domestic animals, including dairy cattle.

The bioregion is named for its two major watersheds, San Francisco Bay and the Delta. Major rivers include the Russian, Gualala, Napa, Petaluma, and Alameda, and Putah Creeks. A network of reservoirs and canals comprise the State Water Project delivery system. Lake Berryessa in Napa County is the largest lake.

#### Plants and Wildlife

The habitats and vegetation of the Bay Area/Delta bioregion are as varied as the geography. Coastal prairie scrub, mixed hardwoods and valley oaks are found among the rolling hills and mountains that descend to the ocean. Redwoods abound in Santa Cruz County. Coastal salt marsh lies around San Francisco Bay, and freshwater marshes are found in the Delta. Eucalyptus, manzanita, northern coastal scrub, California buttercups, goldfields, and Tiberon mariposa lily also are popular in the bioregion. Rare plants include Marin western flax, Baker's manzanita, Point Reyes checkerbloom, and Sonoma sunshine. Salt and freshwater marshes provide pickleweed, great bulrush, saltbush, and cattail.

Wetlands in the Bay-Delta – brackish and freshwater – furnish resting, nesting, feeding and breeding places for birds and waterfowl along the Pacific Flyway. These marshes, rich in biodiversity, are popular and necessary wintering spots for migrating birds.

Birds include canvasback, western grebe, black-crowned night heron, great egret, snowy egret, California brown pelican, white pelican, gull, acorn woodpecker, golden eagle, western bluebird, Caspian tern, American avocet, and cedar waxwing. Marine life includes Chinook salmon, harbor seal, sea lion, leopard shark, and bat ray. Other wildlife includes grey fox, mule deer, bobcat, raccoon, Pacific tree frog, and the swallowtail and painted lady butterfly.

Endangered species include the California least tern, California black rail and clapper rail, Smith's blue butterfly, salt marsh harvest mouse, California freshwater shrimp, northwestern pond turtle, and tidewater goby.

### **Sierra Bioregion**

The Sierra bioregion is a vast and rugged mountainous area extending some 380 miles along eastern side of the state, and largely contiguous with Nevada (CERES, 2011e). Named for the Sierra Nevada mountain range it encompasses, the Sierra bioregion includes magnificent forests, lakes, and rivers that generate much of the state's water supply. It shares Lake Tahoe with Nevada and features eight national forests, three national parks – Yosemite, Kings Canyon and Sequoia – numerous state parks,

historical sites, wilderness, special recreation and national scenic areas, and mountain peaks, including 14,495-foot Mt. Whitney.

#### Location, Cities, People

Eighteen counties, or their eastern portions, comprise the Sierra bioregion: Alpine, Amador, Butte, Calaveras, El Dorado, Fresno, Inyo, Kern, Madera, Mariposa, Mono, Nevada, Placer, Plumas, Sierra, Tulare, Tuolumne, and Yuba. The bioregion extends from the northern edge of the Plumas National Forest south to Tejon Pass in the Tehachapi Mountains about 30 miles southeast of Bakersfield. The northern half of the Sierra bioregion is bordered by the Nevada state line to the east and the Sacramento Valley floor to the west. The southern half of the Sierra extends westward from the Nevada state line and the western edge of the Bureau of Land Management's California Desert Conservation Area to the San Joaquin Valley floor. The historic Mother Lode region of 19th century Gold Rush fame is in the Sierra bioregion.

Scattered throughout the mountains are small cities such as Truckee, Placerville, Quincy, Auburn, South Lake Tahoe, and Bishop. The Sierra Nevada Ecosystem Project fixed the Sierra population at 650,000, which is consistent with 1990 census figures.

Major routes for vehicular traffic are Interstate 80, U.S. Highways 50 and 395, and state highways 4, 49, 70, 88, 89, 108, 120, and 178. Some mountain roads at higher elevations are closed in winter because of snow, and highways frequently require chains or snow tires for travel.

#### Industries

High tech has emerged as a significant industry in the Sierra, introducing satellite, on-line, and computer software companies and stimulating entrepreneurial small businesses. This growing segment of the economy joins staples such as hydropower, tourism and recreation. Other industries include logging, cattle ranching, and in the northern Sierra foothills, apple orchards and wineries.

#### Climate and Geography

The climate varies with the elevation, offering cold snowy winters and cool summers at higher elevations and rainy winters and mild summers in the foothills. Summers are dry. Snowy winters in the northern Sierra are crucial to the water supply in the state, which depends heavily upon spring snowmelt to feed the reservoirs of the State Water Project and a portion of the federal Central Valley Project. The projects supply about two-thirds of water for drinking, irrigation, and industrial use in the state. Snowfall also is welcomed by the ski industry and a myriad of other businesses that serve and supply skiers. Mild dry mountain summers accommodate outdoor sports and activities, but when high pressure areas push temperatures upward and gusty winds blow, California is vulnerable to wildfires that consume thousands of acres of brush and timber every year.

National forests of the Sierra bioregion are the Plumas, Tahoe, Sierra, Eldorado, Stanislaus, Sequoia, Inyo, and Toiyabe. Major rivers include the American, Feather, Yuba, Cosumnes, Tuolumne, Merced,

San Joaquin, Kern, Owens, Kings, Carson, Truckee, Walker, and Stanislaus. Mono Lake east of Yosemite is famous for its peculiar tufa formations rising from the lake bed.

#### Plants and Wildlife

The Sierra bioregion is rich in biodiversity, containing over half the plant species found in California and more than 400 of the state's terrestrial wildlife species, or about two-thirds of the birds and mammals and half the reptiles and amphibians. The variety of habitat types include annual grassland, blue oak savannah, chaparral, ponderosa pine, black oak woodland, mixed conifer, red fir, riparian, alpine meadow, Jeffrey pine, sagebrush, and bitter brush.

Animals that inhabit the Sierra bioregion include lodgepole chipmunk, mountain beaver, California mountain king snake, black bear, wolverine, California big horn sheep, Pacific fisher, mule deer, and mountain lion. The California Golden Trout – the state fish – is native to the Southern Sierra. Birds include the northern goshawk, mountain chickadee, pine grosbeak, California spotted owl, mountain quail, willow flycatcher, bald eagle, and great grey owl.

### San Joaquin Valley Bioregion

The San Joaquin Valley bioregion in the heart of California is the state's top agricultural producing region (CERES, 2011f). The bioregion is bordered on the west by the coastal mountain ranges. Its eastern boundary joins the southern two-thirds of the Sierra bioregion, which features Yosemite, Kings Canyon, and Sequoia National Parks.

#### Location, Cities, People

Eight counties comprise the San Joaquin Valley bioregion, including all of Kings County, most of Fresno, Kern, Merced, and Stanislaus counties, and portions of Madera, San Luis Obispo, and Tulare counties. This growing bioregion, the third most populous out of ten, has an estimated 2 million people, according to 1990 census data. The largest cities are Fresno, Bakersfield, Modesto, and Stockton. Some of poorest cities in the state are in Fresno, Kern, and Tulare counties. At its northern end, the San Joaquin Valley bioregion borders the southern end of the Sacramento Valley bioregion. To the west, south, and east, the bioregion extends to the edges of the valley floor. Native people of the bioregion include the Mono and Yokut Indians. Native lands include the Tule River Indian Reservation in Tulare County, Cold Springs Rancheria, and Table Mountain and Big Sandy Reservations in Fresno County, and Santa Rosa Rancheria in Kings County.

Interstate 5 and State Highway 99 are the major north-south roads that run the entire length of the bioregion. Other main routes include State Highways 33, 41, 43, 65, 132, 140, 178, 180, and 198.

#### Industries

The San Joaquin Valley is the leading agricultural producing bioregion in the state, and five of its counties – Fresno, Kern, Tulare, Merced, and Stanislaus – rank among the top ten counties in farm production value. Oil and gas also are important industries in the San Joaquin bioregion. The deepest

wells and about half of the largest oil fields are found in Kern County, as is the Elkhorn Hills Naval Petroleum Reserve. Lemoore Naval Air Station west of Visalia also is in this bioregion.

#### Climate and Geography

Well-suited for farming, the bioregion is hot and dry in summer with long, sunny days. Winters are moist and often blanketed with heavy fog. The broad, flat valley is ringed by the Diablo and Coast Ranges on the west and the Sierra Nevada foothills on the east. Habitat includes vernal pools, valley sink scrub and saltbush, freshwater marsh, grasslands, arid plains, orchards, and oak savannah. The growth of agriculture in the Central Valley has converted much of the historic native grassland, woodland, and wetland to farmland.

The major river is the San Joaquin, with tributaries of the lower Stanislaus, Tuolumne, Merced, and Fresno rivers. The California Aqueduct extends the entire length of the bioregion. The southern portion of the bioregion includes the Kings, Kaweah, and Kern rivers, which drain into closed interior basins. No significant rivers or creeks drain into the valley from the Coast Range.

#### Plants and Wildlife

Historically, millions of acres of wetlands flourished in the bioregion, but stream diversions for irrigation dried all but about 5 percent. Precious remnants of this vanishing habitat are protected in the San Joaquin Valley bioregion in publicly owned parks, reserves, and wildlife areas. Seasonal wetlands are found at the Kern National Wildlife Refuge west of Delano, owned by the U.S. Fish and Wildlife Service. It attracts a variety of ducks, shorebirds, and song birds, as well as peregrine falcons.

The Tule Elk State Reserve west of Bakersfield, owned by the state Department of Parks and Recreation, features the habitat of the tule elk, which is natural grassland with ponds and marshes. The reserve sustains four endangered species: the San Joaquin kit fox, blunt-nosed leopard lizard, San Joaquin antelope squirrel, and Tipton kangaroo rat; the threatened plant Hoover's woolystar; and other rare species, such as western pond turtles, tricolored blackbird, and northern harrier. Endangered species of the bioregion also include the California tiger salamander, Swainson's hawk, and giant and Fresno kangaroo rat. Other rare species include the western yellow-billed cuckoo and valley elderberry longhorn beetle.

About one-fifth of the state's remaining cottonwood and willow riparian forests are found along the Kern River in the South Fork Wildlife Area. Great blue herons, beavers, coyotes, black bears, mountain lions, red-shouldered hawks, and mule deer can be seen in the wildlife area. Other wildlife viewing sites are Millerton Lake State Recreation Area west of Madera, Little Panoche Wildlife Area near Los Banos, and the Valley Grasslands of Merced County, which attract 500,000 to 1 million birds each winter to privately owned lands and lands owned by the CDFW and Parks and Recreation and the U.S. Fish and Wildlife Service. The San Luis Dam and Reservoir area, jointly operated by the state Department of Water Resources and U.S. Bureau of Reclamation, draws wintering bald eagles, abundant ducks, gopher snakes, San Joaquin kit foxes, and black-tailed deer.

Rare plants in the bioregion include Mason's lilaeopsis, San Joaquin woollythreads, and California hibiscus.

### **Central Coast Bioregion**

The Central Coast bioregion features coastal scenery, with a mild, seasonally moist, and sometimes foggy climate that favors rich farmland and vineyards (CERES, 1996). This highly agricultural region is famous for artichokes, garlic, and an array of fruits and vegetables. Other industries include wine-making, dairy, and cattle ranching. The coast supports a brisk fishing industry, and oil production along the southern end of the bioregion.

#### Industries

The bioregion extends some 300 miles from just north of Santa Cruz to just south of Santa Barbara, and inland to the floor of the San Joaquin Valley. It encompasses the counties of Santa Cruz, Monterey, San Benito, Santa Barbara, and portions of Los Angeles, San Luis Obispo, Fresno, Merced, Stanislaus, and Ventura. The region includes military installations Fort Ord, Camp Roberts, and Vandenburg Air Force Base. The geography offers coastal mountain ranges including the Santa Lucia and Santa Ynez, and coastal sand dunes. Vegetation includes chaparral, mixed hardwood and redwood forests in the bioregion's northern coastal area, and oak woodlands. The Los Padres National Forest covers much of the southern portion of the bioregion. The Salinas and Cuyama rivers feed the bioregion's two major watersheds.

### **Mojave Desert Bioregion**

The Mojave bioregion is one of the largest bioregions in the state, and a desert showcase (CERES, 2011g). The eastern boundary is contiguous with the borders of Nevada and Arizona. To the north and west, the Mojave borders the Sierra bioregion, and to the south, it is bounded by the South Coast and Colorado Desert bioregions.

#### Location, Cities, People

Seven counties make up the Mojave bioregion: nearly all of San Bernardino, most of Inyo, the southeastern tips of Mono and Tulare, the eastern end of Kern, northeastern desert area of Los Angeles, and a piece of northern-central Riverside County. The largest cities are Palmdale – one of the fastest-growing communities in the state – Victorville, Hesperia, Ridgecrest, and Barstow. The Mojave bioregion, historically a sparsely populated expanse of desert, had nearly 612,000 people as of the 1990 census, but is growing rapidly, as urban congestion and housing costs push people farther into the open areas.

Native Americans lands in the Mojave bioregion include the Chemehuevi Indian Reservation on the Colorado River, Twentynine Palms Indian Reservation, Fort Mojave Indian Reservation, and Fort Mojave Trust Lands, which both straddle the California-Nevada border.

#### Industries

The Mojave bioregion is the home of three national parks under the National Park Service: Death Valley, East Mojave, and Joshua Tree. The state Department of Parks and Recreation manages the Providence Mountains State Recreational Area near Goffs in eastern San Bernardino County, and the U.S. Fish and Wildlife Service operates Havasu National Wildlife Refuge on the Colorado River near Lake Havasu.

Military installations include Edwards Air Force Base in Kern, Los Angeles, and San Bernardino counties; Twentynine Palms Marine Corps Air Ground Combat Center, Fort Irwin Military Reservation, Inyokern Naval Ordnance Test Station, and China Lake U.S. Naval Ordnance Test Station in San Bernardino, Inyo, and the eastern end of Kern counties. Much of the desert is under the U.S. Bureau of Land Management, which manages the Desert Tortoise Natural Area northeast of Palmdale, and Harper Lake near Barstow. The Bureau of Land Management has created a multi-agency, multi-species plan for the desert that designates certain areas for habitat, multiple uses, and development. It is designed to conserve habitat, foster economic development, and streamline the permitting process for development.

Major highways in the bioregion are Interstates 15, 40, U.S. Highway 395, and State Highways 18, 58, 62, and 127, and 247.

Mining, including lucrative gold mining, is a major industry in the Mojave bioregion. Off-road vehicle riding is a popular sport in the desert, which offers many trails across the plains and through the scrub. Ranching and livestock grazing are significant economic interests in this bioregion.

#### Climate and Geography

The Mojave bioregion is the western extension of a vast desert that covers Southern Nevada, the southwestern tip of Utah, and 25 million acres of Southern California, which is one quarter of the state. The climate is hot and dry in summer. Winters are cool to cold, depending on the elevation, with occasional rainstorms that can quickly turn a gulch or dry lake into a flash flood zone.

The landscape is mostly moderately high plateau with elevations averaging 2,000 to 3,000 feet and isolated peaks that exceed 6,000 and 7,000 feet. Though appearing barren and remote, the desert teems with biodiversity, and more than 90 percent is within three miles of a paved road or off-road vehicle track.

Palm oases provide water for wildlife, as do many streams and springs. In prehistoric times, the bioregion contained great desert lakes, which have long since evaporated and seeped underground. This bioregion has the lowest elevation in North America, 282 feet below sea level in Death Valley National Park. The Mojave, Amargosa, and Colorado Rivers are the largest rivers in this mostly arid bioregion.

#### Plants and Wildlife

Common habitats of the Mojave bioregion are: desert wash, Mojave creosote bush, scattered desert saltbush, Joshua tree scrub, alkali scrub, palm oasis, juniper-pinyon woodland, and some hardwood and

conifer forests at higher elevations. Cottonwood willow riparian forest is rare habitat in this bioregion, as is alkali marsh and open sandy dunes.

Rare animals include the Mohave ground squirrel, prairie falcon, Le Conte's thrasher, Nelson's bighorn sheep, gray vireo, desert tortoise, pale big-eared bat, Amargosa vole, and Mohave tui chub, an olivebrown and silver fish, and the cottontail marsh pupfish, found only in Death Valley National Park. Parks and recreation areas that provide water are the home of snowy plovers, least sandpipers, killdeer, white pelicans, teal, and thousands of migratory wading shore birds, as well as eagles, harriers, falcons, owls, coyotes, badgers, great blue herons, least Bell's vireos, red-tailed hawks, and Canada geese.

Rare plants include white bear poppy, Barstow woolly sunflower, alkali mariposa lily, Red Rock poppy, Mojave monkeyflower, and Stephen's beardtongue.

### **Colorado Desert Bioregion**

The Colorado Desert bioregion in the southeastern corner of California extends from the Mexican border north to San Bernardino County and the southern edge of the Joshua Tree National Park, east to the Colorado River and Arizona, and west into Riverside and San Diego counties (CERES, 2011h). This agriculturally rich bioregion is semi-arid, but heavily irrigated.

#### Location, Cities, People

With a population of about 375,000, according to 1990 census figures, the Colorado Desert is the second least populous of the ten bioregions. Only the Modoc bioregion has fewer people. The bioregion encompasses all of Imperial County, the southeastern portion of Riverside County, the eastern end of San Bernardino County, and the eastern portion of San Diego County. Its most prominent cities are Palm Springs, Rancho Mirage, El Centro, and the smaller, but landmark communities of Blythe, Coachella, and Calexico. The bioregion is home to the Fort Yuma Indian Reservation in Imperial County and Arizona, the Colorado River Indian Reservation in Riverside County, and the Campo and Manzanita Indian Reservations in San Diego County. Imperial County has the state's lowest median family income.

Major highways are Interstate 10 in Riverside County, Interstate 8 in Imperial and San Diego counties, and State Highways 111 and 115 in Imperial County.

#### Industries

Picacho State Recreation Area on the Arizona border, operated by the state Department of Parks and Recreation, offers boat rides on the Colorado River from which can be seen migratory cormorants, mergansers, white pelicans, and wintering bald eagles. Trails into the rugged backcountry lead to the habitat of desert bighorn sheep, feral burros, golden eagles, and nesting prairie falcons.

The Salton Sea National Wildlife Refuge features open water, salt marshes, freshwater ponds, and desert scrub which attract nearly 400 bird species, including great roadrunners, Gambel's quail, Albert's towhees, endangered Yuma clapper rails, egrets, plovers, northern pintails, Canada geese, snow geese, rough-legged hawks, peregrine falcon, terns, yellow-headed blackbirds, hooded orioles, and white-faced

ibises. The refuge is operated by the CDFW and Parks and Recreation, and the U.S. Fish and Wildlife Service.

Dos Palmas Preserve, near Indio, owned by the U.S. Bureau of Land Management, offers a lush desert oasis with a restored wetlands that accommodates endangered desert pupfish. The preserve attracts an array of wildlife, such as hooded orioles, warblers, snowy egrets, ospreys, American avocets, and horned lizards. The western fringe of the Imperial National Wildlife Refuge, located mostly in Arizona, is also in this bioregion.

Imperial County is one of the top-ranking agricultural counties in the state, a product from which is cotton. Military installations include the Chocolate Mountains Naval Aerial Gunnery Range and the Naval Desert Test Range.

#### Climate and Geography

The Colorado Desert is the western extension of the Sonoran Desert that covers southern Arizona and northwestern Mexico. It is a desert of much lower elevation than the Mojave Desert to the north, and much of the land lies below 1,000 feet elevation. Mountain peaks rarely exceed 3,000 feet. Common habitat includes sandy desert, scrub, palm oasis, and desert wash. Summers are hot and dry, and winters are cool and moist.

The Colorado River flows along the entire eastern boundary of the Colorado Desert bioregion on its way to Yuma, Ariz., where the two states and Mexico come together. The only other river of significant size in this bioregion is the polluted New River, which flows from Mexico into the Salton Sea, the region's largest body of water, on the border of Imperial and Riverside counties. The Salton Sea was created in 1905 when the Colorado River broke through an irrigation project and flooded a saline lake bed, creating an inland sea, which now lies about 235 feet below sea level and is some 35 miles long and 15 miles wide.

Anza Borrego Desert State Park located mostly in eastern San Diego County, but jutting into Imperial County, is the bioregion's largest recreation area, covering 600,000 acres. It offers more than 225 bird species and dozens of mammals, amphibians, and reptiles. Bighorn sheep can be seen there, as well as thrashers and owls.

#### Plants and Wildlife

Other species in the Colorado Desert are Yuma antelope ground squirrels, white-winged doves, muskrats, southern mule deer, coyotes, bobcats, and raccoons. Rare animals include desert pupfish, flat-tailed horned lizard, prairie falcon, Andrew's dune scarab beetle, Coachella Valley fringe-toed lizard, Le Conte's thrasher, black-tailed gnatcatcher, and California leaf-nosed bat. Rare plants include Orcutt's woody aster, Orocopia sage, foxtail cactus, Coachella Valley milk vetch, and crown of thorns.

### **South Coast Bioregion**

The South Coast bioregion is an area of starkly contrasting landscapes ranging from rugged coastal mountains, world-famous beaches, rustic canyons, rolling hills, and densely populated cities (CERES,

2011i). The bioregion extends from the southern half of Ventura County to the Mexican Border and east to the edge of the Mojave Desert. Two of California's largest metropolitan areas, Los Angeles and San Diego, are in this bioregion.

#### Location, Cities, People

Bounded on the north by the southern end of the Los Padres National Forest, the bioregion extends some 200 miles south to Mexico, east to the Mojave Desert and west to the Pacific Ocean. The bioregion encompasses all or part of six counties: the coastal half of Ventura County, all of Orange County, most of Los Angeles County, the southwestern edge of San Bernardino County, the western end of Riverside County, and the western two-thirds of San Diego County. Major cities include Los Angeles, San Diego, Long Beach, Santa Ana, Anaheim, Riverside, and San Bernardino. The South Coast, home to two of the state's largest cities, is the most populous bioregion with more than 16.1 million people, according to 1990 census figures.

Metropolitan Los Angeles, a major transportation hub, is criss-crossed by a network of freeways that have names as well as numbers. For example, Interstate 5, the main north-south highway in the state, is known in different segments as the Golden State Freeway, the Santa Ana Freeway, and the San Diego Freeway. Other major routes are Interstates, 8, 10, 15, 110, 210, 405, 605, and 805, U.S. 101, and State Highways 1 (the Pacific Coast Highway), 57, 60, 74, 76, 78, 91, 118, and 126.

As in much of California, the people of the South Coast bioregion reflect the state's cultural history. The Native American population includes many bands of Mission Indians, and the Spanish and Mexican heritage is evident in architecture, geographic names, and a large Spanish-speaking population. Rapid growth, employment opportunity, and a mild, mostly dry climate has attracted immigrants from all over the world, particularly in metropolitan Los Angeles.

#### Industries

Major industries include oil, agriculture, fishing, shipping, movies and television, banking and finance, computers, and aerospace, which has declined with the ending of the Cold War. Military installations include Camp Pendleton Marine Corps Base, El Toro Marine Corps Air Station, March Air Force Base, Miramar Naval Air Station, North Island Naval Air Station, and Point Mugu Naval Pacific Missile Test Center.

### Climate and Geography

The year-round mild climate and varied geographical features of the South Coast contribute to its great popularity. Hot dry summers with predictable wildfires are followed by wet winters with storms that can trigger mudslides on fire-denuded slopes. Smog remains a serious problem in the South Coast bioregion, particularly the Los Angeles basin, but air quality regulations have helped to control it.

The South Coast bioregion is a study in contrasts, ocean and desert, flatlands and mountains, including 11,500-foot San Gorgonio Peak in Riverside County. Major rivers and their watersheds are: the Santa Clara, Los Angeles, Santa Ana, San Gabriel, San Luis Rey, San Jacinto, Santa Margarita, and San Diego.

Publicly owned or managed lands include four national forests: the Angeles, Los Padres, Cleveland, and San Bernardino; numerous parks, state beaches, historic parks; and federal wilderness, recreation and wildlife areas, including Malibu Creek and Point Mugu State Parks, Bolsa Chica Ecological Reserve, Torrey Pines State Reserve, and Sweetwater and Tijuana National Wildlife Refuges. In San Diego, Orange and Riverside counties, the state's NCCP pilot program involving local, state, and federal partners is helping to protect the coastal sage scrub habitat of the threatened California gnatcatcher. In the Santa Monica Mountains, the National Park Service, Santa Monica Mountains Conservancy, and state Department of Parks and Recreation are helping to preserve spectacular habitat. In Ventura County, endangered California condors are protected at the Sespe Condor Sanctuary.

#### Plants and Wildlife

Tremendous urbanization in the South Coast bioregion has brought about the most intense effects on natural resources of any bioregion, resulting in alteration and destruction of habitat and proliferation of exotic or non-native species. In fact, the popular palm tree is not native to the Golden State. Habitat varies widely, from chaparral, juniper-pinyon woodland, and grasslands at lower elevations to mixed hardwood forest, southern oak, southern Jeffrey pine and southern yellow pine at higher levels. Along the coast, where real estate is especially prized, salt marshes and lagoons no longer are common habitat. However, efforts are underway from Ventura County to the Mexican border to preserve and restore coastal wetlands.

The bioregion is home to mountain lions, coyotes, badgers, grey foxes, kit foxes, black bears, raccoons, mule deer, hawks, herons, golden eagles, ospreys, peregrine falcons, desert iguanas, dolphins, whales, endangered brown pelicans, and California sea lions. Rare animals include the Stephen's kangaroo rat, monarch butterfly, San Diego horned lizard, Peninsula desert bighorn sheep, orange-throated whiptail, California least tern, Belding's savannah sparrow, least Bell's vireo, Santa Ana sucker, arroyo southwestern toad and Tehachapi pocket mouse.

Rare plants include San Diego barrel cactus, Conejo buckwheat, Plummer's mariposa lily, mountain springs bush lupine, Otay tarplant, Laguna Mountains jewelflower, San Jacinto prickly phlox, and Mt. Gleason Indian paintbrush.

## 7.2 California Ecosystems

The U.S. EPA has developed an ecoregion classification system derived and refined from Omernik (1987). The ecoregions are based on the premise that ecological regions can be identified through the analysis of the patterns and the composition of biotic and abiotic phenomena that affect or reflect

differences in ecosystem quality and integrity.<sup>68</sup> Biotic and abiotic phenomena include geology, physiography, vegetation, climate, soils, land use, wildlife, and hydrology. There are four different levels of ecoregions, with level I being the coarsest and level IV being the most detailed. In California, there are twelve level III ecoregions (Figure 15). The twelve level III ecoregions of California are described below.<sup>69</sup>

<sup>&</sup>lt;sup>68</sup> <u>http://www.epa.gov/wed/pages/ecoregions.htm</u> (accessed 1/30/2014)

 $<sup>^{69}</sup>$  Level III ecoregion descriptions verbatim from Word document located at

http://www.epa.gov/wed/pages/ecoregions/na\_eco.htm#Downloads (accessed 1/30/2014).

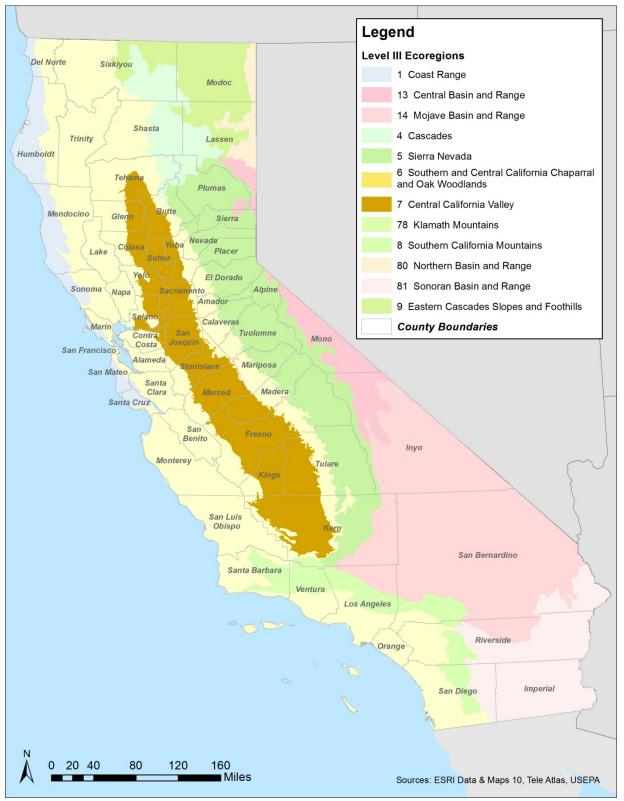


Figure 15: Level III Ecoregions of California (U.S. EPA, 2013a)

### **Coast Range**

The low mountains of the Coast Range of western Washington, western Oregon, and northwestern California are covered by highly productive, rain-drenched coniferous forests. Sitka spruce forests originally dominated the fog-shrouded coast, while a mosaic of western red cedar, western hemlock, and seral Douglas-fir blanketed inland areas. Today, Douglas-fir plantations are prevalent on the intensively logged and managed landscape. In California, redwood forests are a dominant component in much of the region. In Oregon and Washington, soils are typically Inceptisols and Andisols, while Alfisols are common in the California portion. Landslides and debris slides are common, and lithology influences land management strategies. In Oregon and Washington, slopes underlain by sedimentary rock are more susceptible to failure following clear-cutting and road building than those underlain by volcanic rocks. Coastal headlands, high and low marine terraces, sand dunes, and beaches also characterize the region.

### Cascades

This mountainous ecoregion stretches from the central portion of western Washington, through the spine of Oregon, and includes a disjunct area in northern California. It is underlain by Cenozoic volcanics and much of the region has been affected by alpine glaciation. In Oregon and Washington, the western Cascades are older, lower, and dissected by numerous, steep-sided stream valleys. A high plateau occurs to the east, with both active and dormant volcanoes. Some peaks reach over 14,000 feet. Soils are mostly of cryic and frigid temperature regimes, with some mesic soils at low elevations and in the south. Andisols and Inceptisols are common. The Cascades have a moist, temperate climate that supports an extensive and highly productive coniferous forest that is intensively managed for logging. At lower elevations in the north, Douglas-fir, western hemlock, western red cedar, big leaf maple, and red alder are typical. At higher elevations, Pacific silver fir, mountain hemlock, subalpine fir, noble fir, and lodgepole pine occur. In southern Oregon and California, more incense cedar, white fir, and Shasta red fir occur along with other Sierran species. Subalpine meadows and rocky alpine zones occur at highest elevations.

### Sierra Nevada

The Sierra Nevada is a mountainous, deeply dissected, and westerly tilting fault block. The central and southern part of the region is largely composed of granitic rocks that are lithologically distinct from the mixed geology of the Klamath Mountains (78) and the volcanic rocks of the Cascades (4). In the northern Sierra Nevada, however, the lithology has some similarities to the Klamath Mountains. A high fault scarp divides the Sierra Nevada from the Northern Basin and Range (80) and Central Basin and Range (13) to the east. Near this eastern fault scarp, the Sierra Nevada reaches its highest elevations. Here, moraines, cirques, and small lakes are common and are products of Pleistocene alpine glaciation. Large areas are above timberline, including Mt. Whitney in California, the highest point in the conterminous United States at nearly 14,500 feet. The Sierra Nevada casts a rain shadow over Ecoregions 13 and 80 to the east. The ecoregion slopes more gently toward the Central California Valley (7) to the west. The vegetation grades from mostly ponderosa pine and Douglas-fir at the lower

elevations on the west side, pines and Sierra juniper on the east side, to fir and other conifers at the higher elevations. Alpine conditions exist at the highest elevations. Large areas are publicly-owned federal land, including several national parks.

### **Central California Foothills and Coastal Mountains**

The primary distinguishing characteristic of this ecoregion is its Mediterranean climate of hot dry summers and cool moist winters, and associated vegetative cover comprising mainly chaparral and oak woodlands; grasslands occur in some lower elevations and patches of pine are found at higher elevations. Surrounding the lower and flatter Central California Valley (7), most of the region consists of open low mountains or foothills, but there are some areas of irregular plains and some narrow valleys. Large areas are in ranch lands and grazed by domestic livestock. Relatively little land has been cultivated, although some valleys are major agricultural centers such as the Salinas or the wine vineyard center of Napa and Sonoma.

### **Central California Valley**

Flat, intensively farmed plains with long, hot dry summers and mild winters distinguish the Central California Valley from its neighboring ecoregions that are either hilly or mountainous, forest or shrub covered, and generally nonagricultural. It includes the flat valley basins of deep sediments adjacent to the Sacramento and San Joaquin rivers, as well as the fans and terraces around the edge of the valley. The two major rivers flow from opposite ends of the Central Valley, flowing into the Delta and into San Pablo Bay. It once contained extensive prairies, oak savannas, desert grasslands in the south, riparian woodlands, freshwater marshes, and vernal pools. More than half of the region is now in cropland, about three fourths of which is irrigated. Environmental concerns in the region include salinity due to evaporation of irrigation water, groundwater contamination from heavy use of agricultural chemicals, wildlife habitat loss, and urban sprawl.

### **Southern California Mountains**

Similar to other ecoregions in central and southern California, the Southern California Mountains have a Mediterranean climate of hot dry summers and moist cool winters. Although Mediterranean types of vegetation such as chaparral and oak woodlands predominate in this region, the elevations are considerably higher, the summers are slightly cooler, and precipitation amounts are greater than in adjacent ecoregions, resulting in denser vegetation and some large areas of coniferous woodlands. In parts of the Transverse Range, a general slope effect causes distinct ecological differences. The southfacing slopes typically have higher precipitation (30-40 inches) compared to many of the north slopes of the range (15-20 inches), but high evaporation rates on the south contribute to a cover of chaparral. On the north side of parts of the ecoregion, lower evaporation, lower annual temperatures, and slower snow melt allows for a coniferous forest that blends into desert montane habitats as it approaches the Mojave Desert ecoregion boundary. Woodland species such as Jeffrey, Coulter, and Ponderosa pines occur, along with sugar pine, white fir, bigcone Douglas-fir, and, at highest elevations, some lodgepole and limber pines. Severe erosion problems are common where the vegetation cover has been destroyed by fire or overgrazing. Large portions of the region are National Forest public land.

### **Eastern Cascade Slopes and Foothills**

The Eastern Cascade Slopes and Foothills ecoregion is in the rainshadow of the Cascade Range (4). It has a more continental climate than ecoregions to the west, with greater temperature extremes and less precipitation. Open forests of ponderosa pine and some lodgepole pine distinguish this region from the higher ecoregions to the west where hemlock and fir forests are common, and the lower, drier ecoregions to the east where shrubs and grasslands are predominant. The vegetation is adapted to the prevailing dry, continental climate and frequent fire. Historically, creeping ground fires consumed accumulated fuel and devastating crown fires were less common in dry forests. Volcanic cones and buttes are common in much of the region. A few areas of cropland and pastureland occur in the lake basins or larger river valleys.

### **Central Basin and Range**

The Central Basin and Range ecoregion is composed of northerly trending, fault-block ranges and intervening, drier basins. In the higher mountains, woodland, mountain brush, and scattered open forest are found. Lower elevation basins, slopes, and alluvial fans are either shrub- and grass-covered, shrub-covered, or barren. The potential natural vegetation, in order of decreasing elevation and ruggedness, is scattered western spruce-fir forest, juniper woodland, Great Basin sagebrush, and saltbush-greasewood. The Central Basin and Range is internally-drained by ephemeral streams and once contained ancient Lake Lahontan. In general, Ecoregion 13 is warmer and drier than the Northern Basin and Range (80) and has more shrubland and less grassland than the Snake River Plain (12). Soils grade upslope from mesic Aridisols to frigid Mollisols. The land is primarily used for grazing. In addition, some irrigated cropland is found in valleys near mountain water sources. The region is not as hot as the Mojave Basin and Range (14) and Sonoran Basin and Range (81) ecoregions and it has a greater percent of land that is grazed.

### **Mojave Basin and Range**

Stretching across southeastern California, southern Nevada, southwest Utah, and northwest Arizona, Ecoregion 14 is composed of broad basins and scattered mountains that are generally lower, warmer, and drier than those of the Central Basin and Range (13). Its creosotebush-dominated shrub community is distinct from the saltbush–greasewood and sagebrush–grass associations that occur to the north in the Central Basin and Range (13) and Northern Basin and Range (80); it is also differs from the palo verde–cactus shrub and saguaro cactus that occur in the Sonoran Basin and Range (81) to the south. In the Mojave, creosotebush, white bursage, Joshua-tree and other yuccas, and blackbrush are typical. On alkali flats, saltbush, saltgrass, alkali sacaton, and iodinebush are found. On mountains, sagebrush, juniper, and singleleaf pinyon occur. At high elevations, some ponderosa pine, white fir, limber pine, and bristlecone pine can be found. The basin soils are mostly Entisols and Aridisols that typically have a thermic temperature regime; they are warmer than those of Ecoregion 13 to the north. Heavy use of off-road vehicles and motorcycles in some areas has made the soils susceptible to wind and water erosion. Most of Ecoregion 14 is federally owned and grazing is constrained by the lack of water and forage for livestock.

### Klamath Mountains and California High North Coast Range

This physically and biologically diverse ecoregion covers the highly dissected ridges, foothills, and valleys of the Klamath and Siskiyou mountains. It also extends south in California to include the mixed conifer and montane hardwood forests that occur on mostly mesic soils in the North Coast Range mountains. The region's mix of granitic, sedimentary, metamorphic, and extrusive rocks contrasts with the predominantly volcanic rocks of the Cascades (4) to the east. It was unglaciated during the Pleistocene epoch, when it served as a refuge for northern plant species. The regions diverse flora, a mosaic of both northern Californian and Pacific Northwestern conifers and hardwoods, is rich in endemic and relic species. The mild, subhumid climate of the Klamath Mountains is characterized by a lengthy summer drought.

### **Northern Basin and Range**

The Northern Basin and Range consists of dissected lava plains, rocky uplands, valleys, alluvial fans, and scattered mountain ranges. Overall, it is cooler and has more available moisture than the Central Basin and Range (13) to the south. Ecoregion 80 is higher and cooler than the Snake River Plain (12) to the northeast in Idaho. Valleys support sagebrush steppe or saltbush vegetation. Cool season grasses, such as Idaho fescue and bluebunch wheatgrass are more common than in Ecoregion 13 to the south. Mollisols are also more common than in the hotter and drier basins of the Central Basin and Range (13) where Aridisols support sagebrush, shadscale, and greasewood. Juniper woodlands occur on rugged, stony uplands. Ranges are covered by mountain brush and grasses (e.g. Idaho fescue) at lower and midelevations; at higher elevations aspen groves or forest dominated by subalpine fir can be found. Most of Ecoregion 80 is used as rangeland. The western part of the ecoregion is internally drained; its eastern stream network drains to the Snake River system.

### **Sonoran Basin and Range**

Similar in topography to the Mojave Basin and Range (14) to the north, this ecoregion contains scattered low mountains and has large tracts of federally owned lands, a large portion of which are used for military training. However, the Sonoran Basin and Range is slightly hotter than the Mojave and contains large areas of palo verde-cactus shrub and giant saguaro cactus, whereas the potential natural vegetation in the Mojave is largely creosote bush. Other typical Sonoran plants include white bursage, ocotillo, brittlebush, creosote bush, catclaw acacia, cholla, desert saltbush, pricklypear, ironwood, and mesquite. Winter rainfall decreases from west to east, while summer rainfall decreases from east to west. Aridisols and Entisols are dominant with hyperthermic soil temperatures and extremely aridic soil moisture regimes.

## 7.3 General Hydrology

Using data from California EcoAtlas<sup>70</sup>, State Water Board staff estimate that there are almost 4 million acres of wetlands and other waters throughout California. Table 7-1shows the area of waters by type and region.

<sup>&</sup>lt;sup>70</sup> California EcoAtlas is an interactive web based mapping tool that provides access to information for wetland management. http://www.ecoatlas.org/

Table 7-1: Area of Wetlands and other waters (in acres) by Water Board Region										
Habitat Type	Central Coast	Central Valley	Colorado River	Lahontan	Los Angeles	North Coast	San Diego	San Francisco Bay	Santa Ana	Total
Beach, Dune, and Rocky Shore	8,849	58	0	0	2,661	8,813	2,589	3,250	871	27,092
Fluvial Channel	0	32,068	0	223	0	515	0	3,028	0	35,835
Lake, Reservoir and associated vegetation	24,102	588,500	273,175	673,525	13,334	67,655	12,332	16,494	12,153	1,681,269
Managed and Muted Tidal Habitats	311	0	0	0	9	0	926	0	29	1,275
Playa	0	6	92,510	41,802	0	0	0	6,986	0	141,304
Estuarine Pond (many of these are managed, but not all)	0	0	0	0	0	0	0	24,768	0	24,768

Table 7-1: Area of Wetlands and other waters (in acres) by Water Board Region										
Habitat	Central	Central	Colorado	Lahontan	Los	North	San	San	Santa	Total
Туре	Coast	Valley	River		Angeles	Coast	Diego	Francisco Bay	Ana	
Pond and associated vegetation	64,666	767,241	34,679	320,710	23,318	157,279	36,551	69,234	7,542	1,481,219
Slope and Seep Wetlands	0	111	0	2,251	0	1,544	0	5,691	0	9,597
Subtidal Water	1,918	446	0	0	5,580	13,399	14,055	257,643	2,118	295,158
Tidal Channel	0	36,291	0	0	0	0	0	825	0	37,116
Tidal Flat and Marsh Panne	1,697	14	0	0	527	8,114	1,181	38,476	233	50,243
Tidal Marsh	3,467	64	0	0	1,529	6,641	1,830	43,764	1,052	58,347
Vernal Pool		41,410	0	0	0	2,629	0	5,090	0	49,129
Total	105,010	1,466,209	400,364	1,038,511	46,957	266,589	69,465	475,249	23,998	3,892,353
Source: California EcoAtlas; data based on landscape profiles (at the HUC-8 level) in California.										

Most of California is within one hydrological region as defined by the United States Geological Survey (USGS), but that region is further divided into the major bioregions described in section 7.1, with 153 hydrological cataloging units (moderate-sized watersheds; Planert and Williams, 1995).<sup>71</sup>

Since the ultimate determinants of the availability of surface and groundwater resource within the individual Regional Water Boards is the climatic pattern, this section provides a brief overview of the key hydrological elements for California.

### **Precipitation**

Much of the climatic variation in the state results from the patterns of global weather systems, oceanic influences, and the location and orientation of the mountains. As shown in Figure 16, northern California is much wetter than southern California, with more than 70% of the average annual precipitation and runoff occurring in the northern part of the state (California Department of Water Resources (DWR), 2003).

On average, about 75% of the annual precipitation in the state falls between November and March, with about 50% occurring between December and February. However, amounts of precipitation vary greatly from year to year, which can often make the services of surface water supplies undependable. The extreme northern part of California has slightly wetter summers than the rest of the state. Fog also occurs frequently on the coast and provides some additional moisture that is used primarily by vegetation.

Currently, California is in an extended dry period. Since 2007, there have been seven dry years, with record warm temperatures reducing normal snowpack levels. 2014 was the warmest year in 121 years recorded for California. Drought conditions were reached in 2012 and, although 2016 has been a wet year, the four-year drought still persists.

<sup>&</sup>lt;sup>71</sup> Further data and descriptions of the individual watersheds are available online from USGS (2011).

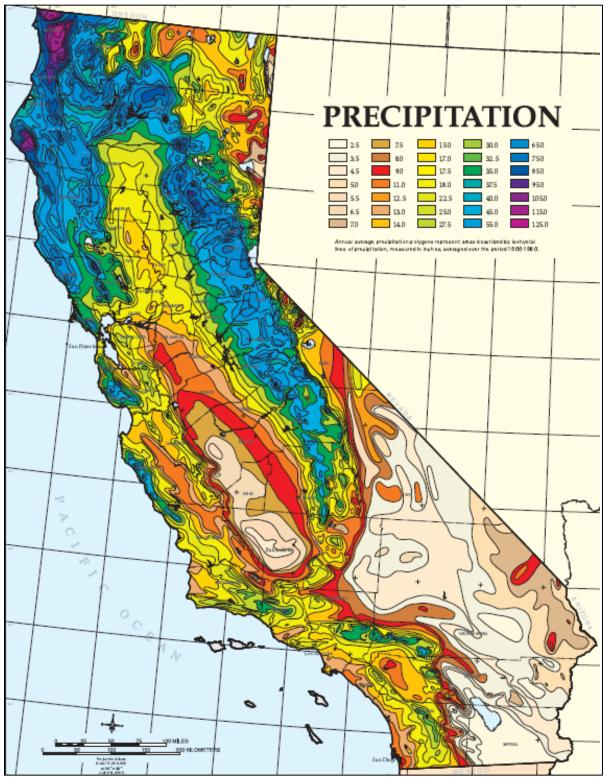


Figure 16. Annual Precipitation Rates in California (CDF, 2011)

### Runoff

Runoff is the amount of water left from precipitation that can be measured as streamflow after losses to evaporation, transpiration by plants, and the replenishment of storage within the aquifers (Planert and Williams, 1995). The areal distribution of runoff closely follows the areal distribution of precipitation. Runoff is greatest in the mountains (exceeding 40 inches per year in many areas), where the majority of precipitation falls as snow, which melts during the spring and runs off with minimal evapotranspiration. In contrast, the basins in the arid parts of southeastern California have virtually zero runoff because most precipitation due to high rates of evaporation. However, high-intensity storms or rapid snowmelt in the mountains that border the basins may cause flash floods that reach the floors of the basins. Coastal areas have a direct relation between the amount of precipitation and runoff.

### Water Surplus and Deficit

The relation between precipitation and evapotranspiration is a major factor in water availability. If annual precipitation exceeds annual potential evapotranspiration, then there is a net surplus of water and streamflow is perennial. Water is available to recharge aquifers only at times when precipitation or snowmelt is greater than actual evapotranspiration. However, annual potential evapotranspiration can exceed annual precipitation, which causes a net deficit of water. A net annual moisture deficit is present almost everywhere in California except the northern California coast (which receives considerable rainfall from winter storms) and the mountainous regions of northern and east-central California.

In most of southern California, nearly all streams that arise in the mountains are ephemeral and lose flow to alluvial aquifers within a short distance of where the streams leave the mountains and emerge onto the valley floors. Before the inception of agriculture, the largest rivers in the vast Central Valley of California overflowed their banks during periods of peak winter flows and formed extensive marshlands. An elaborate flood control system and the lowering of the water table by withdrawals for irrigation now keep these rivers within their banks and have significantly affected the distribution of riparian wetlands.

## 7.4 Hydrologic Regions of California

Hydrologists divide California into hydrologic regions (Figure 17). The Regional Water Boards are defined (for the most part<sup>72</sup>) by the boundaries of these hydrologic regions, as described in Water Code §13200. Hydrologic regions are further divided into hydrologic units, hydrologic areas, and hydrologic subareas.

<sup>&</sup>lt;sup>72</sup> The South Coast hydrologic region is divided among 3 Regional Water Boards (Los Angeles, Santa Ana, and San Diego) because it is the most populous area of the state.

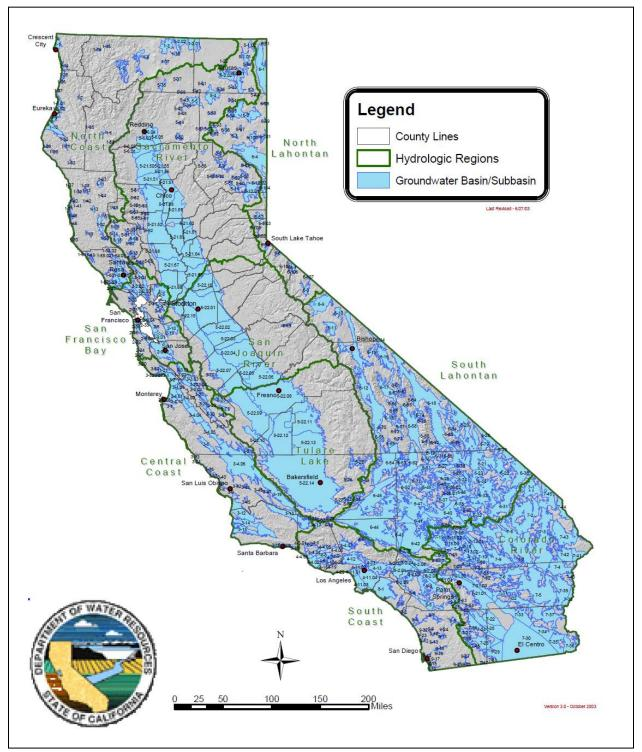


Figure 17. Hydrologic Regions and Groundwater in California (California DWR, 2003)

### North Coast Hydrologic Region

A majority of the surface water in the North Coast hydrologic region is committed to environmental uses because of the "wild and scenic" designation of most of the region's rivers. Average annual precipitation in this hydrologic region ranges from 100 inches in the Smith River drainage to 29 inches in the Santa Rosa area.

Waterbodies that provide municipal water include the Smith, Mad, and Russian Rivers. Areas providing agricultural water are more widespread than those for domestic, municipal and industrial use, as they occur in all of the hydrologic units within the region. Many of the smaller communities and rural areas are generally supplied by small local surface water and groundwater systems. Water recreation occurs in all hydrologic units on both fresh and salt water, attracting over ten million people annually. Coastal areas receiving the greatest recreational use are the ocean beaches, the lower reaches of rivers draining to the ocean, and Humboldt and Bodega Bays. The Russian, Eel, Mad, Smith, Trinity, and Navarro Rivers and Redwood Creek provide the most freshwater recreational use.

Groundwater aquifers in the northeastern portion of the North Coast hydrologic region consist primarily of volcanic rock aquifers and some basin-fill aquifers. Coastal basin aquifers are predominantly found in the southern portion of this hydrologic region and along the northern coast. In general, though, a large percentage of this region is underlain by fractured hard rock zones that may contain localized sources of groundwater.

### San Francisco Bay Hydrologic Region

Major rivers in the San Francisco Bay hydrologic region include the Napa and Petaluma, which drain to San Francisco Bay. Although this is the smallest hydrologic region in the state, it contains the second largest human population. Coastal basin aquifers are the primary type of aquifer system in this region. These aquifers can be found along the perimeter of San Francisco Bay extending southeast into the Santa Clara Valley, as well as in the Livermore Valley. The northeastern portion of this region, which includes the eastern Sacramento–San Joaquin Delta, is underlain by a portion of the Central Valley aquifer system. The remaining areas in this region are underlain by fractured hard rock zones.

### **Central Coast Hydrologic Region**

Groundwater is the primary source of water in the Central Coast hydrologic region, accounting for approximately 75% of the annual supply. Most of the freshwater in this region is found in coastal basin aquifers, with localized sources of groundwater also occurring in fractured hard rock zones throughout the region.

### South Coast Hydrologic Region

The South Coast hydrologic region is divided among 3 Regional Water Boards because it is the most populous area of the state: Los Angeles, Riverside, and San Diego. Groundwater supplies approximately 23% of the region's water in normal years and about 29% in drought years. Like the Central Coast hydrologic region, the majority of aquifers in this region are coastal basin aquifers. In the eastern central portion of the region includes lies a small section of basin and range aquifer and the remainder of the region is comprises fractured hard rock zones.

### **Central Valley Hydrologic Region**

The Central Valley hydrologic region is the largest in California, and encompasses the three subregions described below.

### Sacramento River Hydrologic Subregion

The Sacramento River hydrologic subregion includes the entire drainage area of the Sacramento River, the largest river in California, and its tributaries. Groundwater in the northern half of this hydrologic subregion is, for the most part, contained in volcanic rock aquifers and some basin-fill aquifers. The southwestern half of this subregion is underlain by part of the Central Valley aquifer system. The remaining areas that comprise the southeastern half of the subregion and portions of the northern half of the subregion are underlain by fractured hard rock zones. Surface water quality in this hydrologic subregion is generally good. Groundwater quality in the Sacramento River subregion is also generally good, although there are localized problems.

### San Joaquin River Hydrologic Subregion

A portion of the Central Valley aquifer system underlies nearly all of the eastern half of the San Joaquin River subregion, while the western half of this subregion consists of fractured hard rock zones. The groundwater quality throughout this hydrologic region is generally good and usable for most urban and agricultural uses, although localized problems occur.

### Tulare Lake Hydrologic Subregion

A small area at the southern end of the Tulare Lake subregion is underlain by basin and range aquifers, while a majority of the western half is underlain by a portion of the Central Valley aquifer system. The eastern half, once again, consists of fractured hard rock zones.

### Lahontan Hydrologic Region

The Lahontan hydrologic region encompasses two subregions: the North Lahontan and the South Lahontan.

The North Lahontan hydrologic subregion consists of the western edge of the Great Basin, and water in the region drains eastward toward Nevada. Groundwater in the northern half of this subregion is primarily contained in basin-fill and volcanic rock aquifers, with some fractured hard rock zones. The southern half of this region is dominated by fractured hard rock zones, but small segments of basin and range aquifers also exist in this part of the subregion.

In general, the water quality in the North Lahontan hydrologic region is good. In basins in the northern portion of the region, groundwater quality is widely variable. The groundwater quality along these basin margins tends to be of higher quality, but the potential for future groundwater pollution exists in urban and suburban areas where single-family septic systems have been installed, especially in hard rock areas. Groundwater quality in the alpine basins ranges from good to excellent.

The South Lahontan hydrologic subregion is bounded on the west by the crest of the Sierra Nevada and on the north by the watershed divide between Mono Lake and East Walker River drainages; on the east by Nevada and the south by the crest of the San Gabriel and San Bernardino mountains and the divide between watersheds

draining south toward the Colorado River and those draining northward. The subregion includes all of Inyo County and parts of Mono, San Bernardino, Kern, and Los Angeles Counties.

The South Lahontan hydrologic subregion contains numerous basin and range aquifers, separated by fractured hard rock zones. Although the quantity of surface water is limited in the South Lahontan hydrologic subregion, the quality is very good, being greatly influenced by snowmelt from the eastern Sierra Nevada. However, at lower elevations, groundwater and surface water quality can be degraded, both naturally from geothermal activity, and as a result of human-induced activities. Drinking water standards are most often exceeded for TDS, fluoride, and boron content. Groundwater near the edges of valleys generally contains lower TDS content than water beneath the central part of the valleys or near dry lakes.

# 8. ENVIRONMENTAL IMPACTS

This section describes the potential environmental impacts of the Procedures in compliance with 23 CCR 3777 which requires that the Water Boards identify significant or potentially significant adverse environmental impacts of any state policy for water quality control proposed for board approval. This Staff Report evaluates the Procedures on a programmatic level. As such, this Staff Report is not as detailed as an environmental document would be for a specific project that would be regulated under the Procedures. State regulations allow a program-level environmental document to be prepared on a series of actions that can be characterized as one large project and related in connection with issuance of rules, regulations, plans, or other general criteria to govern the conduct of a continuing program (CEQA Guidelines,<sup>73</sup> §15168(a)(3)).

CEQA does not require individual project-level analysis until proposals for such projects exist (PRC 21159(d); 23 CCR 3777(c)), and the lead agency, with primary responsibility for those projects, will conduct any required analysis at that time. Lead agencies evaluating future projects subject to CEQA may draw upon the analytical approach or appropriate general impacts from this Staff Report for initial planning. However, the State Water Board expects future environmental reviews of projects that are subject to the requirements of the Procedures to identify project-specific environmental effects. At that time, the lead agency must identify any projectspecific environmental effects, and adopt all feasible mitigation for these effects, and if no feasible mitigation or alternatives are available the lead agency must adopt a statement of overriding considerations before approving the project.

Staff could not predict the exact nature of environmental impacts because such forecasting would require knowledge about future projects (e.g., scope, scale, location, and design) throughout the state.<sup>74</sup> However, the assessment below may be representative of the types and magnitude of most project-specific environmental impacts.

## 8.1 Aesthetics

CEQA requires that the lead agency consider aesthetics in determining the effects of a project. The purpose of assessing aesthetics is to identify and evaluate key visual resources in the project area and determine the degree of visual impact that would be attributable to a proposed project. For example, CEQA requires assessment of whether a project has the potential to affect or degrade scenic vistas (e.g., coastal vistas), scenic resources associated within a scenic highway, or the visual character or quality of a site and its surroundings.

**Table 8-1** lists the potential categorical impacts and determinations of significance.

<sup>73</sup> http://resources.ca.gov/ceqa/guidelines/

<sup>&</sup>lt;sup>74</sup> According to 23 CCR section 3777(c), the "environmental analysis shall take into account a reasonable range of environmental, economic, and technical factors, population and geographic areas, and specific sites, but the board shall not be required to conduct a site-specific project level analysis of the methods of compliance, which CEQA may otherwise require of those agencies who are responsible for complying with the plan or policy when they determine the manner in which they will comply."

Table 8-1. Aesthetics Categorical Impacts and Significance Determinations				
Impact Questions	Significance Determination			
i. Would the project have a substantial adverse effect on a scenic vista?	LTS			
ii. Would the project substantially damage scenic resources, including, but not limited to, trees, rock outcroppings, and historic buildings within a state scenic highway?	LTS			
iii. Would the project substantially degrade the existing visual character or quality of the site and its surroundings?	LTS			
iv. Would the project create a new source of substantial light or glare which would adversely affect day or nighttime views in the area?	LTS			
LTS=Less than significant				

The Procedures may lead to less alteration, filling, or dredging of wetlands and other waters of the state. The State Water Board intends for the Procedures to provide consistent identification of wetlands and strengthen efforts to avoid and minimize impacts to wetlands, and other waters of the state, through evaluation of alternatives to identify and implement the LEDPA. This consistency may result in a greater effort to avoid aquatic resource impacts and reduce discharge of dredged or fill materials, potentially resulting in the protection and retention of a greater proportion of natural wetlands, and other waters of the state, relative to existing practices. More of the natural landscape would be undisturbed and, as such, there would be less potential for impact to visual resources.

The Procedures could shift development to upland areas away from wetlands and other waters of the state, or to areas where development would not have occurred in the absence of the Procedures. However, the State Water Board does not have information on the location of future projects. In many cases, project proponents will consider potential impacts to aesthetics under the CEQA process.

Further, given the relatively small number of projects that would be regulated significantly differently under the Procedures compared to the existing regulatory framework, as described in Section 5 Project Background, the State Water Board determined that the effect of the Procedures on aesthetics would be less than significant.

## 8.2 Agriculture and Forest Resources

The Agriculture and Forest Resources category addresses the potential of a project to impact federal and state designated farmland and forest areas, and to convert these lands to other uses. More than 1.3 million acres of agricultural land in California has been converted to nonagricultural land use since 1984, according to the California Farmland Conversion Report for 2006 – 2008 (California Department of Conservation, 2011). This acreage represents an area larger in size than Merced County or a rate of one square mile every four days. The

largest losses have been in Prime Farmland and Grazing Land, while Unique Farmland has shown a small net increase since 1984.

Figure 18 shows a map of important farmland in 2010 created by the Farmland Mapping and Monitoring Program. Much of the state's important farmland is located in the Sacramento and San Joaquin Valleys extending from Red Bluff in the north to just past Bakersfield in the south. Much of the state's grazing land is in Tehama and Mendocino counties and along the edges of Sacramento and San Joaquin Valleys. The percentage of important farmland in the counties that have a projected growth rate of greater than 100% (as described in section 8.13) is Sutter: 73%; Madera: 42%; Kern: 17%; Yuba: 20%; San Joaquin: 67%; Merced: 47%; Imperial: 52%.

Figure 19 shows a map of federal lands in California, which include national forest. Much of the national forest land is located in the Sierra Nevada mountain range, as well as the Klamath Mountains in northern California. Some national forest land is also located in the Transverse and Peninsular mountain ranges in southern California.

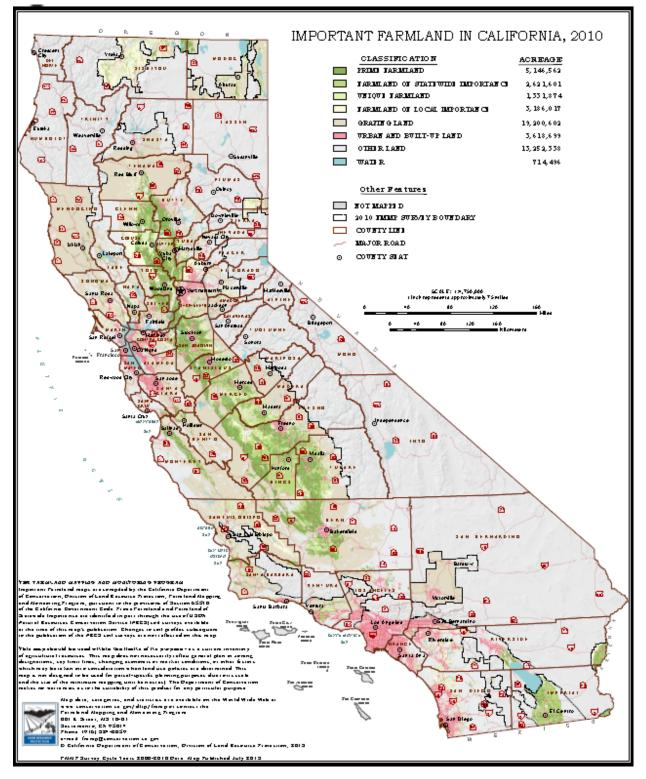
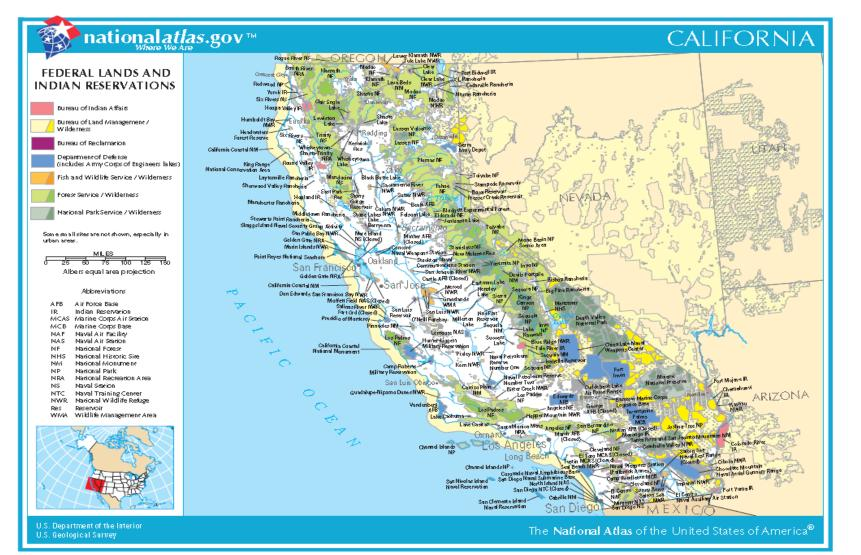


Figure 18. Important Farmland in California, 2010 (Source: Farmland Mapping and Monitoring Program)



Section 8: Environmental Impacts

Figure 19. Federal Lands and Indian Reservations in California

Table 8-2. Agriculture and Forestry Impacts and Significance Determinations					
Impact Questions	Significance Determination				
a) Would the project convert Prime Farmland, Unique Farmland, or Farmland of Statewide Importance (Farmland), as shown on the maps prepared pursuant to the Farmland Mapping and Monitoring Program of the California Resources Agency, to non-agricultural use?	LTS				
i. Would the project conflict with existing zoning for agricultural use, or a Williamson Act contract?	LTS				
<i>ii. Would the project conflict with existing zoning for, or cause rezoning of, forest land or timberland?</i>	LTS				
<i>iii.</i> Would the project result in loss of forest land or conversion of forest land to non-forest use?	LTS				
iv. Would the project involve other changes in the existing environment which, due to their location or nature, could result in conversion of Farmland, to non-agricultural use or conversion of forest land to non-forest use?	LTS				
LTS=Less than significant					

 Table 8-2 lists the potential categorical impacts and determinations of significance.

The CWA section 404(f) exempts certain farming, ranching, and silviculture activities as does the Procedures. Thus, these described activities and the effects of the activities on land conversion and zoning would not be subject to the Procedures.

As discussed above, the Procedures could shift proposed development to upland areas away from wetlands and other waters of the state, or to areas where development would not have occurred in the absence of the Procedures. The existing regulatory framework relevant to converting agricultural and forest land to other uses includes the California Land Conservation Act of 1965 (Government Code §51200 et seq.), commonly known as the Williamson Act. The Williamson Act provides a tax incentive for the voluntary enrollment of agricultural and open space lands in contracts between local government and landowners. The contract language restricts the land to agricultural and open space uses or other compatible uses defined in state law and local ordinances. Landowners would have to cancel Williamson Act contracts, and the land would have to be on the market for development, for such sites to be included in alternatives analyses to the dredge and fill of wetlands, and other waters of the state.

The State Water Board does not have information on the location of future projects. In many cases, project proponents will consider potential impacts to agricultural or forest resources under the CEQA process. Further, given the relatively small number of agricultural and forest land projects that would be regulated significantly differently under the Procedures compared to existing regulatory practices as

described above, the State Water Board determined that the effect of the Procedures on agriculture and forestry resources would be less than significant.

## 8.3 Air Quality

Under the CEQA Guidelines, the Air Quality evaluation considers the impacts of a project on ambient air quality and the exposure of people, especially sensitive individuals, to hazardous pollutant concentrations and/or possible violations of air quality standards or regional attainment of such standards. These pollutants include criteria pollutants and toxic air contaminants.<sup>75</sup>

**Table 8-3** lists the potential categorical impacts and determinations of significance.

Table 8-3. Air Quality Categorical Impacts and Significance Determinations					
Impact Questions	Significance Determination				
a) Would the project conflict with or obstruct implementation of the applicable air quality plan?	LTS				
i. Would the project violate any air quality standard or contribute substantially to an existing or projected air quality violation?	LTS				
<i>ii. Would the project expose sensitive receptors to substantial pollutant concentrations?</i>	LTS				
iii. Would the project result in a cumulatively considerable net increase of any criteria pollutant for which the project region is non-attainment under an applicable federal or state ambient air quality standard (including releasing emissions which exceed quantitative thresholds for ozone precursors)?	LTS				
iv. Would the project create objectionable odors affecting a substantial number of people?	LTS				
LTS = less than significant					

As discussed above, the Procedures could shift proposed development to upland areas away from wetlands and other waters of the state, or to areas where development would not have occurred in the absence of the Procedures. The use of construction equipment could result in some or all of the impacts listed above in areas where projects would not have been in the absence of the Procedures. Most of the

<sup>&</sup>lt;sup>75</sup> The criteria pollutants include those regulated by federal and state laws: ozone, carbon monoxide, suspended particulate matter, oxides of nitrogen, and sulfur dioxide. State regulations identify additional toxic air contaminants (i.e., particulate matter from diesel-fueled engines, asbestos, chlorinated organic compounds, metals, radon and iodine gas, and other contaminants).

counties with high projected growth rates as discussed in Section 7, "Environmental Setting," are also counties designated for nonattainment of national ambient air quality standards for one or more criteria air pollutants as of December 2013 (U.S. EPA, 2013b). Overall, however, small locational changes would not cause an increase in air emissions in California as the Procedures would not increase the total number of projects in California. In many cases, project proponents will consider potential impacts of air quality under the CEQA process.

Further, given the relatively small number of projects that would be regulated significantly differently under the Procedures compared to existing regulatory practices, the State Water Board determined that the effect of the Procedures on air quality would be less than significant.

## 8.4 Biological Resources

California contains a wide variety of terrestrial and aquatic habitats that are home to numerous indigenous and/or sensitive plant and animal species. This section focuses primarily on wetland habitats, but because the Procedures regulate all waters of the state, and may influence the location of future projects and the quantity of compensatory mitigation sites that may be constructed, most habitats in California are potentially relevant to this analysis. Section 7 describes the environmental setting in detail.

### **Wetland Habitats**

As noted in Section 5, "Project Background," wetlands serve numerous critical ecological functions. Wetlands provide habitat for a variety of plant and animal species, some of which are threatened or endangered. California historically had a vast quantity of wetlands, of which greater than 90 percent have been lost since European settlement. In recent years, largely due to compensatory mitigation policies, net wetland losses have slowed, but compensatory mitigation wetlands have not always succeeded in replicating the functions of the natural wetlands they replace.

Table 8-4 shows the acreage of wetlands in California by wetland type according to a report on the state's wetlands released by the California Natural Resources in 2010. The total in Table 8-4 is slightly higher than the total wetland acreage from EcoAtlas data shown in Table 8-4, or 2,175, 249 acres (all habitat types except fluvial channel, and lake, reservoir, and associated vegetation). The data from EcoAtlas comes from CARI v0, or the California Aquatic Resource Inventory. CARI represents a compilation of the best available local, regional, and statewide maps of surface waters. Datasets used in CARI include the National Wetland Inventory (NWI) of the U.S. Fish and Wildlife Service and the National Hydrography Dataset (NHD) of the U.S. Geological Survey, as well as maps from regional and local agencies. CARI is likely more accurate than the data from the 2010 State of the State Wetland Report, although CARI is still not a complete representation of California's wetlands as the maps contributing to CARI v0 vary in detail and accuracy, and they represent different time periods, different areas of the state, and different classification systems. These differences greatly complicate the efforts to accurately assess total amounts and over time as map base layers are updated. These measures will improve as

CARI v0 is replaced by CARI v1, which is based on a standardized mapping approach developed by statewide experts and implemented regionally to meet the needs of local land use planners and managers.

Palustrine wetlands, which are what most people think of when hearing the term "wetland," make up more than half of all wetlands in California. Most palustrine wetlands lack flowing waters and are dominated by vegetation, but the category also includes small, shallow wetlands without vegetation (Figure 20, Cowardin et al., 1979). The palustrine category covers a variety of wetlands including marsh, swamp, bog, fen, and prairie wetlands as well as small, shallow, permanent or intermittent waterbodies (Cowardin et al., 1979).

Table 8-4. Summary of Acreage by Wetland Type in California					
Wetland Type	Wetland Area (acres)				
Intertidal beaches and rocky shoreline	10,365				
Saline and brackish estuarine wetlands	159,534				
Palustrine (playas, ponds, wet meadows, etc.)	1,751,212				
Lacustrine (wetlands associated with lakes and reservoirs)	740,240				
Streams, rivers, canals, etc.	251,150				
Total	2,912,501				
Source: California Natural Resources Agency (2010)					

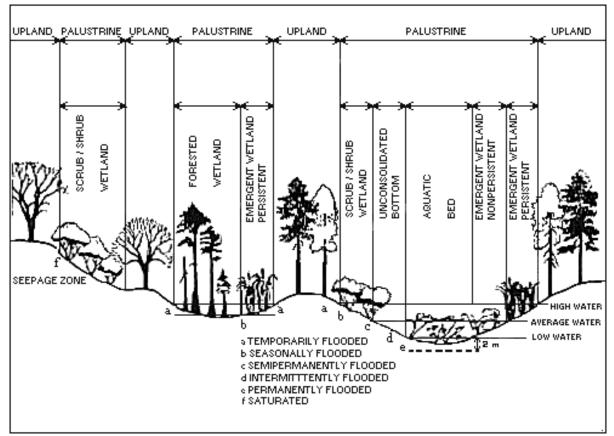


Figure 20. Distinguishing features and examples of habitats in the Palustrine System (Cowardin et al., 1979)

### **Biodiversity and Special Status Species**

Bunn et al. (2007) report that California has more biodiversity, in terms of number of species, than any other state in the country. The California Natural Diversity Database (CNDDB) tracks species endemic to the state. As of November 3, 2011, the CNDDB contained records for 13,374 species of animals, 44,554 species of plants, 179 species of lichens, 398 species of fungi, and 45 species of algae and diatoms (CNDDB, 2014). The list of species tracked in CNDDB is not comprehensive, so it is likely that numerous other species exist in the state.

Some of this biodiversity includes special status species listed as threatened or endangered at the federal or state level, or are otherwise considered to be rare or at risk in California. As of January 2011 (the most recent update to the list of special status animal species), there were 898 taxa of special status animals. As of April 2014, there were 149 state and/or federally listed threatened and endangered (T&E) animal species, of which 49 appear on both lists. As of April 2014 (the most recent update to the list of special status plant species), there were 32 bryophytes, 10 lichens, and approximately 2,200 vascular plants on the list (CNDDB, 2014). This list includes 218 state-listed T&E plants and 184 federally-listed T&E plants, with 122 of these appearing on both lists.

Nationally, wetlands comprise less than 10 percent of the landscape, but provide important habitat for 68 percent of T&E birds, 66 percent of T&E mussels, and 75 percent of T&E amphibians (Perkins et al. 2005). In California, wetlands support 41 percent of the state's rare and endangered species, including 55 percent of T&E animal species and 25 percent of T&E plant species (WEF 2000).

#### **Significance Determination**

Adverse environmental impacts to biological resources could be significant if, relative to the existing conditions, implementation of the Procedures would result in:

- Potential modification or destruction of habitat, breeding areas, or movement corridors for any special status species;
- Potential adverse impacts or any measurable degradation of wetlands, sensitive vegetation communities, riparian habitats, or protected habitats;
- Potential mortality of a number of members of any species substantial enough to affect a species' viability, abundance, or diversity, including any direct or indirect mortality of special status species;
- Potential conflicts with any provisions of an adopted NCCP, HCP, or other approved plan to conserve habitat; or
- Potential conflicts with any local ordinances designed to protect biological resources.

**Table 8-5** lists the potential categorical impacts and provides staff's determinations of significance.

Ta	Table 8-5. Biological Resources Categorical Impacts and Significance Determinations		
Impact Questions		Significance Determination	
a)	through habitat modification, on a	ny species identified as a candidate, n local or regional plans, policies, or	NI
	aquatic resource, in other sensitive natu	ave a substantial adverse effect on any cluding adjacent riparian habitat or ral community identified in local or cies, and regulations or by the CDFW or	NI
	State or federally-pr State regulations an limited to marsh, ve	ave a substantial adverse effect on rotected wetlands as defined by various ad §404 of the CWA (including but not ernal pool, coastal, etc.) through direct rological interruption or other means?	NI

iii.	Would the project have substantial interference with the movement of any native resident or migratory fish or wildlife species or within established native resident or migratory corridors, or impede the use of native wildlife nursery sites?	LTS
iv.	Would the project conflict with any local policies or ordinances protecting biological resources, such as tree preservation projects or ordinances?	NI
<i>v</i> .	Would the project conflict with the provision of an adopted HCP, NCCP, or other approved local, regional, or State plan?	NI
NI = No Impact		

The Procedures would provide consistent identification of wetlands, and strengthen efforts to avoid and minimize impacts to wetlands and other waters of the state through evaluation of alternatives to identify and implement the LEDPA. This consistency may result in a greater effort to avoid wetland impacts, potentially resulting in the protection and retention of a greater proportion of natural wetlands and other waters of the state relative to existing policy. The Procedures also require a watershed approach to mitigation and incentivize compliance with Water Board approved watershed plans by reducing mitigation requirements. Improved wetland protection may increase protection of species identified as a candidate, sensitive, or special status species.

The Procedures have the potential to shift projects or activities to upland areas away from wetlands. The State Water Board does not have information on the location of future projects or the effect of upland project locations relative to sensitive species or habitats. Given the relatively small number of projects that would be regulated significantly differently under the Procedures compared to the existing regulatory framework. For these reasons, the State Water Board determined that the effect of the Procedures on protected species would have no significant impact.

Similarly, the Procedures will strengthen efforts to avoid and minimize impacts to adjacent riparian habitats or state and federally-protected wetlands. This will result in the protection and retention of a greater proportion of these wetland and riparian areas relative to existing practices. Therefore, the Procedures would not have significant impact on these resources.

Adverse impacts to the movement of native resident or migratory fish or wildlife species are most likely to occur when natural habitats are altered or destroyed. The Procedures would increase protection of natural wetlands and other waters of the state; therefore, it would protect movements of native resident or migratory species in these habitats. The Procedures have the potential to shift projects or activities to upland areas away from wetlands and other waters of the state, and it is possible that projects could affect some migratory wildlife species within migratory corridors. The State Water Board does not have information on the location of future projects or the effect of upland project locations on wildlife migration. However, selection of the LEDPA would avoid more damaging impacts to the

movement of species. Accordingly, the State Water Board determined that the effect on the Procedures on ecological migration would be less than significant.

Finally, the Procedures would strengthen efforts to avoid and minimize impacts to wetlands and other waters of the state by requiring an evaluation of alternatives to identify and implement the LEDPA. This process will avoid or reduce conflicts with policies, regulations, and planning documents, including HCPs, NCCPs, or other similar plans. The Procedures would have no significant adverse impact for these issues.

### 8.5 Cultural Resources

The purpose of the cultural resources evaluation is to identify and evaluate the potential for a project to adversely affect paleontological, archaeological, and historical resources.<sup>76</sup> National, state, or local authorities may designate a cultural resource as significant. The resources of concern include, but are not limited to, fossils, prehistoric and historic artifacts, burials, sites of religious or cultural significance to Native American groups, and historic structures.

Table 8-6. Cultural Resources Categorical Impacts and Significance Determination		
Impact Questions	Significance Determination	
a) Would the project cause a substantial adverse change in the significance of a historical resource as defined in section 15064.5?	NI	
<i>i.</i> Would the project cause a substantial adverse change in the significance of an archaeological resource pursuant to section 15064.5?	NI	
<i>ii. Would the project directly or indirectly destroy a unique paleontological resource or site or unique geologic feature?</i>	NI	
iii. Would the project disturb any human remains, including those interred outside of formal cemeteries?	NI	
NI = No Impact		

**Table 8-6** lists the potential categorical impacts and determinations of significance.

<sup>&</sup>lt;sup>76</sup> The CEQA Guidelines section 15064.5 define a historical resource as: (1) a resource in the Register of Historical Resources; (2) a resource included in a local register of historical resources, as defined in PRC §5020.1(k) or identified as significant in a historical resource survey meeting the requirements of PRC §5024.1(g); or (3) any object, building, structure, site, area, place, record, or manuscript that a lead agency determines to be historically significant or significant to California. Archaeological resources may refer to an archaeological artifact, object, or site as defined in CEQA §21083.2.

The Procedures would potentially lead to less alteration, filling, or dredging of wetlands and other waters of the state. As a consequence of the adoption of the Procedures, more of the natural landscape adjacent to and including waters of the state would be undisturbed and as such, there would be less potential for impact to cultural resources associated with these areas.

The Procedures could shift development to upland areas away from wetlands and other waters of the state. However, the State Water Board does not have information on the location of future projects. In many cases, project proponents will consider potential impacts to cultural resources under the CEQA process. Also, selection of the LEDPA process, along with other relevant environmental regulations, would avoid selection of sites with adverse alternatives. Further, given the relatively small number of projects that would be regulated significantly differently under the Procedures compared to existing regulatory practices, the State Water Board determined that the effect of the Procedures on cultural resources would have no impact.

## 8.6 Geology and Soils

The changes associated with the Procedures would be implemented within the existing framework of regulations surrounding the maintenance of the state's soil resources. There are many regulatory protections and policies that address erosion and retention of natural topsoil. These include, but are not limited to: soil conservation and agricultural best management practices, permitting of excavation, construction, and road building activities, flood control and stormwater management and pollution prevention plans, forestry harvesting practices, and local land use regulations requiring counties and cities to adopt land use plans that address the conservation and development of soils among other natural resources. The resources of interest are the geologic conditions, soil resources, and surface and sub-surface features found in the state.

The topographic diversity within geological provinces combined with the geologic weathering process break down rock material to produce a variety of soils. Some of these soils are 'residual' in that they've formed in place above bedrock as opposed to being transported from elsewhere (Carle, 2010). However, sediments from the regular weathering of the state's mountain ranges are frequently carried via major river systems and deposited in areas of lower elevation (DeCourten, n.d.). The topographic diversity in California in combination with an abundance of exposed sandy soils encourages this phenomenon. As a result of this transport, California is relatively vulnerable to erosion (Natural Resource Conservation Service (NRCS), 2003). Erosion may also be the result of anthropogenic activities such as construction, land clearing, farming, forestry and hydrologic engineering (NRCS, 2003).

Table 8-7. Geology and Soils Categorical Impacts and Significance Determinations		
Impact Questions	Significance Determination	
a) Would the project expose people or structures to potential substantial adverse effects, including the risk of loss, injury, or death involving:	NI	
<ul> <li>Rupture of a known earthquake fault, as delineated on the most recent Alquist-Priolo Earthquake Fault Zoning Map issued by the State Geologist for the area or based on other substantial evidence of a known fault? Refer to Division of Mines and Geology Special Publication 42.</li> </ul>	NI	
ii. Strong seismic ground shaking?	NI	
iii. Seismic-related ground failure, including liquefaction?	NI	
iv. Landslides?	NI	
i. Would the project result in substantial soil erosion or the loss of topsoil?	LTS	
ii. Would the project be located on a geologic unit or soil that is unstable, or that would become unstable as a result of the project, and potentially result in on- or off-site landslide, lateral spreading, subsidence, liquefaction or collapse?	NI	
iii. Would the project be located on expansive soil, as defined in Table 18-1-B of the Uniform Building Code (1994), creating substantial risks to life or property?	NI	
iv. Would the project have soils incapable of adequately supporting the use of septic tanks or alternative waste water disposal systems where sewers are not available for the disposal of waste water?	NI	

**Table 8-7** lists the potential categorical impacts and determinations of significance.

The State Water Board expects that the Procedures would have no impacts relative to seismic risk issues (i.e., it would not increase the number or extent of populations or structures exposed to adverse seismic conditions). Therefore, this analysis is restricted to consideration of impacts to soil resources. Discussions of the decision-making regarding the level of significance for selected individual categorical impacts are provided below.

The State Water Board intends for the Procedures to provide consistent identification of wetlands, and strengthen efforts to avoid and minimize impacts to wetlands and other waters of the state through evaluation of alternatives to identify and implement the LEDPA. This consistency may result in the protection and retention of a greater proportion of natural wetlands and other waters relative to the

existing regulatory practices. Since trapping sediments moved by flooding or rain is a common service provided by wetlands and riparian areas, the Procedures would result in reduction of soil erosion in many locations.

The Procedures have the potential to shift projects to upland areas away from wetlands and other waters of the state. However, the State Water Board does not have information on the location of future projects or the effect of upland project locations on potential erosive soils. Also, selection of the LEDPA process, along with other relevant environmental regulations, would avoid selection of sites with adverse alternatives. In addition, given the relatively small number of projects that would be regulated significantly differently under the Procedures compared to existing regulatory practices, the State Water Board determined that the effect on the Procedures on erosion would be less than significant.

The Procedures may result in retaining intact more natural aquatic resources through a shift in development activities to upland areas. However, the State Water Board does not have information on the location of future projects or the effect of upland project locations on potential unstable or expansive soils. By directing development away from wetlands (and associated hydric soils), the Procedures should have no significant effect on the ability of development to support on-site wastewater disposal systems. Selection of the LEDPA under the Procedures, together with other appropriate local regulations (zoning, building codes, sanitary laws, etc.), would avoid selection of such alternatives. Overall, the State Water Board determined that the soil impact issues would not be significant.

## 8.7 Greenhouse Gas Emissions

The term "greenhouse effect" refers to the process by which greenhouse gases (GHGs), including CO<sub>2</sub>, methane, ozone, water vapor, nitrous oxide, and chlorofluorocarbons, insulate the earth by reflecting light and infrared radiation back to earth. Some GHGs are also stored ("sequestered") outside the atmosphere through natural processes. Two major natural providers of carbon sequestration include plants by assimilation of atmospheric carbon into structural organic carbon (vegetation, stems, roots) via photosynthesis, and the oceans via deposition of organic carbon in sediments at the ocean floor.

Human activities have increased atmospheric concentrations of GHGs both directly, through the emissions associated with combustion of fossil fuels, and indirectly, through the degradation and destruction of natural resources that sequester GHGs outside the atmosphere (i.e., carbon sinks). As atmospheric concentrations of GHGs continue to rise due to human activity, so will global climate change, which may increase average temperatures. These changes could have the following impacts:

• Human health impacts, including those associated with increased frequency of air quality issues, increased number of extreme heat events, and increased conditions favorable to disease vectors (World Health Organization, 2003; Intergovernmental Panel on Climate Change (IPCC), 2007);

- Sea level rise, resulting in increases in coastal flooding events (Heberger et al. 2009);
- Increased variability in local and regional weather patterns and flooding events (IPCC 2007);
- Increased water shortfalls as a result of decreased snowfall in the Sierra Nevada mountain range (California DWR, 2008); and
- Changes in habitat distributions, species ranges, and invasive species vulnerability (IPCC 2007).

Wetlands sequester atmospheric carbon in living vegetation and by converting fine rocks, sediments, and mineral deposits and litter to organic rich soils. Wetlands also release methane, a GHG, through the activity of bacteria present in flooded wetlands. Climate scientists debate whether wetlands are climate neutral where increases in carbon storage are offset by increases in methane production. However, there is general agreement that the role of wetlands in storing vast amounts of carbon, especially in peat land, is crucial to reducing atmospheric carbon.

For GHG emissions, a categorical impact is significant if, relative to existing policy, implementation of the Project would result in:

- Generation of significant quantities of GHG emissions, directly or indirectly, that may have a significant impact on the environment, or
- Conflict with any applicable plan, project, or regulation of an agency adopted for the purpose of reducing the emissions of GHGs.

Т	Table 8-8. Greenhouse Gas Emissions Categorical Impacts and Significance Determinations		
	Impact Questions	Significance Determination	
a	) Would the project generate greenhouse gas emissions, either directly or indirectly, that may have a significant impact on the environment?	LTS	
	i. Would the project conflict with any applicable plan, project, or regulation of an agency adopted for the purpose of reducing the emissions of greenhouse gases?	NI	

**Table 8-8** lists the potential categorical impacts and determinations of significance.

The Procedures would provide consistent identification of wetlands, and strengthens efforts to avoid and minimize impacts to wetlands, and other waters of the state, through evaluation of alternatives to identify and implement the LEDPA. As noted above, natural wetlands functions both as a carbon sink through sequestration and as a GHG source through natural methane release. However, the Procedures would retain current wetlands rather than increase wetland area, so the present carbon balance would be maintained. The Procedures have the potential to shift projects or activities to upland areas away from wetlands and other waters of the state. However, the State Water Board does not have information on the location of future projects. Changes in projects locations would not result in a net increase of GHG emissions because the Procedures would not increase the number of projects. Finally, there would be a relatively small number of projects that would be regulated significantly differently under the Procedures as compared to the existing regulatory practices. Accordingly, the State Water Board determined that the effect on the Procedures on GHG emissions would be less than significant.

The Procedures would increase preservation of natural wetlands and aquatic resources. Existing GHG plans, projects, and regulations, where applicable, are typically triggered by projects that alter existing resources. Therefore, the Procedures would have no significant impact on existing plans, projects, or regulations designed to reduce GHG emissions.

## 8.8 Hazards and Hazardous Materials

Although wetlands are responsible for a host of invaluable ecosystem services, these waters may also present hazards under specific circumstances. For example, significant concentrations of inorganic mercury are present in many of the soils and hydrologic systems in the state, and mercury is the most pervasive and problematic trace metal in the state's aquatic systems (Davis et al., 2007). In addition, as wetlands provide essential habitat for migratory bird species, these waters attract large bird populations. Proximity of a wetland area to an airstrip could present a bird strike hazard; the higher the concentration of birds in close proximity to an airfield, the higher the risk that a bird will strike an aircraft in a way that jeopardizes the lives of those onboard. Finally, the presence of wetland vegetation near urban areas may pose an increased risk of wildfire damage, especially if the wetland is unsaturated during the dry season and located in the arid southern regions of the state.

#### **Methylmercury Exposure**

Significant amounts of inorganic mercury have been released into the major water systems in the state, primarily into the Sacramento-San Joaquin Delta. The chief sources of inorganic mercury are mercury mining sites in the Coast Range, and gold mining operations in the Sierra Nevada and Klamath Mountains, which historically used mercury to enhance gold recovery (Alpers et al., 2005; Davis et al., 2007). After being released from historical mines, mercury travels in the form of surface water particulate matter, eventually settling throughout connected waterbodies. Mercury concentrations are highest in areas where historical mercury and gold mines were concentrated.

Once deposited in the surface sediments of waterbodies, sulfate- and iron-reducing bacteria process inorganic mercury compounds into methylmercury, a toxic compound that bioaccumulates in living species, posing serious health risks to humans from consumption of mercury-contaminated fish and game. The association of these formation processes within wetlands is well established (Lacerda and Fitzgerald, 2001). Habitats with the highest level of methylmercury production, concentration, and exposure to biota are those with periodic flooding periods separated by enough time for complete

drying to occur (Gilmour et al., 2003; St. Louis et al., 2004; Alpers et al., 2008). As such, the wetlands most likely to present methylmercury hazards are those that are periodically flooded and dried as well as wetlands located in or downstream of areas populated by historical mines.

#### Wildlife Hazards to Aircraft

Wildlife hazard in this context refers to the risk of 'bird strikes' or collisions between birds and aircraft. Most bird strikes do not result in any aircraft damage, but some have led to serious accidents involving aircraft of all sizes. According to Bird Strike Committee USA (2012), collisions between aircraft and birds and other wildlife result in over \$600 million in damage to United States civil and military aviation each year.

The risk of such bird strikes is heightened in areas of high aircraft traffic located near habitats that attract birds, such as wetlands. As a consequence, the Federal Aviation Administration (FAA) requires that commercial airports comply with its wildlife hazard mitigation measures to minimize hazardous wildlife attractions in consultation with a wildlife damage management biologist, and otherwise follow FAA guidelines to reduce the risks. Additionally, since information about whether projects are located in close proximity to airports is not available, the potential for this risk would be determined at the individual project level on a case-by-case basis. As airport operators are already required to comply with FAA guidelines regarding wildlife hazards, the appropriate mitigation measures are already incorporated at most airports.<sup>77</sup>

#### Wildfire Hazards to Populated Areas

Wildfire risk is a potential hazard in many parts of California. The California Department of Forestry and Fire Protection maps wildfire frequency and behavior statewide and has combined both analyses into a single assessment known as 'Fire Threat' (City of Roseville, 2005). Areas of high threat include large zones in Southern California, the central coast, lower elevations of the Sierra Nevada, and much of the northern interior of California. A significant amount of this fire threat is located near densely populated areas. Wetlands could contribute to wildfire risks under some circumstances, by providing fuel in the form of vegetation during dry periods.

Wildfire risk is influenced by the local terrain and climate conditions as well as the standing stock of vegetation that could provide fuel for wildfires during dry periods. As needed, the potential risk can be mitigated through fuel modification strategies consistent with local fire codes that protect populated areas from exposure to wildfires, along with other locally established best management practices.

<sup>&</sup>lt;sup>77</sup> Additionally, when applicable, proposed projects must comply with Public Resources Code section 21096, which requires that lead agencies utilize the Department of Transportation's Airport Land Use Planning Handbook to assist in the development of environmental impact reports.

#### **Significance Determination**

There are four categories for significance thresholds under hazards and hazardous materials, based on the nature of the categorical impacts: hazardous material exposure thresholds, wildlife hazard thresholds, wildfire risk thresholds, and response planning interference thresholds. Thresholds of significance are:

- An impact to hazardous materials exposure risks would be considered significant if the implementation of the Project would: a) result in the handling, storage, and treatment of hazardous materials, or b) provide for activities on or within 1,000 feet of a known contaminated site, or within 2,000 feet of a Superfund site;
- An impact to risk from bird strikes would be considered significant if the implementation of the Project presents any form of safety hazard to a nearby airport as specified in the FAA Code of Federal Regulations;
- An impact to risk from exposure to wildfire would be considered significant if the implementation of the Project prevents brush management requirements from being met;
- An impact to response planning interference would be considered significant if the implementation of the Project would substantially affect Police or Fire-Rescue response times.

Table 8-9. Hazards and Hazardous Materials Categorical Impacts and Significance           Determinations		
Impact Questions	Significance Determination	
a) Would the project create a significant hazard to the public or the environment through the routine transport, use, or disposal of hazardous materials?	NI	
i. Would the project create a significant hazard to the public or the environment through reasonably foreseeable upset and accident conditions involving the release of hazardous materials into the environment?	NI	
<ul> <li>Would the project emit hazardous emissions or handle hazardous or acutely hazardous materials, substances, or waste within ¼ mile of an existing or proposed school:</li> </ul>	NI	
iii. Would the project be located on a site which is included on a list of hazardous materials sites compiled pursuant to Government Code section 65962.5 and, as a result, would it create a significant hazard to the public or to the environment?	NI	
iv. and f) For a project located within an airport land use plan, where such a plan has not been adopted, within two miles of a public airport or public use airport, would the project result in a safety hazard for people residing or working in the project area. Or, for a project within the vicinity of a private airstrip, would the project result in a safety hazard for people residing or working in the project area?	LTS	
v. Would the project impair implementation of or physically interfere with an adopted emergency response plan or emergency evacuation plan?	NI	

Table 8-9 lists the potential categorical impacts and determinations of significance.

The State Water Board intends for the Procedures to provide consistent identification of wetlands and strengthen efforts to avoid and minimize impacts to wetlands, through evaluation of alternatives to identify and implement the LEDPA. This consistency may result in a greater effort to avoid wetland impacts and reduced discharge of dredged or fill material potentially resulting in the protection and retention of a greater proportion of natural wetlands relative to existing practices.

Although wetland areas are potential sites of mercury methylation, the Procedures would not create any additional mercury that is not already present in existing wetlands. Additionally, reducing the scale or frequency of discharge of dredged or fill material in wetland areas could reduce mercury exposure resulting from the disturbance and erosion of potentially mercury-rich sediments. Overall, the Procedures would not increase mercury concentrations or increase exposure compared to existing conditions.

Because the Procedures is intended to provide consistent identification of wetlands and strengthen efforts to avoid and minimize impacts to wetlands, and other waters of the state, the Procedures would result in fewer opportunities for spills, leaks, discharges (i.e., oil and gas used for construction equipment), emissions or transportation accidents involving hazardous materials within aquatic resource areas.

An increase in alternative project sites associated with the Procedures has the potential to shift projects or activities associated with hazardous materials to areas that may not have been developed in the absence of the Procedures. Determining whether use of alternative sites would result in changes in risk from hazardous materials is impossible to predict. However, selection of the LEDPA, along with other relevant environmental regulations, would ensure the selection of sites with the least adverse environmental impacts. In addition, the State Water Board determined that the effect on hazardous materials would be less than significant.

The Procedures are not expected to significantly increase existing wetland area nor result in a significant number of additional compensatory mitigation sites given the relatively small number of projects that would be regulated significantly differently under the Procedures compared to existing regulatory practices. The Procedures would thus have no impact on development of alternative sites within five miles of any airport and pose no added danger to air traffic safety. Accordingly, staff determined potential impacts due to air safety issues to be less than significant.

The Procedures would have no significant impact on implementation of an adopted emergency response plan or emergency evacuation plan because the Procedures do not override the requirements for project developers to ensure projects do not interfere with these plans.

## 8.9 Hydrology and Water Quality

California is divided into nine Regional Water Quality Control Boards based on major watersheds. The Water Boards share the responsibility for protecting water resources in the state. In addition to those reviewed in section 5.1, several other federal and state laws are designed specifically to protect the state's hydrologic resources associated with streams and water quality, including:

- Section 10 of the Rivers and Harbors Act (33 U.S.C. 401 et seq.);
- Executive Order 11988—Floodplain Management (United States Department of Transportation Order 5650.2; 23 C.F.R. 650, Subpart A.);
- CDFW Code (§1600–1616 [Streambed Alteration]); and
- Cobey-Alquist Flood Plain Management Act (Wat. Code §8400 et seq.)

Surface waters include permanent, intermittent and ephemeral ponds, lakes, reservoirs, coastal estuaries and lagoons, and sloughs. Surface waters include human-made water features such as aqueducts, salt evaporating ponds, and improved flood control or drainage channels. Surface waters are important for water supply, irrigation waters, assimilative capacity, and flood control. These waters provide important habitat for fish and wildlife species, support wetland and riparian areas, provide direct pathways connecting to downstream ecological or human resources, and provide locations for groundwater recharge.

Groundwater is found in subsurface water-bearing formations. A groundwater basin is defined as a hydrogeologic unit containing one large aquifer or several connected and interrelated aquifers. Groundwater basins, which do not necessarily coincide with surface drainage basins, are defined by surface features and/or geological features such as faults, impermeable layers, and natural or artificial divides in the water table surface. The elevation of groundwater varies with the amount of withdrawal and the amount of recharge to the groundwater basin.

High water quality supports the designated water uses of a waterbody. Water quality in California is high in the largely unpopulated mountainous source areas but may be adversely affected as it reaches lower elevation where human activities and anthropogenic land uses occur. Land use affects surface water and groundwater quality. Both point and nonpoint source discharges contribute contaminants to surface waters. Pollutant sources in urban areas include parking lots and streets, rooftops, exposed earth at construction sites, and landscaped areas. Pollutant sources in rural/agricultural areas primarily include farming, ranching, forestry, and mining operations.

Contaminants in runoff waters may include sediment, hydrocarbons (e.g., fuels, solvents, etc.), metals,<sup>78</sup> pesticides, bacteria, nutrients, and trash. The impacts of pollutants on aquatic systems are many and varied. Polluted runoff waters can result in impacts on aquatic ecosystems, public use, human health (from ground and surface water contamination), damage to and destruction of wildlife habitat, decline in fisheries, and loss of recreational opportunities.

As a result of the Procedures, potential adverse impacts on water quality may result from construction activity associated with building and compensatory mitigation activities (e.g., grading, which removes vegetation, exposing soil to wind and water erosion). A potential erosive condition occurs in areas with a combination of erosive soil types and steep slopes. Erosion can result in sedimentation that ultimately flows into surface waters. Small soil particles washed into streams can clog fish gills and smother spawning grounds and marsh habitat. Suspended small soil particulates can restrict light penetration into water and limit photosynthesis of aquatic biota.

<sup>&</sup>lt;sup>78</sup> Including mercury.

Based on the nature of the categorical impacts, significance thresholds can be divided into water quality significance thresholds, groundwater recharge significance thresholds, and hydrology significance thresholds, as follows.

- A water quality impact is significant if, relative to existing policy, implementation of the Procedures would result in increased potential for exceeding numeric water quality standards or narrative objectives or violation of the state "anti-degradation" water quality policy (i.e., lead to a reduced capacity of the waterbody to support its designated uses);
- A groundwater impact is significant if, relative to existing policy, implementation of the Procedures would result in depletion of groundwater supplies or interfere substantially with groundwater recharge such that there would be a net deficit in aquifer volume or a lowering of the local groundwater table;
- A hydrological impact is significant if, relative to existing policy, implementation of the Procedures would result in in alteration of the existing drainage patterns, cause significant flooding or erosional problems, or result in large volumes of polluted stormwater discharges;

Table 8-10. Hydrology and Water Quality Categorical Impacts and Significance Determinations		
Ir	mpact Questions	Significance Determination
a) Would the project violate an requirements?	ny water quality standards or waste discharge	NI
supplies or in recharge suc	roject substantially deplete groundwater hterfere substantially with groundwater h that there would be a net deficit in aquifer lowering of the local groundwater table level?	LTS
	roject substantially alter the existing drainage e site or area, resulting in increased sediment transport?	LTS
pattern of th	roject substantially alter the existing drainage e site or area, or substantially increase the rate f surface runoff in a manner that would result in or off-site?	LTS
	roject create or contribute runoff water which d the capacity of existing or planned stormwater tems?	NI
v. Would the pr	roject substantially degrade water quality?	NI
	roject place housing within a 100-year flood as mapped on a federal Flood Hazard Boundary	NI

**Table 8-10** lists the potential categorical impacts and determinations of significance.

or Flood Insurance Rate May or other flood hazard delineation map?	
vii. Would the project place structures within 100-year flood hazard area which would impede or redirect flood flows?	NI
viii. Would the project expose people or structures to a significant risk of loss, injury, or death involving flooding, including flooding as a result of the failure of a levee or dam, or by inundation by seiche, tsunami, or mudflow?	NI

The State Water Board intends for the Procedures to provide consistent identification of wetlands, and strengthen efforts to avoid, minimize, and mitigate for impacts to wetlands and other waters of the state, through evaluation of an alternatives analysis to identify and implement the LEDPA. This consistency may result in a greater effort to avoid impacts to aquatic resources and reduced discharge of dredged or fill material potentially resulting in the protection and retention of a greater proportion of aquatic resources relative to the existing regulatory framework. Additionally, the Procedures would strengthen compensatory mitigation requirements. Accordingly, by reducing impacts to aquatic resources and strengthening compensatory mitigation requirements, the Procedures would have no significant adverse impact on water quality and would not violate any water quality standards or waste discharge requirements.

The Procedures may result in the increased protection of natural streams and wetlands and is unlikely to deplete groundwater supplies or interfere substantially with groundwater recharge (i.e., result in a net deficit in aquifer volume or a lowering of the local groundwater table level). Some, but not all, types of aquatic resources can be important groundwater recharge areas and the hydrology of individual wetland or streams would need to be evaluated on a permit-specific level. Overall, since the protection of current aquatic resource areas would potentially increase, the Procedures would unlikely deplete or interfere substantially with groundwater recharge, and the State Water Board determined the adverse impact to be less than significant.

The Procedures have the potential to shift projects or activities associated with hazardous materials to upland areas away from wetlands and other waters of the state. Alternative project sites could cause alterations of existing drainage patterns of the alternative sites or affect the rate or amount of surface runoff in a manner that could result in flooding on or off-site. Alternative project sites could also create or contribute runoff water that would exceed the capacity of existing or planned stormwater drainage systems. However, the State Water Board does not have information on the location of future projects or the effect of upland project locations on local drainage.

In these cases, selection of the LEDPA, along with other relevant environmental regulations, would ensure the site is selected with the least adverse environmental damage. Accordingly, the State Water Board determined that the effect on the Procedures on altered drainage or runoff would be less than significant. Natural wetlands tend to act as sinks not sources of stormwater and tend to provide purification services relative to water quality. Natural wetlands can act as effective retention reservoirs for storing flood volumes for more gradual release to downstream areas. Therefore, retention of natural wetlands would not create or contribute runoff waters that would exceed the capacity of stormwater drainage systems. Accordingly, staff determined that this impact would not be significant.

Water quality degradation happens in several forms, but generally is the result of individual finite impacts that do not, alone, constitute water quality standards violations, but which cumulatively lead to a significant reduction in the inherent properties of the waterbody or ability to support designated beneficial uses including reduction in assimilative capacity, reduction in biodiversity, or degraded water quality (e.g., more water treatment needs to produce potable water). The protection and retention of current aquatic resources, at the watershed level, would avoid possible degradation of existing water quality. Overall, the Procedures would have no significant impact on water quality degradation or changes to water uses.

The Procedures would likely deter the placement of housing or structures within a 100-year flood hazard area. Therefore, the Procedures would not have an impact on 100-year flood hazard area. The Procedures would also not expose people or structures to risk of loss, injury or death involving flooding or by inundation by seiche, tsunami, or mudflow. Accordingly, staff determined that these impacts would not be significant.

### 8.10 Land Use and Planning

The Procedures would be implemented within the existing framework of regulations surrounding land use. Some of the relevant federal, state, and local regulations that pertain to land use in California are:

- Coastal Zone Management Act (16 USC §1451-1465);
- California Farmland Protection and Plan Act (Title 440, Part 523);
- California Land Conservation Act (Williamson Act; CA §51220 et seq.);
- Natural Community Conservation Planning Act (Fish & G. Code, §2800 et seq.); and
- Government Code, Title 7, Planning and Land Use (§65000 et seq.).

In California, the majority of land use planning is done at the local level, since local or regional agencies have primary responsibility for land use control and regulation within their areas of jurisdiction. State planning and zoning law requires all counties and incorporated cities in the state to prepare, adopt, and implement a comprehensive general plan to guide the community's growth and development. Under state planning law, a general plan must contain seven elements: land use, open space, transportation/circulation, housing, safety, noise, and conservation.

A general plan may also include optional elements at the discretion of the local agency, such as an agricultural element or a recreation element. Water resource and use issues are typically addressed in a general plan in terms of natural resource values as well as an essential requirement for land use and development. The general plan is commonly implemented through zoning and other local land use and development ordinances, which must be consistent with the general plan.

In reviewing and making decisions on applications for various land use development projects, the local agency must typically produce findings that the proposed activity (e.g., a conditional use permit or a subdivision of real property) is consistent with its general plan. If the decision is discretionary and the project could have an effect on the physical environment, then the county or city must comply with the procedural and documentation requirements of CEQA (California Department of Conservation, 2007).

Table 8-11. Land Use and Planning Categorical Impacts and Significance Determinations		
Impact Questions	Significance Determination	
a) Would the project physically divide an established community?	NI	
i. Would the project conflict with any applicable land use plan, project, or regulation of an agency with jurisdiction over the project (including, but not limited to, the general plan, specific plan, local coastal program, or zoning ordinance) adopted for the purpose of avoiding or mitigating an environmental effect?	NI	
<i>ii. Would the project conflict with any applicable habitat conservation plan or natural community conservation plan?</i>	NI	

Table 8-11 lists the potential categorical impacts and provides staff's determinations of significance.

The Procedures would potentially lead to less alteration, filling, or dredging of wetlands and other waters of the state. The State Water Board intends for the Procedures to provide consistent identification of wetlands and strengthen efforts to avoid and minimize impacts to wetlands, and other waters of the state, through evaluation of alternatives to identify and implement the LEDPA. This consistency may result in a greater effort to avoid aquatic resource impacts and reduced discharge of dredged or fill materials potentially resulting in the protection and retention of a greater proportion of natural wetlands, and other waters of the state, relative to existing practices. As a consequence of the adoption of the Procedures more of the natural landscape associated with aquatic resources would be undisturbed and as such, there would be less potential for impact to existing land use planning regulations.

The Procedures could shift development to upland areas away from aquatic resources. However, the State Water Board does not have information on the location of future projects or the potential for land

use planning conflicts. The Procedures and clarification of wetland status should support – rather than conflict with – any applicable HCP or NCCP. The Procedures encourage the watershed approach and incentivize compliance with watershed plans approved by the Water Boards, which would potentially include HCPs and NCCPs. In many cases, project proponents would consider potential impacts to land use planning under the CEQA process. Further, the clarification of wetland status should improve planning accuracy and resolve planning issues. In addition, given the relatively small number of projects that would be regulated significantly differently under the Procedures, compared to the existing regulatory framework, the State Water Board determined that the effect of the Procedures on land use planning would be less than significant.

As the Procedures would likely result in the increased preservation and maintenance of existing waters of the state, including wetlands, there should be decreased conflict with land use plans, projects, or regulations, especially since watershed plans, including HCPs and NCCPs, and local general plans should have been designed to avoid or mitigate environmental impacts. As a result, the Procedures would have no impact on HCPs or NCCPs.

### 8.11 Mineral Resources

California ranked seventh in the nation in the value of non-fuel mineral production in 2011, accounting for about 3.9 percent of the nation's total (Clinkenbeard and Smith, 2011). The state produced more than two dozen different non-fuel mineral commodities, such as diatomite, natural sodium sulfate, boron compounds, cement, gold, silver, clay, feldspar, fuller's earth, gemstones, gypsum, iron ore, kaolin clay, lime, magnesium compounds, pumice, salt, soda ash, and zeolites (Clinkenbeard and Smith, 2011).

Table 8-12. Mineral Resources Categorical Impacts and Significance Determinations		
Impact Questions	Significance	
	Determination	
a) Would the project result in the loss of availability of a known mineral resource that would be of future value to the region and residents of the state?	LTS	
i. Would the project result in the loss of availability of a locally- important mineral resource recovery site delineated on a local general plan, specific plan, or other land use plan?	LTS	

Table 8-12 lists the potential categorical impacts and determinations of significance.

The State Water Board intends for the Procedures to provide consistent identification of wetlands and strengthen efforts to avoid and minimize impacts to wetlands, and other waters of the state, through evaluation of alternatives to identify and implement the LEDPA. This consistency may result in a greater effort to avoid aquatic resource impacts and reduced discharge of dredged or fill materials potentially resulting in the protection and retention of a greater proportion of natural wetlands, and other waters

of the state, relative to existing practice. The Procedures would potentially lead to less alteration, filling, or dredging of wetlands and other waters of the state. As a consequence of the adoption of the Procedures more of the aquatic resource areas would be undisturbed compared to the existing regulatory practices.

However, by avoiding impacts to aquatic resources, the Procedures could shift development to upland areas away from wetlands and other waters of the state. It is possible that this effect could restrict access to a known mineral resource that would be of future value to the region and residents of the state, or a locally-important mineral resource recovery site delineated on a local general plan or other land use plan. However, the State Water Board does not have information on the location of future mining projects or their potential environmental impacts.

In these cases, selection of the LEDPA, along with other relevant environmental regulations, would avoid selection of sites with adverse alternatives. In addition, given the relatively small number of projects that would be regulated significantly differently under the Procedures compared to the existing regulatory framework, the State Water Board determined that the effect on the Procedures on mineral resources would be less than significant.

#### 8.12 Noise

The CEQA Guidelines require evaluation of the significance of environmental noise impacts attributable to a project. The purpose of the noise assessment is to identify, describe, and evaluate sources of noise and potential land use conflicts related to environmental noise, beginning with a characterization of the baseline noise conditions and surrounding existing sensitive land uses. A noise assessment provides evaluation of potential changes in noise levels or noise exposure circumstances caused by the proposed project. A significant noise impact would be identified if a project results in generation or exposure of people to noise levels in excess of standards, excessive ground-borne vibration or noise, or substantial temporary, periodic or permanent increases in ambient noise levels. Additional impacts are involved if a project would create excessive noise levels within an airport land use plan or in the vicinity of a public airport or private airstrip.

Table 8-13. Noise Categorical Impacts and Significance Determinations		
Impact Questions	Significance Determination	
a) Would the project result in exposure of persons to or generation of noise levels in excess of standards established in the local general plan or noise ordinance, or applicable standards of other agencies?	LTS	
i. Would the project result in exposure of persons to or generation of excessive groundborne vibration or groundborne noise levels?	LTS	

 Table 8-13 lists the potential categorical impacts and determinations of significance.

ii. Would the project result in a substantial permanent increase in ambient noise levels in the project vicinity above levels existing without the project?	LTS
iii. Would the project result in a substantial temporary or periodic increase in ambient noise levels in the project vicinity above levels existing without the project?	LTS
iv. For a project located within an airport land use plan or, where such a plan has not been adopted, within two miles of a public airport or public use airport, would the project expose people residing or working in the project area to excessive noise levels?	LTS
<ul> <li>v. For a project within the vicinity of a private airstrip, would the project expose people residing or working in the project area to excessive noise levels?</li> </ul>	LTS

The State Water Board intends for the Procedures to provide consistent identification of wetlands and strengthen efforts to avoid and minimize impacts to wetlands, and other waters of the state, through evaluation of alternatives to identify and implement the LEDPA. This consistency may result in a greater effort to avoid aquatic resource impacts and reduced discharge of dredged or fill materials potentially resulting in the protection and retention of a greater proportion of natural wetlands, and other waters of the state, relative to existing policy. The Procedures would potentially lead to less alteration, filling, or dredging of wetlands and other waters of the state. As a consequence of the adoption of the Procedures more of the aquatic resource areas would be undisturbed and as such, there would be less potential for generation of noise from future development in these areas.

The Procedures could shift development to upland areas away from wetlands and other waters of the state or could cause them to relocate to a location within an airport land use plan or within two miles of a public airport or public use airport. However, the State Water Board does not have information on the location of future projects. In many cases, project proponents will consider potential noise impacts during the CEQA process for individual projects that would be regulated under the Procedures.

Further, given the relatively small number of projects that would be regulated significantly differently under the Procedures compared to the existing regulatory framework, the State Water Board determined that the effect of the Procedures on noise impacts would be less than significant.

## 8.13 **Population and Housing**

CEQA Guidelines indicate that SEDs should address social and economic effects only to the extent that these effects create adverse impacts on the physical environment.<sup>79</sup> The Procedures could result in a shift in housing projects to upland areas where they would not impact aquatic resources. There could be more project activity and thus more selection of LEDPA sites in areas of the state with higher population growth. The California Department of Finance projects some counties to have greater than one million people by 2060, while other counties may increase by greater than 100% between 2010 and 2060 (Table 8-14; Figure 21). The California Department of Finance projects that the population will exceed 50 million in 2049, and that about 62%, or about 32 million people, will be in eight southern California counties in 2060 (Table 8-14; Figure 21).

The California Department of Finance projections indicate that the highest growth rates will occur in the Central Valley (specifically in the greater Sacramento region), portions of the Northern Sacramento Valley, and the San Joaquin Valley, as well as in the Southern California and the southern border. The projections also indicate that much of the state's population in 2060 will be in Southern California. Due to high growth and large numbers of people, the potential environmental impacts associated with identifying alternative project sites could be the greatest in these areas.

Table 8-14: California County Growth Proje	able 8-14: California County Growth Projections <sup>80</sup>	
Projection	Counties	
2060 population > 62% of state population	Imperial, Kern, Los Angeles, Orange, Riverside, San Bernardino, San Diego, Ventura	
2060 population > 1 million people	Alameda, Contra Costa, Fresno, Sacramento, San Joaquin, Santa Clara	
2060 population > 2 million people	Kern, Orange, Los Angeles, Riverside, Sacramento, Santa Clara, San Bernardino, San Diego	
2010 – 2016 growth > 50%	Butte, Colusa, Contra Costa, El Dorado, Fresno, Kings, Lake, Nevada, Placer, San Benito, San Bernardino, Riverside, Sacramento, Solano, Stanislaus, Tehama, Tulare, Yolo	
2010 – 2060 growth > 100%	Imperial, Kern, Madera, Merced, San Joaquin, Sutter, Yuba	

<sup>&</sup>lt;sup>79</sup> Note that residential planning is linked to land use planning, which is evaluated separately in section 4.3.3.

<sup>&</sup>lt;sup>80</sup> Source: California Department of Finance (2013)



Figure 21: Year 2060 Population Projections (California Department of Finance, 2013)

However, housing would likely occur within the same general area of the original proposed project location. The Procedures would not induce substantial population growth in an area, but rather shift the location of future projects that would have occurred regardless of the Procedures to avoid and minimize impacts to aquatic resources. The Procedures would also not create a demand for additional

housing or displace any existing housing units or persons. Therefore, the Procedures would have no impact on population growth or housing demand.

Та	Table 8-15. Population and Housing Categorical Impacts and Significance Determinations		
	Impact Questions		Significance Determination
a)	a) Would the project induce substantial population growth in an area, either directly (for example, by proposing new homes and businesses) or indirectly (for example, through extension of roads or other infrastructure)?		NI
	i.	Would the project displace substantial numbers of existing housing, necessitating the construction of replacement housing elsewhere?	NI
	ii.	Would the project displace substantial numbers of people, necessitating the construction of replacement housing elsewhere?	NI

 Table 8-15 lists the potential categorical impacts and determinations of significance.

The State Water Board intends for the Procedures to provide consistent identification of wetlands and strengthen efforts to avoid and minimize impacts to wetlands, and other waters of the state, through evaluation of alternatives to identify and implement the LEDPA. This consistency may result in a greater effort to avoid aquatic resource impacts and reduced discharge of dredged or fill materials potentially resulting in the protection and retention of a greater proportion of natural wetlands, and other waters of the state, relative to existing policy. The Procedures would potentially lead to less alteration, filling, or dredging of wetlands and other waters of the state. As a consequence of the adoption of the Procedures, more of the aquatic resource areas would be undisturbed, but this would not affect population growth and housing other than the potential shift of the location of these impacts as mentioned above.

The Procedures could shift development to upland areas away from aquatic resource areas. However, the State Water Board does not have information on the location of future projects. In many cases, project proponents will consider potential impacts due to population and housing during the CEQA process.

Further, given the relatively small number of projects that would be regulated significantly differently under the Procedures compared to the existing regulatory. Practices. Accordingly, the State Water Board determined that the effect of the Procedures on population and growth would not have an impact.

## 8.14 Public Health and Vector Control

Although potential biological vectors (i.e., animal species capable of acting as reservoirs and transmitting agents of human diseases) include ticks, fleas, and small mammals, the primary public health issue associated with the Procedures is mosquito vectors. The Procedures affect jurisdictional protection of waters of the state, including wetlands. Intact wetlands are often a preferred breeding habitat for mosquito vector species, and therefore policies that affect the quantity, location, and type of wetlands in the state will potentially have implications for mosquito populations and potential human exposure risk to mosquito-borne diseases.

Local vector control agencies survey breeding habitat and observe changes in population size, disease risk, and public nuisance levels to assess local risks. Some of the major diseases of concern in California include West Nile virus, St. Louis encephalitis, western equine encephalomyelitis, California encephalitis, and malaria (Kwasny et al., 2004). Mosquito abatement typically relies on an integrated pest management approach, combining pesticides, biological controls such as mosquitofish (*Gambusia* spp.), and habitat reductions through activities such as draining wetlands and others. In more remote, sparsely populated areas, authorities may elect not to control mosquitos directly, relying only on signs and barriers to prevent people from coming into contact with breeding areas.

Vector control agencies' actions are governed by federal laws, including the CWA, ESA, and Federal Fungicide and Rodenticide Act, as well as state law under the Health and Safety Code (§2000 et seq., §106925, §16100-116250) and other state regulations governing pesticides. Pesticide applications may adversely affect water quality, although application of pesticides in strict accordance with state and federal regulations should minimize these impacts. Discharges of pesticides and pesticide residues are required to meet criteria under the California Toxics Rule as well as water quality criteria designed by the Water Boards to protect beneficial uses of waters. The most protective appropriate criteria are applied in order to protect all designated uses of the receiving water.

Recently, the Sixth Circuit Court ruled that the application of pesticides at, near, or over waters of the U. S. that results in discharges of pollutants requires coverage under a NPDES permit. In response to the Sixth Circuit Court's decisions and previous decisions by other courts on pesticide regulation, the State Water Board has adopted four pesticide permits for various applications of pesticides at, near, or over waters of the United States that enforce water quality standards. All pesticides used for vector control must be registered for use in California, must be applied by a certified technician or someone working under the direct supervision of a certified technician, and must be applied in accordance with the pesticide product's registered label.

All species of mosquito require standing water for breeding and larval development. Female mosquitos lay batches of eggs, which hatch in the water, undergoing four aquatic larval stages and an aquatic pupal stage before developing into aerial adults (Kwasny et al., 2004). Species that are most of concern, as vectors prefer stagnant water, can be found in many types of wetlands. Any waters that remain undisturbed for more than three to five days are considered potential mosquito breeding habitats

(California Bay-Delta Authority (CALFED), 2000). Although mosquitos breed year-round in some parts of California, peak breeding occurs during the warmer months from mid-spring and mid-autumn.

Individual natural wetlands may or may not contain mosquito breeding habitat, requiring identification of such habitats on a site-specific basis. In some cases, natural wetland habitat could require mosquito abatement activities (including pesticide applications) in some areas in order to ensure that human populations are not at risk from vector-borne diseases. However, a large number of mosquito mitigation measures are currently utilized by local mosquito control authorities. Local vector control agencies have broad authority to manage and abate mosquito breeding habitats to ensure they do not become a nuisance. For example, potential mitigation measures to reduce or control mosquito breeding habitat include (California Division of Health Services, 2005):

- Site maintenance and frequent site inspections;
- Netting over target areas;
- Constructing and maintaining appropriate drainage slopes;
- Encouraging mosquitofish (Gambusia spp.) and other mosquito predators, including invertebrates (e.g. water boatmen and dragonfly larvae), birds (e.g., swallows), and bats, among others;
- Vegetation management to ensure adequate predator access to mosquitos;
- Open water marsh management, which connects marshes to a canal or pond using a system of ditches to enable water flow and allow aquatic predators into marshes; and
- Application of pesticides (e.g., methoprene) or biological control agents (e.g., the bacterium Bacillus thuringiensis).

A public health and vector control impact is significant if, relative to existing policy, implementation of the Project would result in:

- An increase in the potential exposure of the public to disease vectors; or
- An increase in potential mosquito/vector breeding habitat.

**Table 8-16** lists the potential categorical impacts and determinations of significance.

Table 8-16. Public Health and Vector Control Categorical Impacts and Significance		
Determinations		
Impact Questions	Significance Determination	
a) Would the project increase the potential exposure of the public to disease vectors (i.e., mosquitos, ticks, and rats)?	LTS	
i. Would the project increase potential mosquito/vector breeding habitat (i.e., areas of prolonged standing/ponded water like wetlands or stormwater treatment control BMPs)?	LTS	

The Procedures provide consistent identification of wetlands and strengthens efforts to avoid, minimize, and mitigate for impacts to wetlands, through evaluation of alternatives to identify and implement the LEDPA. This consistency may result in a greater effort to avoid wetland impacts and reduced discharge of dredged or fill material potentially resulting in the protection and retention of a greater proportion of natural wetlands relative to the existing regulatory framework.

Risk of human exposure to disease through vectors is a complex function affected by the quantity of mosquito breeding habitat, concentrations of mosquito populations, presence of infectious disease in the mosquito population, seasonal climactic factors, and the proximity of mosquito breeding sites to human populations. The Procedures would not change current wetland areas or locations. Since the area of mosquito breeding habitat and its location relative to human populations would not be affected, there should be not any increase in the mosquito population or risk to humans. However, the State Water Board does not have information on the location of future projects. In many cases, project proponents will consider potential impacts due to public health during the CEQA process. The Procedures have the potential to shift projects or activities to upland areas away from wetlands. Selection of the LEDPA, along with other relevant environmental regulations, would avoid selection of sites with increased human risks. In addition, given the relatively small number of projects that would be regulated significantly differently under the Procedures compared to the existing regulatory framework. Therefore, the State Water Board determined that the effect on the Procedures on public heath vectors would be less than significant.

### 8.15 Public Services

The Public Services section assesses the impact of a project on law enforcement, fire protection, schools, and other public services. Staff assessed whether a project would result in substantial adverse physical impacts or alteration of governmental facilities needed to maintain acceptable service ratios, response times, education metrics, or other performance objectives for any of the public services. Analysis of

impacts on relative police and fire protection could consider facilities and equipment, fire flows, emergency response, and emergency access.<sup>81</sup>

A project would have an effect on public services if it would result in substantial adverse physical impacts associated with the creation of new or physically altered governmental facilities, or a need for new or physically altered governmental facilities in order to maintain acceptable service ratios, response times, or other performance objectives. Altered or increased school services would likely be a secondary effect of housing and population which has been found above to be of no significance.

**Table 8-17** lists the potential categorical impacts and determinations of significance.

Table 8-17. Public Services Categorical Impacts and Significance Determinations		
Impact Questions	Significance Determination	
a) Would the project result in substantial adverse physical impacts associated with the provision of new or physically altered governmental facilities, need for new or physically altered governmental facilities, the construction of which could cause significant environmental impacts, in order to maintain acceptable service ratios, response times or other performance objectives for any of the public services:	NI	
i. Fire protection?	NI	
ii. Police protection?	NI	
iii. Schools?	NI	
iv. Parks?	NI	
v. Other public facilities?	NI	

The State Water Board intends for the Procedures to provide consistent identification of wetlands and strengthen efforts to avoid and minimize impacts to wetlands, and other waters of the state, through evaluation of alternatives to identify and implement the LEDPA. This consistency may result in a greater effort to avoid aquatic resource impacts and reduced discharge of dredged or fill materials potentially resulting in the protection and retention of a greater proportion of natural wetlands, and other waters of the state, relative to existing policy.

<sup>&</sup>lt;sup>81</sup> Wildland fire hazards are considered separately under Hazards and Hazardous Materials in section 4.3.3.

More aquatic resource areas would be undisturbed and as such, there would be less potential for impact to public services related to aquatic resources.

The Procedures would not impose a substantially greater demand for public services beyond that which already exists. The Procedures would not result in a need for altered or new facilities to provide law enforcement, fire protection services, or required additional educational services. Review of the potential categorical impacts listed under this category indicates there would be no significant impact.

## 8.16 Recreation

Because of the importance of recreational resources to quality of life, CEQA requires consideration of environmental effects on parks, recreation, and open space, including any environmental consequences that would likely result from a project. Of particular concern is whether the project would result in either (1) increased use of and/or possible deterioration of existing neighborhood or regional parks or (2) lead to conditions that might lead to a need for construction of new parks or expansion of existing parkland.

**Table 8-18** lists the potential categorical impacts and determinations of significance.

Table 8-18. Recreation Categorical Impacts and Significance Determinations	
Impact Questions	Significance Determination
a) Would the project increase the use of existing neighborhood and regional parks or other recreational facilities such that substantial physical	LTS
deterioration of the facility would occur or be accelerated?	
i. Would the project include recreational facilities or require the construction or expansion of recreational facilities that might have an adverse physical effect on the environment	

The State Water Board intends for the Procedures to provide consistent identification of wetlands and strengthen efforts to avoid and minimize impacts to wetlands, and other waters of the state, through evaluation of alternatives to identify and implement the LEDPA. This consistency may result in a greater effort to avoid aquatic resource impacts and reduced discharge of dredged or fill materials potentially resulting in the protection and retention of a greater proportion of natural wetlands, and other waters of the state, relative to existing policy.

As a consequence of the adoption of the Procedures more of the aquatic resource areas would be undisturbed and as such, there would be less potential for impact to recreational areas associated with aquatic resources. In general, recreational resources should benefit from protection of wetlands, steams, wildlife habitat, open space, improved water quality, increased flood protection, and increased fish and waterfowl populations. The Procedures could shift development to upland areas away from wetlands. However, the State Water Board does not have information on the location of future projects or possible related change to the use of existing neighborhood and regional parks or other recreational facilities. In many cases, project proponents will consider potential impacts to recreation during the CEQA process.

Given the relatively small number of projects that would be regulated significantly differently under the Procedures compared to the existing regulatory framework, the State Water Board determined that the effect of the Procedures on recreation would be either be less than significant or have no impact.

## 8.17 Transportation/Traffic

CEQA review requires consideration of the potential impact of a project on existing and projected transportation and circulation conditions. This consideration includes:

- Direct traffic impacts, which are those projected to occur at the time a proposed development becomes operational, including other developments not presently operational but which are anticipated to be operational at that time (near term); and
- Cumulative traffic impacts, which are those projected to occur at some point after a proposed development becomes operational, such as during subsequent phases of a project and when additional proposed developments in the area become operational (short-term cumulative) or when the affected community plan area reaches full planned build out (long-term cumulative).

Table 8-19. Transportation/Traffic Categorical Impacts and Significance Determinations		ninations
	Impact Questions	Significance
		Determination
	a) Would the project conflict with an applicable plan, ordinance or policy establishing measures of effectiveness for the performance of the circulation system, taking into account all modes of transportation including mass transit and non-motorized travel and relevant components of the circulation system, including, but not limited to intersections, streets, highways and freeways, pedestrian and bicycle paths, and mass transit?	LTS
	i. Would the project conflict with an applicable congestion management program, including, but not limited to level of service standards and travel demand measures or other standards established by the county congestion management agency for designated roads or highways?	LTS

**Table 8-19** lists the potential categorical impacts and provides staff's determinations of significance.

ii. Would the project result in a change in air traffic patterns, including either an increase in traffic levels or a change in location that results in substantial safety risks?	LTS
iii. Would the project substantially increase hazards due to a design feature (e.g., sharp curves or dangerous intersections) or incompatible uses (e.g., farm equipment)?	LTS
<i>iv.</i> Would the project result in inadequate emergency access?	LTS
v. Would the project conflict with adopted policies, plans, or programs supporting alternative transportation (e.g., bus turnouts, bicycle racks)?	LTS

The State Water Board intends for the Procedures to provide consistent identification of wetlands and strengthen efforts to avoid and minimize impacts to wetlands, and other waters of the state, through evaluation of alternatives to identify and implement the LEDPA. This consistency may result in a greater effort to avoid aquatic resource impacts and reduce discharge of dredged or fill materials, potentially resulting in the protection and retention of a greater proportion of natural wetlands, and other waters of the state, relative to existing policy.

The Procedures could shift development to upland areas away from aquatic resources. The Procedures, either through the retention of aquatic resources or the movement of projects to upland locations, could potentially affect the design of roads or conflict with plans that establish measures of effectiveness for the performance of traffic circulation systems, traffic congestion management programs, or plans that support alternative transportation. However, the State Water Board does not have information on the location of future projects. In many cases, project proponents will consider potential impacts to transportation during the CEQA process. In addition, given the relatively small number of projects that would be regulated significantly differently under the Procedures compared to the existing regulatory framework, the State Water Board determined that the effect on the Procedures on transportation and traffic would be less than significant.

### 8.18 Utilities and Service Systems

CEQA requires assessment of the impact of a project on general utilities such as water supply and wastewater, solid waste disposal, electricity, natural gas, solar power, telecommunications, and other relevant service systems such as stormwater management. A project would have an effect on utility systems if it would affect potable water, wastewater treatment, stormwater, or solid waste facilities either directly (via new or expanded facilities) or indirectly (via a new generation source, and/or demand that would exceed the capacities of existing facilities). Each utility provider generally establishes its own threshold criteria for utility capacity and service expansion. Utility providers are typically a combination of municipal, quasi-public agencies, and privately-owned companies and corporations.

The Procedures would not result in a greater number of residential projects requiring public service in the state, but rather could result in locating projects to alternative sites. Implementation of the Procedures would not change wastewater treatment requirements, require new or expansion of wastewater treatment facilities, require new or expansion of stormwater drainage facilities or affect local solid waste disposal services. The Project would not cause a net exceedance of wastewater treatment facilities, stormwater treatment, or landfills or create a net increase of water use. The Procedures would not affect how projects comply with federal, state, and local statues and regulations related to solid waste.

Table 8-20. Utilities and Service Systems Categorical Impacts and Significance D	eterminations
Impact Questions	Significance Determination
a) Would the project exceed wastewater treatment requirements of the applicable Regional Water Quality Control Board?	LTS
i. Would the project require or result in the construction of new water or wastewater treatment facilities or expansion of existing facilities, the construction of which could cause significant environmental effects?	LTS
ii. Would the project require or result in the construction of new stormwater drainage facilities or expansion of existing facilities, the construction of which could cause significant environmental effects?	LTS
iii. Would the project have sufficient water supplies available to serve the project from existing entitlements and resources, or are new or expanded entitlements needed?	LTS
iv. Would the project result in a determination by the wastewater treatment provider which serves or may serve the project that it has adequate capacity to serve the project's projected demand in addition to the provider's existing commitments?	LTS
v. Would the project be served by a landfill with sufficient permitted capacity to accommodate the project's solid waste disposal needs?	NI
vi. Would the project comply with federal, state, and local statutes and regulations related to solid waste?	NI

 Table 8-20 lists the potential categorical impacts and determinations of significance.

The State Water Board intends for the Procedures to provide consistent identification of wetlands and strengthen efforts to avoid and minimize impacts to wetlands, and other waters of the state, through evaluation of alternatives to identify and implement the LEDPA. This consistency may result in a greater effort to avoid aquatic resource impacts and reduced discharge of dredged or fill materials potentially

resulting in the protection and retention of a greater proportion of natural wetlands, and other waters of the state, relative to existing policy.

As a consequence of the adoption of the Procedures more of the aquatic resource areas would be undisturbed and thus would not affect utilities and service systems in those areas, other than to shift the location of the potential effects.

The Procedures could shift development of public services to upland areas away from wetlands and other waters of the state. However, the State Water Board does not have information on the location of future projects. In many cases, project proponents will consider potential impacts to public services during the CEQA process.

Given the relatively small number of projects that would be regulated significantly differently under the Procedures compared to the existing regulatory framework, the State Water Board determined that the effect of the Procedures on public service would be either be less than significant or have no impact.

# 9. CUMULATIVE IMPACTS

The term "cumulative impacts" refers to two or more individual effects which, when considered together, are significant or which compound or increase other environmental impacts. This section describes the potentially cumulatively considerable<sup>82</sup> impacts of individual effects arising from the Project, as well as those arising from the Project in combination with past, present, and reasonably foreseeable future projects.

### 9.1 Cumulative Impacts from Two or More Individual Effects

The Procedures would not allow Water Boards to approve projects that have cumulative impacts based upon past or reasonably anticipated future impacts that could cause a violation of downstream water quality standards, violate regional air quality objectives, or other appropriate requirements of state law. As documented in section 8, the State Water Board has determined that there would be no potentially significant adverse effects arising from the Procedures. As such, the Procedures would not result in any cumulatively considerable impacts arising from two or more individual effects.

### 9.2 Past, Present, and Reasonably Foreseeable Future Projects

The cumulative impacts from several projects is the change in the environment which results from the incremental impact of the Project when added to other closely related past, present, and reasonably foreseeable probable future projects. Cumulative impacts can result from individually minor but collectively significant projects taking place over a period of time.

Relevant past projects include the key historical wetland protection initiatives in California, as summarized in Section 5.4, "Project Background." Specifically, the Procedures expands the use of a watershed approach to review and approve dredge or fill projects. Future projects may also be relevant, but are often hard to predict. As such, this section provides a discussion of the potential for cumulatively considerable impacts arising from the Procedures in combination with past projects only.

Taken together, past initiatives in the state (including provisions in the CA Water Code) and the Procedures collectively protect waters of the state, including those that are not currently subject to CWA protections. As such, they have cumulatively considerable impacts with regard to the protection afforded to these waters throughout California. Specifically, they apply protections to waters of the state, including wetlands that may otherwise be subject to unregulated dredge or fill projects.

The CEQA Guidelines state that:

<sup>&</sup>lt;sup>82</sup> "Cumulatively considerable" means that the incremental effects of an individual project are significant when viewed in connection with the effects of past projects, the effects of other current projects, and the effects of probable future projects (14 CCR §15065(a)(3)).

The mere existence of significant cumulative impacts caused by other projects alone shall not constitute substantial evidence that the proposed project's incremental effects are cumulatively considerable (14 CCR §15065(a) (3)).

Therefore, the State Water Board considered whether the impacts of the Procedures are cumulatively considerable within the context of and relative to impacts caused by other past, present, or future projects that protect wetlands in California.

The Procedures would supplement, clarify, and support the wetland protections that arise from earlier statewide projects, particularly as implemented under the CA Water Code. Compared to existing policies, the Procedures would add consistency and transparency to the determination of wetland areas and help resolve uncertainties regarding wetland identification in areas of overlapping regulatory jurisdiction. The Procedures would also provide certainty for applicants regarding the requirement to evaluate project alternatives and select the LEDPA.

A small portion of projects that discharges to waters of the state, including wetlands, may be impacted by the requirements of the Procedures, and the State Water Board anticipates that only a subset would result in project design changes to avoid wetland impacts. The Procedures clarify and supplement existing regulations, including the CA Water Code, that are intended to protect all waters of the state, including wetlands. Additionally, implementation would be consistent with all applicable regional or local plans regarding conservation or land use.

Compared with the more comprehensive protection provisions in the existing CA Water Code, the share of incremental protection for waters of the state, including wetlands, attributable to the Procedures would be minimal. As such, the Procedures would not result in any cumulatively considerable impacts when combined with other past, present, or reasonably foreseeable related projects.

# **10.** ISSUES AND PROCEDURES ALTERNATIVES

This section describes a reasonable range of potentially feasible alternatives that might attain the basic objectives of the Procedures (as discussed in Section 6, "Project Description"). According to CEQA Guidelines, economic, social, and particularly housing factors shall be considered by public agencies together with technological and environmental factors in deciding whether changes in a project are feasible to reduce or avoid the significant effects on the environment. As discussed in Section 8, "Environmental Impacts," the Procedures will not have any significant effects. Nonetheless, the State Water Board considered a variety of alternatives that might attain the objectives of the Procedures. The State Water Board based the alternatives primarily on stakeholder input.

## **10.1** Issue: Applicability of Procedures

Resolution 2008-0026, adopted by the State Water Board on April 15, 2008, is the main directive for the Procedures. It directs the State Water Board staff to "establish a policy to protect wetlands from dredge or fill activities." The Procedures address concerns including the limited protection of waters not under federal jurisdiction, inconsistent wetland identification across the Water Boards, and the failure of compensatory mitigation to adequately protect the quantity and quality of wetlands in California (see Section 6, "Project Description").

#### **No-Project Alternative: Do Not Adopt Procedures**

Under the No-Project alternative, existing relevant regulations, policies, and plans would continue without the Procedures. The existing regulatory framework includes reasonably foreseeable modifications and new plans, policies, and regulations that the Water Boards are currently considering for adoption or are required to adopt. The Water Boards would continue the current program of protecting wetlands and regulating dredge or fill discharges to waters of the state.

The current program, however, has a number of major deficiencies (see Section 6, "Project Description"). There would continue to be a lack of regulatory consistency in the review and approval of applications for discharges of dredged or fill material. There would not be consistent requirements for avoidance and minimization of impacts to waters, increasing (relative to the Procedures) the chances of greater project-level impacts to aquatic resources. There would not be a standard wetland definition and delineation method across Water Boards, potentially causing regulatory uncertainty over identifying wetlands and their extent, thereby increasing the chances of adverse impacts to wetlands. There would also not be a comprehensive Water Board framework for compensatory mitigation, which would likely result in inconsistent mitigation requirements statewide.

Therefore, continuing current Water Board regulatory practices under the No-Project alternative would not meet project objectives, and is likely to result in greater impacts to aquatic resources.

#### Adopt Procedures for Non-federal Waters ("Gap") Only

In 2001 and 2006, the U.S. Supreme Court made decisions that have had the effect of restricting the meaning of "waters of the United States," and thereby reducing the extent of federal CWA jurisdiction. This reduction has caused what is referred to as a "gap" between those waters subject to federal jurisdiction and those that are not. The State Water Board could apply the Procedures to these non-federal (gap) waters only.

Under this alternative, there would be only changes to existing state permitting requirements for discharges of dredged or fill material to non-federal waters. As discussed in Section 6, "Project Description," this is a very small share of permits, or about 1% of those issued by Water Boards.

However, this option would result in two different "rulebooks" for permitting discharges of dredge or fill – one for CWA section 401 certifications, and one for discharges of dredged or fill material to non-federal waters. This would not meet the objective of establishing a uniform regulatory approach for the discharge of dredged or fill material into waters of the state, including wetland areas. Administering two programs is also inefficient.

Therefore, applying the Procedures only to non-federal (gap) waters contributes to regulatory uncertainty, is likely to result in greater impacts to wetland resources by not addressing protection of federally jurisdictional wetlands and other waters, and contributes to higher program costs.

#### Administer CWA Section 404 Program for All State Waters

Under this alternative, the Water Boards would take responsibility for administering the CWA section 404 permitting program from the Corps, thereby eliminating duplication between state and federal permitting programs. Section 404 permit applicants would need only a state permit for dredge or fill discharges into waters subject to federal jurisdiction, which includes most wetlands. However, the Corps would continue to regulate navigable waters (including tidal waters and their adjacent wetlands) under section 10 of the Rivers and Harbors Act of 1899.

In order to assume administration of the section 404 program, the Water Boards would need to develop a permit program to replace the federal Corps program, and successfully submit an application to U.S. EPA to assume the program. Such a program must provide at least the same level of protection, regulation, enforcement and public participation as the current CWA section 404 program. State regulations can provide greater resource protection, but cannot be less stringent than federal regulations. Under this alternative, Water Board staff would take over the work and responsibilities currently being performed by Corps staff, such as verification of all wetland delineations, not just for those that are outside of federal jurisdiction. The Water Boards would determine what areas and activities are regulated for discharges of dredged or fill material, process permits, and carry out enforcement activities.

U.S. EPA has responsibility for oversight of state-assumed CWA section 404 programs (see 40 CFR Part 233). U.S. EPA typically waives review of most permit applications, but is required to review applications for projects with the potential to impact critical resource areas such as wetlands that support federally

listed species, sites listed under the National Historical Preservation Act, components of the National Wild and Scenic River System, and similar areas. U.S. EPA in turn is required to coordinate with other federal agencies (the Corps, USFWS, and the National Marine Fisheries Service).

However, this alternative is not viable because (1) the significant administrative costs to the state would outweigh the benefits of a state only dredge or fill regulatory program and (2) a state program would need to address the additional complexities of meeting federal requirements for dredge or fill discharges and complying with federal oversight. Citing similar challenges, most other states have also declined to pursue assumption of the federal CWA section 404 program.<sup>83</sup> Only two states, Michigan and New Jersey, have assumed the federal CWA section 404 program, although some states are working towards it or have pursued cooperative permit programs.

#### **Preferred Alternative: Adopt Uniform Procedures for All State Waters**

This alternative consists of adopting a single set of procedures that apply to all waters of the state, including those that are under federal jurisdiction (subject to CWA section 404 requirements) and those that are not (subject to California WDR requirements only). The Procedures (as described in Section 6, 'Project Description") meet project objectives, and are consistent with this alternative.

## **10.2** Issue: Wetlands Definition

Wetland definitions generally include one or more of three related factors (parameters): hydrology, hydric soils, and hydrophytic vegetation. Hydrology is recognized as the "master" factor as it allows for the development of the dependent factors of hydric soils and hydrophytic vegetation that are characteristic of wetland areas. The Corps' definition of wetlands, along with its guidance documents, is an example of a "three-parameter approach" because all three factors are included in the definition.

As discussed in more detail in Section 5, "Project Background," the definition of wetlands differs across the Water Boards. The Water Boards frequently rely on the Corps' wetland definition when reviewing applications for section 401 certifications. Some Regional Water Boards have adopted the federal wetland area definition and delineation methods, but others have not. As such, there is need for a single wetland definition across all Water Boards that can be applied consistently statewide in the regulatory and monitoring programs.

#### **Do Not Define Wetlands**

Using this approach, the State Water Board would not include a definition of wetlands within the Procedures, and would instead rely only on existing definitions by the Regional Water Boards. Under this approach, there would continue to be inconsistency by the Water Boards with regards to the

<sup>&</sup>lt;sup>83</sup> see <u>http://aswm.org/wetland-programs/s-404-assumption</u> for further information.

identification of wetlands. When applications include wetland areas, this inconsistency would lead to confusion in locating wetland boundaries for the purposes of avoidance, minimization, and mitigation. In the absence of a Water Board-specific wetland definition, members of the regulated community often assume that state waters, including wetlands, are defined and similarly identified as those under federal jurisdiction.

Because of the inconsistencies, uncertainty, and inefficiencies associated with the current absence of a Water Board wetland definition, the State Water Board has rejected this option.

## **Apply a One-Criterion Test**

The State Water Board considered adopting a wetland definition based on any one-of-three approach. For example, under the USFWS wetland definition, a positive indicator of any one of the factors of wetland hydrology, hydric soils, or hydrophytic vegetation is considered sufficient to make a wetland determination (Cowardin et al., 1979).

Under this type of definition, wetland identification relies on identification of individual wetland characteristics rather than a combination of multiple characteristics. This is more inclusive than the three-of-three approach used by the Corps since more areas would qualify as wetland areas based on exhibiting the most extensive of one or more factors.

One consequence of this increased inclusivity is that it is possible that some non-wetland upland areas may be identified as wetlands due to relic indicators of previous wetland characteristics that no longer reflect current hydrologic conditions. This is because indicators of wetland characteristics, particularly indicators of hydric soil, can persist at a site even after hydrologic conditions have changed, either due to natural or anthropogenic causes (Lewis, 1995).

An inherent weakness of the one-of-three approach is that any one indicator may be used alone to classify an area as a wetland. Relic soil indicators may be a useful tool when hydrologic conditions have recently changed, such as through unpermitted wetlands fill; however, changes in the more distant past may or may not be within an agency's intended regulatory scope. The problem of false-positive wetland identifications can be further complicated when considering indicators of hydrophytic vegetation. As noted in the National List of Plant Species that Occur in Wetlands (USFWS, 1997), a number of plant species can grow in either wetland or non-wetland conditions. The specific hydrophytic status of such facultative species depends on factors such as the geographic location and individual site conditions. Relying on the presence of these species alone to make a wetland determination may in some cases lead to the classification of non-wetland areas as wetlands.

A further weakness of the one-of-three parameter approach is that there have been no delineation manuals developed by any agency for this type of definition. This is significant because, as the National Research Council recognized in its report to Congress on wetland characteristics and boundaries:

All [wetland] definitions...are too broad to be applied directly to regulatory practice without substantial accompanying interpretation (Lewis 1995, p. 59).

And,

Any regulatory definition of wetlands has full practical significance only through interpretation at three levels: criteria, indicators, and recognition of regional variation (Lewis 1995, p. 63).

By contrast, the Corps' 1987 Manual and Supplements provide clear field delineation standards for identifying wetlands under Corps three-of-three wetland definition.

Finally, because the one-of-three parameter approach is not used for regulatory purposes at the federal level, if the Water Boards were to adopt this type of definition as the state wetland definition, it would create major inconsistencies with U.S. EPA and Corps wetland definitions. For these reasons, the State Water Board rejected the "one-parameter approach" as a viable alternative.

#### **Apply a Two-Criteria Test**

The State Water Board also considered a two-criteria test, in which an area must have any two of the three wetland indicators (wetland hydrology, hydric soils, and hydrophytic vegetation) to be considered a wetland. The two-criteria alternative is less inclusive than the one-criteria alternative, but more inclusive than the other alternatives. This alternative may result in more areas being identified as wetlands than is currently the case. As such, this alternative could meet the Procedures objective of advancing statewide efforts to ensure no overall net loss and a long-term net gain in the quantity, quality and sustainability of wetlands in California.

While not as prone to inaccurate identifications as the one-criterion alternative, this approach has not been used by state or federal agencies for either monitoring or regulatory purposes. There are therefore no field manuals describing how to delineate wetlands specifically using this method (although the Corps' manuals could potentially be used to identify each of the criteria). The two-criteria alternative would also result in "false-positive" issues as noted above if based on either soils or vegetation. It would create inconsistencies with U.S. EPA and the Corps permitting of discharges of dredged and fill material, which employs the three-criteria test. This alternative would therefore not conform to the Procedures objective of establishing a uniform regulatory approach consistent with the federal CWA section 404 program for the discharge of dredged or fill material into waters of the state, including wetland areas that are also waters of the state.

### **Apply a Three-Criteria Test**

The Corps' definition of wetlands, along with its guidance documents, is an example of a three-criteria approach because consideration of all three factors – hydrology, hydric soils, and hydrophytic vegetation – is included. Without all three parameters present, an area is not considered a wetland by the Corps.

From a wetland identification standpoint, strength of the three-of-three parameter approach is that there is an internal verification scheme inherent within the identification process that ensures that individual indicators of wetland hydrology, hydric soils, and hydrophytic vegetation are in fact wetland indicators. This verification occurs by virtue of the requirement that an indicator of any one characteristic be used to support wetland identification only when indicators of the other two characteristics are also present.

However, the weakness of this approach is that the three-of-three test leads to the exclusion of some important wetland types in California, such as un-vegetated coastal mudflats, playas and some seasonal wetlands.<sup>84</sup> As such, the State Water Board rejected the "three-criteria test" as a viable alternative.

#### **Preferred Alternative: Apply a Modified Three-Criteria Test**

Under this alternative, the wetland definition is:

An area is wetland if, under normal circumstances, (1) the area has continuous or recurrent saturation of the upper substrate caused by groundwater, or shallow surface water, or both; (2) the duration of such saturation is sufficient to cause anaerobic conditions in the upper substrate; and (3) the area's vegetation is dominated by hydrophytes or the area lacks vegetation.

This definition is similar to the federal definition<sup>85</sup> in that it identifies three wetland characteristics that determine the presence of a wetland: wetland hydrology, hydric soils, and hydrophytic vegetation. Unlike the federal definition, however, the Procedures' wetland definition includes one exception: it would only require the presence of hydric soils and wetland hydrology for an area devoid of vegetation (less than 5% cover) to be considered a wetland. However, if any vegetation is present, then the Corps' delineation procedures would apply to the vegetated component (i.e., hydrophytes must dominate). Examples of waters that would be considered wetlands by the Procedures, but not by the federal definition, are non-vegetated wetlands, or wetlands characterized by exposed bare substrates like mudflats and playas. The Corps definition refers to "saturated soil conditions", whereas the Water Board definition refers to saturated substrate leading to "anaerobic conditions in the upper substrate" which is a more inclusive term. However, both of these descriptions are functionally equivalent because both define conditions that would lead to dominance of hydrophytes, if the site is vegetated.

## **10.3** Issue: Wetlands Delineation Methods

The Water Boards generally apply the Corps' 1987 Manual and Supplements for wetland delineation. However, as described in Section 5, "Program Background," delineation procedures are inconsistent

<sup>&</sup>lt;sup>84</sup> To at least some extent, these concerns are mitigated by the use of Corps wetland delineation manuals designed for application to arid Western wetland delineation.

<sup>&</sup>lt;sup>85</sup> U.S. EPA wetland definition: areas that are inundated or saturated by surface or ground water at a frequency and duration sufficient to support and that under normal circumstances do support a prevalence of vegetation typically adapted for life in saturated soil conditions (40 CFR 230.3(t) and 40 CFR 230.41(a)(1)).

across Water Boards. There is a need for a single set of delineation methods for all Water Boards, to ensure the consistent identification of wetlands as defined in Section 6, "Project Description."

#### **Rely on the Corps' Delineation Methods**

One option is to continue to rely on the Corps' Manual and Supplements for wetland delineation. This approach would be consistent with delineation methods already used at the federal level. There is an internal verification scheme inherent within the identification process that ensures that individual indicators of wetland hydrology, hydric soils, and hydrophytic vegetation are in fact wetland indicators.

However, using the Corps' delineation methods with no modifications would lead to the exclusion of some important wetland types in California, such as un-vegetated coastal mudflats, playas, and some seasonal wetlands. As such, an unmodified application of the Corps' delineation methods would not meet the objectives of the Procedures.

#### **Preferred Alternative: Use Modified Corps' Delineation Methods**

The wetland delineation procedures in the Procedures are based on the Corps' 1987 Manual and Supplements, but allow Water Boards to adjust the 1987 Manual and Supplements to delineate non-vegetated wetlands. In addition, the Procedures would allow for supplemental field data from the wet season to be collected to substantiate wetland delineations conducted in the dry season. As such, the delineation procedures take advantage of established federal procedures while accommodating the variable wetland types present in California, meeting the stated objectives of the Procedures.

## **10.4** Issue: Defining Wetland Waters of the State

Water Code section 13260(a)(1) defines the term "waters of the state" as "any surface water or groundwater, including saline waters, with the boundaries of the state." Specific water body types, such as wetlands and streams, are not defined in the Water Code. The Procedures include a technical definition of a wetland that was developed by a technical advisory team without regard to jurisdictional considerations. Therefore, it is necessary to clarify when an area meeting the wetland definition is a water of the state under the Water Code.

# Include All Areas Meeting the Wetland Definition as Wetland Waters of the State

One alternative would be to provide that any feature meeting the wetland definition would be considered a water of the state. This would include the universe of all the areas which exhibit the defined wetland characteristics, regardless of size or nature. However, this alternative could include some areas that the Water Boards have generally not protected as waters of the state, such as small, artificially-created ornamental ponds and some temporary features such as puddles and tire ruts.

# Include Only Natural Areas Meeting the Wetland Definition as Wetland Waters of the State

A second alternative would be to provide that only natural features meeting the wetland definition would be considered waters of the state. This alternative would increase regulatory uncertainty because of the difficulty in determining which wetlands are "natural." California has a highly modified hydrologic landscape, in which water bodies have been channelized, rerouted, dammed, or hardscaped. Therefore, this alternative could arguably exclude some areas that the Water Boards have historically protected as waters of the state such as some reservoirs and hardened flood control channels.

#### Determine Wetland Waters of the State on a Case-by-case Basis

A third alternative would be to have the Water Boards determine whether wetland areas are waters of the state on a case-by-case basis. This alternative would grant the Water Boards the greatest amount of flexibility in addressing jurisdictional issues. This alternative would codify how jurisdictional determinations were made prior to the adoption of the Procedures. The version of the Procedures that was publicly noticed in June 2016 proposed making jurisdictional determinations on a case-by-case basis. Stakeholders expressed widespread opposition to this proposal because case-by-case determinations would fail to provide regulatory certainty and would likely result in statewide inconsistency in jurisdictional determinations.

## Preferred Alternative: Jurisdictional Framework for Determining Wetland Waters of the State

A third alternative is to provide that (1) all natural wetlands; (2) wetlands created by modification of waters of the state; (3) wetlands that are immediately adjacent to other waters of the state; (4) all wetlands meeting current or historic definitions of waters of the U.S.; and (4) some qualified artificial wetlands that meet the wetland definition would be considered waters of the state. This alternative is preferred because it is not overly inclusive and it will not exclude categories of features that have traditionally been regulated by the Water Boards. It would not include temporary features that have not traditionally been regulated as waters of the state. This alternative is also preferred because it would not rely exclusively on a distinction between natural and artificial wetlands that is sometimes difficult to determine. Instead, this alternative sets forth a number of categories of wetlands that are waters of the state that do not exclusively rely on the determination that a wetland is either natural or artificial. Establishing a "jurisdictional framework" will help reduce regulatory uncertainty, thereby reducing time and costs of projects and increasing regulatory efficiency and effectiveness. Because the framework still relies on the exercise of professional judgment in difficult cases and is somewhat complex, there will be less certainty than with some of the other alternatives. However, this alternative was ultimately preferred because it was a reasonable balance between regulatory certainty, historic practices, and needed flexibility.

## 10.5 Issue: Procedures for Regulation of Discharges of Dredged or Fill Material

Currently, the Water Boards are responsible for issuing section 401 certifications for projects involving waters of the United States. Projects discharging dredged or fill material to non-federal waters (which are not subject to CWA section 404 regulations) also fall under the Water Code permitting requirements for water quality administered by the Water Boards. The Water Boards issue WDRs for these projects. One of the objectives of the Procedures is to create a single set of permitting requirements for these activities under both section 401 certifications and WDRs.

#### **Do Not Provide Uniform Procedures**

Under this alternative, the State Water Board would not provide uniform procedures, and current practices would continue. It is possible that some Water Boards are currently applying some or all of the elements of the Procedures requirements. However, it is not possible to determine the full extent of these applications. Each Water Board's practice is based on how that Water Board interprets its authority to regulate waters of the state, and it is not always readily apparent simply by reviewing Basin Plans, existing permits, and other regulations.

Because of the inconsistencies, uncertainty, and inefficiencies associated with the current absence of uniform permitting procedures for all waters of the state, the State Water Board rejected this option.

## Establish Uniform Permitting Procedures Modeled on Federal Permitting Procedures

The State Water Board considered adopting the federal Guidelines and associated Regulatory Guidance Letters without any changes or modifications. The Water Boards would apply the federal Guidelines to all waters of the state (including those that are not under federal jurisdiction). The advantage of this approach would be consistency with the federal program.

The disadvantage would be a missed opportunity to adjust the federal program for long-standing Water Board issues with the federal program. Specifically, the Procedures adds clarity to the use of the watershed approach to the approval of permits and mitigation for the discharge of dredged or fill material, incentivizes the use of watershed plans by reducing mitigation requirements for plan approval by the Water Boards, and adjusts mitigation requirements to better address project watershed aquatic resource needs. Therefore, this alternative would not be as protective of waters of the state.

Additionally, there would be no process for exempting the alternative analysis requirement for projects with minimal impacts. For these reasons, the State Water Board has rejected this alternative.

### Preferred Alternative: Establish Uniform Procedures Modeled on Federal Procedures, but Provide Additional Guidance and Requirements

This alternative is to establish uniform procedures based on federal procedures, but applicable to all waters of the state (including those not under federal jurisdiction) and with modifications for additional

guidance and requirements. The additional guidance and requirements beyond those included in federal permitting procedures and existing WDR requirements are described in detail in Section 6, "Project Description." As described above, these differences support a more comprehensive watershed approach to review and approval of applications. Additionally, the Procedures provide a process for exempting the alternatives analysis requirement for projects with minimal impacts in order to better align with the Corps' alternatives analysis requirements. As to the latter, the Corps generally does not require a project-specific alternatives analyses from applicants for general permits for projects with minimal impacts (e.g., nationwide permits) since the Corps provides the analysis when developing general permits.

## **10.6** Issue: Exclusions

The CWA exempts six categories of activities, including farming, ranching, and silviculture, from dredge or fill regulation (see CWA section 404(f), 33 CFR 232.3(c), and 33 CFR 323.4). In addition to these classes of activities, certain areas that are outside of the definition of "waters of the United States" are also excluded, including prior converted cropland and waste treatment systems.

#### **Do Not Exclude Any Activities or Areas**

One potential alternative to maximize protection of wetlands is not to exclude any activities or areas from application requirements. Under this alternative, all project proponents seeking to discharge dredged or fill material would be subject to the Procedures. The advantage of this approach is that there would be increased evaluation of project alternatives, and potentially increased protection of all state waters, including wetlands, from dredge or fill discharges related to the farming, ranching and silvicultural activities.

The disadvantages of this approach are that the Procedures would not be consistent with the CWA section 404 program. This could contribute to potential compliance issues stemming from confusion over differences in federal/state regulations, and cause inefficiencies and increases in administrative costs due the lack of a supporting federal program regulating these activities and areas. It would require Water Board regulation of farming, ranching and silvicultural activities for dredge or fill discharges under the Procedures requirements that may be more effectively regulated under other Water Board authorities and programs. For these reasons, the State Water Board rejected this alternative.

### Preferred Alternative: Exclude All CWA Section 404(f)(1) Activities and Areas

For consistency with the federal program and efficiency in program management, the Procedures for the regulation of dredge or fill discharges conform to the federal dredge or fill program. This alternative excludes the same activities and areas as the federal program. However, the exclusions do not limit the Water Boards' ability to issue WDRs for these waters or activities in accordance with the California Water Code.

Note that the jurisdictional framework excludes certain waste treatment wetlands that were artificially created. In addition, there is an exclusion from the Procedures for routine operation and maintenance

activities for artificially-created waters that are used and maintained for wastewater treatment. These differences in regulation of waste treatment systems were necessary in part to account for differences in jurisdiction. For example, waste treatment systems may affect groundwater and are accordingly not appropriate to exclude categorically. In addition, certain waste treatment systems were created in existing waters of the state such that regulating the water quality of the waste treatment systems is appropriate.

# **11.** ECONOMIC CONSIDERATIONS

Several sections of the California Water Code and CEQA require that the Water Boards consider economics when they regulate water quality. Water Code section 13000 states that "[a]ctivities and factors which may affect the quality of the waters of the state shall be regulated to attain the highest water quality which is reasonable, considering all demands being made and to be made on those waters and the total values involved, beneficial and detrimental, economic and social, tangible and intangible." This section of the Water Code, while applicable to the Procedures, does not place any affirmative duty on the Water Boards to conduct a formal economic analysis.

Water Code section 13141 relates to implementation of agricultural water quality control programs, and is not applicable to the Procedures. Water Code section 13241 requires that the Water Boards consider economics when they adopt water quality objectives. Because the Procedures do not contain water quality objectives, section 13241 is not applicable.

CEQA requires that whenever the Water Boards adopt rules that require the installation of pollution control equipment or establish a performance standard or treatment requirement, the Water Boards must conduct an environmental analysis of the reasonably foreseeable methods of compliance.<sup>86</sup> This analysis must take into account a reasonable range of factors, including economics. However, the Procedures do not require the installation of pollution control equipment or establish a performance standard or treatment requirement.

The CWA and its implementing regulations do not require consideration of economics when setting water quality criteria. According to the U.S. EPA, economics should be addressed during the designation, or de-designation, of potential beneficial uses,<sup>87</sup> which the Procedures do not attempt to do. Federal public participation regulations also require, whenever possible, that social, economic and environmental consequences be clearly stated in informational material.<sup>88</sup>

Porter-Cologne section 13241 requires the Water Boards to take "economic considerations," among other factors, into account when they establish water quality objectives. To meet the economic considerations requirement, State Water Board (1999; 1994) concluded that, at a minimum, the Regional Water Boards must analyze:

• Whether the proposed objective is currently being attained;

 <sup>&</sup>lt;sup>86</sup> Pub. Res. Code § 21159, 14 CCR 15064
 <sup>87</sup> 40 CFR 131.10(d) and 40 CFR 131.10(g)(6)

<sup>&</sup>lt;sup>88</sup> 40 CFR 25.4

#### • If not, what methods are available to achieve compliance; and

#### • The cost of those methods.

If the economic consequences of adoption are potentially significant, the Water Boards must explain why adoption is necessary to ensure reasonable protection of beneficial uses or prevent nuisance. The Boards can adopt objectives despite significant economic consequences; there is no requirement for a formal cost-benefit analysis.

The Procedures do not include water quality objectives. However, consistent with State Water Board guidance for considering economics of policies that establish objectives, and that the Regional Boards then adopt in their Basin Plans, this section of the Staff Report includes an analysis of compliance with the Procedures, methods for achieving compliance, and the cost of those methods.<sup>89</sup>

## **11.1 Baseline for the Analysis**

Section 5 provides a description of the program, including existing regulations. Under baseline requirements, discharges to waters of the state, including wetlands, must comply with a variety of federal and state procedural, analytical, and discharge limitation requirements. The current regulatory framework is the baseline for measuring the potential incremental changes associated with the Procedures.

### **11.2 Estimated Extent of Current Consistency with Procedures**

As discussed in Section 6, "Project Description," many elements of the Procedures are the same as the federal Guidelines, meaning that much of the Procedures are already applicable to projects in waters that are under federal jurisdiction. As such, the Procedures will not significantly change the regulation of dredge or fill projects in waters of the state under federal jurisdiction, and the majority of applicants are already in compliance with the Procedures.

A small number of WDRs each year (currently less than 1% of permits; see Section 5, "Project Background") are for discharges to waters of the state that are not federally jurisdictional and therefore not already subject to the CWA and Corps permitting requirements. In many cases, elements of the Procedures are already applicable to these WDRs. For example, State Water Board Water Quality Order No. 2004-004-DWQ, which is restricted to non-federal waters, requires compensatory mitigation for discharges to all waters of the state. However, the current regulatory framework for these WDRs does

<sup>&</sup>lt;sup>89</sup> This analysis does not represent a cost-benefit analysis.

not include a formal alternatives analysis and selection of the LEDPA. In addition, as discussed in section 6, alternatives analysis procedures have been inconsistent across the Water Boards. Some regions may require fewer alternatives analyses under the Procedures, and others may require more. This could be true for both discharges solely to waters of the state, and for discharges to waters of the U.S. that are regulated under individual Orders. However, this is expected to affect only a small number of applicants and, on balance, the statewide effect would be similar to baseline.

To identify the extent of current compliance with the Procedures, the State Water Board evaluated a selection of these types of Orders. Table 11-1 summarizes the results. The Procedures may also have the effect of shifting activities away from waters of the state to avoid dredge and fill impacts. However, there is no information with which to assess the magnitude of resulting costs. Where upland land costs are higher, there may also be opportunity for higher project returns. Such circumstances are highly site and project specific.<sup>90</sup>

Order (Year)	Project Type	Evaluation of Consistency with Procedures		
	State Water Board			
Water Quality Certification Amendment 2, CALTRANS Donner Segment 3 Roadway Rehabilitation Project (2008)	Transportation (road rehabilitation and upgrade)	May not be consistent with proposed requirement for alternatives analysis; Corps NWP 23 (non-certified) <sup>1</sup>		
WDR for Southern California Edison Company for Segments 4, 5, and 10 of the Tehachapi Renewable Transmission Project; WDID No. SB10003IN (2010)	Construction of electricity transmission infrastructure	Consistent; Order indicates alternatives were evaluated and LEDPA selected		
2004-0004-DWQ, Statewide General WDR for Dredged or Fill Discharges to Waters Deemed by the Corps to be Outside of Federal Jurisdiction (2004)	Discharge of not more than 0.2 acre and 400 linear feet of fill [waivers for discharges exempt from CWA section 404(f)]	Not applicable. This project qualifies for a general Order and therefore are not subject to the Procedures. Note, consistent with the Procedures, mitigation plan requires alternatives analysis effort commensurate with the purpose of the discharge and value of waters/level of impact		

<sup>&</sup>lt;sup>90</sup> Orders used in the economic analysis are from Orders that were issued in 2008-2011. Procedures for application review and approval remains unchanged from the time this sample was taken and reflects current practice.

Order (Year)	Project Type	Evaluation of Consistency with Procedures
	Region 1	
Notice of Coverage, Waiver of WDRs for Minor Dredging and Fill Activities for the Rudy Light, West Fork Russian River Streambank Stabilization Project (2010)	Streambank stabilization	Consistent; Procedures allows for on-site alternatives analysis for projects that by their nature cannot be located in alternate locations, such as bank stabilization projects. On-site alternatives were implemented for this project by implementing bioengineering techniques and minimizing the installation of rip-rap.
Water Quality Certification for the Campbell Creek Apartments; WDID No. 1B11088NHU (2011)	Apartment building construction	May not be consistent with requirement for alternatives analysis and selection of LEDPA; Corps NWP 29(non-certified); Mitigated Negative Declaration issued under CEQA
Water Quality Certification for the Humboldt County DPW – Williams Creek Bridge Replacement at Williams Creek Road; WDID N. 1B11048NHU (2011)	Bridge replacement	Likely consistent; on-site avoidance and minimization measures implemented may have met the alternatives analysis requirements because the project could not be located anywhere else; Corps NWP 3 issued (non-certified)
	Region 2	
WDR for Stanford University; Culverting of a Seasonal Channel Between Olmstead Road and Stanford Ave; Order No. R2-2008- 0072 (2008)	Construction of campus housing; filling of a seasonal channel	Consistent; project is consistent with University plan, which was subject to full EIR pursuant to CEQA and associated alternatives analysis requirements for impacts to waters
Water Quality Certification for Repair and Restoration of Creek Channel and Riparian Area (2010)	Channel stabilization, repair, and restoration	Consistent; project will restore natural channel and would receive an alternatives analysis exemption because the project would have met the requirements of a restoration project; Corps issued NWP (non-certified)

Table 11-1. Estimated Compliance with Procedures

Order (Year)	Project Type	Evaluation of Consistency with Procedures	
	Fillettiype	-	
Water Quality Certification for the Irrigation Pond Project at the Sunol Valley Golf Course (2010)	Improvement of golf course irrigation water retention system	May not be consistent with requirement for alternatives analysis and selection of LEDPA; Corps permit issued under non- certified NWP 13; Negative Declaration issued under CEQA	
	Region 3		
Technically Conditioned Water Quality Certification Number 34210WQ17 for Santa Maria River: Bonita School Road and Flap Gate Pilot Channels (2010)	Channel excavation	Likely consistent; on-site avoidance and minimization measures implemented may have met the alternatives analysis requirements because the project could not be located in an alternate location	
Water Quality Certification Number 33510WQ01 for the Storm Repair at Coalinga Road Over Horsethief Canyon Creek Project (2010)	Culvert replacement and road washout repair	Likely consistent; on-site avoidance and minimization measures implemented may have met the alternatives analysis requirements because the project could not be located in an alternate location; Corps NWPs 14 and 33 (non-certified)	
Water Quality Certification and WDR for Los Angeles County Flood Control District, Proposed Maintenance clearing of Engineered Earth-Bottom Flood Control Channels; Order No. R4-2010-0021 (2010)	Vegetation and debris clearing from 99 earth- bottom channel reaches for flood protection	Likely consistent; on-site avoidance and minimization measures implemented may have met the alternatives analysis requirements because the project could not be located in an alternate location; Corps NWP 31 (non-certified)	
Region 4			
Water Quality Certification for Proposed Viewpoint School Modernization – 2010 Hydrology Improvement Project (2010)	Flood control improvements for school modernization project	Consistent; permit indicates that an alternatives analysis was completed and LEDPA selected	
WDR for City of Ventura, Moreland Drainage Ditch Channel Maintenance; Order No. R4-2009- 0093 (2009)	Ditch dredging	Likely consistent; on-site avoidance and minimization measures implemented may have met the alternatives analysis requirements because the project could not be located in an alternate location	

 Table 11- 1. Estimated Compliance with Procedures

Table 11- 1. Estimated Compliance with Procedures			
Order (Year)	Project Type	Evaluation of Consistency with Procedures	
	Region 5		
WDR for Tejon Mountain Village, LLC; Order No. R5-2011-0018	Resort development	May not be consistent with requirement for alternatives analysis and selection of LEDPA; EIR completed pursuant to CEQA	
Clean Water Act §401 Technically Conditioned Water Quality Certification and WDR for Discharge of Dredge and/or Fill Material; Feather River Parkway/Willow Island Project (WDID#5A51CR00055) (2010)	Park establishment	May not be consistent with need for alternatives analysis and selection of LEDPA; Corps permit issued under non- certified NWP 42; Mitigated Negative Declaration issued under CEQA	
Amendment for the Clean Water Act §401 Technically Conditioned Water Quality Certification and WDR for Discharge of Dredged and/or Fill Materials; Granite Lakes Estates Project (WDID#5A1CR00291) (2010)	Residential development	May not be consistent with need for alternatives analysis and selection of LEDPA; EIR completed pursuant to CEQA; Corps permit issued under non-certified NWP 29	
	Region 6		
Notice of Applicability for General WDR for Small Construction, including Utility, Public Works, and Minor Streambed/Lakebed Alteration Projects, Board Order No R6T-2003-0004, Coram California Development Limited Partners Cameron Ridge Wind Project (2011)	Construction and operation of wind energy generation facility	May not be consistent with need for alternatives analysis and selection of LEDPA; Mitigated Negative Declaration issued under CEQA	
Water Quality Certification for the Eagle Lake Sewage Pond Fence Project; WDID 6A181004007 (2010)	Repair and upgrade of wastewater treatment facility	Consistent; permit indicates that alternatives were considered in the Environmental Assessment; Corps permit issued under non-certified NWP 18; Mitigated Negative Declaration issued under CEQA	

 Table 11- 1. Estimated Compliance with Procedures

Order (Year)	Project Type	Evaluation of Consistency with Procedures		
Order to Amend CWA §401 Water Quality Certification and WDR Exemption, Donner Lake Public Pier Replacement Project; WDID No. 6A290906004 (2010)	Replacement of 2 piers	Likely consistent; Procedures allow for alternatives analysis based on a description of avoidance and minimization measures because the project has impacts less than 0.1 acres; Corps NWP 18 (non-certified); exempt from CEQA		
	Region 7			
Order for Technically-Conditioned CWA §401 Water Quality Certification for Discharge of Dredged and/or Fill Materials (2010)	Bridge replacement	Likely consistent; on-site avoidance and minimization measures implemented may have met the alternatives analysis requirements because the project could not be located in an alternate location; Corps NWP 3 (non-certified); exempt from CEQA		
Regional General Permit No. 63 Pre-Construction Notification for No. SPL-2010-01178-SME (2010)	Pole replacement	Not applicable. This project qualifies for a general Order and therefore are not subject to the Procedures.		
Region 8				
CWA §401 Water Quality Standards Certification for Stonefield Chino Hills 37 – TTM 18393 (2010)	Residential development	May not be consistent with requirement for alternatives analysis and selection of LEDPA; EIR completed pursuant to CEQA; Corps permit issued under non-certified NWP 29		
WDR Order No. R8-2010-54 for Hemet Hospitality Investments LLC, Florida Promenade Specific Plan Amendment (2010)	Commercial development	Likely not consistent with requirement for alternatives analysis and selection of LEDPA; Mitigated Negative Declaration issued under CEQA		
CWA §401 Water Quality Standards Certification for the Rancho Jurupa Sports Park Project (2010)	Installation of a drainage outlet	Likely consistent; Procedures allow for alternatives analysis based on a description of avoidance and minimization measures because the project has impacts less than 0.1 acres; (permit indicates that impacts would be restricted to 0.003 acres); Corps NWP 7 (non-certified); Mitigated Negative Declaration issued under CEQA		

 Table 11- 1. Estimated Compliance with Procedures

Order (Year)	Project Type	Evaluation of Consistency with Procedures		
	Region 9			
Action on Request for CWA §401 Water Quality Certification and Waste Discharge Requirements for Discharge of Dredged and/or Fill Materials; Kingdom Hall of Jehovah's Witnesses Project, Certification No. 11C-028 (2011)	Kingdom Hall construction	Likely not consistent with requirement for alternatives analysis and selection of LEDPA; Corps permit issued under non- certified NWP 14; Mitigated Negative Declaration issued under CEQA		
Action on Request for CWA §401 Water Quality Certification for Tijuana River Valley Wetland Mitigation Project, 09C-021 (2011)	Wetland restoration for mitigation credits	May not be consistent with requirement for alternatives analysis and selection of LEDPA; EIR completed pursuant to CEQA; However, it is likely that information regarding consideration of alternative sites would have already been collected as part of the process of choosing the selected site. Corps permit issued under non-certified NWP 27, 33, and 43		
CWA §401 Water Quality Standards Certification No 11C-007 for the State Route 79 Widening Project (2011)	Road widening	Likely consistent; on-site avoidance and minimization measures implemented may have met the alternatives analysis requirements because the project could not be located in an alternate location; Corps permit issued under non-certified NWP 14; Mitigated Negative Declaration issued under CEQA		

Table 11-1. Estimated Compliance with Procedures

Orders for discharges of dredged or fill material to waters of the state (including wetlands), as shown in Table 11-1, are largely in compliance with the Procedures.<sup>91</sup> However, there may be some inconsistency with respect to the alternatives analysis requirement and selecting the LEDPA. In some instances, information contained in the Orders is not sufficient to make such a determination. Additionally, the alternatives analysis requirements may already be partially or fully satisfied if the project is subject to

<sup>&</sup>lt;sup>91</sup> Activities that are exempt from requirements under CWA §404(f) are also exempt from the Procedures requirements.

full CEQA review (whether or not the proposal affects waters of the state under existing regulations). CEQA Guidelines require EIRs to:

"describe a range of reasonable alternatives to the project, or to the location of the project which would feasibly attain most of the basic objectives of the project but would avoid or substantially lessen any of the significant effects of the project, and evaluate the comparative merits of the alternatives" (section 15126.6(a)).

Since EIRs cover a much broader set of environmental impacts<sup>92</sup> than impacts to water resources (including wetlands), alternatives analyses conducted pursuant to CEQA may be very detailed and rigorous. As such, the CEQA alternatives analyses for individual projects may be sufficient to fulfill Procedures requirements. However, the alternatives analysis in an EIR does not always include alternatives designed specifically to avoid or minimize impacts to waters; rather, the alternatives assessed are often larger-scale project alternatives. An alternatives analysis specific to the Procedures would include other alternatives more focused on impacts to these waters only, such as alternative locations to the waters. Nevertheless, a site-specific project EIR analysis likely contains all the site description and project planning documentation needed for the alternatives analysis and LEDPA selection.

Additionally, the Procedures require that the Water Boards consider the potential effects of a discharge using a watershed approach, which is an analytical process for evaluating the environmental effects of a proposed project and making compensatory mitigation decisions that support the sustainability or improvement of the abundance, diversity, and condition of aquatic resources in a watershed. Some existing Orders do not explicitly cite a watershed approach. Further, while the federal Guidelines require using a watershed approach in establishing compensatory mitigation plans, federal guidelines do not require such an approach for evaluating discharges of dredged or fill material.

However, the Water Boards are generally already implementing a watershed approach, as demonstrated by the preference for on-site mitigation within the project watershed and restoration of natural functions of waterbodies for Orders requiring mitigation to sustain watershed services.

<sup>&</sup>lt;sup>92</sup> EIRs must consider impacts to the following resource areas: aesthetics, agriculture and forest resources, air quality, biological resources, cultural resources, geology and soils, greenhouse gas emissions, hazards and hazardous materials, hydrology and water quality, land use and planning, mineral resources, noise, population and housing, public health and vector control, public services, recreation, transportation and traffic, and utilities and service systems.

## **11.3 Compliance Methods and Costs**

The universe of future applicants and projects involving dredge or fill discharges is largely unknown. Although the types of future activities that could impact waters of the state, are expected to be similar to those that have required section 401 certification and WDRs in the past (e.g., infrastructure construction and maintenance, housing development), the particular projects, extent and location of the waters that may be affected will be shaped by a number of factors, including future economic and demographic trends. Thus, only a general qualitative assessment of potential incremental costs is practicable. This section discusses the potential cost impacts of methods available to achieve compliance with the Procedures.

#### Alternatives Analysis

The Procedures require that, with some exceptions, applicants seeking to discharge dredged or fill material to waters of the state conduct an analysis of practicable alternatives to determine the LEDPA. Practicable alternatives may include alternative available locations, designs, and reductions in size, configuration, or density.

The level of effort associated with alternatives analyses requirements may be minimal. For example, the certification by the San Francisco Bay Water Board for an irrigation pond project at a golf course, permitted by the Corps under Nationwide Permit 13 did not indicate an alternatives analysis was required. However, detailed site design, and stormwater control were documented in the certification. Therefore, the level of effort associated with evaluating project alternatives may be relatively small. The same would likely be true for many of the section 401 certifications as roughly 80% of these Orders are typically issued for impacts of less than one-tenth of an acre to waters of the state (data based on compilation of water quality certifications issued 2009-2013).

The Procedures requires applicants to consider a range of practicable alternatives that may have less adverse environmental impacts. It incorporates the federal Guidelines, which describe "practicable" as:

"available and capable of being done after taking into consideration cost, existing technology, and logistics in light of overall project purposes. If it is otherwise a practicable alternative, an area not presently owned by the applicant, which could reasonably be obtained, utilized, expanded or managed in order to fulfill the basic purpose of the proposed activity may be considered."

Consideration of what constitutes a practicable alternative will vary depending on the type of project proposed. The determination of what constitutes an unreasonable expense of an alternative should relate to whether the projected cost is substantially greater than the costs normally associated with the particular type of project.

Under existing policy and regulatory conditions, for projects that are not minimally impacting, applicants are likely to compile extensive documentation of the environmental impacts, site design, stormwater

controls, mitigation strategies, and other relevant factors, especially if they are subject to full CEQA review. As such, analysis to examine alternatives that would avoid or minimize impacts to waters of the state may represent a small portion of the costs of the existing analysis. Projects that are not subject to CEQA review are likely to be less complex than those subject to CEQA. As such, the level of effort that would be needed would likely be commensurate with the scope and potential for adverse environmental impacts on the aquatic environment, similar to implementation of federal Guidelines. Since these projects are not subject to full CEQA review, significant environmental impacts may be unlikely.

The costs of analyzing project alternatives and selecting LEDPA will be highly site- and project-specific; however, such costs are not likely to account for a large share of overall project costs. For example, the need to evaluate alternatives to filling a roadside drainage ditch that includes some wetland as part of widening a road may involve determining the impacts of a number of alternatives: not widening the road, widening the road on the other side, and widening the road around the wetland area with a separated lane. The applicant may have evaluated many of these options as part of the current design plan (e.g., in identifying lowest cost design alternatives; evaluating stormwater control plans).

The cost of preparing an alternatives analysis is some fraction of the total cost of permit preparation. Based on a sample of 103 individual permits and nationwide permits (primarily for projects such as road maintenance, flood control, and stormwater management work), Sunding and Zilberman (2002) estimated an average cost to an applicant of preparing a Nationwide Permit application of \$30,000, with a median of \$11,000 and range of \$2,000 to \$140,000. In one study, 58 percent of a sample of projects receiving nationwide permits had discharges affecting more than one-half of an acre of wetlands.

If the applicable Water Board determines that an alternatives analysis or justification for LEDPA selection is insufficient, it may request additional information, analyses, or justifications. Selection of the LEDPA may also require additional project planning or longer-term construction. There may be opportunity costs in such cases including for idled and extended labor and equipment costs, storage, bonds, material inflation, home office overhead, field office overhead, and other project components (Zack and Badala, 2011). Alternatively, the consistency provided by the Procedures may enable better and more efficient project planning, reducing costs associated with uncertainty.

#### Alternate Project Designs

Alternatives analysis may or may not result in identifying alternate project designs that avoid or minimize adverse environmental impacts, including cumulative impacts. Whether such analyses will lead to project design alterations with implications for overall project costs is also unknown. Design changes associated with avoiding areas recurrently inundated with water could lead to costs (e.g., if applicants are required to move the project to a more expensive upland lot away from wetlands) or cost savings (e.g., if design or site alterations lead to less extensive alterations or construction or results in less compensatory mitigation).

Additionally, by selecting the LEDPA, applicants may avoid other regulatory requirements arising from proposed discharges to wetland ecosystems if the alternate project design eliminates such discharges. For example, the California Fish and Wildlife Code (section 1601- section 1603) restricts alterations to rivers, streams, and lakes, including diversion, obstruction, and fill-related activities that will impact fish and wildlife resources. It requires proposed projects to obtain a permit from the California Department of Fish and Wildlife (CDFW) detailing measures that the applicant will take to protect fish and wildlife resources. By avoiding potential for these impacts, LEDPA selection may reduce the associated permitting and project design costs. If the LEDPA avoids impacts to wetland habitats, this alternative may similarly reduce costs associated with federal and state Endangered Species Act consultations, local zoning for wetland projects, and other requirements.

Selection of the LEDPA may be associated with opportunity costs compared to the proposed site location, or may result in increased project profitability. There may also be other distributional economic impacts that may accrue to different parties (not just the applicant), just as there are with the original project design. However, given that the universe of potentially affected projects is unknown, the types and magnitudes of potential costs or cost savings are unknown.

#### **Compensatory Mitigation**

Since all waters of the state area already subject to compensatory mitigation requirements, the Procedures are not likely to change the quantity of compensatory mitigation required statewide. However, there may be some minor increases or decreases in compensatory mitigation project requirements at the project level. For example, if the Procedures result in some projects relocating away from wetlands via selection of LEDPA, this may result in a decrease in compensatory mitigation requirements. As such, there may be some indirect cost savings to project developers due to avoided compensatory mitigation projects and associated requirements. For informational purposes and to document the range of economic considerations, this section discusses the potential magnitude of these costs or cost savings.

Compensatory mitigation includes costs associated with the purchase of credits, biological studies, land acquisition, engineering design, capital (including plant and materials), monitoring, and operations and maintenance (including labor and energy). Such costs are site- and project-specific, reflecting a number of factors: availability of onsite mitigation opportunities; availability and value of nearby offsite mitigation locations; amount and type of mitigation; and complexity and value of the resources affected. Additionally, the costs of compensatory mitigation also include financial assurances (e.g., performance bonds, escrow accounts, casualty insurance, letters of credit, and legislative appropriations) and long-term site protection. The Water Boards also include compensatory mitigation provisions in WDRs.

The Environmental Law Institute (ELI, 2007) notes that while all compensatory mitigation methods face the same costs of long-term management, site protection, and easement defense, other factors result in significant cost differentials. The primary costs related to wetland preservation may be land acquisition, while creation may require significant earth-moving activities, planting, and the installation of watercontrol structures. Restoration and enhancement involve manipulating conditions at existing or previously existing wetland sites, and therefore may carry fewer construction costs than creation.

Martin et al. (2006) note that permittee-responsible compensatory mitigation costs are not fully observable, and are likely to be highly variable based on project size, difficulty, and land costs. Costs include those associated with:

- **Compliance:** identifying and securing compensatory mitigation sites; preparing mitigation project plans for review and approval; and construction, monitoring, and long-term maintenance of the project;
- *Time*: potential opportunity costs of any delay in permit issuance associated with the development and approval of mitigation plan; and
- *Risk*: potential remediation costs if the compensatory mitigation project fails to fulfill objectives.

As part of an economic analysis of guidance regarding the definition of waters of the United States, U.S. EPA and the Corps (2011) estimated compensatory mitigation costs in each state, based on public data records, phone inquiries, internet searches, and published studies. U.S. EPA and the Corps (2011) found that costs for compensatory mitigation projects in California (2009 to 2010) range from \$18,500 to \$159,250 per acre.<sup>93</sup>

These mitigation costs are not likely to represent a substantial portion of total project costs. Parker et al. (2007) evaluated the impacts of compensatory mitigation requirements on development potential on 11 sites in Oregon, and found that, due to the rapid increases in development and construction costs, on-site or off-site mitigation do not account for a large percentage of development costs overall. According to their analysis, mitigation costs represent 1% to 5% of total project construction costs.<sup>94</sup>

Permittee-responsible compensatory mitigation costs may be inferred from restoration project costs. Tables 11-2 and 11-3 below show the costs associated with wetland restoration projects completed by the Southern California Wetlands Recovery Project (SCWRP). Table 11-2 lists total project costs for restoration work, land acquisition and planning, and Table 11-3 lists the per acre costs of these projects for restoration work and land acquisition. Smaller scale mitigation projects may be associated with higher unit costs (e.g., due to lack of economies of scale, or expertise of entity performing the

<sup>&</sup>lt;sup>93</sup> U.S. EPA and the Corps (2014), an updated cost-benefit analysis of the proposed waters of the United States definition, uses the same cost estimate.

<sup>&</sup>lt;sup>94</sup> This excludes one outlier, for which on-site mitigation represented 65% of construction costs because it required using a large portion of the buildable land on-site. Off-site mitigation for the project was less than 5%.

mitigation) or lower unit costs (e.g., need for smaller area; higher potential for success with lower complexity).

Title (Local Lead)	Total Cost	Description	
Sample Restoration Project Costs - Southern California			
Cottonwood Creek Park Riparian Restoration (City of Encinitas)	\$272,500	Recreate portions of riparian stream corridor on Cottonwood and Moonlight Creeks, in northern San Diego County	
Upper Sulphur Creek Restoration Project (City of Laguna Niguel)	\$1,385,780	Restore up to 28 acres of wildlife habitat as native wetland, transitional and scrub plant communities along 1.7-miles of Upper Sulphur Creek, including removing 3600 feet of concrete channel.	
Summerland/Greenwell Preserve Restoration (Summerland Greenwell Preserve)	\$181,827	Restore 2 acres of riparian habitat at the Summerland/Greenwell Preserve	
San Elijo Lagoon Exotics Removal (San Elijo Lagoon Conservancy)	\$73,000	Remove exotics plants from approximately 2.4 acres along the southern edge of San Elijo Lagoon and revegetate with native and buffer species.	
Malibu Creek Arundo Removal Project (Mountains Restoration Trust)	\$358,400	Remove <i>Arundo donax</i> from approximately 5.2 miles of stream corridor along Malibu Creek.	
Santa Barbara Urban Streams and Wetlands Restoration (Community Environmental Council)	\$322,000	Implementation of the San Jose Creek Restoration Plan, and preparation of an enhancement plan for four Santa Barbara County watersheds.	
Arroyo Burro Estuary and Mesa Creek Restoration (City of Santa Barbara)	\$1,089,000	Expanded the Arroyo Burro Estuary, restoring the lower portion of Mesa Creek, planting native vegetation and improving access.	

 Table 11- 2.
 Southern California Wetlands Recovery Project Completed Projects

		/ Project Completed Projects	
Title (Local Lead)	Total Cost	Description	
Western Goleta Slough Wetland Restoration Project	\$2,734,312	Enhance and expand wetland habitat throughout the 34.41 acres owned by the Department of Fish and Wildlife in the Goleta Slough Ecological Reserve.	
Prisoners Wetland and Lower Canada del Puerto Restoration	\$775,069	Restore a coastal wetland and one mile of a stream corridor at Prisoners Harbor and Cañada del Puerto, the primary access point for Santa Cruz Island, Channel Islands National Park.	
Colorado Lagoon Restoration	\$13,335,683	Completed Phase I of the restoration of Colorado Lagoon, a 44-acre saltwater lagoon connected to Alamitos Bay. Phase I included dredging of the lagoon, stormwater diversion, bank stabilization, culvert cleaning, and native plantings.	
Las Flores Creek Restoration	\$4,693,733	Restore approximately one-half mile of Las Flores Creek in Malibu including exotic plant removal, bank stabilization and riparian habitat enhancement.	
Malibu Lagoon Restoration and Enhancement	\$6,596,695	Restore and enhance the ecological structure and function of Malibu Lagoon by increasing circulation and enhancing wetland habitat.	
Restoration of Riparian Habitat in the Carlsbad Hydrologic Unit	\$5,460,000	Remove non-native plant species, and restore riparian and select upland habitat areas in the Carlsbad Hydrologic Unit.	
Sample Project Land Acquisition Costs – Southern California			
Fenton Properties Acquisition	\$3,000,000	Acquire approximately 100 acres of riparian habitat located along the Otay River from I-5 to highway 805	

Table 11-2. Southern California Wetlands Recovery Project Completed Projects
--

Title (Local Lead)	Total Cost	Description
San Dieguito Lagoon Wetland Acquisition - Boudreau Total (San Dieguito River Park Joint Powers Authority)	\$4,253,000	Acquire 75 acres within the floodplain of the San Dieguito River, located east of and immediately adjacent to the 400-acre San Dieguito Wetland Restoration Project.
San Elijo Lagoon Acquisition Program (San Elijo Lagoon Conservancy)	\$3,717,000	Acquire up to 100 acres of property along the margins of San Elijo Lagoon
Buena Vista Creek Acquisition, Sherman Parcel (County of San Diego)	\$9,500,000	Acquire approximately 133.8 acres of land along Buena Vista Creek.
Huntington Beach Wetlands Piccirelli Acquisition (Huntington Beach Wetlands Conservancy)	\$1,693,066	Acquire 45 acres of the Huntington Beach wetlands located on either side of Magnolia Avenue
Huntington Beach Wetlands Edison Acquisition (Huntington Beach Wetlands Conservancy)	\$945,000	Acquire 20-acre parcel of the Huntington Beach wetlands adjacent to power plant
Los Cerritos Wetlands Complex - Bryant Acquisition (Los Cerritos Wetlands Authority)	\$14,000,000	Acquire approximately 360 acres of the historic Los Cerritos Wetlands Complex, near the mouth of the San Gabriel River
Ballona Wetlands Acquisition (Dept. of Fish and Game)	\$140,000,000	Acquire from willing sellers properties within the Ballona Wetlands complex
Upper Zuniga Road Acquisitions (Mountains Restoration Trust)	\$1,020,000	Acquire approximately 120 acres in the upper Topanga watershed including Zuniga Pond, a man- made pond near Upper Zuniga Road in the Topanga Creek watershed to protect western pond turtle habitat, a state-listed species of special concern.
Tuna Canyon SEA Acquisition (Mountains Restoration Trust)	\$1,625,000	Acquire approximately 417 acres of land at the lower end of Tuna Canyon to protect a perennial spring and well-developed riparian habitat

Title (Local Lead)	Total Cost	Description
Cold Creek Riparian Acquisitions, Part 1 (Mountains Restoration Trust)		Acquire 71.5 acres of upland and riparian habitat along Cold Creek, a tributary to Malibu Creek
Arroyo Hondo Ranch Acquisition (Land Trust of Santa Barbara County)	\$6,176,000	Acquire 778 acres of riparian and grassland habitat along Arroyo Hondo Creek
Devereux Slough: Ocean Meadows Acquisition	\$7,000,000	Acquired a 63-acre parcel in upper Devereux Slough for the purposes of preserving and restoring fish and wildlife habitat and open space.
Lower Los Angeles River Acquisitions	\$20,000,000	Acquire properties adjacent to the lower Los Angeles River suitable for wetland and riparian restoration projects.
San Diego River Land Conservation Program: Hanlon-Walker Acquisition	\$2,144,500	Purchased approximately 105-acres and 1.3 miles of riparian habitat along the San Diego River at the Hanlon- Walker Property in the City of Santee.
Sample Project Stu	dy and Planning Costs -	Southern California
Famosa Slough Culvert Extension and Retrofit Design (City of San Diego)	\$82,500	Prepare feasibility study and design plans to reactivate an inoperable culvert between Famosa Channel and Famosa Slough to increase the tidal prism in the slough
San Elijo Lagoon Preliminary Sediment Quality Assessment (San Elijo Lagoon Conservancy)	\$133,882	Perform preliminary assessment of sediment quality and depositional environment of San Elijo Lagoon as the first step in a feasibility analysis of proposed dredging activities

Table 11- 2.	Southern California Wetlands Recovery Project Completed Projec	cts

Title (Local Lead)	Total Cost	Project Completed Projects Description
San Joaquin Marsh Enhancement - Phase II, Feasibility Study (University of California, Irvine)	\$315,136	Prepare a feasibility study, conduct environmental review, consult with permitting agencies, and prepare final construction designs and contract documents for Phase II of San Joaquin Marsh restoration <sup>1</sup>
Big Canyon Creek Restoration Plan (Community Conservancy International)	\$304,000	Prepare restoration plan for Big Canyon Creek, a tributary to Upper Newport Bay.
Huntington Beach Wetlands Restoration Plan (Huntington Beach Wetlands Conservancy)	\$350,000	Prepare a comprehensive restoration plan for the entire Huntington Beach Wetlands ecosystems
Colorado Lagoon Restoration Project- Planning (City of Long Beach)	\$200,000	Develop a restoration plan for Colorado Lagoon, a 44-acre saltwater lagoon.
El Dorado Wetlands Restoration Plan (City of Long Beach)	\$100,000	Prepare a plan to restore up to 20 acres of wetlands at the confluence of the San Gabriel River and Coyote Creek, adjacent to the El Dorado Nature Park
Hazard Park Wetlands Restoration Concept Plan (North East Trees)	\$251,098	Conduct technical studies and detailed designs for restoration of one-half mile of creek corridor and enhancement of existing wetland habitat in Hazard Park in the City of Los Angeles
Solstice Creek Steelhead Enhancement Design Plans (RCD of the Santa Monica Mountains)	\$122,000	Prepare engineering plans, permits, and environmental review documents for project to restore steelhead access to approximately 1.5 miles of Solstice Creek in the Santa Monica Mountains
Carpinteria Salt Marsh, Basin 1 Enhancement Plan (Land Trust of Santa Barbara County)	\$100,000	Prepare an enhancement plan for restoration of Basin 1, approximately 23 acres

Title (Local Lead)	Total Cost	Description
Mission Creek Museum Area Restoration Plan (Community Environmental Council)	\$148,000	Prepare restoration plan for removal of invasive species, revegetation, implementation of stormwater best management practices, and installation of interpretive trails and exhibits along Mission Creek.
Mission Creek Steelhead Passage Project	\$1,394,000	Planning and design for a fish passage project along Mission Creek in Santa Barbara
DeForest-Dominguez Wetlands Restoration: Planning and Design	\$1,050,000	Prepare a preliminary plan, environmental review document, and permits for creation of wetland and riparian habitat along approximately 1 mile of the east bank of the Los Angeles River.
San Juan Hydrologic Unit - Non Native Species Eradication Plan	\$2,500,000	Developed a comprehensive program to remove non-native, invasive species from the San Juan Hydrologic Unit.
Buena Vista Creek Watershed Plan	\$374,500	Prepare a comprehensive watershed management plan for Buena Vista Creek.
Source: SCWRP (2010), SCWRP (2013)		· · · · · · · · · · · · · · · · · · ·

Table 11-2. Southern California Wetlands Recovery Project Completed Projects
--

Project	Calculated Unit Cost	Habitat	
Sample Restoration Per Acre Costs - Southern California			
Upper Sulphur Creek Restoration Project	\$49,500/acre	native wetland, transitional and scrub plant communities	
Summerland/Greenwell Preserve Restoration	\$91,000/acre	Riparian	
San Elijo Lagoon Exotics Removal	\$30,400/acre	Riparian	
Malibu Creek Arundo Removal Project	\$69,000/mile	Riparian	

Project	Calculated Unit Cost	Habitat
Western Goleta Slough Wetland Restoration Project	\$79,463/acre	Not specified
Colorado Lagoon Restoration	\$303,084/acre	Lagoon
Sample Land Acqu	isition Per Acre Costs - S	Southern California
Fenton Properties Acquisition	\$30,000/acre	riparian habitat
San Dieguito Lagoon Wetland Acquisition	\$57,000/acre	Floodplain
San Elijo Lagoon Acquisition Program	\$37,000/acre	along lagoon margins
Buena Vista Creek Acquisition, Sherman Parcel	\$71,000/acre	riparian area
Huntington Beach Wetlands – Piccirelli Acquisition	\$37,624/acre	Wetlands
Huntington Beach Wetlands – Edison Acquisition	\$47,250/acre	Wetlands
Los Cerritos Wetlands Complex – Bryant Acquisition	\$38,889/acre	Wetlands
Upper Zuniga Road Acquisitions	\$8,500/acre	Not specified (includes manmade pond)
Tuna Canyon SEA Acquisition	\$4,000/acre	Not specified
Cold Creek Riparian Acquisitions	\$27,000/acre	upland and riparian
Arroyo Hondo Ranch Acquisition	\$8,000/acre	riparian and grassland habitat
Devereux Slough: Ocean Meadows Acquisition	\$111,111/acre	Not specified
Source: Imputed from total costs and acreage reported in SCWRP (2010) and SCWRP (2013).		

#### Table 11-3. Southern California Wetlands Recovery Project Completed Projects: Imputed Unit Costs

Should compensatory mitigation be in the form of the purchase of credits from a mitigation bank or in-lieu fee program, rates are highly variable. For example, estimates obtained by the State Water Board in 2007 (i.e., reflecting the market for credits in 2007) indicate that preservation credits at the Barry Jones Wetland Mitigation Banks were priced at \$60,000 per acre whereas vernal pool preservation

credits in Placer County sell for \$300,000 per acre; the average price for credits pursuant to CWA section 404 was \$110,000 per acre at the Kimball Island Mitigation Bank. However, some banks did not report rates. Active and pending banks and fee programs in California from which credits can be purchased vary by region and type of habitat being conserved.

These estimates are similar to those reported for California by ELI (2007). The Corps' Sacramento District's in-lieu fee program charged \$110,000 per acre for seasonal wetland, seasonal marsh, perennial marsh, and open water credits; \$134,000 per acre for riverine wetland credits; \$151,000 per acre for riparian wetland credits; \$171,000 per acre for vernal pool credits; and \$183,000 per acre for shallow water marsh credits in April 2007. Another large mitigation bank in the district charged about \$150,000 per acre for most types of wetland credits and about \$300,000 per acre for vernal pool credits (ELI, 2007). The Corps obtained similarly varying estimates in a 2005 survey of District mitigation practices: per acre or per credit rates in the South Pacific Division were \$400,000 for commercial mitigation banks and \$125,000 for in-lieu fee programs (Martin et al., 2006).

#### Limitations and Uncertainties

There are a number of uncertainties associated with this analysis of current compliance, methods to achieve compliance, and the cost of those methods. For example, existing WDRs and section 401 certifications do not always contain sufficient information to assess compliance, or elaborate on certain evaluations (e.g., state that the applicant avoided impacts to wetlands rather than describe the manner in which this was done).

There is also little documentation of the cost of conducting alternatives analysis, or the resulting changes that may occur from selection of the LEDPA. Whether these methods are associated with opportunity costs, including costs from delays, or cost savings from avoiding wetland features, is site-and project specific. Finally, this analysis does not consider the benefits associated with considering alternative site designs in terms of protecting the functions of wetlands that may not be identified in the absence of the Procedures.

## **12. REFERENCES**

Alpers, C., C. Eagles-Smith, C. Foe, S. Klasing, M. Marvin-DiPasquale, D. Slotton, and L. Winham-Myers. 2008. Mercury conceptual model. Sacramento (CA): Delta Regional Ecosystem Restoration Implementation Plan.

Alpers, C.N. M.P. Hunerlach, J.T. May, and R.L. Hothem. 2005. Mercury Contamination from Historical Gold Mining in California. United States Geological Survey.

Ambrose, R.F., J.C. Callaway, and S.F. Lee. 2007. An Evaluation of Compensatory Mitigation Projects Permitted Under Clean Water Act §401 by the California State Water Resources Control Board, 1991-2002. Prepared for the California State Water Resources Control Board.

Bird Strike Committee USA. 2012. Why is there a Bird Strike Committee USA? <u>http://www.birdstrike.org/</u>

Bunn, D., A. Mummert, M. Hoshovsky, K. Gilardi, and S. Shanks. 2007. California Wildlife: Conservation Challenges. Prepared by the UC Davis Wildlife Health Center for the California Department of Fish and Game.

CALFED Bay-Delta Program (CALFED). 2000. Final Programmatic Environmental Impact Statement/Environmental Impact Report. Available at: <u>http://calwater.ca.gov/calfed/library/Archive\_EIS.html</u>.

California Biodiversity Council (CBC). 2008. Bioregions of California. http://biodiversity.ca.gov/bioregions.html

California Department of Conservation, Division of Land Resource Protection. 2011.California Farmland Conversion Report: 2006-2008.

California Department of Conservation. 2007. Williamson Act Program. http://www.consrv.ca.gov/dlrp/LCA/Pages/index.aspx

California Department of Finance. 2013. Projections of Population and Births. <u>http://www.dof.ca.gov/research/demographic/reports/projections/view.php</u>

California Department of Forestry and Fire Protection (CDF). 2011. Maps. http://frap.cdf.ca.gov/data/frapgismaps/select.asp

California Department of Water Resources (California DWR). 2008. Managing an uncertain future: Climate change adaptation strategies for California's water. White Paper. <u>http://www.water.ca.gov/climatechange/docs/ClimateChangeWhitePaper.pdf</u>.

California Department of Water Resources (California DWR). 2003. Groundwater Basin Maps and Descriptions. <u>http://www.water.ca.gov/groundwater/bulletin118/gwbasin\_maps\_descriptions.cfm</u>

California Division of Health Services (California DHS). 2005. Overview of mosquito control practices in California. Vector-Borne Disease Section. Available at:

http://westnile.ca.gov/website/mosq\_control/Overview\_Mosquito\_Control\_Practices\_CA.pdf.

California Environmental Resources Evaluation System (CERES). 2011a. The Modoc Bioregion – An Overview. <u>http://ceres.ca.gov/geo\_area/bioregions/Modoc/about.html</u>

California Environmental Resources Evaluation System (CERES). 2011b. The Klamath/North Coast Bioregion – An Overview. CERES website: <u>http://ceres.ca.gov/geo\_area/bioregions/Klamath/about.html</u>

California Environmental Resources Evaluation System (CERES). 2011c. The Sacramento Valley Bioregion – An Overview. CERES website:

http://ceres.ca.gov/geo\_area/bioregions/Sacramento\_Valley/about.html

California Environmental Resources Evaluation System (CERES). 2011d. The Bay Area/Delta Bioregion – An Overview. CERES website: <u>http://ceres.ca.gov/geo\_area/bioregions/Bay\_Delta/about.html</u>

California Environmental Resources Evaluation System (CERES). 2011e. The Sierra Bioregion – An Overview. CERES Website: <u>http://ceres.ca.gov/geo\_area/bioregions/Sierra/about.html</u>

California Environmental Resources Evaluation System (CERES). 2011f. The San Joaquin Valley Bioregion – An Overview. <u>http://ceres.ca.gov/geo\_area/bioregions/San\_Joaquin\_Valley/about.html</u>

California Environmental Resources Evaluation System (CERES). 2011g. The Mojave Bioregion – An Overview. <u>http://ceres.ca.gov/geo\_area/bioregions/Mojave/about.html</u>

California Environmental Resources Evaluation System (CERES). 2011h. The Colorado Desert Bioregion – An Overview. <u>http://ceres.ca.gov/geo\_area/bioregions/Colorado\_Desert/about.html</u>

California Environmental Resources Evaluation System (CERES). 2011i. The South Coast Bioregion – An Overview. <u>http://ceres.ca.gov/geo\_area/bioregions/South\_Coast/about.html</u>

California Environmental Resources Evaluation System (CERES). 1996. Central Coast Bioregion – An Overview. <u>http://ceres.ca.gov/geo\_area/bioregions/Central\_Coast/about.html</u>

California Natural Diversity Database (CNDDB). 2014. California Department of Fish and Game. <u>http://www.dfg.ca.gov/biogeodata/cnddb/</u>.

California Natural Resources Agency. 2010. State of the State's Wetlands: 10 Years of Challenges and Progress.

California Natural Resources Agency. 1998. California Wetlands Information System: California's Valuable Wetlands. <u>http://ceres.ca.gov/wetlands/introduction/values.html</u>

California Water Quality Monitoring Council (Monitoring Council). 2010. California Water Quality Monitoring Council Endorses Statewide Wetland Monitoring Strategy. http://www.waterboards.ca.gov/mywaterquality/monitoring\_council/docs/wramp\_letter\_release.pdf

Carle, D. 2010. California Natural History Guides: Introduction to Earth, Soil, and Land in California.

City of Roseville. 2005. City of Roseville Hazard Mitigation Plan: Pre-Adoption Review Draft.

Clinkenbeard, J. and J. Smith. 2011. California Non-Fuel Minerals 2011. California Geological Survey.

Comer, P., K. Goodin, A. Tomaino, G. Hammerson, G. Kittel, S. Menard, C. Nordman, M. Pyne, M. Reid, L. Sneddon, and K. Snow. 2005. Biodiversity Values of Geographically Isolated Wetlands in the United States. NatureServe, Arlington, VA.

Cowardin, LM, V Carter, FC Golet, and ET LaRoe. 1979. Classification of wetlands and deepwater habitats of the United States. US Fish and Wildlife Service, Washington, DC. FWS/OBS-79/31

Dahl, T.E. and G.J. Allord. 1997. Technical Aspects of Wetlands: History of Wetlands in the Conterminous United States. United States Geological Survey.

Davis, J.A., J.L. Grenier, A.R. Melwani, S.N. Bezalel, E.M. Letteney, E.J. Zhang, and M. Odaya. 2007. Bioaccumulation of Pollutants in California Waters: A Review of Historic Data and Assessment of Impacts on Fishing and Aquatic Life. Surface Water Ambient Monitoring Program.

DeCourten, F. No date. Geology of Northern California. Cengage Learning.

Environmental Law Institute (ELI). 2007. Mitigation of Impacts to Fish and Wildlife Habitat: Estimating Costs and Identifying Opportunities. Environmental Law Institute, Washington, D.C.

Gilmour, C., D. Krabbenhoft, W. Orem, and G. Aiken. 2003. Report on Everglades Investigations: Influence of Drying and Rewetting on Hg and S Cycling in Everglades and STA Soils. Preliminary Dry/Rewet Experiments (2/02-1/03). Aquatic Cycling of Mercury in the Everglades Group.

Heberger, M., H. Cooley, P. Herrera, P.H. Gleick, and E. Moore. The impacts of sea-level rise on the California coast. California Climate Change Center. CEC-500-2009-024.

Hydromodification, Wetlands and Riparian Areas Technical Advisory Committee (Hydromod TAC). 1994. Recommendations to the State Water Resources Control Board.

Intergovernmental Panel on Climate Change (IPCC). 2007. Working group II report: Impacts, adaptation and vulnerability. Contribution of Working Group II to the Fourth Assessment Report of the Intergovernmental Panel on Climate Change. Available at: <u>http://www.ipcc-wg2.org/index.html</u>.

Kern County Planning Department. 2009. Draft Environmental Impact Report: Tejon Mountain Village by TMV, LLC. SCH # 2005101018.

Kihslinger, R.L. 2008. Success of Wetland Mitigation Projects. National Wetlands Newsletter.

Kwasny, D.C., M. Wolder, and C.R. Isola. 2004. Technical guide to best management practices for mosquito control in managed wetlands. California Department of Fish and Game and U.S. Fish and Wildlife Service, Sacramento, CA. Available at: <u>http://www.dfg.ca.gov/lands/wetland/docs/CVJV-Mosquito-BMP.pdf</u>

Lacerda, L.D. and W.F. Fitzgerald. 2001. Biogeochemistry of Mercury in Wetlands. Wetlands Ecology and Management 9: 291-293.

Lewis, W.M., ed. 1995. Wetlands: Characteristics and Boundaries. National Academy Press, Washington, D.C. 308 pp.

Martin, S., B. Brumbaugh, P. Scodari, and D. Olson. 2006. Compensatory Mitigation Practices in the U.S. Army Corps of Engineers. U.S. Army Corps of Engineers, Institute for Water Resources, Working Paper. March. <u>http://eli.org/pdf/mitigation\_forum\_2006/Mitigation\_Status\_2005.pdf</u>.

Natural Resource Conservation Service (NRCS). 2003. Water Erosion Vulnerability Map. <u>http://soils.usda.gov/use/worldsoils/mapindex/erosh2o.html</u>

National Research Council. 1995. Wetlands: Characteristics and Boundaries. Committee on Characterization of Wetlands. National Academy Press, Washington, D.C.

National Wetland Condition Assessment 2011: A Collaborative Survey of the Nation's Wetlands. 2016. U.S. Environmental Protection Agency Office of Wetlands, Oceans and Watersheds. Office of Research and Development, Washington, DC. <u>https://www.epa.gov/sites/production/files/2016-</u>05/documents/nwca\_2011\_public\_report\_20160510.pdf

Omernik, J.M. 1987. Ecoregions of the conterminous United States. Map (scale 1:7,500,000). Annals of the Association of American Geographers 77(1):118-125.

Parker, B., A. Fifield, and K. Coddington. 2007. Regional Wetlands Mitigation Impact Analysis. Prepared for Cascades West Council of Governments by ECONorthwest. Project number 7066.

Perkins, D., J.Sosinski, K. Cherwin, and T. Zettner. 2005. Southern Plains Network Vital Signs Monitoring Plan: Phase I Report. National Park Service – Southern Plains Network.

Planert, M. and J.S. Williams. 1995. Groundwater Atlas of the United States: California and Nevada. Publication HA730-B. United States Geological Survey.

Saint, Prem, Ted L. Hanes, and William J. Lloyd. 1993. Waterbodies, Wetlands, and their Beneficial Uses in the Los Angeles Region (4). Prepared for the Los Angeles Regional Water Quality Control Board. California State University at Fullerton.

South Bay Restoration. No date. South Bay Salt Pond Restoration Project: Why Do We Need Wetlands? <u>http://www.southbayrestoration.org/Fact%20Sheets/FS2.html</u>

Southern California Wetlands Recovery Project (SCWRP). 2013. Southern California Wetlands Recovery Project: 2013 Work Plan Report. November 7, 2013 Board of Governors Meeting.

Southern California Wetlands Recovery Project (SCWRP). 2010. Completed Projects: June 2010.

State Water Resources Control Board (State Water Board). 2011. Initial Study: Wetland Area Protection Policy and Dredge and Fill Regulations.

http://www.swrcb.ca.gov/water\_issues/programs/cwa401/docs/wrapp/wetlandstudy\_v122210.pdf

State Water Resources Control Board (State Water Board). 2004a, Workplan: Filling the Gaps in Wetland Protection.

State Water Resources Control Board (State Water Board). 2004b.Statewide General Waste Discharge Requirements for Dredged or Fill Discharges to Waters Deemed by the U.S. Army Corps of Engineers to be Outside of Federal Jurisdiction (General WDRs). Water Quality Order No. 2004-004-DWQ.

State Water Resources Control Board (State Water Board). 2003. Regulatory Steps Needed to Protect and Conserve Wetlands not Subject to the Clean Water Act. Report to the Legislature Supplemental Report of 2002 Budget Act Item 3940-001-0001. April.

State Water Resources Control Board (State Water Board). 1999. "Economic Considerations in TMDL Development and Basin Planning." Memorandum from Sheila K. Vassey, Senior Staff Counsel, Office of Chief Counsel to Stefan Lorenzato, TMDL Coordinator, Division of Water Quality. October. 6pp.

State Water Resources Control Board (State Water Board). 1994. "Guidance on Consideration of Economics in the Adoption of Water Quality Objectives." Memorandum from William R. Attwater, Chief Counsel, Office of the Chief Counsel to Regional Water Board Executive Officers and Attorneys. January 14. 6pp.

St. Louis, V.L., J.W.M. Rudd, C.A. Kelly, R.A. Bodaly, M.J. Paterson, K.G. Beaty, R.H. Hesslein, A. Heyes, and A.R. Majewski. 2004. The Rise and Fall of Mercury Methylation in an Experimental Reservoir. Environmental Science and Technology 38: 1348-1358.

Sunding, D. and D. Zilberman. 2002. The Economics of Environmental Regulation by Licensing: An Assessment of Recent Changes to the Wetland Permitting Process. Natural Resources Journal 42(1): 59-90.

Technical Advisory Team (TAT). 2009. Technical memorandum no. 2: Wetland definition, Dated June 25, 2009. Produced by the San Francisco Estuary Institute for the Technical Advisory Team for the California Wetland and Riparian Area Protection Policy, California State Water Resources Control Board, Sacramento CA.

United States Army Corps of Engineers (Corps). 2010. Regional supplement to the Corps of engineers wetland delineation manual: western mountains, valleys, and coast region (Version 2.0). ed. J. S. Wakeley, R. W. Lichvar, and C. V. Noble. ERDC/EL TR-10-3. Vicksburg, MS: U.S. Army Engineer Research and Development Center.

United States Army Corps of Engineers (Corps). 2008. Regional Supplement to the Corps of Engineers Wetland Delineation Manual: Arid West Region (Version 2.0), ed. J.S. Wakeley, R.W. Lichvar, and C.V. Noble. ERDC/EL TR-08-28. Vicksburg, MS: U.S. Army Engineer Research and Development Center.

United States Army Corps of Engineers (Corps). 1987. Corps of Engineers Wetlands Delineation Manual. Technical Report Y-87-1. U.S. Army Engineer Waterways Experiment Station, Vicksburg, MS. 169 pp.

United States Environmental Protection Agency (U.S. EPA). 2013a. Ecoregion maps and GIS Resources. <u>http://www.epa.gov/wed/pages/ecoregions.htm</u>

United States Environmental Protection Agency (U.S. EPA). 2013b. Currently Designated Nonattainment Areas for All Criteria Pollutants. As of December 05, 2013. http://www.epa.gov/oaqps001/greenbk/ancl.html

United States Environmental Protection Agency (U.S. EPA). 2001a. Functions and Values of Wetlands. EPA 843-F-01-002c.

United States Environmental Protection Agency (U.S. EPA). 2001b. Threats to Wetlands. EPA 843-F-01-002d.

United States Environmental Protection Agency (U.S. EPA) and United States Army Corps of Engineers (Corps). 2014. Economic Analysis of Proposed Revised Definition of Waters of the United States.

United States Environmental Protection Agency (U.S. EPA) and United States Army Corps of Engineers (Corps). 2011. Potential Indirect Economic Impacts and Benefits Associated with Guidance Clarifying the Scope of Clean Water Act Jurisdiction. April 2011.

United States Environmental Protection Agency (U.S. EPA) and United States Army Corps of Engineers (Corps). 2008. Wetlands Compensatory Mitigation.

United States Environmental Protection Agency (U.S. EPA) and United States Army Corps of Engineers (Corps). 2007. Guidance: Clean Water Act Jurisdiction Following with U.S. Supreme court's Decision in Rapanos v. United States & Carabell v. United States.

United States Fish and Wildlife Service (USFWS). 2011. Status and Trends of Wetlands in the Conterminous United States: 2004 to 2009: Report to Congress.

United States Fish and Wildlife Service (USFWS). 1996. National List of Plant Species that Occur in Wetlands.

United States Geological Survey (USGS). 2011. Water Resources of the United States: Hydrologic Unit Maps. <u>http://water.usgs.gov/GIS/huc.html</u>

Water Education Fund (WEF). 2000. California's Wetlands: A Briefing. http://www.watereducation.org/userfiles/ABriefingonCaliforniaWetlands.pdf

World Health Organization. 2003. Climate change and human health: Risks and responses. Available at: <a href="http://www.who.int/globalchange/publications/cchhbook/en/">http://www.who.int/globalchange/publications/cchhbook/en/</a>.

Zack, J.G., Jr. and P.V. Badala. 2011. Pricing Contractor Delay Costs. Navigant Construction Form.