Workgroup Recommendation for a Unified Beach Water Quality Monitoring and Assessment Program in South Orange County

California Regional Water Quality Control Board, San Diego Region
Staff Report

Prepared by

Bruce Posthumus, Senior Water Resource Control Engineer

and

Carey Nagoda, Water Resource Control Engineer

and

Helen Yu, Water Resource Control Engineer

October 2014

Table of Contents

Table of Conte	ents	i
Executive Sun	nmary	iii
Acknowledger	ments	iv
Workg Monito	round ego Water Board Request roup Participants ring and Assessment Framework of Workgroup Efforts	1
Purpos Respo Indicat Sampli Sampli Sampli Sampli Public Additio Investi Annua Report	e Collection, Handling, and Analysis ing Station Locations ing Station Types ing Seasons ing Frequency Notification inal Sampling gations I Review and Assessment	5
Language and	Mechanisms for Requiring Implementation of the Unified Program	17
Appendices Appendix 1 Appendix 2 Appendix 3 Appendix 4 Appendix 5	Glossary Previous Work to Improve Coordination of Beach Water Quality Monitoring in Orange County South Orange County Coastline Existing Beach Water Quality Monitoring in South Orange County Sampling Stations	19 24 25 26 29
Attachment 1	"A Collaborative, Integrated, Regional Ocean Water Quality Monitoring Program for Orange County" (May 13, 2010)	41

İ

Core Workgroup Participants	3
Comparison: Existing Programs and the Unified Program	6
Triggers for Monitoring-Based Public Notification	
and Additional Sampling	11
Sampling Stations: Crystal Cove State Park and Laguna Beach	30
Sampling Stations: South Laguna and Dana Point	32
Sampling Stations: Dana Point Harbor	34
Sampling Stations: Doheny State Beach	36
Sampling Stations: Capistrano Beach	38
Sampling Stations: San Clemente	40
Sampling Stations: Crystal Cove State Park and Laguna Beach	29
Sampling Stations: South Laguna and Dana Point	31
Sampling Stations: Dana Point Harbor	33
Sampling Stations: Doheny State Beach	35
Sampling Stations: Capistrano Beach	37
Sampling Stations: San Clemente	39
	Comparison: Existing Programs and the Unified Program Triggers for Monitoring-Based Public Notification and Additional Sampling Sampling Stations: Crystal Cove State Park and Laguna Beach Sampling Stations: South Laguna and Dana Point Sampling Stations: Dana Point Harbor Sampling Stations: Doheny State Beach Sampling Stations: Capistrano Beach Sampling Stations: San Clemente Sampling Stations: Crystal Cove State Park and Laguna Beach Sampling Stations: South Laguna and Dana Point Sampling Stations: Dana Point Harbor Sampling Stations: Doheny State Beach Sampling Stations: Capistrano Beach

Executive Summary

In April 2012, the San Diego Water Board asked its staff to review beach water quality monitoring conducted in south Orange County, which is part of the San Diego Region. To assist in responding to that request, staff of the Board convened a workgroup that included representatives of the three public agencies (South Orange County Wastewater Authority, Orange County Public Works, and Orange County Health Care Agency) that currently conduct almost all of the routine, ongoing beach water quality monitoring in south Orange County. The workgroup also included other interested parties, including representatives of the Sierra Club and Surfrider Foundation.

Recommendation: Unified Beach Water Quality Monitoring and Assessment Program
The workgroup developed and recommends implementation of a unified regional beach water
quality monitoring and assessment program in south Orange County. San Diego Water Board
staff participated in the workgroup and concurs with the workgroup's recommendation. This
unified program would meet or go beyond meeting the requirements for beach water quality
monitoring and related public notification and reporting established by State law. The unified

program is intended to be protective, reasonable, and equitable. It would supersede the existing routine, ongoing beach water quality monitoring programs conducted in south Orange County and would eliminate duplicative monitoring.

Features of the Recommended Unified Program

Noteworthy features of the unified program include the following:

- Monitoring and assessment would be question-driven and beneficial use-oriented.
 - The primary purpose of the unified program would be to answer the question "Does beach water quality meet standards for the beneficial use of water contact recreation?"
- Responsibility for implementation of the unified program would be shared and implementation arrangements would be flexible.
 - The responsible agencies would jointly make arrangements to implement the program and would have the flexibility to jointly make short and/or long term changes in those arrangements.
- Triggers for public notification would be in effect at all sampling stations year-round and would be the same for all stations.
- Triggers for additional sampling would be in effect at all sampling stations year-round and would be the same for all stations.
- Where beach water quality standards are not consistently met, investigations would be conducted to assess human health risks, identify sources of FIB, and/or evaluate other pertinent factors, as appropriate.
- The same reporting procedures would be used for all sampling stations.
- An annual review of the unified program and assessment of monitoring results would be conducted by a workgroup representing a variety of responsibilities for and interests in beach water quality monitoring.
- Timely beach water quality information would be easily accessible to the public.
- Annual reports would be submitted to the San Diego Water Board; at the request of the Board, presentations would be made at public Board meetings.

This report outlines the workgroup's efforts, the unified program developed and recommended by the workgroup, and the rationale for the elements and features of the unified program.

Acknowledgements

San Diego Water Board staff expresses its sincere appreciation to each of the participants in the workgroup that developed the unified beach water quality monitoring program outlined in this report. Table 1 lists the core workgroup participants and their affiliations. The participants provided much-needed knowledge, experience, insight, ideas, suggestions, information, perspective, and cooperation. The participants also devoted considerable time to workgroup meetings and to workgroup tasks in between meetings. These contributions represent a substantial commitment to ensuring that beach water quality monitoring in south Orange County is protective, reasonable, and equitable.

Workgroup participants Penny Elia, Monica Mazur, and Jack Skinner participated entirely on their own time, without compensation.

In 2009 and 2010, before the workgroup was convened, workgroup participants Mike Fennessy, Brennon Flahive, Larry Honeybourne, and Ted Von Bitner jointly developed a proposed monitoring program that was outlined in a report entitled "A Collaborative, Integrated, Regional Ocean Water Quality Monitoring Program for Orange County" (see Appendix 2 and Attachment 1). This report was an excellent starting point for the efforts of the workgroup; it was used by the workgroup and much of it was incorporated into the unified program developed by the workgroup and outlined in this report.

Introduction

Background

In southern California, including south Orange County, coastal beach waters are used year-round for swimming, surfing, and a variety of other water contact recreational activities. Beach water quality monitoring is an important part of protecting the health of those who use beach waters for water contact recreation. Several different public agencies conduct routine, ongoing beach water quality monitoring in south Orange County in accordance with several different sets of requirements. The monitoring programs implemented to meet those requirements overlap temporally and spatially. Currently, these monitoring programs are partially but not fully integrated. Appendix 3 provides a brief description of the south Orange County coastline. Appendix 4 provides a brief description of beach water quality monitoring that is currently conducted in south Orange County.

In 2009 and 2010, representatives of two county agencies and two special districts responsible for conducting beach water quality monitoring in Orange County jointly developed a proposed regional monitoring program, with the intent of improving coordination of beach water quality monitoring in Orange County (see Appendix 2 and Attachment 1).

In November 2010, the State Water Board adopted a resolution¹ directing regional water boards to work with dischargers to modify beach water quality monitoring programs required by regional board-issued permits so as to eliminate redundancies and incorporate beach water quality monitoring required by beach water quality statutes, where appropriate. Beach water quality statutes² also encourage integration of beach water quality monitoring programs.

San Diego Water Board Request

South Orange County is part of the San Diego Region, where the San Diego Water Board has jurisdiction. At its April 11, 2012 meeting, the San Diego Water Board considered adoption of orders to reissue permits for discharges of wastewater to the ocean through two ocean outfalls owned and operated by South Orange County Wastewater Authority (SOCWA). In written comments submitted during the public comment period before that meeting and during the public hearing at that meeting, SOCWA expressed concerns about beach water quality monitoring requirements in the tentative permits. The Board reissued the permits without making changes to the monitoring requirements in the tentative permits but also asked its staff to review beach water quality monitoring conducted in south Orange County.

San Diego Water Board staff convened a workgroup to assist in responding to that request. The workgroup met fifteen times, from July 2012 through September 2014. This report outlines the workgroup's efforts, the unified program developed and recommended by the workgroup, and the rationale for the elements and features of the unified program.

¹ Resolution No. 2010-0053; see http://www.waterboards.ca.gov/board decisions/adopted orders/resolutions/2010/rs2010 0053.pdf.

² See http://www.leginfo.ca.gov/pub/11-12/bill/sen/sb 0451-0500/sb 482 bill 20111008 chaptered.pdf

Workgroup Participants

The workgroup included representatives of the three public agencies (SOCWA, Orange County Public Works [OCPW], and Orange County Health Care Agency [OCHCA]) that currently conduct almost all of the routine, ongoing beach water quality monitoring in south Orange County. The workgroup also included other interested parties, including representatives of the Sierra Club and Surfrider Foundation. Table 1 lists the core workgroup participants and their affiliations.

Monitoring and Assessment Framework

The workgroup was convened during the period when San Diego Water Board staff was developing the report entitled "A Framework for Monitoring and Assessment in the San Diego Region" (Framework). Development of the unified beach water quality monitoring and assessment program by the workgroup overlapped with development of the Framework by San Diego Water Board staff. The San Diego Water Board adopted a resolution endorsing the Framework in December 2012.

Formation of the workgroup was in keeping with the Framework, which emphasizes the importance of stakeholder participation in development and implementation of monitoring and assessment programs. Because it was important for the workgroup to represent a variety of interests, perspectives, and experiences, and because it was also important for the workgroup to be small enough to conduct business efficiently, San Diego Water Board staff invited a select group of individuals with a variety of backgrounds and affiliations to participate in the workgroup.

The unified beach water quality monitoring and assessment program developed by the workgroup and outlined in this report is in keeping with and would help implement the Framework, which also emphasizes the need for question-driven, beneficial use-oriented monitoring and assessment with a focus on water body conditions rather than on discharges. The primary purpose of the unified program is to answer the question "Does beach water quality meet standards for the beneficial use of water contact recreation?" (see *Purpose and Intent*, below), so the unified program is question-driven and beneficial use-oriented and it focuses on water body conditions.

-

³ See http://www.waterboards.ca.gov/sandiego/water issues/programs/swamp/docs/MonitoringFrameworkForSDR-final.pdf.

⁴ Resolution No. R9-2012-0069, "A Resolution in Support of a Regional Monitoring Framework;" See http://www.waterboards.ca.gov/sandiego/water-issues/programs/swamp/docs/Monitoring-Resolution-R9-2012-0069.pdf.

TABLE 1
Core Workgroup Participants

	Participant	Affiliation
1	Larry Brennler	Orange County Health Care Agency
2	Kacen Clapper	Orange County Public Works
3	Penny Elia	Sierra Club
4	Mike Fennessy	Orange County Public Works*
5	Brennon Flahive	South Orange County Wastewater Authority
6	James Fortuna	Orange County Public Works
7	Michael Gjerde	State Water Resources Control Board
8	Larry Honeybourne	Orange County Health Care Agency
9	Monica Mazur	Orange County Health Care Agency (retired)
10	Carey Nagoda	San Diego Regional Water Quality Control Board
11	Bruce Posthumus	San Diego Regional Water Quality Control Board
12	Robert Rodarte	Orange County Public Works
13	Grant Sharp	Orange County Public Works
14	Jack Skinner	Stop Polluting Our Newport
15	Ted Von Bitner	Orange County Public Works**
16	Rick Wilson	Surfrider Foundation
17	Helen Yu	San Diego Regional Water Quality Control Board

^{*}Current affiliation; participated on behalf of OCHCA through November 2013; participated on behalf of OCPW starting December 2013

^{**}Affiliation at time of participation; affiliation has since changed

Scope of Workgroup Efforts

The workgroup's efforts focused on:

- Monitoring;
- Monitoring related to water contact recreation;
- Beach water quality monitoring;
- Routine, ongoing beach water quality monitoring; and
- The "where and when" of beach water quality monitoring.

The workgroup's efforts focused on *monitoring* related to water quality standards for water contact recreation, not on the actual standards. The workgroup did not attempt to review or make recommendations about the indicators on which such standards are based or the levels at which such standards are set.

The workgroup's efforts focused on water quality monitoring related to the beneficial use of water contact recreation (REC-1), not on monitoring related to other beneficial uses. Because water quality standards for the beneficial use of water contact recreation (REC-1 standards) are expressed in terms of fecal indicator bacteria (FIB) densities, monitoring related to REC-1 involves monitoring FIB densities. Although water quality standards related to the beneficial use of shellfish harvesting (SHELL) are also expressed in terms of FIB densities, the workgroup did not attempt to review or make recommendations about monitoring related to SHELL.

The workgroup's efforts focused on *beach* water quality monitoring, not on water quality monitoring in other areas. For purposes of the workgroup's efforts and this report, "beach water quality monitoring" refers to monitoring to determine if water quality meets REC-1 standards in (a) the surf zone along the open coast of south Orange County and (b) Dana Point Harbor. The workgroup focused on monitoring in these areas because casual observations suggest that the intensity of REC-1 activity in these areas is considerably greater than elsewhere in south Orange County coastal waters. The workgroup did not attempt to review or make recommendations about monitoring related to REC-1 in areas other than in the surf zone or Dana Point Harbor, except for sampling stations that are not located in those areas but that are currently monitored as part of existing routine, ongoing beach water quality monitoring programs.⁵

The workgroup's efforts focused on *routine, ongoing* beach water quality monitoring, not on investigations or other studies related to or triggered by such monitoring. As part of the unified program developed by the workgroup, investigations would be conducted where REC-1 standards are not consistently met, but the workgroup did not attempt to review or make recommendations about how human health risk assessments, source identification investigations, epidemiological studies, sanitary surveys, studies related to TMDLs, or other investigations or studies about or related to beach water quality should be conducted.

The workgroup's efforts focused primarily on the "where and when" of beach water quality monitoring, not on the "how." The workgroup did not attempt to review or make recommendations about sample collection, handling, or analysis protocols specified in State law.

⁵ Some of the sampling stations referred to as "surf zone stations" in current NPDES permit monitoring requirements are not actually located in the surf zone.

Recommended Unified Beach Water Quality Monitoring and Assessment Program

This section outlines the unified regional beach water quality monitoring and assessment program developed and recommended by the workgroup and the rationale for the elements and features of the unified program. Table 2 provides a comparison of elements and features of the existing programs and the unified program. Appendix 5 lists and shows the location of each sampling station in the existing programs and the unified program.

Purpose and Intent

The primary purpose of the unified program is to answer the question "Does beach water quality meet standards for the beneficial use of water contact recreation?" By answering this question, the unified program is intended to be protective, in other words to help protect the health of those who use beach waters for water contact recreation – and to do so without unnecessarily discouraging such use. The unified program is also intended to be reasonable and equitable and to meet or go beyond meeting the requirements for beach water quality monitoring and related public notification and reporting established by State law.

Rationale

The workgroup agreed that it was important for the unified program to determine whether beach water quality meets REC-1 standards, not only to help protect the health of those who use beach waters for REC-1, but also to avoid unnecessarily discouraging such use by having public notifications remain in effect when beach water quality meets REC-1 standards. (This is addressed further in *Public Notification* and *Additional Sampling*, below.)

The workgroup agreed that it was important for the unified program to be reasonable, as well as protective. The workgroup agreed that monitoring conducted as part of the unified program should be considered reasonable only if it produces meaningful information that is useful for protecting the health of those who use beach waters for REC-1 and/or for making decisions about whether public notifications should be issued and/or remain in effect. Accordingly, the workgroup agreed that it would not be reasonable for the unified program to include duplicative monitoring or other monitoring that does not produce such information. (This is addressed further in *Sampling Locations*, below.)

The workgroup agreed that it was important for the unified program to be equitable, as well as reasonable and protective. The workgroup agreed that the agencies responsible for implementation of the unified program could and should determine how to equitably allocate implementation tasks and associated costs. (This is addressed further in *Responsibility and Arrangements for Implementation*, below.)

The workgroup agreed that it was important for the unified program to meet existing requirements for beach water quality monitoring and related public notification and reporting established by State law. Because the workgroup recognized that such requirements have changed in the past and could change in the future, the workgroup agreed that it would be helpful if the language and mechanisms for requiring implementation of the unified program would facilitate expeditious implementation of future revisions to the unified program. (This is addressed further in Language and Mechanisms for Requiring Implementation of the Unified Program, below).

TABLE 2 Comparison: Existing Programs and the Unified Program

	Monitoring Program Element or Feature		Existing Programs	Proposed Unified Program	Reason for Change		
1	Purpose &	primary purpose	not explicitly stated	answer the question: "does beach water quality meet standards for REC-1?"	monitoring & assessment should be question-driven & should focus on conditions in water bodies as they relate to beneficial uses		
	intent	intent	help protect the health of those who use beach waters for REC-1; meet requirements of State law	help protect the health of those who use beach waters for REC-1; be reasonable & equitable; meet requirements of State law	monitoring & assessment should be protective, reasonable & equitable		
2	Responsibility & arrangements for implementation		SOCWA, OCPW & OCHCA are separately responsible for implementing different monitoring programs that are partially integrated; implementation flexibility is limited	SOCWA, OCPW & OCHCA share responsibility for implementation of one fully integrated program & have the flexibility to make changes in arrangements for implementation	improve protection of the health of those who use beach waters for REC-1; improve efficiency & ability to deal with out-of-the-ordinary situations; be equitable		
3	Indicators		enterococcus, fecal coliform & total coliform	enterococcus, fecal coliform & total coliform	(no change)		
4	Sample colle analysis	ection, handling, &	as specified by State law	as specified by State law	(no change)		
		total number of sampling stations	81	67	(see next two rows)		
5	Sampling station locations	number of sampling stations in creeks & cross- beach flows from creeks, canyons, or storm drains to the ocean	2	0	to protect the health of those who use beach waters for REC-1, samples should be collected where intensity of REC-1 use is highest, i.e., in the surf zone and in Dana Point Harbor		
		number of pairs of nearby sampling stations with similar monitoring results	12	0	sampling at stations that are close together & have similar monitoring results is duplicative; monitoring would continue at one station in each pair		
		fixed stations	one sample	one sample	(no change)		
6	Sampling station types (sample collection)	outlet stations: when there is surface flow to the ocean	one sample in the flow to the ocean; one sample in the surf zone 75 feet up-coast from point zero & one sample in the surf zone 75 feet down-coast from point zero	one sample in the surf zone at point zero; one sample in the surf zone 75 feet up-coast from point zero & one sample in the surf zone 75 feet down-coast from point zero	improve protection of the health of those who use beach waters for REC-1, conform to the Ocean Plan & meet conditions attached to State funding OCHCA receives to meet requirements of beach water quality statutes		
		outlet stations: when there is no surface flow to the ocean	one sample in the surf zone 75 feet down-coast from virtual point zero	one sample in the surf zone at virtual point zero	improve protection of the health of those who use beach waters for REC-1		
7	Sampling se	asons	62 stations: year-round; 19 stations: April-October	all 67 stations: year-round	REC-1 activities occur year-round		
8	3 Sampling frequency		16 stations: 2/week year-round; 17 stations: 2/week May-October & 1/week November-April; 29 stations: 1/week year-round; 19 stations: 1/week April-October	all 67 stations: 1/week year-round	if REC-1 standards are met, 1/week sampling frequency is adequate		
9	Public notification		triggers apply to some (49) stations; April-October only	triggers apply to all 67 stations year-round	the same triggers should apply to all stations and should apply year- round		
10	Additional sampling		triggers apply to some (33) stations	triggers apply to all 67 stations	the same triggers should apply to all stations		
11	Investigations		not included	investigations to be conducted where REC-1 standards are not consistently met	assessment of human health risks and identification of sources of elevated FIB levels is needed to guide decision-making and management actions		
12	2 Annual review & assessment		no	yes	monitoring programs & results should be reviewed regularly		
13	Reporting		separate reporting	unified reporting	improve dissemination of information; improve accountability & transparency		
14	Public acces	s to information	different information available at different websites	all information easily available at or through the websites of SOCWA, OCPW, OCHCA, & SD Water Board	improve public access to information		

Responsibility and Arrangements for Implementation

SOCWA, OCPW, and OCHCA would share responsibility for implementing the unified program. These agencies would jointly make arrangements for implementing the unified program and would have the flexibility to jointly make short and/or long term changes in those arrangements (to change the agency that collects and/or analyzes samples from any particular sampling station, for example).

Rationale

The workgroup agreed that SOCWA, OCPW, and OCHCA, the public agencies that currently conduct almost all of the routine, ongoing beach water quality monitoring in south Orange County, should be responsible for implementation of the unified program. The workgroup agreed that, because the responsibilities and interests of these agencies may overlap in some respects and differ in others, the best way to ensure an equitable allocation of the tasks and associated costs of the unified program would be to allow these agencies to jointly make arrangements for implementing the unified program and to have the flexibility to jointly change those arrangements. The workgroup agreed that this approach could also result in efficiencies and make it easier to deal with out-of-the-ordinary situations.

The workgroup agreed that other entities, such as those that operate wastewater collection systems, should participate in investigations, as appropriate, but not in the routine, ongoing monitoring conducted as part of the unified program (see *Investigations*, below).

Indicators

All samples collected in the routine, ongoing monitoring conducted as part of the unified program, including repeat samples and samples collected at a frequency of more than once per week (see *Additional Sampling*, below), would be analyzed for all three types of FIB for which REC-1 standards or REC-1 monitoring requirements are established by State law.

Rationale

The workgroup agreed that monitoring for all three types of FIB (enterococcus, fecal coliform, and total coliform) for which State law establishes REC-1 standards or monitoring requirements should continue at all stations.

The workgroup recognized that "Recreational Water Criteria," released by USEPA in November 2012, recommends that REC-1 standards be based only on enterococcus (not fecal coliform or total coliform). Although the workgroup agreed with that recommendation, it also agreed that monitoring enterococcus, fecal coliform, and total coliform in coastal beach waters should continue as long as State law includes REC-1 standards or monitoring requirements for these types of FIB in such waters.

⁶ See http://water.epa.gov/scitech/swguidance/standards/criteria/health/recreation/index.cfm.

Sample Collection, Handling, and Analysis

The protocols specified in State law for FIB sample collection, handling, and analysis for coastal beach waters used for REC-1 would be used for all sampling stations in the unified program.

Rationale

The workgroup agreed that approved standard methods for FIB sample collection, handling, and analysis should be used for all stations in the unified program. The workgroup agreed that it would be appropriate and reasonable to use the protocols specified in State law. Although the workgroup agreed that analytical methods that enable FIB results to be produced rapidly would be very useful for purposes of protecting the health of those who use beach waters for REC-1 and avoiding unnecessarily prolonged public notifications, it recognized that such "rapid methods" have not yet been approved for purposes of meeting requirements of State law.

Sampling Station Locations

The unified program includes sixty-seven sampling stations, all of which are stations in the existing programs. Two stations in the existing programs would not be included in the unified program. Twelve stations in the existing programs would be combined with twelve other nearby stations in the existing programs. Appendix 5 lists and shows the location of each station in the existing programs and the unified program.

All of the sampling stations in the unified program are located along the open coast or in Dana Point Harbor. At stations located along the open coast, samples would be collected in ankle depth water in the surf zone. At stations located at Baby Beach in Dana Point Harbor, samples would be collected in ankle depth water. At stations located on a pier or dock in Dana Point Harbor, samples would be collected at the water surface.

Rationale

The workgroup agreed that routine, ongoing monitoring conducted as part of the unified program should focus on waters in the surf zone along the open coast and in Dana Point Harbor, which are the areas where the intensity of REC-1 activity is highest. The workgroup agreed that monitoring in these areas produces meaningful information that is useful for protecting the health of those who use beach waters for REC-1. Although the workgroup recognized that sampling creeks, ponded water at beaches, and/or or cross-beach flows from creeks, canyons, or storm drains to the surf zone might be useful as part of source identification investigations or other special studies, it agreed that the intensity of REC-1 activity in such areas is low and agreed that such waters should not be included in routine, ongoing monitoring conducted as part of the unified program. The two stations in the existing programs that would not be included in the unified program are both located in such areas.

The workgroup agreed that collecting samples from stations that are in close proximity and that have consistently similar FIB levels is duplicative and does not produce meaningful information that is useful for protecting the health of those who use beach waters for REC-1. The workgroup agreed that FIB levels at twelve pairs of existing stations that are close together (not more than 600 feet apart) have been consistently similar (see Appendix 2 and Attachment 1). The workgroup agreed that such paired stations should be combined and that sampling should continue at only one station in each pair. Where a pair of stations that would be combined includes a "fixed" station and an "outlet" station (see *Types of Sampling Stations*, below), the workgroup agreed that sampling should continue at the outlet station.

The workgroup agreed that the current practice of collecting samples in ankle depth water in the surf zone at open coast stations is appropriate and in conformance with the Ocean Plan and should continue. The workgroup also agreed that the current practice of collecting samples in ankle depth water at the Baby Beach stations and from the water surface at the pier and dock stations in Dana Point Harbor is appropriate and should continue.

Sampling Station Types

The unified program includes two types of sampling stations: fixed stations and outlet stations.

Fixed stations are located at positions along the shoreline (up-coast / down-coast) that do not change. Each time a fixed station is sampled, one sample would be collected in the surf zone.

Outlet stations are located where flows from creeks, canyons, or storm drains enter the ocean. Because the positions along the shoreline where such flows enter the ocean sometimes move up-coast or down-coast as a result of beach sand movement, the position along the shoreline where samples would be collected at each outlet station would move accordingly. The number of samples collected at an outlet station would depend on whether there is surface flow from a creek, canyon, or storm drain entering the ocean at that station. Each time an outlet station is sampled when there is such a flow at that station, three samples would be collected in the surf zone, one at each of the following:

- "Point zero," which is the position along the shoreline where the surface flow enters the ocean:
- Seventy-five feet up-coast from point zero; and
- Seventy-five feet down-coast from point zero.

Each time an outlet station is sampled when there is no such flow at that station, one sample would be collected in the surf zone; that sample would be collected at:

• "Virtual point zero," which is the position along the shoreline where it appears that surface flow would enter the ocean if there were a surface flow (immediately adjacent to the low point in the sand berm separating ponded water from the ocean, for example).

Appendix 5 indicates the type of each station in the existing programs and the unified program.

Rationale

The workgroup agreed that when there is surface flow from a creek, canyon, or storm drain to the ocean at an outlet station, samples should be collected at point zero in the surf zone rather than in the surface flow, as is the current practice at most outlet stations. The workgroup agreed that doing so would conform to the Ocean Plan, meet conditions attached to State funding OCHCA receives to meet requirements of beach water quality statutes, and produce information that is more useful for protecting the health of those who use beach waters for REC-1 than that produced by collecting samples in the surface flow. The workgroup agreed that when there is surface flow to the ocean at an outlet station, the current practice of also collecting samples in the surf zone seventy-five feet up-coast and down-coast from point zero is useful in determining the length of shoreline where REC-1 standards are not met and should be continued.

The workgroup agreed that when there is no surface flow to the surf zone at an outlet station, samples should be collected at virtual point zero in the surf zone, rather than seventy-five feet down-coast from virtual point zero in the surf zone, as is the current practice at outlet stations. The workgroup agreed that this would provide for better protection of the health of those who use beach waters for REC-1 than the current practice.

Sampling Seasons

All sampling stations in the unified program would be sampled year-round. Appendix 5 indicates the sampling season at each station in the existing programs and the unified program.

<u>Rationale</u>

Although beach water quality statutes require beach water quality monitoring only in the months of April through October, beach waters in south Orange County are used for REC-1 activities year-round. Consequently, the workgroup agreed that all sampling stations should be sampled year-round, in keeping with the intent that the unified program help to protect the health of those who use beach waters for REC-1. The workgroup agreed that the additional cost of sampling all stations year-round would be modest, because a large majority of the stations that would be included in the unified program are currently sampled year-round.

Sampling Frequency

All sampling stations in the unified program would be sampled at a minimum frequency of once per week unless sampling would be hazardous. Appendix 5 indicates the minimum sampling frequency at each station in the existing programs and the unified program.

Rationale

The workgroup agreed that sampling should be done at a minimum frequency of once per week at all sampling stations, as specified in the Ocean Plan. Beach water quality statutes also require weekly sampling, but only for the April through October period. In the existing programs, the required minimum sampling frequencies are different at different stations and/or at different times of the year (see Appendix 4 and Appendix 5). The workgroup agreed that sampling at a minimum frequency of once per week at all stations, combined with additional sampling when a REC-1 standard is not met, would provide for reasonable protection of the health of those who use beach waters for REC-1 (see *Additional Sampling*, below).

Public Notification

The criteria and procedures for monitoring-based public notification established by beach water quality statutes would be used for all sampling stations in the unified program and would be used year-round. Such public notification would be based on the results of the monitoring conducted as part of the unified program. Public notification based on circumstances other than monitoring results (such as sanitary sewer overflows and wet weather) would be provided in accordance with beach water quality statutes, but such public notification would not be considered part of the unified program. Table 3 lists triggers for monitoring-based public notification.

Rationale

In keeping with the intent that the unified program help to protect the health of those who use beach waters for REC-1, the workgroup agreed that, regardless of sampling station location or time of year, the same public notification should be provided for any given set of monitoring results. The workgroup agreed that using the criteria and procedures for monitoring-based public notification established by beach water quality statutes for all stations in the unified program (rather than only those stations currently used to meet requirements of beach water quality statutes) and doing so year-round (rather than only in the months of April through October, as required by beach water quality statutes) would better protect the health of those who use beach waters for REC-1 than current public notification practices. The workgroup agreed that providing public notification as outlined above could be done at modest additional cost.

TABLE 3
Triggers for Monitoring-Based Public Notification and Additional Sampling

Triggers for	Trigger	Action		
Public Notification	single sample maximum (SSM) standard not met	public notification in accordance with beach water quality statutes (year-round); such public notification to remain in effect until SSM and 30-day geometric mean standards are met		
Additional	SSM standard not met in dry weather*	repeat sampling in accordance with the Ocean Plan until SSM standard is met		
Sampling	30-day geometric mean standard not met in dry weather*	additional sampling as deemed appropriate by OCHCA until 30-day geometric mean standard is met		

^{*}Each storm event starting when 0.2" of precipitation has fallen and continuing until 72 hours after precipitation ends is considered "wet weather;" all other periods are considered "dry weather."

Additional Sampling

When a REC-1 standard is not met at a sampling station in the unified program during dry weather, additional sampling would be done at that station unless sampling would be hazardous. When a single sample maximum (SSM) standard is not met, repeat sampling, as specified in the Ocean Plan, would be done until that standard is met. When a 30-day geometric mean standard is not met, additional sampling, as deemed appropriate by OCHCA, would be done until that standard is met. Additional sampling triggered by circumstances other than monitoring results (such as sanitary sewer overflows) would be done in accordance with beach water quality statutes, but such additional sampling would not be considered part of the unified program. Table 3 lists triggers for monitoring-based additional sampling.

Samples collected as part of additional sampling triggered when a station does not meet a REC-1 standard would be analyzed for all three types of FIB, regardless of which type(s) of FIB did not meet the REC-1 standard(s). Additional sampling triggered when a station does not meet a REC-1 standard would be part of the unified program and the results from all samples collected during any 30-day period would be used to calculate 30-day geometric mean values.

<u>Rationale</u>

The workgroup agreed that when a REC-1 standard established by State law is not met at a sampling station in the unified program during dry weather, additional sampling should be done in order to determine if levels of FIB continue to be elevated and if public notification should remain in effect.

The workgroup agreed that when a REC-1 standard expressed as an SSM is not met during dry weather, repeat sampling would be done, as specified in the Ocean Plan. The workgroup noted that the Ocean Plan specifies that results from such repeat sampling are to be used to calculate 30-day geometric mean values.

The workgroup recognized that the Ocean Plan does not require repeat sampling if a sanitary survey has been conducted to determine the source of elevated FIB levels. The workgroup agreed, however, that additional sampling may be appropriate even if such a sanitary survey has been conducted, in order to determine if public notification should remain in effect. The workgroup agreed that OCHCA should determine if and when additional sampling is appropriate under such circumstances because OCHCA is the local agency with primary responsibility for protecting public health in Orange County.

The workgroup recognized that State law does not require additional sampling when a REC-1 standard expressed as a 30-day geometric mean is not met during dry weather. Nevertheless, the workgroup agreed that additional sampling may be appropriate under such circumstances in order to better characterize variability in beach water quality and to ensure that public notifications do not remain in effect longer than necessary. The workgroup agreed that OCHCA should determine if and when additional sampling is appropriate under such circumstances because OCHCA is the local agency with primary responsibility for protecting public health in Orange County.

The workgroup agreed that, because there are REC-1 standards for three types of FIB, all samples collected as part of additional sampling triggered when a REC-1 standard is not met should be analyzed for all three types of FIB, regardless of which type(s) of FIB did not meet the REC-1 standard(s).

Investigations

Where REC-1 standards are not consistently met, investigations would be conducted to produce information needed to guide decision-making and management actions. Accordingly, these investigations would assess human health risks, identify sources of elevated FIB levels, and/or evaluate other pertinent factors, as appropriate. Such investigations would be conducted systematically, using a hypothesis-driven approach.

The results of routine, ongoing beach water quality monitoring conducted as part of the unified program would be analyzed to determine where REC-1 standards are not consistently met. The protocols and criteria used to determine whether waters should be listed as "impaired" with regard to REC-1 standards for purposes of CWA §303(d), as well as other pertinent factors, would be considered in determining where REC-1 standards are not consistently met. Investigations would be undertaken proactively, without waiting until the San Diego Water Board issues a directive requiring an investigation to be done. Investigations would be conducted in a timely manner but would also be prioritized so that agency staff and other resources can be used strategically. The highest priority would be given to areas where potential human health risks appear to be greatest, considering the intensity of REC-1 activity, levels of FIB, the frequency and timing of when REC-1 standards have not been met, the length of time over which REC-1 standards have not been consistently met, and other factors as appropriate.

Where such an investigation has already been satisfactorily completed, it would not be necessary to repeat the investigation. Where such an investigation is underway and is making satisfactory progress, it would not be necessary to re-start the investigation.

Such an investigation could be suspended if continued monitoring indicates that REC-1 standards are consistently met or if, in the judgment of SOCWA, OCPW, OCHCA, and the San Diego Water Board, (a) continuation of the investigation is not warranted or (b) resources should be reallocated to conducting an investigation in an area where potential human health risks appear to be greater.

Monitoring conducted as part of investigations, including studies related to TMDLs, would not be considered part of the routine, ongoing monitoring conducted as part of the unified program.

Rationale

The workgroup agreed that it is important to know where REC-1 standards are not consistently met. The workgroup also agreed that, where REC-1 standards are not consistently met, investigations should be conducted in order to produce information needed to guide decision-making and management actions. Because it recognized that the details of various situations in which REC-1 standards are not consistently met could be quite different, the workgroup agreed that the scope and specifics of investigations should be determined on a case-by-case basis. Nevertheless, the workgroup also agreed that, in general, investigations should focus on assessment of human health risks and identification of sources of elevated FIB levels, because such information is often essential to guide decision-making and management actions.

The workgroup agreed that such investigations and management actions should, over time, obviate CWA §303(d) "impaired waters" listings for south Orange County beach waters related to REC-1 standards, as well as subsequent development of TMDLs associated with those listings. Accordingly, the workgroup agreed that, in determining where REC-1 standards are not consistently met, it would be important to consider the protocols and criteria used for making CWA §303(d) listings related to REC-1 standards.

The workgroup agreed that initiation of investigations should not be postponed until the San Diego Water Board issues a directive requiring an investigation. Although the workgroup recognized the desirability of conducting investigations in a timely manner, it also recognized the importance of making strategic use of agency staff and other resources. Accordingly, the workgroup agreed that investigations should be prioritized and that potential human health risks would be the most appropriate basis for prioritizing.

The workgroup recognized that some investigations have already been completed or started and agreed that it would not be appropriate to repeat investigations that have been satisfactorily completed or re-start investigations that are making satisfactory progress.

The workgroup also agreed that it might be appropriate to suspend an investigation under some circumstances and agreed that provision should be made for doing so.

The workgroup agreed that, although routine, ongoing monitoring conducted as part of the unified program should be used to determine the need for investigations, monitoring conducted as part of such investigations, including studies related to TMDLs, should not be considered part of the routine, ongoing monitoring conducted as part of the unified program.

The workgroup noted that useful guidance for conducting source identification investigations is provided by the "California Microbial Source Identification Manual: A Tiered Approach to Identifying Fecal Pollution Sources to Beaches," which was developed by the Southern California Coastal Water Research Project (SCCWRP) with funding from the State Water Resources Control Board Clean Beach Initiative Grant Program and completed in December 2013.

Annual Review and Assessment

As part of the unified program, an annual review and assessment would be done to:

- Review monitoring results;
- Assess beach water quality status and trends;
- Evaluate the progress of investigations;
- Evaluate the effectiveness of management actions taken to address beach water quality problems, issues, and concerns;
- Discuss issues related to the unified program;
- Develop recommendations for revisions to the unified program; and
- Discuss other pertinent matters, as appropriate.

The annual review and assessment would be done by a workgroup that would include individuals representing a variety of responsibilities for and interests in beach water quality monitoring in south Orange County, including representatives of SOCWA, OCPW, and OCHCA, the San Diego Water Board, and other entities and individuals; in other words, its composition would be similar to that of the workgroup that developed the unified program outlined in this report.

⁷ See http://ftp.sccwrp.org/pub/download/DOCUMENTS/TechnicalReports/804_SIPP_MST_ManualPag.pdf.

Rationale

The workgroup agreed that an annual review and assessment would help ensure that:

- Entities and individuals with responsibilities for and interests in beach water quality are familiar with monitoring results;
- Monitoring results are put to use;
- Beach water quality concerns are addressed in an appropriate and timely manner;
- The effectiveness of management actions is evaluated;
- The unified program is updated and revised appropriately and in a timely manner in response to monitoring results, changes in circumstances, and/or changes in requirements (of State law, for example).

The workgroup agreed that the annual review and assessment would best be done by a workgroup with a variety of experiences, backgrounds, and affiliations related to beach water quality in south Orange County.

Reporting

The unified program would include reporting of public notifications of beach water quality health threats, as required by beach water quality statutes. As part of the unified program, annual reports would be submitted to the San Diego Water Board. These annual reports would summarize the results of monitoring conducted as part of the unified program for each 12-month period of April through March and would include:

- A summary of public notifications of beach water quality health threats;
- Assessment of beach water quality status and trends in south Orange County;
- Description of the progress and results of investigations;
- Description of management actions taken to address beach water quality problems, issues, and concerns and an assessment of the effectiveness of those actions;
- Recommendations for updates and revisions to the unified program.

SOCWA, OCPW, and OCHCA would make presentations on the results of the unified program at public meetings of the San Diego Water Board when requested to do so by the Board.

Rationale

The workgroup agreed that annual reports to the San Diego Water Board would be useful for purposes of compiling and disseminating information that could help inform decision-making and guide management actions. The workgroup also agreed that such annual reports would be important for purposes of accountability and transparency, particularly because the unified program is intended to help protect the health of those who use *public* beach waters for REC-1, because three *public* agencies (SOCWA, OCPW, and OCHCA) would be responsible for implementing the unified program, because another *public* agency (San Diego Water Board) would be requiring implementation of the unified program, and because yet another *public* agency (State Water Board) would be providing funding to OCHCA for part of the unified program.

The workgroup agreed that, like the annual reports, presentations to the San Diego Water Board at public meetings would help disseminate information and provide accountability and transparency.

Public Access to Information

All public notifications, monitoring results, reports, and presentations produced by or about the unified program, including archives of such information and materials, would be readily accessible to the public in a timely manner and in a user-friendly format at or through the websites of SOCWA, OCPW, OCHCA, and the San Diego Water Board. Public notifications would also be available via social media.

Rationale

The workgroup agreed that it is important for the public to be able to easily access useful, understandable, and timely information and materials produced by and about the unified program.

<u>Language and Mechanisms for</u> Requiring Implementation of the Unified Program

In addition to considering what elements and features should be part of the unified program, the workgroup considered what language and mechanisms should be used to formally establish requirements for implementation of the unified program. The workgroup recognized that the agencies conducting ongoing, routine beach water quality monitoring in south Orange County do so in accordance with different sets of and different kinds of requirements (see Appendix 4). SOCWA and OCPW conduct their monitoring programs in accordance with requirements established by NPDES permits issued by the San Diego Water Board. In contrast, OCHCA conducts its beach water quality monitoring program in accordance with requirements of beach water quality statutes – and those requirements are in effect only if the State provides sufficient funding for such monitoring.

Although the workgroup recognized that in years past there were concerns about whether the State would provide sufficient funding for such monitoring, it also noted that the way the State provides that funding has since changed. The workgroup agreed that it now appears unlikely that the State would not provide sufficient funding. Accordingly, the workgroup agreed that it was not necessary (a) to determine in advance what changes should be made to the unified program if the State does not provide sufficient funding or (b) for language requiring implementation of the unified program to address the possibility that the State would not provide sufficient funding.

The workgroup recognized that OCHCA has strongly supported collaborative, integrated, regional beach water quality monitoring in Orange County, has actively participated in and supported development of the unified program, and has indicated its willingness to share responsibility for implementation of the unified program. The workgroup also recognized that the requirements for OCHCA to conduct beach water quality monitoring come from beach water quality statutes, not NPDES permits or the Ocean Plan. Accordingly, the workgroup agreed that it would not be necessary or appropriate for the San Diego Water Board to formally direct OCHCA to participate in the unified program.

The workgroup agreed that requirements for participation in the unified program would need to be added to three NPDES permits issued by the San Diego Water Board: the two permits for discharges from the SOCWA ocean outfalls and the permit for discharges from south Orange County MS4s. Because of how monitoring requirements are set forth in the SOCWA permits, those permits would also need to be modified to delete the existing requirements for monitoring "surf zone" stations. Because of how monitoring requirements are set forth in the existing permit for discharges from south Orange County MS4s, and because that permit is scheduled to be replaced early in 2015, that permit would not need to be modified to delete any existing requirements.

The workgroup recognized that future revisions to the unified program may be appropriate, for example if changes are made to the requirements of State law for beach water quality monitoring or related public notification or reporting. Since different permits would include requirements for implementation of the unified program, the workgroup agreed that it would be important for the effective date of any revision to the unified program to be the same for all of the permits that include such requirements. The workgroup also agreed that it would be helpful for the permit language to facilitate putting such revisions into effect expeditiously, for example by allowing the San Diego Water Board Executive Officer to direct that such revisions be made, without need for formal action by the Board itself. This could be done with a directive issued by the Executive Officer pursuant to California Water Code sections 13225, 13267, and/or 13383.

In keeping with the above, the workgroup agreed that, to require participation in the unified program, (a) the following language should be added to the NPDES permits for the SOCWA ocean outfall discharges and (b) corresponding language should be added to the NPDES permit for south Orange County MS4 discharges.

Unified Beach Water Quality Monitoring and Assessment Program

South Orange County Wastewater Authority shall participate in and, together with the south Orange County MS4 permittees and Orange County Health Care Agency, shall share responsibility for implementation of a unified regional beach water quality monitoring and assessment program in south Orange County, as directed by the San Diego Water Board Executive Officer pursuant to California Water Code section 13225, 13267, and/or 13383. The unified program shall be implemented no later than April 1, 2015.

Future revisions to the unified program may be made by the San Diego Water Board Executive Officer, provided that the unified program, as revised, remains consistent with and meets the requirements of State law, including the California Ocean Plan, for beach water quality monitoring and related public notification and reporting. Following a thirty day public comment period, and subject to a request for a hearing before the San Diego Water Board, any such revision shall take effect as specified in a written directive issued by the Executive Officer pursuant to California Water Code section 13225, 13267, and/or 13383.

Appendices

Appendix 1 Glossary

ACOO: Aliso Creek Ocean Outfall, which is owned and operated by South Orange County Wastewater Authority (SOCWA)

average monthly flow: average flowrate over any consecutive 30-day period

- beach water quality: characteristics of waters at coastal beaches as they relate to the suitability of those waters for water contact recreation; beach water quality is typically expressed in terms of densities of three types of fecal indicator bacteria (FIB): fecal coliform, total coliform, and enterococcus
- beach water quality statutes: California statutes (other than the Porter-Cologne Act) and associated regulations that establish or provide for establishment of REC-1 standards for coastal beach waters and/or related requirements for monitoring, public notification, reporting, and/or investigations; individual beach water quality statutes are commonly referred to by the legislative bills that were enacted to establish or provide for the establishment of such standards and requirements, AB 411, AB 538, AB 1946, and SB 482, for example; see

AB 411: http://www.waterboards.ca.gov/water issues/programs/beaches/beach surveys/bills/ab 411 bill 19971008 chaptered.pdf

AB 538: http://www.waterboards.ca.gov/water issues/programs/beaches/beach surveys/bills/ab 538 bill 19990927 chaptered.pdf

AB 1946: http://www.leginfo.ca.gov/pub/99-00/bill/asm/ab 1901-1950/ab 1946 bill 20000721 chaptered.pdf
SB 482: http://www.leginfo.ca.gov/pub/11-12/bill/sen/sb 0451-0500/sb 482 bill 20111008 chaptered.pdf

- beneficial use: a desirable and reasonable use of State waters that the State deems worthy of protection; beneficial uses of coastal waters in the San Diego Region include water contact recreation (REC-1), non-contact recreation (REC-2), shellfish harvesting (SHELL), commercial and sport fishing (COMM), marine habitat (MAR), and wildlife habitat (WILD), among others
- BWQW: Beach Water Quality Workgroup, a group convened by the State Water Board circa 1999 to provide a forum for the exchange of information about beach water quality issues; BWQW consists of individuals and representatives of a variety of entities with interests in beach water quality; BWQW usually meets quarterly
- CWA: Clean Water Act (also known as Federal Water Pollution Control Act), the primary federal statute for water quality control; see http://www.waterboards.ca.gov/laws regulations/docs/fedwaterpollutioncontrolact.pdf
- CWA: Clean Water Act (also known as Federal Water Pollution Control Act), the primary federal statute for water quality control; see http://www.waterboards.ca.gov/laws regulations/docs/fedwaterpollutioncontrolact.pdf
- dry weather: each storm event, starting when 0.2" of precipitation has fallen and continuing until 72 hours after precipitation ends, is considered "wet weather;" all other periods are considered "dry weather"

enterococcus: a type of fecal indicator bacteria (FIB)

fecal coliform: a type of fecal indicator bacteria (FIB)

FIB: fecal indicator bacteria; types of bacteria used to determine the suitability of water quality for water contact recreation (REC-1) in California; total coliform, fecal coliform, and enterococcus are different types of fecal indicator bacteria; the presence of FIB indicate the possible presence of fecal contamination and associated human pathogens, but FIB are not necessarily pathogenic, and sources of FIB are not necessarily human and not necessarily fecal

fixed station: sampling station located at a position along the shoreline (up-coast / down-coast) that does not change

Monitoring and Assessment Framework: A Framework for Monitoring and Assessment in the San Diego Region; San Diego Water Board staff report outlining a recommended approach for monitoring and assessment; the framework was endorsed by the San Diego Water Board in its Resolution No. R9-2012-0069; see http://www.waterboards.ca.gov/sandiego/water-issues/programs/swamp/docs/Monitoring Resolution R9-2012-0069.pdf

MS4: municipal separate storm sewer system, also referred to as municipal storm drain system

NPDES: National Pollutant Discharge Elimination System, a regulatory program created by the federal Clean Water Act to protect the quality and beneficial uses of waters of the United States; NPDES permits establish limits and other requirements that apply to discharges to those waters; NPDES permits for discharges to waters of the State of California also serve as waste discharge requirements for purposes of the State Porter-Cologne Water Quality Control Act; NPDES permits typically include requirements for monitoring, including monitoring of conditions, such as beach water quality, in the water bodies where discharges occur

Ocean Plan (also known as California Ocean Plan): Water Quality Control Plan, Ocean Waters of California; formulation, adoption, and periodic review of the Ocean Plan is required by the Porter-Cologne Act: the Ocean Plan was adopted by the State Water Board in 1972 and has been amended by the State Water Board several times since then, most recently in 2012; the Ocean Plan is legally applicable to ocean waters of California, but not to other types of coastal waters, such as enclosed bays, harbors, (including Dana Point Harbor) and estuaries; the Ocean Plan identifies water contact recreation (REC-1) as a beneficial use of ocean waters of the State and includes REC-1 standards; the Ocean Plan also includes monitoring provisions related to REC-1 and provides for monitoring requirements related to REC-1 to be met through participation in a regional monitoring program, such as the unified program outlined in this report; the Ocean Plan does not specify criteria for determining how many locations should be monitored with regard to REC-1; the requirements of the Ocean Plan, including its monitoring provisions, are implemented largely through provisions, limits, and requirements in NPDES permits issued for discharges to the ocean; when NPDES permits for ocean discharges are reissued, usually about every five years, those permits are supposed to be revised to be consistent with the most recent version of the Ocean Plan: see http://www.waterboards.ca.gov/water issues/programs/ocean/docs/cop2012.pdf

OCHCA: Orange County Health Care Agency, an agency of the County of Orange; the OCHCA Ocean Water Protection Program webpage is at http://ocbeachinfo.com/

- OCPW: Orange County Public Works, a department of the County of Orange
- OCSD: Orange County Sanitation District, a special district serving central and northwest Orange County
- outlet station: sampling station located where flow from a creek, canyon, or storm drain enters the ocean; the position along the shoreline (up-coast / down-coast) of an outlet station moves with the location where such flow enters the ocean
- PCA: Porter-Cologne Act (also known as Porter-Cologne Water Quality Control Act), the primary California statute for water quality control; the PCA requires formulation, adoption, and periodic review of the Ocean Plan; see http://www.waterboards.ca.gov/laws-regulations/docs/portercologne.pdf
- point zero: position along the shoreline where the surface flow from a creek, canyon, or storm drain enters the ocean
- public notification: warning to inform the public about beach water quality conditions that are or may be unsafe for water contact recreation; these include beach closure postings, beach warning postings, and rain advisories; beach water quality statutes require public notification under certain circumstances
- REC-1: the beneficial use of "contact water recreation" (also referred to as water contact recreation or body contact recreation), which is the use of water for recreational activities that involve body contact with water and where ingestion of water is reasonably possible
- REC-1 standards: numeric thresholds established by State law to protect the health of those who use waters for water contact recreation (REC-1); the REC-1 standards established by beach water quality statutes are the same as those established by the Ocean Plan; REC-1 standards for coastal waters currently established by State law are expressed as single sample maximum (SSM) and 30-day geometric mean levels of the densities of each of three different types of fecal indicator bacteria (FIB) (total coliform, fecal coliform, and enterococcus); the levels of FIB at which REC-1 standards are set are not zero-risk levels but water quality that meets REC-1 standards is considered suitable for water contact recreation
- Recreational Water Criteria: USEPA recommendations provided as guidance to assist states in developing REC-1 standards; see http://water.epa.gov/scitech/swguidance/standards/criteria/health/recreation/index.cfm
- San Diego Region: the area in which the San Diego Water Board has jurisdiction, including State coastal waters from north of Laguna Beach to the Mexican border
- San Diego Water Board: California Regional Water Quality Control Board, San Diego Region, the State agency with primary responsibility for overseeing implementation of California and federal water quality control law in the San Diego Region
- Santa Ana Region: the area to the north of the San Diego Region in which the Santa Ana Water Board has jurisdiction, including State coastal waters from Seal Beach to north of Laguna Beach

- Santa Ana Water Board: California Regional Water Quality Control Board, Santa Ana Region, the State agency with primary responsibility for overseeing implementation of California and federal water quality control law in the Santa Ana Region
- SHELL: the beneficial use of shellfish harvesting, which includes uses of water that support habitats suitable for the collection of filter-feeding shellfish (clams, oysters and mussels, for example) for human consumption, commercial, or sport purposes
- SJCOO: San Juan Creek Ocean Outfall, which is owned and operated by South Orange County Wastewater Authority (SOCWA)
- SOCWA: South Orange County Wastewater Authority, a joint powers authority serving south Orange County
- South Orange County: the part of Orange County in the San Diego Region, where the San Diego Water Board has jurisdiction; the south Orange County coastline extends approximately eighteen miles from the northern boundary of the San Diego Region, at the northern end of El Moro Beach, north of Laguna Beach, down-coast to the southernmost end of San Clemente, at the San Diego County line; see Appendix 3
- SSM: single sample maximum
- State law: California statutes, regulations, and water quality control plans; notably, for purposes of this report, the Porter-Cologne Act, the Ocean Plan, and beach water quality statutes, as defined above
- State Water Board: State Water Resources Control Board, the State agency with primary responsibility for overseeing implementation of California and federal water quality control law throughout California
- TMDLs: total maximum daily loads, formal regulatory approaches used to identify sources of and reduce levels of pollutants or pollution indicators in parts of water bodies listed as "impaired" for purposes of CWA §303(d); for example, TMDLs for FIB might be developed where it is determined that the frequency at which REC-1 standards are not met is unacceptably high
- total coliform: a type of fecal indicator bacteria (FIB)
- unified program: Unified Beach Water Quality Monitoring and Assessment Program for South Orange County, as outlined in this report
- USEPA: United States Environmental Protection Agency
- virtual point zero: position along the shoreline where it appears that surface flow would enter the surf zone if there were a surface flow (immediately adjacent to the low point in the sand berm separating ponded water from the surf zone, for example)
- visitor-day: a measure of beach use intensity; one person visiting a beach for all or part of one day represents one visitor-day

waste discharge requirements: regulatory documents, sometimes referred to as "permits," that establish limits and other requirements that apply to discharges to waters of the State of California in order to protect the quality and beneficial uses of those waters; waste discharge requirements are issued pursuant to the State Porter-Cologne Water Quality Control Act

wet weather: each storm event, starting when 0.2" of precipitation has fallen and continuing until 72 hours after precipitation ends, is considered "wet weather;" all other periods are considered "dry weather"

Appendix 2 Previous Work to Improve Coordination of Beach Water Quality Monitoring in Orange County

In August 2009, in response to concerns about the availability of State funding for beach water quality monitoring and related work, representatives of OCHCA, OCPW, SOCWA, and Orange County Sanitation District (OCSD) initiated an effort to better coordinate routine, ongoing beach water quality monitoring conducted in Orange County. The proposed monitoring program resulting from that effort was outlined in a report, completed in 2010, entitled "A Collaborative, Integrated, Regional Ocean Water Quality Monitoring Program for Orange County" (2010 Report), which is included in this report as Attachment 1. The 2010 Report and the work that went into developing it proved to be extremely valuable to the workgroup effort outlined in this report.

Development of the 2010 Report included statistical analyses of monitoring results to determine if monitoring results at nearby stations were similar. Those analyses are described in the 2010 Report. Development of the 2010 Report also made use of "model monitoring matrices" developed by the Monitoring and Reporting Subcommittee of the southern California Beach Water Quality Workgroup (BWQW) in 2009. Those matrices are included in the 2010 report.

Appendix 3 South Orange County Coastline

The south Orange County coastline extends approximately eighteen miles from the northern boundary of the San Diego Region, at the northern end of El Moro Beach, north of Laguna Beach, to the southernmost end of San Clemente, at the San Diego County line. Dana Point Harbor is located about ten miles down-coast from El Moro Beach and about eight miles upcoast from the San Diego County line.

From El Moro Beach to Dana Point Harbor, the shoreline consists of naturally rocky areas interspersed with sandy beaches, with some armored areas. The shoreline of Dana Point Harbor is armored, except for Baby Beach, a small sandy beach located in the northwestern part of the harbor. From Dana Point Harbor to the San Diego County line, most of the shoreline consists of sandy beaches, with some armored areas.

The south Orange County coastline includes parts of the cities of Laguna Beach, Dana Point, and San Clemente, as well as unincorporated areas. Part of Crystal Cove State Park, all of Doheny State Beach, all of San Clemente State Beach, and various county and city parks and beaches are located along the south Orange County coastline. Use of coastal beaches in south Orange County is estimated to be roughly six million visitor-days per year.⁸

Flows from a number of creeks, canyons, and storm drains enter the ocean along the south Orange County coastline; Aliso Creek and San Juan Creek are the two largest creeks. The location where the flow from any particular creek, canyon, or storm drain enters the ocean sometimes moves up-coast or down-coast as a result of beach sand movement. Sand berms sometimes block surface flows from entering the ocean, but do not necessarily prevent subsurface percolation through the sand to the ocean.

Treated wastewater is discharged to the ocean through the Aliso Creek Ocean Outfall (ACOO), which extends offshore from Aliso Beach County Park near the mouth of Aliso Creek in Laguna Beach. The inshore end of the ACOO diffuser is approximately 6700 feet offshore at a depth of approximately 170 feet. The current NPDES permit for the ACOO requires that wastewater receive at least secondary treatment prior to discharge and establishes an average monthly flow limit of about 34 MGD. ACOO is owned and operated by SOCWA.

Treated wastewater is also discharged to the ocean through the San Juan Creek Ocean Outfall (SJCOO), which extends offshore from Doheny State Beach near the mouth of San Juan Creek in Dana Point. The inshore end of the SJCOO diffuser is approximately 10,300 feet offshore at a depth of approximately 100 feet. The current NPDES permit for the SJCOO requires that wastewater receive at least secondary treatment prior to discharge and establishes an average monthly flow limit of about 39 MGD. SJCOO is also owned and operated by SOCWA.

25

⁸ United States Lifesaving Association; see http://arc.usla.org/Statistics/public.asp

Appendix 4 Existing Beach Water Quality Monitoring in South Orange County

SOCWA, OCPW, and OCHCA currently conduct four different routine, ongoing beach water quality monitoring programs in south Orange County, in accordance with four different sets of requirements. The Orange County Sanitation District (OCSD) also conducts a routine, ongoing beach water quality monitoring program that includes one sampling station in south Orange County. These five existing programs include eighty-one sampling stations in south Orange County. Most but not all of these stations are located in the surf zone along the shoreline of the open coast or in Dana Point Harbor. Appendix 5 lists and shows the locations of these stations.

The following sections briefly describe these requirements and the routine, ongoing beach water quality monitoring conducted by SOCWA, OCPW, OCHCA, and OCSD in south Orange County.

Monitoring Conducted by SOCWA

SOCWA is responsible for conducting routine, ongoing beach water quality monitoring in accordance with requirements of the NPDES permits for the discharge of treated wastewater through its two ocean outfalls.

The NPDES permit for discharges to the ocean through the SOCWA Aliso Creek Ocean Outfall (ACOO), which was most recently reissued by the San Diego Water Board in 2012 (Order No. R9-2012-0013⁹), requires FIB monitoring at sixteen "surf zone stations" from Main Beach in Laguna Beach to Dana Strands in Dana Point. All of these stations are "fixed" stations, so their positions along the shoreline do not change. FIB monitoring at these stations is required at a minimum frequency of twice per week year-round. The permit for the ACOO requires repeat sampling when REC-1 standards expressed as a single sample maximum (SSM) are not met, in accordance with the Ocean Plan monitoring requirements that were first included in the 2009 version of the Ocean Plan, the version that was in effect when Order No. R9-2012-0013 was adopted.

The NPDES permit for discharges to the ocean through the SOCWA San Juan Creek Ocean Outfall (SJCOO), which was most recently reissued by the San Diego Water Board in 2012 (Order No. R9-2012-0012¹⁰), requires FIB monitoring at seventeen "surf zone stations" from immediately up-coast of Dana Point Harbor in Dana Point to the southern part of San Clemente near the San Diego County line. All of these stations are "fixed" stations, so their positions along the shoreline do not change. FIB monitoring at these stations is required at a minimum frequency of twice per week from May 1 through October 31 and once per week from November 1 through April 30. The permit for the SJCOO requires repeat sampling when REC-1 standards expressed as an SSM are not met, in accordance with the Ocean Plan monitoring requirements that were first included in the 2009 version of the Ocean Plan, the version that was in effect when Order No. R9-2012-0012 was adopted.

⁹ See http://www.waterboards.ca.gov/sandiego/board_decisions/adopted_orders/2012/R9-2012-0013.pdf.

¹⁰ See http://www.waterboards.ca.gov/sandiego/board_decisions/adopted_orders/2012/R9-2012-0012.pdf.

¹¹ Two of the sampling stations referred to as "surf zone stations" in the current NPDES permit monitoring requirements for the SJCOO are actually located in San Juan Creek, not in the surf zone.

Monitoring Conducted by OCPW

The entities subject to the NPDES permit for discharges from the municipal storm drain systems (also referred to as municipal separate storm sewer systems or MS4s) in south Orange County are responsible for conducting routine, ongoing beach water quality monitoring in accordance with requirements of that permit. The County of Orange is one of the entities subject to that permit; OCPW conducts the beach water quality monitoring required by that permit on behalf of all of the entities subject to that permit. That permit, which was most recently reissued by the San Diego Water Board in 2009 (Order No. R9-2009-0002¹²), requires FIB monitoring at twentyeight shoreline stations from Emerald Bay, near the northern part of Laguna Beach, to the southern part of San Clemente, near the San Diego County line. All of these stations are "outlet" stations; they are located where flows from creeks, canyons, and storm drains enter the ocean. Because the location where flow from any particular creek, canyon, or storm drain enters the ocean sometimes moves up-coast or down-coast as a result of beach sand movement, the position (up-coast / down-coast) along the shoreline where samples are collected at these stations moves accordingly. Each time one of these stations is sampled when there is surface flow from a creek, canyon, or storm drain into the ocean at that station, three samples are collected; one in the water flowing into the ocean, one in the surf zone seventy-five feet up-coast from where the surface flow enters the ocean, and one in the surf zone seventy-five feet down-coast from where the surface flow enters the ocean. Each time one of these stations is sampled when there is no surface flow into the ocean at that station, one sample is collected and that sample is collected in the surf zone seventy-five feet downcoast from where a surface flow would be expected to enter the ocean. FIB monitoring at these stations is required at a frequency of once per week year-round.

Monitoring Conducted by OCHCA

County health agencies are responsible for meeting the requirements of beach water quality statutes for beach water quality monitoring, public notification, and reporting; OCHCA is the agency responsible for meeting these requirements in Orange County. Beach water quality statutes require "waters adjacent to public beaches" to be monitored for FIB once per week in the months of April through October at beaches that are both (a) "visited by more than 50,000 people annually" and (b) "located on an area adjacent to a storm drain that flows in the summer." Beach water quality statutes also require public notification when a REC-1 standard expressed as a single sample maximum (SSM) is not met and under other circumstances when beach water quality conditions are or may be unsafe for water contact recreation. Beach water quality statutes also require reporting of such public notifications to the State Water Board. These requirements of beach water quality statutes apply only if the State provides sufficient funding for such work.

.

See http://www.waterboards.ca.gov/sandiego/water issues/programs/stormwater/docs/oc permit/updates 012710/FINAL R9 2009 0002.pdf
and http://www.waterboards.ca.gov/sandiego/water issues/programs/stormwater/docs/oc permit/updates 012710/FINAL Attachments.pdf.

¹³ Beach water quality statutes do not specify criteria for what constitutes (a) "a beach visited by more than 50,000 people annually" or (b) "a beach located on an area adjacent to a storm drain that flows in the summer." To date, such criteria have not been established by the two State agencies that have been responsible for administering the State program that provides funding to county health agencies to meet the monitoring requirements of beach water quality statutes. The State Water Board currently administers that program, which was previously administered by the State Department of Public Health.

To meet the requirements of beach water quality statutes as they apply to south Orange County, OCHCA uses results of monitoring at forty-nine sampling stations from El Moro Beach, north of Laguna Beach, to the southern part of San Clemente, near the San Diego County line. Monitoring at some of these stations is required by NPDES permits issued to SOCWA.

Monitoring Conducted by OCSD

Orange County Sanitation District (OCSD) is responsible for conducting routine, ongoing beach water quality monitoring in accordance with requirements of an NPDES permit issued by the Santa Ana Water Board and USEPA for the discharge of treated wastewater through an ocean outfall that extends offshore from the mouth of the Santa Ana River in the Santa Ana Region. One of the sampling stations in the OCSD beach water quality monitoring program is in the San Diego Region, at El Moro Beach, approximately nine miles down-coast from the mouth of the Santa Ana River and just down-coast from the boundary between the Santa Ana Region and the San Diego Region. This station is an "outlet" station; it is located where flow from Moro Canyon enters the ocean. Because the location where this flow enters the ocean sometimes moves up-coast or down-coast as a result of beach sand movement, the position (up-coast / down-coast) along the shoreline where samples are collected at this station moves accordingly. Each time this station is sampled when there is surface flow from Moro Canyon, three samples are collected; one in the surf zone where the surface flow Moro Canyon enters the ocean, one in the surf zone seventy-five feet up-coast from where the surface flow enters the ocean, and one in the surf zone seventy-five feet down-coast from where the surface flow enters the ocean. Each time this station is sampled when there is no surface flow into the ocean from Moro Canyon, one sample is collected and that sample is collected in the surf zone seventy-five feet down-coast from where a surface flow would be expected to enter the ocean. FIB monitoring at the El Moro Beach station is required at a minimum frequency of once per week year-round.

Appendix 5 Sampling Stations

Figure A-5-1 Sampling Stations: Crystal Cove State Park and Laguna Beach

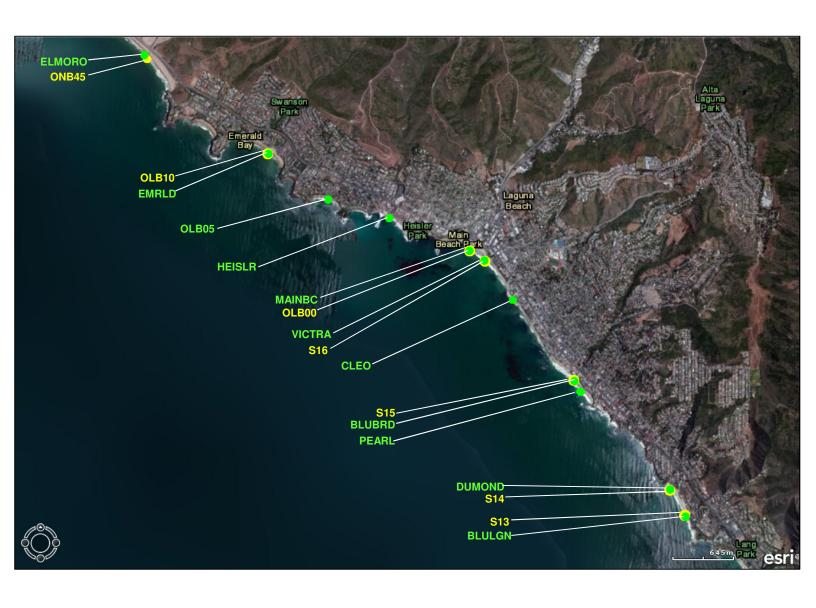


Table A-5-1
Sampling Stations: Crystal Cove State Park and Laguna Beach

			_	Existing Programs			Recommended Unified Program				
Area		Sampling Station Identification	Sampling Station Location	Program(s)	Sampling Station Type	Sampling Season	Minimum Sampling Frequency	Sampling Station Type	Sampling Season	Minimum Sampling Frequency	
Crystal Cove State Park	1	ELMORO	surf at El Moro Beach adjacent to Moro Canyon outlet	OCSD	outlet	year-round	once/week	outlet	year-round	once/week	
	2	ONB45	surf at El Moro Beach	OCHCA	fixed	April-October	once/week	this station w	ould be combined	with ELMORO	
	3	OLB10	surf at Emerald Bay Beach	OCHCA	fixed	April-October	once/week	this station would be combined with EMRLD			
	4	EMRLD	surf at Emerald Bay Beach adjacent to drain outlet	OCPW	outlet	year-round	once/week	outlet	year-round	once/week	
	5	OLB05	surf at Crescent Bay Beach	OCHCA	fixed	April-October	once/week	fixed	year-round	once/week	
	6	HEISLR	surf at Divers Cove adjacent to Cliff Drive drain outlet	OCPW	outlet	year-round	once/week	outlet	year-round	once/week	
	7	MAINBC	surf at Laguna Main Beach adjacent to Broadway Creek outlet	OCPW	outlet	year-round	once/week	outlet	year-round	once/week	
	8	OLB00	surf at Laguna Main Beach	OCHCA	fixed	April-October	once/week	this station would be combined with MAINBC			
	9	VICTRA	surf adjacent to drain outlet immediately up-coast from Hotel Laguna	OCPW	outlet	year-round	once/week	outlet	year-round	once/week	
	10	S16	surf adjacent to Hotel Laguna	SOCWA (ACOO) & OCHCA	fixed	year-round	twice/week	this station would be combined with VICTRA			
Laguna Beach	11	CLEO	surf adjacent to Cleo Street drain outlet	OCPW	outlet	year-round	once/week	outlet	year-round	once/week	
	12	S15	surf at Bluebird Canyon Beach	SOCWA (ACOO) & OCHCA	fixed	year-round	twice/week	this station would be combined with BLUBRD			
	13	BLUBRD	surf at Bluebird Canyon Beach adjacent to drain outlet	OCPW	outlet	year-round	once/week	outlet	year-round	once/week	
	14	PEARL	surf adjacent to drain outlet between Agate Street and Pearl Street	OCPW	outlet	year-round	once/week	outlet	year-round	once/week	
	15	DUMOND	surf at Victoria Beach adjacent to drain outlet	OCPW	outlet	year-round	once/week	outlet	year-round	once/week	
	16	S14	surf at Victoria Beach	SOCWA (ACOO) & OCHCA	fixed	year-round	twice/week	this station would be combined with DUMOND			
	17	S13	surf at Blue Lagoon Beach	SOCWA (ACOO) & OCHCA	fixed	year-round	twice/week	this station would be combined with BLULGN			
	18	BLULGN	surf at Blue Lagoon Beach adjacent to drain outlet	OCPW	outlet	year-round	once/week	outlet	year-round	once/week	

Figure A-5-2 Sampling Stations: South Laguna and Dana Point



Table A-5-2 Sampling Stations: South Laguna and Dana Point

		<u>J</u>	impling S			Programs	Recommended Unified Program			
Aros		Sampling	Sampling		Sampling		Minimum	Sampling		Minimum
Area		Station Identification	Station Location	Program(s)	Station Type	Sampling Season	Sampling Frequency	Station Type	Sampling Season	Sampling Frequency
	19	S12	surf at Goff Island Beach	SOCWA (ACOO) & OCHCA	fixed	year-round	twice/week	fixed	year-round	once/week
	20	S11	surf at Treasure Island Beach	SOCWA (ACOO) & OCHCA	fixed	year-round	twice/week	fixed	year-round	once/week
	21	S10	surf at Aliso Beach adjacent to pedestrian bridge up-coast from Aliso Creek	SOCWA (ACOO) & OCHCA	fixed	year-round	twice/week	fixed	year-round	once/week
	22	ACM1	surf at Aliso Beach at Aliso Creek mouth	OCPW	outlet	year-round	once/week	outlet	year-round	once/week
	23	S9	surf at Aliso Beach adjacent to parking lot down-coast from Aliso Creek	SOCWA (ACOO) & OCHCA	fixed	year-round	twice/week	fixed	year-round	once/week
South Laguna	24	S8	surf at Aliso Beach near down-coast end	SOCWA (ACOO) & OCHCA	fixed	year-round	twice/week	fixed	year-round	once/week
	25	S7	surf at Camel Point Beach	SOCWA (ACOO) & OCHCA	fixed	year-round	twice/week	fixed	year-round	once/week
	26	WEST	surf at West Street beach adjacent to drain outlet	OCPW	outlet	year-round	once/week	outlet	year-round	once/week
	27	S6	surf at Table Rock Beach	SOCWA (ACOO) & OCHCA	fixed	year-round	twice/week	fixed	year-round	once/week
	28	S5	surf at Laguna Lido Beach	SOCWA (ACOO) & OCHCA	fixed	year-round	twice/week	fixed	year-round	once/week
	29	S4	surf at 1000 Steps Beach	SOCWA (ACOO) & OCHCA	fixed	year-round	twice/week	fixed	year-round	once/week
	30	S3	surf at Mussel Cove Beach, Three Arch Bay	SOCWA (ACOO) & OCHCA	fixed	year-round	twice/week	fixed	year-round	once/week
	31	OSL25	surf at Monarch Beach, up-coast end	OCHCA	fixed	April-October	once/week	this station	would be combined	d with SCM1
	32	SCM1	surf at Monarch Beach at Salt Creek mouth	OCPW	outlet	year-round	once/week	outlet	year-round	once/week
Dana Point	33	S2	surf at Salt Creek Beach down-coast from Salt Creek	SOCWA (ACOO) & OCHCA		year-round	twice/week	fixed	year-round	once/week
Foint	34	S1	surf at Dana Strands Beach	SOCWA (ACOO) & OCHCA	fixed	year-round	twice/week	fixed	year-round	once/week
	35	S-6	surf at Marine Science Institute Beach, outside and just	SOCWA (SJCOO)	fixed	May-October	twice/week	fixed	year-round	once/week
			west of Dana Point Harbor breakwater	& OCHCA		November- April	once/week		,	

Figure A-5-3 Sampling Stations: Dana Point Harbor




Table A-5-3
Sampling Stations: Dana Point Harbor

			_	Existing Programs					Recommended Unified Program		
Area		Sampling Station Identification	Sampling Station Location	Program(s)	Sampling Station Type	Sampling Season	Minimum Sampling Frequency	Sampling Station Type	Sampling Season	Minimum Sampling Frequency	
	36	BDP16	Dana Point Harbor Pilgrim Dock	OCHCA	fixed	April-October	once/week	fixed	year-round	once/week	
	37	BDP08	Dana Point Harbor pier	OCHCA	fixed	April-October	once/week	fixed	year-round	once/week	
	38	BDP12	Dana Point Harbor Baby Beach, west end	OCHCA	fixed	April-October	once/week	fixed	year-round	once/week	
	39	BDP13	Dana Point Harbor Baby Beach, buoy line	OCHCA	fixed	April-October	once/week	fixed	year-round	once/week	
	40	BDP14	Dana Point Harbor Baby Beach, swim area	OCHCA	fixed	April-October	once/week	fixed	year-round	once/week	
D ana Point Harbor	41	BDP15	Dana Point Harbor Baby Beach, east end	OCHCA	fixed	April-October	once/week	fixed	year-round	once/week	
	42	BDP17	Dana Point Harbor Youth Dock	OCHCA	fixed	April-October	once/week	fixed	year-round	once/week	
	43	MDP11	Dana Point Harbor Guest Dock (West Basin)	OCHCA	fixed	April-October	once/week	fixed	year-round	once/week	
	44	MDP18	Dana Point Harbor "M" Dock (East Basin)	OCHCA	fixed	April-October	once/week	fixed	year-round	once/week	
	45	MDP10	Dana Point Harbor Harbor Patrol Dock (East Basin)	OCHCA	fixed	April-October	once/week	fixed	year-round	once/week	
	46	BDP07	Dana Point Harbor Fuel Dock	OCHCA	fixed	April-October	once/week	fixed	year-round	once/week	

Figure A-5-4
Sampling Stations: Doheny State Beach

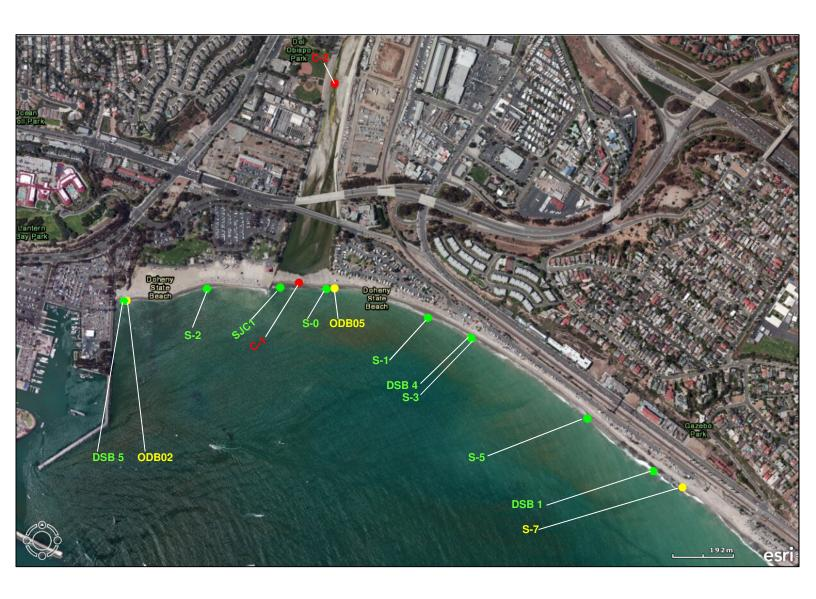


Table A-5-4
Sampling Stations: Doheny State Beach

	Sampling Stations: Doneny State Beach Existing Programs								Recommended Unified Program		
Area		Sampling Station Identification	Sampling Station Location	Program(s)	Sampling Station Type	Sampling Season	Minimum Sampling Frequency	Sampling Station Type	Sampling Season	Minimum Sampling Frequency	
	47	DSB 5	surf at Doheny State Beach at "North Creek" outlet	OCPW	outlet	year-round	once/week	outlet	year-round	once/week	
	48	ODB02	surf at Doheny State Beach outside and just east of Dana Point Harbor jetty	OCHCA	fixed	April- October	once/week	this station would be combined with DSB			
	49	S-2	surf at Doheny State Beach, midway between Dana Point Harbor jetty and San Juan Creek	SOCWA (SJCOO) & OCHCA	fixed	May- October November- April	twice/week	fixed	year-round	once/week	
	50	SJC1	surf at Doheny State Beach at San Juan Creek mouth	OCPW	outlet	year-round	once/week	outlet	year-round	once/week	
	51	C-2	in San Juan Creek above SOCWA	SOCWA	in-stream	May- October	twice/week (when flowing)		ition would not be		
	51	0-2	Latham treatment plant	(SJCOO)	iii-sueaiii	November- April	once/week (when flowing)		am		
	52	C-1	in San Juan Creek	SOCWA	in-stream	May- October	twice/week (when flowing)	this station would not be included			
	JZ	U-1	cross-beach flow	(SJCOO)	III-Stieaiii	November- April	once/week (when flowing)	in the unified program			
	53	S-0	surf at Doheny State Beach adjacent to the down-coast side of	SOCWA (SJCOO)	fixed	May- October	twice/week	fixed	year-round o	once/week	
Doheny	55	0.0	the San Juan Creek mouth pond area	& OCHCA	lixed	November- April	once/week	lixed		Onde/ Week	
State Beach	54	ODB05	surf at Doheny State Beach adjacent to the fence between San Juan Creek and the up-coast end of the campground area	OCHCA	fixed	April- October	once/week	this station would be combined with S-0			
	55	S-1	surf at Doheny State Beach adjacent to the	SOCWA (SJCOO)	fixed	May- October	twice/week		year-round once/wee	once/week	
	55	01	down-coast end of the campground area	& OCHCA	lixed	November- April	once/week	fixed	year round	Onde/Week	
	56	DSB 4	surf at Doheny State Beach adjacent to the drain outlet next to the south day use area restrooms that are closest to the campground area	OCPW	outlet	year-round	once/week	outlet	year-round	once/week	
	57	S-3	surf at Doheny State Beach adjacent to the south day use area	SOCWA (SJCOO)	fixed	May- October	twice/week	fixed	year-round	once/week	
	Ji	3-3	restrooms that are closest to the campground area	& OCHCA	lixed	November- April	once/week	lixed	year-loullu	Once/week	
	58	S-5	surf at Doheny State Beach adjacent to the	SOCWA (SJCOO)	fixed	May- October	twice/week	fixed	year-round	once/week	
			pedestrian bridge surf at Doheny State	& OCHCA		November- April	once/week				
	59	DSB 1	Beach adjacent to the first drain outlet up-coast of the down-coast boundary of the state beach	OCPW	outlet	year-round	once/week	outlet	year-round	once/week	
	60	S-7	surf at Doheny State Beach adjacent to the palm trees near the	SOCWA	fixed	May- October	twice/week	this station	would be combine	d with DSB 1	
	30	,	down-coast boundary of the state beach	(SJCOO)		November- April	once/week	this station would be combined with DSB			

Figure A-5-5 Sampling Stations: Capistrano Beach



Table A-5-5
Sampling Stations: Capistrano Beach

				ing ciat	Existing P	rograms		Recommended Unified Program		
Area		Sampling Station Identification	Sampling Station Location	Program(s)	Sampling Station Type	Sampling Season	Minimum Sampling Frequency	Sampling Station Type	Sampling Season	Minimum Sampling Frequency
	61	S-9	surf at Capistrano Beach County Park adjacent to the	SOCWA (SJCOO)	fixed	May-October	twice/week	fixed	year-round	once/week
	01	3-9	guard shack at the entrance to the park	& OCHCA	lixed	November- April	once/week	lixed		Office/Week
	62	CSBMP1	surf at Capistrano Beach County Park adjacent to the drain outlet just down- coast from basketball court	OCPW	outlet	year-round	once/week	outlet	year-round	once/week
Capistrano Beach	63	CSBBR1	surf adjacent to the first drain outlet down-coast from the down-coast boundary of Capistrano Beach County Park	OCPW	outlet	year-round	once/week	outlet	year-round	once/week
	64	S-11	surf adjacent to the home at 35197	SOCWA (SJCOO)	fixed	May-October	twice/week	fixed	year-round	once/week
	04	3-11	Beach Road	& OCHCA	lixed	November- April	once/week	lized	year-round	once/week
	65	0.40	surf adjacent to the home at 35535 Beach Road	SOCWA (SJCOO) & OCHCA	fixed	May-October	twice/week	fixed	year-round	onco/wook
	65	0-10				November- April	once/week			once/week

Figure A-5-6 Sampling Stations: San Clemente



Table A-5-6 Sampling Stations: San Clemente

	Sampling Stations: San Clemente Existing Programs								Recommended Unified Program			
		Sampling	Sampling			rograms	Minimum		Inchaca omnica i	Minimum		
Area		Station Identification	Station Location	Program(s)	Sampling Station Type	Sampling Season	Sampling Frequency	Sampling Station Type	Sampling Season	Sampling Frequency		
	66	POCHE	surf at Poche Beach adjacent to drain outlet	OCPW	outlet	year-round	once/week	outlet	year-round	once/week		
	67	S-15	surf at Poche Beach near	SOCWA (SJCOO)	fixed	May-October	twice/week	fixed	year-round	once/week		
			drain outlet	& OCHCÁ		November- April	once/week					
	68	SCCS52	surf adjacent to drain outlet, Capistrano Shores up-coast	OCPW	outlet	year-round	once/week	outlet	year-round	once/week		
	69	SCCS17	surf adjacent to drain outlet, Capistrano Shores down-coast	OCPW	outlet	year-round	once/week	outlet	year-round	once/week		
	70	PICO	surf adjacent to Pico Drain outlet	OCPW	outlet	year-round	once/week	outlet	year-round	once/week		
	71	S-17	surf adjacent to the concession stand across the RR tracks	SOCWA (SJCOO)	fixed	May-October	twice/week	fixed	year-round	once/week		
			from Ole Hanson Beach Club	& OCHCA		November- April	once/week		,			
	72	MARIPO	surf adjacent to Mariposa drain outlet	OCPW	outlet	year-round	once/week	outlet	year-round	once/week		
	73	LINDAL	surf adjacent to Linda Lane drain outlet	OCPW	outlet	year-round	once/week	outlet	year-round	once/week		
San Clemente	74	S-19	surf adjacent to lifeguard headquarters up-coast from San Clemente	SOCWA (SJCOO) & OCHCA	fixed	May-October November-	twice/week	fixed	year-round	once/week		
	75	PIER	Pier surf adjacent to the drain outlet at San Clemente Pier	OCPW	outlet	April year-round	once/week	outlet	year-round	once/week		
	76	TRFCYN	surf adjacent to Trafalgar Canyon outlet	OCPW	outlet	year-round	once/week	outlet	year-round	once/week		
	77	OSC01	surf near Trafalgar Canyon outlet	OCHCA	fixed	April-October	once/week	this station w	rould be combined	with TRFCYN		
	78	LADERA	surf adjacent to Ladera drain outlet	OCPW		year-round	once/week	outlet	year-round	once/week		
	79	RIVERA	surf adjacent to the drain outlet across the RR tracks from the up-coast end of Plaza la Playa	OCPW		year-round	once/week	outlet	year-round	once/week		
	80	S-21	surf at San Clemente State Beach across the BR tracks	SOCWA (SJCOO)	fixed	May-October	twice/week	fixed	vear-round	once/week		
	30	80 S-21	the RR tracks from the parking lot at the end of Avenida Calafia	(SJCOO) & OCHCA	iixGu	November- April	once/week	lixed	year-round once/we	- Office/Week		
	04	\$ 22	surf across the RR tracks from the bottom of the access road	SOCWA	fixed	May-October	twice/week	fixed	voor-round	onco/work		
	81	S-23	extending from the end of Avenida de las Palmeras	(SJCOO) & OCHCA	fixed	November- April	once/week	fixed	year-round	once/week		

Attachment

Attachment 1
"A Collaborative, Integrated, Regional
Ocean Water Quality Monitoring Program
for Orange County"

(May 13, 2010)

A Collaborative, Integrated, Regional Ocean Water Quality Monitoring Program for Orange County

County of Orange Health Care Agency

May 13, 2010

Background

Orange County's coastal ocean waters are an important integral part of the county's lifestyle and a significant economic asset. Over the last 40 years, ocean water quality monitoring has successfully provided assurances to the public that recreational ocean waters meet appropriate health related standards for swimming, surfing, and diving. Through a collaborative monitoring program with several regional wastewater agencies, the Health Care Agency has been responsible for protecting the public from exposure to ocean and bay waters that may be contaminated with sewage or cause illness.

Currently, four separate public agencies conduct microbial ocean water quality monitoring along 42 miles of open coastline and 72 miles of harbor and bay frontage under various discharge permit requirements or statutory mandates. Annually, the four agencies collect over 15,000 samples and perform over 40,000 individual analyses. Historically, National Pollutant Discharge Elimination System (NPDES) permit requirements including monitoring locations, frequencies, types of microbial analyses and reporting criteria, have been established without regard to an integration of regional monitoring needs. In some cases this has created redundancy and a less than effective use of limited resources to address public health protection and permit compliance. Legacy compliance monitoring for the NPDES POTW permits date back over 40 years. Recent iterations of the NPDES MS4 storm water permits have focused on the microbial water quality of non-point source urban runoff. Microbial monitoring is utilized to assess potential public health impacts associated with point and non-point source discharges.

The uncertainty of state funding for local health programs coupled with upcoming NPDES POTW and MS4 permit renewals provides an opportunity to design a collaborative and integrated ocean water quality monitoring program that meets long-term public health and permit compliance needs.

Proposed Plan

The proposed plan is to establish a collaborative and integrated regional monitoring program through enhanced partnerships with other public agencies who currently sample ocean and bay waters for regulatory purposes. This will provide a more efficient and effective way to leverage limited monitoring resources and sampling results while increasing the current level of public health protection for recreational water users. This conceptual regional monitoring program has been presented to, and endorsed by, the State Water Resources Control Board.

By eliminating current redundancies and integrating all ocean and bay coastal microbial monitoring being conducted by HCA/Environmental Health (HCA), Orange County Sanitation District (OCSD), South Orange County Wastewater Authority (SOCWA) and OC Public Works (OC Watersheds), it will create a sustainable recreational ocean water quality monitoring program, satisfy regulatory compliance requirements and benefit public health.

Criteria Used in Developing Multi-Agency Regional Monitoring Program

On August 25, 2009 representatives from the four separate public agencies that conduct microbial ocean water quality monitoring in Orange County met and conceptually agreed to collaborate on establishing an integrated regional monitoring program for the region. Because of limited resource availability, representatives from HCA, OCSD, SOCWA and OC Watersheds agreed that a viable multi-agency regional monitoring program would have to focus on meeting three primary objectives. The regional monitoring program would have to:

- 1. Maintain existing regulatory compliance and public health monitoring locations;
- 2. Consolidate redundant and overlapping sampling stations; and
- 3. Establish and maintain a level of coastal monitoring that provides the appropriate balance between regulatory compliance and public health protection.

To meet these objectives, agency representatives agreed to use the following criteria in designing a regional monitoring program:

- Agency collaboration will be based on public health protection and equitable resource sharing using current resource availability and not based on a prescribed formula or by a financial arrangement.
- The regional monitoring being proposed is strictly the routine weekly shoreline monitoring currently being conducted by each agency and does not include sampling for special studies, research, adaptive sampling, and/or storm sampling.
- The focus of collecting shoreline samples will be to satisfy the bacteriological water quality monitoring requirements of each public agency while protecting public health.
- Coastal monitoring stations that are considered individual and unique locations for regulatory compliance or public health purposes will be preserved.
- Subject to Regional Water Quality Control Board (RWQCB) approval, NPDES POTW and MS4 coastal monitoring stations located within close proximity to each other will be reconciled and consolidated if there is no statistically significant difference between the monitoring stations based on analyses of historical water quality sampling data.
- A minimum of one bacteriological sample will be collected at each coastal sampling station.
- The minimum sampling frequency at each coastal sampling station will be 1x/week, year round.
- The minimum sampling frequency will be increased at the coastal sampling stations considered to have an elevated public health risk.
- HCA will continue to collect weekly bacteriological water samples year-round at all harbor and bay monitoring stations.
- Current samples collected at storm drain, creek and river monitoring stations that are not used for regulatory compliance or public health purposes will be discontinued.
- Samples collected by each agency will be analyzed for total coliform, fecal coliform and enterococcus using approved laboratory test methods.
- Sample results will be provided to each agency by e-mail in the current format used by the laboratory providing analysis.
- It will be the responsibility of HCA to conduct recheck and/or confirmation sampling to determine compliance with State Ocean Water-Contact Sport Standards (AB411).

- An annual review of data will be conducted to assess and adjust monitoring location sampling frequencies based on an evaluation of the rolling 30-day geometric mean standard exceedance rates and the single sample standard exceedance rates.
- Upon agreement by the four public agencies on the conceptual design of a regional monitoring program, stakeholder groups will be invited to participate in the development of the program.
- Prior to implementation of a regional monitoring program, a detailed work plan of the specific monitoring responsibilities of each agency will be put into place which has been agreed upon and approved by each of the participating agencies.
- Upon implementation of a regional ocean water quality monitoring program, the four public agencies have agreed to establish regular meetings to review and discuss regional monitoring program operations, regulatory compliance and public health issues along with program effectiveness and efficiency. Stakeholder groups will be invited to attend and participate in the regional monitoring program regular meetings.

Proposed Regional Monitoring Program

Sample Stations to be Discontinued

A review of all current coastal monitoring locations was conducted with representatives from HCA, OCSD, SOCWA and OC Watersheds to identify monitoring locations where bacteriological samples are being collected but are not required for regulatory compliance purposes. It was agreed that monitoring these sampling stations should be discontinued and make preserving the regulatory compliance and public health monitoring locations a priority. The following table (Table 1) lists the specific sampling stations which will be discontinued. The stations listed in the table are monitoring locations which are not required to be sampled for regulatory compliance or public health purposes by any of the participating agencies.

Table 1 - Sample Stations to be Discontinued

Sampling Agency	
HCA	
OCSD	

Station	Location
CSGRM	San Gabriel River @ Marina Dr.
CSGR1	San Gabriel River @ 1st Street
CBCW1	Bolsa Chica Wetlands Channel
SAR-N	Santa Ana River - North
SAR-S	Santa Ana River - South
CNBPM	Pelican Point Middle Creek
CNBCC	Crystal Cove Creek
CNBCU	Crystal Cove Creek Upstream
CNBEU	El Moro Upstream

Sample Stations to be Consolidated

A multi-agency review of coastal monitoring locations was conducted and redundant and overlapping sampling stations were identified for potential consolidation. A determination was made to consolidate two agency sampling stations if they were located within 25 yards distance of another and exhibit a less than 5% exceeded rate for all AB 411 single sample standards for the five year AB 411 period (April 1 – October 31) from 2005 – 2009. A listing of all AB 411 monitoring locations and the 5-year dry weather single sample standard exceedance rate for total coliform, fecal coliform and enterococcus is provided in Appendix A.

The following table (Table 2) lists the agency sampling stations which would be consolidated under these conditions.

Table 2 - Sample Stations to be Consolidated

Sampling Agency						
OC Watersheds						
HCA						
SOCWA						

Station	Location
BGC / ONB31	Little Corona Beach
PPC / ONB35	Pelican Point Beach
MDC / ONB43	Muddy Beach
ELMORO / ONB45	El Moro Beach
EMRLD / OLB10	Emerald Bay
MAINBC / OLB00	Laguna Main Beach
VICTRA / S16	Hotel Laguna
BLUBRD / <mark>S15</mark>	Bluebird Canyon
DUMOND / S14	Victoria Beach
BLULG / S13	Blue Lagoon
TRFCYN / OSC01	Trafalgar Canyon

In addition, coastal receiving waters fecal indicator bacteria data were statistically evaluated to assess the feasibility of consolidating sampling efforts for monitoring locations which exhibited a greater than 5% exceeded rate for any of the AB 411 standards. Consolidation analyses was performed for a select number of candidate monitoring stations that were determined to have redundant sampling efforts by two or more agencies at sampling stations located within 200 yards distance of another agency and exhibit a greater than 5% AB 411 exceedance rate from 2005 - 2009. The specific analysis used for the consolidation of these candidate monitoring stations and case examples are provided in Appendix B. The following table (Table 3) lists the sampling stations which would be consolidated under these conditions.

Table 3 - Sample Stations to be Consolidated

Sampling Agency
OC Watersheds
HCA
SOCWA

Station	Location
DSB5 / ODB02	North Beach (Doheny)
SJC1 / <mark>C1</mark>	San Juan Creek
S-0 / ODB05	San Juan Creek Ocean Interface
DSB 4 / <mark>S-1</mark>	~1000 Feet South of Outfall (Doheny)
DSB 1 / <mark>S-7</mark>	~4000 Feet South of Outfall (Doheny)

Monitoring Location Sampling Frequency

A review of NPDES POTW and MS4 permits show that the frequency of shoreline bacteriological monitoring required by each agency is inconsistent and varies widely between monitoring locations and by sampling agencies. To establish and maintain a level of coastal monitoring that provides the appropriate balance between regulatory compliance and public health protection it was determined by the participating agencies that monitoring location sampling frequencies should be consistent and based on a public health approach.

In December 2009, the Monitoring and Reporting (M&R) Subcommittee of the Southern California Beach Water Quality Workgroup (BWQW) developed a set of Model Monitoring Matrices identifying three sampling protocols that would be used to protect public health at a series of different types of beaches (Appendix C). The matrices establish a minimum weekly sampling frequency at high, medium and low use beaches based on potential health risks associated with the beach location. The matrices are structured to provide the highest level of

public health protection by offering sampling protocols to local health agencies based on multiple agency participation and resource availability. To provide the highest level of public health protection with current agency participation and resource availability, the regional monitoring program would implement a modified "Preferred Monitoring Matrix" sampling protocol.

Although the Preferred Monitoring Matrix sampling protocol provides that no weekly samples are to be collected at some medium and low use beaches, the participating agencies for the regional monitoring program agree to establish and maintain a minimum sampling frequency of one bacteriological sample being collected 1x/week, year round at each of the proposed coastal sampling stations due to year round recreational water use. In addition, the minimum sampling frequency would be increased to 2x/week at each of the proposed coastal sampling stations considered to have an elevated public health risk and increased to 3x/week at each of the proposed coastal sampling stations considered to have a chronic public health risk. The M&R Subcommittee determined that beaches with sampling stations that exhibit a 5% or greater exceedance rate for any of the AB 411 single sample standards during the most recent 5-year AB 411 period would be considered to have an elevated public health risk and sampling stations that exhibit a 15% or greater exceedance rate for any of the AB 411 single sample standards during the most recent 5-year AB 411 period would be considered to have a chronic public health risk. A list of all AB 411 monitoring locations and their 5-year single sample exceedance rates are provided in Appendix A.

Using a modified Preferred Monitoring Matrix sampling protocol and the AB 411 single sample standards exceedance rates in Appendix A, the minimum sampling frequency would be increased from 1x/week to 2x/week at the monitoring locations listed in Table 4 and 3x/week at the monitoring locations listed in Table 5. All other monitoring locations would be sampled 1x/week.

Table 4 – Monitoring Locations to be Sampled 2x/Week

Sampling Agency
HCA
OCSD
SOCWA

Station	Location		
OSB02	1st Street		
9N	Newland Street		
6N	Magnolia Street		
<u>3N</u>	Brookhurst Street		
0	Santa Ana River Mouth		
OSL25	Monarch Beach		
S-2	Mid North Beach (Doheny)		
<mark>S-1</mark>	1000 Feet S. of Outfall (Doheny)		
S-3	2000 Feet S. of Outfall (Doheny)		
S-5	3000 Feet S. of Outfall (Doheny)		
<mark>S-9</mark>	5000 Feet S. of Outfall (Capistrano)		
S-11	7500 Feet S. of Outfall (Capistrano)		
S-13	10000 Feet S. of Outfall (Capistrano)		

Table 5 – Monitoring Locations to be Sampled 3x/Week

Station	Location
ODB02	North Beach (Doheny)
S-0	SJC / Ocean Interface (Doheny)
S-15	14000 Feet S. of Outfall (Poche)

Agency Collaboration and Integration

A collaborative and integrated regional monitoring program that meets the criteria listed above and has been endorsed by the four participating public agencies that conduct ocean water quality monitoring in Orange County. Each agency has agreed to share the costs and resources that would be required to collect and analyze samples at all the proposed NPDES POTW and MS4 regulatory compliance monitoring stations. In addition, the participating agencies have agreed to share costs and resources to maintain all individual and unique coastal monitoring stations that are used for AB 411 compliance purposes only.

By collaborating and integrating all ocean and bay coastal microbial monitoring being conducted by HCA, OCSD, SOCWA and OC Watersheds, it creates a functional coastal ocean water quality monitoring program that can satisfy regulatory compliance requirements and benefit public health. The planned agency partnership will result in a sustainable regional monitoring program that provides a more efficient and effective way to leverage limited monitoring resources and is critical for maintaining the current level of public health protection to recreational water users in Orange County. This draft proposal seeks to integrate NPDES POTW permit, MS4 permit and AB 411 shoreline monitoring to establish and maintain a level of coastal monitoring that provides an appropriate balance between regulatory compliance and public health protection which will be endorsed by the public, stakeholder groups and regulatory agencies.

Current and Proposed Sampling Locations

The current and proposed sampling stations, monitoring locations and sampling frequencies conducted by each agency are provided in following tables which are organized by geographical area and color-coded by sampling agency and sampling frequency.

North County Monitoring Stations (Seal Beach – Crystal Cove)

Current

Station / Agency CSGRM San Gabriel River @ Marina Dr. CSGR1 San Gabriel River @ 1st Street OSB02 1st Street OSB03 8th Street OSB04 OSB04 14th Street OSB04 OSB01 Sea Way OSUB1 Broadway BOLSA CHICA / HUNTINGTON / NEWPORT 39N Bolsa Chica Beach 33N Bolsa Chica Beach 27N Bluffs HB1 PCH & Goldenwest St HB2 PCH & 20 th St. HB3 PCH & 20 th St. HB4 PCH & 13 th St. HB5 PCH & 20 th St. HB5 PCH & 6 th St. 15N Jacks Snack Bar 12N Beach Blvd. 9N Newland Street 3N Brookhurst Street 0 Santa Ana River - North SAR-S Santa Ana River - South DNB31 Little Corona Beach BGC Buck Gully Creek CRYSTAL COVE ONB35 Pelican Point Creek CNBPP Pelican Point Creek CNBPP Pelican Point Middle Creek Under Coreek CNBPW Pelican Hill Waterfall ONB39 Crystal Cove - Pelican Point CNBPW Pelican Hill Waterfall ONB39 Crystal Cove - Pelican Point CNBPW Pelican Hill Waterfall ONB39 Crystal Cove - Pelican Point CNBPW Pelican Hill Waterfall ONB39 Crystal Cove - Los Trancos CNBCC Crystal Cove Creek CNBCU CREE CNBCU CRE	SEAL BEACH / SURFSIDE / SUNSET BEACH					
CSGRM CSGR1 San Gabriel River @ 1st Street OSB02 1st Street OSB03 8th Street OSB05 100 Yards South of Pier OSB04 14th Street OSB01 Sea Way OSUB1 Broadway BOLSA CHICA / HUNTINGTON / NEWPORT 39N Bolsa Chica Beach 33N Bolsa Chica Wetlands Channel 27N Bluffs HB1 PCH & Goldenwest St HB2 PCH & 22 nd St HB3 PCH & 20 th St 21N 17th Street HB4 PCH & 6 th St. 15N Jacks Snack Bar 12N Beach Blvd. 9N Newland Street 6N Magnolia Street 6N Magnolia Street 3N Brookhurst Street 0 SAR-N Santa Ana River - North SAR-S Santa Ana River - South 3S Orange Street 6S 52nd / 53rd Street 9S 38th Street 21S Balboa Pier 27S The Wedge 29S Corona Del Mar Beach ONB31 Little Corona Beach BGC Buck Gully Creek CNBPP Pelican Point Creek CNBPP Pelican Point Creek CNBPP Pelican Point Middle Creek WFC Pelican Hill Waterfall ONB39 Crystal Cove - Des Trancos CNBCC CNBMC Muddy Creek CNBCU Crystal Cove - Creek Upstream MDC Muddy Creek CNBMC CNB45 El Moro Creek El Moro Creek El Moro Creek CNBMC CNB45 El Moro Creek El Moro Creek CNBMC CNB45 El Moro Creek El Moro Creek El Moro Creek CNBMC CNB45 El Moro Creek						
CSGR1 OSB02 1st Street OSB03 8th Street OSB03 100 Yards South of Pier OSB04 14th Street OSB01 Sea Way OSUB1 Broadway BOLSA CHICA / HUNTINGTON / NEWPORT 39N BOISA Chica Reserve CBCW1 Bolsa Chica Wetlands Channel 27N Bluffs HB1 PCH & Goldenwest St HB2 PCH & 22 nd St. HB3 PCH & 20 th St 21N 17th Street HB4 PCH & 13 th St. HB5 PCH & 6 th St. 15N Jacks Snack Bar 12N Beach Blvd. 9N Newland Street 6N Magnolia Street 3N Brookhurst Street 0 Santa Ana River - North SAR-N Santa Ana River - South 3S Orange Street 6S 52nd / 53rd Street 21S Balboa Pier 27S The Wedge 29S Corona Del Mar Beach BGC CRYSTAL COVE ONB35 Pelican Point Creek CNBPP Pelican Point Creek CNBPP Pelican Point Middle Creek CNBPP Pelican Hill Waterfall ONB39 Crystal Cove - Pelican Point MDC CNBMC CNBMS El Moro Creek CNBMC CNBMS El Moro Creek CNBMS El Moro Creek						
OSB02 OSB03 Sth Street OSB05 OSB05 OSB04 OSB04 OSB01 Sea Way OSUB1 Broadway BOLSA CHICA / HUNTINGTON / NEWPORT 39N Bolsa Chica Beach 33N Bolsa Chica Beach 33N Bolsa Chica Wetlands Channel 27N Bluffs HB1 PCH & Goldenwest St HB2 PCH & 20 th St. HB3 PCH & 20 th St. 17th Street HB4 PCH & 13 th St. HB5 PCH & 20 th St. 15N Jacks Snack Bar 12N Beach Blvd. 9N Newland Street 6N Magnolia Street 3N Brookhurst Street 0 Santa Ana River - North SAR-S Santa Ana River - South 3S Orange Street 15S 15th / 16th Street 21S Balboa Pier 27S The Wedge 29S Corona Del Mar Beach ONB31 Little Corona Beach BGC CRYSTAL COVE ONB35 Pelican Point Creek CNBPP Pelican Point Creek CNBPP Pelican Point Creek CNBPP Pelican Point Middle Creek WFC Pelican Point Middle Creek CNBPW Pelican Point Creek CNBPW Pelican Point Middle Creek CNBPW Pelican Point Middle Creek CNBCU Crystal Cove - Los Trancos CNBCC Crystal Cove Creek Upstream MDC Muddy Creek CNBMC ONB43 BLMORO EI Moro Creek EI Moro Creek CNB45 EI Moro Creek						
OSB03						
OSB05 OSB04 OSB01 Sea Way OSUB1 Broadway BOLSA CHICA / HUNTINGTON / NEWPORT 39N Bolsa Chica Beach 33N Bolsa Chica Reserve CBCW1 Bolsa Chica Wetlands Channel 27N Bluffs HB1 PCH & Goldenwest St HB2 PCH & 22 nd St. HB3 PCH & 20 th St 21N 17th Street HB4 PCH & 13 th St. HB5 PCH & 6 th St. 15N Jacks Snack Bar 12N Beach Blvd. 9N Newland Street 6N Magnolia Street 0 Santa Ana River North SAR-N Santa Ana River - North SAR-S Santa Ana River - South 3S Orange Street 6S 52nd / 53rd Street 9S 38th Street 15S 15S 15th / 16th Street 21S Balboa Pier 27S The Wedge 29S Corona Del Mar Beach BGC Buck Gully Creek CRYSTAL COVE ONB35 Pelican Point Creek 39S Crystal Cove - Pelican Point CNBPM Pelican Hill Waterfall ONB39 Crystal Cove - Pelican Point CNBPM Pelican Hill Waterfall ONB39 Crystal Cove - Los Trancos CNBCC Crystal Cove Creek CNBCU CNB45 El Moro Creek						
OSB04 OSB01 Sea Way OSUB1 Broadway BOLSA CHICA / HUNTINGTON / NEWPORT 39N Bolsa Chica Beach 33N Bolsa Chica Reserve CBCW1 Bolsa Chica Wetlands Channel 27N Bluffs HB1 PCH & Goldenwest St HB2 PCH & 22nd St. HB3 PCH & 22nd St. HB4 PCH & 13th St. HB5 PCH & 6lm St. 15N Jacks Snack Bar 12N Beach Blvd. 9N Newland Street 6N Magnolia Street 3N Brookhurst Street 0 Santa Ana River Mouth SAR-N Santa Ana River - North SAR-S Santa Ana River - South 3S Orange Street 6S 52nd / 53rd Street 9S 38th Street 15S 15th / 16th Street 21S Balboa Pier 27S The Wedge 29S Corona Del Mar Beach ONB31 Little Corona Beach BGC Buck Gully Creek CRYSTAL COVE ONB35 Pelican Point Creek CNBPP Pelican Point Creek CNBPP Pelican Point Middle Creek WFC Pelican Hill Waterfall CNBPW Pelican Hill Waterfall ONB39 Crystal Cove - Pelican Point CNBPW Pelican Hill Waterfall ONB39 Crystal Cove - Los Trancos CNBCC Crystal Cove Creek CNBCU Crystal Cove Creek CNBCU Crystal Cove Creek CNBMC Muddy Creek CNBMC ONB45 El Moro Creek						
OSB01 Broadway BOLSA CHICA / HUNTINGTON / NEWPORT 39N Bolsa Chica Beach 33N Bolsa Chica Reserve CBCW1 Bolsa Chica Wetlands Channel 27N Bluffs HB1 PCH & Goldenwest St HB2 PCH & 22 nd St. HB3 PCH & 20 th St 21N 17th Street HB4 PCH & 13 th St. HB5 PCH & 6 th St. 15N Jacks Snack Bar 12N Beach Blvd. 9N Newland Street 6N Magnolia Street 3N Brookhurst Street 0 Santa Ana River Mouth SAR-N Santa Ana River - South 3S Orange Street 6S 52nd / 53rd Street 9S 38th Street 15S 15th / 16th Street 21S Balboa Pier 27S The Wedge 29S Corona Del Mar Beach ONB31 Little Corona Beach BGC Buck Gully Creek CRYSTAL COVE ONB35 Pelican Point Creek CNBPP Pelican Point Creek CNBPP Pelican Point Creek CNBPP Pelican Hill Waterfall CNBPW Pelican Hill Waterfall ONB39 Crystal Cove - Pelican Point CNBPW Pelican Hill Waterfall ONB39 Crystal Cove - Los Trancos CNBCC Crystal Cove Creek CNBCU Crystal Cove Creek CNBCU Crystal Cove Creek CNBMC Muddy Creek CNBMC Muddy Creek CNBMC Muddy Creek ONB45 El Moro Creek CNBMC ONB45 El Moro Creek						
BOLSA CHICA / HUNTINGTON / NEWPORT 39N Bolsa Chica Beach 33N Bolsa Chica Reserve CBCW1 Bolsa Chica Wetlands Channel 27N Bluffs HB1 PCH & Goldenwest St HB2 PCH & 22 nd St. HB3 PCH & 23 nd St. 21N 17th Street HB4 PCH & 13 th St. HB5 PCH & 6 th St. 15N Jacks Snack Bar 12N Beach Blvd. 9N Newland Street 6N Magnolia Street 3N Brookhurst Street 0 Santa Ana River Mouth SAR-N Santa Ana River - North SAR-S Santa Ana River - South 3S Orange Street 6S 52nd / 53rd Street 9S 38th Street 15S 15th / 16th Street 21S Balboa Pier 27S The Wedge 29S Corona Del Mar Beach ONB31 Little Corona Beach BGC Buck Gully Creek CRYSTAL COVE ONB35 Pelican Point Creek CNBPP Pelican Point Creek CNBPP Pelican Point Creek CNBPP Pelican Point Middle Creek WFC Pelican Hill Waterfall ONB39 Crystal Cove - Pelican Point CNBPW Pelican Point Middle Creek CNBCU Crystal Cove - Los Trancos CNBCC Crystal Cove - Los Trancos CNBCC Crystal Cove Creek Upstream MDC Muddy Creek CNBMC Muddy Creek CNBMC ONB43 Muddy Beach ELMORO El Moro Creek El Moro Creek CNBMC ONB43 Muddy Beach ELMORO El Moro Creek	OSB01					
BOLSA CHICA / HUNTINGTON / NEWPORT 39N Bolsa Chica Beach 33N Bolsa Chica Reserve CBCW1 Bolsa Chica Wetlands Channel 27N Bluffs HB1 PCH & Goldenwest St HB2 PCH & 22 nd St. HB3 PCH & 20 th St 21N 17th Street HB4 PCH & 6 th St. 15N Jacks Snack Bar 12N Beach Blvd. 9N Newland Street 6N Magnolia Street 3N Brookhurst Street 0 Santa Ana River Mouth SAR-N Santa Ana River - North SAR-S Santa Ana River - South 3S Orange Street 6S 52nd / 53rd Street 9S 38th Street 15S 15th / 16th Street 21S Balboa Pier 27S The Wedge 29S Corona Del Mar Beach ONB31 Little Corona Beach BGC Buck Gully Creek CRYSTAL COVE ONB35 Pelican Point Creek CNBPP Pelican Point Creek CNBPP Pelican Point Middle Creek WFC Pelican Point Middle Creek WFC Pelican Hill Waterfall CNBPW Pelican Hill Waterfall	OSUB1					
Bolsa Chica Reserve CBCW1 Bolsa Chica Wetlands Channel 27N Bluffs HB1 PCH & Goldenwest St HB2 PCH & 22 nd St. HB3 PCH & 20 th St 21N 17th Street HB4 PCH & 13 th St. HB5 PCH & 6 th St. 15N Jacks Snack Bar 12N Beach Blvd. 9N Newland Street 6N Magnolia Street 3N Brookhurst Street 0 Santa Ana River Mouth SAR-N Santa Ana River - North SAR-S Santa Ana River - South 3S Orange Street 6S 52nd / 53rd Street 21S Balboa Pier 27S The Wedge 29S Corona Del Mar Beach ONB31 Little Corona Beach BGC Buck Gully Creek CRYSTAL COVE ONB35 Pelican Point Creek CNBPP Pelican Point Creek WFC Pelican Point Middle Creek WFC Pelican Hill Waterfall CNBPW Pelican Hill Waterfall CNBPW Pelican Hill Waterfall CNBPW Pelican Hill Waterfall ONB39 Crystal Cove - Los Trancos CNBCC Crystal Cove Creek CNBCU Crystal Cove Creek CNBMC Muddy Creek CNBMC Muddy Creek CNBMC CNBMC CNBMC Muddy Creek CNBMC CNBMC CNBMC Muddy Creek CNBMC CNBMC CNBMC El Moro Creek	BOLSA CHICA /	HUNTINGTON / NEWPORT				
CBCW1 Bolsa Chica Wetlands Channel 27N Bluffs HB1 PCH & Goldenwest St PCH & 22 nd St. HB2 PCH & 20 th St 21N 17th Street HB4 PCH & 13 th St. HB5 PCH & 6 th St. 15N Jacks Snack Bar 12N Beach Blvd. 9N Newland Street 6N Magnolia Street 3N Brookhurst Street 0 Santa Ana River Mouth SAR-N Santa Ana River - North SAR-S Santa Ana River - South 3S Orange Street 6S 52nd / 53rd Street 3S 15th / 16th Street 21S Balboa Pier 27S The Wedge 29S Corona Del Mar Beach ONB31 Little Corona Beach BGC Buck Gully Creek CRYSTAL COVE ONB35 Pelican Point Creek CNBPP Pelican Point Creek CNBPP Pelican Point Creek UFC Pelican Hill Waterfall CNBPW Pelican Hill Waterfall CNBCC Crystal Cove - Los Trancos CNBCC Crystal Cove Creek CNBCU Crystal Cove Creek CNBCC CNBMC Muddy Creek CNBMC Muddy Creek CNBMC Muddy Creek CNBMC ONB43 Muddy Beach ELMORO El Moro Creek	39N					
27N Bluffs HB1 PCH & Goldenwest St HB2 PCH & 22 nd St. HB3 PCH & 20 th St 21N 17th Street HB4 PCH & 13 th St. HB5 PCH & 6 th St. 15N Jacks Snack Bar 12N Beach Blvd. 9N Newland Street 6N Magnolia Street 3N Brookhurst Street 0 Santa Ana River Mouth SAR-N Santa Ana River - North SAR-S Santa Ana River - South 3S Orange Street 6S 52nd / 53rd Street 9S 38th Street 15S 15th / 16th Street 21S Balboa Pier 27S The Wedge 29S Corona Del Mar Beach ONB31 Little Corona Beach BGC Buck Gully Creek CRYSTAL COVE ONB35 Pelican Point PPC Pelican Point Creek CNBPP Pelican Point Creek CNBPP Pelican Point Middle Creek WFC Pelican Hill Waterfall ONB39 Crystal Cove - Los Trancos CNBCC Crystal Cove Creek CNBCU Crystal Cove Creek Upstream MDC Muddy Creek CNBMC El Moro Creek CNBMC CINBMS El Moro Creek CNBMC Muddy Creek CNBMC Muddy Creek CNBMC Muddy Creek CNBMC CINBMS El Moro Creek CNBMC CNBMS El Moro Creek	33N	Bolsa Chica Reserve				
HB1 PCH & Goldenwest St HB2 PCH & 22 nd St. HB3 PCH & 20 ^{lh} St 21N 17th Street HB4 PCH & 13 th St. HB5 PCH & 6 th St. 15N Jacks Snack Bar 12N Beach Blvd. 9N Newland Street 6N Magnolia Street 3N Brookhurst Street 0 Santa Ana River Mouth SAR-N Santa Ana River - North SAR-S Santa Ana River - South 3S Orange Street 6S 52nd / 53rd Street 9S 38th Street 15S 15th / 16th Street 21S Balboa Pier 27S The Wedge 29S Corona Del Mar Beach ONB31 Little Corona Beach BGC Buck Gully Creek CRYSTAL COVE ONB35 Pelican Point Creek CNBPP Pelican Point Creek CNBPP Pelican Point Creek CNBPP Pelican Hill Waterfall CNBPW Pelican Hill Waterfall CNBPW Pelican Hill Waterfall CNBPW Pelican Hill Waterfall ONB39 Crystal Cove - Los Trancos CNBCC Crystal Cove Creek Upstream MDC Muddy Creek CNBMC El Moro Creek El Moro Creek	CBCW1	Bolsa Chica Wetlands Channel				
HB2 PCH & 22 nd St. HB3 PCH & 20 ^{lh} St 21N 17th Street HB4 PCH & 13 ^{lh} St. HB5 PCH & 6 th St. 15N Jacks Snack Bar 12N Beach Blvd. 9N Newland Street 6N Magnolia Street 3N Brookhurst Street 0 Santa Ana River Mouth SAR-N Santa Ana River - North SAR-S Santa Ana River - South 3S Orange Street 6S 52nd / 53rd Street 9S 38th Street 15S 15th / 16th Street 21S Balboa Pier 27S The Wedge 29S Corona Del Mar Beach ONB31 Little Corona Beach BGC Buck Gully Creek CRYSTAL COVE ONB35 Pelican Point Creek CNBPP Pelican Point Creek CNBPP Pelican Point Middle Creek WFC Pelican Hill Waterfall CNBPW Pelican Hill Waterfall ONB39 Crystal Cove - Los Trancos CNBCC Crystal Cove Creek CNBCU Crystal Cove Creek CNBMC Muddy Creek CNBMC El Moro Creek CNBMC Muddy Creek CNBMC Muddy Creek CNBMC Muddy Creek CNBMC El Moro Creek CNBMC CREEN El Moro Creek CNBM5 El Moro Creek CNBM6 El Moro Creek	27N					
HB2 PCH & 22 nd St. HB3 PCH & 20 ^{lh} St 21N 17th Street HB4 PCH & 13 ^{lh} St. HB5 PCH & 6 th St. 15N Jacks Snack Bar 12N Beach Blvd. 9N Newland Street 6N Magnolia Street 3N Brookhurst Street 0 Santa Ana River Mouth SAR-N Santa Ana River - North SAR-S Santa Ana River - South 3S Orange Street 6S 52nd / 53rd Street 9S 38th Street 15S 15th / 16th Street 21S Balboa Pier 27S The Wedge 29S Corona Del Mar Beach ONB31 Little Corona Beach BGC Buck Gully Creek CRYSTAL COVE ONB35 Pelican Point Creek CNBPP Pelican Point Creek CNBPP Pelican Point Middle Creek WFC Pelican Hill Waterfall CNBPW Pelican Hill Waterfall ONB39 Crystal Cove - Los Trancos CNBCC Crystal Cove Creek CNBCU Crystal Cove Creek CNBMC Muddy Creek CNBMC El Moro Creek CNBMC Muddy Creek CNBMC Muddy Creek CNBMC Muddy Creek CNBMC El Moro Creek CNBMC CREEN El Moro Creek CNBM5 El Moro Creek CNBM6 El Moro Creek	HB1	PCH & Goldenwest St				
21N 17th Street HB4 PCH & 13 th St. HB5 PCH & 6 th St. 15N Jacks Snack Bar 12N Beach Blvd. 9N Newland Street 6N Magnolia Street 3N Brookhurst Street 0 Santa Ana River Mouth SAR-N Santa Ana River - North SAR-S Santa Ana River - South 3S Orange Street 6S 52nd / 53rd Street 9S 38th Street 15S 15th / 16th Street 21S Balboa Pier 27S The Wedge 29S Corona Del Mar Beach ONB31 Little Corona Beach BGC Buck Gully Creek CRYSTAL COVE ONB35 Pelican Point PPC Pelican Point Creek CNBPP Pelican Point Creek CNBPP Pelican Point Creek CNBPP Pelican Point Middle Creek WFC Pelican Hill Waterfall CNBPM Pelican Hill Waterfall ONB39 Crystal Cove - Los Trancos CNBCC Crystal Cove Creek CNBCU Crystal Cove Creek CNBMC Muddy Creek ONB43 Muddy Beach ELMORO El Moro Creek	HB2	PCH & 22 nd St.				
HB4 PCH & 13 th St. HB5 PCH & 6 th St. 15N Jacks Snack Bar 12N Beach Blvd. 9N Newland Street 6N Magnolia Street 3N Brookhurst Street 0 Santa Ana River Mouth SAR-N Santa Ana River - North SAR-S Santa Ana River - South 3S Orange Street 6S 52nd / 53rd Street 9S 38th Street 15S 15th / 16th Street 21S Balboa Pier 27S The Wedge 29S Corona Del Mar Beach ONB31 Little Corona Beach BGC Buck Gully Creek CRYSTAL COVE ONB35 Pelican Point Creek CNBPP Pelican Point Creek CNBPP Pelican Point Creek CNBPP Pelican Point Middle Creek WFC Pelican Hill Waterfall CNBPW Pelican Hill Waterfall ONB39 Crystal Cove - Los Trancos CNBCC Crystal Cove Creek CNBCU CRYSTAL COVE BELMORO CREEK CNBCU CRYSTAL COVE CNBCU CRYSTAL COVE CNBCU CRYSTAL COV	HB3	PCH & 20 th St				
HB5 PCH & 6 th St. 15N Jacks Snack Bar 12N Beach Blvd. 9N Newland Street 6N Magnolia Street 3N Brookhurst Street 0 Santa Ana River Mouth SAR-N Santa Ana River - North SAR-S Santa Ana River - South 3S Orange Street 6S 52nd / 53rd Street 9S 38th Street 15S 15th / 16th Street 21S Balboa Pier 27S The Wedge 29S Corona Del Mar Beach ONB31 Little Corona Beach BGC Buck Gully Creek CRYSTAL COVE ONB35 Pelican Point Creek CNBPP Pelican Point Creek CNBPP Pelican Point Middle Creek WFC Pelican Point Middle Creek WFC Pelican Hill Waterfall CNBPW Pelican Hill Waterfall CNBPW Pelican Hill Waterfall ONB39 Crystal Cove - Los Trancos CNBCC Crystal Cove Creek Upstream MDC Muddy Creek CNBMC El Moro Creek CNBM5 El Moro Creek	21N					
15N Jacks Snack Bar 12N Beach Blvd. 9N Newland Street 6N Magnolia Street 3N Brookhurst Street 0 Santa Ana River Mouth SAR-N Santa Ana River - North SAR-S Santa Ana River - South 3S Orange Street 6S 52nd / 53rd Street 9S 38th Street 15S 15th / 16th Street 21S Balboa Pier 27S The Wedge 29S Corona Del Mar Beach ONB31 Little Corona Beach BGC Buck Gully Creek CRYSTAL COVE ONB35 Pelican Point PPC Pelican Point Creek CNBPP Pelican Point Creek CNBPP Pelican Point Middle Creek WFC Pelican Hill Waterfall CNBPW Pelican Hill Waterfall CNBCC Crystal Cove - Los Trancos CNBCC Crystal Cove Creek CNBCU CRYSTAL COVE CNBCU	HB4					
15N Jacks Snack Bar 12N Beach Blvd. 9N Newland Street 6N Magnolia Street 3N Brookhurst Street 0 Santa Ana River Mouth SAR-N Santa Ana River - North SAR-S Santa Ana River - South 3S Orange Street 6S 52nd / 53rd Street 9S 38th Street 15S 15th / 16th Street 21S Balboa Pier 27S The Wedge 29S Corona Del Mar Beach ONB31 Little Corona Beach BGC Buck Gully Creek CRYSTAL COVE ONB35 Pelican Point PPC Pelican Point Creek CNBPP Pelican Point Creek CNBPP Pelican Point Middle Creek WFC Pelican Hill Waterfall CNBPW Pelican Hill Waterfall CNBCC Crystal Cove - Los Trancos CNBCC Crystal Cove Creek CNBCU CRYSTAL COVE CNBCU	HB5	PCH & 6 th St.				
9N Newland Street 6N Magnolia Street 3N Brookhurst Street 0 Santa Ana River Mouth SAR-N Santa Ana River - North SAR-S Santa Ana River - South 3S Orange Street 6S 52nd / 53rd Street 9S 38th Street 15S 15th / 16th Street 21S Balboa Pier 27S The Wedge 29S Corona Del Mar Beach ONB31 Little Corona Beach BGC Buck Gully Creek CRYSTAL COVE ONB35 Pelican Point Creek CNBPP Pelican Point Creek CNBPP Pelican Point Middle Creek WFC Pelican Hill Waterfall CNBPW Pelican Hill Waterfall ONB39 Crystal Cove - Los Trancos CNBCC Crystal Cove Creek CNBCU Crystal Cove Creek CNBMC Muddy Creek CNBMC El Moro Creek CNBMC El Moro Creek CNBMC El Moro Creek CNBMC El Moro Creek	15N					
9N Magnolia Street 6N Magnolia Street 3N Brookhurst Street 0 Santa Ana River Mouth SAR-N Santa Ana River - North SAR-S Santa Ana River - South 3S Orange Street 6S 52nd / 53rd Street 9S 38th Street 15S 15th / 16th Street 21S Balboa Pier 27S The Wedge 29S Corona Del Mar Beach ONB31 Little Corona Beach BGC Buck Gully Creek CRYSTAL COVE ONB35 Pelican Point PPC Pelican Point Creek CNBPP Pelican Point Creek CNBPP Pelican Point Middle Creek WFC Pelican Hill Waterfall CNBPW Pelican Hill Waterfall CNBPW Pelican Hill Waterfall ONB39 Crystal Cove - Los Trancos CNBCC Crystal Cove Creek CNBCU Crystal Cove Creek CNBMC Muddy Creek CNBMC El Moro Creek CNBMC El Moro Creek CNBMS El Moro Creek	12N	Beach Blvd.				
6N Magnolia Street 3N Brookhurst Street 0 Santa Ana River Mouth SAR-N Santa Ana River - North SAR-S Santa Ana River - South 3S Orange Street 6S 52nd / 53rd Street 9S 38th Street 15S 15th / 16th Street 21S Balboa Pier 27S The Wedge 29S Corona Del Mar Beach ONB31 Little Corona Beach BGC Buck Gully Creek CRYSTAL COVE ONB35 Pelican Point PPC Pelican Point Creek CNBPP Pelican Point Creek CNBPP Pelican Point Middle Creek WFC Pelican Hill Waterfall CNBPM Pelican Hill Waterfall CNBPW Pelican Hill Waterfall ONB39 Crystal Cove - Los Trancos CNBCC Crystal Cove Creek CNBCU Muddy Creek CNBMC Muddy Creek ONB43 Muddy Beach ELMORO El Moro Creek El Moro Creek	9N					
3N Brookhurst Street 0 Santa Ana River Mouth SAR-N Santa Ana River - North SAR-S Santa Ana River - South 3S Orange Street 6S 52nd / 53rd Street 9S 38th Street 15S 15th / 16th Street 21S Balboa Pier 27S The Wedge 29S Corona Del Mar Beach ONB31 Little Corona Beach BGC Buck Gully Creek CRYSTAL COVE ONB35 Pelican Point PPC Pelican Point Creek CNBPP Pelican Point Creek 39S Crystal Cove - Pelican Point CNBPM Pelican Hill Waterfall CNBPM Pelican Hill Waterfall ONB39 Crystal Cove - Los Trancos CNBCC Crystal Cove Creek CNBCU Crystal Cove Creek CNBMC Muddy Creek CNBMC Muddy Creek ONB43 Muddy Beach ELMORO El Moro Creek CNB45 El Moro Creek	6N					
SAR-N Santa Ana River - North SAR-S Santa Ana River - South 3S Orange Street 6S 52nd / 53rd Street 9S 38th Street 15S 15th / 16th Street 21S Balboa Pier 27S The Wedge 29S Corona Del Mar Beach ONB31 Little Corona Beach BGC Buck Gully Creek CRYSTAL COVE ONB35 Pelican Point PPC Pelican Point Creek CNBPP Pelican Point Creek CNBPP Pelican Point Middle Creek WFC Pelican Hill Waterfall CNBPW Pelican Hill Waterfall ONB39 Crystal Cove - Los Trancos CNBCC Crystal Cove Creek Under Hill Waterfall ONB39 Crystal Cove Creek CNBCU CNBCC CN	3N	Brookhurst Street				
SAR-N SAR-S Santa Ana River - South 3S Orange Street 6S 52nd / 53rd Street 9S 38th Street 15S 15th / 16th Street 21S Balboa Pier 27S The Wedge 29S Corona Del Mar Beach ONB31 Little Corona Beach BGC Buck Gully Creek CRYSTAL COVE ONB35 Pelican Point PPC Pelican Point Creek CNBPP Pelican Point Creek 39S Crystal Cove - Pelican Point CNBPM Pelican Point Middle Creek WFC Pelican Hill Waterfall CNBPW Pelican Hill Waterfall ONB39 Crystal Cove - Los Trancos CNBCC Crystal Cove Creek CNBCU Crystal Cove Creek CNBMC Muddy Creek CNBMC Muddy Creek ONB43 Muddy Beach ELMORO El Moro Creek El Moro Creek El Moro Creek El Moro Creek	0					
SAR-S Santa Ana River - South Orange Street SS S2nd / 53rd Street 9S 38th Street 15S 15th / 16th Street 21S Balboa Pier 27S The Wedge 29S Corona Del Mar Beach ONB31 Little Corona Beach BGC Buck Gully Creek CRYSTAL COVE ONB35 Pelican Point PPC Pelican Point Creek CNBPP Pelican Point Creek 39S Crystal Cove - Pelican Point CNBPM Pelican Point Middle Creek WFC Pelican Hill Waterfall ONB39 Crystal Cove - Los Trancos CNBCC Crystal Cove Creek CNBCU CNBMC Muddy Creek CNBMC ONB43 Muddy Beach ELMORO El Moro Creek CNB45 El Moro Creek						
3S Orange Street 6S 52nd / 53rd Street 9S 38th Street 15S 15th / 16th Street 21S Balboa Pier 27S The Wedge 29S Corona Del Mar Beach ONB31 Little Corona Beach BGC Buck Gully Creek CRYSTAL COVE ONB35 Pelican Point PPC Pelican Point Creek CNBPP Pelican Point Creek 39S Crystal Cove - Pelican Point CNBPM Pelican Point Middle Creek WFC Pelican Hill Waterfall CNBPW Pelican Hill Waterfall ONB39 Crystal Cove - Los Trancos CNBCC Crystal Cove Creek CNBCU Crystal Cove Creek						
6S 52nd / 53rd Street 9S 38th Street 15S 15th / 16th Street 21S Balboa Pier 27S The Wedge 29S Corona Del Mar Beach ONB31 Little Corona Beach BGC Buck Gully Creek CRYSTAL COVE ONB35 Pelican Point PPC Pelican Point Creek CNBPP Pelican Point Creek CNBPP Pelican Point Middle Creek WFC Pelican Hill Waterfall CNBPW Pelican Hill Waterfall ONB39 Crystal Cove - Los Trancos CNBCC Crystal Cove Creek CNBCU CRYSTAL COVE CNBCU C		Orange Street				
9S 38th Street 15S 15th / 16th Street 21S Balboa Pier 27S The Wedge 29S Corona Del Mar Beach ONB31 Little Corona Beach BGC Buck Gully Creek CRYSTAL COVE ONB35 Pelican Point PPC Pelican Point Creek CNBPP Pelican Point Creek CNBPP Pelican Point Middle Creek WFC Pelican Hill Waterfall CNBPW Pelican Hill Waterfall ONB39 Crystal Cove - Los Trancos CNBCC Crystal Cove Creek CNBCU CRYSTAL COVE CRE						
15S	9S					
27S	15S	15th / 16th Street				
Corona Del Mar Beach ONB31 Little Corona Beach BGC Buck Gully Creek CRYSTAL COVE ONB35 Pelican Point PPC Pelican Point Creek CNBPP Pelican Point Creek 39S Crystal Cove - Pelican Point CNBPM Pelican Point Middle Creek WFC Pelican Hill Waterfall CNBPW Pelican Hill Waterfall ONB39 Crystal Cove - Los Trancos CNBCC Crystal Cove Creek CNBCU CNB	21S					
ONB31 BGC Buck Gully Creek CRYSTAL COVE ONB35 Pelican Point PPC Pelican Point Creek CNBPP Pelican Point Creek 39S Crystal Cove - Pelican Point CNBPM Pelican Point Middle Creek WFC Pelican Hill Waterfall CNBPW Pelican Hill Waterfall ONB39 Crystal Cove - Los Trancos CNBCC Crystal Cove Creek CNBCU Crystal Cove Creek CNBCU Crystal Cove Creek CNBCU Crystal Cove Creek CNBCU CNBMC Muddy Creek ONB43 Muddy Beach ELMORO El Moro Creek CNB45 El Moro Creek	27S					
ONB31 BGC Buck Gully Creek CRYSTAL COVE ONB35 Pelican Point PPC Pelican Point Creek CNBPP Pelican Point Creek 39S Crystal Cove - Pelican Point CNBPM Pelican Point Middle Creek WFC Pelican Hill Waterfall CNBPW Pelican Hill Waterfall ONB39 Crystal Cove - Los Trancos CNBCC Crystal Cove Creek CNBCU Crystal Cove Creek CNBCU Crystal Cove Creek CNBCU Crystal Cove Creek CNBCU CNBMC Muddy Creek ONB43 Muddy Beach ELMORO El Moro Creek CNB45 El Moro Creek	29S	Corona Del Mar Beach				
CRYSTAL COVE ONB35 Pelican Point PPC Pelican Point Creek CNBPP Pelican Point Creek 39S Crystal Cove - Pelican Point CNBPM Pelican Point Middle Creek WFC Pelican Hill Waterfall CNBPW Pelican Hill Waterfall ONB39 Crystal Cove - Los Trancos CNBCC Crystal Cove Creek CNBCU Crystal Cove Creek Upstream MDC Muddy Creek CNBMC Muddy Creek ONB43 Muddy Beach ELMORO El Moro Creek CNB45 El Moro Creek	ONB31	Little Corona Beach				
ONB35 Pelican Point PPC Pelican Point Creek CNBPP Pelican Point Creek 39S Crystal Cove - Pelican Point CNBPM Pelican Point Middle Creek WFC Pelican Hill Waterfall CNBPW Pelican Hill Waterfall ONB39 Crystal Cove - Los Trancos CNBCC Crystal Cove Creek CNBCU Crystal Cove Creek CNBCU Crystal Cove Creek Upstream MDC Muddy Creek CNBMC Muddy Creek ONB43 Muddy Beach ELMORO El Moro Creek CNB45 El Moro Creek						
PPC CNBPP Pelican Point Creek 39S Crystal Cove - Pelican Point CNBPM Pelican Point Middle Creek WFC Pelican Hill Waterfall CNBPW Pelican Hill Waterfall ONB39 Crystal Cove - Los Trancos CNBCC Crystal Cove Creek CNBCU Crystal Cove Creek CNBCU Crystal Cove Creek Upstream MDC Muddy Creek CNBMC Muddy Creek ONB43 Muddy Beach ELMORO El Moro Creek CNB45 El Moro Creek	CR					
CNBPP Pelican Point Creek 39S Crystal Cove - Pelican Point CNBPM Pelican Point Middle Creek WFC Pelican Hill Waterfall CNBPW Pelican Hill Waterfall ONB39 Crystal Cove - Los Trancos CNBCC Crystal Cove Creek CNBCU Crystal Cove Creek Upstream MDC Muddy Creek CNBMC Muddy Creek ONB43 Muddy Beach ELMORO El Moro Creek CNB45 El Moro Creek						
39S Crystal Cove - Pelican Point CNBPM Pelican Point Middle Creek WFC Pelican Hill Waterfall CNBPW Pelican Hill Waterfall ONB39 Crystal Cove - Los Trancos CNBCC Crystal Cove Creek CNBCU Crystal Cove Creek Upstream MDC Muddy Creek CNBMC Muddy Creek ONB43 Muddy Beach ELMORO EI Moro Creek CNB45 EI Moro Creek						
CNBPM Pelican Point Middle Creek WFC Pelican Hill Waterfall CNBPW Pelican Hill Waterfall ONB39 Crystal Cove – Los Trancos CNBCC Crystal Cove Creek CNBCU Crystal Cove Creek Upstream MDC Muddy Creek CNBMC Muddy Creek ONB43 Muddy Beach ELMORO El Moro Creek CNB45 El Moro Creek						
WFC CNBPW Pelican Hill Waterfall ONB39 Crystal Cove – Los Trancos CNBCC Crystal Cove Creek CNBCU Crystal Cove Creek Upstream MDC Muddy Creek CNBMC Muddy Creek ONB43 Muddy Beach ELMORO El Moro Creek CNB45 El Moro Creek						
CNBPW ONB39 Crystal Cove – Los Trancos CNBCC Crystal Cove Creek CNBCU Crystal Cove Creek Upstream MDC Muddy Creek CNBMC Muddy Creek ONB43 Muddy Beach ELMORO EI Moro Creek CNB45 EI Moro Creek						
ONB39 Crystal Cove – Los Trancos CNBCC Crystal Cove Creek CNBCU Crystal Cove Creek Upstream MDC Muddy Creek CNBMC Muddy Creek ONB43 Muddy Beach ELMORO EI Moro Creek CNB45 EI Moro Creek						
CNBCC Crystal Cove Creek CNBCU Crystal Cove Creek Upstream MDC Muddy Creek CNBMC Muddy Creek ONB43 Muddy Beach ELMORO EI Moro Creek CNB45 EI Moro Creek						
CNBCU Crystal Cove Creek Upstream MDC Muddy Creek CNBMC Muddy Creek ONB43 Muddy Beach ELMORO EI Moro Creek CNB45 EI Moro Creek						
MDC Muddy Creek CNBMC Muddy Creek ONB43 Muddy Beach ELMORO EI Moro Creek CNB45 EI Moro Creek						
CNBMC Muddy Creek ONB43 Muddy Beach ELMORO El Moro Creek CNB45 El Moro Creek						
ONB43 Muddy Beach ELMORO El Moro Creek CNB45 El Moro Creek						
ELMORO El Moro Creek CNB45 El Moro Creek						
CNB45 El Moro Creek						
ONB45 FI Moro Beach	CNB45	El Moro Creek				
	ONB45	El Moro Beach				
CNBEU El Moro Upstream	CNBEU	El Moro Upstream				

SEAL BEACH / SURFSIDE / SUNSET BEACH					
Station / Agency	Location / Frequency				
OSB02	1st Street				
OSB03	8th Street				
OSB05	100 Yards South of Pier				
OSB04	14th Street				
OSB04	Sea Way				
OSUB1	Broadway				
	HUNTINGTON / NEWPORT				
39N	Bolsa Chica Beach				
33N	Bolsa Chica Reserve				
27N	Bluffs				
HB1	PCH & Goldenwest St				
	DCLL 8 22 nd C4				
HB2 HB3	PCH & 22 nd St.				
	PCH & 20 th St				
21N	17th Street PCH & 13 th St.				
HB4	PCH & 13° St.				
HB5	PCH & 6 th St.				
15N	Jacks Snack Bar				
12N	Beach Blvd.				
<u>9N</u>	Newland Street				
<u>6N</u>	Magnolia Street				
3N	Brookhurst Street				
0	Santa Ana River Mouth				
SAR-N	Santa Ana River - North				
SAR-S	Santa Ana River - South				
3S	Orange Street				
6S	52nd / 53rd Street				
9 <mark>98</mark>	38th Street				
15S	15th / 16th Street				
21S	Balboa Pier				
27S	The Wedge				
29S	Corona Del Mar Beach				
BGC	Little Corona Beach /				
	Buck Gully Creek				
	YSTAL COVE				
PPC	Pelican Point Beach /				
	Pelican Point Creek				
<mark>39S</mark>	Crystal Cove - Pelican Point				
WFC	Pelican Hill Waterfall				
ONB39	Crystal Cove – Los Trancos				
MDC	Muddy Creek Beach /				
	Muddy Creek				
ELMORO	El Moro Beach /				
	El Moro Creek				

Sampling
Agency

OCSD

HCA

OC Watersheds

Sam	piing	req	uenc	y

1 bacteriological sample - 1x / week

1 bacteriological sample - 2x / week

1 bacteriological sample - 5x / week

If creek / storm drain flowing to ocean:

3 bacteriological samples – 1x /week, also temperature reading and flow rate estimation. If creek / storm drain <u>not</u> flowing to ocean:

1 bacteriological sample - 1x / week

South County Monitoring Stations (Laguna Beach – Dana Point)

Current

LAGUNA BEACH				
Station / Agency	Location / Frequency			
EMRLD	Emerald Bay Drain			
CLBEB	Emerald Bay Drain			
OLB10	Emerald Bay Beach			
OLB05	Crescent Bay Beach			
HEISLR	Cliff Drive			
OLB00	Laguna Main Beach			
MAINBC	Broadway Creek			
CLBBC	Broadway Creek			
VICTRA	Hotel Laguna			
<mark>S16</mark>	Hotel Laguna			
CLEO	Cleo St.			
BLUBRD	Bluebird Canyon			
<mark>S15</mark>	Bluebird Canyon			
PEARL	Pearl Street			
DUMOND	Victoria Beach			
<mark>S14</mark>	Victoria Beach			
BLULGN	Blue Lagoon			
<mark>S13</mark>	Blue Lagoon			
<mark>S12</mark>	Goff Island Beach			
<mark>S11</mark>	Treasure Island Beach			
<mark>S10</mark>	Aliso Beach - North			
ACM1	Aliso Creek			
<mark>S9</mark>	Aliso Beach – Middle			
S8	Aliso Beach - South			
S7	Camel Point			
WEST	West St.			
<mark>S6</mark>	Table Rock			
<mark>S5</mark>	Laguna Lido			
<mark>S4</mark>	9th Street / 1000 Steps Beach			
S3	Three Arch Bay			
	DANA POINT			
OSL25	Monarch Beach			
SCM1	Salt Creek			
CSLSC CSLSC	Salt Creek			
<mark>S2</mark>	Salt Creek Beach			
S1	Dana Strands			
<mark>S-6</mark>	Ocean Institute Beach			
<mark>S-4</mark>	Dana Point Harbor Entrance			

Proposed

LAGUNA BEACH					
Station / Agency	Location / Frequency				
EMRLD	Emerald Bay Drain / Emerald Beach				
OLB05	Crescent Bay Beach				
HEISLR	Cliff Drive				
MAINBC	Broadway Creek / Laguna Main Beach				
VICTRA	Hotel Laguna / S16				
CLEO	Cleo St.				
BLUBRD	Bluebird Canyon / S15				
PEARL	Pearl Street				
DUMOND	Victoria Beach / S14				
BLULGN BLULGN	Blue Lagoon / S13				
S12	Goff Island Beach				
S11	Treasure Island Beach				
S10	Aliso Beach - North				
ACM1	Aliso Creek				
<mark>S9</mark>	Aliso Beach - Middle				
S8 S8	Aliso Beach - South				
<mark>\$7</mark>	Camel Point				
WEST	West St.				
<mark>S6</mark>	Table Rock				
<mark>S5</mark>	Laguna Lido				
<mark>S4</mark>	9th Street / 1000 Steps Beach				
S3	Three Arch Bay				
	DANA POINT				
OSL25	Monarch Beach				
SCM1	Salt Creek				
S2	Salt Creek Beach				
S1	Dana Strands				
S-6	Ocean Institute Beach				
S-4	Dana Point Harbor Entrance				

Sampling Agency HCA OC Watersheds SOCWA

Sampling Frequency
1 bacteriological sample - 1x /
1 bacteriological sample - 2x /
If creek / storm drain flowing to
3 bacteriological samples – 1x /we

1 bacteriological sample - 2x / week

If creek / storm drain flowing to ocean:
3 bacteriological samples - 1x /week, also
temperature reading and flow rate estimation.
If creek / storm drain <u>not</u> flowing to ocean:
1 bacteriological sample - 1x / week

May 1 - October 31:

- 1 bacteriological sample 2x / week
 November 1 April 30:
- 1 bacteriological sample 1x / week

- 1x / week

South County Monitoring Stations (Doheny State Beach – San Clemente)

Current

DOHENY STATE BEACH					
Station / Agency Location / Frequency					
CDBNC	North Beach Creek				
DSB5	North Beach Creek				
ODB02	North Beach - Doheny				
<mark>S-2</mark>	Mid North Beach				
<mark>S-0</mark>	San Juan Creek / Ocean Interface				
SJC1	San Juan Creek				
C-1	San Juan Creek Mouth				
C-2	San Juan Creek - North				
ODB05	Doheny 250' S. SJC				
<mark>S-1</mark>	1000 Feet South of Outfall				
DSB 4	~1000 Feet South of Outfall				
S-3	2000 Feet South of Outfall				
<mark>S-5</mark>	3000 Feet South of Outfall				
<mark>S-7</mark>	4000 Feet South of Outfall				
DSB 1	~4000 Feet South of Outfall				
С	APISTRANO BEACH				
<mark>S-9</mark>	5000 Feet South of Outfall				
CSBMP1	~4500 Feet South of Outfall				
CSBBR1	~5500 Feet South of Outfall				
<mark>S-11</mark>	7500 Feet South of Outfall				
S-13	10000 Feet South of Outfall				
	SAN CLEMENTE				
<mark>S-15</mark>	14000 Feet South of Outfall				
POCHE	Poche Creek				
SCCS52	Capistrano Shores				
SCCS17	Capistrano Shores				
PICO	Pico Drain				
<mark>S-17</mark>	20000 Feet South of Outfall				
MARIPO	Mariposa				
LINDAL	Linda Lane				
<mark>S-19</mark>	450 Feet North of Pier				
PIER	San Clemente Pier				
OSC01	T Street Bridge				
TRFCYN	Trafalgar Canyon				
LADERA	Ladera				
RIVERA	Riveria				
<mark>S-21</mark>	Avenida Calafia				
S-23	Las Palmeras				

Proposed

DOHENY STATE BEACH					
Station / Agency	Location / Frequency				
ODB02	North Beach				
DSB5	North Beach Creek				
<mark>S-2</mark>	Mid North Beach				
SJC1	San Juan Creek / C1				
S-0	SJ Creek Ocean Interface / ODB05				
C-2	San Juan Creek - North				
<mark>S-1</mark>	1000 Feet South of Outfall				
DSB 4	~1000 Feet South of Outfall				
S-3	2000 Feet South of Outfall				
<mark>S-5</mark>	3000 Feet South of Outfall				
DSB 1	~4000 Feet South of Outfall / S-7				
CA	PISTRANO BEACH				
CSBMP1	~4500 Feet South of Outfall				
S-9	5000 Feet South of Outfall				
CSBBR1	~5500 Feet South of Outfall				
S-11	7500 Feet South of Outfall				
S-13	10000 Feet South of Outfall				
	SAN CLEMENTE				
<mark>S-15</mark>	14000 Feet South of Outfall				
POCHE	Poche Creek				
SCCS52	Capistrano Shores				
SCCS17	Capistrano Shores				
PICO	Pico Drain				
S-17	20000 Feet South of Outfall				
MARIPO	Mariposa				
LINDAL	Linda Lane				
PIER	San Clemente Pier				
S-19	450 Feet North of Pier				
TRFCYN	Trafalgar Canyon / OSC01				
LADERA	Ladera				
RIVERA	Riveria				
<mark>S-21</mark>	Avenida Calafia				
<mark>S-23</mark>	Las Palmeras				

Sampling
Agency
HCA
OC Watersheds
SOCWA

Sampling Frequency

- 1 bacteriological sample 1x / week
- 1 bacteriological sample 2x / week
- If creek / storm drain flowing to ocean:
- 3 bacteriological samples 1x /week, also temperature reading and flow rate estimation.
- If creek / storm drain <u>not</u> flowing to ocean:
 - 1 bacteriological sample 1x / week

May 1 - October 31:

- 1 bacteriological sample 2x / week
 November 1 April 30:
- 1 bacteriological sample 1x / week

Appendix A

County of Orange Health Care Agency/Environmental Health AB 411 Period - Dry Weather Single Sample Standard Exceedance Rate for Total Coliform, Fecal Coliform and Enterococcus 2005 - 2009

		%			%			%	
Station	Monitoring Location	Exceeds	Station	Monitoring Location	Exceeds	Station	Monitoring Location	Exceeds	
Seal Beach / Surfside / Sunset Beach				Laguna Beach			Capistrano Beach		
OSB02	1st Street	8.6%	OLB10	Emerald Bay	1.4%	S-9	5000 Feet S. of Outfall	5.0%	
OSB03	8th Street	2.8%	OLB05	Crescent Bay Beach	0.0%	S-11	7500 Feet S. of Outfall .	5.0%	
OSB05	100 Yards South of Pier	2.8%	OLB00	Laguna Main Beach	0.0%	S-13	10000 Feet S. of Outfall	5.4%	
OSB04	14th Street	0.7%	S16	Hotel Laguna	0.7%	San Cleme			
OSB01	Sea Way	0.0%	S15	Bluebird Canyon	1.7%	S-15	14000 Feet S. of Outfall	37.7%	
OSUB1	Broadway	0.0%	S14	Victoria Beach	1.4%	S-17	20000 Feet S. of Outfall	3.2%	
Bolsa Ch	ica State Beach		S13	Blue Lagoon	0.7%	S-19	450 Feet North of Pier	2.6%	
39N	Parking Area #20	0.4%	S12	Goff Island Beach	1.4%	OSC01	Trafalgar "T" Street	0.7%	
33N	Parking Area #14	1.8%	S11	Treasure Island Beach	0.0%	S-21	Avenida Califia	1.1%	
Huntingto	on City & State Beach		S10	Aliso Beach - North	0.7%	S-23	Las Palmeras	0.7%	
27N	Bluffs	1.6%	S9	Aliso Beach - Middle	3.0%				
21N	17th Street	0.1%	S8	Aliso Beach - South	0.3%				
15N	Jacks Snack Bar	0.8%	S7	Camel Point	0.7%				
12N	Beach Blvd.	1.5%	S6	Table Rock	0.3%				
9N	Newland Street	7.0%	S5	Laguna Lido	0.0%				
6N	Magnolia Street	11.5%	S4	9th Street / 1000 Steps	0.3%				
3N	Brookhurst Street	10.5%	S3	Three Arch Bay	1.0%				
0	Santa Ana River Mouth	7.7%	Dana Point						
Newport	Beach		OSL25	Monarch Beach	8.7%				
3S	Orange Street	1.4%	S2	Salt Creek Beach	1.1%				
6S	52nd / 53rd Street	0.7%	S1	Dana Strands	0.7%				
9S	38th Street	0.4%	S-6	Ocean Institute Beach	0.4%				
15S	15th / 16th Street	1.2%	S-4	DP Harbor Entrance	0.7%				
21S	Balboa Pier	0.3%	Doheny Sta	ate Beach					
27S	The Wedge	0.0%	ODB02	North Beach	18.7%				
29S	Corona Del Mar Beach	1.6%	S-2	Mid North Beach	10.1%				
ONB31	Little Corona Beach	1.4%	S-0	SJC / Ocean Interface	17.3%				
Crystal C	ove State Beach		S-1	1000 Feet S. of Outfall	7.8%				
ONB35	Pelican Point	0.0%	S-3	2000 Feet S. of Outfall	10.6%				
39S	Pelican Point Beach	0.1%	S-5	3000 Feet S. of Outfall	12.2%				
ONB39	Crystal Cove Beach	0.0%	S-7	4000 Feet S. of Outfall	4.6%				
ONB43	Muddy Creek Beach	0.6%							
ONB45	El Moro Beach	0.7%					1		

Denotes >=5.0% exceedance rate

Denotes >=15.0% exceedance rate

INTRODUCTION

A subset of the coastal receiving water monitoring locations for the regional monitoring program represent areas of concern for public health issues that are currently sampled by two or more of the stakeholder agencies. An information review of the historic data was performed to determine if monitoring efforts could be consolidated that would afford appropriate protection of public health while at the same time maintaining the management intent of a unified coastal receiving waters regional monitoring program. Coastal receiving waters fecal indicator bacteria data were statistically evaluated to assess the feasibility of consolidating sampling efforts for monitoring locations which exhibited a greater than 5% exceeded rate for any of the Assembly Bill 411 (AB-411) ocean recreational contact water quality standards. Consolidation analyses were performed for a select number of candidate monitoring stations as shown in table 1 that were determined to have redundant sampling efforts by two or more agencies, to be located within the 200 yards distance of another agency, and exhibit greater than 5% exceedances rates.

Table 1. Consolidation Candidate Station List

Location	OCPW	SOCWA	OCEH
Pacific Ocean at San Juan Creek	SJC1u,d	S-0	ODB05
San Juan Creek pond	SJC1	C-1	
Pacific Ocean at Capistrano County Beach	CSBMP1u,d	S-9	
Pacific Ocean at Poche Beach	POCHEu,d	S-15	
Pacific Ocean at San Clemente City North Beach	PICOu,d	S-17	
Pacific Ocean at San Clemente Pier	PIERu,d	S-19	

^{*}The suffix (u,d) indicates shoreline sampling locations 25 yards upcoast (u) and 25 yards downcoast (d) of the freshwater-ocean interface.

The ocean recreational contact water quality exceedances rates of the Enterococcus AB-411 standard for the candidate station over the period of January 2003 to June 2009 are provided in table 2 shown below. Receiving water data were evaluated against the single sample standard (104 CFU/100mL) and the geomean standard (35 CFU/100mL).

Table 2. Exceedances of AB-411 Enterococcus water quality standard

Location	OCPW	SOCWA	ОСЕН
Pacific Ocean at San Juan Creek	51.8%	44.7%	40.5%
San Juan Creek pond	92.2%	91.6%	
Pacific Ocean at Capistrano County Beach	26.0%	18.8%	
Pacific Ocean at Poche Beach	43.6%	41.2%	
Pacific Ocean at San Clemente City North Beach	21.9%	11.6%	
Pacific Ocean at San Clemente Pier	9.4%	5.5%	

^{*}Data from the San Juan Creek pond were only compared to the single sample standard.

cont.

Consolidation Criteria:

The candidate monitoring sites were analyzed using four different data review criteria to evaluate consolidation feasibility based on multiple lines of information.

- 1. Are the long term baselines statistically different?
- 2. Do stations exhibit within year baseline differences?
- 3. Are the exceedance rate percentages for shoreline samples significantly different within years?
- 4. Are trends in public health protection consistent?

A recommendation to consolidate redundant sampling efforts is based on the premise that the candidate station pair(s) must meet all of the review criteria at an adequate level of data agreement.

Data Inventory

Historic data sets were compiled from South Orange County Wastewater Authority (SOCWA), Orange County Public Works (OCPW), and Orange County Health Care Agency – Environmental Health Division (OCEH) for the period of January 2003 until June 2009. The data time period was selected to cover the duration of the Coastal Storm Drain Outfall monitoring program for Orange County Public Works which was enacted under NPDES Order No. R9-2002-0001 in January 2003 through fiscal year end 2009.

METHODS

Data Analysis

Bacteria data were analyzed for spatial and temporal differences in Enterococcus densities with a significance level of α = 0.05. Differences amongst groups were tested using a Kruskal-Wallis one-way analysis of variance (ANOVA) on ranks with a Dunn's post-hoc test for multiple comparisons between data sets of unequal sample sizes. Differences between specific pairs of interest were evaluated using a Mann-Whitney Rank Sum test for comparison of baseline averages or a proportion test for differences in exceedances rates. Relationships in exceedances rate trends over time were analyzed using univariate regression. Statistical analyses were performed using commercial available software from Systat Software Inc.

Statistical Reconciliation

Outliers data points in environmental data sets can lead to spurious or incorrect baseline assessments of fecal indicator bacteria conditions of receiving waters. The addition of outliers in environmental data sets further creates complications when attempting to establish comparability of data sets. The data sets for the station consolidation review were evaluated for outliers contributing to significant differences using a standard Grubb's test statistical method. Additional review criteria for outlier deletion were established to ensure that events contributing to elevated indicator levels were not improperly removed. The removal criteria for outliers from data sets are:

- 1. Are differences associated with storm drain flows?
 - NO Outlier removed
 - YES Data point stays
- 2. Are differences associated with sanitary sewer overflows?
 - NO Outlier removed
 - YES Data point stays

cont.

3. Are differences associated with deviation from dry weather protocols by sampling days occurring within 72 hours of storm event?

YES - Outlier removed

NO - Data point stays

The removal of outlier data points in the consolidation data sets was solely restricted to comparisons of the baselines trends over time between stations. Outlier points were not excluded in any of the data sets for calculation of the AB-411 exceedance rate percentages.

Rejection Criteria

Candidate station pairs were evaluated in a stepwise fashion using specific rejection criteria to screen data sets that would deny consolidation of monitoring efforts. The first review criterion establishes whether monitoring locations have tracked the same environmental conditions over a long term period. The consolidation review was terminated if the station pair(s) demonstrated significantly different long term baselines. If the data sets did not demonstrate statistically different long term baselines, a population based ranking system approach was used to evaluate the within year differences of data sets.

The evaluation criteria to assess within year differences consist of a pass or fail grading approach to evaluate whether random variations within years account for major environmental differences or whether an "anomalous" year contributes minor variability to the overall conditions. The rejection criteria applied to determine whether significant differences account for non-comparability of the data set use multiple lines of information to review data sets.

The stepwise rejection criteria for consolidation are:

- 1. Station pair exhibits significantly different long term baselines.
- 2. Annual baseline exhibiting significant differences between sites are significantly different compared to the cumulative data set.
- 3. Station pairs exhibit significantly differences in annual exceedances rates and/or cumulative exceedances rates and the outstanding years account for more than 5% of the total exceedance rates.
- 4. Relationships in annual exceedances rates demonstrate a statistically insignificant regression or the regression coefficient is less than $R^2 = 0.500$. The slope of the least squares best fit line is less than or more than 1.0 ± 0.25 .

CASE EXAMPLES

The Pacific Ocean shoreline along south Orange County is the focus of several public and regulatory agencies. In December 2007 the California Regional Water Quality Control Board San Diego adopted the Beaches and Creeks Total Maximum Daily Load directive in order to address the persistent elevated levels of fecal indicator bacteria in the receiving waters. The consolidation of environmental sampling efforts from the candidate station list benefits the stakeholder agencies involved in the TMDL and at the same time the Unified Coastal Receiving Water Regional Monitoring Program will be supported by the complimentary management effort to reduce fecal indicator bacteria pollution from the watershed. The consolidation of monitoring efforts for the two case examples involves data sets from each of the stakeholders agencies in the unified monitoring program.

*The probability values (p-values) for statistically significant relationships at the 95% confidence level are indicated by bold entries

Case Example 1: Pacific Ocean Shoreline at Poche Beach

Data Analysis Objective 1. Do stations exhibit long term baseline differences?

Station Pair(s)	Significantly Different	P value
POCHEu,d; S-15	NO	0.263
POCHEu,POCHEd	NO	0.265
POCHEu; S-15	NO	0.762
POCHEd; S-15	NO	0.104

The station pairs do not demonstrate long term significant differences in environmental conditions for receiving waters.

Data Analysis Objective 2 and 3. Do stations exhibit within year differences?

Baseline						•	1
Year	2003	2004	2005	2006	2007	2008	2009
p-value	0.95	0.25	0.277	0.122	0.002	0.439	330
n	178	185	170	196	187	182	80

The baseline differences between the OCPW monitoring station (POCHEu,d) and SOCWA monitoring station (S-15) in year 2007 are in addition statistically significant compared to the remaining data sets of these two sampling locations

Station Pair(s)	Significantly Different	P value
POCHE in 2007; POCHE	YES	<0.001
POCHE in 2007; S-15	YES	<0.001
S-15 in 2007; POCHE	YES	0.020
S-15 in 2007; S-15	YES	0.013

Percent Exceedances AB-411 Standard

POCHE(u,d)

p-value*

Year	2003	2004	2005	2006	2007	2008	2009	All Years
%exceed	30.8	34.3	23.7	51.7	70.1	56.9	25.6	43.6
n	133	137	131	151	154	137	86	929
S-15								
Year	2003	2004	2005	2006	2007	2008	2009	All Years
%exceed	32.0	39.6	24.0	41.3	56.5	54.9	37.6	41.2
n	172	182	154	184	161	173	101	1127
		I		ı				I

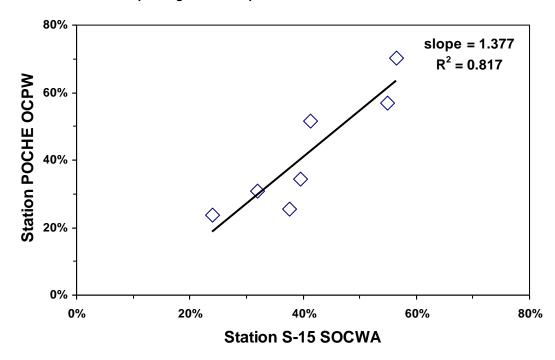
^{*}Blank entries indicate that the proportion differences are not statistically significant

Although the proportion of AB-411exceedances for the combined data sets, including 2007, are not statistically significant, the AB-411 exceedances in 2007 contribute to 9.7% of the total exceedances rate for the complete data period.

< 0.05

Data Analysis Objective 4. Are trends in public health protection consistent?

Corresponding Relationship for Exceedances in AB-411 Standard



Although the annual exceedances rates track similarly over time, the slope of the best fit line does not conform to an reasonably level of agreement in annual trends. Exceedance rates that differ by more than 25% represent a probability that two samples could result in a false negative detection for an Enterococcus level exceeding the public health standard.

Consolidation Review Recommendation Summary

	Points Earned	Total Points	% Agreement	Recommendation
Consolidation Ranking	14	22	63.6%	Do Not Consolidate

Case Example 2: Pacific Ocean Shoreline at Doheny State Beach

Data Analysis Objective 1. Do stations exhibit long term baseline differences?

Station Pair(s)	Significantly Different	P value
SJC1u,d; S-0; ODB05	YES	0.002
SJC1u; SJC1d	NO	0.586
SJC1u,d; S-0	YES	0.015
SJC1u,d; ODB05	YES	0.002
S-0; ODB05	NO	0.667

The OCPW monitoring station pair SJC1u,d form an existing sampling location at the freshwater-ocean interface of San Juan Creek and will not be analyzed further for consolidation. The following data analysis section applies only to the consolidation review of SOCWA station S-0 and OCEH station ODB05.

Data Analysis Objective 2 and 3. Do stations exhibit within year differences?

Baseline			Ī	Ī	Ī	ı	ı
Year	2003	2004	2005	2006	2007	2008	2009
p-value	0.427	0.859	0.510	0.761	0.411	0.786	0.732
n	146	137	123	143	131	145	63

These results show that station S-0 and ODB05 do not exhibit within year significant differences.

Percent Exceedances AB-411 Standard

S-0

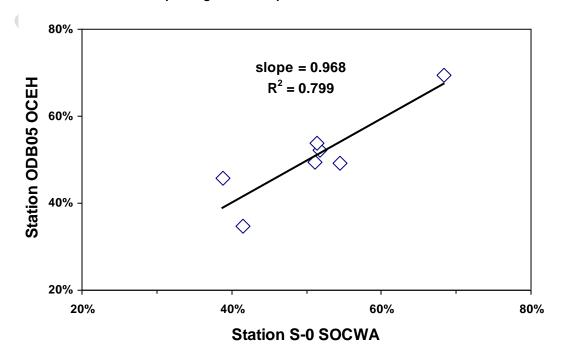
Year	2003	2004	2005	2006	2007	2008	2009	All Years
%exceed	68.4	51.8	54.5	51.2	38.8	51.5	41.5	52.9
n	177	164	145	170	147	171	65	1056
ODB05								
Year	2003	2004	2005	2006	2007	2008	2009	All Years
%exceed	69.5	52.1	49.3	49.5	45.7	53.8	34.7	51.8
n	95	94	69	101	94	104	49	689
p-value*								

^{*}Blank entries indicate that the proportion differences are not statistically significant

The station pair does not exhibit any within year significant difference for percent samples exceeding the AB-411 standard.

Data Analysis Objective 4. Are trends in public health protection consistent?

Corresponding Relationship for Exceedances in AB-411 Standard



Consolidation Review Recommendation Summary

	Points Earned	Total Points	% Agreement	Recommendation
Consolidation Ranking	16	16	100%	Consolidate

Summary of Results for Candidate Station Pairs

Candidate Pair(s)	Recommendation	Consolidation Review
SJC1u,d; S-0; ODB05	Do Not Consolidate	Significantly Different Baselines
S-0; ODB05	Consolidate	100% Agreement
SJC1, C-1	Consolidate	94.1% Agreement
CSBMP1u,d; S-9	Do Not Consolidate	38.1% Agreement
POCHEu,d; S-15	Do Not Consolidate	63.6% Agreement
PICOu,d; S-17	Do Not Consolidate	Significantly Different Baselines
PIERu,d; S-19	Do Not Consolidate	61.9% Agreement

Appendix C

State Water Resources Control Board Beach Water Quality Workgroup Monitoring and Reporting Subcommittee Model Monitoring Matrices

Minimum Monitoring Matrix:

Swimming Season AB 411 (April 1 - October 31st) Note: % for dry weather season	Sites near storm drains BMP successfully implemented (diversions)	Sites near storm drains with history of Indicator problems (>=5%)	Sites near storm drains and without history of pollution (<5%)	No nearby sources or history of problems (<5%) (mostly open coastal)	Permanent signage (Sample as per AB 411 requirement)**
High Use Beach -lifeguards, high usage >50,000	1/week*	1/week*	1/week*	1/week*	1/week
Medium Use Beach - nearby parking, moderate usage summer and/or winter	1/week*	1/week*	1/week*	0/week	0/week
Low Use Beach - low access and/or usage	0/week	0/week	0/week	0/week	0/week

Preferred Monitoring Matrix:

Swimming Season AB 411 (April 1 - October 31st) Note: % for dry weather season	Sites near storm drains BMP successfully implemented (diversions)	Sites near storm drains with history of Indicator problems (>=5%)	Sites near storm drains and without history of pollution (<5%)	No nearby sources or history of problems (<5%) (mostly open coastal)	Permanent signage (Sample as per AB 411 requirement)**
High Use Beach -lifeguards, high usage >50,000	1/week*	2-3/week*	1/week*	1/week*	1/week
Medium Use Beach - nearby parking, moderate usage summer and/or winter	1/week*	2/week*	1/week*	0/week	0/week
Low Use Beach -low access and/or usage	0/week	1/week	0/week	0/week	0/week

Optimal Monitoring Matrix:

Swimming Season AB 411 (April 1 - October 31st) Note: % for dry weather season	Sites near storm drains BMP successfully implemented (diversions)	Sites near storm drains with history of Indicator problems (>=5%)	Sites near storm drains and without history of pollution (<5%)	No nearby sources or history of problems (<5%) (mostly open coastal)	Permanent signage (Sample as per AB 411 requirement)**
High Use Beach -lifeguards, high usage >50,000	1/week*	5/week*	1/week*	1/week*	1/week
Medium Use Beach - nearby parking, moderate usage summer and/or winter	1/week*	3/week*	1/week*	0/week	0/week
Low Use Beach -low access and/or usage	0/week	1/week	0/week	0/week	0/week

^{*}If AB 411 single sample standard violation - adaptive confirmation resampling conducted to help identify source, spatial area impact and temporal period

^{**}Permanent signage can be used when spatial area impact has been fully delineated and defined.