Alternatively, comments can be sent electronically to: sbryant@spl.usace.army.mil

Evaluation Factors

The decision whether to issue a permit will be based on an evaluation of the probable impact including cumulative impacts of the proposed activity on the public interest. That decision will reflect the national concern for both protection and utilization of important resources. The benefits that reasonably may be expected to accrue from the proposal must be balanced against its reasonably foreseeable detriments. All factors that may be relevant to the proposal will be considered including the cumulative effects thereof. Factors that will be considered include conservation, economics, aesthetics, general environmental concerns, wetlands, cultural values, fish and wildlife values, flood hazards, flood plain values, land use, navigation, shoreline erosion and accretion, recreation, water supply and conservation, water quality, energy needs, safety, food production and, in general, the needs and welfare of the people. In addition, if the proposal will discharge dredged or fill material, the evaluation of the activity will include application of the EPA Guidelines (40 CFR 230) as required by Section 404 (b)(1) of the Clean Water Act.

The Corps of Engineers is soliciting comments from the public; Federal, state, and local agencies and officials; Indian tribes; and other interested parties in order to consider and evaluate the impacts of this proposed activity. Any comments received will be considered by the Corps of Engineers to determine whether to issue, modify, condition or deny a permit for this proposal. To make this decision, comments are used to assess impacts on endangered species, historic properties, water quality, general environmental effects, and the other public interest factors listed above. Comments are used in the preparation of an Environmental Assessment and/or an Environmental Impact Statement pursuant to the National Environmental Policy Act. Comments are also used to determine the need for a public hearing and to determine the overall public interest of the proposed activity.

Preliminary Review of Selected Factors

EIS Determination- A preliminary determination has been made that an environmental impact statement is not required for the proposed work.

Water Quality- The applicant is required to obtain water quality certification, under Section 401 of the Clean Water Act, from the California Regional Water Quality Control Board (RWQCB). Section 401 requires that any applicant for an individual Section 404 permit provide proof of water quality certification to the Corps of Engineers prior to permit issuance. The applicant received a Section 401 waiver from the RWQCB on March 10, 2000.

Additionally, the RWQCB directed Southwest Marine (SWM) to develop a site sediment characterization and remedial action work plan to address potentially elevated chemical concentrations in sediments adjacent to the facility. A preliminary sediment characterization of the proposed area identified copper, lead, mercury, zinc, and polychlorinated biphenyls (PCBs) as indicator chemicals of concern. An extensive assessment of these contaminants was initiated in 1998 and completed in 1999. As a result of the assessment, the RWQCB issued Resolution No. 99-12 on March 10, 2000, that requires SWM to remediate soil and sediments to interim specified shipyard sediment cleanup levels. As part of that remediation, 25,000cy of contaminated sediment removal is required from San Diego Bay.

Coastal Zone Management- The applicant has certified that the proposed activity complies with and will be conducted in a manner that is consistent with the approved State Coastal Zone Management Program. This proposed project is located within the San Diego Unified Port District (SDUPD) tidelands and is subject to the SDUPD certified Coastal Zone Master Plan. The SDUPD issued a Coastal Development Notice of Exemption for the proposed project October 22, 1997.

Cultural Resources- The latest version of the National Register of Historic Places has been consulted and this site is not listed. This review constitutes the extent of cultural resources investigations by the District Engineer, and he is otherwise unaware of the presence of such resources.

Endangered Species- Preliminary determinations indicate that the proposed activity would not affect federally-listed endangered or threatened species, or their critical habitat. Therefore, formal consultation under Section 7 of the Endangered Species Act does not appear to be required at this time.

Public Hearing- Any person may request, in writing, within the comment period specified in this notice, that a public hearing be held to consider this application. Requests for public hearing shall state with particularity the reasons for holding a public hearing.

Proposed Activity for Which a Permit is Required

To dredge 25,000 cy of sediment from six separate shipyard locations (approximately 2.49 ac of the total leasehold water area of 17 ac with a 1 ft overdredge allowance), stabilize approximately 40 linear (lf) of riprap shoreline in dredge Area 1 and approximately 150 lf in dredge Area 2 as needed (only riprap that is inadvertently dredged or that slumps into space previously occupied by sediments will be replaced), and upgrade approximately 175 linear feet of Pier 1 which incorporate the fill of 0.77ac (7,500 cy of waters of the United States below the annual high tide line at +7.78 ft MLLW; 12,500 cy total) for additional upland service area at the base of Pier 1 in San Diego Bay (see attached figures).

Additional Project Information

Southwest Marine (SWM) has been a working shipyard since the early 1900's and provided ship repair, conversion, construction, and maintenance. To perform the dredging along the piers and under the dry dock, the ship berths must be empty. Therefore, SWM is limited on the times of year the proposed dredging may be performed.

The dredging of the remediation sites will be performed with a mechanical, clamshell bucket that has a tight seal to minimize turbidity in areas with no obstructions and high solids eddy-flow suction dredging will be used under piers or in the vicinity of underwater obstructions (e.g., marine railways). In addition, a silt curtain shall be employed and placed at a minimum distance of 25 ft from the dredging operations to limit turbidity to the immediate work area, potential impacts to foraging birds, and to minimize impacts to an area of patchy, low-density eelgrass (*Zostera marina*) located offsite approximately 50 ft north of the SWM leasehold. The proposed dredge locations range in bathymetry from intertidal to a depth of approximately 70 ft adjacent to the Southwest Marine drydock.

The dredged material shall be placed on a barge, and transferred onsite to a temporary dewatering facility at the corner of Sampson and Main Streets. In addition, the proposed facility shall be bermed and lined to prevent excess water from returning to the bay. When the sediment is sufficiently dry, the material will be hauled to an approved upland disposal site.

The depth of dredging will vary from location to location between 3 to 9 feet below the existing bay bottom based on the results of the chemical testing program conducted at the facility. The tip elevations of the pilings supporting structures vary from -54 to -89 ft MLLW. Therefore, the pilings appear to be driven to a sufficient depth to prevent failure due to the dredging operation. However, the southern area of the proposed project site has a rock revetment that may fail as a result of deepening the bay bottom. If failure occurs, the applicant proposes to place additional rock on the exposed area for a distance not anticipated to exceed 100 linear feet (lf).

The applicant proposes to dredge in phases to a maximum of 3 phases within each remediation area. Each phase will be completed to the bottom of a core- sampling stratum and followed by confirmation sampling. Phase 1 will consist of dredging the top 2 ft of sediment from all remediation areas. Phase 2 will consist of dredging the next 2 ft of sediment. Phase 3 will remove sediment down to 8 ft or to the Bay Point Formation. Confirmation sampling will follow each phase to verify that sediment exceeding the interim sediment cleanup levels established in WDR 99-12 has been removed.

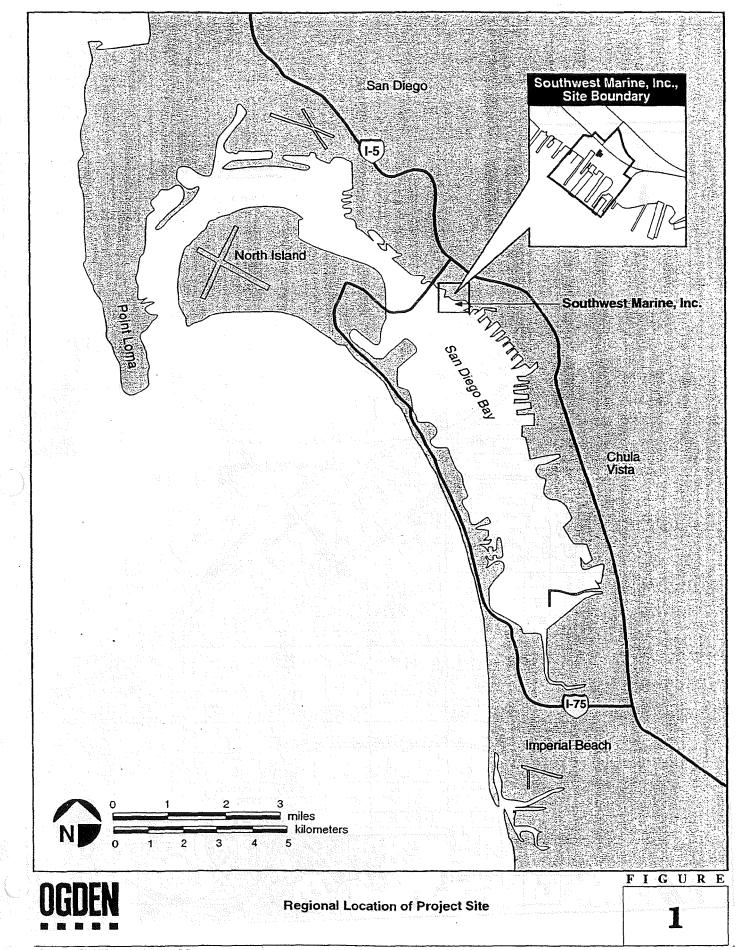
The proposed improvements to Pier 1 and fill to be placed in the nearshore water area on the north and south sides of Pier 1 shall be conducted after the dredging is completed. The improvements include demolition and removal of old, wood sections of the pier and approximately 90 piles (18 inch timber or 16 inch concrete), steel "H" beams and rail line, and replacement with a new concrete causeway, and addition of approximately 50 concrete, 20-inch piles. The fill material will be sand that the applicant proposes to get from the La Paz county Landfill in Arizona, which has been used as fill at SWM in the past. Also, the retrofit will include the construction of a storm water diversion system on the pier to divert storm water to an existing collection system at the facility.

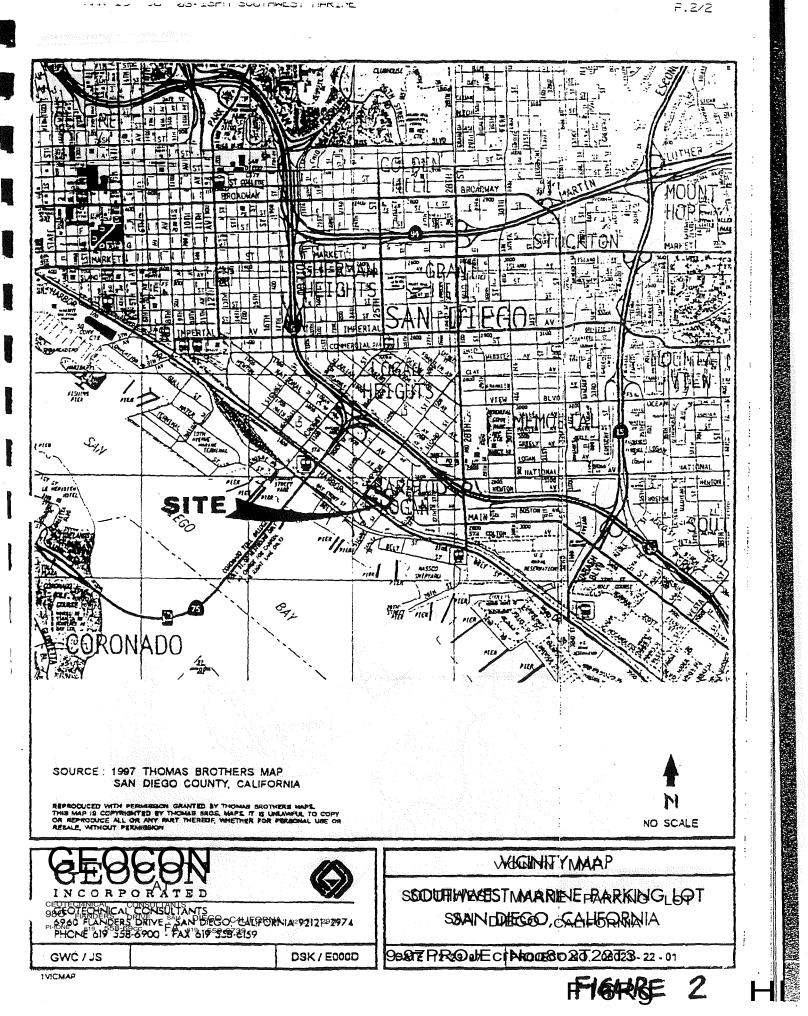
The historical use of the area around Pier 1 is heavy marine industrial and similar uses are planned. The applicant requests comments for a wetlands development project to mitigate for the proposed impacts in this area. The applicant is considering the Tijuana Estuary Project.

Proposed Special Conditions

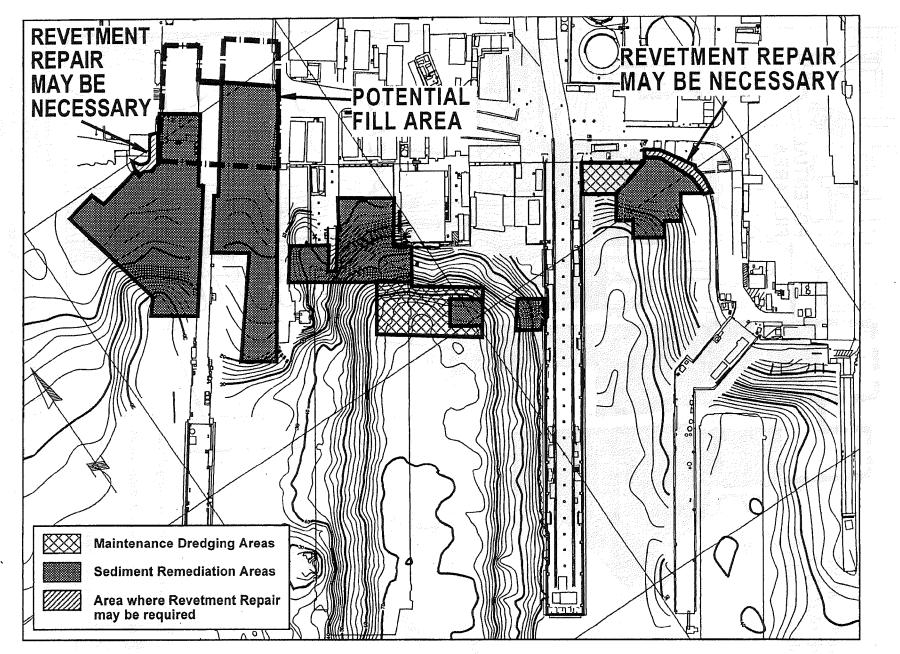
The permitee understands and agrees that, if future operations by the United States require the removal, relocation, or other alteration, of the structure or work herein authorized, or if, in the opinion of the Secretary of the Army or his authorized representative, said structure or work shall cause unreasonable obstruction to the free navigation of the navigable waters, the permittee shall be required, upon due notice from the Corps of Engineers, to remove, relocate, or alter the structural work or obstructions caused thereby, without expense to the United States. No claim shall be made against the United States on account of any such removal or alteration.

For additional information please call Ms. Shannon K. Bryant of my staff at (858) 674-6784. This public notice is issued by the Chief, Regulatory Branch.



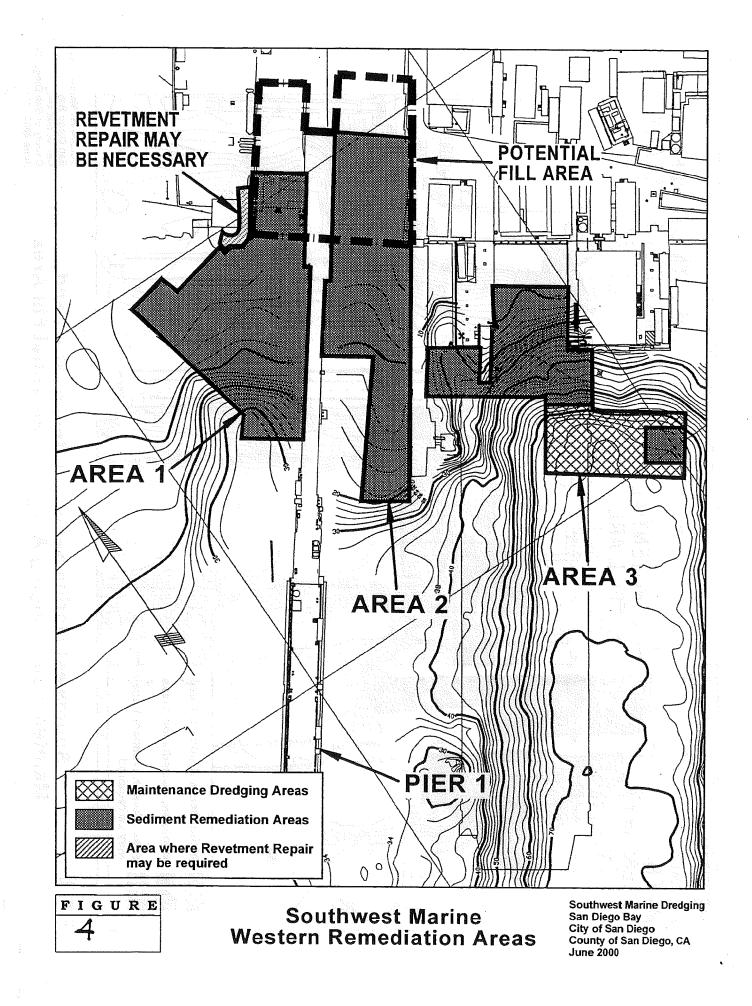


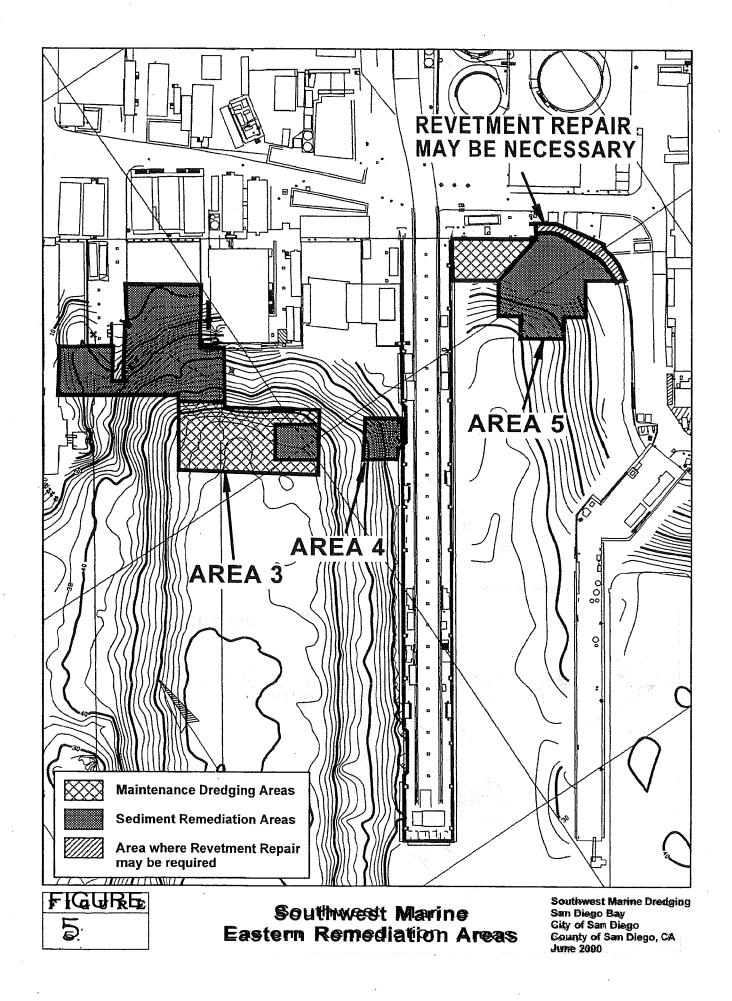
43-13FH SUULTHEST UMKINE

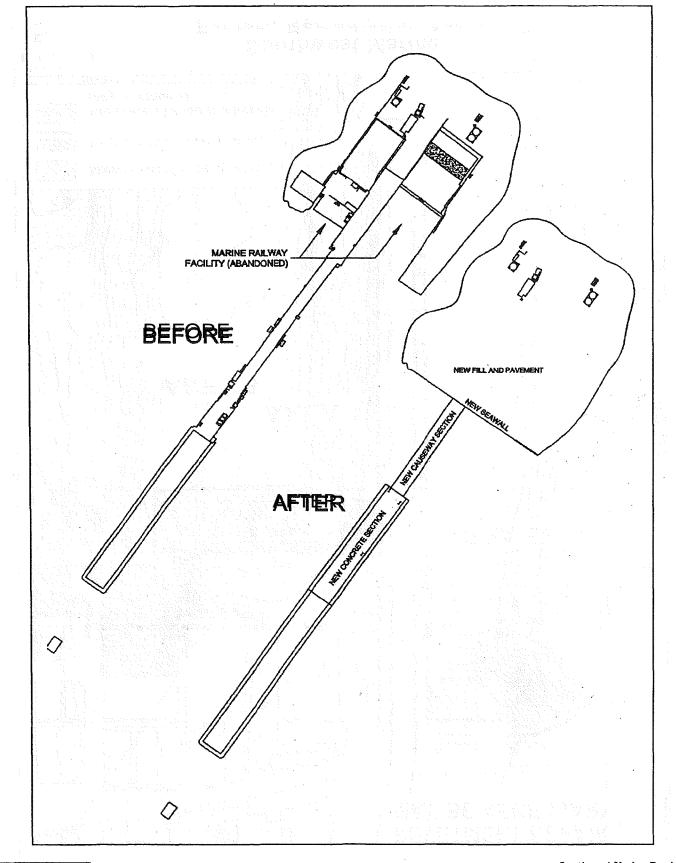


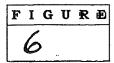


Southwest Marine Sediment Remediation and Maintenance Dredging Areas and Potential Fill Area Southwest Marine Dredging San Diego Bay Gity of San Diego Gounty of San Diego, CA June 2000

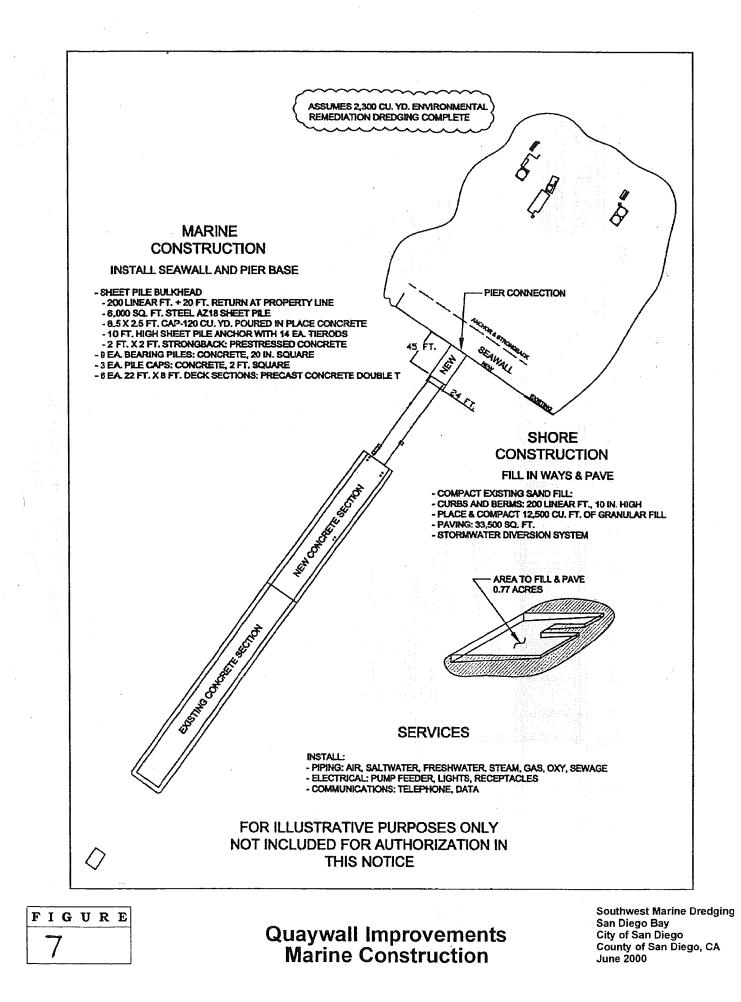


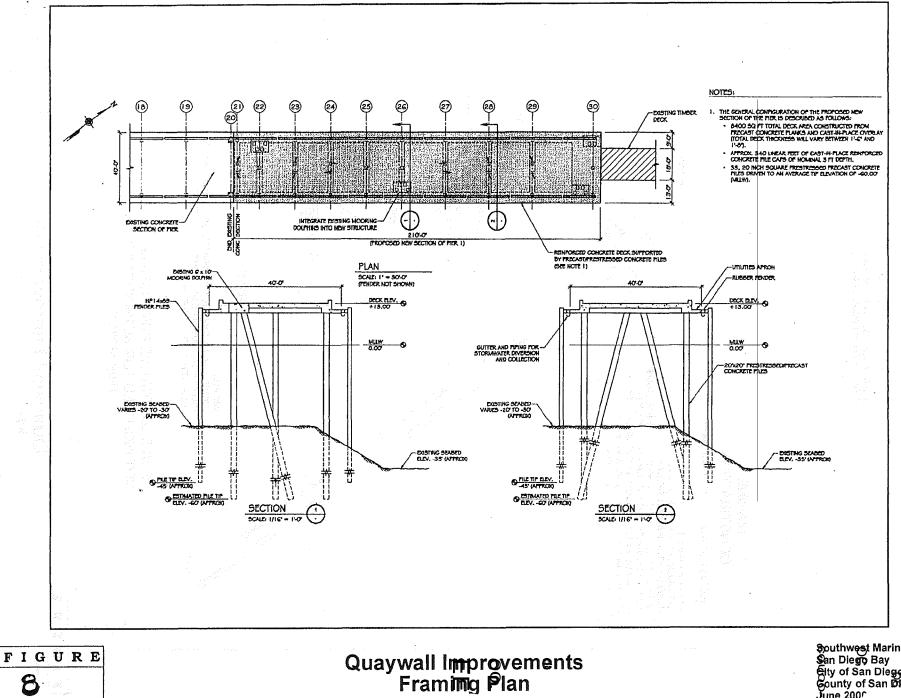






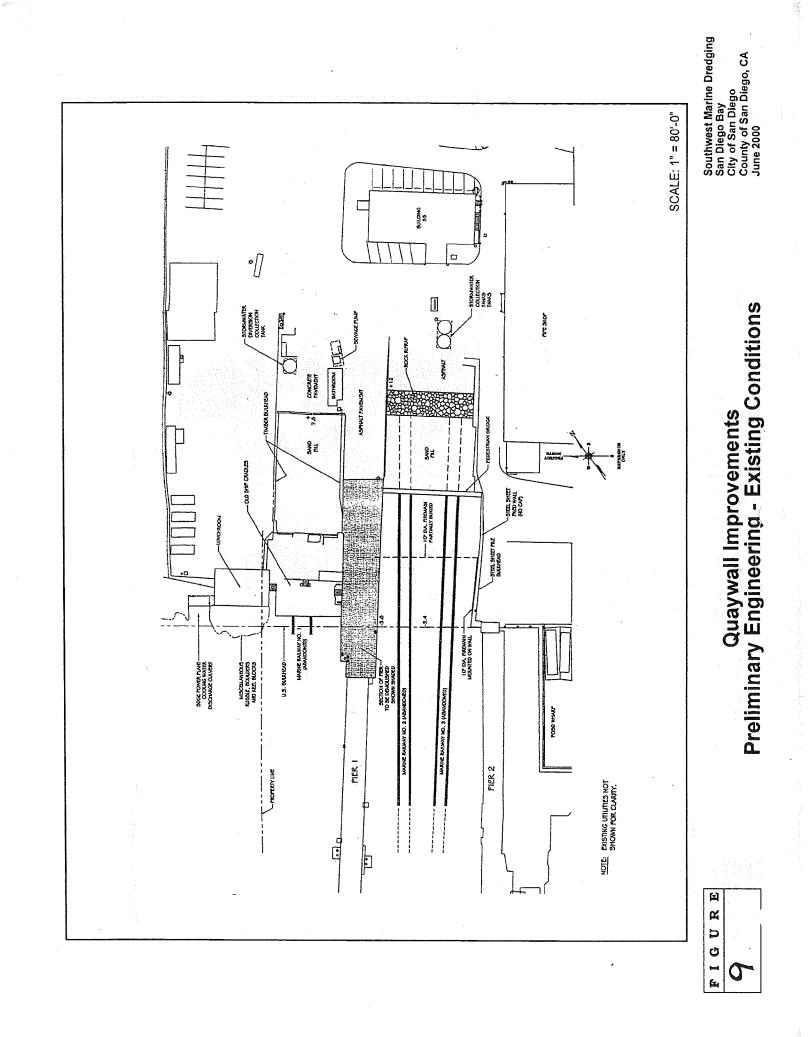
Quayveall Improvements Pier 1 Improvement Plan Southwest Marine Dædging San Diego Bay Gity of San Diego County of San Diego, CA June 2000

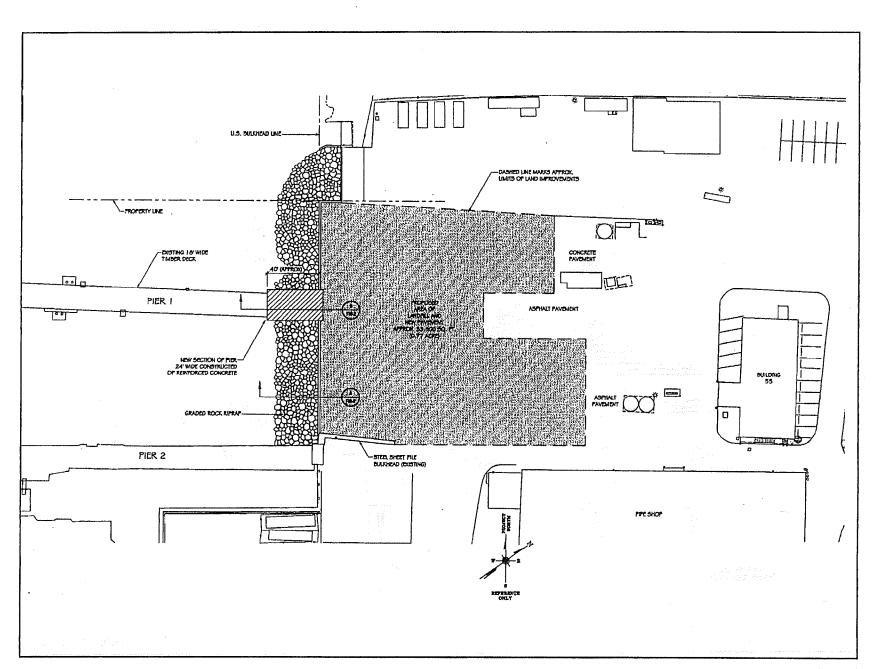





EHO 0025699

Southwest Marine Dredging San Diego Bay Eity of San Diego Sounty of San Diego, CA June 2000







Quaywall Improvements Alternative B - Riprap Revetment Stabilized Bulkhead - Site Plan

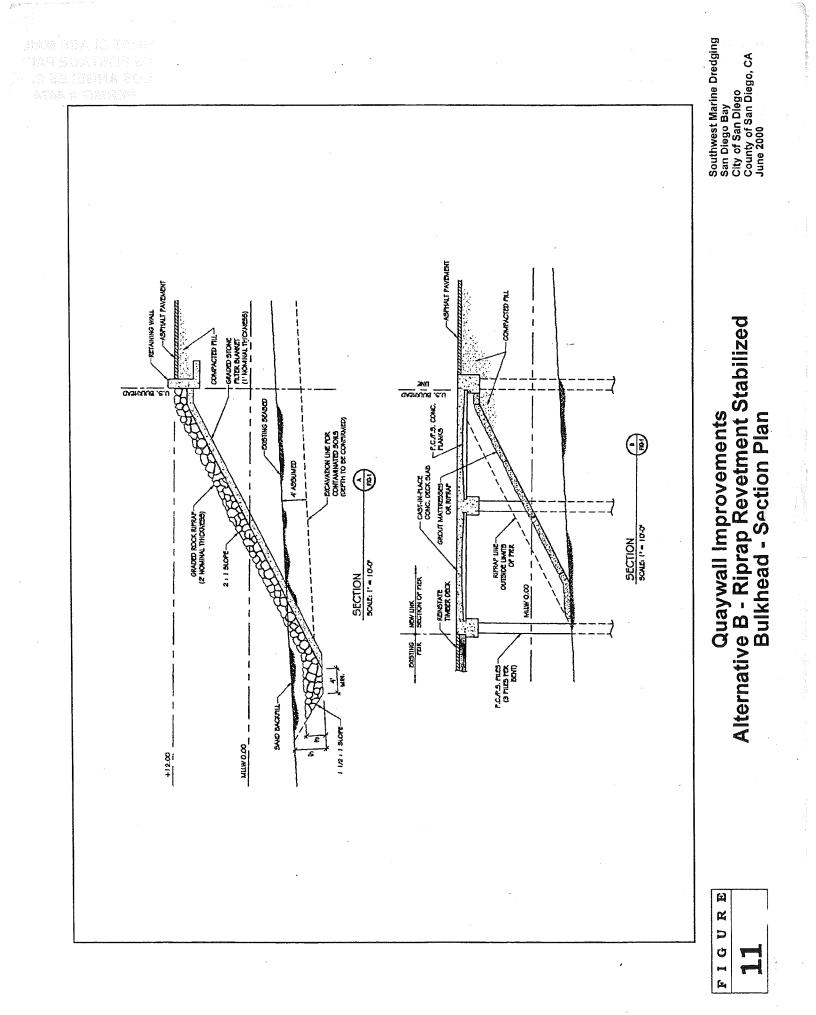
Southwest Marine Dredging San Diego Bay City of San Diego County of San Diego, CA June 2000

EHC 002571

j\$rt

%4E

..%.....



DEPARTMENT OF THE ARMY

LOS ANGELES DISTRICT CORPS OF ENGINEERS P.O. BOX 532711 COS ANGELES, CALIFORNIA 90053-2325

OFFICIAL BUSINESS

: 동생 등 1 2

> ENVIORNMENTAL HEALTH COALITION ATTN LAURA HUNTER 1717 KETTNER BLVD STE 100 SAN DIEGO CA 92101-2532

Jan a

FIRST CLASS MAIL US POSTAGE PAI LOS ANGELES C, PERMIT # 4474

Image: Second Control (Second Control) Image: Second Control (Second Control) Image: Second Control (Second Control) Second Control (Second Control) Image: Second Control (Second Control) Second Control (Second Control) Image: Second Control (Second Control) Second Control (Second Control) Image: Second Control (Second Control) Second Control (Second Control) Image: Second Control (Second Control) Second Control (Second Control) Image: Second Control (Second Control) Second Control (Second Control) Image: Second Control (Second Control) Second Control (Second Control) Image: Second Control (Second Control) Second Control (Second Control) Image: Second Control (Second Control) Second Control (Second Control) Image: Second Control (Second Control) Second Control (Second Control) Image: Second Control (Second Control) Second Control (Second Control) Image: Second Control (Second Control) Second Control (Second Control) Image: Second Control (Second Control) Second Control (Second Control) Image: Second Control (Second Control) Second Control (Second Control) Image: Second Control (Second Control) Second Control (Second Control) Image: Second Control (Second Control) Second Control (Second Control) <th>33</th> <th>Coi</th> <th>ndense</th> <th></th>	33	Coi	ndense	
1 INDEX 2 PROME AND CONCERNENT ENVIRON 3 Provinge File Restmannent 4 Provinge File Restmannent 5 Michael Chee 6 Michael Chee 7 Chris Harnont L. 8 Shaun Halvax 9 Lucinda Jacobs 10 Trop 3 11 Trop 3 12 Trop 3 13 Provinge File Restmannent 14 Trop 3 15 Trop 3 16 Trop 4 17 Trop 4 18 Provinge File Restmannent 19 Trop 5 11 Nicole Caproctz 11 Marco Conzultz 11 Marco Conzultz 11 Marco Conzultz 11 Marco Conzultz 12 SAN DIEGO, CALIFURMA, WEDNESDAY, OCTOBER 11, 260 13 Marco Conzultz 14 San Diego Rest March Sub And 15 Marco Conzultz 16 Marco Conzultz 17 Marco Conzultz		STATE OF CALIFORNIA		
1 PACE 2 SPTARTR PACE 3 PERCEPTION INTO ALL DESCRIPTION OF			1.	I N D E X
1 3 SELACER PAGE 1 3 SELACER PAGE 1 4 Vicente Rodriguez,, 5 6 4 Vicente Rodriguez,, 5 6 5 Michael Chee,, 32 7 1 Marcial Context, 48 8 5 Statu Halvax,, 49 5 Statu Halvax,, 58 1 Devict Mathematic Halvax,, 58 1 Marco Conzelez,, 77 1 Marco Gonzalez,, 77 2 Marco Gonzalez,, 77 2 Marco Gonzalez,, 77 3 Marco Gonzalez,, 77 <			2	
s Vicente Rodriguez 5 s Distribution Rodriguez 32 s Distribution Rodriguez 49 s Distribution Rodriguez 51 s Distribution Rodriguez 53 s Distribution Rodribution Rodribution Rodribution Rodriguez <t< th=""><th></th><th>BOARD SAN DIEGO REGION</th><th>3</th><th>SPEAKER PAGE</th></t<>		BOARD SAN DIEGO REGION	3	SPEAKER PAGE
2 6 Michael Chec. 32 3 1 48 4 8 Shaun Halvax 49 5 1 48 11 1 1 1 12 1 1 1 13 1 1 1 14 1 1 1 15 1 1 1 16 1 1 1 1 17 1 1 1 1 1 18 1 1 1 1 1 19 1 1 1 1 1 1 10 1 <	4	and the second se	4	
2 6 Michael Chec. 32 3 1 48 4 8 Shaun Halvax 49 5 1 48 11 1 1 1 12 1 1 1 13 1 1 1 14 1 1 1 15 1 1 1 16 1 1 1 1 17 1 1 1 1 1 18 1 1 1 1 1 19 1 1 1 1 1 1 10 1 <	5		5	Vicente Rodriguez
9 Descretation in the intervention interventinterenvententerenventing intervention intervention interv	6		6	
 Balann Halvax	7		7	
 June 2012 State and the second second	8			
10 David Mulliken 53 11 Nicole Captez 58 12 TERM 9 13 In Nicole Captez 58 13 TERM 9 13 Jim Peugh 68 14 TERM 9 14 Amanda Cross 73 15 Mairo Gonzalez 77 15 16 TERM 9 16 Marco Gonzalez 77 17 Laura Hunter 80 19 20 17 Testerse Marca Elementary Bedgenet Cipenal Jong Lang 21 20 21 20 18 Testerse Marca Elementary Bedgenet Cipenal Jong Lang 21 22 20 21 19 Testerse Marca Elementary Bedgenet Cipenal Jong Lang 21 22 22 23 20 Testerse Marca Elementary Bedgenet Cipenal Jong Lang 22 23 24 24 21 Testerse Marca Elementary Bedgenet Cipenal Jong Lang 23 24 24 24 22 Testerse Marca Elementary Bedgenet Cipenal Jong Lang 23 24 25 24 23 Stan Diego Dage Calieneis 212/e131 <td< th=""><th>9</th><th>9192 Topaz Way</th><th>Ĭ</th><th></th></td<>	9	9192 Topaz Way	Ĭ	
11 PUBLIC REATING 11 PUBLIC REATING 11 PUBLIC REATING 12 TTEN 9 13 IM Pough 14 TTEN 9 15 Mario Torero 16 Marco Gonzalez 17 Laura Hunter 20 TTEN 9 21 Exclosed scott + abap addiment Cleanup Levelat 22 Exclosed scott + abap addiment Cleanup Levelat 23 Exclosed scott + abap addiment Cleanup Levelat 24 Exclosed scott + abap addiment Cleanup Levelat 25 TTEN 9 26 San Diego CALPORNA 27 Exclosed scott + abap addised (sale A 3 San Diego CALPORNA 24 San Diego CALPORNA 25 Page 2 26 CHARMAN BAGLIN: We will then proceed with Item 9, 3 San Diego CALPORNA 26 San Diego CALPORNA 27 Mark Balary (Sale A 3 ITEM 9 3 San Diego CALPORNA 3 San Diego CALPORNA 3 San Diego CALPORNA	10			
13 PULLE REMARKED 14 TTRE 9 15 TTRE 9 16 TTRE 9 17 (Reporter's Traceoript of Proceedings) 18 If Mariada Cross	11			
1 TTME 9 1 SAN DIEGO CALIFORNIA: WEDNESDAY, OCTOBER 11, 2000 2 TTME 9 1 SAN DIEGO CALIFORNIA: WEDNESDAY, OCTOBER 11, 2000 2 TTME 9 3 SAN DIEGO, CALIFORNIA: WEDNESDAY, OCTOBER 11, 2000 3 SAN DIEGO, CALIFORNIA: WEDNESDAY, OCTOBER 11, 2000	12			
13 14 Amanda Cross	13	PUBLIC HEARING		
15 Hario Torcro	14	ITEM 9	13	-
17 (Reporter's Teasellut of Proceedings) 18 16 Marco Gonzalez	15		14	
19 17 Laura Hunter 80 19 18 19 20 18 19 21 TTH 9: gan 01-np: may fieldnet: Cleating levels: not 20: 2010; 2010 20 21 State of CALFORNIA 22 22 1 State of CALFORNIA 22 23 5 San Diego, CALFORNIA; WEDNESDAY, OCTOBER 11, 2000 23 24 25 23 24 25 1 State of CALFORNIA; WEDNESDAY, OCTOBER 11, 2000 2 3 San Diego, CALFORNIA; WEDNESDAY, OCTOBER 11, 2000 2 3 San Diego, CALFORNIA; WEDNESDAY, OCTOBER 11, 2000 2 4 5 CHAIRMAN BAGLIN: We will then proceed with liem 9, 5 San Diego Bay Sediment Cleanup Levels. Mr. Robertus? 7 MR. ROBERTUS: Mr. Chair, this item was last before 8 the Board for decision on the 10 th of March of 1999 when 9 10 APPEALANCES 10 in two shipyards located in San Diego Bay, for NASSCO and 11 11 State March, Chairma - Monored Content on the 10 the off decision on the 10 the off anything new that might be 10 provided a briefing on our activities at our board meeting 10 in two shipyards located in san Diego Bay, for NASSCO and 11 12	16		15	
19 18 20 19 21 TTP 91 Ban Diego Bay Bedimest (Leanup Levolat) 23 1 24 22 25 1 26 1 27 1 28 1 29 1 20 22 21 22 22 24 23 24 24 25 26 27 27 REGONAL WATER QUALTY CONTROL BOARD 28 3 3 SAN DIEGO, CALFORNIA; WEDNESDAY, OCTOBER 11, 2000 29 2 3 SAN DIEGO, CALFORNIA; WEDNESDAY, OCTOBER 11, 2000 29 3 41 SAN DIEGO, CALFORNIA; WEDNESDAY, OCTOBER 11, 2000 29 20 3 TTEM 9 42 2 43 TEM9 5 CHAIRMAN BAGLIN: We will then proceed with Item 9, 6 5 CHAIRMAN BAGLIN: We will then proceed with Item 9, 6 5 CANEXT: (6):734-2952 5 CHAIRMAN BAGLIN: We wil	17	(Reporter's Transcript of Proceedings)	16	Marco Gonzalez
1 19 21 TEER 91 gen Olego Bay Sediment Cleamsp Levels 1 22 Rectional Steel x antip Building Company (MABOU) 23 Endective Meridian R. Science (Mabou Clear) 24 22 25 Rectore (Mabou Clear) 26 Save (Mabou Clear) 27 Endective Meridian R. Science (Mabou Clear) 28 Statu of CALFORNIA 29 Rectore (Mabou Clear) 20 Save (Mabou Clear) 29 Statu of CALFORNIA 4 Save (Mabou Clear) 5 9717 Clairement Meas Boulevard, Suite A 6 San Diego, California \$2124-131 7 Idematic (88) 467-252 8 CLINETS (6) 734-2952 9 APREARANCES 10 APREARANCES 11 AMAR (Mabou Clear) 12 SARD MERGERS: WANNE (MACIN, Char (Tar Maniple Commend) 13 AMAR (Mabou Clear) 14 Section on the Ole of Mark of 1999 when 15 Mark (Mabou Clear) 16 MAR (Mabou Clear) 17 Mareal (Mabou Clear)	18		17	Laura Hunter
21 TTEN 9: gan tilege may indicent trianapt isotopic; 20 21 The isotopic may indicent trianapt isotopic; 21 23 Isotopic may indicent trianapt isotopic; 21 24 Isotopic may indicent trianapt isotopic; 22 25 Isotopic may indicent trianapt isotopic; 21 26 Isotopic may indicent trianapt isotopic; 22 26 Isotopic may indicent trianapt isotopic; 22 27 Isotopic may indicent trianapt isotopic; 23 28 Isotopic may isotopic; 24 29 Isotopic may isotopic; 24 20 Isotopic may isotopic; 24 21 Isotopic may isotopic; 24 22 Isotopic may isotopic; 24 23 Isotopic may isotopic; 24 24 Isotopic may isotopic; 27 26 Isotopic may isotopic; 27 27 Isotopic may isotopic; 27 28 Isotopic may isotopic; 28 29 Isotopic may isotopic; 27 20 Isotopic may isotopic; 28 <	19		18	
21 TTEN 9: Eas Olarge, Ray Sediment: Cleasure Levels: 20 22 The State Departure Resolution 8: 2009-2029 21 23 E. Southwest Motile (Therative Resolution 8: 2009-2029 23 24 25 25 24 26 23 27 State OF CALIFORNIA 28 24 29 23 20 23 21 State OF CALIFORNIA 28 Page 4 3 SAN DIEGO REGION 3 SAN DIEGO REGION 4 5 5 CHAIRMAN BAGLIN: We will then proceed with Item 9, 6 San Diego, California 92124-1331 6 San Diego, California 92124-1331 7 Information (858) 467-262 8 CALNETS (8) 734-2952 9 7 10 APEARANCES 10 APEARANCES 11 10 12 DARD MEMBERS: 13 Wart Wart Main 14 Lockie Black-X- ware Quality 15 JoneMACHAIN, Chairma - Underginad Public	20		19	
TITE 9: 2 in Diego bay Selfment Cleanup Levels: (MABCU) 1 Netload Section 1 (Section 1 (Sectin 1 (Sectin (Sectin 1 (Section 1 (Section 1 (Sectin 1 (Section 1			20	
1 Instructive Resolution W0. 2008-1221 22 2 Boultwest Nation (frenative Resolution 23 2 Statuse (transitive Resolution 23 2 Statuse (transitive Resolution 24 2 Statuse (transitive Resolution 23 2 Statuse (transitive Resolution 24 2 REGONAL WATE QUALIFY CONTROL BOARD 3 3 SAN DIEGO, CALIFORNIA; WEDNESDAY, OCTOBER 11, 2000 4 5 CHAIRMAN BAGLIN; We will then proceed with Item 9, 5 San Diego, California 92124-1331 6 6 San Diego, California 92124-1331 6 7 Information: (838) 467-2952 7 8 CALNETE (8) 734-2952 7 9 APPEARANCES 10 10 APPEARANCES 10 11 10 APPEARANCES 12 BoARD MEMBERS MIR ROBERTUS: Mr. Chair, this item was last before 13 WARE RACIAL, Chair Con- Duchemed Public 14 LAURE BLACK - Ward Quality 15 Interns Natheight Government 16 BOARD MEMBERS			21	
B2. 2009-123) 23 24 25 25 Page 4 26 25 27 SAN DIEGO, CALIFORNIA 28 BEGIONAL WATER QUALITY CONTROL BOARD 3 SAN DIEGO, CALIFORNIA; WEDNESDAY, OCTOBER 11, 2000 3 SAN DIEGO, CALIFORNIA; WEDNESDAY, OCTOBER 11, 2000 4 1 5 9771 Clairemont Meas Boulevard, Suite A 6 San Diego, California 92124-1331 7 Information: (858) 467-2952 8 CHAIRMAN BAGLIN: We will then proceed with Item 9, 9 San Diego, California 91234-1331 10 APPEARANCES 11 BOARD MEMBERS: WAYNE BACLIN, Chairman - Municipal Government 11 BOARD MEMBERS: WAYNE BACLIN, Chairman - Municipal Government 11 12 12 BOARD MEMBERS: WAYNE BACLIN, Chairman - Municipal Government 11 13 12 BOARD MEMBERS: WAYNE BACLIN, Chairman - Municipal Government 11 14 12 BOARD MEMBERS: 13 BOERTUS: Executive		(Tentative Resolution No. 2000-122)		
24 25 1 STATE OF CALFORNIA 2 REGIONAL WATER QUALITY CONTROL BOARD 3 SAN DIEGO, CALFORNIA; WEDNESDAY, OCTOBER 11, 2000 4 3 5 9771 Clairemont Mesa Boulevard, Suite A 6 San Diego, California 92124-1331 7 Iaformation: (858) 467-2952 8 CALNETS: (8) 734-2952 9 APPEARANCES 10 APPEARANCES 11 SouthWatter, Chairman - Undeignade Public 12 BOARD MEMBERS: WAYNE BACLIN, chairman - Undeignade Public 13 TIDAAS B. DAY, Vicer Chairman - Undeignade Public 14 Southwest Marrine. 15 INDAAS B. DAY, Vicer Chairman - Undeignade Public 16 TIDAAS B. DAY, Vicer Chairman - Undeignade Public 17 INDAAS B. DAY, Vicer Chairman - Undeignade Public 18 TIDAAS B. DAY, Vicer Chairman - Undeignade Public 19 Vicer South Wert Users 10 APPEARANCES 11 TIDAAS B. DAY, Vicer Chairman - Undeignade Public 19 Vicer Chairman - Undeignade Public 10 TIDAAS B.	20			
25 1 STATE OF CALIFORNIA 2 BEGRONAL WATER QUALITY CONTROL BOARD 3 SAN DIEGO, CALIFORNIA; WEDNESDAY, OCTOBER 11, 2000 4 3 5 9771 Chiremont Mesa Boulevard, Suite A 6 San Diego, California 92124-1331 7 Information: (858) 467-2952 8 CALNETS: (8) 734-2952 9 7 10 APPEARANCES 11 BOARD MEMBERS: 12 BOARD MEMBERS: 13 TIMMAS A. DAY, VIC Chairman - Manicipal Government 14 APPEARANCES 15 ITEM 9 16 APPEARANCES 17 INOMAS ALACK - Water Quality 18 BOARD MEMBERS: 19 INAMAS - Water Quality 10 APPEARANCES 11 INOMAS - March Quality 12 At that time, the Board instructed me to 13 INOMAS - March Quality 14 germane to the cleanup levels and to bring it back at such 15 INOMAS - March Quality 16 INAMAS - March Quality 17 <th></th> <th></th> <th></th> <th></th>				
Page 2 Page 4 1 STATE OF CALIFORNIA 1 SAN DIEGO, CALIFORNIA; WEDNESDAY, OCTOBER 11, 2000 2 REGIONAL WATER QUALITY CONTROL BOARD 2 3 SAN DIEGO, CALIFORNIA; WEDNESDAY, OCTOBER 11, 2000 3 SAN DIEGO, CALIFORNIA 4 3 ITEM 9 4 3 ITEM 9 4 5 9771 Chiremont Mesa Boulevard, Suite A 5 CHAIRMAN BAGLIN: We will then proceed with Item 9, 6 San Diego, Chifornia 92124-1331 5 CHAIRMAN BAGLIN: We will then proceed with Item 9, 7 Information: (858) 467-2952 6 San Diego Bay Sectiment Cleanup Levels. Mr. Robertus? 8 CALNETE: (8) 734-2952 7 MR. ROBERTUS: Mr. Chair, this item was last before 9 the Board issued interim cleanup levels for the sediments 10 in two shipyards located in San Diego Bay, for NASSCO and 11 TOMMS BAGELRA: Water Quality 10 At that time, the Board instructed me to 14 LAURE BILAR: Network Quality 10 Southwest Marine. 15 JANCE KALK: Water Quality 10 At that time, the Board instructed me to 14 LAURE BILAR: Netwative Officar 13 proceed				
1 STATE OF CALFORNA 2 IEGIONAL WATER QUALITY CONTROL BOARD 3 SAN DIEGO REGION 4 3 5 9771 Chiremont Mesa Boulevard, Suite A 6 San Diego, California 92124-1331 7 Information: (858) 467-2952 8 CALNETS: (8) 744-2952 9 APPEARANCES 10 APPEARANCES 11 SOURD MEMBERS: WAYNE BACIR, Chairman - Municipal Government 10 APPEARANCES 11 Sourth Water Quility 12 BOARD MEMBERS: WAYNE BACIR, Chairman - Municipal Government 13 TIOMAS B. J.D.Y, Vieo Chairman - Municipal Government 14 LAURE BLACK: V atter Quility 15 JOIN M.NON - Ware Quility 16 12 16 FEARK PMENT: Industric Users 17 EXECUTIVE STAFF: 19 JOIN M.NOV WARE QUILY 19 FROME MEMBERS: 10 MAYNE EXCLEMA - Recensitive Officer 13 TOTOMANN - Ware QUILY 14 LAURE BLACK: V atter QUILY 15<			23	
2 REGIONL WATER QUALITY CONTROL BOARD 2 3 SAN DIEGO REGION 2 4 3 TEM 9 5 9771 Clairement Meaa Boulevard, Suite A 5 6 San Diego, California 92124-1331 5 7 Information: (858) 467-2952 6 8 CALNETS: (8) 734-2952 7 9 APPEARANCES 7 10 APPEARANCES 9 11 APPEARANCES 9 12 BOARD MEMBERS: 9 13 TIDMAS B. DAY, Vie Chairman - Multipal Government. 10 14 LAURIT KLLER. Necreation/Wildlife 11 15 JANET KELLER. Necreation/Wildlife 12 14 LAURIT MCREATE: 13 TIDMAS B. DAY, Vie Chairman - Multipal Government. 15 JANET KELLER. Necreation/Wildlife 12 At that time, the Board instructed me to 14 LAURIT MCREATE: 10 in two shipyards located in San Diego Bay, for NASSCO and 15 JANET KELLER. Necreation/Wildlife 12 At that time, the Board instructed me to 15 JOHN N. ROBERTUS: Executive Officer 13	1		age 2	Page 4
3 SAN DIEGO REGION 2 4 3 ITEM 9 5 9771 Clairemont Mesa Boulevard, Suits A 5 6 San Diego, California 92124-1331 5 7 Information: (858) 467-2952 6 8 CALNETS: (8) 734-2952 7 9 CALNETS: (8) 734-2952 7 9 the Board for decision on the 10th of March of 1999 when 10 APPEARANCES 9 11 BOARD MEMBERS: 9 WAYNE BAGLIK, Chairman - Municipal Government 11 13 THOMAS B. DAY, Vise Chairman - Municipal Government 12 14 LAURE BLACK, Water Quality 10 15 INMAT KELLER - Recreation/Wildlife 13 16 13 TIMEM S. Water Quality 15 MART KELLER - Recreation/Wildlife 14 16 15 time as that information could be put together, and we 17 EXECUTIVE STAFF: OUNSEL: 10 provided a briefing on our activities at our board meeting 10 OHYN M.KOHARDS 20 TATUR KOAR, Sonior Engineer and Ombudsman 18 TATURE KOAR, Sonior Engi	2	REGIONAL WATER QUALITY CONTROL BOARD	1	SAN DIEGO, CALIFORNIA; WEDNESDAY, OCTOBER 11, 2000
4 3 ITEM 9 5 9771 Clairemont Meaa Boulevard, Suite A 4 6 San Diego, California 92124-1331 5 7 Information: (858) 467-2952 6 8 CALNETS: (8) 734-2952 7 9 MR. ROBERTUS: Mr. Chair, this item was last before 10 APPEARANCES 9 11 10 APPEARANCES 11 11 10 12 BOARD MEMBERS: 10 WAYNE BACLIN, Chairman - Municipal Government 11 11 11 12 12 BOARD MEMBERS: 11 13 THOMAS B. DAY, Vice Chairman - Undesignated Public PHEANK PIERSALL, Industrial Water Users 14 LAURET BLACK: water Quality 10 proceed with efforts to find anything new that might be 14 LAURET BLACK: Water Quality 13 proceed with efforts to find anything new that might be 10 IANEY EKALLER - Recreation/Wildlife 14 germane to the cleanup levels and to bring it back at such 16 IMEM KACLARK, Senior Engineer and Ombudsman 13 Today Vicente Rodriguez is going to review 16	3		2	
5 9771 Clairemont Mesa Boulevard, Suite A 4 6 San Diego, California 92124-1331 5 7 Information: (858) 467-2952 6 8 CALNETS: (8) 734-2952 7 9 CALNETS: (8) 734-2952 7 9 APPEARANCES 9 10 APPEARANCES 9 11 10 Intromote Mesa Boulevard, Suite A 12 BOARD MEMBERS: 9 with VMER AGLIN, Chairman - Municipal Government 10 11 10 in two shipyards located in San Diego Bay, for NASSCO and 12 BOARD MEMBERS: 9 with VMER AGLIN, Chairman - Municipal Government 11 11 10 in two shipyards located in San Diego Bay, for NASSCO and 13 BOARD MEMBERS: 10 with Water Users 14 2 14 LAURE BLACK: water Quality 10 15 JOINN MAN- Water Quality 10 16 12 Statt BACK: water Quality 17 JOINN MEAN Senior Engineer and Ombudsman 18 18 AUTHUR KOBERTUS, Senistant Executive Officer			3	ITEM 9
6 San Diego, California 92124-1331 5 CHAIRMAN BAGLIN: We will then proceed with Item 9, 7 Information: (858) 467-2952 6 San Diego Bay Sediment Cleanup Levels. Mr. Robertus? 8 CALNETS: (8) 734-2952 7 MR. ROBERTUS: Mr. Chair, this item was last before 9 0 APPEARANCES 9 the Board for decision on the 10th of March of 1999 when 10 APPEARANCES 9 the Board for decision on the 10th of March of 1999 when 11 10 APPEARANCES 9 the Board for decision on the 10th of March of 1999 when 11 10 APPEARANCES 9 the Board for decision on the 10th of March of 1999 when 11 10 APPEARANCES 10 in two shipyards located in San Diego Bay, for NASSCO and 11 12 BOARD MEMBERS: 10 in two shipyards located in San Diego Bay, for NASSCO and 13 THOMAS B. DAY, Vice Chairman - Municipal Government 11 12 At that time, the Board instructed me to 14 LAURE BLACK. Water Quality 10 proceed with efforts to find anything new that might be 10 15 JOHN H. ROBERTUS, Executive Officer 16 provided a briefing on our activities at our b	5	9771 Clairemont Mesa Boulevard Suite A	4	
7Information: (858) 467-29526San Diego Bay Sediment Cleanup Levels. Mr. Robertus?8CALNETS: (8) 734-29527MR. ROBERTUS: Mr. Chair, this item was last before90APPEARANCES8the Board for decision on the 10th of March of 1999 when10APPEARANCES9the Board issued interim cleanup levels for the sediments1110Intervention of the sediments1012BOARD MEMBERS: WAYNE BAGLIN, Chairman - Municipal Government TRANK PIKRSALL - Industrial Water Users1213THOMAS B. DAY, Vice Chairman - Undesignated Public FRANK PIKRSALL - Industrial Water Users1214LAURE BLACK - Water Quality 	6		5	CHAIRMAN BAGLIN: We will then proceed with Item 9,
8 CALNETS: (8) 734-2952 7 MR. ROBERTUS: Mr. Chair, this item was last before 9 8 the Board for decision on the 10th of March of 1999 when 10 APPEARANCES 9 11 11 9 12 BOARD MEMBERS: 10 WAYNE BAGLIN, Chairman - Municipal Government 11 11 11 11 10 Not substrain a su			6	San Diego Bay Sediment Cleanup Levels. Mr. Robertus?
98the Board for decision on the 10th of March of 1999 when10APPEARANCES9the Board issued interim cleanup levels for the sediments1110in two shipyards located in San Diego Bay, for NASSCO and12BOARD MEMBERS: WAYNE BAGLIN, Chairman - Municipal Government111111Southwest Marine.12LAURE BLACK - Water Quality JOINN MINAN - Water Quality JOINN HIR OBERTUS, Executive Officer ARTHUR COE, Assistant Executive Officer ARTHUR COE, Assistant Executive Officer MICHAEL MCCANN, Senior Engineer and Ombudsman18Today Vicente Rodriguez is going to review10STATE BOARD STAFF COUNSEL: JOINN RICHARDS19the materials that have been sent to you for this meeting JOINN RICHARDS1021STATE BOARD STAFF COUNSEL: JOINN RICHARDS20today, and potentially there is an opportunity for the22232423argue to the cleanup levels for the two shipyards. So at this2423242423252441time, I'd like to turn the program over to Vicente			7	MR. ROBERTUS: Mr. Chair, this item was last before
999the Board issued interim cleanup levels for the sediments1110in two shipyards located in San Diego Bay, for NASSCO and12BOARD MEMBERS: WAYNE BAGLIN, Chairman - Municipal Government1113THOMAS B. DAY, Vice Chairman - Undesignated Public FRANK PIERSALL - Industrial Water Users1214LAURE BLACK - Water Quality JOHN MINAN - Water Quality1315JANET KELLER - Recreation/Wildlife141615time as that information could be put together, and we17EXECUTIVE STAFF: JOHN H. ROBERTUS, Executive Officer MCITAEL MCCANN, Senior Engineer and Ombudsman1618ANTHUR COE, Assistant Executive Officer MCITAEL MCCANN, Senior Engineer and Ombudsman1819STATE BOARD STAFF COUNSEL: JOHN RICHARDS1920today, and potentially there is an opportunity for the2121Board to adopt resolutions to establish cleanup levels that2323and be different from what were previously provided in the2423interim cleanup levels for the two shipyards. So at this2524time, I'd like to turn the program over to Vicente		CALNEIS: (6) / 34-2932	8	the Board for decision on the 10th of March of 1999 when
10AFFARANCES111110in two shipyards located in San Diego Bay, for NASSCO and12BOARD MEMBERS: WAYNE BAGLIN, Chairman - Municipal Government1113THOMAS B, DAY, Vice Chairman - Undesignated Public FRANK PHERSAIL - Industrial Water Users1214LAURE BLACK - Water Quality1315JANET KELLER - Recreation/Wildlife141615time as that information could be put together, and we17EXECUTIVE STAFF: JOHN H. ROBERTUS, Executive Officer1618ATTHR COC, Assistant Executive Officer JOHN N. ROBERTUS, Executive Officer1719I ANET KELLER - Recreation/Wildlife1810TOday Vicente Rodriguez is going to review19Grant BERGERTUS, Executive Officer JOHN RICHARDS1820STATE BOARD STAFF COUNSEL: JOHN RICHARDS1921the materials that have been sent to you for this meeting 202223today, and potentially there is an opportunity for the232423interim cleanup levels for the two shipyards. So at this2423interim cleanup levels for the two shipyards. So at this2524time, I'd like to turn the program over to Vicente			1	
12 BOARD MEMBERS: WAYNE BAGLIN, Chairman - Municipal Government 11 13 THOMAS B. DAY, Vice Chairman - Undesignated Public FRANK PIERSALL. Industrial Water Users 14 LAURIE BLACK - Water Quality 15 JANET KELLER - Recreation/Wildlife 16 13 17 EXECUTIVE STAFF: 19 JOHN H. ROBERTUS, Executive Officer 18 Today Vicente Rodriguez is going to review 19 Today Straff Counsel: 10 Straff Counsel: 10 Board to adopt resolutions to establish cleanup levels that 21 Straff Counsel: 22 23 23 24 24 23 25 24		APPEARANCES	1	^
12BOACD MANNE BACLIN, chairman - Municipal Government13THOMAS B. DAY, Vice Chairman - Undesignated PublicFRANK PERSALL, industrial Water Users1214LAURLE BLACK - Water Quality15JANET KELLER - Recreation/Wildlife161317EXECUTIVE STAFF.19JOHN H. ROBERTUS, Executive Officer19AKT TE BOARD STAFF COUNSEL:10STATE BOARD STAFF COUNSEL:10JOHN RICHARDS21STATE BOARD STAFF COUNSEL:10JOHN RICHARDS2221232224232524252426242725				
 FRANK PIERSALL - Industrial Water Users LAURE BLACK - Water Quality JANET KELLER - Recreation/Wildlife JANET KELLER - Recreation/Wildlife EXECUTIVE STAFF: JOHN H. ROBERTUS, Executive Officer RATHUR COE, Assistant Executive Officer MICHAEL MCCANN, Senior Engineer and Ombudsman Today Vicente Rodriguez is going to review the materials that have been sent to you for this meeting today, and potentially there is an opportunity for the Board to adopt resolutions to establish cleanup levels that may be different from what were previously provided in the interim cleanup levels for the two shipyards. So at this time, I'd like to turn the program over to Vicente 		WAYNE BAGLIN, Chairman - Municipal Government		
14LAURE BLACK - Water Quality JOINT MIXAN - Water Quality13protected with chronists to find alrything flow that highly the germane to the cleanup levels and to bring it back at such1614germane to the cleanup levels and to bring it back at such1615time as that information could be put together, and we17EXECUTIVE STAFF: JOHN H. ROBERTUS, Executive Officer MICHAEL MCCANN, Senior Engineer and Ombudsman1619EXECUTIVE STAFF COUNSEL: JOHN RICHARDS1720STATE BOARD STAFF COUNSEL: JOHN RICHARDS1821Today Vicente Rodriguez is going to review22211923232424232525241426242725	13	THOMAS B. DAY, Vice Chairman - Undesignated Public FRANK PIERSALL - Industrial Water Users		
1615time as that information could be put together, and we17EXECUTIVE STAFF: JOHN H. ROBERTUS, Executive Officer1618ARTHUR COE, Assistant Executive Officer MICHAEL MCCANN, Senior Engineer and Ombudsman1719Ist month.1810Today Vicente Rodriguez is going to review20STATE BOARD STAFF COUNSEL: JOHN RICHARDS1921Intervine Control1922Intervine Control1923Intervine Control1024Intervine Control1025Intervine Control1026Intervine Control1027Intervine Control1028Intervine Control1029Intervine Control1020Intervine Control1021Intervine Control1022Intervine Control1023Intervine Control1024Intervine Control1025Intervine Control1026Intervine Control1027Intervine Control1028Intervine Control1029Intervine Control1020Intervine Control1021Intervine Control1022Intervine Control1023Intervine Control1024Intervine Control1025Intervine Control1026Intervine Control1027Intervine Con	14			· · · · ·
 17 EXECUTIVE STAFF: JOHN H. ROBERTUS, Executive Officer 18 ARTHUR COE, Assistant Executive Officer 19 MICHAEL MCCANN, Senior Engineer and Ombudsman 20 STATE BOARD STAFF COUNSEL: JOHN RICHARDS 21 Today Vicente Rodriguez is going to review 22 Endition of the materials that have been sent to you for this meeting 23 today, and potentially there is an opportunity for the 24 Endities and the material of the m	15	JANET KELLER - Recreation/Wildlife		
JOHN H. ROBERTUS, Executive Officer ARTHUR COE, Assistant Executive Officer MICHAEL MCCANN, Senior Engineer and Ombudsman17last month.1918Today Vicente Rodriguez is going to review20STATE BOARD STAFF COUNSEL: JOHN RICHARDS19the materials that have been sent to you for this meeting2120STATE BOARD STAFF COUNSEL: JOHN RICHARDS20today, and potentially there is an opportunity for the222120Board to adopt resolutions to establish cleanup levels that23232423242423interim cleanup levels for the two shipyards. So at this2524time, I'd like to turn the program over to Vicente	16			
18 ARTHUR COE, Assistant Executive Officer 19 MICHAEL McCANN, Senior Engineer and Ombudsman 19 18 Today Vicente Rodriguez is going to review 20 STATE BOARD STAFF COUNSEL: 19 21 JOHN RICHARDS 10 22 21 10 23 20 today, and potentially there is an opportunity for the 23 23 24 24 25 24 25 24 24	17			
1918Foddy Vreene Rodriguez is going to review20STATE BOARD STAFF COUNSEL: JOHN RICHARDS19the materials that have been sent to you for this meeting 202119the materials that have been sent to you for this meeting 2020222120today, and potentially there is an opportunity for the 2123232123242323252423252424262424272524282929202020212122212323242325242624272528292920292020202121222123212423252426212721282229212921202121222223232424252524262127222824292129212021212222232324242525242625	18	ARTHUR COE, Assistant Executive Officer		
21JOHN RICHARDS20today, and potentially there is an opportunity for the2221Board to adopt resolutions to establish cleanup levels that232324232424232524242624242725242829292029202010201021102210231024102510261027102810291029102010201021102210231024102510261027102810291029102910201020102110221023102410251020102110211022102310241025102410251026102710281029102910201020102110	19		18	
2120today, and potentially there is an opportunity for the2221Board to adopt resolutions to establish cleanup levels that23222324232325242425242426242725	20		19	, , ,
2322may be different from what were previously provided in the2423interim cleanup levels for the two shipyards. So at this2524time, I'd like to turn the program over to Vicente	21	JOHN KICHAKDS	20	today, and potentially there is an opportunity for the
2423 interim cleanup levels for the two shipyards. So at this2524252426242725	22		21	Board to adopt resolutions to establish cleanup levels that
2423 interim cleanup levels for the two shipyards. So at this2524252426242725	23		22	may be different from what were previously provided in the
25 24 time, I'd like to turn the program over to Vicente	24		23	
	2.5		24	
			25	

 Martin M Martin Ma Martin Ma Martin Ma Martin Martin

Page 1 - Page 4

		Condenselt ^{1M}					
	Page 5		Page 7				
1	VICENTE RODRIGUEZ,	1	three reference stations. And in trying to find out what				
2	MR. RODRIGUEZ: First of all, I'd like to let you	2	are background numbers, what numbers would be at the				
3	know that Alan is handing you my slides. Good morning, my	3	shipyards if the shipyards were not there, what we did is				
4	name is Vicente Rodriguez. I'm a water resource control	4	we took a look at these three reference stations that are				
5	engineer with the Regional Board staff.	5	defined in the shipyards' and boatyards' NPDES permit to				
6	This morning I will be presenting Item 9,	6	see what the condition of the sediments are at other				
7	the Board's consideration of adopting resolution	7	locations.				
8	Nos. 2000-122 and 2000-123 which establishes sediment	8	What we did is we tried to find a reference				
9	cleanup levels for National Steel & Ship Building Company	9	station that would be most similar to the watershed or the				
10	and Southwest Marine shipyards. Tom Alo and Alan Monji are	10	contribution of the storm drains at those sites, and we				
11	also here today to assist me in the presentation.	11	looked at storm water data at the two shipyards, and we did				
12	Today I will cover these five topics: why	12	10 comparisons or 10 chemical concentrations for each				
13	are we here today, additional clarification of the cleanup	13	shipyard, and we compared those chemical concentrations to				
14	levels, Regional Board legal obligations and authority,	14	each of the reference stations. And then we looked at the				
15	options available to the Regional Board, and various	15	ones that were the most similar, and reference station				
16	outcomes from selection of the available options.	16	No. 3 had 70 percent compared to the other two references.				
17	It looks like we're having technical	17	And the way we determined that that was the				
18	problems with the computer. I'll just go ahead and	18	most similar is by doing a statistical analysis to see if				
19	continue off the slides that we handed to you.	19	there was a statistical difference or a significant				
20	Why are we here today? We're here because	20	difference, I should say, between the two comparisons.				
21	of two reasons: one, there are elevated concentrations of	21	CHAIRMAN BAGLIN: What's "S" and "N"?				
22	chemicals at the shipyards, and the second reason is a	22	MR. RODRIGUEZ: Oh, the "S" means that there was				
23	follow-up to a previous board meeting to bring this back to	23	not how many comparisons were not significantly				
24	the Board.	24	different for Southwest Marine, and the "N" is for NASSCO.				
25	The slide that's up right now shows the two	25	So the formulas there shows that for example				
	Page 6		Page 8				
1	shipyards located within San Diego Bay. They are located	1	reference station No. 1, Southwest Marine had 5 comparisons				
2	approximately between Campbell Shipyard and the Navy	2	out of 10 that were not significantly different, and				
3	facility by the Coronado Bay Bridge.	3	NASSCO had 6 comparisons that were not significantly				
4	The two pull-out boxes show Southwest	4	different. That process was done for each of the three				
5	Marine's site and NASSCO's site. The area in green shows	5	reference stations, and that's how the 70 percent was				
6	the aerial extent of contamination above ERM levels, and I	6	generated.				
7	will explain in more detail what an ERM is and why we use	7	DR. DAY: So roughly speaking, the combination of				
8	that as an indicator.	8	Southwest and NASSCO is 55 percent of the reference				
9	As I mentioned earlier, on March 10th 1999	9	station; is that what that's supposed to mean?				
10	the Regional Board adopted two resolutions: Resolution	10	MR. RODRIGUEZ: Could you ask your question again?				
11	99-12 and Resolution 99-20. Both of these resolutions	11	DR. DAY: I'm trying to understand what the				
12	established interim cleanup numbers for the two shipyards.	12	55 percent				
13	Also, at the March '99 board meeting, the	13	MR. RODRIGUEZ: 100 percent would mean they're very				
14		14	similar. Zero percent would mean they are very different.				
15	a peer review on using the interim cleanup numbers at the	15	DR. DAY: Thank you.				
16	two other shipyards and to follow it up with the workshop.	16	MR. RODRIGUEZ: So the background numbers listed in				
17	The Regional Board also directed the executive officer to bring this item back to the Board with its discoveries	17	the staff report are derived from reference station No. 3				
18	bring this item back to the Board with its discoveries,	18	because it's the most similar.				
19 20	with its findings. This next set of slides will discuss the	19	The other cleanup level discussed in the				
		20	staff report are ERMs, and ERMs are a screening tool.				
21 22	various cleanup level options, and basically these cleanup	21	ERMs, it's a national data base that was developed to help				
22	level options presented in the staff report are derived	22	give perspective on chemical concentrations when you have				
23 24	from these three approaches: background, effects range median and AETS.	23	no biological data. So when you have that information, you				
24	On this slide you can see that there are	24	can look at the ERM and it can give you a perspective on				
25	On this since you can see that there are	25	whether if the concentration is at a level of concern.				

Page 5 - Page 8

••••

and a second state and the second second

جيڪنام	Conde	nse	<u>л</u>
	Page 9		Page 11
1	This slide shows how an ERM is developed.	1	MR. RODRIGUEZ: It kills animals.
2	There are green and red dots plotted on this chart, and	2	The apparent effects threshold is defined by
3	each dot represents a study done somewhere in the U.S., and	3	looking at the highest of by looking at the highest no
4	the dot's concentration represents at what level was there	4	observed adverse effect. That's what this green dot here
5	an adverse effect in that study.	5	represents. It's the highest of all these other green
6	If you rank the level of concentrations from	6	dots, and that's the point at which an AET is defined.
7	low to high, and you pick the middle number, that defines	7	Above that it's unknown whether there's
8	the ERM. So 50 percent below the ERM are there are	8	adverse effects. So that's the apparent effects threshold
9	significant effects, 50 percent below and 50 percent above,	9	that's defined as the AET. So if you look at the bar at
10	and the way it's shown on this graph is the number of red	10	the bottom where there is the toxicity observed, the two on
11	dots in the green box is equal to the number of red dots in	11	the left were probably due to something else besides
12	the red box. Like I said, this is an example of how an ERM	12	copper. The two on the right were probably due to copper.
13	is developed.	13	The reason that's so is because at these
14	CHAIRMAN BAGLIN: Vicente, on the ERMs, in the	14	copper concentrations, there was no toxicity observed.
15	information that was provided to us there was some	15	That's the process behind an AET. You'll also hear about
16	suggestion that this was a scientific analysis, but this	16	lowest AET, and this is really how the Campbell's cleanup
17	system was not necessarily meant to establish cleanup	17	numbers were developed.
18 19	levels. MR. RODRIGUEZ: That's correct. The ERM is used as	18	This next graph shows a graphical example.
		19	These are not directly from Campbell's numbers. They were
20 21	a screening tool to help give you perspective on a concentration number when there is no biological data.	20	just put up there as an example. There are several
22	One of the reasons why we included it in the	21 22	different tests that are run to generate an AET for each one of those tests. So you'll have tests A, B, C and D,
23	staff report is to give you that perspective, and also	22	and each one of those will generate a different AET because
24	there is no biological data at the shipyards right now.	24	each test has a different sensitivity.
25	This next cleanup level I'll be going into	25	Then to address the lowest sensitivity, the
1	Page 10 some detail because you'll be hearing a lot about AETs, and		Page 12
2	so I'll try to explain what an AET is. I'm also going to	$\begin{vmatrix} 1\\2 \end{vmatrix}$	lowest AET is selected, and that is the cleanup level that was used at Campbell by selecting the lowest AET of
3	try and explain the lowest AET, which you may hear come up	$\begin{vmatrix} 2\\ 3 \end{vmatrix}$	multiple toxicity tests.
4	with other people speaking, toxicity tests used in deriving	4	And to kind of address some of the questions
5	that AET, and why even use an AET, why are we proposing the		that Dr. Day just brought up, there's different types of
6	AET that is before you.	6	
7	This next slide comes out of Campbell's work	7	stick in the water or sediment to see if it's toxic or not.
8	plan. I have it up here to kind of walk you through how	8	You expose sediments to organisms, and then following
9	Campbell's AET was developed. The yellow bar up there	9	certain protocols on the number that die or stop growing,
10	represents the concentration of range of the 14 stations	10	you can say there's toxicity or there isn't toxicity.
11	that were the 14 samples at the stations taken at	11	And these are examples of different types of
12	Campbell.	12	tests and protocol: polychaete, amphipod, bivalve,
13	The green dots represent the concentrations	13	echinoderms, microtox, benthic infauna abundance, and these
14	at which there was no toxicity observed. The red dots	14	marine organisms that are, like I mentioned, exposed to the
15	represent where there was toxicity observed. And this next	15	sediments, and then that's how toxicity is determined.
16	slide will break those sample points out. So, again, the	16	After you run one of these tests, it's either a green dot
17	green dots represent where there was no toxicity observed,	17	or it's a red dot.
18	and the red dots represent where there was toxicity	18	DR. DAY: And you get the number from the feds or
19	observed.	19	something like that?
20	DR. DAY: Toxicity is defined how?	20	MR. RODRIGUEZ: These particular tests were
21	MR. RODRIGUEZ: Toxicity is defined there's	21	recommended by the Puget Sound Estuary Program in the State
22	different tests that are run to determine what toxicity is.	22	of Washington.
23	I can go into detail now, or we can wait a few more slides.	23	Toxicity tests that are considered in the
24	DR. DAY: Does it kill animals, or is it just a	24	staff report are pulled from the previous slide:
25	concentration?	25	polychaete, amphipod, bivalves and benthic infauna
			Dage 0 Dage 12

Page 9 - Page 12

	Conde	nse	At
	Page 13		Page 15
1	abundance.	1	are brought into this picture.
2	So the next question is why use an AET, and	2	These next slides will look at the options
3	to kind of help address this question, I'm going to go	3	the Regional Board has on staff's recommendations. There
4	ahead and skip on to the next slide before answering it	4	are basically two actions the Board can take. One action,
5	which talks about the Regional Board's legal authority on	5	the Regional Board can select cleanup levels at the next
6	sediment cleanup levels.	6	board meeting. Or since there is no biological data at the
7	Here's a concept diagram of State Board	7	shipyards, the Regional Board can direct the shipyards to
8	Resolution No. 92-49. There's a lot of information here,	8	go back and do a full comprehensive study and select a
9	so we'll just focus on two defining lines: the blue	9	cleanup level after that study is complete.
10	background line on the right-hand side and the red	10	If we focus in on each of these individual
11	beneficial uses line on the left side.	11	actions, there are several options available to the Board.
12	In short, 92-49 says that cleanup levels can	12	The Board can set up cleanup levels somewhere near
13	not be more stringent than background and cannot cause or	13	background which would be the blue background line, or they
14	threaten to cause a condition of pollution. Pollution is	14	can set it at the beneficial uses line which I introduced
15	defined as a condition at which beneficial uses are	15	to you as being the AET.
16	impaired.	16	If the Regional Board picks background or
17	We've already defined the blue line earlier	17	somewhere near background, staff recommends that no
18	when we were talking about reference station No. 3. We're	18	additional studies would be necessary since there would be
19	using reference station No. 3 to say this is where the	19	an extreme level the whole amount of contaminants would
20	level of concentration for background is at. However, we	20	be removed and staff would not believe there would be any
21	have not done that for the red line.	21	contaminants left to impact beneficial uses.
22	There are basically two beneficial uses that	22	However, if the Regional Board picks at the
23	will define that red beneficial uses line: one, the marine	23	red line at the beneficial uses, and uses the Campbell AETs
24	habitat and, two, human consumption of fish, shellfish or	24	as the guiding number to set the cleanup levels because
25	other organisms. First let's focus on human consumption of	25	there are no biological tests at the site, staff recommends
	Page 14		Page 16
1	fish. The concern here is that contaminants in the	1	that there be a pre-sampling program. And then based on
2	sediments will bioaccumulate and biomagnify at higher and	2	the results of the pre-sampling program, the shipyards
3	higher levels in the organisms that will be harmful to	3	would dredge.
4	humans.	4	And, basically, action No. 2 would be a full
5	Based on the information gathered at	5	comprehensive study where the shipyards would not base
6	Campbell Shipyard when their cleanup level was established	6	their dredging on Campbell's AETs, instead they would
7	and the California Toxics Rule, we assume that	7	develop their own AETs independent of Campbell's data.
8	bioaccumulation will not occur at the shipyards at levels	8	These next graphs are intended to help you
9	higher than background. However, staff is recommending	9	make a decision. They look at the options in a cost curve,
10	that bioaccumulation studies be done at the shipyards to	10	in cost versus volume of sediments to be dredged. Now that
11	confirm this assumption.	11	we've already defined that the cleanup is somewhere between
12	The second beneficial use that I mentioned	12	the background line and beneficial uses line, you can see
13	earlier has to do with concern about the protection of	13	the four options in between this range and the fifth option
14	marine habitat. Again, based on studies done at Campbell	14	of no action being outside that range.
15	Shipyard, staff believes that this will be the driving	15	At this time, it might also be useful when
16	force, this will be the beneficial use that will be the	16	you're looking at this graph to look at tables 1 and 2 that
17	driving force for setting up a cleanup level.	17	were included in the staff report. This information, this
18	So the question is at what concentration is	18	graph is derived from the tables where you have the volume
19	the beneficial use at what concentration is the	19	of sediments to be dredged at the bottom and cost, and you
20	beneficial use for marine habitat impacted? And the answer	20	can see where dredging to cleanup levels set at the
21	is we don't know, which leads us back to the previous	21	Campbell or nearest Campbell is somewhere in the \$2 million
22	question as to why AETS.	22	mark for NASSCO. And if it's set at ERMs, it's somewhere
23	AETs are a tool to help us find out at what	23	around the \$8 million mark, and background would be
24	concentration levels impact the marine habitat which, in	24	somewhere above the \$12 million mark.
25	turn, defines the beneficial use line and that's why AETs	25	DR. DAY: what's the red vertical line?
			Dago 12 Dago 16

and the Matter Street and

Page 13 - Page 16

	Conde		,1 v
	Page 17		Page 19
1	MR. RODRIGUEZ: The red vertical line is the	1	This is where ERMs come in. You get an ERM
2	beneficial uses line. In other words, that's the AET line.	2	and you look at it, and you compare it to the concentration
3	In this particular instance, it's the Campbell's AET. If	3	that you have, and it tells you is it on the high end or is
4	you see, this red dot right here represents Campbell's	4	it on the low end compared to the ERM.
5	AETs.	5	Now, once you have biological testing, ERMs
6	MR. MINAN: Excuse me, I have a question. How did	6	aren't I don't want to say as important, but they don't
7	you determine the economic cost of obtaining background	7	carry the same weight because ERM is derived from data at
8	levels?	8	other places in the U.S.
9	MR. RODRIGUEZ: All this data was provided to us by	9	• This last slide talks about the practicality
10	the shipyards. We told them if the Board selected a	10	of the decisions you'll make, what are the outcomes. If
11	cleanup level at, let's say, background, how much volume	11	the Regional Board in November selects a cleanup level at
12	would you be dredging and how much would that cost you.	12	background or near background like ERMs, then no additional
13	We asked them that information for all the	13	studies will be necessary and the shipyards can begin
14	levels at both NASSCO and Southwest Marine, and they	14	immediate dredging.
15	provided us that information, and then we summarized it in	15	If the Board selects numbers at the
16	the tables for you.	16	beneficial uses line using the Campbell AET numbers or
17	CHAIRMAN BAGLIN: Vicente, a follow-up question to	17	somewhere near the Campbell AET numbers like 20 percent,
18	that, did they provide detailed information or just the	18	then staff recommends that the shipyards do pre-sampling,
19	ultimate numbers?	19	biological sampling where there will be a limited amount of
20	MR. RODRIGUEZ: Just the ultimate numbers.	20	testing that would not be required for the full
21	This slide is for Southwest Marine; the	21	comprehensive analysis.
22	previous one was for NASSCO. And just due to the size of	22	Then the results of that pre-sampling will
23	the facility, NASSCO's background was somewhere over here.	23	determine whether if the results come back that it is
24	So they would be dredging more than Southwest Marine.	24	not toxic, then they can begin testing, I mean, begin
25	Southwest Marine is over here because they're a smaller	25	dredging. If they come back that they are toxic, then
	Page 18		Page 20
1	facility.	1	additional sampling will be necessary.
2	DR. DAY: Remind me, the AET is without any	2	And then the third option I have listed is
3	biological testing, and the ERM is with biological testing?	3	requiring the shipyards to do a full comprehensive analysis
4	MR. RODRIGUEZ: NO. AETS maybe I should back up	4	to develop their own site-specific AET independent of
5	a little bit. AETs are developed by doing biological	5	Campbell's data. Then once the result of that study is
6	testing; however, at the shipyards, Southwest Marine and	6	complete, we would bring it back before you for you to make
7	NASSCO, there has been no biological testing, and instead		1
8		7	a decision on cleanup numbers.
	are relying on biological testing done at a nearby shipyard	8	This concludes my presentation. Are there
9	are relying on biological testing done at a nearby shipyard which would be Campbell.	9	This concludes my presentation. Are there any questions?
10	are relying on biological testing done at a nearby shipyard which would be Campbell. DR. DAY: But using the chemical composition of	9 10	This concludes my presentation. Are there any questions? CHAIRMAN BAGLIN: I'll ask a question. Vicente,
10 11	are relying on biological testing done at a nearby shipyard which would be Campbell. DR. DAY: But using the chemical composition of those?	9 10 11	This concludes my presentation. Are there any questions? CHAIRMAN BAGLIN: I'll ask a question. Vicente, I'm not sure whether it's you or Mr. Richards that might
10 11 12	are relying on biological testing done at a nearby shipyard which would be Campbell. DR. DAY: But using the chemical composition of those? MR. RODRIGUEZ: Yes. They have no biological	9 10 11 12	This concludes my presentation. Are there any questions? CHAIRMAN BAGLIN: I'll ask a question. Vicente, I'm not sure whether it's you or Mr. Richards that might help me out on this. We have just gone through a science
10 11 12 13	are relying on biological testing done at a nearby shipyard which would be Campbell. DR. DAY: But using the chemical composition of those? MR. RODRIGUEZ: Yes. They have no biological testing, but they have gone out there and taken chemistry	9 10 11 12 13	This concludes my presentation. Are there any questions? CHAIRMAN BAGLIN: I'll ask a question. Vicente, I'm not sure whether it's you or Mr. Richards that might help me out on this. We have just gone through a science class a little bit on this, and we had a brief mention of
10 11 12 13 14	are relying on biological testing done at a nearby shipyard which would be Campbell. DR. DAY: But using the chemical composition of those? MR. RODRIGUEZ: Yes. They have no biological testing, but they have gone out there and taken chemistry sampling. Because there is no biological testing, that's	9 10 11 12 13 14	This concludes my presentation. Are there any questions? CHAIRMAN BAGLIN: I'll ask a question. Vicente, I'm not sure whether it's you or Mr. Richards that might help me out on this. We have just gone through a science class a little bit on this, and we had a brief mention of economics in it. And in some of the information that's
10 11 12 13 14 15	are relying on biological testing done at a nearby shipyard which would be Campbell. DR. DAY: But using the chemical composition of those? MR. RODRIGUEZ: Yes. They have no biological testing, but they have gone out there and taken chemistry sampling. Because there is no biological testing, that's why in the staff report staff recommends that it not be as	9 10 11 12 13 14 15	This concludes my presentation. Are there any questions? CHAIRMAN BAGLIN: I'll ask a question. Vicente, I'm not sure whether it's you or Mr. Richards that might help me out on this. We have just gone through a science class a little bit on this, and we had a brief mention of economics in it. And in some of the information that's been provided to us, it's referring to Water Code Section
10 11 12 13 14 15 16	are relying on biological testing done at a nearby shipyard which would be Campbell. DR. DAY: But using the chemical composition of those? MR. RODRIGUEZ: Yes. They have no biological testing, but they have gone out there and taken chemistry sampling. Because there is no biological testing, that's why in the staff report staff recommends that it not be as comprehensive as if they were developing their own AETS,	9 10 11 12 13 14 15 16	This concludes my presentation. Are there any questions? CHAIRMAN BAGLIN: I'll ask a question. Vicente, I'm not sure whether it's you or Mr. Richards that might help me out on this. We have just gone through a science class a little bit on this, and we had a brief mention of economics in it. And in some of the information that's been provided to us, it's referring to Water Code Section 13304, as it's stated in one letter that we get, that
10 11 12 13 14 15	are relying on biological testing done at a nearby shipyard which would be Campbell. DR. DAY: But using the chemical composition of those? MR. RODRIGUEZ: Yes. They have no biological testing, but they have gone out there and taken chemistry sampling. Because there is no biological testing, that's why in the staff report staff recommends that it not be as	9 10 11 12 13 14 15 16 17	This concludes my presentation. Are there any questions? CHAIRMAN BAGLIN: I'll ask a question. Vicente, I'm not sure whether it's you or Mr. Richards that might help me out on this. We have just gone through a science class a little bit on this, and we had a brief mention of economics in it. And in some of the information that's been provided to us, it's referring to Water Code Section 13304, as it's stated in one letter that we get, that mandates that when waters are discharged to the state that
10 11 12 13 14 15 16 17	are relying on biological testing done at a nearby shipyard which would be Campbell. DR. DAY: But using the chemical composition of those? MR. RODRIGUEZ: Yes. They have no biological testing, but they have gone out there and taken chemistry sampling. Because there is no biological testing, that's why in the staff report staff recommends that it not be as comprehensive as if they were developing their own AETS, but doing some type of pre-sampling to show that at low	9 10 11 12 13 14 15 16 17 18	This concludes my presentation. Are there any questions? CHAIRMAN BAGLIN: I'll ask a question. Vicente, I'm not sure whether it's you or Mr. Richards that might help me out on this. We have just gone through a science class a little bit on this, and we had a brief mention of economics in it. And in some of the information that's been provided to us, it's referring to Water Code Section 13304, as it's stated in one letter that we get, that mandates that when waters are discharged to the state that are pollutants, they have to be cleaned up by the
10 11 12 13 14 15 16 17 18	are relying on biological testing done at a nearby shipyard which would be Campbell. DR. DAY: But using the chemical composition of those? MR. RODRIGUEZ: Yes. They have no biological testing, but they have gone out there and taken chemistry sampling. Because there is no biological testing, that's why in the staff report staff recommends that it not be as comprehensive as if they were developing their own AETS, but doing some type of pre-sampling to show that at low levels it's not toxic. DR. DAY: And ERMs are	9 10 11 12 13 14 15 16 17 18 19	This concludes my presentation. Are there any questions? CHAIRMAN BAGLIN: I'll ask a question. Vicente, I'm not sure whether it's you or Mr. Richards that might help me out on this. We have just gone through a science class a little bit on this, and we had a brief mention of economics in it. And in some of the information that's been provided to us, it's referring to Water Code Section 13304, as it's stated in one letter that we get, that mandates that when waters are discharged to the state that are pollutants, they have to be cleaned up by the discharger.
10 11 12 13 14 15 16 17 18 19	are relying on biological testing done at a nearby shipyard which would be Campbell. DR. DAY: But using the chemical composition of those? MR. RODRIGUEZ: Yes. They have no biological testing, but they have gone out there and taken chemistry sampling. Because there is no biological testing, that's why in the staff report staff recommends that it not be as comprehensive as if they were developing their own AETs, but doing some type of pre-sampling to show that at low levels it's not toxic.	9 10 11 12 13 14 15 16 17 18	This concludes my presentation. Are there any questions? CHAIRMAN BAGLIN: I'll ask a question. Vicente, I'm not sure whether it's you or Mr. Richards that might help me out on this. We have just gone through a science class a little bit on this, and we had a brief mention of economics in it. And in some of the information that's been provided to us, it's referring to Water Code Section 13304, as it's stated in one letter that we get, that mandates that when waters are discharged to the state that are pollutants, they have to be cleaned up by the discharger. And then there is a suggestion that State
10 11 12 13 14 15 16 17 18 19 20	are relying on biological testing done at a nearby shipyard which would be Campbell. DR. DAY: But using the chemical composition of those? MR. RODRIGUEZ: Yes. They have no biological testing, but they have gone out there and taken chemistry sampling. Because there is no biological testing, that's why in the staff report staff recommends that it not be as comprehensive as if they were developing their own AETS, but doing some type of pre-sampling to show that at low levels it's not toxic. DR. DAY: And ERMS are MR. RODRIGUEZ: The ERMS, there is no biological	 9 10 11 12 13 14 15 16 17 18 19 20 	This concludes my presentation. Are there any questions? CHAIRMAN BAGLIN: I'll ask a question. Vicente, I'm not sure whether it's you or Mr. Richards that might help me out on this. We have just gone through a science class a little bit on this, and we had a brief mention of economics in it. And in some of the information that's been provided to us, it's referring to Water Code Section 13304, as it's stated in one letter that we get, that mandates that when waters are discharged to the state that are pollutants, they have to be cleaned up by the discharger. And then there is a suggestion that State Board Resolution 92-49 actually requires dischargers to
10 11 12 13 14 15 16 17 18 19 20 21	are relying on biological testing done at a nearby shipyard which would be Campbell. DR. DAY: But using the chemical composition of those? MR. RODRIGUEZ: Yes. They have no biological testing, but they have gone out there and taken chemistry sampling. Because there is no biological testing, that's why in the staff report staff recommends that it not be as comprehensive as if they were developing their own AETs, but doing some type of pre-sampling to show that at low levels it's not toxic. DR. DAY: And ERMs are MR. RODRIGUEZ: The ERMs, there is no biological testing. That's why ERMs are used as a tool. ERMs, when	 9 10 11 12 13 14 15 16 17 18 19 20 21 	This concludes my presentation. Are there any questions? CHAIRMAN BAGLIN: I'll ask a question. Vicente, I'm not sure whether it's you or Mr. Richards that might help me out on this. We have just gone through a science class a little bit on this, and we had a brief mention of economics in it. And in some of the information that's been provided to us, it's referring to Water Code Section 13304, as it's stated in one letter that we get, that mandates that when waters are discharged to the state that are pollutants, they have to be cleaned up by the discharger. And then there is a suggestion that State
10 11 12 13 14 15 16 17 18 19 20 21 22	are relying on biological testing done at a nearby shipyard which would be Campbell. DR. DAY: But using the chemical composition of those? MR. RODRIGUEZ: Yes. They have no biological testing, but they have gone out there and taken chemistry sampling. Because there is no biological testing, that's why in the staff report staff recommends that it not be as comprehensive as if they were developing their own AETS, but doing some type of pre-sampling to show that at low levels it's not toxic. DR. DAY: And ERMS are MR. RODRIGUEZ: The ERMS, there is no biological testing. That's why ERMs are used as a tool. ERMs, when you have a chemistry concentration number, but you don't	 9 10 11 12 13 14 15 16 17 18 19 20 21 22 	This concludes my presentation. Are there any questions? CHAIRMAN BAGLIN: I'll ask a question. Vicente, I'm not sure whether it's you or Mr. Richards that might help me out on this. We have just gone through a science class a little bit on this, and we had a brief mention of economics in it. And in some of the information that's been provided to us, it's referring to Water Code Section 13304, as it's stated in one letter that we get, that mandates that when waters are discharged to the state that are pollutants, they have to be cleaned up by the discharger. And then there is a suggestion that State Board Resolution 92-49 actually requires dischargers to clean up to background levels for the highest water quality
10 11 12 13 14 15 16 17 18 19 20 21 22 23	are relying on biological testing done at a nearby shipyard which would be Campbell. DR. DAY: But using the chemical composition of those? MR. RODRIGUEZ: Yes. They have no biological testing, but they have gone out there and taken chemistry sampling. Because there is no biological testing, that's why in the staff report staff recommends that it not be as comprehensive as if they were developing their own AETS, but doing some type of pre-sampling to show that at low levels it's not toxic. DR. DAY: And ERMS are MR. RODRIGUEZ: The ERMS, there is no biological testing. That's why ERMs are used as a tool. ERMS, when you have a chemistry concentration number, but you don't have biological information. You don't know if it's toxic	 9 10 11 12 13 14 15 16 17 18 19 20 21 22 23 	This concludes my presentation. Are there any questions? CHAIRMAN BAGLIN: I'll ask a question. Vicente, I'm not sure whether it's you or Mr. Richards that might help me out on this. We have just gone through a science class a little bit on this, and we had a brief mention of economics in it. And in some of the information that's been provided to us, it's referring to Water Code Section 13304, as it's stated in one letter that we get, that mandates that when waters are discharged to the state that are pollutants, they have to be cleaned up by the discharger. And then there is a suggestion that State Board Resolution 92-49 actually requires dischargers to clean up to background levels for the highest water quality which is reasonable. In another letter we had said that it

Page 17 - Page 20

Prage 21 Prage 22 1 modulos Is ornek kind you would have to at least require that that 2 Is there a clear standard that we're 2 pollutant was reduced to the water quality objectives which 3 13304, what is the modules? And on Stare Board Resolution 3 are defined at the levels an encosony to sastill the 4 Warreally should be incylementage? 6 because you're dualing with a standon where the 7 MR. RODERGUE2. Isotelld say, bloc of those are 8 suffments, and if the ther Stare in the sediments that 8 summarized in 0 x2-49. 24-49, the incurs its orgetments office 6 because you're dualing with a standon where the 10 bet used as a guideline for setting cleanup levels with the 9 official tasts to include the benthic communities and you 12 word. 13 background, you woll; have ciscerscitto to require that 14 set at background or ac close to background as possible. 16 cleanup start, you have the diacetion in anot 16 incerton when setting cleanup a selvels close to 16 decargue and thich is an oppollution less op you're 16 inceredin ta when setting cleanup to background or anot a wond	4	Conde	nse	
2 Is there a clear standard flat we're 2 2 2 3 2 2 1304, what is the clear standard flat we're 2 3 are defined as the levels necessary to sestim the 3 1304, what is the clarification as to what 5 4		Page 21		Page 23
 a supposed to be listening to? Like, for instance, on instance, and instance, and one State Board Resolution? g2-49, what is the clarification us to what summarized in 92-49, the intent is to gather and synthesize all the different parts in Parte-Cologue, and gathering eleanap levels will be intend as induced background, you still have discretion to require that be used as a guidhine for setting cleanap levels or denary standards. T guess cleanap levels will be set at background as possible. gathering and think is part in Parte Cologue, and gathering and think is part in Parte colon parts and think is parts in part about not folling the discharger discharger that they parts to background is possible. for and as mach cleanap as in stassandle, and that is and so in interpretation that the state background. In softward, remove - you're discharger that they parts to clean up to a cather that they have to do in discharger that they parts to clean up to a cather that they have to do in discharger that they parts to clean up to a cather that they have to do in discharger that they have to do in discharger that they parts to clean up to a cather that they have to do in discharger that they parts to clean up to a cather that they have to do in discharger that they parts to clean up to a cather that they have to do in discharger that they parts to clean up to a cather that they have to do in discharger that they parts to clean up to a cather they have to do in discharger that they parts to clean up to a cather that they have to do in discharger that they parts to clean up to a cather that they have to do in discharger that they parts to clean up to background levels or as light as materpor	1	methods.	1	some kind, you would have to at least require that that
4 1330d, what is the mandate? And on State Board Resolution 4 designated beneficial uses. 5 92-49, what is the clarification as to what 5 Here the problem is a little more indirect 6 we really should be implementing? 6 because you're dealing with a situation where the 7 MR ROBRIGUE?: Ishould say, a for of those are 7 Pollutants are not so much in the water column as in the 9 summarized in 52-49, 22-49, the indir is to guther and 9 affects the water quality in the area and affects the 10 low used as a guideline for setting cleanup levels will be 16 beadary on and I think 1 put in your documents quite 13 92-49 does say that cleanup levels will be 16 If offt and as on. 14 eatony go beyond the nonpollution is not 15 including background. In other words, remove - you're 14 background as spossible. 16 indirection 92-49. If the dischager cannot achieve a 17 The para boot not telling the discharger 19 enomad a smuch cleanup as is reasonable, and that is 18 if speak incorrectly. We can tell the stipynels or any 21 Residuent 92-49. If the dischager cannot achieve a 19 form as aremothe or any is treasonable and maximum extem	2	Is there a clear standard that we're	2	pollutant was reduced to the water quality objectives which
5 92-49, what is the clarification as to what 5 Here the problem is a little more indirect 6 we rally should be implementing? MR. RORGHE2: 1should say, a lot of these are 5 Here the problem is a little more indirect 8 summarized in 92-49, 22-49, the intent is to gather and 5 Here the problem is a little more indirect 10 be used as a guideline for setting cleanup levels or 10 92-49 does say that cleanup levels in the correct 11 11 word. 92-49 does say that cleanup levels will be 13 hedgeround, you still have discretion to require that 12 word. 92-49 does say that cleanup levels is the correct 11 It forth and so on. 13 bedgeround as possible. 13 hedgeround, you still have discretion to require that 14 each to coasing via struct, and John Richards can interrupt mo 16 discharger that they need to do in that method. 15 beyend the coale up is a carcing levels 11 bescalution 92-49. If the discharger 16 water cale to coasing via a carcing to reasonable, and that is 20 an interpretation that the state board made in 17 stat abadgeround se sonasible.	3	supposed to be listening to? Like, for instance, on	3	are defined as the levels necessary to sustain the
6 we really should be implementing? 6 because you're dualing with a situation where the 7 MR. ROMEGHEZ. I should say, a lot of those are 6 because you're dualing with a situation where the 8 Wintexic all the different parts in Porter-Cologne, and 9 affects the water quality in the wear and affects the 10 betweed as a guideline for string eleman prevels or 10 hereficial uses to include the beathic communities and affects the 11 ord, a faw ting, and there's a simuly list of things that you 10 hereficial uses to include the beathic communities and affect she water quality in the area and affect she string eleman prevents quite 16 bookground as possible. 11 forth and so on. 17 need to consider when setting eleman para levels close to including background. In other wards, remove you're 18 bookground as possible. 10 demand as much cleanup as is reasonable, and that is 20 how caru m gis true, and John Richards can interrupt theory. 12 Beakground 2-49. If the discharger cannot active a 21 if speak interret. 12 Resolution 2-49. If the discharger cannot active a 22 scharger that they need to clean up to a certain level, 12 Re	4	13304, what is the mandate? And on State Board Resolution	4	designated beneficial uses.
9 MR ROREGUEZ ishould say, a lot of those are summarized in 92-49, 92-49, the intent is to gather and synthesize all the different parts in Porter-Collagre, and lot be used as a guideline for setting eleanup levels or eleanup standards. I guess cleanup levels will be i cleanup standards. I guess cleanup levels will be i set at background a spossible set abackground as possible. 10 Detectical uses to include the benthic communities and so i f that level of nonpollution is not i f that level of nonpollution is not i f that level a for think 1 put it in your documents quite a few times, and there's a landry list of things that you i need to consider when setting cleanup a levels close to i f speak incorrectly. We can tell the shipynds or any discharger that they need to clean up to and point at which i's non polluted. 16 10 The part about not telling the discharger i f speak incorrectly. We can tell the shipynds or any discharger that they need to clean up to a cartini level, discharger that they need to clean up to a cartini level, discharger that they need to clean up to a cartini level, discharger that they need to clean up to a cartini level, discharger that they need to clean up to a cartini level, discharger that they need to clean up to a cartini level, discharger and ther's to recognitive the shipynds or any discharger that they need to clean up to achieve a participation to a regarding cooronics? 18 Beyond that as basin that is discharger that they need to clean up to achieve as the a syst. What's the carve at that is linked in there a syst. What's the carve at that is linked in there a syst. What's the carve at that is linked in there a syst. What's the carve at that is linked in there a syst. What's the carve at that is linked in there a syst. What's the carve at that is linked in there a syst. What's the carve at that is linked in there a syst. What's the carve at that	5	92-49, what is the clarification as to what	5	Here the problem is a little more indirect
8 summarized in 92-49, 92-49, the rulent is to gather and 9 statistic presence in the sediments that 9 synthesize all the different parts in Porter-Cologne, and 10 elemany standards. I guess cleanup levels or 11 cleanup standards. I guess cleanup levels will be 14 fetts the water quality in the area and affects the 12 word, 12 If that level of nonpollution is not 13 92-49 does say that cleanup levels will be 13 background, you still have discretion to roquire that 14 set at background as possible. 15 including background, you shou the discretion to 16 background as possible. 16 incretion background as possible. 18 16 background as possible. 18 beyond that, you have the discretion to 17 ned to consider when setting cleanup is o certain level, in an interpretation that the state board made in 11 17 ned to chast interry in a certain isory in a interpretation that the state board made in 12 12 21 background isory in a certain isory in a interpretation that the state board made in 12 12 22 background isory in a certain state they and maximum extent practicable, sinth firstore state that they anon pollution isor in ther	6	we really should be implementing?	6	because you're dealing with a situation where the
9 synthesize all the different parts in Porter-Cologne, and 10 9 affects the water quality in the area and affects the 11 10 leaved us a guideline for setting eleavup levels or 92-49 does say that eleanup levels is the correct 13 10 Hendfield uses to include the benthic communities and so 11 10 13 92-49 does say that eleanup levels will be 14 14 If that level of nonpollution is not 15 16 15 based upon and I think I put if in your documents quite 16 a few times, and there's a laundry list of things that you 16 16 16 including background. In other works, remow you're 16 16 16 rector consider when setting cleanup a levels close to 17 16	7	MR. RODRIGUEZ: I should say, a lot of those are	7	pollutants are not so much in the water column as in the
10 be used as a guideline for setting cleanup levels or 10 beneficial uses to include the benthic communities and so 11 cleanup standards. I guess cleanup levels will be 11 forth and so on. 11 13 92-49 does say that cleanup levels will be 13 background, you still have dissection to require that 14 set at background as a close to background as possible. 14 cleanup so beyond the nonpollution level up to and 15 background as possible. 15 including background. In other words, remove - you're 16 background as possible. 18 background as possible. 18 17 the part about not telling the discharger 19 demand as much cleanup as is reasonable, and that is 16 borts or cleanu p is trac, and join Richards are an interry in a tracessarily tell them that they have to do it 21 reasolution 92-49. If the discharger cannot achieve a 12 sign this method or that method. 23 persits. 24 cleanup stanuard they have to do it 18 forkanary tell them that they have to do it 23 persits. 24 cleanup tell the sin have dissoction to on. 19 92-49 says to clean up to background levels or as high as possible. What's the caveat	8	summarized in 92-49. 92-49, the intent is to gather and	8	sediments, and it's their presence in the sediments that
11 clearup standards. I guess clearup levels is the correct 11 forth and so on. 12 Word. 11 forth and so on. 13 92-49 does say that clearup levels will be 13 background, you still have discretion to require that 14 set at background or as close to background as possible. 14 clearup go beyond the nonpollution level up to and 15 background or as close to background as possible. 16 directed to get the water to be clean. It has to go back 16 background so possible. 18 Beyond the nonpollution Beyond the nonpollution 17 the point at which it's not pollution. 18 Beyond the nonpollution level up to and 16 the point at which it's not pollution. 18 Beyond the nonpollution level of back 16 the point at which it's not pollution. 20 an interpretation that the state board made in 16 discharger that they need to clean up to a certain level. 22 cleanup to the nonpolluted level, then the pollution. 25 CHAIRMAN BAGLIN: So I guess I'm still looking for, 25 ortaxina MAR AGLIN: What's the careant that is linked in there 3 regarding conomics? 4 dexCHAIRARD: KaGLIN: What's the careant that is	9	synthesize all the different parts in Porter-Cologne, and	9	affects the water quality in the area and affects the
12 word 12 If that level of nonpollution is not 13 92-49 does say that cleanup levels will be 14 leanup go beyond the nonpollution level up to and 15 based upon and I think I put it in your documents quite 14 cleanup go beyond the nonpollution level up to and 16 a few times, and there's a laundry list of things thar you 15 including background. In other words, remove you're 16 aced to consider when asting cleanup as levels close to 16 directed to get the water to be clean. It has to go back 17 to point at witch i's not polluted. 18 Beyond that, you have the discretion to 19 how to clean up is true, and John Richards can interrupt term 18 Beyond that, you have the discretion to 20 how to clean up is true, and John Richards can interrupt term 18 Resolution 92-49. If the discharger cannot achieve a 21 batw ec an 'the cosanity they have to di tevel, the nonpollutel level, then the pollution 23 cleanup the nonpollutel level, then pollution 23 possible. What's the cavent that is linked in there 3 ceanupt the bast water you have the discretions. 3 regarding conomics? MR. RICHARDS: Reasonableness. 4 decomiting what is cosconade, you would coce a' 10	10	be used as a guideline for setting cleanup levels or	10	beneficial uses to include the benthic communities and so
13 92-49 does say that cleanup levels will be 13 background or as cleas to background is possible 14 et at background or as cleas to background is possible 14 cleanup go beyond the nonpollution level up to and 16 a few times, and there's a laundry list of things that you 16 directed to get the water to be clean. It has to go back 17 need to consider when setting cleanup as levels close to 17 to be point at which it's not polluted. 18 background as possible. 18 Beeyond thut, you have the discretion to 19 own to clean up is true, and John Richards can interrupt me 20 an interpretation that the state board made in 21 discharger that they need to clean up to acertain level, 22 cleanup to the nonpolluted level, then the pollution 23 but we can't necessarily tell them that they have to do it 24 cleanup to the nonpolluted level, then the pollution 24 toright is method. 25 of reasonable and maximum extent practicable, since that's 25 possible. What's the caveat that is linked in there 2 CLAIMMAN BAGLIN: what's the campanison and meaning 26 sary, "For the best water quality which is reasonable, 4 determining what is reasonable, you would look at tho <t< td=""><td>11</td><td>cleanup standards. I guess cleanup levels is the correct</td><th>11</th><td>forth and so on.</td></t<>	11	cleanup standards. I guess cleanup levels is the correct	11	forth and so on.
14 set at background or as close to background as possible. 14 clearup go beyond the nonpollution level up to and 15 based upon - and 1 thick 1 put it in your documents quite 15 including background. In other works, remove - you're 16 a few times, and ther's a laundry list of things that you documents quite 16 including background that, you have the discretion to 17 need to consider when setting cleanup as levels close to 18 Beyond that, you have the discretion to 18 background as possible. 18 Beyond that, you have the discretion to 19 often and as much list of cleanup to a certain level, 18 Beyond that, you have the discretion to 14 discharger that they need to cleanup to a certain level, 12 Resolution 92-49. If the discharger cannot achieve a 12 discharger that they need to cleanup to a certain level, 23 persists. 2 frammatonic discretion probins and meaning 25 of reasonable and maximum extent practicable, since that's 2 possible. What's the careand this section to you. It frammatored, comonic. 3 3 exercise a certain amount of subjective y udgment. And 4 decemming what is neasonable, you would loak at the 3	12	word.	12	If that level of nonpollution is not
15 based upon and I think I put it in your documents quite a few times, and there's a laundry list of things that you need to consider when setting cleanup as levels close to background as possible. 15 including background. In other words, remove you're 16 18 background as possible. 16 directed to get the water to be clean. It has to go back 17 19 The part about not telling the discharger 16 16 directed to get the water to be clean. It has to go back 18 19 The part about not telling the discharger 19 19 demand as much cleanup as is reasonable, and that is 20 20 isischarger that they noed to clean up to a certain level, 20 20 cleanup to the nonpolluted level, then the pollution 23 21 for neestord or that method. 22 cleanup to the nonpolluted level, then the pollution 23 25 CHAIRMAN BAGLIN: So I guess I'm still looking for, 24 Page 24 24 26 orsider when sequent, fag. 26 orsider when sequent that is linked in there 27 2 MR. RICHARDS: Reasonableness. 26 14 at mern that we also face very often? 28 Page 24 27 fackground levels of water quality which is reasonable, 26 considering all demands being made, and to be made on thos 27 14 at mern that we also face very often? 29 MR. RICHARDS: Kan that helpful guidance comes out 20	13	92-49 does say that cleanup levels will be	13	background, you still have discretion to require that
16 a few times, and there's a laundry list of things that you 16 directed to get the water to be clean. It has to go back 17 need to consider when setting cleanup as levels close to 17 to the point at which it's not polluted. 18 background as possible. 18 Beyond that, you have the discretion to 19 The part about not telling the discharger 19 demand as much cleanup as is reasonable, and that is 20 how to clean up is true, and John Richards can interrupt me 21 Resolution 92-49. If the discharger cannot achieve a 21 its incorrectly. We can tell the shipyards or any 21 Resolution 92-49. If the discharger cannot achieve a 22 cleanup is true, and John Richards can interrupt me 22 cleanup to that. you have the discretion to 23 but we can't necessarily tell them that they have to do it 23 persists. 24 using this method. 24 cleanup to background levels or as high as 25 2 possible. What's the cannot achieves. 4 deforming what is casonable, so: 7 3 regarding coonomics? 4 deforming what is casonable, so: 7 4 deforming what is casonable, so: 6 6	14	set at background or as close to background as possible	14	cleanup go beyond the nonpollution level up to and
17 need to consider when setting eleanup as levels close to 17 to the point at which it's not polluted. 18 beckground as possible. 18 Beyond that, you have the discretion to 19 The part about not telling the discharger 19 demand as much cleanup as is reasonable, and that is 20 bw to clean up is true, and John Richards can interrupt me 20 a interpretation that the state board made in 21 if 1 speak incorrectly. We can tell the shipyards or any 21 cleanup to the nonpolluted level, then the pollution 22 but we can't necessarily tell them that they have to do it 22 cleanup to the nonpolluted level, then the pollution 23 using this method or that method. 23 certain amount extent practicable, since that's 24 using this method or that method. 24 CHAIRMAN BAGLIN: So I guess I'm still looking for, 25 of a regarding economics? 24 CHAIRMAN BAGLIN: Wat's the caveat that is linked in there 2 page 24 3 negarding economics? 14 a term that we also face very ofcn? 2 MR. RICHARDS: Reasonable, 6 a dermining wateria watereawateria wateria wateria wateria wateria w	15	based upon and I think I put it in your documents quite	15	including background. In other words, remove you're
18 background as possible. 18 Beyond that, you have the discretion to 19 The part about not telling the discharger 19 demand as much cleanup as is reasonable, and that is 20 if I speak incorrectly. We can tell the shipyards or any 21 an interpretation that the state board made in 21 discharger that hey need to clean up to a certain level, 22 cleanup to the nonpolluted level, then the pollution 22 using this method or that method. 23 persists. 23 out we can't necessarily tell them that they have to do it 23 cHAIRMAN BAGLIN: So I guess I'm still looking for, 25 of reasonable and maximum extent practicable, since that's 24 92-49 says to clean up to background levels or as high as 1 a term that we also face very offen? Page 24 3 regarding conomics? 3 certrize acertain amount of subjective judgment. fat 4 for factors find MINAN: I can read this section to you. If 5 for factors that Mr. Minan mentioned, economic 6 considering all demands being made, and to be made on thoe start method what the factors. for factors that Mr. Minan mentioned, economic 11 MR. RICHARDS: NL: Very clear. 11 And the maxitum extent practicable is <td>16</td> <td>a few times, and there's a laundry list of things that you</td> <th>16</th> <td>directed to get the water to be clean. It has to go back</td>	16	a few times, and there's a laundry list of things that you	16	directed to get the water to be clean. It has to go back
19 The part about not telling the discharger 19 demand as much cleanup as is reasonable, and that is 20 how to clean up is true, and John Richards can interrupt me 20 an interpretation that the state board made in 21 if I speak incorrectly. We can tell the shipyards or any 21 Resolution 92-49. If the discharger cannot achieve a 22 discharger that they need to clean up to a certain level, 21 Resolution 92-49. If the discharger cannot achieve a 23 but we can't necessarily tell them that they have to do it 23 gensitie. 22 24 using this method or that method. 23 gensitie. 24 25 CHARMAN BAGLN: So I guess I'm still looking for, 25 f reasonable and maximum extent practicable, since that's 2 possible. What's the caveat that is linked in there 2 m.R. RICHARDS: Rit's the terms that allow you to 3 regarding economics? 4 determining what is reasonable, you would look as all of 4 says, "For the best water quality which is reasonable, 6 considering all demands being made, and to be made on the 7 if background levels of water quality which is reasonable, 7 f and the total values involved, beneficial and 0	17	need to consider when setting cleanup as levels close to	17	to the point at which it's not polluted.
20 how to clean up is true, and John Richards can interrupt me 20 an interpretation that the state board made in 21 if I speak incorrectly. We can tell the shipyards or any 22 cleanup to the onopolluted level, then the pollution 22 but we can't necessarily tell them that they have to do it 23 persists. 24 using this method or that method. 24 CHAIRMAN BAGLIN: What's the comparison and meaning. 25 Of reasonable and maximum extent practicable, since that's Page 24 26 possible. What's the caveat that is linked in there 2 MR. RICHARDS: Reasonableness. 3 regarding economics? 1 a term that we also face very often? 4 MR. RICHARDS: Reasonableness. 1 a term that we also face very often? 6 says, "For the best water quality cannot be restored 7 if background levels of water quality cannot be restored 10 detrimental, economic and social, tangible and intangible." 11 And the maximum extent practicable is 12 CHAIRMAN BAGLIN: Very clear. 11 And the maximum extent practicable is 13 MR. RICHARDS: And that helpful guidance comes out 16 is practicable. And that degends on the extent of the pollution	18	background as possible.	18	Beyond that, you have the discretion to
21 if J speak incorrectly. We can tell the shipyards or any 21 Resolution 92-49. If the discharger cannot achieve a 22 discharger that they need to clean up to a certain level, 22 cleanup to the nonpolluted level, then the pollution 23 but we can't necessarily tell them that they have to do it 23 persists. 24 using this method or that method. 23 persists. 25 CHARMAN BAGLIN: So I guess I'm still looking for, 25 of reasonable and maximum extent practicable, since that's 2 possible. What's the careaut that is linked in there 3 exercise a certain amount of subjective judgment. In 3 regarding economics? 4 determining what is reasonable, you would look at all of 4 says, "For the best water quality which is reasonable, 6 centrain amount of subjective judgment. In 6 says, "For the best water quality cannot be restored 6 centrain and the total values involved, beneficial and 10 determining what is reasonable, sout and social, tangible and intangible." 1 1 And the maximum extent practicable is 12 CHAIRMAN BAGLIN: It helps. 12 cesantially the same kind of analysis that you would look at the 14 of one of the ea	19	The part about not telling the discharger	19	demand as much cleanup as is reasonable, and that is
22 discharger that they need to clean up to a certain level, 23 but we can't necessarily tell them that they have to do it 23 persists. 24 using this method or that method. 23 persists. 24 CHAIRMAN BAGLIN: So I guess I'm still looking for, 25 of reasonable and maximum extent practicable, since that's 25 CHAIRMAN BAGLIN: So I guess I'm still looking for, 26 of reasonable and maximum extent practicable, since that's 2 possible. What's the caveat that is linked in there Page 24 3 regarding economics? MR. RICHARDS: Reasonableness. 1 a term that we also face very often? 4 MR. RICHARDS: casonableness. 5 the factors that Mr. Minan mentioned, economic 6 says, "For the best water quality cannot be restored 7 statter duality often are assonable, you would look at the 9 waters and the total values involved, beneficial and to detrimental, economic and social, tangible and intangible." 1 And the maximum extent practicable is 12 CHAIRMAN BAGLIN: The helps. 12 casentially the same kind of analysis that you would have 13 MR. PIERSALL: Very clear. 11 And the maximum extent practicable is 12 considering al	20	how to clean up is true, and John Richards can interrupt me	20	an interpretation that the state board made in
23 but we can't necessarily tell them that they have to do it 23 persists. 24 using this method or that method. 24 CHAIRMAN BAGLIN: What's the comparison and meaning. 25 CHAIRMAN BAGLIN: So I guess I'm still looking for, 25 of reasonable and maximum extent practicable, since that's 26 Page 24 Page 24 27 possible. What's the caveat that is linked in there 1 a term that we also face very often? 2 possible. What's the caveat that is linked in there 2 MR. RICHARDS: Reasonableness. 3 regarding economics? 3 exercise a certain amount of subjective judgment. In 4 MR. RICHARDS: Reasonableness. 4 determining what is casonable, sing made, and to be made on those 5 6 says, "For the best water quality which is reasonable, of the total values involved, beneficial and 6 considerations, improvement 7 7 attention that belpful guidance comes out 11 And the maximum extent practicable is 6 12 CHAIRMAN BAGLIN: It helps. 12 considerations, ind that belpful guidance comes out 13 to do. It requires you to again balance all of these 14 of one of the early sections of the Porter-C	21	if I speak incorrectly. We can tell the shipyards or any	21	Resolution 92-49. If the discharger cannot achieve a
24 using this method or that method. 24 CHAIRMAN BAGLIN: What's the comparison and meaning. 25 Of reasonable and maximum extent practicable, since that's 26 Page 22 1 92-49 says to clean up to background levels or as high as 1 2 possible. What's the caveat that is linked in there 2 3 regarding economics? 2 4 MR.RICHARDS: Reasonableness. 4 5 MR.MNAN: I can read this section to you. It 5 6 says, "For the best water quality cannot be restored 6 7 if background levels of water quality cannot be restored 7 8 considering all demands being made, and to be made on those 9 9 waters and the total values involved, beneficial and 10 10 detrimental, economic and social, tangible and intangible." 11 And the maximum extent practicable is 12 CHAIRMAN BAGLIN: I thelps. 11 And the maximum extent practicable is 13 MR.RICHARDS: And that helpful guidance comes out 13 the maximum extent practicable is 14 of one of the early sections of the Porter-Cologne Act that 14 considerations and ab	22	discharger that they need to clean up to a certain level,	22	cleanup to the nonpolluted level, then the pollution
25 CHAIRMAN BAGLIN: So I guess I'm still looking for, 25 of reasonable and maximum extent practicable, since that's 2 Page 24 1 92-49 says to clean up to background levels or as high as 1 a term that we also face very often? 2 possible. What's the caveat that is linked in there 2 MR. RICHARDS: It's the terms that allow you to 3 regarding cconomics? 3 exercise a certain amount of subjective judgment. In 4 MR. RICHARDS: Reasonableness. 4 determining what is ceasonable, you would look at all of 5 MR. MINAN: 1 can read this section to you. It 5 the factors that Mr. Minan mentioned, economic 6 says, "For the best water quality cannot be restored 7 if atthe water quality or sedmant countion, mprovement 8 considering all demands being made, and to be made on those 9 maint terms of the heard form and the state or all obset made on those 10 detrimental, economic and social, tangible and intangible." 1 And the maximum extent practicable is 12 CHAIRMAN BAGLN: It helps. 11 And the maximum extent practicable is 13 MR. PIERSALL: Very clear. 11 And the maximum extent practicable is 14	23		23	persists.
Page 22Page 22192-49 says to clean up to background levels or as high as1a term that we also face very often?2possible. What's the caveat that is linked in there3a term that we also face very often?3regarding economics?3exercise a carchia monunt of subjective judgment. In4MR. RICHARDS: Reasonableness.4determining what is reasonable, you would look at all of5MR. MINAN: I can read this section to you. It5the factors that Mr. Minam mentioned, economic6says, "For the best water quality cannot be restored6considering all demands being made, and to be made on those9waters and the total values involved, beneficial and6econsiderations.10detrimental, economic and social, tangible and intangible."10And the maximum extent practicable is12CHAIRMAN BAGLIN: It helps.11And the maximum extent practicable is13MR. RICHARDS: And that helpful guidance comes out13to do. It requires you to again balance all of these14of one of the early sections of the Porter-Cologne Act that14considerations and achieve the greatest amount of cleanup15sart feest the general state policy in favor of having15and the greatest restoration of background conditions that16cleanu water.17The statute under which you exercise your1817The statute under which you exercise your18and so forth.18require cleanup of wastes and the abatement of the19CHAIRMAN BAGLIN: There	24	using this method or that method.	24	CHAIRMAN BAGLIN: What's the comparison and meaning
1 92-49 says to clean up to background levels or as high as 1 a term that we also face very often? 2 possible. What's the caveat that is linked in there 2 MR. RICHARDS: It's the terms that allow you to 3 regarding economics? 3 exercise a certain amount of subjective judgment. In 4 MR. RICHARDS: Reasonableness. 4 determining what is reasonable, you would look at all of 5 MR. MINAN: I can read this section to you. It 5 the factors that Mr. Minan mentioned, economic 6 says, "For the best water quality which is reasonable, 6 considerations, the cost of cleanup, the incompatible effect 7 if background levels of water quality cannot be restored 8 are deliar spent an achieving it. You would look at the 9 waters and the total values involved, beneficial and 9 if and the maximum extent practicable is 10 detrimental, economic and social, tangible and intangible." 11 And the maximum extent practicable is 12 CHAIRMAN BAGLIN: It helps. 12 essentially the same kind of analysis that you would have 13 of one of the early sections of the Porter-Cologne Act that 14 considerations and achieve the greatest mount of leanup 15 require	25	CHAIRMAN BAGLIN: So I guess I'm still looking for,	25	of reasonable and maximum extent practicable, since that's
2possible. What's the caveat that is linked in there2MR. RICHARDS: It's the terms that allow you to3regarding economics?3exercise a certain amount of subjective judgment. In4MR. RICHARDS: Reasonableness.4determining what is reasonable, you would look at all of5MR. MINAN: 1 can read this section to you. It5the factors that Mr. Minan mentioned, economic6says, "For the best water quality which is reasonable,6considering all demarks being made, and to be made on those9waters and the total values involved, beneficial and7of either water quality anot be restored10detrimental, economic and social, tangible and intangible."11And the maximum extent practicable is11MR. PIERSALL: Very clear.11And the maximum extent practicable is12CHAIRMN BAGLIN: It helps.12essentially the same kind of analysis that you would have13sort of sets the general state policy in favor of having15and the greatest restoration of background conditions that16clean water.16is practicable. And that depends on the available17The statute under which you exercise your17technology, and it depends on the exet of the pollution18cleanup and abatement authority gives you the authority to18and so forth.19require cleanup of wastes and the abatement of the19CHAIRMAN BAGLIN: There seems to be some presence20consequences of discharges of waste which would include20of evidence that the sediment in the are		Page 22		Page 24
3regarding economics?3exercise a certain amount of subjective judgment. In4MR. RICHARDS: Reasonableness.4determining what is reasonable, you would look at all of5MR. MINAN: I can read this section to you. It5the factors that Mr. Minan mentioned, economic6says, "For the best water quality which is reasonable,6considering all demands being made, and to be made on those7if background levels of water quality cannot be restored7at all of the factors that Mr. Minan mentioned, economic8considering all demands being made, and to be made on those9atter water quality or sediment condition, improvement9waters and the total values involved, beneficial and9atter water quality or sediment condition, improvement10detrimental, economic and social, tangible and intangible."10considerations.11MR. PIERSALL: Very clear.11And the maximum extent practicable is12CHAIRMAN BAGLIN: It helps.12cssentially the same kind of analysis that you would have13of one of the early sections of the Porter-Cologne Act that14to do. It requires you to again balance all of these16clean water.15and the greatest restoration of background conditions that16clean water.16is practicable. And that depends on the extent of the pollution18cleanup and abatement authority gives you the authority to18and so forth.19require cleanup of wastes and the abatement of the19CHAIRMAN BAGLIN: There seems to be some	1	92-49 says to clean up to background levels or as high as	1	a term that we also face very often?
4MR.RICHARDS: Reasonableness.4determining what is reasonable, you would look at all of5MR.MINAN: I can read this section to you. It5the factors that Mr. Minan mentioned, economic6says, "For the best water quality which is reasonable,6considerations, the cost of champ, the incremental level7if background levels of water quality cannot be restored7if cillue water quality or suffment couldition, improvement8considering all demands being made, and to be made on those8are reliable spent on achieving it. You would look at the9waters and the total values involved, beneficial and9iterificance of the spent on achieving it. You would look at the10detrimental, economic and social, tangible and intangible."10considerations.11MR.PIERSALL: Very clear.11And the maximum extent practicable is12CHAIRMAN BAGLIN: It helps.12essentially the same kind of analysis that you would lave13MR.RICHARDS: And that helpful guidance comes out13to do. It requires you to again balance all of these14of one of the early sections of the Porter-Cologne Act that14considerations and achieve the greatest amount of cleanup15sort of sets the general state policy in favor of having15and the greatest restoration of background conditions that16cleanup and abatement authority gives you the authority to18and so forth.19require cleanup of wastes and the abatement of the19CHAIRMAN BAGLIN: There seems to be some presence20<	2	possible. What's the caveat that is linked in there	2	MR. RICHARDS: It's the terms that allow you to
5MR MINAN: I can read this section to you. It5the factors that Mr. Minan mentioned, economic6says, "For the best water quality which is reasonable,6considering all demands being made, and to be made on those7if background levels of water quality cannot be restored7of either water quality or sediment condition, improvement8considering all demands being made, and to be made on those8ner dollar spent on achieving it. You would look at the9waters and the total values involved, beneficial and9numificance of the baseficial use, all these10detrimental, economic and social, tangible and intangible."10considerations.11MR PIERSALL: Very clear.11And the maximum extent practicable is12CHAIRMAN BAGLIN: It helps.12cesentially the same kind of analysis that you would have13of one of the early sections of the Porter-Cologne Act that14of one of the early sections of the Porter-Cologne Act that16clean water.15sort of sets the general state policy in favor of having1516clean water.16is practicable. And that depends on the available17The statute under which you exercise your17technology, and it depends on the extent of the pollution18clean up and abatement authority gives you the authority to18and so forth.19require cleanup of wastes and the abatement of the19CHAIRMAN BAGLIN: There seems to be some presence20consequences of discharges of waste which would include21<	3	regarding economics?	3	exercise a certain amount of subjective judgment. In
6says, "For the best water quality which is reasonable,6considerations, the cost of clearup, the incremental level7if background levels of water quality cannot be restored7of either water quality or sediment condition, improvement8considering all demands being made, and to be made on those8per dollar spent on achieving it. You would look at the9waters and the total values involved, beneficial and9settimental, economic and social, tangible and intangible."10detrimental, economic and social, tangible and intangible."10considerations.11MR PIERSALL: Very clear.11And the maximum extent practicable is12CHAIRMAN BAGLIN: It helps.12essentially the same kind of analysis that you would have13to do ne of the early sections of the Porter-Cologne Act that14of one of the searel state policy in favor of having1516clean water.16is practicable. And that depends on the available1617The statute under which you exercise your17technology, and it depends on the extent of the pollution18and so forth.19CHAIRMAN BAGLIN: There seems to be some presence20consequences of discharges of waste which would include21it is toxic. That perhaps is rather tangible.21To achieve that, you have got to require22As we're making any determination on the22To achieve that, you have got to require23As we're making any determination on the23the water column, such as acid or a dissolved pollutant o	4		4	
7if background levels of water quality cannot be restored7of either water quality or setiment condition, improvement8considering all demands being made, and to be made on those9per dollar spent on achieving it. You would look at the9waters and the total values involved, beneficial and10detrimental, economic and social, tangible and intangible."1011MR. PIERSALL: Very clear.11And the maximum extent practicable is12CHAIRMAN BAGLIN: It helps.12essentially the same kind of analysis that you would have13MR. RICHARDS: And that helpful guidance comes out13to do. It requires you to again balance all of these14of one of the early sections of the Porter-Cologne Act that14considerations and achieve the greatest amount of cleanup15sort of sets the general state policy in favor of having15and the greatest restoration of background conditions that16clean water.16is practicable. And that depends on the available17The statute under which you exercise your17technology, and it depends on the extent of the pollution18cleanup and abatement authority gives you the authority to18and so forth.19require cleanup of wastes and the abatement of the19CHAIRMAN BAGLIN: There seems to be some presence20consequences of discharges of waste which would include21tis toxic. That perhaps is rather tangible.21To achieve that, you have got to require22As we're making any determination on the22the wa	5		5	the factors that Mr. Minan mentioned, economic
8considering all demands being made, and to be made on those8per dollar spent on achieving it. You would look at the9waters and the total values involved, beneficial and9significance of the beneficial use, all these10detrimental, economic and social, tangible and intangible."10considerations.11MR. PIERSALL: Very clear.11And the maximum extent practicable is12CHAIRMAN BAGLIN: It helps.12essentially the same kind of analysis that you would have13MR. RICHARDS: And that helpful guidance comes out13to do. It requires you to again balance all of these14of one of the early sections of the Porter-Cologne Act that14considerations and achieve the greatest amount of cleanup15sort of sets the general state policy in favor of having15and the greatest restoration of background conditions that16clean water.16is practicable. And that depends on the available17The statute under which you exercise your17technology, and it depends on the extent of the pollution18cleanup and abatement authority gives you the authority to18and so forth.19require cleanup of wastes and the abatement of the19CHAIRMAN BAGLIN: There seems to be some presence20consequences of discharges of waste which would include20of evidence that the sediment in the areas that we're21taking about is not satisfactory for beneficial use, that22To achieve that, you have got to require23As we're making any determination on the <td>6</td> <td>· · · · · · · · · · · · · · · · · · ·</td> <th>6</th> <td></td>	6	· · · · · · · · · · · · · · · · · · ·	6	
9waters and the total values involved, beneficial and detrimental, economic and social, tangible and intangible."9significance of the beneficial use, all these10detrimental, economic and social, tangible and intangible."10considerations.11MR. PIERSALL: Very clear.11And the maximum extent practicable is12CHAIRMAN BAGLIN: It helps.12essentially the same kind of analysis that you would have13MR. RICHARDS: And that helpful guidance comes out13to do. It requires you to again balance all of these14of one of the early sections of the Porter-Cologne Act that14considerations and achieve the greatest amount of cleanup15sort of sets the general state policy in favor of having15and the greatest restoration of background conditions that16clean water.16is practicable. And that depends on the available17The statute under which you exercise your17technology, and it depends on the extent of the pollution18cleanup and abatement authority gives you the authority18and so forth.19require cleanup of wastes and the abatement of the19CHAIRMAN BAGLIN: There seems to be some presence20of evidence that, you have got to require21talking about is not satisfactory for beneficial use, that21To achieve that, you have got to require23As we're making any determination on the23the water column, such as acid or a dissolved pollutant of25pursuaded that there is an economic argument, can we also	7		7	
10detrimental, economic and social, tangible and intangible."10considerations.11MR. PIERSALL: Very clear.10considerations.12CHAIRMAN BAGLIN: It helps.11And the maximum extent practicable is13MR. RICHARDS: And that helpful guidance comes out13to do. It requires you to again balance all of these14of one of the early sections of the Porter-Cologne Act that14considerations and achieve the greatest amount of cleanup15sort of sets the general state policy in favor of having15and the greatest restoration of background conditions that16clean water.16is practicable. And that depends on the available17The statute under which you exercise your17technology, and it depends on the extent of the pollution18cleanup and abatement authority gives you the authority18and so forth.19require cleanup of wastes and the abatement of the19CHAIRMAN BAGLIN: There seems to be some presence20consequences of discharges of waste which would include20of evidence that the sediment in the areas that we're21pollution and nuisance.21ti stoxic. That perhaps is rather tangible.22To achieve that, you have got to require23As we're making any determination on the23the water column, such as acid or a dissolved pollutant of25pursuaded that there is an economic, if we are to be25the water column, such as acid or a dissolved pollutant of25pursuaded that there is an economic, argument, can we also	8		8	
11MR. PIERSALL: Very clear.11And the maximum extent practicable is12CHAIRMAN BAGLIN: It helps.12essentially the same kind of analysis that you would have13MR. RICHARDS: And that helpful guidance comes out13to do. It requires you to again balance all of these14of one of the early sections of the Porter-Cologne Act that14considerations and achieve the greatest amount of cleanup15sort of sets the general state policy in favor of having15and the greatest restoration of background conditions that16clean water.16is practicable. And that depends on the available17The statute under which you exercise your17technology, and it depends on the extent of the pollution18cleanup and abatement authority gives you the authority to18and so forth.19require cleanup of wastes and the abatement of the19CHAIRMAN BAGLIN: There seems to be some presence20consequences of discharges of waste which would include20of evidence that the sediment in the areas that we're21To achieve that, you have got to require21talking about is not satisfactory for beneficial use, that22To achieve that, you have got to require23As we're making any determination on the23the water column, such as acid or a dissolved pollutant of25pursuaded that there is an economic, if we are to be25the water column, such as acid or a dissolved pollutant of25pursuaded that there is an economic argument, can we also	9		9	
12CHAIRMAN BAGLIN: It helps.12essentially the same kind of analysis that you would have13MR. RICHARDS: And that helpful guidance comes out13to do. It requires you to again balance all of these14of one of the early sections of the Porter-Cologne Act that14considerations and achieve the greatest amount of cleanup15sort of sets the general state policy in favor of having15and the greatest restoration of background conditions that16clean water.16is practicable. And that depends on the available17The statute under which you exercise your17technology, and it depends on the extent of the pollution18cleanup and abatement authority gives you the authority to18and so forth.19require cleanup of wastes and the abatement of the19CHAIRMAN BAGLIN: There seems to be some presence20consequences of discharges of waste which would include20of evidence that the sediment in the areas that we're21to achieve that, you have got to require21it is toxic. That perhaps is rather tangible.23cleanup at least to the level that would equal the water23As we're making any determination on the24other factors included, such as economic, if we are to be25pursuaded that there is an economic argument, can we also			10	
13MR RICHARDS: And that helpful guidance comes out13to do. It requires you to again balance all of these14of one of the early sections of the Porter-Cologne Act that14considerations and achieve the greatest amount of cleanup15sort of sets the general state policy in favor of having15and the greatest restoration of background conditions that16clean water.16is practicable. And that depends on the available17The statute under which you exercise your17technology, and it depends on the extent of the pollution18cleanup and abatement authority gives you the authority to18and so forth.19require cleanup of wastes and the abatement of the19CHAIRMAN BAGLIN: There seems to be some presence20of evidence that the sediment in the areas that we're2121To achieve that, you have got to require22To achieve that, you have got to require22To achieve that, you have got to require23As we're making any determination on the24quality objectives. So if you had a pollutant that was in24other factors included, such as economic, if we are to be25the water column, such as acid or a dissolved pollutant of25pursuaded that there is an economic argument, can we also		-	11	-
14of one of the early sections of the Porter-Cologne Act that14considerations and achieve the greatest amount of cleanup15sort of sets the general state policy in favor of having14considerations and achieve the greatest amount of cleanup16clean water.15and the greatest restoration of background conditions that17The statute under which you exercise your16is practicable. And that depends on the available18cleanup and abatement authority gives you the authority to18and so forth.19require cleanup of wastes and the abatement of the19CHAIRMAN BAGLIN: There seems to be some presence20consequences of discharges of waste which would include20of evidence that the sediment in the areas that we're21talking about is not satisfactory for beneficial use, that22To achieve that, you have got to require23As we're making any determination on the23As we're making any determination on the24other factors included, such as economic, if we are to be25the water column, such as acid or a dissolved pollutant of25pursuaded that there is an economic argument, can we also		•	12	
15sort of sets the general state policy in favor of having15and the greatest restoration of background conditions that16clean water.16is practicable. And that depends on the available17The statute under which you exercise your16is practicable. And that depends on the available18cleanup and abatement authority gives you the authority to18and so forth.19require cleanup of wastes and the abatement of the19CHAIRMAN BAGLIN: There seems to be some presence20consequences of discharges of waste which would include20of evidence that the sediment in the areas that we're21To achieve that, you have got to require21talking about is not satisfactory for beneficial use, that22To achieve that, you have got to require23As we're making any determination on the23the water column, such as acid or a dissolved pollutant of25pursuaded that there is an economic argument, can we also			13	• • •
16clean water.16is practicable. And that depends on the available17The statute under which you exercise your16is practicable. And that depends on the available18cleanup and abatement authority gives you the authority to18and so forth.19require cleanup of wastes and the abatement of the19CHAIRMAN BAGLIN: There seems to be some presence20consequences of discharges of waste which would include19CHAIRMAN BAGLIN: There seems to be some presence21pollution and nuisance.20of evidence that the sediment in the areas that we're22To achieve that, you have got to require21talking about is not satisfactory for beneficial use, that23Cleanup at least to the level that would equal the water23As we're making any determination on the24quality objectives. So if you had a pollutant that was in24other factors included, such as economic, if we are to be25the water column, such as acid or a dissolved pollutant of25pursuaded that there is an economic argument, can we also	1			· · ·
17The statute under which you exercise your17technology, and it depends on the extent of the pollution18cleanup and abatement authority gives you the authority to18and so forth.19require cleanup of wastes and the abatement of the19CHAIRMAN BAGLIN: There seems to be some presence20consequences of discharges of waste which would include20of evidence that the sediment in the areas that we're21pollution and nuisance.21talking about is not satisfactory for beneficial use, that22To achieve that, you have got to require23As we're making any determination on the23quality objectives. So if you had a pollutant that was in24other factors included, such as economic, if we are to be25the water column, such as acid or a dissolved pollutant of25pursuaded that there is an economic argument, can we also				
18cleanup and abatement authority gives you the authority to18and so forth.19require cleanup of wastes and the abatement of the19CHAIRMAN BAGLIN: There seems to be some presence20consequences of discharges of waste which would include19CHAIRMAN BAGLIN: There seems to be some presence20of evidence that the sediment in the areas that we're21pollution and nuisance.2022To achieve that, you have got to require2123cleanup at least to the level that would equal the water2324quality objectives. So if you had a pollutant that was in2425the water column, such as acid or a dissolved pollutant of25				
19require cleanup of wastes and the abatement of the consequences of discharges of waste which would include pollution and nuisance.19CHAIRMAN BAGLIN: There seems to be some presence of evidence that the sediment in the areas that we're talking about is not satisfactory for beneficial use, that it is toxic. That perhaps is rather tangible.22To achieve that, you have got to require cleanup at least to the level that would equal the water quality objectives. So if you had a pollutant that was in 2519CHAIRMAN BAGLIN: There seems to be some presence of evidence that the sediment in the areas that we're talking about is not satisfactory for beneficial use, that it is toxic. That perhaps is rather tangible.23As we're making any determination on the other factors included, such as economic, if we are to be pursuaded that there is an economic argument, can we also		· · ·		
 consequences of discharges of waste which would include pollution and nuisance. To achieve that, you have got to require cleanup at least to the level that would equal the water quality objectives. So if you had a pollutant that was in the water column, such as acid or a dissolved pollutant of of evidence that the sediment in the areas that we're talking about is not satisfactory for beneficial use, that it is toxic. That perhaps is rather tangible. As we're making any determination on the other factors included, such as economic, if we are to be pursuaded that there is an economic argument, can we also 				
21pollution and nuisance.21talking about is not satisfactory for beneficial use, that22To achieve that, you have got to require22it is toxic. That perhaps is rather tangible.23cleanup at least to the level that would equal the water23As we're making any determination on the24quality objectives. So if you had a pollutant that was in24other factors included, such as economic, if we are to be25the water column, such as acid or a dissolved pollutant of25pursuaded that there is an economic argument, can we also		-		
To achieve that, you have got to require cleanup at least to the level that would equal the water quality objectives. So if you had a pollutant that was in the water column, such as acid or a dissolved pollutant of 25 the water column, such as acid or a dissolved pollutant of 26 the water column, such as acid or a dissolved pollutant of 27 the water column, such as acid or a dissolved pollutant of 28 the water column, such as acid or a dissolved pollutant of 29 the water column at				
 cleanup at least to the level that would equal the water quality objectives. So if you had a pollutant that was in the water column, such as acid or a dissolved pollutant of a pursuaded that there is an economic argument, can we also 		-		
24 quality objectives. So if you had a pollutant that was in 25 the water column, such as acid or a dissolved pollutant of24 other factors included, such as economic, if we are to be 25 pursuaded that there is an economic argument, can we also				
25 the water column, such as acid or a dissolved pollutant of 25 pursuaded that there is an economic argument, can we also				
	23	the water column, such as acto or a dissolved pollutant of	25	pursuaded that there is an economic argument, can we also Page 21 - Page 24

Page 21 - Page 24

	Page 25		Page 27				
1	ask to have the specificity with that that we do, for	1	he can clean up to this level. Is that				
2	instance, for the biological? And that is just not someone	2	MR. RICHARDS: That would be correct, yes, provided				
3	stating that this is not reasonable, this is not	3	that you achieve a cleanup that goes at least to the point				
4	practicable, but here is the evidence that shows income,	4	where the pollution has been abated, wherever you set that				
5	outflow, expenses, profit	5	level, where the beneficial uses are not being the				
6	MR RICHARDS: Absolutely. You can delve into that	6	quality of the water is necessary to sustain the beneficial				
7	to the maximum extent possible. In fact, you should before	7	uses not being impaired.				
8	you make a determination that something is infeasible or	8	MR. PIERSALL: Beneficial use nonimpairment would				
9	not practicable. You should certainly look at more than a	9	be below the highest level.				
10	bald assertion that this is going to cost a lot.	10	MR. RICHARDS: That's right. That would be the				
11	CHAIRMAN BAGLIN: Any more questions?	11	threshold of pollution, if you will.				
12	MR. PIERSALL: John, if it turns out that it is	12	MS. BLACK: If you take a look, as you go through				
13	practicable to clean up to, say, background levels and that	13	the history and Campbell was decided back in '95 to				
14	there's no evidence that the shipyards in question,	14	the cleanup and abatement order to basically Option 4,				
15	whichever one it would be, can't afford to clean it up,	15	they're all kind of clustered together. What would be the				
16	does that kind of preclude us from doing anything except background levels?	16	incontinuity of deciding one level for shipyards, but then				
17 18	MR. RICHARDS: Let me understand your question	17 18	four and a half years ago it was decided another level within the bay? Do you see what I'm saying? Campbell is				
19	concetly. You're saying that it would be determined that	10	one level, but potentially you have				
20	the Board would find that it is practicable to achieve	20	MR. RODRIGUEZ: I think that's where your				
21	background cleanup, and that there is no evidence that it	20	discretion comes in because you do have that range to pick				
22	would be impracticable for the shipyards to achieve that?	22	from.				
23	MR. PIERSALL: That it would be cost prohibitive.	23	DR. DAY: Following up on that, have we set levels				
	yeah.	24	for the Campbell shipyard?				
25	MR. RICHARDS: Then according to the terms of	25	MR. RODRIGUEZ: Yes.				
-	Page 26		· · · · · · · · · · · · · · · · · · ·				
1	92-49, you would be obligated to require cleanup to	1	Page 28 MS. BLACK: Yes, it's in Option 4.				
2	background.	2	DR. DAY: Campbell is where they're going to build				
3	MR. MINAN: Let me ask, I think, a follow-up to	3	a hotel that's going to support the hallpark; is that the				
4	Frank's question, or it may be Frank's question again in a	4	one? That's the shipyard?				
5	slightly different guise. And that is if we were to	5	MR. RODRIGUEZ: The one next to the convention				
6	establish background levels for NASSCO, say, what	6	center.				
7	precedential value would that determination have on all of	7	DR. DAY: And did we do that on the basis of				
8	the other shipyards in the bay? Would we be required	8	biological tests or just on the chemistry?				
9	similarly to treat any other shipyard in the bay according	9	MR. RODRIGUEZ: No, it was quite a bit of				
10	to the standard of background levels?	10	biological testing, that third option I showed on the last				
11	MR. RICHARDS: Yeah, it would certainly establish a	11	slide where they did a full and comprehensive analysis. And				
12	precedent that for that cleanup, background cleanup was	12	then based on that, we brought it before the Board, maybe				
13	practicable, yes. It would establish a precedent that that	13	some of you, I don't think all of you, and the Board				
14	was an appropriate level of cleanup.	14	decided to set the cleanup level at that AET.				
15	MR. PIERSALL: Then each case you would also have	15	DR. DAY: So assuming Ms. Black's point, at least				
16	to look at it and say, is it economically feasible or	16	logically, in order to avoid full employment for lawyers,				
17	MR. RICHARDS: That's true. Practicability might	17	it would be sensible to start out at least at the same				
18	be affected by site-specific conditions.	18	Campbell level. And then if we find evidence to change it				
19	MR. PIERSALL: It wouldn't necessarily, say, set a	19	up, we might change Campbell as well. But at least they're				
20	precedent to say, okay, we set the background level for	20	all linked together, if that makes some sense.				
21	these because we know they can afford to do it, so	21	MR. RODRIGUEZ: It did make sense.				
22	everybody in the bay has to live by that. As opposed to	22	DR. DAY: It depends on who your lawyer is.				
23	saying, okay, background level is the desired result, but	23	MR. PIERSALL: I don't think that the level we set				
24	this guy for other reasons, whatever, can't afford it,	24	for Campbell sets a hard precedence, if I'm correct. Is				
25	it's not economically feasible, and then if he can do it,	25	that right, John?				

Page 25 - Page 28

	Conde	nse	
	Page 29		Page 31
1	MR. RICHARDS: That's correct. It was based on a	1	biological over there and change their levels.
2	site-specific establishment of the AET levels, but the	2	MR. PIERSALL: That's possible. I think part of
3	Board retains the continuing jurisdiction to reassess the	3	the problem is they had enough financing for that hotel
4	adequacy of those levels and the adequacy of the level of	4	that they were supposed to build there, so they're not
5	cleanup under the principles of 92-49.	5	doing anything. I think that probably has a lot to do
6	MR. PIERSALL: Just a question here, if we decided	6	with it.
7	that we made a mistake on Campbell cleanup, can we go back	7	CHAIRMAN BAGLIN: Now we have another subject
8	and revisit that and say you got to clean it up to	8	emerging. Do you have anything else, Vicente?
9	background levels or to another level?	9	MR. RODRIGUEZ: No.
10	MR. RICHARDS: Yes.	10	CHAIRMAN BAGLIN: I have speaker slips from 12
11	MR. PIERSALL: That's not on the Board right now.	11	individuals who would like to comment on this before us.
12	That's just a question. I'm trying to find out our	12	I'm sure, as you all know, we're sent quite a package ahead
13	parameters.	13	of time that we've got a lot of information on. It would
14	CHAIRMAN BAGLIN: Any more questions right now?	14	be very helpful to us if you would be very specific about
15	MR. RODRIGUEZ: I would just like to add another	15	what you support or do not support. And, also, do not feel
16	clarifying point. When the Campbell numbers were developed	16	inclined that you have to get comfortable at the microphone
17	and selected as the cleanup level, it was made clear in the	17	and spend your entire five minutes there.
18	cleanup and abatement order and to the Board that the	18	What I'd like to do is give the first
19	cleanup numbers derived at Campbell was designed for	19	opportunity to speaking to NASSCO and Southwest Marine, if
20	Campbell, and	20	you'd care to take advantage of that. Mr. Hartnett,
21	MR. PIERSALL: Site specific.	21	NASSCO?
22	MR. RODRIGUEZ: Yes. And the intention was not to	22	MR. CHEE: Chairman Baglin, Mr. Hartnett does not
23	set a precedent for using those numbers at other shipyards.	23	represent NASSCO. Mr. Chee is speaking on behalf of
24	What's happening now is there is no biological data at	24	NASSCO.
25	these other shipyards, and instead of looking at a blank	25	CHAIRMAN BAGLIN: Oh, excuse me.
	Page 30		Page 32
1	wall, we're looking at Campbell shipyards to get an idea at	1	MICHAEL CHEE,
2	these other shipyards.	2	MR. CHEE: Excuse me, I was just trying to clarify
3	DR. DAY: I realize Campbell is not before us, but	3	where the controller was for the presentation. Good
4	since we set levels for Campbell back then, have we done	4	afternoon, my name is Mike Chee. I'm the environmental
5	continued testing or monitoring at Campbell?	5	manager at NASSCO. We're located at Harbor Drive and 28th
6	MR. RODRIGUEZ: There has been monitoring under	6	Street as you've seen on the maps before you today.
7	their NPDES program, but not for biological. There has	7	We would like to thank you for the
8	been no biological testing.	8	opportunity to speak today. Obviously this is a very
9	DR. DAY: And they've been cleaning up.	9	important issue for all of us. The next slide that you'll
10	MR. RODRIGUEZ: No. They are currently in	10	see is a recap of staff's slides where they're pointing out
11	violation of their cleanup and abatement order, and the	11	the specific options that have been proposed within the
12	executive officer issued a notice of violation, I believe	12	packets that you've been presented.
13	it was in August.	13	In addition to those options, I'd like to
14	DR. DAY: I see. I'm only trying to remember,	14	just make a couple of specific comments on those options
15	they're not cleaning up because they're not sure it's	15	and a couple of comments on the biological testing that we
16	final or something like that? Why aren't they cleaning	16	are proposing and that you have before you.
17	up?	17	In addition, the additional biological
18	MR. RODRIGUEZ: We have not gotten an official	18	testing that we're proposing or the toxicity testing, it
19	response from Campbell why they have not cleaned up. They	19	will be conducted on several transects that are extending
20	are working on their response. It has been complicated a	20	out from the remediation area. That is, on lines that
21	bit because the port is now actively involved in the	21	extend out from the remediation area, numerous samples will
22	cleanup at Campbell, and so we're told that the response to	22	be taken and analyzed, and those will be extending out from
23	the notice of violation is being worked together with the	23	the existing remediation area.
24	port.	24	What we would then do is propose to evaluate
25	DR. DAY: Maybe we should do some more testing of	25	the test results of those and determine if the remediation

Page 29 - Page 32

	Conde	-nse	
	Page 33		Page 35
1	boundary is statistically different from the reference	1	data base that was developed by NOAA from various sites
2	station within the bay. Because of the additional samples	2	throughout the United States. They were developed without
3	that are being taken, the remediation area can be expanded	3	regard for actual conditions in San Diego Bay, and, more
4	if required to make sure that we demonstrate protection of	4	importantly, NOAA advises that ERMs are not intended as
5	beneficial uses and water quality. Additionally, the	5	cleanup or remediation targets, and also cautions that ERMs
6	toxicity tests will provide other benefits as we establish	6	are not necessarily predictive of toxicity thresholds.
7	a cleanup standard that's protective of San Diego Bay.	7	As far as Option 1, the Board has determined
8	The biological data will support the	8	cleanup levels that are required to protect beneficial uses
9	establishment of cleanup levels that do, in fact, protect	9	at various times in the past and at various locations, but
10	the beneficial uses and water quality, rather than choosing	10	never at background.
11	an arbitrary chemical value. The testing will also address	11	The Board has tailored cleanup to the
12	the peer review comments that were raised concerning the	12	specific site circumstances. Few examples, Paco terminals,
13	Campbell AETs and the transferring of those AETs to the	13	copper was set at 1,000; Shelter Island, 530. Campbell as
14	shipyards. The testing also uses a toxicity standard that	14	we've heard is at 810. And at Convair Lagoon, dredging
15	has been validated in other areas of the country.	15	didn't take place. A cap was placed over the contamination
16	Additionally, the testing is designed to	16	site.
17	achieve the required level of environmental protection	17	We believe that cleanup to background is not
18	without incurring additional delays or unnecessary costs.	18	legally required, and, more importantly, the key goal is
19	Determining the appropriate remediation level through this	19	the protection of the beneficial uses and the water
20	biological testing is consistent with the prior practices	20	quality.
21	the Board has used in setting cleanup standards.	21	This is a chart that you've seen before from
22	Campbell AET approach, when you add to this	22	staff obviously. I think it is a very effective chart. It
23	approach the biological testing that we're proposing, you	23	shows that the risk of pollutants remaining decrease as you
24	have in our opinion the most timely and the most	24	move more towards the background level. It also shows that
25	cost-effective method to achieve this protection of	25	the risk of sediment degradation increases as you move more
	Page 34		Page 36
1	heneficial uses. The additional testing program is a	1	toward the AET level.
2	comprehensive test program, so that if the initial analysis	2	What's not addressed on this chart is
3	does not confirm the selected cleanup levels will protect	3	toxicity, in other words, the actual biological effects
4	beneficial uses, the outer testing area, as I said, will be	4	that you would see if there was any pollutant remaining in
5	expanded until we reach a satisfactory result.	5	the sediment.
6	Option 3 represents an extrapolation from	6	CHAIRMAN BAGLIN: Mr. Chee, you have gone to six
7	the AET values that have been determined by the Board.	7	minutes already, and I know you gave us a letter on October
8	What this option does is it has the benefit of being more	8	4th that had quite a bit in there. Could you please draw
9	timely than Option 5 and more cost effective than Option 1	9	your remarks to a conclusion.
10	and 2.	10	MR. CHEE: This is the last chart, thank you. If
11	The additional testing that will be	11	you add another arrow onto this chart, starting with the
12	conducted on top of the safety factor is really a	12	"no action," toxicity would tend to decrease as you move up
13	belts-and-suspenders-type of approach. It adds the safety	13	the graph.
14	factor or the cushion that staff has referred to within	14	Option 4 with the additional biological
15	their report to this approach.	15	testing that arc proposed will determine at what point as
16	As far as a site-specific AET, no evidence	16	you move up on that graph that no additional biological
17	has been presented or is available to indicate that the	17	effects are observed. If you go beyond that point, as
18	results from this option would be more reliable as an	18	staff has pointed out, there may be, in fact, environmental
19	indicator of protection of beneficial uses and water	19	harm that's caused.
20	quality than with Option 4. It represents an unnecessary	20	To go further up the graph is wasting
21	additional cost to reach the same conclusion that can be	21	effort, and it's wasting money without any additional
22	supported by the proposed testing. The cost of this study	22	environmental benefit. That is what I meant earlier when I
23	alone could begin to approach the cost of the ultimate	23	referred to cost-effective cleanup.
24	remediation.	24	We believe that with approval of additional
25	ERMs, as staff has pointed out, are from a	25	testing and the work plan, we can start the program within

Page 33 - Page 36

	Conde	nse	
	Page 37		Page 39
1	three weeks. We've already submitted all dredging	1	CHAIRMAN BAGLIN: Your name again, sir.
2	applications to the appropriate agencies, and we continue	2	MR. SACKETT: I'm sorry. This is Richard Sackett
3	to voluntarily work with staff and with the Board to try to	3	again with NASSCO.
4	implement a plan that will protect beneficial uses and	4	I beg to differ somewhat with Attorney
5	water quality.	5	Richards' characterization of the cost issue and the cost
6	We would recommend that the Board adopt	6	analysis. We believe that under 92-49 and the code, the
7	Option 4 and authorize us to do the additional toxicity	7	issue of cost is not an absolute cost. It isn't whether we
8	testing. Thank you.	8	can afford to do it or not.
9	CHAIRMAN BAGLIN: Mr. Minan has a question.	9	The question is what's the most effective
10	MR. MINAN: Actually, I have a couple of questions.	10	use of funds in order to achieve the required environmental
11	I'm trying to get an assessment of the economic impact of	11	benefit. Whereas, if I can achieve the environmental
12	the background cleanup, and there are three areas that I	12	benefit for X dollars, I'm not required to spend
13	don't know whether you're the right person to answer this	13	X-plus dollars to achieve more that isn't required by law
14	or maybe one of your staff or colleagues here today would	14	to restore beneficial uses.
15	be able to help me figure out the economic consequences.	15	The key is what do we have to do to restore
16	First, on your building contracts, do you	16	beneficial uses, and we propose a program that we think
17	have an environmental remediation pass-through provision so	17	will address whether or not beneficial uses are, in fact,
18	that some costs that might be related to remediation would	18	being harmed. There's testing that's going to be done, and
19	be passed through to a contractee with you?	19	that will answer that question.
20	MR. CHEE: I'm really not the right person to be	20	MR. MINAN: I appreciate your position. It would
21	asking that question.	21	be interesting to me to know how you deal with the
22	MR. MINAN: Is there somebody who could answer that	22	remediation costs.
23	from your group? I'd also like to know if you've ever made	23	MR. SACKETT: We'll still do that for you.
24	a claim under any contract for remediation cleanup costs	24	MR. MINAN: There's just one other line of inquiry
25	with any of your contractees.	25	that I have of an economic nature, and that is to what
	Page 38		Page 40
1	MR. SACKETT: Richard Sackett on behalf of National	1	extent do your environmental liability insurance provisions
2	Steel & Ship Building. Mr. Minan, I don't have the	2	permit you to make a claim against your insurance companies
3	answers. What I wanted to promise you is that we do	3	that would, in fact, bear all or a significant portion of
4	have I believe the comment period has been extended for	4	the cost of any remediation, because obviously that would
5	a full week, and I'm writing your questions down. I'll be	5	affect significantly the analysis with regards to certainly
6	glad to respond to those in writing and give you the full answer to those.	6	background levels, not so much with regards to what you are
8	MR. MINAN: I appreciate that. There are a couple	7	proposing.
9	other questions that I have also.	8	So those are three areas in the realm of
10	MR. SACKETT: I'm going resume my seat and write	9 10	economics that would be interesting to me. MR. SACKETT: Got the questions, thank you.
11	them down, thank you.	11	MR. PIERSALL: I have a question. Anybody here to
12	MR. MINAN: The second area that I'm interested in	11	answer it?
13	trying to assess the economic impact to not only you but to	12	It seems to me that for about the past 40
14	any of the other shipyards in this area, is to what extent	13	years you guys have been throwing pollutants in our bay,
15	do you expense as an ordinary business expense, any	15	and my question is why you shouldn't be responsible for
16	remediation costs that you might incur with regards to a	16	cleaning up those pollutants that you put in there, period.
17	project like this, or capitalize those costs, or take	17	MR. CHEE: Couple of thoughts on that. I mean, we
18	advantage of Section 198 of the Internal Revenue Code	18	heard in the earlier presentations today about the whole
19	provisions, which I alert you are due to expire at the end	19	issue, nonpoint source runoff from the entire community in
20	of this year. So how you deal with these costs as a	20	this area. And while NASSCO obviously has had storm water
21	practical matter certainly would influence my thinking on	21	discharges from our facility, there has been throughout the
22	the issue.	22	entire watershed area, a lot of discharges that would be
23	MR. SACKETT: I do have somewhat of a reply,	23	considered contaminated stormwater.
24	although it's certainly different. And I think I would beg	24	And I think without the controls being in
25	to differ	25	· · · · · · · · · · · · · · · · · · ·
Ĺ			

Page 37 - Page 40

· · · · ·	Conde	nse	ді
	Page 41		Page 43
1	difficult statement to make, that NASSCO has or any other	1	clean up to to protect beneficial uses and water quality,
2	cntity, whether it's a shipyard or not, has been	2	and that was the point that I was trying to make on the
3	discharging continuously for a 40-year time period.	3	difference between a site AET.
4	MR. PIERSALL: I don't think there's any question	4	DR. DAY: Well, I still don't understand, but I'll
5	that they have been. Now, how much they have in addition	5	think about it.
6	to the storm drain problems, I'm not really sure. But I	6	MR. RICHARDS: Mr. Chairman, I'd like to ask
7	think the studies that have been made in that area pretty	7	Mr. Chee a question. If I'm not mistaken, what you're
8	well point to the shipyards being a major discharger in	8	proposing to do is achieve a cleanup that will be not
9	there.	9	significantly different in terms of toxicity and impact on
10	CHAIRMAN BAGLIN: Any other questions for Mr. Chee?	10	beneficial uses than what exists in the bay at large.
11	DR. DAY: First, why do you suggest that your area	11	MR. CHEE: Correct.
12	or your levels should be set just by your own footprint	12	MR. RICHARDS: Which is to say background.
13	rather than by background No. 3, or background No. 2, or	13	MR. CHEE: Correct.
14	background No. 1?	14	MR. RICHARDS: So you are proposing that NASSCO
15	MR. CHEE: Mr. Day, what we were trying to get to	15	would clean up to what amounts to background, not
16	the point of is that there is a point where instead of just	16	necessarily in terms of chemical concentrations, but in
17	looking at chemical values, you need to look at the	17	terms of toxicity, impacts on the environment, diversity of
18	biological effects that are occurring out in the bay,	18	the community, et cetera, et cetera, et cetera.
19	are you, in fact, causing harmful impact to the bay, are	19	MR. CHEE: That is the key point that we don't want
20	you affecting the beneficial uses, are you affecting the	20	to be just assuming a cleanup standard, but determine the
21	water quality.	21	difference between our site and the reference stations from
22	And without doing toxicity testing, we don't	22	a toxicity standpoint, a biological effects standpoint,
23	believe that you can answer that question by just looking	23	that there is no difference
24	at chemical values whether they're at our site or other	24	MR. RICHARDS: So you'd be saying that background
25	sites for a reference. The toxicity testing is a key	25	might differ in terms of concentrations from reference
	Page 42		Page 44
1	component that is currently missing.	1	station 3, but that the outcome of your cleanup would be a
2	DR. DAY: Perhaps I misunderstood your	2	restoration of the level of beneficial uses, the biologic
3	presentation, but I thought you were disputing the choice	3	diversity, the health of the community that would be
4	of the staff to pick as a comparison station No. 3, and you	4	tantamount to background?
5	wanted a station within your own area.	5	MR. CHEE: Yes, it would.
6	MR. CHEE: I don't believe that was part of the	6	MR. PIERSALL: I have a question on that. Maybe
7	presentation. Are you referring to part of the material	7	I didn't understand the connotation of "background." My
8	that we had submitted to you?	8	definition of "background" would be clean up to the point
9	DR. DAY: No. On the slides.	9	where if the shipyards had never been there, what would the
10	MR. CHEE: We didn't argue with the reference	10	background be there.
11	station.	11	In other words, not to go to some point in
12	DR. DAY: I see, okay. I think I also heard,	12	the bay and say, okay, we'll clean up to this level. Now,
13	perhaps again mistakenly, that doing additional	13	that whole cotton-pickin bay is pretty polluted. I
14	bioassays or testing would cost almost as much as the	14	wouldn't cat a fish out of there, or I wouldn't swim in
15	benefits or something to that effect. What was that	15	there at all, anywhere in the bay. And I wouldn't want the
16	statement?	16	cleanup just to keep it at that level.
17	MR. CHEE: It was the statement that as you if you go in now and do build on the work that has been	17	I mean, we got to start somewhere to clean
18 19	done throughout the bay and do biological testing based on	7000	up that bay. If we just clean it up to the level, to the
117	that, you have a certain expense associated with that.	20	highest level it is right now, we'll never get it cleaned. MR. RICHARDS: I think there is certainly a range
	man, you have a contain EXPONSE associated with that.		of conditions that might be deemed background. The
20	-	111	
20 21	If you now go in to developing a	21	
20 21 22	If you now go in to developing a site-specific AET, you're in essence ignoring all existing	22	background conditions that are addressed in the technical
20 21 22 23	If you now go in to developing a site-specific AET, you're in essence ignoring all existing data and starting again from scratch. So your cost jumps	22 23	background conditions that are addressed in the technical report that you've got do not reflect pristine background
20 21 22	If you now go in to developing a site-specific AET, you're in essence ignoring all existing	22	background conditions that are addressed in the technical

Page 41 - Page 44

r	Condenselt				
	Page 45		Page 47		
1	I think you have to make a judgment about	1	r r		
2	what level of background environmental quality, what level	2	be in order to sustain the beneficial uses.		
3	you're going to set to represent background water quality	3	MR. PIERSALL: I don't think that's true.		
4	and background environmental quality.	4	MR. RICHARDS: If that is not true and background		
5	DR. DAY: Doesn't Porter-Cologne refer to	5	is polluted, then this discussion becomes meaningless, and		
6	background as what exists now?	6	the only acceptable cleanup level is cleanup to the		
7	MR. RICHARDS: Porter-Cologne doesn't really refer	7	threshold of pollution or beyond, but the issue of		
8	to background.	8	background becomes mute. You certainly could not set a		
9	DR. DAY: There's some statements I remember	9	cleanup level below the threshold of pollution.		
10	where	10	CHAIRMAN BAGLIN: May I jump in? I think that		
11	MR. RICHARDS: In Section 13304 it simply says that	11	we're learning a lot through this process. A key thing for		
12	you have the authority to require that waste that has been	12	everyone to remember is we have another hour of testimony		
13	discharged be cleaned up, and the presumption of that	13	to come before us, so we might want to save some of our		
14	language is that all of the waste that was discharged	14	ideas and so on at the end, and we can do it especially if		
15	should be cleaned up.	15	we're giving opinions. Hold that, and let's listen to the		
16	It also says that you have the authority to	16	testimony and move ahead if we can.		
17	require abatement of conditions of pollution and nuisance	17	THE REPORTER: Mr. Baglin, can we take five minutes		
18	associated with that discharge. Porter-Cologne does not	18	before we go on to the rest?		
19	define what "background" is, and it leaves it up to you as	19	CHAIRMAN BAGLIN: If we can reconvene at 3:20.		
20	a board. You as a board establish the minimum levels at	20	(Whereupon, a brief recess was taken.)		
21	which pollution the pollution threshold which is where	21	CHAIRMAN BAGLIN: Good afternoon. If we can		
22	water quality objectives are, and that establishes the	22	reconvene the meeting at this point in time, and I am		
23	water quality that's necessary to sustain the beneficial	23	trying to allow those who are representing the shipyards to		
24	uses that you've identified.	24	come up first. Mr. Hartnett, are you representing		
25	And then the state board's	25	I see here now it's the unions of NASSCO employees, so		
	Page 46		Page 48		
1	anti-degradation policy says that where water quality is	1	you're invited to make your comments.		
2	better than it needs to be in order to sustain the	2			
3	beneficial uses, in other words where it's better than the	3	CHRIS HARTNETT,		
4	water quality objectives, you should not allow degradation	4	MR. HARTNETT: Good afternoon, my name is Chris		
5	of water quality below that background level, which is to	5	Hartnett. I'm a representative of the United Waterfront		
6	say but that is the existing background level at some	6	Council that has six unions and the craft workers that work		
7	point in time, and certainly background levels vary over	7	there at NASSCO every day, approximately 2,000 people.		
8	time.	8	I don't know anything about AETs and ERMs.		
9	But you have to make a policy judgment about	9	I do know about the environment that these 2,000 people		
10	which background level you're going to deal with in setting	10	have to put up with every day. As a ship is completed and		
11	something like a background level as the basis for a	11	put into the water, these people work in an open-bottom		
12	cleanup.	12	dinghy, and they are subject to the spray that comes off of		
13	DR. DAY: If I understand the thrust of	13	the ocean.		
14	Mr. Piersall's question, it wouldn't seem to me to be	14	For instance, today when the wind is		
15	reasonable to expect that we would define background to be	15	blowing, they end up ingesting some of that water that		
16	something that we could somehow extrapolate backwards in	16	comes off of the ocean. They put up with the environment		
17	time to be before the Porter-Cologne Act.	17	that NASSCO has them work in every day, and it's not a		
18	MR. PIERSALL: As I stated a while ago, I	18	healthy environment.		
19	wouldn't want to say, okay, are we going to take a point	19	They don't know anything about AETs and		
20	somewhere in that bay and say that's the background when	20	ERMs. All they know is they go to work every day, and they		
21	the bay is polluted. And I don't think we can we	21	put up with this environment. And we would hope that you		
22	probably had a hard time finding a place in that bay to	22	would take heed to the fact and request that and keep		
23	take a sample that would even qualify for the beneficial uses.	23	NASSCO's feet to the fire, and bring the bay back to something that is a plausible working condition for these		
	4000.	24	someting that is a plausible working condition for these		
24 25	MR. RICHARDS: This discussion all is premised on	25	people to work under every day, whereas now it's not. And		

Page 45 - Page 48

· ·					
	Page 49		Page 51		
1	I thank you very much.	1	summarize some of these points that we'd just like to bring		
2	CHAIRMAN BAGLIN: Thank you, sir. I believe there	2	to your attention, and then concluding remarks by Mr. Dave		
3	are three representatives from Southwest Marine who wish to	3	Mulliken to finish our presentation. Thank you very much.		
4	talk. First I have Shaun Halvax?	4			
5		5	LUCINDA JACOBS,		
6	SHAUN HALVAX,	6	MS. JACOBS: Thank you. We very much appreciate		
7	MR. HALVAX: Yes, thank you very much. Thank you	7	the opportunity to provide comments, and we also understand		
8	Mr. Chairman, members of the Board, my name is Shaun	8	and appreciate the desire of the regulators and the		
9	Halvax, and I manage environmental affairs for Southwest	9	community to protect and improve the beneficial uses of		
10	Marine. My presentation today is not going to take more	10	San Diego Bay.		
11	than 10 or 12 minutes.	11	We've been working with the shipyards for		
12	CHAIRMAN BAGLIN: 10 or 12 minutes? Is that all	12	several years now and with the staff to develop sediment		
13	three of you combined?	13	cleanup approaches for sediments in the bay that are based		
14	MR. HALVAX: Yes.	14	on sound scientific principles. We agree wholeheartedly		
15	CHAIRMAN BAGLIN: We have five minutes per person.	15	with the staff perspective on Options 1 and 2.		
16	MR. HALVAX: Yes, yes, five minutes per person.	16	The cons for these options far outweigh the		
17	Southwest Marine recognizes its	17	benefits, or the cons outweigh the pros. There's no		
18	responsibility to the sediment quality within the leasehold	18	scientific support for either of these options, and no		
19	since its tenancy at the facility which has been about 20	19	other rational scientific conclusion could be reached.		
20	years. Southwest Marine is looking forward to this board	20	However, we also agree with the staff on Option 6. That		
21	resolving and establishing cleanup standards for the	21	is that no action is not appropriate for the bay.		
22	shipyard.	22	We believe that refinement of the approaches		
23	We believe your staff has done a very good	23	embodied in Options 4 and 5 is the appropriate approach to		
24	job in identifying, assessing and illustrating the data	24	take. These approaches integrate site-specific chemical		
25	that has been accumulated to date on the other sites as	25	and biological data to identify no effects cleanup levels		
	Page 50		Page 52		
1	well as Southwest Marine.	1	for the sediments.		
2	There is a significant amount of	2	The refinements that we offer to these two		
3	chemistry-related data at Southwest Marine. I think	3	options address issues with the proposed testing program.		
4	somebody spoke here earlier about the fact that additional	4	There's a wide range of biological tests of varying degrees		
5	biological assessment is being contemplated to coordinate	5	of ecological relevance that are available. The		
6	that chemistry to look at exactly what's going on in the	6	requirement of the proposed requirement for four different		
7	sediments at Southwest Marine.	7	biological tests with nine different assessment endpoints		
8	We would like to briefly overview some	8	is unprecedented for any environmental investigation of		
9	points that talk to and are related to the alternatives and	9	sediments.		
10	the options being presented, and I would also like to	10	Instead we believe that for sites like the		
11	briefly discuss the costs. Southwest Marine has provided	11	shipyards, which have a limited set of chemicals with a		
12	costs to your staff to look at how each option is derived	12	limited potential to bioaccumulate, it's important to		
13	within those costs.	13	factor in ecological relevance of these different		
14	There are several factors, as you can see by	14	biological tests. For example, the larval tests that are		
15	tables 1 and 2. And generally speaking, for Southwest	15	proposed are generally less ecologically relevant than some		
16	Marine, the ERM is approximately three feet of dredging	16	of the other tests, primarily because the larvae that are		
17	throughout the shipyard. The ERM and background are very	17	used in these tests do not live in or on the sediments.		
18	similar at Southwest Marine because we're a relatively	18	In contrast, the direct measurement of the		
19	small facility.	19	life forms that live in and on the sediments is of the		
20	And then the other end of that, the Campbell	20	highest ecological relevance and is also a direct		
21	AET would be approximately four and a half feet of dredging	21	measurement of the most sensitive beneficial use as defined		
22	within a particular isopleth that is in the dredging plan	22	by the staff. These are the types of issues that we think		
23	that's been designed.	23	need to be considered in refining the testing programs		
24 25	With that, I'd like to introduce Ms. Lucinda Jacobs from Exponent Environmental Group who's going to	24	identified in Options 4 and 5.		
25	Jacobs nom Exponent Environmental Group who s going to	25	We also think that refinements to Options 4		

Page 49 - Page 52

	Condenselt			
	Page 53		Page 55	
1	and 5 are preferred over Option 3 with its 20 percent	1	And I think the reason it's helpful to keep	
2	safety factor primarily because they're based on some very	2	that in mind is because that slight significant difference	
3	sound scientific principles rather than an arbitrary safety	3	really implicates a larger body of law, as Mr. Richards	
4	factor.	4	correctly alluded to nuisance concepts. Indeed if we were	
5	I think in the overall cleanup it's also	5	looking for a legislative framework that was on this kind	
6	important to remember that the act of dredging sediments	6	of problem, probably the closest thing I would say would be	
7	has adverse effects that need to be considered as noted by	7	the Federal Superfund Law, not really the Water Code or the	
8	the staff in their report.	8	Federal Clean Water Act.	
9	And, finally, for both the site	9	• And I say that for the very reason that the	
10	characterization and site cleanup, it's important to	10	Federal Superfund Law does contemplate remediation of	
11	balance the net environmental benefits against the costs,	11	environmental problems that is appropriately	
12	and that's been alluded to several times so far.	12	environmentally protective, but in every instance is cost	
13	We will be addressing these issues in	13	effective.	
14	greater detail in our written comments and encourage you to	14	And I forgot which of the board members	
15	seriously consider these views on these technical issues.	15	asked about this question, the issue of cost effectiveness	
16	Thank you.	16	is not simply a black and white issue. It can be	
17	CHAIRMAN BAGLIN: Thank you.	17	effected or regulated on affordiveness or not afforded;	
18		18	that's not the issue. The issue is what is cost effective	
19	DAVE MULLIKEN,	19	and necessary to achieve the environmentally protected	
20	MR. MULLIKEN: Chairman, I'm not sure I can do much	20	result.	
21	to get these microphones any closer to me. I'm too tall.	21	That is the result that Exponent has studied	
22	I'll just speak up.	22	extensively and is recommending here which is, if you will,	
23	Thank you for taking the time to hear from	23	a suite of testing, biological testing as contrasted to	
24	the representatives of Southwest Marine today. I think	24	chemistry testing in order to be able to intelligently	
25	that the message here is that obviously everyone involved	25	determine what is the environmentally beneficial result	
	Page 54		Page 56	
1	in this in the first instance should be applauded for their	1	that is the result that will be consistent with protecting	
2	extensive efforts that's been devoted to this. And I	2	beneficial uses.	
3	should say perhaps not only the effort that's been devoted	3	I think it is important for us to bear in	
4	to it, but the endurance shown by everyone involved in	4	mind that in understanding what those beneficial uses are,	
5	this. This issue has been before the Board for an	5		
6	extensive period of time.	6	none of the operative planning documents contemplate	
7	Whatever decision the Board makes ultimately	7	eliminating shipyards from the face of San Diego Bay.	
8	has to be grounded on good science. But in this context, I	8	The goal here is to achieve what is	
9	submit to you that good science and cost effectiveness or	9	environmentally beneficial to protect beneficial uses of	
10	the cost-effective approach are one and the same.	10	the water and to do so cost effectively. I think the	
11	Mr. Richards correctly reminded you that the	11	direction the staff seems to be going will accomplish that	
12	operative sections of the Porter-Cologne water code that	12	result, and I understand this is a complex topic, but I	
13	drive this say nothing sufficiently specific to constrain	13	think ultimately it's one that is susceptible from being	
14	your decision and tell you what is the correct answer in	14	resolved in an appropriate manner.	
15	black and white terms.	15	We were determined to stick to our time	
16	Indeed I submit that this entire issue is	16	limits here, and so I thought I could perhaps at least in	
17	something that falls into a gray area. When the	17	part take a crack at answering some of the questions that	
18	Porter-Cologne statute was enacted and Section 13304	18	Mr. Piersall and Mr. Minan had addressed to the NASSCO	
19	cleanup and abatement order provision was incorporated into	19	representatives. But to make sure I didn't miss the	
20	this statute, it envisioned abating discharges to water.	20	opportunity, I did want to make two quick comments, if you	
21	It didn't really contemplate, if you will, in the first	21	will, on process issues.	
22	instance the remediation of sediments. We're dealing with	22	You're still in the evidentiary accumulation	
	a sediment remediation here as opposed to a direct	23	process, if you will. The comment period will remain open	
24	discharge to water which is more or less, if you will, the	24	here for another several days. The staff obviously is	
25	natural and more traditional focus of Section 13304.	25	challenged with digesting a lot of material here. I find	

and the second sec

Page 53 - Page 56

${\bf CondenseIt}^{{}^{\rm TM}}$

-	Condenselt				
	Page 57		Page 59		
1	it somewhat unusual that as we proceed to a decision,	1	MS. CAPRETZ: That's fine, if they can understand		
2	you're doing so without the benefit of the staff	2	it. Now I lost my place.		
3	recommending what they think is the right answer.	3	So the basic bottom line for us is that we		
4	Now, I understand in fairness they're trying	4	have a very simple premise here. The shipyards have		
5	to lay out the array of options and do the very best job	5	illegally discharged pollutants into San Diego Bay, and it		
6	they can in analyzing the pros and cons in each of those,	6	is their responsibility to clean them all up. I think		
7	and I think that's very useful. But as the evidentiary	7	Frank Piersall articulated it best by saying just that, and		
8	accumulation process comes to an end, it seems to me it may	8	that is the bottom line point.		
9	be useful that as you deliberate this issue in November,	9	So what I want to do with this graph is sort		
10	that you have the benefit of the staff recommendation.	10	of show you the universe of what we're talking about. What		
11	A second point that I would say, and I will	11	we have unfortunately my numbers are wrong because of		
12	make it clear on this issue that we simply speak for	12	the recent staff report that I received is we have a		
13	Southwest Marine, but when you have enacted a resolution,	13	total for NASSCO of 131,281 cubic yards of contaminated		
14	whatever that may be in Southwest Marine's case, at least	14	sediment. That's the entire universe of contaminated		
15	it's our view that that should then be followed by a	15	sediment.		
16	cleanup and abatement order. I believe that the statutory	16	So the first question for you is so what do		
17	underpinning, if you will, is Section 13304, and that would	17	we do with all this contaminated sediment? Well, first		
18	be the appropriate thing to do.	18	obviously like you guys have been discussing, you look at		
19	Again, I want to make sure we didn't run	19	the law, what does the law say. Contrary or maybe		
20	over our time. If it's appropriate or if the Board wishes,	20	consistent with John Richards, we believe the law is very		
21	I would be happy to take a crack at a couple of questions	21	simple and straightforward. You must clean up to		
22	that perhaps were not fully answered in the previous	22	background unless background levels cannot be restored,		
23	CHAIRMAN BAGLIN: Since the time limit has been	23	"unless" not "or."		
24	extended for written materials to come in, I think we	24	You cannot clean to backgrounds or a lower		
25	prefer that you probably address them in those materials.	25	level of water quality. You must clean to background		
	Page 58		Page 60		
	MR MULLIKEN: Okay. Thank you very much.	1	unless water quality unless background levels cannot be		
2	CHAIRMAN BAGLIN: The next three speakers: Nicole	2	restored. And the way to determine if background levels		
3	Capretz, Cara Franke and Jim Peugh.	3	cannot be restored is to look at the economic and		
4		4	technological feasibility.		
	NICOLE CAPRETZ, MS. CAPRETZ: Good afternoon, I'll pass this out	5	We've seen no analysis done for this		
6	real quick. As I was thinking about what I was going to	6	threshold question, and so for us it's imperative that this initial question be approved before up over a series of the series o		
8	say oh, my name is Nicole Capretz with the Environmental	7	initial question be answered before we even consider adopting cleanup levels that are lower than background.		
9	Health Coalition.	8	But just for argument sake because staff		
10	CHAIRMAN BAGLIN: Can you also describe what's	10	seems to be going along with the legal interpretation that		
11	being passed out.	11	the legal standard is protecting beneficial uses, I'd just		
12	MS. CAPRETZ: Oh, sure. This is a very rudimentary	11	like to draw your attention to the chart. And what we have		
13	graph of my understanding of the issue that will hopefully	12	obviously is showing all the contaminated sediment. On the		
14	clarify our position and why we hold the position we do. I	13	left-hand corner you see the AET values.		
15	don't know if that will accomplish what I'm hoping it will,	15	This is the level at which the shipyards		
16	but maybe it will.	16	would like to clean up. This means that only and my		
17	So, like I said, last night as I was trying	17	numbers again are wrong, and I clarified them with the		
18	to determine how I was going to approach speaking about	18	staff report only 9 percent of the contaminated sediment		
19	this issue, I wanted to try to distill the issue as much as	19	would be removed. This is providing the bare level, the		
20	possible, try to clarify and simplify what the bottom line	20	bare minimum level of protection for beneficial uses of San		
21	is.	21	Diego Bay.		
22	CHAIRMAN BAGLIN: Sorry to interrupt, but since you	22	The AET levels are at the edge of		
23	passed these out, Art has additional copies and if anyone	23	destruction. If the shipyards add any level of a		
1	who is a party to this wishes to see a copy of what was	24	contaminant onto the sediments at that level, they will		
24	who is a party to this wishes to see a copy of what was	147			
24 25	passed out, you can get one.	25	become acutely toxic. They will be killing marine life.		

11. . . . 15 P. P. B.

Page 57 - Page 60

	Page 61		Page 63		
1	There's no safety factor involved at the AET. So they're	1	not taking the opportunity to remove as much pollution as		
2	not appropriate for cleanup levels.	2	we can. And, again, it is definitely feasible to remove		
3	Then you look at the AET, plus the staff has	3	all the pollution in this circumstance. It is definitely		
4	proposed a 20 percent safety factor. Well, then again,	4	technologically and economically feasible to restore the		
5	my numbers are wrong you're only going to be removing	5	sediment levels to background, and it's imperative that you		
6	13 percent of contaminated sediment. So what about the	6	do that.		
7	rest of the contaminated sediment? What's going to happen	7	And going to the cost issue because that		
8	to the marine life that's still being exposed to elevated	8	seems to be an issue of concern, in our opinion the only		
9	pollutant levels in the sediment?	9	cost to consider is the price San Diego Bay and the marine		
10	We don't know. Science doesn't really	10	life have had to pay from the onslaught of toxic chemicals		
11	answer that question for us. Science gives us tools to	11	that they've been exposed to.		
12	help us predict what might happen, but certainly we don't	12	In addition, let's not forget too that the		
13	know. All we do know is that there's still going to be	13	public has been subsidizing the use and, I would say, the		
14	elevated levels of pollutants in San Diego Bay. That's not	14	abuse of San Diego Bay by the shipyards. Because the		
15	acceptable.	15	shipyards have not once and for NASSCO's case 40 years		
16	The only analogy I can think of in thinking	16	or Southwest Marine's case 20 years ever had to clean up		
17	about this is if there's a patient who has a malignant	17	the sediment that they've contaminated. In addition,		
18	tumor in their body and the doctor says, well, I've spoken	18	they've profited, they've benefited from not having to		
19	to the HMO and we decided that we're going to remove	19	install pollution control technologies to stop that		
20	9 percent of your malignant tumor because that's the most	20	discharge.		
21	cost-effective thing we can do.	21	And, finally, I think it is somewhat		
22	We feel that doing the risk benefit	22	relevant that the shipyards are in an unprecedented level		
23	analysis, that removing 9 percent will insure that you	23	of financial stability right now. I think I included in my		
24	won't die tomorrow, but it will also insure that we'll be	24	letters some articles discussing the contracts that both		
25	able to spend the least amount of money. Well, this is	25	NASSCO and Southwest Marine have received.		
	Page 62		Page 64		
1	shocking. No one would ever accept that as an acceptable	1	These are shipyards that are very		
2	solution for threatening the life of a human.	2	financially secure and very capable of cleaning up all		
3	Look at it in relation to marine life. What	3	of their contamination, and we urge you to do right by		
4	you're saying is that if you use the AET value and you only	4	San Diego Bay and restore the health of this patient.		
5	remove 9 percent of the sediment, then you are still	5	Please restore the levels to background. Thank you.		
6	risking the life of all the marine life in San Diego Bay.	6	MR. PIERSALL: Nicole, what are you proposing as		
7	Well, we find that a morally bankrupt position and not	7	background level? We had this discussion as to what		
8	tenable and certainly not supported by law or the ultimate	8	background level is, and my understanding is you go out to		
9	goals of the Clean Water Act.	9	a spot in the bay and say, okay, here's the reference and		
10	Then you look at ERM levels. They're	10	you restore it to that. It's not necessarily as pristine		
11	getting much higher up on the confidence level. Again,	11	as if the shipyards have never been there.		
12	what these levels are really telling you they don't tell	12	So you're going out to a bay that's polluted		
13	you a certainty of how much toxicity they're going to be	13	and saying, you restore this part to this polluted part.		
14	removing from the bay, but they give you a predicted level.	14	MS. CAPRETZ: They tried to pick the site where		
15	So the ERMS and I have here that they	15	they feel those sediments would be at if the shipyards were		
16	would remove 95 percent of contaminated sediment. In	16	not there. If the shipyards had not polluted that site,		
17	reality the new chart tells me that it would remove	17	this is the level of cleanliness those sediments would be		
18	61 percent. But certainly we're getting to a more	18	at.		
19	protected level.	19	MR. PIERSALL: How do you pick that?		
20	Background is the only level at which we can	20	MS. CAPRETZ: Well, I believe they pick that based		
21	be truly confident they're removing all of the pollution	21	on sort of the urban runoff that might still exist at the		
100	from San Diego Bay. This is a bay that you guys have	22	shipyard site, and try to identify another site comparable		
22					
23	already said is highly toxic, is not supporting beneficial	23	in San Diego Bay. So that if the shipyards weren't there,		
		23 24 25	in San Diego Bay. So that if the shipyards weren't there, then they would have the same level of contamination as another site.		

Page 61 - Page 64

	CondenseIt ^{1M}				
	Page 65		Page 67		
1	MR. PIERSALL: who is "they"?	1	But, you know, using my cancer analogy, it's		
2	MS. CAPRETZ: Oh, the Regional Board staff.	2	sort of like someone who gets chemotherapy. There are side		
3	MS. BLACK: Are you looking for this board to set a	3	effects, but you're always looking to your ultimate goal		
4	goal level in terms of cleanup well, I wrote it down.	4	which is to restore the health of the bay or restore the		
5	So you're looking for a cleanup goal that needs to be set	5	health of the body for the human.		
6	and then cleanup levels? Do you see my question? In other	6	CHAIRMAN BAGLIN: Thank you, Cara Franke?		
7	words	7			
8	MS. CAPRETZ: Yeah, that could be one approach. It	8	CARA FRANKE,		
9	could be that you set the cleanup goal that, A, we want to	9	MS. FRANKE: Hi, good afternoon, Chairman Baglin		
10	remove 100 percent of the toxic sediments, and therefore	10	and board members. My name is Cara Franke. I've been a		
11	the associated cleanup level would be background reference.	11	resident of San Diego for five years now and currently a		
12	Or you could say we want to restore the health of the bay	12	graduate student at San Diego State University.		
13	or the sediments so that there is 0 percent toxicity or	13	Before making your final decision, I urge		
14	2 percent toxicity, and that would be associated with the	14	you to consider the effects that pollution has had on the		
15	cleanup level as well, which would very likely be	15	residents of the community surrounding the shipyards.		
16	background reference.	16	These communities are Barrio Logan, Sherman Heights and		
17	MS. BLACK: So you're looking really from this	17	Logan Heights, and they are adjacent to the shipyards and		
18	board, you're looking for really both. One may be the	18	share water boarders.		
19	goal, the base from which a cleanup decision would be made.	19	Many of the residents in these communities		
20	MS. CAPRETZ: Right. But I just want to reiterate	20	are suffering due in part to the pollution from the		
21	that we feel strongly that the law actually mandates that	21	San Diego shipyards. I'm sorry, I lost my place. The		
22	you clean up to background, and making a decision about	22	sediment pollution in the bay has not allowed the residents		
23	what your goal would be is almost secondary because the law	23	to swim or fish in their neighborhoods, and those who do		
24	in our opinion is very clear about the direction you're	24	are putting their health at risk.		
25	supposed to go, and that is unless you can give me	25	I urge you to put the rights of people		
	Page 66		Page 68		
1	evidence that you cannot restore these levels to	1	before the right of big business and set up cleanup levels		
2	background, then you must restore them to background.	2	to background. This can help to restore both the health		
3	DR. DAY: Do you have an answer to the concern that	3	of the bay and the health and welfare of the San Diego		
4	it may destroy the marine benthic community that's there	4	residents who deserve to swim and fish in their bay.		
5	now?	5	Thank you for your time.		
6	MS. CAPRETZ: That the cleanup may destroy the	6	CHAIRMAN BAGLIN: Thank you. After Mr. Peugh is		
7	DR. DAY: The dredging.	7	Amanda Cross and Mario Terero.		
8	MS. CAPRETZ: Well, I mean, my initial response is	8			
9	to say that the benthic communities there are already	9	ЛМ PEUGH,		
10	destroyed.	10	MR. PEUGH: I'm Jim Peugh again representing		
11	DR. DAY: That's really not true totally.	11	San Diego Audubon Society. I had a really neat speech and		
12	MS. CAPRETZ: Not totally, that's probably	12	there's so many things I wanted to say. I've already blown		
13	accurate. Like I said, that was sort of my first reaction.	13	it, so I'll just use the introduction from it.		
14	But certainly they're not in good shape. Certainly they're	14	We really want to see copious and healthy		
15	unhealthy, and I think we do have evidence to show that.	15	fish and wildlife in the bay, and we want to see a full		
16	And, in fact, Southwest Marine in a recent	16	range of human uses in the bay. Partial cleanup is not		
17	litigation, a certain part of their facility was actually	17	fair to the citizens of San Diego and the citizens of		
18	shown to have no life forms, to have no benthic community.	18	California, and it's really not fair to future generations.		
19	So certainly there are areas that are dead zones at the	19	Now I'll get into the hardest part to say.		
20	shipyards.	20	Hearing the talk about the AETs, this idea of pushing		
21	I think that our main task is to do the best	21	really close to the threshold of mortality and interpreting		
22	we can to restore the health of the bay and remove the	22	it is a real strange way. First, I'm sure all of you have		
23	contamination. And, yes, there is going to be some	23	dealt with statisticians at one time in your life, and in		
24	fallout. There is going to be some impact to the benthic	24	dealing with outliers, data that doesn't fit the rest of		
25	community that we don't want.	25	the data, is always tough and it's always hard to deal		

Page 65 - Page 68

	Condenselt "				
	Page 69		Page 71		
1	with.	1	the sediments.		
2	When you saw on the AET examples where they	2	So if you're cutting it really close like		
3	had the row of green dots and then they had the red dots in	3	this, you've got no guarantee that the measurements you		
4	the other direction, what they were doing was they were	4	make on what the contaminants are on top is going to be		
5	throwing away any data that doesn't agree with where the	5	that way in the future. It won't be there.		
6	maximum green dot is. I can show you the foolishness of	6	Another one was the thing about the		
7	this.	7	statement was that if you're above the AET level, that		
8	If you can imagine a macabre test where	8	you're not disturbing beneficial uses and there is no		
9	we're going to see how we have a line of 20 cars in the	9	biological harm. That doesn't make sense. All it tells		
10	parking spaces along the side of the road, and then we're	10	you is that something didn't die.		
11	going to see which one of those cars, is it car 12 or 18 or	11	There are other forms of biological harm. We		
12	20, you can jaywalk and get across without being killed.	12	know that contamination causes reproductive problems. The		
13	And so we have a bunch of people that have stopped, and	13	AET didn't measure that. So you can have a species or an		
14	we're using them for this test.	14	individual or a group of individuals that will survive, but		
15	And so the first couple of guys run across,	15	they'll never reproduce. Those have really been harmed.		
16	and then they start with car 20 and car 18, and they get	16	We know now that there are levels for		
17	across before the car coming down the street gets them.	17	toxicity that won't kill you, but it will affect your		
18	And then we have sort of a mixed, you know, some people	18	immune system. So the toxicity won't get you, but your		
19	make it and some people don't.	19	immune system won't cope with the next virus that comes		
20	And then there comes along this really young	20	along. That wasn't measured either. So there can be lots		
21	strapping fellow in a car, and he says I can do any of	21	of harm still staying below that AET threshold.		
22	this. He waits until the car gets just four car lengths	22	So, again, the AET threshold is meaningless		
23	from where he's going to run across, and he runs across.	23	for determining biological harm for beneficial uses. And		
24	It happens to be a sports car, it's real little, and he's a	24	the only way I can see that you can get is the full		
25	hurdler and he jumps over it and he makes it.	25	cleanup. And, boy, knowing what background is, I don't		
	Page 70		Page 72		
1	So the apparent effects threshold now is	1	know how you're going to figure that out, but it really has		
2	four car lengths. You can actually get across the street	2	to be taking out all the contaminants that have come from		
3	with only four car lengths to spare. There are bodies all	3	this industrial use.		
4	over, you know, there are red dots down the street that say	4	And you talk about what's practicable. We		
5	that there's lots of mortality here, but this one guy	5	aren't talking about huge numbers, unless I read those		
6	indicates that the threshold is four.	6	graphs wrong. They were talking about in one case to do		
7	They didn't go and look into any of those	7	the full background cleanup was \$8 million, and then the		
8	points to see how they were explained. They didn't look to	8	full background cleanup on the other one is \$12 million.		
9	see if there was a sports car and it was a hurdler. They	9	Those are not huge numbers for a cleanup.		
10	were just throwing the points out if they don't agree with	10	We're talking about a bay that's worth lots		
11	their threshold. That's bizarre; that's not scientific.	11	and lots of billions of dollars to us and future		
12	You cannot functionally use a threshold that's based on	12	generations. We're talking about developments, single		
13	that kind of thought.	13	developments that will go in one of these locations of		
14	The next is we're talking about as far as	14	\$300- and \$400 million. If we can increase the		
15	another safety factor that you're just not getting, you	15	desirability of a property like that, numbers like \$8- to		
16	know, you go out and you make these measurements and you	16	\$12 million just are really not large numbers.		
17	assume that the sediments are stable. You know, at some	17	And then you can go back to		
18	point you say, well, all the contaminants that are still	18	CHAIRMAN BAGLIN: Jim, I'm going to have to ask you		
19	there are down below this, so it's okay. The contaminants	19	to wrap things up.		
20	aren't stable; they're mobile.	20	MR. PEUGH: Okay. I'll try real quick.		
21	Those neat little animals, the worms and the	21	The issue is they're going to go out		
22	crabs and the things that they showed us are moving through	22	and clean up to the point where they have to by these		
23	this mud, and they're moving up and down. Towing cables	23	indicators, and they've indicated that they'll go out to		
24	off barges and ships will drag through the mud and disturb	24	the full background level if they have to. That shows		
25	it. The other things that we do, prop wash will disturb	25	that cleaning to the background level is practicable. So		

and the second second

and the other second

Page 69 - Page 72

	Condenselt				
	Page 73		Page 75		
1	I think just the fact that they've made that offer means	1	Also, you may say no fishing, but these kids		
2	that you have no alternative but to go to the full	2	there, they do not take the trolley nor the bus to get out		
3	background level if you can figure out what that is. Thank	3	of the area. It's very hot. They're there already.		
4	you.	4	There's not much going on for activities for these kids.		
5	CHAIRMAN BAGLIN: Thank you.	5	That's why I'm trying to create a cultural arts center		
6		6	there. But instead this is the way they recreate		
7	AMANDA CROSS,	7	themselves. They go in the water and they you know, I		
8	MS. CROSS: Good afternoon, Chairman Baglin and	8	did that when I was a kid in that area.		
9	board members. My name is Amanda Cross, and I'm a 21-year	9	It's an ongoing thing that goes on no matter		
10	resident of San Diego and a concerned citizen.	10	how many signs you put across there in no matter how many		
11	In the political and social arena today we	11	languages. I'm saying they need to put some showers at the		
12	hear a lot about accountability, holding individuals	12	end of that little park there that was built by the port.		
13	accountable for their actions. It's equally important,	13	So what we've done on our own is we've gone		
14	however, that this be applied to the private sector.	14	and tried to clean up this little beach. There's a little		
15	Private sector companies need to be held accountable for	15	beach. It's called Kakito (phonetic) Beach. And we've		
16	the effects that they have on communities and environments	16	been cleaning it ourselves with the kids. We bring canoes		
17	that they are located in.	17	and a boat there to incite them to join because this water		
18	On that note, I would ask that you hold the	18	source here is right in our backyards, and we have never		
19	shipyards in San Diego accountable for the effects that	19	used it. And it's about time that we start using our own		
20	they have had on San Diego communities, such as Barrio	20	resource; right?		
21	Logan, Sherman Heights and Logan Heights and the	21	So this just happened two or three weeks		
22	environment, and support holding shipyards, San Diego	22	ago. A nice article came out on it in the San Diego Union		
23	shipyards responsible for cleaning up San Diego Bay to	23	in which we say "Kids Take the Yuck Out of the Beach." Now,		
24	background levels. Thank you.	24	the kids went in the water on that day like they always do.		
25	CHAIRMAN BAGLIN: Thank you. Mario Torero?	25	We did not encourage nor discourage. We are just taking		
	Page 74		Page 76		
1	MARIO TORERO,	1	the data down, and the San Diego Baykeepers helped us in		
2	MR. TORERO: We're going to be showing some slides.	2	making this thing happen. They have taken some samples of		
3	This is the map of Barrio Logan. My name is Mario Torero,	3	the water. We have still yet to see what the pollutants		
4	and I am an artist and resident in Barrio Logan in the	4	are.		
5	community. I've been working with Chicano Park for many	5	But this is the area where the community		
6	years.	6	and you know the impact of the numbers are tremendous		
7	This is the area of Chicano Park in the	7	there. And actually some people are just barely		
8	waterfront, and there is the bridge down the middle. And	8	discovering the place because in the past years because of		
9	on the left side is the little park there called Crosby	9	the wars between the barrios, the Shermans and Golden Hills		
	Street Park. This little area there, it's the only outlet	10	could not come to Logan. But now that's in the past, and		
	for all the southeast of San Diego, and this is where the	11	so there's more people coming to the waterfront.		
12	people go and have some recreation.	12	Since we cannot keep the people out, we must		
13	Now, in that area there is a pier here next	13	clean the water for them. Even if we built a wall around		
14	to a little beach. Of course it says no swimming nor any fishing. Although just parth of this area on the other	14	NASSCO and the pollutants so they can contain their		
15	fishing. Although just north of this area on the other side of 10th Avenue landing there, there's another pier	15	pollutants while they clean it out, at least stop this from		
16 17	there in which they can fish right next to the Campbell	16	getting worse anyway.		
17	cleanup.	17	And the leaflet that I passed around is another event that we're doing this weekend which evolves		
10	Of course, in this pier there in Barrio	18	around cleaning the beach. I called the port yesterday,		
20	Logan, although it says no fishing and no swimming, it				
20	looks pretty much like Shelter Island sometimes. Perhaps	20	and they're going to be going there to clean up only the dry land, but the water area is another situation which has		
21	because people who are in that area do not get out of their	21 22	to be taken care of. Thank you.		
23	own barrios into other areas, so they go there for	22	CHAIRMAN BAGLIN: Thank you. The last two speaker		
24	recreation. But I know, we know that these people are	23	slips I have, first is Marco Gonzalez and then last is		
	eating the fish.	24	Laura Hunter.		
25					

Page 73 - Page 76

:	CondenseIt ^{1M}				
	Page 77		Page 79		
1	MARCO GONZALEZ,	1	which means that they move around quickly. They have the		
2	MR. GONZALEZ: Chairman Baglin, members of the	2	ability to recolonize, and, furthermore, scientists can		
3	Board, my name is Marco Gonzalez. I'm here as counsel for	3	reintroduce these species given one point, they have to		
4	San Diego Baykeeper. I'm here to support EHC and to	4	have clean scdiment to recolonize. That is the imperative.		
5	reiterate some of the points that we made in our letter	5	Now, I want to take you back real quickly to		
6	regarding the sediment cleanup levels.	6	what you saw up on the screen by staff, and that was the		
7	We understand this is a difficult decision	7	description of what apparent effects thresholds was at the		
8	that you have to make, but I'd like to make it much easier	8	Campbell shipyard when they did their site-specific		
9	for you. I'd like to come back and revisit this wonderful	9	determination. You saw a line of green dots. Below that		
10	State Water Board Resolution 92-49 and talk about one word,	10	you saw hash marks with two red dots, solid with two more		
11	that is the word "if."	11	red dots.		
12	Now, those of you up here who are parents	12	Clearly two of those toxic spots were to the		
13	and I think all of you are use this word quite often	13	left of that line that they said was the threshold for		
14	with your children or have in the past, "If you don't clean	14	toxicity. Clearly if you choose anything under the		
15	up your mess, you're not going to go outside."	15	purview of apparent effects thresholds you are going to		
16	"If background levels of water quality	16	admit that you're going to accept some toxicity. That's		
17	cannot be restored," that is unequivocal. Before that you	17	unacceptable. The law says, if you cannot reach background		
18	have this word "reasonable," and you have a comma after	18	levels. We have no showing that we cannot reach background		
19	that clause. Attorneys, we take these sentences and we	19	levels.		
20	break them down into their most simplest picces, and you	20	We've had no economic feasibility studies		
21	have the sentence, "if background levels of water quality	21	shown. Instead what we get is this pullback, and it's not		
22	cannot be restored." Then comes "reasonable."	22	surprising to us that NASSCO would come forward and choose		
23	When you get to the reasonable level of	23	conveniently the least expensive option or choose a method		
24	water quality that you're going to choose if background	24	that will allow them to tweak the science to show what is		
25	levels cannot be restored, then you take into consideration	25	best for them.		
	Page 78	·	Page 80		
1	the full range of social, economic, tangible and intangible	1	And, similarly, we don't find it all that		
2	objects.	2	surprising that NASSCO and Southwest Marine have given you		
3	Now, I think Nicole hit the nail on the	3	a ton of cost numbers without backing those up. It used to		
4	head. This resolution has two parts to it. It says	4	be \$7 million. Somehow it jumped up to \$12 million now.		
5	technological feasibility is one large one. This isn't	1	We need to start asking tougher questions and start		
_	rocket science. You don't have to go out there and perform	6	mandating from them some more concrete evidence of their		
7	some amazing experiment or some amazing disappearance act	7	economic sustainability.		
8	in order to clean up the sediment. You have to go out with	8	It's really disheartening to think about		
9	a big dredge, and you have to pull up a lot of dirt.	9	where these companies in particular make their profits.		
10	Now, where the cost comes in is you've got		Because let's not forget, they are private industry but		
11	to dispose of that. And with all due respect to Mr. Day,		they make their money from contracts with the Navy. You		
12	there is this notion that you're going to resuspend the	12	and I support the Navy. We pay our taxes to the Navy. We		
13	fine particles and that you're going to actually harm not only the communities that are living in the water column	13	pay our taxes to these people who dirty up the bay and then		
14	only the communities that are living in the water column,	14	come back to us and say, sorry, we don't owe you anything		
15 16	but you're going to displace the existing benthic community.	15	more than the very bare minimum, apparent effects		
10	Well, let's look beyond this week or beyond	16	threshold.		
18	this month. We're talking about cleaning up the bay for	17	There is no cost benefit analysis to be made		
10	some period of time in the future. Yes, there are going to	18	here until you've reached that first portion of		
20	be short-term impacts. Yes, when you pull up sediment, you	19	can-you-do-it, and I say we aren't going to meet that.		
20	pull up critters and you're displacing them. We're not	20	When you start looking at the profits that these companies		
21	saying that you're going to have to filter out all the	21 22	generate, \$12 million ain't going to break the bank. So to end on something that Laurie asked		
22	critters and throw them back in the bay.		about what are we asking you to do here, the environmental		
23	But the benthic community as has been shown	23 24	community, to set a management goal and from that get a		
	in repeated studies throughout the bay is fairly vagile,	24	level. I'm going to say the policy that we know you're		
Ľ.	in repeated statues anoughout the day is failing vagite,	23	lover, i in going to say the policy that we know you're		

and the second second

Page 77 - Page 80

	CondenseIt [™]				
	Page 81		Page 83		
1	charged with making has already been determined by the	1	that the scientists disagree on it.		
2	state water board. It's not a difficult decision for you.	2	Next, the sediment levels of contamination		
3	I think if you take a step back and look at	3	are very different between Campbell and the other		
4	what is the legally mandated requirement, it's not a cost	4	shipyards. Again, they're not applicable. I want to		
5	benefit analysis. It's not how do we get the best bang for	5	correct one thing that I think I'm worried that Vicente		
6	our buck. It's not let's draw a line to point at which the	6	left an impression that somehow ERMs are not based on		
7	money we spend gives us the most for our return. It says	7	biological data.		
8	can you do background, period.	8	Actually, I believe they are based on		
9	CHAIRMAN BAGLIN: Thank you.	9	biological data, lots of different studies. And it's a		
10		10	median or a 10 percent at which this biological data showed		
11	LAURA HUNTER,	11	effect. I think it's really a measure of confidence level		
12	MS. HUNTER: Yes, again, Laura Hunter from the	12	in terms of biological response, but I don't think it's		
13	Environmental Health Coalition. I always feel really old	13	accurate to say it's not based on any biological data.		
14	when this issue comes up because I've been dealing with it	14	There was a statement made by Mike Chee from		
15	for so long, and, yes, I was there when Campbell's level	15	NASSCO that earlier boards never set a cleanup level at		
16	got set.	16	background. Well, there's a couple responses to that.		
17	And I would really like to just share some	17	I'll just refine it to a very few. First of all, it's		
18	history with you so we can just dispense with even thinking	18	irrelevant. Most of those levels except for Campbell's		
19	or looking at the Campbell's level again when there were	19	were set between 8 and 13 years ago.		
20	two things that were promised us when that level was set.	20	Again, there is a lot of information we have		
21	No. 1 well, let me talk about conditions first of all.	21	now that we didn't have then, and probably the bay is more		
22	The conditions under which that level were	22	polluted now than it was then.		
23	set was, one, we had no exhaustive bay protection toxic	23	I also want to point out this issue of		
24	cleanup study. There's a huge effort that's happened since	24	resuspension because I think that this in this case is a		
25	then. We did not have that. The port had no information	+	red herring. First of all, generally we say the dredging		
	Page 82		Page 84		
1	like that. We were also, very frankly, war weary.	1			
2	Every one of these sediment cleanups that we	2	also has the resuspension effect. Those sediments in the		
3	had been through had been an all-out war through	3	shipyards are getting resuspended every day by the prop		
4	litigation, it went on and on. We were worn out. And this	4			
5	level was accepted as a compromise. We all knew it for two	5	I think where this kind of argument is valid		
	reasons and two reasons only. One, we were promised that	6	1 8		
7	it be no precedent for the other shipyards, and, two, we	7	you're dealing with is in deep in the sediments. And if it		
8	were going to get fast fast cleanup which we were all	8	is dredged up, it is resuspended and then it is		
9	desperate for because the cleanups had been taking five and	9	biocumulative. So at any level it's dangerous. But		
10	six and seven years.	10	Convair Lagoon has no resuspension mechanism, and we've		
11 12	Wrong decision, wrong strategy, admittedly.		removed any possible resuspension mechanism from that, and		
12	Compromise, once again, did not serve the environment. We shouldn't have done it, and I think hindsight is 20/20.	12	that's why boats are kept out of there, so we don't		
13	I want to touch on and, in fact, I'm	13 14	resuspend it. It's not really an applicable issue here.		
15	sure you all remember there had been two one-year	14	The levels selected for Paco, that was copper ore. That was a very very different kind of		
16	extensions to that order, so we really didn't get what we	16	contaminant, a different kind of waste and is not an		
17	thought we were getting.	17	applicable level to use with this point.		
18	I wanted to touch on a couple of other	18	Just a couple other random points in		
19	points relative to Campbell's cleanup. At least one of the	19	response to what I've heard. Insurance companies paid for		
20	peer reviewers said that Campbell's AET was not even	20	lots of sediment cleanup at other sites, and I think you're		
21	appropriately derived for Campbell. Not only is it not	21	on the right track to ask just how are they going to claim		
22	appropriate for our shipyards, but it actually wasn't	21	on that.		
23	appropriately derived for Campbell itself, that there	23	And I want to point out that frankly this is		
24	wasn't enough samples. Other scientists disagree with	24	not all that hard. Look how much dredging the Navy has		
25	that, but I think the best you can say about that level is	25	done in the past few years, millions and millions of cubic		
<u> </u>		1	worke in the past for yours, minions and minions of cubit		

and the second second

Page 81 - Page 84

;	Condenselt					
	Page 85		Page 87			
1	yards they have dug, some of it contaminated. So it's been	1	MR. PIERSALL: One of the things that I would like			
2	my experience that the polluters have fought these cleanup	2	to see staff do is come up with, I guess, a numerical			
3	orders, but once they've lost, which they always have, the	3	value. If we say, for instance, I would like to see the			
4	cleanup gets underway and it goes very quickly.	4	contaminants taken out. Now, I don't know whether that's			
5	And it always seems to come down to a	5	to background level or beyond background level or what. But			
6	question of will the polluters spend their money fighting	6	I would like to see the contaminants and the toxics			
7	cleanup or spend their money cleaning up. And once we get	7	removed, period.			
8	them cleaning up, it does not take that long and it's not	8	If that's not possible, I would at least			
9	that hard. We urge you to direct them. Thank you.	9	like to see them removed to a certain level, a fairly low			
10	CHAIRMAN BAGLIN: Thank you. Those were all of the	10	level. I'm not sure what that level would be, but that's			
11	speaker slips that I had on the subject. Did I miss anyone	11	what I would like to get information from the staff as to			
12	by any chance? Then I'll close the public comment and call	12	what would be a reasonable level to make sure that as much			
13	for board action.	13	toxics be removed as possible. You understand my concern			
14	John, could you clarify for us again the	14	there, John?			
15	action that you are asking from us today, help put it	15	MR. ROBERTUS: I thought that's what we've been			
16	together for us, and then what happens after that.	16	trying to do.			
17	MR. ROBERTUS: The action today was to conduct a	17	MR. PIERSALL: well, there's been some question			
	public hearing and take testimony on this matter. Because	18	about what is background, and my understanding of what John			
19	the staff report was so extensive, and it was a dynamic	19	says is you can go out and you pick some spot, and you say,			
20	document, by the time we got it out we immediately were	20	okay, we're going to use that as a background. And if you			
21	notified that people wanted more time to look at it. So I	21	do that, then I'd like to know what level of contamination			
22	made the decision after talking to the chair to extend the	22	is in that background because I don't know where and how			
23	public comment period beyond today's meeting. But today	23	you would select it. I don't know how you would go out on			
24	basically afforded the opportunity for the public hearing.	24	that bay and say, well, we'll just select right here and			
25	We will be waiting for public comment to	25	use that as a background level.			
	Page 86		Page 88			
1	come in in written form and close it I'm not sure of the	1	MR. ROBERTUS: Well, we pointed out that there is a			
2	date.	2	point in the bay, a location. It was location No. 3 on the			
3	MR. RODRIGUEZ: The 19th.	3	overhead that Vicente Rodriguez briefed you on. And we got			
4	MR. ROBERTUS: The 19th of this month. And then	4	the highest correlation of the three background points of			
	the public comment period would be closed, and we would	5	70 percent with the characteristics of the site and the			
6	prepare staff a review of documents and staff comments that	6	characteristic contaminants. The match was the closest of			
	would be provided to you for next month's board meeting,	7	the background locations where we had the chemistry data.			
8	regularly scheduled board meeting, to then make a decision	8	So that's what we are using at this point,			
9	and have board discussion on the comments that have been	9	and that's our recommendation if that is background. The			
10	submitted.	10	the definition for the background point, however, is in			
11	It is not anticipated at this point that	11	terms of chemistry, sediment chemistry. We do not have the			
12	there would be a further need for public comment in the	12	infauna data, the inventory of what is out there, the			
13	oral form, a public forum.	13	biodiversity of what is living in background, and I don't			
14	CHAIRMAN BAGLIN: So then it's appropriate now for	14	know that I can do that by the next board meeting. I'm			
15	us to if we have any questions, any clarification that we think we need to perhaps discuss that But as for as	15	confident I cannot do that by the next board meeting.			
16	think we need to perhaps discuss that. But as far as	16	MR. PIERSALL: I think that's going to have to be			
17 18	actually discussion to arrive at might be premature at this point in time because we'll be getting more written for the	17	part of what we're looking for. If we have biological			
10	next meeting.	18 19	contamination in there, we don't want to say, well, just remove the chemical data, chemical effects and don't worry			
20	So our action will be at the next meeting,	20				
20	and anything right now would be if we have any questions,	20	about the biological. I don't think that's what we want at all, because both of them have got to be part of the			
21	elarifications to staff or if we wanted to make any	21	solution.			
23*	comments that those who are present, that they may wish to	22	MR. ROBERTUS: Perhaps I can take a couple of			
<u> </u>	get written materials back into the file also that would	23	minutes and bring it back to the reference point that I			
24						
24	help us in our determination next month.	25	pointed out when this agenda item began today, and that is			

Page 85 - Page 88

1 bits last time this bared locked at this issue, the Board 1 MR. PREMALL So we do have biological data from 2 made a decision to use the AET level at the Campbell 2 MR. PREMALL So we do have biological data from 4 biological information and sediment chemistry information. Campbell. Scambell. Scambell. 6 it was to be used at these other two shipyards that have Scambell. Scambell. Scambell. 7 biological information and sediment chemistry information. Scambell. Scambell. Scambell. 6 it was to be used at these other two shipyards was requented by Scambell. Scambell. Scambell. 9 concern that it might not be appropriate to take an AFT 9 Requested that it could be used. Scambell. 11 anoter one even though stall recommendig the Aerr 12 Icel from Campbell or the other yard? Scambell. 12 be proximity and the simitary of activities and 10 that resonance information about 13 so ince that date March of 1999, we have 15 the commonic soft in activities and 14 So and assisting tus. So you have a lot of information about		Conde	1130	/11
2 MR. PRESALL: So we do have biological data from 3 shipyard which was derived with what you're calling 3 4 biological information and sediment chemistry information. 5 5 And the ALT value would be used as it had been at Campbell. 5 6 it was to bused at these other two shipyards that bear 7 7 been discussed today. 7 8 And at that point in time, there was some 8 9 concorn that in thight not be appropriate to take an ALT 10 10 another one even though staff recommended that because of 11 8 11 another one even though staff recommended that because of 12 12 level from Campbell or the other yards? Is that what 12 be proving to get more information that you could use to 13 13 montarism: soit takay. I do not have a specific 16 make your decision. And, in <i>fact</i> , the comonic information albut 18 tooke the background level from. Dive we specific 18 board assisting us. So you have a lot of information albut 18 tooke the background level from. Dive we specific 19 macker are an unaber of other things that are 21 meeting wenthe Board decided to isscord? 2 </th <th></th> <th>Page 89</th> <th></th> <th>Page 91</th>		Page 89		Page 91
3 Subgrand which was derived with what you're calling 3 Campbell 4 biological information and sodiment chemistry information. MR nonextrue ves, and that's why that data = to 5 And the AET value would be used as it thabeen at Campbell. MR nonextrue ves, and that's why that data = to 7 biological information and sodiment chemistry information. Name that at the other two shipyards was requested by 7 biological provides And at that point in time, there was some So and that it might not be appropriate to take an AET 9 form one even though staff recommended that because of In that it neal point in time, there was some 12 the proximity and the similarity of activities and In that it neal board made the decision 14 So since that date March of 1999, we have Pace Painty and the similarity of activities and 15 been trying to get more information about Form one simplell or the outbay. 15 been trying to get more information about Backyrond level? 16 more information that you could use to 17 is derived from a model that was developed by the state 18 board assiting us. So, the grave of the compoint in formation about 19	1	the last time this board looked at this issue, the Board	1	MR. ROBERTUS: Campbell did do it, yes.
4 biological information and sediment chemistry information 4 M& ROMERTUS: Ves, and that's why that data - to 5 And the AFT value would be used as it had been at Campbell, to use that data at the other two shipyards was requested by 6 it was to be used at these other two shipyards that have 6 7 been discussed today. 6 8 And at that point in time, there was some 9 9 concern that it might no the appropriate to take an Arr 1 10 from one shipyard and just generically transfer it to 11 another one even though staff recommended that because of 12 they rotainity and the similarity of activities and 13 pollutants. 10 14 So since that data March of 1999, we have 14 15 been trying to get more information that you could use to 15 16 make your decision. And, in fact, the economic information about 16 19 the consomics of this decision that you doil not have 17 20 proviously. 20 21 Three are a number of other things that are 22 opning, a	2	made a decision to use the AET level at the Campbell	2	MR. PIERSALL: So we do have biological data from
 5 And the AFT value would be used as it had been at Campbell, 6 it was to be used at these other two shipyards that have 7 been discussed today. 9 concern that it might not be appropriate to take an AFT 10 from one shipyard and just generically trensfer it to 11 another one even though staff recommended that because of 12 the proximity and the similarity of activities and 13 pollutans. 14 So so fine that date March of 1999, we have 15 been trying to get more information that you could use to 16 make your decision. And, in fact, the economic information about 18 board assisting us. So you have a lot of information about 19 there are a number of other things that are 20 ongoing, and we will continue to learn more. The probin 21 plutants. 22 ongoing, and we will continue to learn more. The probin 23 is that the longer, the more time it takes the more 24 information of the obset og st and bring to you, but the 25 contamination of the outer may of beneficial uses that date are or an optocetine of 34 backs 35 math canner to the providual stemation 36 does in fact new support of the outer may of the discussion - that, yes, it 36 does in fact new sup on the arey of beneficial uses that 31 plutant 32 ongoing, and we will continue to learn more. The problem 34 background level form, first of all, the Campbell 35 that the longer, the more time time to more time to the background level form, first of all, the Campbell 34 background level form, first of all, the Campbell 35 bandficial uses. That's one of the problems that we have: 36 does in fact and way pot heat we have. 37 backet and the are or are and productive of the softer	3	shipyard which was derived with what you're calling	3	Campbell.
6 it was to be used at these other two shipyards that have 6 NASSCO and Southwest for two reasons. First of all, it's a 7 been discussed today. 7 cleanup level, and scont of all, it's an art value hat 8 And at that point in time, there was some 7 cleanup level, and scont of all, it's an art value hat 9 concern that it might not be appropriate to take an AST 10 from one shipyard and just generically transfer it to 11 anotter one even though shift recommended that because of 11 M. FIRESALL: so is saff recommending the AsT 12 the proximity and the similarity of activities and 10 base of the other yards? Is that what 13 pollutants. 10 base of the other yards? Is that what 14 So since that date March of 1999, we have 15 been trying to get more information that you could use to 16 make your decision. And, in fact, the economic information 16 mechany serve arive any other a to to finformation about 18 board assisting us. So you have a lot of information about 16 mechany we derived from. Site of all, the Campbell 20 optical active the more time it takes the more 16 mechany we derived from. Site of all, the Campbell 21 met	4	biological information and sediment chemistry information.	4	MR. ROBERTUS: Yes, and that's why that data to
7 been discussed today. 7 cleanup level, and econd of all, it's an AFT value that 8 And at that point in time, there was some 8 was already obtained at great econes by Campbell. They 9 concern that it might not be appropriate to take an AFT 9 requested that it is used, and the Board made be decision 10 from one shipyard and just generically transfer it to 10 that it could be used, 10 11 another one even though staff recommended that because of 11 MR. PERSALL: So is staff recommending the AET 12 they fortunity and the similarity of activities and 12 twe fortunity and the similarity of activities and 13 pollutants. 13 you're saying, using that as a background level? 14 So since that date March of 1999, we have 15 MR. ROPERTUR: Not they are to be a specific 16 make your decision. And, in fact, the economic information at but stop 16 make countrue: so to day. 17 19 the conomics of this decision that you did not have 10 make more time it haves that more 18 20 ongoing, and we will continue to learn more. The problem 23 this more time it haves the more or an enot protective of 10 24 <	5	And the AET value would be used as it had been at Campbell,	5	use that data at the other two shipyards was requested by
8 And at that point in time, there was some 8 was already obtained at great expense by Campbell. They 9 concern that it might not be appropriate to take an ABT 9 requested that it be used, and the Board made the decision 11 another one even though staff recommended that because of 11 Mark PERSALL: So is staff recommending the ABT 12 the proximity and the similarity of activities and 12 is defined to the other years's 15 that what 13 pollutants. 12 is defined to the other years's 15 that what 15 been trying to get more information that you could use to 16 16 make your decision. And, in fact, the economic information 16 17 is derived from a model that was developed by the state 17 18 board assisting us. So you have a lot of information about 18 took the background level from. Did we take that from 19 the commise of this decision that you did not have 10 mar. souestrus. The recommendation at the last board 21 There are a number of other things that are 20 max. souestrus. The recommendation at the last board 22 ongoing, and we will continue to learn more. The problem 23 from the three points that were briefed to lay by Vicente	6	it was to be used at these other two shipyards that have	6	NASSCO and Southwest for two reasons. First of all, it's a
9 concern that it might not be appropriate to take an AET 9 requested that it be used, and the Board made the decision 10 from one shipyard and just generically transfer it to 10 that it could be used. 11 another one even though shift frecommended that because of 11 the, Proxexut. so is suff recommending the ABT 12 the proximity and the similarity of activities and 13 you re saving, using that as a background level? 13 been trying to get more information that you could use to 16 make your decision. And, in fact, the conomic information 16 make your decision. And, in fact, the conomic information 17 MR. POBENTAS: Not today. 16 18 board assisting us. So you have a lot of information about 18 took the background level from. Did we take that from 19 the conomics of this decision that you (id not have 17 MR. POBENTAS: The recommendation at the last heard 20 previously. 20 maching when the longer, the more time it takes the more 21 metang when the last your of the contaminants remain in 21 metage and bring to you, but the 2 shipyard cleanup - ch, the background? 2 MR contertus: Yes, they're not in the shipyards. 2 that can'	7	been discussed today.	7	cleanup level, and second of all, it's an AET value that
10 from one shipyard and just generically transfer it to 10 that it could be used. 11 another one even though staff recommended that because of 11 MR. PREASALL. So is staff recommending the AFT 12 the proximity and the similarity of activities and 12 Iver from Campbell or the other yards? Is that what 13 pollutants. 13 you're asying, using that as a background level? 14 So since that date March of 1999, we have 15 MR. ROBERTUS: Not today. I do not have a specific 16 make your decision. And, in fact, the economic information about 16 recommendation for you today. 17 is derived from a model that was developed by the state 16 recommendation for you today. 10 the contamination or of this decision that you did not have 16 campbell's yard or some other spoi? 20 previously. 10 There are a number of other things that are 21 MR. ROBERTUS: The recommendation at the last heard 21 There are a number of other things that are 22 evels were derived from. First of all, the Campbell 23 is that the longer, the more time it takes the more 23 shipyynd cleanup - oh, the background? The background was 24 i	8	And at that point in time, there was some	8	was already obtained at great expense by Campbell. They
11 another one even though staff recommended that because of 12 the proximity and the similarity of activities and 13 pollutants. 14 So since that date March of 1999, we have 15 been trying to get more information that you could use to 16 make your decision. And, in fact, the economic information 17 is derived from a model that was developed by the state 18 board assisting us. So you have a lot of information about 19 the conomies of this decision that you cidl on thave 20 previously. 21 There are a number of other things that are 22 orgonging, and we will continue to learn more. The problem 23 is that the longer, the more time it takes the more 24 information or pollution of the contaminants remain in 25 contamination or pollution of the contaminants remain in 26 What I can't tell you is whether or not the 3 exist in the bay at any one of thes problems that we have. 3 cleanup levels at the provious sits in the bay that were 3 cleanup levels at the provious sits in the bay that were 4 information awole the arany of beneficial uses that	9	concern that it might not be appropriate to take an AET	9	requested that it be used, and the Board made the decision
12 the proximity and the similarity of activities and 12 level from Campbell or the other yards? Is that what 13 pollutants. 3 you're saying, using that as a background level? 14 So since that date March of 1999, we have 14 BR. DAY: No, they gave us five options. 15 been trying to get more information that you could use to 16 make your decision. And, in fact, the economic information 16 make your decision. And, in fact, the economic information that was developed by the state 16 we needed the background level from. Did we take that from 19 the conomics of this decision that you did not have 17 MR. ROBERTUS: The recommendation at the last board 20 ongoing, and we will continue to learn more. The problem 18 baipyard cleanup - oh, the background? The background was 21 There are a number of other things that are 20 meating when the Board decided to isackground? The background was 22 ongoing, and we will continue to learn more. The problem 23 shipyard cleanup - oh, the background? The background was 23 information of the contaminants remain in 25 Rodriguez and not at Campbell 23 3 cleanup levels at the provions sits in the bay that were 3 <t< td=""><th>10</th><td>from one shipyard and just generically transfer it to</td><th>10</th><td>that it could be used.</td></t<>	10	from one shipyard and just generically transfer it to	10	that it could be used.
13 pollutants. 13 you're saying, using that as a background level? 14 So since that date March of 1999, we have 15 been trying to get more information that you could use to 15 been trying to get more information that you could use to 16 make your decision. And, in fact, the economic information 17 is derived from a model that was developed by the state 17 MR. ROBERTUS: Not today. I do not have a specific 18 board assisting us. So you have a lot of information about 18 took the background level from. Did we take that from 19 the commise of this decision that you did not have 17 MR. ROBERTUS: The recommendation at the last board 21 There are a number of other things that are 20 campbell's yard or some other spoit? 22 ongoing, and we will continue to learn more. The problem 23 shipyard chanup – oh, the background? The background? 24 information or pollution of the contaminants remain in 25 Schriguez and not at Campbell. 25 what I can't tell you is whether or not the 2 Rodriguez and not at Campbell. 2 3 cleanue up to ABF either are or are not protective of 5 DR. DAY: They're away from the shipyards. 2 4	11	another one even though staff recommended that because of	11	MR. PIERSALL: So is staff recommending the AET
14 So since that date March of 1999, we have 14 UR DY: No, they gave us five options. 15 been trying to get more information that you could use to 16 make your decision. And, in fact, the economic information about 16 make your decision. And, in fact, the economic information about 16 recommendation for you today. 17 is derived from a model that was developed by the state 17 MR. ROBERTUS: roto day. 18 board assisting us. So you have a lot of information about 18 took the background level from. Did we take that from 19 the conomics of this decision that you did not have 18 more time is milling trying to get to where you 20 options, and we will continue to learn more. The problem 18 took the background? 19 21 There are a number of other things that are 10 meeting whene the Board decided to issue the interim cleanup 22 ongoing, and we will continue to learn more. The problem 23 shipyard cleanup ~oth the background was 23 information I will be able to get and bring to you, but the 24 from the the contaminants remain in 24 formation or pollution of the contaminants remain in 25 Mc ROBERTUS: Yes, they' re nothe shipyards. <	12	the proximity and the similarity of activities and	12	level from Campbell or the other yards? Is that what
15 been trying to get more information that you could use to 16 make your decision. And, in fact, the economic information 17 is derived from a model that was developed by the state 18 board assisting us. So you have a lot of information about 19 the conomics of this decision that you did not have 20 previously. 21 There are a number of other things that are 22 ongoing, and we will continue to learn more. The problem 23 is that the longer, the more time it takes the more 24 information I will be able to get and bring to you, but the 25 contamination or pollution of the contaminants remain in 26 Page 90 19 place. 2 What I can't tell you is whether or not the 3 cleanup levels at the previous sites in the bay that were 4 cleanup levels at the previous sites in the bay that were 5 beneficial uses. That's one of the problems that we have. 6 After the cleanup is completed, I can't tell you - 1 like 7 to use the canary in the mine comparison - that, yes, it 8 does in fact now support the array of beneficial uses that 9	13	pollutants.	13	you're saying, using that as a background level?
16 make your decision. And, in fact, the economic information 16 recommendation for you today. 17 is derived from a model that was developed by the state 17 is derived from a model that was developed by the state 18 board assisting us. So you have a lot of information about 18 mat. PHERSALL: I'm sill trying to get to where you 19 the commise of this decision that you did not have 10 mat. PHERSALL: I'm sill trying to get to where you 20 previously. 20 metring was done the spot? 20 20 orgoing, and we will continue to learn more. The problem 21 meeting when the Board decided to issue the interim cleanup 21 information I will be able to get and bring to you, but the 23 shipyard cleanup - oh, the background was 23 contamination or pollution of the contaminants remain in 25 Rodriguez and not at Campbell. 24 iplace. 10 DR. DAY: They're away from the shipyards. 2 3 cleanup is completed, I can't tell you - 1 like 5 MR. ROBERTUS: Was way, okay, this is the 3 deces in fact now support the array of beneficial uses. That's one of the geosition. 10 MR. PIERSALL: What kind of testing was donen in 7	14	So since that date March of 1999, we have	14	DR. DAY: NO, they gave us five options.
17 is derived from a model that was developed by the state 18 board assisting us. So you have a lot of information about 19 the conomics of this decision that you did not have 20 previously. 21 There are a number of other things that are 22 ongoing, and we will continue to learn more. The problem 23 is that the longer, the more time it takes the more 24 information I will be able to get and bring to you, but the 25 contamination or pollution of the contaminants remain in Page 90 1 DR. DAY: There away from the shipyards. 2 What I can't tell you is whether or not the 3 3 cleaned up to AET either are or are not protective of 5 4 cleaned up to AET either are or are not protective of 5 5 beneficial uses. That's one of the problems that we have. 5 MR. PIERSALL: what kind of testing was done in 6 After the cleanup is completed, I can't tell you - I like 7 MR. PIERSALL: us's my understanding that the 10 nature of the decision. 10 MR. ROBERTUS: No, the background levels are areas 11 MR. PIERSALL: us'reny understanding that the </td <th>15</th> <td>been trying to get more information that you could use to</td> <th>15</th> <td>MR. ROBERTUS: Not today. I do not have a specific</td>	15	been trying to get more information that you could use to	15	MR. ROBERTUS: Not today. I do not have a specific
18 board assisting us. So you have a lot of information about 18 took the background level from. Did we take that from 19 the coronmics of this decision that you did not have 20 maching when the board or spot? 20 previously. 21 There are a number of other things that are 21 There are a number of other things that are 21 maching when the Board decided to issue the interim cleanup 24 information I will be able to get and bring to you, but the 25 Rodriguez and not at Campbell 23 is that the longer, the more time it takes the more 24 from the three points that were briefed today by Vicente 25 contamination or pollution of the contaminants remain in 25 Rodriguez and not at Campbell 24 iaformation I will be able to get and bring to you, but the 25 Mac ROBERTUS: Yes, they're not in the shipyards. 3 cleanup levels at the previous sites in the bay that were 4 10 DR. DAY: They're away from the shipyards. 3 cleanup is completed, I can't tell you I like 5 MR. PIERSALL: What kind of testing was done in 6 After the cleanup is completed, I can't tell you I like 5 MR. ROBERTUS: No, the background levels in order to come to that background	16	make your decision. And, in fact, the economic information	16	
18 board assisting us. So you have a lot of information about 18 took the background level from. Did we take that from 19 the conomics of this decision that you did not have 19 Campbell's yard or some other spot? 20 previously. 20 MR. ROBERTUS: The reommediation at the last board 21 There are a number of other things that are 21 meeting when the Board decidel to issue the interim cleanup 23 is that the longer, the more time it takes the more 21 shipyard cleanup oh, the background? The background was 24 information I will be able to get and bring to you, but the 25 Rodriguez and not at Campbell 25 contamination or pollution of the contaminants remain 25 Rodriguez and not at Campbell 25 What I can't tell you is whether or not the 2 MR. ROBERTUS: Yes, they're not in the shipyards. 3 cleanup levels at the previous sites in the bay that were 3 DR. DAY: They're away from the shipyards. 4 cleanup levels at the previous of the problems that we have. 6 MR. PIERSALL: What kind of testing was done in 6 After the cleanup is completed, I can't tell you I like 5 MR. PIERSALL: What kind of testing was done in 7 to use the	17	is derived from a model that was developed by the state	17	MR. PIERSALL: I'm still trying to get to where you
20 previously. 20 MR. ROBERTUS: The recommendation at the last board 21 There are a number of other things that are 20 meeting when the Board decided to issue the interim cleanup 22 ongoing, and we will continue to learn more. The problem 21 incerting when the Board decided to issue the interim cleanup 23 is that the longer, the more time it takes the more 22 levels were derived from, first of all, the Campbell 24 information I will be able to get and bring to you, but the 23 shipyard cleanup - oh, the background? The background was 24 from the three points that were briefed today by Vicente 25 Rodriguez and not at Campbell 26 What I can't tell you is whether or not the 3 3 cleanup levels at the previous sites in the bay that were 6 4 for the cleanup is completed, I can't tell you - 1 like 5 5 beneficial uses. That's one of the problems that we have, 6 6 After the cleanup is completed, I can't tell you - 1 like 7 8 does in fact now support the array of beneficial uses that 6 9 exist in the bay at any one of these sites. That's the 10 MR. ROBERTUS: No, the background levels are	18	board assisting us. So you have a lot of information about	18	took the background level from. Did we take that from
20 previously. 20 MR.ROBERTUS: The recommendation at the last board 21 There are a number of other things that are 21 meeting when the Board decided to issue the interim cleanup 22 ongoing, and we will continue to learn more. The problem 21 incrimination I will be able to get and bring to you, but the 23 is that the longer, the more time it takes the more 22 levels were derived from, first of all, the Campbell 24 information I will be able to get and bring to you, but the 2 shipyard cleanup - oh, the background? The background was 24 information or pollution of the contaminants remain in 2 Rediguez and not at Campbell. 25 Rotary is when the are or are not protective of 4 NR. ROBERTUS: Yes, they're not in the shipyards. 3 cleanup levels at the provious sites in the bay that were 3 DR. DAY: They're away from the shipyards. 4 cleanup is completed, I can't tell you - 1 like 7 twee cleanup is completed, I can't tell you - 1 like 6 After the cleanup is completed, I can't tell you - 1 like 6 those background levels in order to come to that background 1 MR. PIERSALL: What kind of testing about, do we know that it's on toxico? 10 MR. ROBERTUS: No, the background levels a	19	the economics of this decision that you did not have	19	Campbell's yard or some other spot?
22 ongoing, and we will continue to learn more. The problem 22 levels were derived from, first of all, the Campbell 23 information I will be able to get and bring to you, but the 23 shipyard cleanup oh, the background? The background was 24 information I will be able to get and bring to you, but the 25 Rodriguez and not at Campbell. 25 contamination or pollution of the contaminants remain in 26 Rodriguez and not at Campbell. 26 place. 1 DR. DAY: They're away from the shipyards. 3 cleanup levels at the previous sites in the bay that were 3 DR. DAY: I mean, they explained the background 4 cleanup levels at the previous sites in the bay that were 3 DR. DAY: I mean, they explained the background 4 cleanup is completed, I can't tell you I like 5 MR. ROBERTUS: Yes, it 6 5 beneficial uses. That's one of the problems that we have. 6 6 hose background levels in order to come to that background 6 After the cleanup is completed, I can't tell you I like 5 MR. PIERSALL: What kind of testing was done in 7 to use the canary of beneficial uses that 9 fairly clean, that it's not toxic? 10 nat	20	previously.	20	MR. ROBERTUS: The recommendation at the last board
23is that the longer, the more time it takes the more23shipyard cleanup oh, the background? The background was24information I will be able to get and bring to you, but the25Rodriguez and not at Campbell.24place.Page 901place.1DR. DAY: They're away from the shipyards.2What I can't tell you is whether or not the2MR. ROBERTUS: Yes, they're not in the shipyards.3cleanup levels at the previous sites in the bay that were3DR. DAY: They're away from the shipyards.4cleaned up to AET either are or are not protective of5MR. PIERSALL: What kind of testing was done in6After the cleanup is completed, I can't tell you I like6those background levels in order to come to that background7to use the canary in the mine comparison that, yes, it6those background level we're talking about, do we know that it's9exist in the bay at any one of these sites. That's the10MR. ROBERTUS: No, the background levels are areas11MR. PIERSALL: It's my understanding that the11MR. ROBERTUS: That's correct. In August of 1995,14a letter was sent to the shipyards, to three shipyards14In other words, we're trying to find out15requiring and this was by the executive officer's16what parts of the bay are the best representation of the16shipyards.11and are currently impacting the bay, but not the shipyards.17a letter was sent to the kenshipyards.1418signature at that time req	21	There are a number of other things that are	21	meeting when the Board decided to issue the interim cleanup
24 information I will be able to get and bring to you, but the 24 from the three points that were briefed today by Vicente 25 Rodriguez and not at Campbell. Page 90 1 place. 1 DR. DAY: They're away from the shipyards. 2 What I can't tell you is whether or not the 2 MR. ROBERTUS: Yes, they're not in the shipyards. 3 cleanup levels at the previous sites in the bay that were 3 DR. DAY: They're away from the shipyards. 4 cleaned up to AET either are or are not protective of 5 MR. ROBERTUS: Yes, they're not in the shipyards. 5 beneficial uses. That's one of the problems that we have, 6 4 very carefully. 6 After the cleanup is completed, I can't tell you I like 6 those background levels in order to come to that background 7 to use the canary in the mine comparison that, yes, it 8 background level we're talking about, do we know that it's 9 exist in the bay at any one of these sites. That's the 10 MR. ROBERTUS: No, the background levels are areas 11 MR. PIERSALL: it's my understanding that the 11 that are not clean, but they are impacted by all the other 12 biological data was not considered on the Campbell yard. </td <th>22</th> <td>ongoing, and we will continue to learn more. The problem</td> <th>22</th> <td>levels were derived from, first of all, the Campbell</td>	22	ongoing, and we will continue to learn more. The problem	22	levels were derived from, first of all, the Campbell
25 contamination or pollution of the contaminants remain in 25 Rodriguez and not at Campbell. Page 90 1 place. 1 DR. DAY: They're away from the shipyards. 2 2 What I can't tell you is whether or not the 2 MR. ROBERTUS: Yes, they're not in the shipyards. 3 cleanup levels at the previous sites in the bay that were 3 DR. DAY: I mean, they explained the background 4 cleaned up to AET either are or are not protective of 4 Very carefully. 5 beneficial uses. That's one of the problems that we have. 5 MR. PIERSALL: What kind of testing was done in 6 After the cleanup is completed, I can't tell you I like 6 those background levels in order to come to that background 7 to use the canary in the mine comparison that, yes, it 6 the the sting about, do we know that it's 9 exist in the bay at any one of these sites. That's the 9 fairly clean, that it's not toxic? 10 max ROBERTUS: No, the background levels are areas 11 that are not clean, but they are impacted by all the other 12 biological data was not considered on the Campbell yard. 13 and are currently impacting the bay, but not the shipyards. 13	23	is that the longer, the more time it takes the more	23	shipyard cleanup oh, the background? The background was
Page 90Page 901place.1DR. DAY: They're away from the shipyards.2What I can't tell you is whether or not the2MR. ROBERTUS: Yes, they're not in the shipyards.3cleanup levels at the previous sites in the bay that were3DR. DAY: I mean, they explained the background4cleaned up to AET either are or are not protective of3DR. DAY: I mean, they explained the background4cleaned up to AET either are or are not protective of4very carefully.5beneficial uses. That's one of the problems that we have.6After the cleanup is completed, I can't tell you I like7to use the canary in the mine comparison that, yes, it6those background levels in order to come to that background7to use the canary one of these sites. That's the6those background level we're talking about, do we know that it's9exist in the bay at any one of these sites. That's the9fairly clean, that it's not toxic?10MR. PIERSALL: It's my understanding that the11that are not clean, but they are impacted by all the other12biological data was not considered on the Campbell yard.13and are currently impacting the shipyards.14a lettr was sent to the shipyards, to three shipyards14In other words, we're trying to find out15requiring and this was by the executive officer's13and are currently impacting the bay are the best representation of the16signature at that time requiring them to do a full13and are sources without getting	24	information I will be able to get and bring to you, but the	24	from the three points that were briefed today by Vicente
1place.1DR. DAY: They're away from the shipyards.2What I can't tell you is whether or not the3Cleanup levels at the previous sites in the bay that were3cleaned up to AET either are or are not protective of3DR. DAY: I mean, they explained the background4cleaned up to AET either are or are not protective of3DR. DAY: I mean, they explained the background5beneficial uses. That's one of the problems that we have.6After the cleanup is completed, I can't tell you I like6After the cleanup is completed, I can't tell you I like6those background levels in order to come to that background7to use the canary in the mine comparison that, yes, it6those background levels in order to come to that background8does in fact now support the array of beneficial uses that9fairly clean, that it's not toxic?10nature of the decision.10MR. ROBERTUS: No, the background levels are areas11MR. PIERSALL: It's my understanding that the11that are not clean, but they are impacted by all the other12biological data was not considered on the Campbell yard.13and are currently impacting the bay, but not the shipyards.13MR. ROBERTUS: That's correct. In August of 1995,14letter was sent to the shipyards, to three shipyards14letter was sent to the shipyards, to three shipyards.14In other words, we're trying to find out15requiring and this was by the executive officer's15what parts of the bay are the beat representation of the <th>25</th> <td>contamination or pollution of the contaminants remain in</td> <th>25</th> <td>Rodriguez and not at Campbell.</td>	25	contamination or pollution of the contaminants remain in	25	Rodriguez and not at Campbell.
1place.2What I can't tell you is whether or not the3cleanup levels at the previous sites in the bay that were4cleaned up to AET either are or are not protective of5beneficial uses. That's one of the problems that we have.6After the cleanup is completed, I can't tell you I like7to use the canary in the mine comparison that, yes, it8does in fact now support the array of beneficial uses that9exist in the bay at any one of these sites. That's the10nature of the decision.11MR. PIERSALL: It's my understanding that the12biological data was not considered on the Campbell yard.13MR. ROBERTUS: That's correct. In August of 1995,14a letter was sent to the shipyards, to three shipyards15requiring and this was by the executive officer's16signature at that time requiring them to do a full17assessment of the contamination at the leaseholds for the18shipyards.19Campbell did, in fact, do that complete work20and presented it, and today we now have their AET that is20and presented it, and today we now have their AET that is21biodificent points, would we have a reasonable level of		Page 90		Page 92
3cleanup levels at the previous sites in the bay that were4cleaned up to AET either are or are not protective of5beneficial uses. That's one of the problems that we have.6After the cleanup is completed, I can't tell you I like7to use the canary in the mine comparison that, yes, it8does in fact now support the array of beneficial uses that9exist in the bay at any one of these sites. That's the10nature of the decision.11MR. PIERSALL: It's my understanding that the12biological data was not considered on the Campbell yard.13MR. ROBERTUS: That's correct. In August of 1995,14a letter was sent to the shipyards, to three shipyards.15requiring and this was by the executive officer's16signature at that time requiring them to do a full17assessment of the contamination at the leascholds for the18shipyards.19Campbell did, in fact, do that complete work20and presented it, and today we now have their AET that is	1	place.	1	DR. DAY: They're away from the shipyards.
4cleaned up to AET either are or are not protective of5beneficial uses. That's one of the problems that we have.5beneficial uses. That's one of the problems that we have.6MR. PIERSALL: What kind of testing was done in6After the cleanup is completed, I can't tell you I like6those background levels in order to come to that background7to use the canary in the mine comparison that, yes, it6those background levels in order to come to that background8does in fact now support the array of beneficial uses that8background level we're talking about, do we know that it's9exist in the bay at any one of these sites. That's the9fairly clean, that it's not toxic?10nature of the decision.10MR. ROBERTUS: No, the background levels are areas11MR. PIERSALL: It's my understanding that the11that are not clean, but they are impacted by all the other12biological data was not considered on the Campbell yard.12what I'll call ambient discharges that have historically13MR. ROBERTUS: That's correct. In August of 1995,13and are currently impacting the bay, but not the shipyards.14a letter was sent to the shipyards, to three shipyards14In other words, we're trying to find out15requiring and this was by the executive officer's15what parts of the bay are the best representation of the16signature at that time requiring them to do a full16ambient, the levels of contamination that have come from17assessment of the contamination at the l	2	What I can't tell you is whether or not the	2	MR. ROBERTUS: Yes, they're not in the shipyards.
5beneficial uses. That's one of the problems that we have.5MR. PIERSALL: What kind of testing was done in6After the cleanup is completed, I can't tell you I like6those background levels in order to come to that background7to use the canary in the mine comparison that, yes, it6those background levels in order to come to that background8does in fact now support the array of beneficial uses that9exist in the bay at any one of these sites. That's the610nature of the decision.10MR. ROBERTUS: No, the background levels are areas1111MR. PIERSALL: It's my understanding that the11that are not clean, but they are impacted by all the other12biological data was not considered on the Campbell yard.12what I'll call ambient discharges that have historically13MR. ROBERTUS: That's correct. In August of 1995,13and are currently impacting the bay, but not the shipyards.14a letter was sent to the shipyards, to three shipyards14In other words, we're trying to find out15requiring and this was by the executive officer's15what parts of the bay are the best representation of thc16signature at that time requiring them to do a full16ambient, the levels of contamination that have come from17assessment of the contamination at the leaseholds for the18MR. PIERSALL: My concern and my question is, if we19Campbell did, in fact, do that complete work20different points, would we have a reasonable level of	3	cleanup levels at the previous sites in the bay that were	3	DR. DAY: I mean, they explained the background
6After the cleanup is completed, I can't tell you I like6those background levels in order to come to that background7to use the canary in the mine comparison that, yes, it6those background levels in order to come to that background8does in fact now support the array of beneficial uses that9exist in the bay at any one of these sites. That's the89exist in the bay at any one of these sites. That's the9fairly clean, that it's not toxic?10nature of the decision.10MR. ROBERTUS: No, the background levels are areas11MR. PIERSALL: It's my understanding that the11that are not clean, but they are impacted by all the other12biological data was not considered on the Campbell yard.12what I'll call ambient discharges that have historically13MR. ROBERTUS: That's correct. In August of 1995,13and are currently impacting the bay, but not the shipyards.14a letter was sent to the shipyards, to three shipyards14In other words, we're trying to find out15requiring and this was by the executive officer's15what parts of the bay are the best representation of the16signature at that time requiring them to do a full16ambient, the levels of contamination that have come from17assessment of the contamination at the leaseholds for the18MR. PIERSALL: My concern and my question is, if we19Campbell did, in fact, do that complete work10different points, would we have a reasonable level of	4	cleaned up to AET either are or are not protective of	4	very carefully.
7to use the canary in the mine comparison that, yes, it7level? In other words, if we say, okay, this is the8does in fact now support the array of beneficial uses that8background level we're talking about, do we know that it's9exist in the bay at any one of these sites. That's the9fairly clean, that it's not toxic?10nature of the decision.10MR. ROBERTUS: No, the background levels are areas11MR. PIERSALL: It's my understanding that the11that are not clean, but they are impacted by all the other12biological data was not considered on the Campbell yard.12what I'll call ambient discharges that have historically13MR. ROBERTUS: That's correct. In August of 1995,13and are currently impacting the bay, but not the shipyards.14a letter was sent to the shipyards, to three shipyards14In other words, we're trying to find out15requiring and this was by the executive officer's15what parts of the bay are the best representation of the16signature at that time requiring them to do a full16ambient, the levels of contamination that have come from17assessment of the contamination at the leaseholds for the18MR. PIERSALL: My concern and my question is, if we19Campbell did, in fact, do that complete work20different points, would we have a reasonable level of	5	beneficial uses. That's one of the problems that we have.	5	MR. PIERSALL: What kind of testing was done in
8does in fact now support the array of beneficial uses that99exist in the bay at any one of these sites. That's the910nature of the decision.1011MR. PIERSALL: It's my understanding that the1012biological data was not considered on the Campbell yard.1013MR. ROBERTUS: That's correct. In August of 1995,1114a letter was sent to the shipyards, to three shipyards1215requiring and this was by the executive officer's1316signature at that time requiring them to do a full1617assessment of the contamination at the leaseholds for the1718shipyards.1819Campbell did, in fact, do that complete work1020and presented it, and today we now have their AET that is20	6	After the cleanup is completed, I can't tell you I like	6	those background levels in order to come to that background
9exist in the bay at any one of these sites. That's the9fairly clean, that it's not toxic?10nature of the decision.10MR. ROBERTUS: No, the background levels are areas11MR. PIERSALL: It's my understanding that the11that are not clean, but they are impacted by all the other12biological data was not considered on the Campbell yard.12what I'll call ambient discharges that have historically13MR. ROBERTUS: That's correct. In August of 1995,13and are currently impacting the bay, but not the shipyards.14a letter was sent to the shipyards, to three shipyards14In other words, we're trying to find out15requiring and this was by the executive officer's15what parts of the bay are the best representation of the16signature at that time requiring them to do a full16ambient, the levels of contamination that have come from17assessment of the contamination at the leaseholds for the17all other sources without getting too close to any one.18MR. PIERSALL: My concern and my question is, if we19Campbell did, in fact, do that complete work19did an analysis of those background levels taken from those20and presented it, and today we now have their AET that is20different points, would we have a reasonable level of	7	to use the canary in the mine comparison that, yes, it	7	level? In other words, if we say, okay, this is the
10nature of the decision.10MR. ROBERTUS: No, the background levels are areas11MR. PIERSALL: It's my understanding that the11that are not clean, but they are impacted by all the other12biological data was not considered on the Campbell yard.12what I'll call ambient discharges that have historically13MR. ROBERTUS: That's correct. In August of 1995,13and are currently impacting the bay, but not the shipyards.14a letter was sent to the shipyards, to three shipyards14In other words, we're trying to find out15requiring and this was by the executive officer's15what parts of the bay are the best representation of the16signature at that time requiring them to do a full16ambient, the levels of contamination that have come from17assessment of the contamination at the leaseholds for the18MR. PIERSALL: My concern and my question is, if we19Campbell did, in fact, do that complete work19did an analysis of those background levels taken from those20and presented it, and today we now have their AET that is20different points, would we have a reasonable level of	8	does in fact now support the array of beneficial uses that	8	background level we're talking about, do we know that it's
11MR. PIERSALL: It's my understanding that the11that are not clean, but they are impacted by all the other12biological data was not considered on the Campbell yard.12what I'll call ambient discharges that have historically13MR. ROBERTUS: That's correct. In August of 1995,13and are currently impacting the bay, but not the shipyards.14a letter was sent to the shipyards, to three shipyards14In other words, we're trying to find out15requiring and this was by the executive officer's15what parts of the bay are the best representation of the16signature at that time requiring them to do a full16ambient, the levels of contamination that have come from17assessment of the contamination at the leaseholds for the18MR. PIERSALL: My concern and my question is, if we19Campbell did, in fact, do that complete work19did an analysis of those background levels taken from those20and presented it, and today we now have their AET that is20different points, would we have a reasonable level of	9	exist in the bay at any one of these sites. That's the	9	fairly clean, that it's not toxic?
12biological data was not considered on the Campbell yard.13MR.ROBERTUS: That's correct. In August of 1995,14a letter was sent to the shipyards, to three shipyards15requiring and this was by the executive officer's16signature at that time requiring them to do a full17assessment of the contamination at the leaseholds for the18shipyards.19Campbell did, in fact, do that complete work20and presented it, and today we now have their AET that is	10	nature of the decision.	10	MR. ROBERTUS: No, the background levels are areas
13MR. ROBERTUS: That's correct. In August of 1995,13and are currently impacting the bay, but not the shipyards.14a letter was sent to the shipyards, to three shipyards14In other words, we're trying to find out15requiring and this was by the executive officer's15what parts of the bay are the best representation of the16signature at that time requiring them to do a full16ambient, the levels of contamination that have come from17assessment of the contamination at the leaseholds for the17all other sources without getting too close to any one.18MR. PIERSALL: My concern and my question is, if we19Campbell did, in fact, do that complete work19did an analysis of those background levels taken from those20and presented it, and today we now have their AET that is20different points, would we have a reasonable level of	11	MR. PIERSALL: It's my understanding that the	11	that are not clean, but they are impacted by all the other
14a letter was sent to the shipyards, to three shipyards14In other words, we're trying to find out15requiring and this was by the executive officer's15what parts of the bay are the best representation of the16signature at that time requiring them to do a full16ambient, the levels of contamination that have come from17assessment of the contamination at the leaseholds for the17all other sources without getting too close to any one.18shipyards.18MR. PIERSALL: My concern and my question is, if we19Campbell did, in fact, do that complete work19did an analysis of those background levels taken from those20and presented it, and today we now have their AET that is20different points, would we have a reasonable level of	12	biological data was not considered on the Campbell yard.	12	
15requiring and this was by the executive officer's15what parts of the bay are the best representation of the16signature at that time requiring them to do a full16ambient, the levels of contamination that have come from17assessment of the contamination at the leaseholds for the17all other sources without getting too close to any one.18shipyards.18MR. PIERSALL: My concern and my question is, if we19Campbell did, in fact, do that complete work19did an analysis of those background levels taken from those20and presented it, and today we now have their AET that is20different points, would we have a reasonable level of	13	MR. ROBERTUS: That's correct. In August of 1995,	13	and are currently impacting the bay, but not the shipyards.
16signature at that time requiring them to do a full16ambient, the levels of contamination that have come from17assessment of the contamination at the leaseholds for the16ambient, the levels of contamination that have come from18shipyards.18MR. PIERSALL: My concern and my question is, if we19Campbell did, in fact, do that complete work19did an analysis of those background levels taken from those20and presented it, and today we now have their AET that is20different points, would we have a reasonable level of	14		14	In other words, we're trying to find out
17assessment of the contamination at the leaseholds for the shipyards.17all other sources without getting too close to any one.18shipyards.18MR. PIERSALL: My concern and my question is, if we19Campbell did, in fact, do that complete work19did an analysis of those background levels taken from those20and presented it, and today we now have their AET that is20different points, would we have a reasonable level of	15	-	15	
18shipyards.18MR. PIERSALL: My concern and my question is, if we19Campbell did, in fact, do that complete work19did an analysis of those background levels taken from those20and presented it, and today we now have their AET that is20different points, would we have a reasonable level of	16		16	
19Campbell did, in fact, do that complete work19did an analysis of those background levels taken from those20and presented it, and today we now have their AET that is20different points, would we have a reasonable level of				
20 and presented it, and today we now have their AET that is 20 different points, would we have a reasonable level of			18	
	19		19	did an analysis of those background levels taken from those
[21] well-known, NASSCO and Southwest Marine never did do that [21] cleanliness there or is it still going to be contaminated?		· · · · · · · · · · · · · · · · · · ·	20	-
, 5 5 5		well-known. NASSCO and Southwest Marine never did do that	21	cleanliness there, or is it still going to be contaminated?
22 assessment. They did chemistry work, but they never did 22 If it's going to be contaminated, then it				
		- · ·		doesn't make much sense to me to take a contaminated spot
24 expensive. 24 and say, well, that's our background and you can clean up		-		
25MR. PIERSALL: Did Campbell?25to that and we'll go along with	25	MR. PIERSALL: Did Campbell?	25	to that and we'll go along with

Construction and Construction

Page 89 - Page 92

<u>CondenseIt</u>[™]

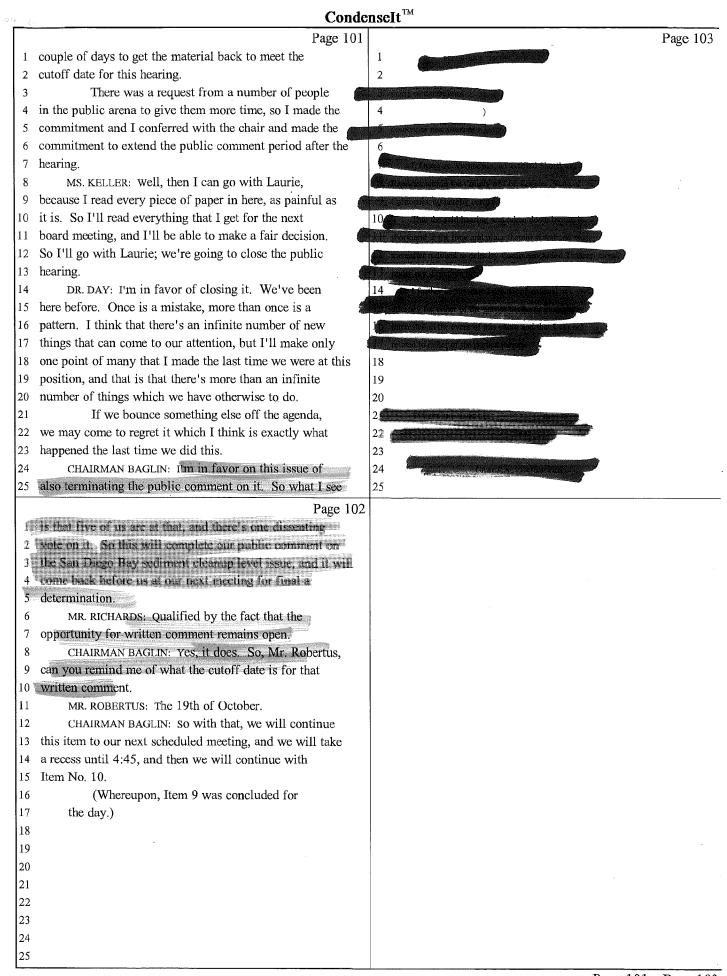
· · · ·	Conde	-IISC	
	Page 93		Page 95
1	MR. ROBERTUS: we don't know that. The first	1	Coalition was going to recommend one of those options,
2	actual random sampling of San Diego Bay was done in 1998.	2	would it be Option 1? You know, we had the six options
3	There was previous sampling, but it was always skewed	3	that they were presenting to us.
4	toward locations that were known to have contamination.	4	MS. CAPRETZ: Yeah, I'm forgetting. Was Option 1
5	And the Bight 98 sampling of the bay, the data is	5	clean to background reference?
6	available, but the analysis is not complete.	6	MS. KELLER: To background reference, yes.
7	So I don't know that. The staff in the last	7	MS. CAPRETZ: Right, yes. Is that your question?
8	few years has designated certain points as what we feel are	8	MS. KELLER: Yes, that is my question, and you
9	representative background locations and we've tried to	9	could expand on some written comment too before the 19th.
10	rather than averaging all those values and saying here's an	10	It might be helpful.
11	average background, we've tried to get a background	11	DR. DAY: Could I ask her a question?
12	location that is most representative.	12	MS. CAPRETZ: NO.
13	MR PIERSALL: It just seems to me it would be an	13	DR. DAY: Did you believe that the three places
14	exercise in futility to pick a spot for background level	14	that the staff chose for background measures were
15	that we have no idea what's there.	15	reasonable places?
16	MR. ROBERTUS: Well, certainly if we picked another	16	MS. CAPRETZ: Yeah, we did. I mean, I'm definitely
17	background location, it would change I would hope very	17	understanding Frank's point, but I think that we're
18	slightly.	18	trying I think what staff was trying to do was find
19	MR. PIERSALL: My concern is can we pick a spot in	19	sites in the bay that are comparable to what the shipyard
20	there that's not contaminated to above the level for the	20	sites would be if they weren't polluting into the
21	community we're trying to protect.	21	environment.
22	CHAIRMAN BAGLIN: I've got some other people who	22	In other words, there's still going to be
23	want to ask some questions. Maybe you should	23	contamination coming into the bay from all different areas,
24	DR. DAY: Is it fair to say that the three spots	24	typically from urban runoff. So it's kind of comparable to
25	that the staff chose for measuring background are currently	25	what other sites would be if they just had urban runoff,
	Page 94		Page 96
1	having beneficial use, like sailing and swimming and things	1	
2	like that in the bay?	2	shipyard waste. So, yes, the answer is, yes, we felt that
3	MR. ROBERTUS: Yes.	3	background reference they chose was reasonable.
4	MR. PIERSALL: You can sail right across the area	4	MR. PIERSALL: That's the kind of answer I was
5	where the shipyards are too.	5	looking for.
6	DR. DAY: Also swimming and they're not being	6	CHAIRMAN BAGLIN: How about if Laurie could have
7	condemned, and they're probably the best parts of the bay		the floor right now.
8	they can find. Now, it may be that all parts of the bay	8	MS. BLACK: This is the proposal from NASSCO. It
9	have some problems, but that's not the issue.	9	was actually fronted by a letter from Janice Grace
10	MR. PIERSALL: No, the issue is finding a spot	10	(phonetic) on September 21. And on page 5 it says,
11	that's not contaminated beyond the point of beneficial		"Moreover, remediation to background levels is not," and
12	USes.	12	it's underlined, "legally required." So it's not legally
13	DR. DAY: And that's why I asked the question that	13	required of NASSCO; however, is it legally required of us
14	I did. They're being used for beneficial use. The three	14	to make sure as we represent the waters, if you will, that
15	background spots that the staff presented to us today are	15	it's to beneficial use? So they may not be legally
16	currently being used as beneficial uses. The area around the shipyards are not.	16	responsible, but moral is another whole issue. But that
17		17	being said, we have a legal obligation.
18 19	MR. PIERSALL: Well, just down from the shipyards in Logan Heights they're down there swimming and playing	18	MR. RICHARDS: I think that the answer to that is
20	and all that. So they are using it.	19	that's a very simplistic statement to say that it's not
20 21	MS. KELLER: Is it appropriate for me to ask a	20	legally required. It's a legal requirement basically.
21	question of a representative from the environmental	21	Again, 13304 doesn't say anything about
22	community?	22	background, but it doesn't say anything about cleanup levels. What it says is it gives you the authority to
23	CHAIRMAN BAGLIN: Okay.	23	require cleanup and abatement, and the presumption is that
24	MS. KELLER: Nicole, if the Environmental Health	24 25	cleanup and abatement requires the removal of all waste and
25		25	oreance and abarement requires the removal of all waste and

and the state of the second second

Page 93 - Page 96

	Page 97		Page 99
1	the abatement of all pollution.	1	5-hour
2	So I would say that NASSCO is legally	2	MR. MINAN: Well, these are important issues, and
3	required to clean up to background under a rebuttable	3	if it takes 5 hours the answer is yes. If it takes 10
4	presumption, and the state board in interpreting that	4	hours
5	language in resolution 98-92 said that background is the	5	CHAIRMAN BAGLIN: How about can I ask you, your
6	starting point for your analysis. And in order to get to a	6	positions have been stated here. Can I start down at this
7	cleanup level that is less good than background and this	7	side and get yours and hopefully we'll get to a conclusion
8	presumes that background is better than it needs to be to	8	tonight.
9	sustain the beneficial uses. To go less than background,	9	MS. BLACK: I believe that this hearing was
10	you have to establish the fact that background is not	10	well-noticed. Anybody who had public comment is here. We
11	attainable.	11	may receive some more materials, some more letters, but
12	So NASSCO or Southwest Marine or, you know,	12	that being said, I don't think that I'm going to need to
13	Joe Bob's Ship and Boatyard would have to rebut the	13	have I have already read a lot of materials here, and
14	presumption that background is the appropriate cleanup	14	I'm a lay person. I mean, I'm trying to understand the
15	level. It would have to show that it's not practical to	15	science.
16	achieve that cleanup level, and then we would set the	16	I don't believe that anybody else is going
	alternative cleanup level.	17	to be able to stand up and give me any more information
18	Remember that you cannot have I mean, you	18	than I already need to come to some conclusions. I may
19	cannot set a cleanup level that does not achieve	19	receive more materials, and I welcome them to read them
20	unpollutedness. That's the question that Frank is raising	20	over the next month. So I would vote to close the public
21	is whether the reference sites satisfy the threshold of	21	hearing.
22	unpollutedness.	22	MS. KELLER: I'm a little bit conflicted. I agree
23	CHAIRMAN BAGLIN: Can I jump in? I see that Grace	23	with Laurie, but then I agree with Jack. I'd like to hear
24	is about to run out of paper, and we have a lot of things I	24	what Counsel John Richards has to say about what are the
25	know that we have to talk about on this. But I'd like to	25	legal ramifications of us closing the public comment
	Page 98		Page 100
1	get direction on where you want to go now for our next	1	period, the public hearing.
2	get direction on where you want to go now for our next meeting when we will have further written comments coming	2	period, the public hearing. MR. RICHARDS: I think in this case you're dealing
2 3	get direction on where you want to go now for our next meeting when we will have further written comments coming back.	2 3	period, the public hearing. MR. RICHARDS: I think in this case you're dealing with a policy question rather than a legal one. I think
2 3 4	get direction on where you want to go now for our next meeting when we will have further written comments coming back. Do you at this point in time as a board	2 3 4	period, the public hearing. MR. RICHARDS: I think in this case you're dealing with a policy question rather than a legal one. I think that Laurie is correct in saying that there has been
2 3 4 5	get direction on where you want to go now for our next meeting when we will have further written comments coming back. Do you at this point in time as a board and we've gone through this before, and I don't know if I	2 3 4 5	period, the public hearing. MR. RICHARDS: I think in this case you're dealing with a policy question rather than a legal one. I think that Laurie is correct in saying that there has been adequate notice.
2 3 4 5 6	get direction on where you want to go now for our next meeting when we will have further written comments coming back. Do you at this point in time as a board and we've gone through this before, and I don't know if I ever want to again want to elose off public comment at	2 3 4	period, the public hearing. MR. RICHARDS: I think in this case you're dealing with a policy question rather than a legal one. I think that Laurie is correct in saying that there has been adequate notice. You are providing an opportunity for people
2 3 4 5 6 7	get direction on where you want to go now for our next meeting when we will have further written comments coming back. Do you at this point in time as a board and we've gone through this before, and I don't know if I ever want to again want to close off public comment at this point in time? It will not be reopened at the next	2 3 4 5 6 7	period, the public hearing. MR. RICHARDS: I think in this case you're dealing with a policy question rather than a legal one. I think that Laurie is correct in saying that there has been adequate notice. You are providing an opportunity for people to review the staff report and provide written comments.
2 3 4 5 6	get direction on where you want to go now for our next meeting when we will have further written comments coming back. Do you at this point in time as a board and we've gone through this before, and I don't know if I ever want to again want to close off public comment at this point in time? It will not be reopened at the next meeting. We will consider what staff provides us with new	2 3 4 5 6 7 8	period, the public hearing. MR. RICHARDS: I think in this case you're dealing with a policy question rather than a legal one. I think that Laurie is correct in saying that there has been adequate notice. You are providing an opportunity for people to review the staff report and provide written comments. So I think that in terms of due process, we can defend the
2 3 4 5 6 7 8	get direction on where you want to go now for our next meeting when we will have further written comments coming back. Do you at this point in time as a board and we've gone through this before, and I don't know if I ever want to again want to close off public comment at this point in time? It will not be reopened at the next meeting. We will consider what staff provides us with new written comments. Or do you want to reopen it for public	2 3 4 5 6 7 8 9	period, the public hearing. MR. RICHARDS: I think in this case you're dealing with a policy question rather than a legal one. I think that Laurie is correct in saying that there has been adequate notice. You are providing an opportunity for people to review the staff report and provide written comments. So I think that in terms of due process, we can defend the actions that you have taken by providing this opportunity
2 3 4 5 6 7 8 9	get direction on where you want to go now for our next meeting when we will have further written comments coming back. Do you at this point in time as a board and we've gone through this before, and I don't know if I ever want to again want to close off public comment at this point in time? It will not be reopened at the next meeting. We will consider what staff provides us with new written comments. Or do you want to reopen it for public comment at the next meeting again?	2 3 4 5 6 7 8 9 10	period, the public hearing. MR. RICHARDS: I think in this case you're dealing with a policy question rather than a legal one. I think that Laurie is correct in saying that there has been adequate notice. You are providing an opportunity for people to review the staff report and provide written comments. So I think that in terms of due process, we can defend the actions that you have taken by providing this opportunity for public comment, by providing further opportunity for
2 3 4 5 6 7 8 9 10	get direction on where you want to go now for our next meeting when we will have further written comments coming back. Do you at this point in time as a board and we've gone through this before, and I don't know if I ever want to again want to close off public comment at this point in time? It will not be reopened at the next meeting. We will consider what staff provides us with new written comments. Or do you want to reopen it for public comment at the next meeting again? MR. PIERSALL: I propose we close it, and we go	2 3 4 5 6 7 8 9	period, the public hearing. MR. RICHARDS: I think in this case you're dealing with a policy question rather than a legal one. I think that Laurie is correct in saying that there has been adequate notice. You are providing an opportunity for people to review the staff report and provide written comments. So I think that in terms of due process, we can defend the actions that you have taken by providing this opportunity for public comment, by providing further opportunity for written comments, and you do not need to provide further
2 3 4 5 6 7 8 9 10 11 11	get direction on where you want to go now for our next meeting when we will have further written comments coming back. Do you at this point in time as a board and we've gone through this before, and I don't know if I ever want to again want to close off public comment at this point in time? It will not be reopened at the next meeting. We will consider what staff provides us with new written comments. Or do you want to reopen it for public comment at the next meeting again?	2 3 4 5 6 7 8 9 10 11	period, the public hearing. MR. RICHARDS: I think in this case you're dealing with a policy question rather than a legal one. I think that Laurie is correct in saying that there has been adequate notice. You are providing an opportunity for people to review the staff report and provide written comments. So I think that in terms of due process, we can defend the actions that you have taken by providing this opportunity for public comment, by providing further opportunity for written comments, and you do not need to provide further opportunities for comment to satisfy the requirements of
2 3 4 5 6 7 8 9 10 11 12 13	get direction on where you want to go now for our next meeting when we will have further written comments coming back. Do you at this point in time as a board and we've gone through this before, and I don't know if I ever want to again want to close off public comment at this point in time? It will not be reopened at the next meeting. We will consider what staff provides us with new written comments. Or do you want to reopen it for public comment at the next meeting again? MR. PIERSALL: I propose we close it, and we go with what staff gets from the comment period and have	2 3 4 5 6 7 8 9 10 11 12	period, the public hearing. MR. RICHARDS: I think in this case you're dealing with a policy question rather than a legal one. I think that Laurie is correct in saying that there has been adequate notice. You are providing an opportunity for people to review the staff report and provide written comments. So I think that in terms of due process, we can defend the actions that you have taken by providing this opportunity for public comment, by providing further opportunity for written comments, and you do not need to provide further opportunities for comment to satisfy the requirements of due process. Whether you feel that you need to provide
2 3 4 5 6 7 8 9 10 11 12 13	get direction on where you want to go now for our next meeting when we will have further written comments coming back. Do you at this point in time as a board and we've gone through this before, and I don't know if I ever want to again want to close off public comment at this point in time? It will not be reopened at the next meeting. We will consider what staff provides us with new written comments. Or do you want to reopen it for public comment at the next meeting again? MR. PIERSALL: I propose we close it, and we go with what staff gets from the comment period and have staff's position at the next meeting and discuss it from	2 3 4 5 6 7 8 9 10 11 12 13	period, the public hearing. MR. RICHARDS: I think in this case you're dealing with a policy question rather than a legal one. I think that Laurie is correct in saying that there has been adequate notice. You are providing an opportunity for people to review the staff report and provide written comments. So I think that in terms of due process, we can defend the actions that you have taken by providing this opportunity for public comment, by providing further opportunity for written comments, and you do not need to provide further opportunities for comment to satisfy the requirements of
2 3 4 5 6 7 8 9 10 11 12 13 14	get direction on where you want to go now for our next meeting when we will have further written comments coming back. Do you at this point in time as a board and we've gone through this before, and I don't know if I ever want to again want to close off public comment at this point in time? It will not be reopened at the next meeting. We will consider what staff provides us with new written comments. Or do you want to reopen it for public comment at the next meeting again? MR. PIERSALL. I propose we close it, and we go with what staff gets from the comment period and have staff's position at the next meeting and discuss it from there.	2 3 4 5 6 7 8 9 10 11 12 13 14	period, the public hearing. MR. RICHARDS: I think in this case you're dealing with a policy question rather than a legal one. I think that Laurie is correct in saying that there has been adequate notice. You are providing an opportunity for people to review the staff report and provide written comments. So I think that in terms of due process, we can defend the actions that you have taken by providing this opportunity for public comment, by providing further opportunity for written comments, and you do not need to provide further opportunities for comment to satisfy the requirements of due process. Whether you feel that you need to provide further opportunities to satisfy public concerns, it
2 3 4 5 6 7 8 9 10 11 12 13 14 15	get direction on where you want to go now for our next meeting when we will have further written comments coming back. Do you at this point in time as a board and we've gone through this before, and I don't know if I ever want to again want to close off public comment at this point in time? It will not be reopened at the next meeting. We will consider what staff provides us with new written comments. Or do you want to reopen it for public comment at the next meeting again? MR. PIERSALL: I propose we close it, and we go with what staff gets from the comment period and have staff's position at the next meeting and discuss it from there. MR. MINAN: I'd be inclined to reject that approach	2 3 4 5 6 7 8 9 10 11 12 13 14 15	period, the public hearing. MR. RICHARDS: I think in this case you're dealing with a policy question rather than a legal one. I think that Laurie is correct in saying that there has been adequate notice. You are providing an opportunity for people to review the staff report and provide written comments. So I think that in terms of due process, we can defend the actions that you have taken by providing this opportunity for public comment, by providing further opportunity for written comments, and you do not need to provide further opportunities for comment to satisfy the requirements of due process. Whether you feel that you need to provide further opportunities to satisfy public concerns, it becomes a different issue.
2 3 4 5 6 7 8 9 10 11 12 13 14 15 16	get direction on where you want to go now for our next meeting when we will have further written comments coming back. Do you at this point in time as a board and we've gone through this before, and I don't know if I ever want to again want to close off public comment at this point in time? It will not be reopened at the next meeting. We will consider what staff provides us with new written comments. Or do you want to reopen it for public comment at the next meeting again? MR. PIERSALL: I propose we close it, and we go with what staff gets from the comment period and have staff's position at the next meeting and discuss it from there. MR. MINAN: I'd be inclined to reject that approach since there may be materials that are distributed to the	2 3 4 5 6 7 8 9 10 11 12 13 14 15 16	period, the public hearing. MR. RICHARDS: I think in this case you're dealing with a policy question rather than a legal one. I think that Laurie is correct in saying that there has been adequate notice. You are providing an opportunity for people to review the staff report and provide written comments. So I think that in terms of due process, we can defend the actions that you have taken by providing this opportunity for public comment, by providing further opportunity for written comments, and you do not need to provide further opportunities for comment to satisfy the requirements of due process. Whether you feel that you need to provide further opportunities to satisfy public concerns, it becomes a different issue. MS. KELLER: I understand what you're saying.
2 3 4 5 6 7 8 9 10 11 12 13 14 15 16 17	get direction on where you want to go now for our next meeting when we will have further written comments coming back. Do you at this point in time as a board and we've gone through this before, and I don't know if I ever want to again want to close off public comment at this point in time? It will not be reopened at the next meeting. We will consider what staff provides us with new written comments. Or do you want to reopen it for public comment at the next meeting again? MR. PIERSALL: I propose we close it, and we go with what staff gets from the comment period and have staff's position at the next meeting and discuss it from there. MR. MINAN: I'd be inclined to reject that approach since there may be materials that are distributed to the Board that are worthy of continuing public comment. This	2 3 4 5 6 7 8 9 10 11 12 13 14 15 16 17	period, the public hearing. MR. RICHARDS: I think in this case you're dealing with a policy question rather than a legal one. I think that Laurie is correct in saying that there has been adequate notice. You are providing an opportunity for people to review the staff report and provide written comments. So I think that in terms of due process, we can defend the actions that you have taken by providing this opportunity for public comment, by providing further opportunity for written comments, and you do not need to provide further opportunities for comment to satisfy the requirements of due process. Whether you feel that you need to provide further opportunities to satisfy public concerns, it becomes a different issue. MS. KELLER: I understand what you're saying. I mean, I can vote right now on the whole issue, so I
2 3 4 5 6 7 8 9 10 11 12 13 14 15 16 17 18	get direction on where you want to go now for our next meeting when we will have further written comments coming back. Do you at this point in time as a board and we've gone through this before, and I don't know if I ever want to again want to close off public comment at this point in time? It will not be reopened at the next meeting. We will consider what staff provides us with new written comments. Or do you want to reopen it for public comment at the next meeting again? MR. PIERSALL: I propose we close it, and we go with what staff gets from the comment period and have staff's position at the next meeting and discuss it from there. MR. MINAN: I'd be inclined to reject that approach since there may be materials that are distributed to the Board that are worthy of continuing public comment. This is an extraordinarily important issue.	2 3 4 5 6 7 8 9 10 11 12 13 14 15 16 17 18	period, the public hearing. MR. RICHARDS: I think in this case you're dealing with a policy question rather than a legal one. I think that Laurie is correct in saying that there has been adequate notice. You are providing an opportunity for people to review the staff report and provide written comments. So I think that in terms of due process, we can defend the actions that you have taken by providing this opportunity for public comment, by providing further opportunity for written comments, and you do not need to provide further opportunities for comment to satisfy the requirements of due process. Whether you feel that you need to provide further opportunities to satisfy public concerns, it becomes a different issue. MS. KELLER: I understand what you're saying. I mean, I can vote right now on the whole issue, so I think I'll just go with Laurie. I'm a little bit curious
2 3 4 5 6 7 8 9 10 11 12 13 14 15 16 17 18 19	get direction on where you want to go now for our next meeting when we will have further written comments coming back. Do you at this point in time as a board and we've gone through this before, and I don't know if I ever want to again want to close off public comment at this point in time? It will not be reopened at the next meeting. We will consider what staff provides us with new written comments. Or do you want to reopen it for public comment at the next meeting again? MR. PIERSALL: I propose we close it, and we go with what staff gets from the comment period and have staff's position at the next meeting and discuss it from there. MR. MINAN: I'd be inclined to reject that approach since there may be materials that are distributed to the Board that are worthy of continuing public comment. This is an extraordinarily important issue. I realize the benefit and the efficiency of	2 3 4 5 6 7 8 9 10 11 12 13 14 15 16 17 18 19	 period, the public hearing. MR. RICHARDS: I think in this case you're dealing with a policy question rather than a legal one. I think that Laurie is correct in saying that there has been adequate notice. You are providing an opportunity for people to review the staff report and provide written comments. So I think that in terms of due process, we can defend the actions that you have taken by providing this opportunity for written comment, by providing further opportunity for written comments, and you do not need to provide further opportunities for comment to satisfy the requirements of due process. Whether you feel that you need to provide further opportunities to satisfy public concerns, it becomes a different issue. MS. KELLER: I understand what you're saying. I mean, I can vote right now on the whole issue, so I think I'll just go with Laurie. I'm a little bit curious why we extended the public comment period, if you can shed
2 3 4 5 6 7 8 9 10 11 12 13 14 15 16 17 18 19 20	get direction on where you want to go now for our next meeting when we will have further written comments coming back. Do you at this point in time as a board and we've gone through this before, and I don't know if I ever want to again want to close off public comment at this point in time? It will not be reopened at the next meeting. We will consider what staff provides us with new written comments. Or do you want to reopen it for public comment at the next meeting again? MR. PIERSALL: I propose we close it, and we go with what staff gets from the comment period and have staff's position at the next meeting and discuss it from there. MR. MINAN: I'd be inclined to reject that approach since there may be materials that are distributed to the Board that are worthy of continuing public comment. This is an extraordinarily important issue. I realize the benefit and the efficiency of closing it at this point, but I am concerned that there may be certain materials that are given to staff that people may oppose and object to, may not have an opportunity to	2 3 4 5 6 7 8 9 10 11 12 13 14 15 16 17 18 19 20	 period, the public hearing. MR. RICHARDS: I think in this case you're dealing with a policy question rather than a legal one. I think that Laurie is correct in saying that there has been adequate notice. You are providing an opportunity for people to review the staff report and provide written comments. So I think that in terms of due process, we can defend the actions that you have taken by providing this opportunity for written comment, by providing further opportunity for written comments, and you do not need to provide further opportunities for comment to satisfy the requirements of due process. Whether you feel that you need to provide further opportunities to satisfy public concerns, it becomes a different issue. MS. KELLER: I understand what you're saying. I mean, I can vote right now on the whole issue, so I think I'll just go with Laurie. I'm a little bit curious why we extended the public comment period, if you can shed some light on that maybe.
2 3 4 5 6 7 8 9 10 11 12 13 14 14 15 16 17 18 19 20 21	get direction on where you want to go now for our next meeting when we will have further written comments coming back. Do you at this point in time as a board and we've gone through this before, and I don't know if I ever want to again want to close off public comment at this point in time? It will not be reopened at the next meeting. We will consider what staff provides us with new written comments. Or do you want to reopen it for public comment at the next meeting again? MR_PIERSALL: I propose we close it, and we go with what staff gets from the comment period and have staff's position at the next meeting and discuss it from there. MR_MINAN: I'd be inclined to reject that approach since there may be materials that are distributed to the Board that are worthy of continuing public comment. This is an extraordinarily important issue. I realize the benefit and the efficiency of closing it at this point, but I am concerned that there may be certain materials that are given to staff that people may oppose and object to, may not have an opportunity to find out about those materials, and then we're, I think, in	2 3 4 5 6 7 8 9 10 11 12 13 14 15 16 17 18 19 20 21	 period, the public hearing. MR. RICHARDS: I think in this case you're dealing with a policy question rather than a legal one. I think that Laurie is correct in saying that there has been adequate notice. You are providing an opportunity for people to review the staff report and provide written comments. So I think that in terms of due process, we can defend the actions that you have taken by providing this opportunity for public comment, by providing further opportunity for written comments, and you do not need to provide further opportunities for comment to satisfy the requirements of due process. Whether you feel that you need to provide further opportunities to satisfy public concerns, it becomes a different issue. MS. KELLER: I understand what you're saying. I mean, I can vote right now on the whole issue, so I think I'll just go with Laurie. I'm a little bit curious why we extended the public comment period, if you can shed some light on that maybe. CHAIRMAN BAGLIN: I can check very easily.
2 3 4 5 6 7 8 9 9 10 11 12 13 14 15 16 17 18 19 20 21 22	get direction on where you want to go now for our next meeting when we will have further written comments coming back. Do you at this point in time as a board and we've gone through this before, and I don't know if I ever want to again want to close off public comment at this point in time? It will not be reopened at the next meeting. We will consider what staff provides us with new written comments. Or do you want to reopen it for public comment at the next meeting again? MR. PIERSALL: I propose we close it, and we go with what staff gets from the comment period and have staff's position at the next meeting and discuss it from there. MR. MINAN: I'd be inclined to reject that approach since there may be materials that are distributed to the Board that are worthy of continuing public comment. This is an extraordinarily important issue. I realize the benefit and the efficiency of closing it at this point, but I am concerned that there may be certain materials that are given to staff that people may oppose and object to, may not have an opportunity to	2 3 4 5 6 7 8 9 10 11 12 13 14 15 16 17 18 19 20 21 22	 period, the public hearing. MR. RICHARDS: I think in this case you're dealing with a policy question rather than a legal one. I think that Laurie is correct in saying that there has been adequate notice. You are providing an opportunity for people to review the staff report and provide written comments. So I think that in terms of due process, we can defend the actions that you have taken by providing this opportunity for public comment, by providing further opportunity for written comments, and you do not need to provide further opportunities for comment to satisfy the requirements of due process. Whether you feel that you need to provide further opportunities to satisfy public concerns, it becomes a different issue. MS. KELLER: I understand what you're saying. I mean, I can vote right now on the whole issue, so I think I'll just go with Laurie. I'm a little bit curious why we extended the public comment period, if you can shed some light on that maybe. CHAIRMAN BAGLIN: I can check very easily.

Page 97 - Page 100



STATE OF CALIFORNIA REGIONAL WATER QUALITY CONTROL BOARD SAN DIEGO REGION



Wednesday, October 11, 2000 9:00 a.m.

Metropolitan Wastewater Dept. Auditorium 9192 Topaz Way San Diego, California

The Regional Board requests that all lengthy comments be submitted in writing in advance of the meeting date. To ensure that the Regional Board has the opportunity to fully study and consider written material, it should be received in the Regional Board's office <u>no later than 5:00 P.M. on</u> <u>Wednesday, September 27, 2000</u>. If the submitted written material is more than 5 pages or contains foldouts, maps, etc., <u>20 copies</u> must be submitted for distribution to the Regional Board members and staff. <u>Written material submitted after 5:00 P.M. on Wednesday, October 4, 2000</u> will not be provided to the Regional Board members.

Pursuant to Title 23, California Code of Regulations, Section 648.2, the Regional Board may refuse to admit written testimony into evidence unless the proponent can demonstrate why he or she was unable to submit the material on time or that compliance with the deadline would create a hardship. If any other party demonstrates prejudice resulting from admission of the written testimony, the Regional Board may refuse to admit it.

Except for items designated as time certain, there are no set times for agenda items. Items may be taken out of order at the discretion of the Chairman.

- 1. Roll Call and Introductions
- 2. PUBLIC FORUM: Any person may address the Regional Board at this time regarding any matter within the jurisdiction of the Board which is <u>not</u> on the agenda. Presentations will be limited to five minutes. Submission of information in writing is encouraged.
- 3. Minutes of Board Meeting of September 13, 2000
- 4. Chairman's, Board Members', State Board liaison's and Executive Officer's Reports: These items are for Board discussion only. No public testimony will be allowed, and the Board will take no formal action.

consent calendar item or a request for a public hearing, then the item(s) will be removed from the consent calendar and considered after all other agenda items have been completed)

- 5. NPDES Permit Issuance, Wesselink and Son Dairy, Riverside County (Tentative Order No. 2000-206, NPDES No. CA0109321) (John Phillips).
- 6. Waste Discharge Requirements: City of San Diego South Bay Water Reclamation Facility, San Diego County (Tentative Order No. 2000-203) (Dat Quach).

Remainder of the agenda (Non-Consent Items):

7. Adoption of an Order Concerning Administrative Assessment of Civil Liability against the City of San Diego for Sanitary Sewer Overflows. The Board will act on testimony received during the June 14, 2000 hearing and the discussion of Supplemental Environmental Projects during the August 30, 2000 meeting. The Board will consider adoption of an order addressing assessment and suspension of monetary penalties in consideration of Supplemental Environmental Projects (Tentative Order No. 2000-103) (Rebecca Stewart).

- 8. NPDES Permit Renewals (Todd Stanley):
 - a. South Bay Boatyard, Discharge to San Diego Bay (Tentative Order No. 2000-213, NPDES No. CA0109126), San Diego County.
 - b. Driscoll Custom Boats, Discharge to San Diego Bay (Tentative Order No. 2000-207, NPDES No. CA0109061), San Diego County.
 - c. Driscoll's West, Discharge to San Diego Bay (Tentative Order No. 2000-208, NPDES No. CA0109070), San Diego County.
 - d. Koehler Kraft, Discharge to San Diego Bay (Tentative Order No. 2000-210, NPDES No. CA0109096), San Diego County.
 - e. Nielsen-Beaumont Marine, Discharge to San Diego Bay (Tentative Order No. 2000-211, NPDES No. CA0109100), San Diego County.
 - f. Knight and Carver Yachtcenter, Discharge to San Diego Bay (Tentative Order No. 2000-209, NPDES No. CA0109088), San Diego County.

- g. Shelter Island Boatyard, Discharge to San Diego Bay (Tentative Order No. 2000-212, NPDES No. CA0109118), San Diego County.
- h. Oceanside Marine Center, Inc., Discharge to Oceanside Harbor (Tentative Order No. 2000-215, NPDES No. CA0109304), San Diego County.
- i. Driscoll Mission Bay, Discharge to Mission Bay (Tentative Order No. 2000-214, NPDES No. CA0109291), San Diego County.
- j. Dana Point Shipyard, Discharge to Dana Point Harbor (Tentative Order No. 2000-216, NPDES No. CA0109312), Orange County.
- 9. San Diego Bay Sediment Cleanup Levels. The Board will consider adoption of resolutions establishing Bay-bottom sediment cleanup levels for the following shipyards:
 - a. National Steel & Ship Building Company (NASSCO) (Tentative Resolution No. 2000-122) (Vicente Rodriguez).
 - b. Southwest Marine (Tentative Resolution No. 2000-123) (Vicente Rodriguez).
- 10. Status Report on the United States Navy Programs for Environmental Protection (John Robertus).
- 11. Report on Total Maximum Daily Load (TMDL) Programs in California. Dave Smith of the United States Environmental Protection Agency will provide his agency's perspective on TMDL development and implementation (David Barker).
- 12. Status Report on Tentative Order No. 2001-01, Waste Discharge Requirements for Discharges of Urban Runoff From the Municipal Separate Storm Sewer Systems (MS4s) Draining the Watershed of the County of San Diego, the Incorporated Cities of San Diego County and the San Diego Unified Port District (NPDES Permit No. CA0108758) (Deborah Jayne).
- 13. *Executive Session* Consideration of Initiation of Litigation. The Regional Board may meet in closed session to consider initiating criminal prosecution against persons who are alleged to have violated the Porter-Cologne Water Quality Control or the federal Clean Water Act.
- 14. *Executive Session* Discussion of Pending Litigation. The Regional Board may meet in closed session to discuss pending litigation.
- Executive Session Discussion of Ongoing Litigation.
 The Regional Board may meet in closed session to discuss ongoing litigation for the following case: Non-compliance with Cease and Desist Order No. 96-52, Referral of International Boundary and Water Commission to the Attorney General by Order No. 99-61.
- 16. *Executive Session* Personnel. The Regional Board may meet in closed session to consider personnel matters involving exempt employees [Authorized under Government Code Section 11126(a)].

17. Arrangements for Next Meeting and Adjournment.

Wednesday, November 8, 2000 - 9:00 a.m.

City of Encinitas Council Chambers 505 South Vulcan Encinitas, California

Notifications

A. On July 27, 2000, the Executive Officer issued Complaint No. 2000-166 to the City of Oceanside for violations of effluent limits contained in NPDES Order No. 2000-11. The violations meet the criteria of Water Code Section 13385 and are therefore "serious violations." Complaint No. 2000-166 proposed a mandatory minimum penalty of \$3000. On August 28, 2000, the City of Oceanside submitted a check for \$3000 in settlement of Complaint No. 2000-166 (Todd Stanley).

B. On July 27,2000, the Executive Officer issued Complaint No. 2000-167 to the City of Escondido for violations of effluent limits contained in NPDES Order No. 99-72. The violations meet the criteria of Water Code Section 13385 and are therefore "serious violations." Complaint No. 2000-167 proposed a mandatory minimum penalty of \$3000. On August 15, 2000, the City of Escondido submitted a check for \$3000 in settlement of Complaint No. 2000-167 (Chiara Clemente).

C. Pending 401 Water Quality Certification Applications (Stacey Baczkowski).

The State Water Resources Control Board revised State regulations for the 401 Water Quality Certification Program; these revisions went into effect on June 24, 2000. The revised regulations [23 CCR § 3830-3869] may be found at:

http://www.swrcb.ca.gov/water laws/index.html or http://www.calregs.com/.

Section 3858 (a) states "The executive director or the executive officer with whom an application for certification is filed shall provide public notice of an application at least twenty-one (21) days before taking certification action on the application, unless the public notice requirement has been adequately satisfied by the applicant or federal agency. If the applicant or federal agency provides public notice, it shall be in a manner and to an extent fully equivalent to that normally provided by the certifying agency. If an emergency requires that certification be issued in less than 21 days, public notice shall be provided as much in advance of issuance as possible, but no later than simultaneously with issuance of certification."

Public notice of pending 401 Water Quality Certification applications within the San Diego Region is available on the Regional Board's web site at:

http://www.swrcb.ca.gov/rwqcb9/Programs/401_Certification/401_certification.html,

or by calling Paul Lemons at 858-467-3728 with questions about a specific project.

D. Public notification of Regional Board staff concurrence with the Corrective Action Plan (CAP) for a leaking underground fuel tank site (Site 21580) at Marine Corps Base Camp Pendleton, California (Jody Mae Ebsen).

On April 13, 2000 the RWQCB received a revised (CAP) proposing corrective actions at the leaking underground fuel tank Site 21580. Actions include excavation of fuel-contaminated soils and regular groundwater monitoring. The case files, site investigation reports, and the CAP are available for public review at the RWQCB office. The inclusion of this public notice as part of the RWQCB agenda fulfills the agency's obligation for public notification of the CAP document referenced above, pursuant to California Code of Regulations (CCR), Title 23, Division 3, Chapter 16, Article 11, Section 2728(a).

E. Public notification of Regional Board staff concurrence with Corrective Action Plan (CAP) for a leaking underground fuel tank site (Site 2459) at Marine Corps Base Camp Pendleton, California (Jody Mae Ebsen).

On March 22, 2000 the RWQCB received a revised (CAP) proposing corrective actions at leaking underground fuel tank Site 2459. Actions include implementation of biosparging and bioventing systems to enhance in-situ biodegradation of residual groundwater pollutants. The case files, site investigation reports, and the CAP are available for public review at the RWQCB office. The inclusion of this public notice as part of the RWQCB agenda fulfills the agency's obligation for public notification of the CAP document referenced above, pursuant to California Code of Regulations (CCR), Title 23, Division 3, Chapter 16, Article 11, Section 2728(a).

· "我们,我不能是你们的你?""你们,我不能能帮助你的你?""我们就是你们的你?""你不能能说。""你不能能说。""你们,你们就能能

n an an an an an an an tard an de stanger an an an

n de la seconda companya de la seconda d

EHC 002447

Agenda Notice for October 11, 2000

NOTES:

A. <u>GENERAL STATEMENT</u>

The primary duty of the Regional Board is to protect the quality of the waters within the region for all beneficial uses. This duty is implemented by formulation and adopting water quality plans for specific ground or surface water basins and by prescribing and enforcing requirements on all domestic and industrial waste discharges. Responsibilities and procedures of the Regional Water Quality Control Board come from the State's Porter-Cologne Water Quality Act and the Nation's Clean Water Act.

The purpose of the meeting is for the Board to obtain testimony and information from concerned and affected parties and make decisions after considering the recommendations made by the Executive Officer.

B. CONSENT CALENDAR

All the items appearing under the heading "Consent Calendar" will be acted upon by the Board by one motion without discussion, provided that any Board member or other person may request that any item be considered separately and it will then be taken up at a time as determined by the Chairman.

Any person may request a hearing on an item on the Consent Calendar. If a hearing is requested, the item will be withdrawn and the hearing will be held at the end of the regular agenda.

C. <u>HEARING PROCEDURES</u>

Hearings before the San Diego Regional Board are not conducted pursuant to Chapter 5 of the California Administrative Procedure Act, commencing with Section 11500 of the Government Code. Regulations governing the procedures of the regional boards are codified in Chapter 1.5, commencing with Section 647, of the State Water Resources Control Board regulations in Division 3 of Title 23 of the California Code of Regulations.

Testimony and comments presented at hearings need not conform to the technical rules of evidence provided that the testimony and comments are reasonably relevant to the issues before the Board. Testimony or comments that are not reasonably relevant, or that are repetitious, will be excluded. Cross examination may be allowed by the Chairman as necessary for the Board to evaluate the credibility of factual evidence or the opinions of experts.

The Chairman will allocate time for each party to present testimony and comments, to question other parties if appropriate; the Chairman may allocate additional time for rebuttal or for a closing statement; time may be limited due to the number of persons wishing to speak on an item, or the number of items on the Board's agenda, or for other reasons.

Page 6

Unless modified by the Chairman, presentations will be made in the following order (the Chairman may allow questions regarding each persons testimony or comments after that person has finished speaking; Board Members, counsel, and staff may ask questions at any time):

- 1) Regional Board Staff
- 2) Discharger
- 3) Other Interested Persons
- 4) Closing Statements or Rebuttal by Discharger and Other Interested Persons
- 5) Recommendation for Action by Regional Board Staff

Note: If a hearing is requested on an item withdrawn from the consent calendar, the party requesting the hearing will testify first and the Regional Board staff will testify last.

All parties providing direct testimony are requested to remain for the entire hearing to be available for questioning.

The hearing will be closed after the staff recommendation; the Board may deliberate and act immediately following the hearing, or at some other time.

D. CONTRIBUTIONS TO REGIONAL BOARD MEMBERS

Persons applying for or actively supporting or opposing waste discharge requirements or other Regional Board orders must comply with legal requirements if they or their agents have contributed or proposed to contribute \$250 or more to the campaign of a Regional Board member for elected office. Contact the Regional Board for details if you fall into this category.

E. <u>PROCEDURAL INFORMATION</u>

The Regional Board may meet in closed session to deliberate on a decision to be reached based upon evidence introduced in an adjudicatory hearing [Authority: Government Code 11126(d)]; or to consider the appointment, employment or dismissal of a public employee to hear complaints or charges brought against a public employee [Authority: Government Code Section 11126(a)].

The Regional Board may break for lunch at approximately noon at the discretion of the Chairman. During the lunch break Regional Board members may have lunch together. Regional Board business will not be discussed.

Agenda items are subject to postponement. A listing of postponed items will be posted in the meeting room. You may contact the designated staff contact person in advance of the meeting day for information on the status of any agenda item.

F. AVAILABILITY OF EXECUTIVE OFFICER'S REPORT AND AGENDA MATERIAL

A copy of the written Executive Officer's Report can be obtained by contacting the staff office. A limited number of copies are available at the Regional Board meeting. Agenda Notice for October 11, 2000

EHC 002450

Details concerning other agenda items are available for public reference during normal working hours at the Regional Board's office. The appropriate staff contact person, indicated with the specific agenda item, can answer questions and provide additional information. For additional information about the Board, please see the attached sheet.

G. <u>PETITION OF REGIONAL BOARD ACTION</u>

Any person affected adversely by a decision of the California Regional Water Quality Control Board, San Diego Region (Regional Board) may petition the State Water Resources Control Board (State Board) to review the decision. The petition <u>must</u> be received by the State Board within 30 days of the Regional Board's meeting at which the adverse action was taken. Copies of the law and regulations applicable to filing petitions will be provided upon request.

NOTE: If the State Board accepts a petition for review, the Regional Board will be required to file the record in the matter with the State Board. The costs of preparing and filing the record are the responsibility of the person(s) submitting the petition. The Regional Board will contact the person(s) submitting a petition and inform them of the payment process and any amounts due.

H. <u>HEARING RECORD</u>

Material presented to the Board as part of testimony (e.g. photographs, slides, charts, diagrams etc.) that is to be made part of the record must be left with the Board. Photographs or slides of large exhibits are acceptable.

All Board files, exhibits, and agenda material pertaining to items on this agenda are hereby made a part of the record.

ACCESSIBILITY

I.

The facility is accessible to people with disabilities. Individuals who require special accommodations are requested to contact Ms. Lori Costa at (858) 467-2357 at least 5 working days prior to the meeting. TTY users may contact the California Relay Service at 1-800-735-2929 or voice line at 1-800-735-2922.

k rektor sense Monesian en karren er sensen en er er er er etter etter en ergen en erenenen. Kakien er en ever egeneren en etter er en biskerer erenistisk med en en er er er er er er er en en er er en en Erenensk karretisk erkerer i senser er er er er er er er er

e generale de la contra de la conserva de la conserva de la conserva da la conserva da la conserva da la conser Bererese de la preserva da conserva da la conserva da las filmadas da la conserva da la conserva da la conserva Bereferio de la conserva da conserva da preserva da las conservas da la conserva da la conserva da la conserva Agenda Notice for October 11, 2000

DIRECTIONS TO REGIONAL BOARD MEETING

Metropolitan Wastewater Department City of San Diego Auditorium 9192 Topaz Way San Diego

Take I-15 to Clairemont Mesa Blvd. Go west on Clairemont Mesa Blvd. one mile to Complex Street - turn right. Complex Street curves to the left and turns into Topaz Way. The MWD building and main parking lot are on the right but if you continue about a half a block (just before Kearny Villa Road), there is another parking lot on the left.

Page 9

CALIFORNIA REGIONAL WATER QUALITY CONTROL BOARD SAN DIEGO REGION

9771 Clairemont Mesa Boulevard, Suite A San Diego, California 92124-1324

Information: (858) 467-2952 CALNET: (8) 734-2952

BOARD MEMBERS	<u>CITY OF RESIDENCE</u>	APPOINTMENT CATEGORY
Wayne Baglin - Chair	Laguna Beach	Municipal Government
Thomas B. Day - Vice Chair	San Diego	Undesignated Public
Frank Piersall	San Diego	Industrial Water Users
Laurie Black	San Diego	Water Quality
John Minan	San Diego	Water Quality
Janet Keller	Laguna Beach	Recreation/Wildlife
Vacant		Water Supply
Vacant.		County Government
Vacant		Irrigated Agriculture

Executive Staff

John H. Robertus, *Executive Officer* Arthur L. Coe, *Assistant Executive Officer* Lori Costa, *Executive Assistant*

<u>State Board Staff Counsel</u> John Richards

<u>State Board Member Liaison</u> Pete Silva

WATERSHED BRANCH ichael McCann, *Supervising Engineer*

Watershed Protection Northern Region

Robert Morris, Sr. Water Resource Control Engineer Rosalind Dimenstein, Associate WRC Engineer Stacey Baczkowski, Environmental Specialist III David Gibson, Environmental Specialist III Elizabeth Lair, Environmental Specialist II Christopher Means, Environmental Specialist I

Watershed Protection Southern Region

Mark Alpert, Senior Engineering Geologist Kristin Schwall, Assoc. Water Resource Control Engr Dat Quach, Associate Water Resource Control Engr Cynthia Gorham-Test, Environmental Specialist III Phil Hammer, Environmental Specialist III Jane Ledford, Environmental Specialist II

Compliance Assurance

Frank Melbourn, *Assoc Water Resource Control Engr* Rebecca Stewart, *Sanitary Engineering Associate*

Publicly Owned Treatment Works Compliance Brian Kelly, Senior WRC Engineer

Todd Stanley, *Water Resource Control Engineer* Thiara Clemente, *Environmental Specialist II*

ictor Vasquez, *Water Resource Control Engineer* Mona Dougherty, *Water Resource Control Engineer* Robert Baker, *Retired Annuitant*

Industrial Compliance

John Phillips, Senior WRC Engineer Paul Richter, Associate Water Resource Control Engr Hashim Navrozali, Water Resource Control Engineer Dan Phares, Water Resource Control Engineer Whitney Ghoram, Sanitary Engineering Associate Gloria Fulton, Sanitary Engineering Associate Don Perrin, Retired Annuitant

Marine Waters

Peter Michael, Environmental Specialist IV

Inland Surface Waters Greig Peters, Environmental Specialist IV

Watershed Management Coordinator Bruce Posthumus, Senior WRC Engineer

WATER RESOURCE PROTECTION BRANCH David Barker, Supervising Engineer

Land Discharge Unit

John Odermatt, Senior Engineering Geologist Carol Tamaki, Assoc. Water Resource Control Engr Brian McDaniel, Associate Engineering Geologist Craig Carlisle, Associate Engineering Geologist Amy Fortin, Engineering Geologist

Site Mitigation & Cleanup Unit

John Anderson, Senior Engineering Geologist Charles Cheng, Associate Engineering Geologist Vacancy, Associate Engineering Geologist Laurie Walsh, Water Resource Control Engineer Peter Peuron, Environmental Specialist III

Tank Site Mitigation & Cleanup Unit

Julie Chan, Senior Engineering Geologist Corey Walsh, Associate Engineering Geologist Sue Pease, Environmental Specialist III Jody Ebsen, Engineering Geologist Kelly Dorsery, Engineering Geologist

a de la companya de l Novembra de la companya de la company Novembra de la companya de la company

a poste a porto e porto stanon e care e care e care e 19 - martere e stance a care a suger se e care

Received and the second second second

Water Quality Standards Unit

-2-

Deborah Jayne, Supv. Environmental Specialist IV Linda Pardy, Environmental Specialist III Alan Monji, Environmental Specialist III Lisa Brown, Environmental Specialist III Lesley Dobalian, Environmental Specialist II Tom Alo, Water Resource Control Engineer Kyle Olewnik, Water Resource Control Engineer

International Border Activities Vicente Rodriguez, Water Resource Control Engineer

Information Systems Management Bob Rossi, *Staff Information Systems Analyst*

<u>Business Support Services Unit</u> Vacant, *Regional Administrative Officer*

Information Management Rina Dalyot, *Information Systems Technician* Michael Gallina, Office Assistant

Administrative Support Services Diane Welch, *Staff Services Analyst* Vacancy, *Staff Services Analyst* Denise Smith, *Office Technician* Equilla Harris, *Office Technician*

ta a Aline a chairte a chuirean a chuirean a an chuirean c

관심은 것은 실려가 있는 것이 있는 것이다. 한 44일 10년 4일 - 1944년 1월 1949년 1월 1949년

er en fætte bester for en 1955 – Jætte Konger, som en en en en en 1955 – Elser og en er en en en en en en en en 1956 – Jætte og etter og en en en en en en en en en 1956 – Jætte og etter og en en en en en en en en 1956 – Dætte og etter og en en en en en en en en en

[189] Bawin Andreas Antonio, Antonio Science, and antonio Charteric Actions, and an antonio generative interactive Antonio and antonio antonio interactive Antonio antonio antonio antonio Charterica antonio antonio antonio antonio antonio antonio antonio antonio.

Revised 9/22/00

EHC 002453

Image: Second Control (Second Control) Image: Second Control (Second Control) Image: Second Control (Second Control) Second Control (Second Control) Image: Second Control (Second Control) Second Control (Second Control) Image: Second Control (Second Control) Second Control (Second Control) Image: Second Control (Second Control) Second Control (Second Control) Image: Second Control (Second Control) Second Control (Second Control) Image: Second Control (Second Control) Second Control (Second Control) Image: Second Control (Second Control) Second Control (Second Control) Image: Second Control (Second Control) Second Control (Second Control) Image: Second Control (Second Control) Second Control (Second Control) Image: Second Control (Second Control) Second Control (Second Control) Image: Second Control (Second Control) Second Control (Second Control) Image: Second Control (Second Control) Second Control (Second Control) Image: Second Control (Second Control) Second Control (Second Control) Image: Second Control (Second Control) Second Control (Second Control) Image: Second Control (Second Control) Second Control (Second Control) Image: Second Control (Second Control) Second Control (Second Control) <th>33</th> <th>Coi</th> <th>ndense</th> <th></th>	33	Coi	ndense	
1 INDEX 2 PROME AND CONCERNENT ENVIRON 3 Provinge File Restmannent 4 Provinge File Restmannent 5 Michael Chee 6 Michael Chee 7 Chris Harnont L. 8 Shaun Halvax 9 Lucinda Jacobs 10 Trop 3 11 Trop 3 12 Trop 3 13 Provinge File Restmannent 14 Trop 3 15 Trop 3 16 Trop 4 17 Trop 4 18 Provinge File Restmannent 19 Trop 5 11 Nicole Caproctz 11 Marco Conzultz 11 Marco Conzultz 11 Marco Conzultz 11 Marco Conzultz 12 SAN DIEGO, CALIFURMA, WEDNESDAY, OCTOBER 11, 260 13 Marco Conzultz 14 San Diego Rest March Sub And 15 Marco Conzultz 16 Marco Conzultz 17 Marco Conzultz		STATE OF CALIFORNIA		
1 PACE 2 SPTARTR PACE 3 PERCEPTION INTO ALL DESCRIPTION OF			1.	I N D E X
1 3 SELACER PAGE 1 3 SELACER PAGE 1 4 Vicente Rodriguez,, 5 6 4 Vicente Rodriguez,, 5 6 5 Michael Chee,, 32 7 1 Marcial Context, 48 8 5 Statu Halvax,, 49 5 Statu Halvax,, 58 1 Devict Mathematic Halvax,, 58 1 Marco Conzelez,, 77 1 Marco Gonzalez,, 77 2 Marco Gonzalez,, 77 2 Marco Gonzalez,, 77 3 Marco Gonzalez,, 77 3 Marco Gonzalez,, 77 3 Marco Gonzalez,, 77 3 Marco Gonzalez,, 77 4 San Diego Bay Science Cheang Lev			2	
s Vicente Rodriguez 5 s Distribution Rodriguez 32 s Distribution Rodriguez 49 s Distribution Rodriguez 51 s Distribution Rodriguez 53 s Distribution Rodribution Rodribution Rodribution Rodriguez <t< th=""><th></th><th>BOARD SAN DIEGO REGION</th><th>3</th><th>SPEAKER PAGE</th></t<>		BOARD SAN DIEGO REGION	3	SPEAKER PAGE
2 6 Michael Chec. 32 3 1 48 4 8 Shaun Halvax 49 5 1 48 11 1 1 1 12 1 1 1 13 1 1 1 14 1 1 1 15 1 1 1 16 1 1 1 1 17 1 1 1 1 1 18 1 1 1 1 1 19 1 1 1 1 1 1 10 1 <	4	and the second se	4	
2 6 Michael Chec. 32 3 1 48 4 8 Shaun Halvax 49 5 1 48 11 1 1 1 12 1 1 1 13 1 1 1 14 1 1 1 15 1 1 1 16 1 1 1 1 17 1 1 1 1 1 18 1 1 1 1 1 19 1 1 1 1 1 1 10 1 <	5		5	Vicente Rodriguez
9 Descretation in the intervention interventinterenvententerenventing intervention intervention interv	6		6	
 Balann Halvax	7		7	
 June 2012 State and the second second	8		1 '	
10 David Mulliken 53 11 Nicole Captez 58 12 TERM 9 13 In Nicole Captez 58 13 TERM 9 13 Jim Peugh 68 14 TERM 9 14 Amanda Cross 73 15 Mairo Gonzalez 77 15 16 TERM 9 16 Marco Gonzalez 77 17 Laura Hunter 80 19 20 17 Testerse Marca Elementary Bedgenet Cipenal Jong Lang 21 20 21 20 18 Testerse Marca Elementary Bedgenet Cipenal Jong Lang 21 22 20 21 19 Testerse Marca Elementary Bedgenet Cipenal Jong Lang 21 22 22 23 20 Testerse Marca Elementary Bedgenet Cipenal Jong Lang 22 23 24 24 21 Testerse Marca Elementary Bedgenet Cipenal Jong Lang 23 24 24 24 22 Testerse Marca Elementary Bedgenet Cipenal Jong Lang 23 24 25 24 23 Stan Diego Dage Calieneis 212/e131 <td< th=""><th>9</th><th>9192 Topaz Way</th><th>Ĭ</th><th></th></td<>	9	9192 Topaz Way	Ĭ	
11 PUBLIC REATING 11 PUBLIC REATING 11 PUBLIC REATING 12 TTEN 9 13 IM Pough 14 TTEN 9 15 Mario Torero 16 Marco Gonzalez 17 Laura Hunter 20 TTEN 9 21 Exclosed scott + abap addiment Cleanup Levelat 22 Exclosed scott + abap addiment Cleanup Levelat 23 Exclosed scott + abap addiment Cleanup Levelat 24 Exclosed scott + abap addiment Cleanup Levelat 25 TTEN 9 26 San Diego CALPORNA 27 Exclosed scott + abap addised (sale A 3 San Diego CALPORNA 24 San Diego CALPORNA 25 Page 2 26 CHARMAN BAGLIN: We will then proceed with Item 9, 3 San Diego CALPORNA 26 San Diego CALPORNA 27 Mark Balary (Sale A 3 ITEM 9 3 San Diego CALPORNA 3 San Diego CALPORNA 3 San Diego CALPORNA	10			
13 PULLE REMARKED 14 TTRE 9 15 TTRE 9 16 TTRE 9 17 (Reporter's Traceoript of Proceedings) 18 If Mariada Cross	11			
1 TTME 9 1 SAN DIFGO, CALIFORNIA; WEDNESDAY, OCTOBER 11, 2000 2 TTME 9 1 SAN DIFGO, CALIFORNIA; WEDNESDAY, OCTOBER 11, 2000 2 SAN DIFGO, CALIFORNIA; WEDNESDAY, OCTOBER 11, 2000 3 SAN DIFGO, SALPORNIA 4 SAN DIFGO, CALIFORNIA; WEDNESDAY, OCTOBER 11, 2000 <th>12</th> <th></th> <th></th> <th></th>	12			
13 14 Amanda Cross	13	PUBLIC HEARING		
15 Hario Torcro	14	ITEM 9	13	-
17 (Reporter's Teasellut of Proceedings) 18 16 Marco Gonzalez	15		14	
19 17 Laura Hunter 80 19 18 19 20 18 19 21 TTH 9: gan 01-np: may fieldnet: Cleating levels: not 20: 2010; 2010 20 21 State of CALFORNIA 22 22 1 State of CALFORNIA 22 23 5 San Diego, CALFORNIA; WEDNESDAY, OCTOBER 11, 2000 23 24 25 23 24 25 1 State of CALFORNIA; WEDNESDAY, OCTOBER 11, 2000 2 3 San Diego, CALFORNIA; WEDNESDAY, OCTOBER 11, 2000 2 3 San Diego, CALFORNIA; WEDNESDAY, OCTOBER 11, 2000 2 4 5 CHAIRMAN BAGLIN: We will then proceed with liem 9, 5 San Diego Bay Sediment Cleanup Levels. Mr. Robertus? 7 MR. ROBERTUS: Mr. Chair, this item was last before 8 the Board for decision on the 10 th of March of 1999 when 9 10 APPEALANCES 10 in two shipyards located in San Diego Bay, for NASSCO and 11 11 State March, Chairma - Monored Content on the 10 the off decision on the 10 the off anything new that might be 10 provided a briefing on our activities at our board meeting 10 in two shipyards located in san Diego Bay, for NASSCO and 11 12	16		15	
19 18 20 19 21 TTP 91 Ban Diego Bay Bedimest (Leanup Levolat) 23 1 24 22 25 1 26 1 27 1 28 1 29 1 20 22 21 22 22 24 23 24 24 25 26 27 27 REGONAL WATER QUALTY CONTROL BOARD 28 3 3 SAN DIEGO, CALFORNIA; WEDNESDAY, OCTOBER 11, 2000 29 2 3 SAN DIEGO, CALFORNIA; WEDNESDAY, OCTOBER 11, 2000 29 3 41 SAN DIEGO, CALFORNIA; WEDNESDAY, OCTOBER 11, 2000 29 20 3 TTEM 9 42 2 43 TEM9 5 CHAIRMAN BAGLIN: We will then proceed with Item 9, 6 5 CHAIRMAN BAGLIN: We will then proceed with Item 9, 6 5 CANEXT: (6):734-2952 5 CHAIRMAN BAGLIN: We wil	17	(Reporter's Transcript of Proceedings)	16	Marco Gonzalez
1 19 21 TEER 91 gen Olego Bay Sediment Cleamsp Levels 1 22 Rectional Steel x antip Building Company (MABOU) 23 Endective Meridian R. Science (Mabou Clear) 24 22 25 Rectore (Mabou Clear) 26 Save (Mabou Clear) 27 Endective Meridian R. Science (Mabou Clear) 28 Statu of CALFORNIA 29 Rectore (Mabou Clear) 20 Save (Mabou Clear) 29 Statu of CALFORNIA 4 Save (Mabou Clear) 5 9717 Clairement Meas Boulevard, Suite A 6 San Diego, California \$2124-131 7 Idematic (88) 467-252 8 CLINETS (6) 734-2952 9 APREARANCES 10 APREARANCES 11 AMAR (Mabou Clear) 12 SARD MERGERS: WANNE (MACIN, Char (Tar Maniple Commend) 13 AMAR (Mabou Clear) 14 Section on the Ole of Mark of 1999 when 15 Mark (Mabou Clear) 16 MAR (Mabou Clear) 17 Mareal (Mabou Clear)	18		17	Laura Hunter
21 TTEN 9: gan tilege may indicent trianapt isotopic; 20 21 The isotopic may indicent trianapt isotopic; 21 23 Isotopic may indicent trianapt isotopic; 21 24 Isotopic may indicent trianapt isotopic; 22 25 Isotopic may indicent trianapt isotopic; 21 26 Isotopic may indicent trianapt isotopic; 22 26 Isotopic may indicent trianapt isotopic; 22 27 Isotopic may indicent trianapt isotopic; 23 28 Isotopic may isotopic; 24 29 Isotopic may isotopic; 24 20 Isotopic may isotopic; 24 21 Isotopic may isotopic; 24 22 Isotopic may isotopic; 24 23 Isotopic may isotopic; 24 24 Isotopic may isotopic; 27 26 Isotopic may isotopic; 27 27 Isotopic may isotopic; 27 28 Isotopic may isotopic; 28 29 Isotopic may isotopic; 27 20 Isotopic may isotopic; 28 <	19		18	
21 TTEN 9: Eas Olarge, Ray Sediment: Cleasure Levels: 20 22 The State Departure Resolution 8: 2009-2029 21 23 E. Southwest Motile (Therative Resolution 8: 2009-2029 23 24 25 25 24 26 23 27 State OF CALIFORNIA 28 24 29 23 20 23 21 State OF CALIFORNIA 28 Page 4 3 SAN DIEGO REGION 3 SAN DIEGO REGION 4 5 5 CHAIRMAN BAGLIN: We will then proceed with Item 9, 6 San Diego, California 92124-1331 6 San Diego, California 92124-1331 7 Information (858) 467-2625 8 CALNETS (8) 734-2952 9 7 10 APEARANCES 10 APEARANCES 11 10 12 DARD MEMBERS: 13 Wart Wart Main 14 Lockie Black-X- ware Quality 15 JoneMACHAIN, Chairana- Underginad Public	20		19	
TITE 9: 2 in Diego bay Selfment Cleanup Levels: (MABCU) 1 Netload Section 1 (Section 1 (Sectin 1 (Sectin (Sectin 1 (Section 1 (Section 1 (Sectin 1 (Section 1			20	
1 Instructive Resolution W0. 2008-1221 22 2 Boultwest Nation (frenative Resolution 23 2 Statuse (transitive Resolution 23 2 Statuse (transitive Resolution 24 2 Statuse (transitive Resolution 23 2 Statuse (transitive Resolution 24 2 REGONAL WATE QUALIFY CONTROL BOARD 3 3 SAN DIEGO, CALIFORNIA; WEDNESDAY, OCTOBER 11, 2000 4 5 CHAIRMAN BAGLIN; We will then proceed with Item 9, 5 San Diego, California 92124-1331 6 6 San Diego, California 92124-1331 6 7 Information: (838) 467-2952 7 8 CALNETE (8) 734-2952 7 9 APPEARANCES 10 10 APPEARANCES 10 11 10 San Diego Bay Sediment Cleanup Levels. Mr. Robertus? 13 WARE RACIAL Chief Clair Amount of the San Diego Bay, for NASSCO and 13 Southwest Marine. 12 14 LAURE BLACK - Ward Quality 13 15 Intern San Diego Growmene 14 16<			21	
B2. 2009-123) 23 24 25 25 Page 4 26 25 27 SAN DIEGO, CALIFORNIA 28 BEGIONAL WATER QUALITY CONTROL BOARD 3 SAN DIEGO, CALIFORNIA; WEDNESDAY, OCTOBER 11, 2000 3 SAN DIEGO, CALIFORNIA; WEDNESDAY, OCTOBER 11, 2000 4 1 5 9771 Clairemont Meas Boulevard, Suite A 6 San Diego, California 92124-1331 7 Information: (858) 467-2952 8 CHAIRMAN BAGLIN: We will then proceed with Item 9, 9 San Diego, California 91234-1331 10 APPEARANCES 11 BOARD MEMBERS: WAYNE BACLIN, Chairman - Municipal Government 11 BOARD MEMBERS: WAYNE BACLIN, Chairman - Municipal Government 11 12 12 BOARD MEMBERS: WAYNE BACLIN, Chairman - Municipal Government 11 13 12 BOARD MEMBERS: WAYNE BACLIN, Chairman - Municipal Government 11 14 12 BOARD MEMBERS: 13 BOERTUS: Executive		(Tentative Resolution No. 2000-122)		
24 25 1 STATE OF CALFORNIA 2 REGIONAL WATER QUALITY CONTROL BOARD 3 SAN DIEGO, CALFORNIA; WEDNESDAY, OCTOBER 11, 2000 4 3 5 9771 Clairemont Mesa Boulevard, Suite A 6 San Diego, California 92124-1331 7 Iaformation: (858) 467-2952 8 CALNETS: (8) 734-2952 9 APPEARANCES 10 APPEARANCES 11 SouthWatter, Chairman - Undeignade Public 12 BOARD MEMBERS: WAYNE BACLIN, chairman - Undeignade Public 13 TIDAAS B. DAY, Vicer Chairman - Undeignade Public 14 Southwest Marrine. 15 INDAAS B. DAY, Vicer Chairman - Undeignade Public 16 TIDAAS B. DAY, Vicer Chairman - Undeignade Public 17 INDAAS B. DAY, Vicer Chairman - Undeignade Public 18 TIDAAS B. DAY, Vicer Chairman - Undeignade Public 19 Vicer South Wert Users 10 APPEARANCES 11 TIDAAS B. DAY, Vicer Chairman - Undeignade Public 19 Vicer Chairman - Undeignade Public 10 TIDAAS B.	20			
25 1 STATE OF CALIFORNIA 2 BEGRONAL WATER QUALITY CONTROL BOARD 3 SAN DIEGO, CALIFORNIA; WEDNESDAY, OCTOBER 11, 2000 4 3 5 9771 Chiremont Mesa Boulevard, Suite A 6 San Diego, California 92124-1331 7 Information: (858) 467-2952 8 CALNETS: (8) 734-2952 9 7 10 APPEARANCES 11 BOARD MEMBERS: 12 BOARD MEMBERS: 13 TIMMAS A. DAY, Vice Chairman - Manicipal Government 14 APPEARANCES 15 ITEM MARK MERSALL, Industrial Water Users 16 LAUZER ELACK - water Quality 17 INDIMAS A. DAY, Vice Chairman - Manicipal Government 18 DAVENE BAGUEN, Chairman - Manicipal Government 19 INDIMAS A. DAY, Vice Chairman - Manicipal Government 10 APPEARANCES 11 DAVENE BAGUEN, Chairman - Manicipal Government 12 BACKD MEMBERS 13 INDIMAS A DAY, Vice Chairman - Manicipal Government 14 LAUZER ELACK - water Quality 15 IND				
Page 2 Page 4 1 STATE OF CALIFORNIA 1 SAN DIEGO, CALIFORNIA; WEDNESDAY, OCTOBER 11, 2000 2 REGIONAL WATER QUALITY CONTROL BOARD 2 3 SAN DIEGO, CALIFORNIA; WEDNESDAY, OCTOBER 11, 2000 3 SAN DIEGO, CALIFORNIA 4 3 ITEM 9 4 3 ITEM 9 4 5 9771 Chiremont Mesa Boulevard, Suite A 5 CHAIRMAN BAGLIN: We will then proceed with Item 9, 6 San Diego, Chifornia 92124-1331 5 CHAIRMAN BAGLIN: We will then proceed with Item 9, 7 Information: (858) 467-2952 6 San Diego Bay Sectiment Cleanup Levels. Mr. Robertus? 8 CALNETE: (8) 734-2952 7 MR. ROBERTUS: Mr. Chair, this item was last before 9 the Board issued interim cleanup levels for the sediments 10 in two shipyards located in San Diego Bay, for NASSCO and 11 TOMMS BAGELRA: Water Quality 10 At that time, the Board instructed me to 14 LAURE BILAR: Network Quality 10 Southwest Marine. 15 JANCE KALK: Water Quality 10 At that time, the Board instructed me to 16 IL AURE BILAR: Nereation Wildiffe 14 germa				
1 STATE OF CALFORNA 2 IEGIONAL WATER QUALITY CONTROL BOARD 3 SAN DIEGO REGION 4 3 5 9771 Chiremont Mesa Boulevard, Suite A 6 San Diego, California 92124-1331 7 Information: (858) 467-2952 8 CALNETS: (8) 744-2952 9 APPEARANCES 10 APPEARANCES 11 SOURD MEMBERS: WAYNE BACIR, Chairman - Municipal Government 10 APPEARANCES 11 Sourth Water Quility 12 BOARD MEMBERS: WAYNE BACIR, Chairman - Municipal Government 13 TIOMAS B. J.D.Y, Vieo Chairman - Municipal Government 14 LAURIE BLACK - Water Quility 15 JOIN M.NON - Water Quility 16 12 16 FEARKY PRIME 17 EXECUTIVE STAFF: 19 MORE REGUIVE Officer 19 RICHARL - HoedErNWI Halffe 14 LAURIE BLACK - Water Quility 17 Information could be put together, and we 16 Executive Officer 14<			23	
2 REGIONL WATER QUALITY CONTROL BOARD 2 3 SAN DIEGO REGION 2 4 3 TEM 9 5 9771 Clairement Meaa Boulevard, Suite A 5 6 San Diego, California 92124-1331 5 7 Information: (858) 467-2952 6 8 CALNETS: (8) 734-2952 7 9 APPEARANCES 7 10 APPEARANCES 9 11 APPEARANCES 9 12 BOARD MEMBERS: 9 13 TIDMAS B. DAY, Vie Chairman - Multipal Government. 10 14 LAURIT KLLER. Necreation/Wildlife 11 15 JANET KELLER. Necreation/Wildlife 12 14 LAURIT MCREATE: 13 TIDMAS B. DAY, Vie Chairman - Multipal Government. 15 JANET KELLER. Necreation/Wildlife 12 At that time, the Board instructed me to 14 LAURIT MCREATE: 10 in two shipyards located in San Diego Bay, for NASSCO and 15 JANET KELLER. Necreation/Wildlife 12 At that time, the Board instructed me to 15 JOHN N. ROBERTUS: Executive Officer 13	1		age 2	Page 4
3 SAN DIEGO REGION 2 4 3 ITEM 9 5 9771 Clairemont Mesa Boulevard, Suits A 5 6 San Diego, California 92124-1331 5 7 Information: (858) 467-2952 6 8 CALNETS: (8) 734-2952 7 9 CALNETS: (8) 734-2952 7 9 the Board for decision on the 10th of March of 1999 when 10 APPEARANCES 9 11 BOARD MEMBERS: 9 WAYNE BAGLIK, Chairman - Municipal Government 11 13 THOMAS B. DAY, Vise Chairman - Municipal Government 12 14 LAURE BLACK, Water Quality 10 15 INMAT KELLER - Recreation/Wildlife 13 16 13 TIMEM S. Water Quality 15 MART KELLER - Recreation/Wildlife 14 16 15 time as that information could be put together, and we 17 EXECUTIVE STAFF: OUNSEL: 10 provided a briefing on our activities at our board meeting 10 OHYN M.KOHARDS 20 TATUR KOAR, Sonior Engineer and Ombudsman 18 TATURE KOAR, Sonior Engi	2	REGIONAL WATER QUALITY CONTROL BOARD	1	SAN DIEGO, CALIFORNIA; WEDNESDAY, OCTOBER 11, 2000
4 3 ITEM 9 5 9771 Clairemont Meaa Boulevard, Suite A 4 6 San Diego, California 92124-1331 5 7 Information: (858) 467-2952 6 8 CALNETS: (8) 734-2952 7 9 MR. ROBERTUS: Mr. Chair, this item was last before 10 APPEARANCES 9 11 10 APPEARANCES 11 11 10 12 BOARD MEMBERS: 10 WAYNE BACLIN, Chairman - Municipal Government 11 11 11 12 12 BOARD MEMBERS: 11 13 THOMAS B. DAY, Vice Chairman - Undesignated Public PHEANK PIERSALL, Industrial Water Users 14 LAURET BLACK: water Quality 10 proceed with efforts to find anything new that might be 14 LAURET BLACK: Water Quality 13 proceed with efforts to find anything new that might be 10 IANEY EKALLER - Recreation/Wildlife 14 germane to the cleanup levels and to bring it back at such 16 IMEM KACLARK, Senior Engineer and Ombudsman 13 Today Vicente Rodriguez is going to review 16	3		2	
5 9771 Clairemont Mesa Boulevard, Suite A 4 6 San Diego, California 92124-1331 5 7 Information: (858) 467-2952 6 8 CALNETS: (8) 734-2952 7 9 CALNETS: (8) 734-2952 7 9 APPEARANCES 9 10 APPEARANCES 9 11 10 Intromote Mesa Boulevard, Suite A 12 BOARD MEMBERS: 9 with VMER AGLIN, Chairman - Municipal Government 10 11 10 In two shipyards located in San Diego Bay, for NASSCO and 12 BOARD MEMBERS: 10 with WATHE MACE.UN, Chairman - Municipal Government 11 11 10 in two shipyards located in San Diego Bay, for NASSCO and 13 BOARD MEMBERS: 10 with WATHE MACE.UN, Chairman - Municipal Government 11 11 10 in two shipyards located in San Diego Bay, for NASSCO and 14 LAURE BLACK: water Quality 10 15 JOINN MAN - Water Quality 10 16 RESCUTIVE STAFF; 10 17 IAURE MACEANN, Senio			3	ITEM 9
6 San Diego, California 92124-1331 5 CHAIRMAN BAGLIN: We will then proceed with Item 9, 7 Information: (858) 467-2952 6 San Diego Bay Sediment Cleanup Levels. Mr. Robertus? 8 CALNETS: (8) 734-2952 7 MR. ROBERTUS: Mr. Chair, this item was last before 9 0 APPEARANCES 9 the Board for decision on the 10th of March of 1999 when 10 APPEARANCES 9 the Board for decision on the 10th of March of 1999 when 11 10 APPEARANCES 9 the Board for decision on the 10th of March of 1999 when 11 10 APPEARANCES 9 the Board for decision on the 10th of March of 1999 when 11 10 APPEARANCES 10 in two shipyards located in San Diego Bay, for NASSCO and 11 12 BOARD MEMBERS: 10 in two shipyards located in San Diego Bay, for NASSCO and 13 THOMAS B. DAY, Vice Chairman - Municipal Government 11 12 At that time, the Board instructed me to 14 LAURE BLACK. Water Quality 10 proceed with efforts to find anything new that might be 10 15 JOHN H. ROBERTUS, Executive Officer 16 provided a briefing on our activities at our b	5	9771 Clairemont Mesa Boulevard Suite A	4	
7Information: (858) 467-29526San Diego Bay Sediment Cleanup Levels. Mr. Robertus?8CALNETS: (8) 734-29527MR. ROBERTUS: Mr. Chair, this item was last before90APPEARANCES8the Board for decision on the 10th of March of 1999 when10APPEARANCES9the Board issued interim cleanup levels for the sediments1110Intervention of the sediments1012BOARD MEMBERS: WAYNE BAGLIN, Chairman - Municipal Government TRANK PIKRSALL - Industrial Water Users1213THOMAS B. DAY, Vice Chairman - Undesignated Public FRANK PIKRSALL - Industrial Water Users1214LAURE BLACK - Water Quality 	6		5	CHAIRMAN BAGLIN: We will then proceed with Item 9,
8 CALNETS: (8) 734-2952 7 MR. ROBERTUS: Mr. Chair, this item was last before 9 8 the Board for decision on the 10th of March of 1999 when 10 APPEARANCES 9 11 11 9 12 BOARD MEMBERS: 10 WAYNE BAGLIN, Chairman - Municipal Government 11 11 11 11 10 Not substrain a su			6	San Diego Bay Sediment Cleanup Levels. Mr. Robertus?
98the Board for decision on the 10th of March of 1999 when10APPEARANCES9the Board issued interim cleanup levels for the sediments1110in two shipyards located in San Diego Bay, for NASSCO and12BOARD MEMBERS: WAYNE BAGLIN, Chairman - Municipal Government111111Southwest Marine.12LAURE BLACK - Water Quality JOINN MINAN - Water Quality JOINN HIR OBERTUS, Executive Officer ARTHUR COE, Assistant Executive Officer ARTHUR COE, Assistant Executive Officer MICHAEL MCCANN, Senior Engineer and Ombudsman18Today Vicente Rodriguez is going to review10STATE BOARD STAFF COUNSEL: JOINN RICHARDS19the materials that have been sent to you for this meeting JOINN RICHARDS1021STATE BOARD STAFF COUNSEL: JOINN RICHARDS20today, and potentially there is an opportunity for the22232423argue to the cleanup levels for the two shipyards. So at this2423242423252441time, I'd like to turn the program over to Vicente			7	MR. ROBERTUS: Mr. Chair, this item was last before
999the Board issued interim cleanup levels for the sediments1110in two shipyards located in San Diego Bay, for NASSCO and12BOARD MEMBERS: WAYNE BAGLIN, Chairman - Municipal Government1113THOMAS B. DAY, Vice Chairman - Undesignated Public FRANK PIERSALL - Industrial Water Users1214LAURE BLACK - Water Quality JOHN MINAN - Water Quality1315JANET KELLER - Recreation/Wildlife141615time as that information could be put together, and we17EXECUTIVE STAFF: JOHN H. ROBERTUS, Executive Officer MCITAEL MCCANN, Senior Engineer and Ombudsman1618ANTHUR COE, Assistant Executive Officer MCITAEL MCCANN, Senior Engineer and Ombudsman1819STATE BOARD STAFF COUNSEL: JOHN RICHARDS1920today, and potentially there is an opportunity for the2121Board to adopt resolutions to establish cleanup levels that2323and be different from what were previously provided in the2423interim cleanup levels for the two shipyards. So at this2524time, I'd like to turn the program over to Vicente		CALNEIS: (6) / 34-2932	8	the Board for decision on the 10th of March of 1999 when
10AFFARANCES111110in two shipyards located in San Diego Bay, for NASSCO and12BOARD MEMBERS: WAYNE BAGLIN, Chairman - Municipal Government1113THOMAS B, DAY, Vice Chairman - Undesignated Public FRANK PHERSAIL - Industrial Water Users1214LAURE BLACK - Water Quality1315JANET KELLER - Recreation/Wildlife141615time as that information could be put together, and we17EXECUTIVE STAFF: JOHN H. ROBERTUS, Executive Officer1618ATTHR COC, Assistant Executive Officer JOHN N. ROBERTUS, Executive Officer1719I ANET KELLER - Recreation/Wildlife1810TOday Vicente Rodriguez is going to review19Grant BERGERTUS, Executive Officer JOHN RICHARDS1820STATE BOARD STAFF COUNSEL: JOHN RICHARDS1921the materials that have been sent to you for this meeting 202223today, and potentially there is an opportunity for the232423interim cleanup levels for the two shipyards. So at this2423interim cleanup levels for the two shipyards. So at this2524time, I'd like to turn the program over to Vicente			1	
12 BOARD MEMBERS: WAYNE BAGLIN, Chairman - Municipal Government 11 13 THOMAS B. DAY, Vice Chairman - Undesignated Public FRANK PIERSALL. Industrial Water Users 14 LAURIE BLACK - Water Quality 15 JANET KELLER - Recreation/Wildlife 16 13 17 EXECUTIVE STAFF: 19 JOHN H. ROBERTUS, Executive Officer 18 Today Vicente Rodriguez is going to review 19 Today Straff Counsel: 10 Straff Counsel: 10 Board to adopt resolutions to establish cleanup levels that 21 Straff Counsel: 22 23 23 24 24 23 25 24		APPEARANCES	1	^
12BOACD MANNE BACLIN, chairman - Municipal Government13THOMAS B. DAY, Vice Chairman - Undesignated PublicFRANK PERSALL, industrial Water Users1214LAURLE BLACK - Water Quality15JANET KELLER - Recreation/Wildlife161317EXECUTIVE STAFF.19JOHN H. ROBERTUS, Executive Officer19AKT TE BOARD STAFF COUNSEL:10STATE BOARD STAFF COUNSEL:10JOHN RICHARDS21STATE BOARD STAFF COUNSEL:10JOHN RICHARDS2221232224232524252426242725				
 FRANK PIERSALL - Industrial Water Users LAURE BLACK - Water Quality JANET KELLER - Recreation/Wildlife JANET KELLER - Recreation/Wildlife EXECUTIVE STAFF: JOHN H. ROBERTUS, Executive Officer RATHUR COE, Assistant Executive Officer MICHAEL MCCANN, Senior Engineer and Ombudsman Today Vicente Rodriguez is going to review the materials that have been sent to you for this meeting today, and potentially there is an opportunity for the Board to adopt resolutions to establish cleanup levels that may be different from what were previously provided in the interim cleanup levels for the two shipyards. So at this time, I'd like to turn the program over to Vicente 		WAYNE BAGLIN, Chairman - Municipal Government		
14LAURE BLACK - Water Quality JOINT MIXAN - Water Quality13protected with chronists to find alrything flow that highly the germane to the cleanup levels and to bring it back at such1614germane to the cleanup levels and to bring it back at such1615time as that information could be put together, and we17EXECUTIVE STAFF: JOHN H. ROBERTUS, Executive Officer MICHAEL MCCANN, Senior Engineer and Ombudsman1619EXECUTIVE STAFF COUNSEL: JOHN RICHARDS1720STATE BOARD STAFF COUNSEL: JOHN RICHARDS1821Today Vicente Rodriguez is going to review22211923232424232525241426242725	13	THOMAS B. DAY, Vice Chairman - Undesignated Public FRANK PIERSALL - Industrial Water Users		
1615time as that information could be put together, and we17EXECUTIVE STAFF: JOHN H. ROBERTUS, Executive Officer1618ARTHUR COE, Assistant Executive Officer MICHAEL MCCANN, Senior Engineer and Ombudsman1719Ist month.1810Today Vicente Rodriguez is going to review20STATE BOARD STAFF COUNSEL: JOHN RICHARDS1921Intervine Control1922Intervine Control1923Intervine Control1024Intervine Control1025Intervine Control1026Intervine Control1027Intervine Control1028Intervine Control1029Intervine Control1020Intervine Control1021Intervine Control1022Intervine Control1023Intervine Control1024Intervine Control1025Intervine Control1026Intervine Control1027Intervine Control1028Intervine Control1029Intervine Control1020Intervine Control1021Intervine Control1022Intervine Control1023Intervine Control1024Intervine Control1025Intervine Control1026Intervine Control1027Intervine Con	14			· · · · ·
 17 EXECUTIVE STAFF: JOHN H. ROBERTUS, Executive Officer 18 ARTHUR COE, Assistant Executive Officer 19 MICHAEL MCCANN, Senior Engineer and Ombudsman 20 STATE BOARD STAFF COUNSEL: JOHN RICHARDS 21 Today Vicente Rodriguez is going to review 22 Endition of the materials that have been sent to you for this meeting 23 today, and potentially there is an opportunity for the 24 Endities and the material of the m	15	JANET KELLER - Recreation/Wildlife		
JOHN H. ROBERTUS, Executive Officer ARTHUR COE, Assistant Executive Officer MICHAEL MCCANN, Senior Engineer and Ombudsman17last month.1918Today Vicente Rodriguez is going to review20STATE BOARD STAFF COUNSEL: JOHN RICHARDS19the materials that have been sent to you for this meeting2120STATE BOARD STAFF COUNSEL: JOHN RICHARDS20today, and potentially there is an opportunity for the222120Board to adopt resolutions to establish cleanup levels that23232423242324232524242325242424	16			
18 ARTHUR COE, Assistant Executive Officer 19 MICHAEL McCANN, Senior Engineer and Ombudsman 19 18 Today Vicente Rodriguez is going to review 20 STATE BOARD STAFF COUNSEL: 19 21 JOHN RICHARDS 10 22 21 10 23 20 today, and potentially there is an opportunity for the 23 23 24 24 25 24 25 24 24	17			
1918Foddy Vreene Rodriguez is going to review20STATE BOARD STAFF COUNSEL: JOHN RICHARDS19the materials that have been sent to you for this meeting 202119the materials that have been sent to you for this meeting 2020222120today, and potentially there is an opportunity for the 2123232123242323252423252411262424272524282929202020212122212323242325242624272528292920292020202121222123212423252426212721282229202920202020202121222123212423252126212722282129212921202121222221232124212521	18	ARTHUR COE, Assistant Executive Officer		
21JOHN RICHARDS20today, and potentially there is an opportunity for the2221Board to adopt resolutions to establish cleanup levels that232324232424232524242624242725242829292029202010201021102210231024102510261027102810291029102010201021102210231024102510261027102810291029102910201020102110221023102410251020102110211022102310241025102410251026102710281029102910201020102110	19		18	
2120today, and potentially there is an opportunity for the2221Board to adopt resolutions to establish cleanup levels that232223242323252424252424262727282829292929292020202021202220232424232524262327242824292429242024202425242625272628272929292020202020212022202321242125212621272128212921292120212021212222212322242325242621272128212921292129212021212222232424 <tr< th=""><th>20</th><th></th><th>19</th><th>, , ,</th></tr<>	20		19	, , ,
2322may be different from what were previously provided in the2423interim cleanup levels for the two shipyards. So at this2524time, I'd like to turn the program over to Vicente	21	JOHN KICHAKDS	20	today, and potentially there is an opportunity for the
2423 interim cleanup levels for the two shipyards. So at this2524252426242725	22		21	Board to adopt resolutions to establish cleanup levels that
2423 interim cleanup levels for the two shipyards. So at this2524252426242725	23		22	may be different from what were previously provided in the
25 24 time, I'd like to turn the program over to Vicente	24		23	
	2.5		24	
			25	

 Martin M Martin Ma Martin Ma Martin Ma Martin Martin

Page 1 - Page 4

	Page 5		Page 7			
1	VICENTE RODRIGUEZ,	1	three reference stations. And in trying to find out what			
2	MR. RODRIGUEZ: First of all, I'd like to let you	2	are background numbers, what numbers would be at the			
3	know that Alan is handing you my slides. Good morning, my	3	shipyards if the shipyards were not there, what we did is			
4	name is Vicente Rodriguez. I'm a water resource control	4	we took a look at these three reference stations that are			
5	engineer with the Regional Board staff.	5	defined in the shipyards' and boatyards' NPDES permit to			
6	This morning I will be presenting Item 9,	6	see what the condition of the sediments are at other			
7	the Board's consideration of adopting resolution	7	locations.			
8	Nos. 2000-122 and 2000-123 which establishes sediment	8	What we did is we tried to find a reference			
9	cleanup levels for National Steel & Ship Building Company	9	station that would be most similar to the watershed or the			
10	and Southwest Marine shipyards. Tom Alo and Alan Monji are	10	contribution of the storm drains at those sites, and we			
11	also here today to assist me in the presentation.	11	looked at storm water data at the two shipyards, and we did			
12	Today I will cover these five topics: why	12	10 comparisons or 10 chemical concentrations for each			
13	are we here today, additional clarification of the cleanup	13	shipyard, and we compared those chemical concentrations to			
14	levels, Regional Board legal obligations and authority,	14	each of the reference stations. And then we looked at the			
15	options available to the Regional Board, and various	15	ones that were the most similar, and reference station			
16	outcomes from selection of the available options.	16	No. 3 had 70 percent compared to the other two references.			
17	It looks like we're having technical	17	And the way we determined that that was the			
18	problems with the computer. I'll just go ahead and	18	most similar is by doing a statistical analysis to see if			
19	continue off the slides that we handed to you.	19	there was a statistical difference or a significant			
20	Why are we here today? We're here because	20	difference, I should say, between the two comparisons.			
21	of two reasons: one, there are elevated concentrations of	21	CHAIRMAN BAGLIN: What's "S" and "N"?			
22	chemicals at the shipyards, and the second reason is a	22	MR. RODRIGUEZ: Oh, the "S" means that there was			
23	follow-up to a previous board meeting to bring this back to	23	not how many comparisons were not significantly			
24	the Board.	24	different for Southwest Marine, and the "N" is for NASSCO.			
25	The slide that's up right now shows the two	25	So the formulas there shows that for example			
	Page 6		Page 8			
1	shipyards located within San Diego Bay. They are located	1	reference station No. 1, Southwest Marine had 5 comparisons			
2	approximately between Campbell Shipyard and the Navy	2	out of 10 that were not significantly different, and			
3	facility by the Coronado Bay Bridge.	3	NASSCO had 6 comparisons that were not significantly			
4	The two pull-out boxes show Southwest	4	different. That process was done for each of the three			
5	Marine's site and NASSCO's site. The area in green shows	5	reference stations, and that's how the 70 percent was			
6	the aerial extent of contamination above ERM levels, and I	6	generated.			
7	will explain in more detail what an ERM is and why we use	7	DR. DAY: So roughly speaking, the combination of			
8	that as an indicator.	8	Southwest and NASSCO is 55 percent of the reference			
9	As I mentioned earlier, on March 10th 1999	9	station; is that what that's supposed to mean?			
10	the Regional Board adopted two resolutions: Resolution	10	MR. RODRIGUEZ: Could you ask your question again?			
11	99-12 and Resolution 99-20. Both of these resolutions	11	DR. DAY: I'm trying to understand what the			
12	established interim cleanup numbers for the two shipyards.	12	55 percent			
13	Also, at the March '99 board meeting, the	13	MR. RODRIGUEZ: 100 percent would mean they're very			
14		14	similar. Zero percent would mean they are very different.			
15	a peer review on using the interim cleanup numbers at the	15	DR. DAY: Thank you.			
16	two other shipyards and to follow it up with the workshop.	16	MR. RODRIGUEZ: So the background numbers listed in			
17	The Regional Board also directed the executive officer to bring this item back to the Board with its discoveries	17	the staff report are derived from reference station No. 3			
18	bring this item back to the Board with its discoveries,	18	because it's the most similar.			
19 20	with its findings. This next set of slides will discuss the	19	The other cleanup level discussed in the			
		20	staff report are ERMs, and ERMs are a screening tool.			
21 22	various cleanup level options, and basically these cleanup	21	ERMs, it's a national data base that was developed to help			
22	level options presented in the staff report are derived	22	give perspective on chemical concentrations when you have			
23 24	from these three approaches: background, effects range median and AETS.	23	no biological data. So when you have that information, you			
24 25	On this slide you can see that there are	24	can look at the ERM and it can give you a perspective on			
25	On this since you can see that there are	25	whether if the concentration is at a level of concern.			

Page 5 - Page 8

••••

and a second state and the second second

جيڪني	Condenselt					
	Page 9		Page 11			
1	This slide shows how an ERM is developed.	1	MR. RODRIGUEZ: It kills animals.			
2	There are green and red dots plotted on this chart, and	2	The apparent effects threshold is defined by			
3	each dot represents a study done somewhere in the U.S., and	3	looking at the highest of by looking at the highest no			
4	the dot's concentration represents at what level was there	4	observed adverse effect. That's what this green dot here			
5	an adverse effect in that study.	5	represents. It's the highest of all these other green			
6	If you rank the level of concentrations from	6	dots, and that's the point at which an AET is defined.			
7	low to high, and you pick the middle number, that defines	7	Above that it's unknown whether there's			
8	the ERM. So 50 percent below the ERM are there are	8	adverse effects. So that's the apparent effects threshold			
9	significant effects, 50 percent below and 50 percent above,	9	that's defined as the AET. So if you look at the bar at			
10	and the way it's shown on this graph is the number of red	10	the bottom where there is the toxicity observed, the two on			
11	dots in the green box is equal to the number of red dots in	11	the left were probably due to something else besides			
12	the red box. Like I said, this is an example of how an ERM	12	copper. The two on the right were probably due to copper.			
13	is developed.	13	The reason that's so is because at these			
14	CHAIRMAN BAGLIN: Vicente, on the ERMs, in the	14	copper concentrations, there was no toxicity observed.			
15	information that was provided to us there was some	15	That's the process behind an AET. You'll also hear about			
16	suggestion that this was a scientific analysis, but this	16	lowest AET, and this is really how the Campbell's cleanup			
17	system was not necessarily meant to establish cleanup	17	numbers were developed.			
18 19	levels. MR. RODRIGUEZ: That's correct. The ERM is used as	18	This next graph shows a graphical example.			
		19	These are not directly from Campbell's numbers. They were			
20 21	a screening tool to help give you perspective on a concentration number when there is no biological data.	20	just put up there as an example. There are several			
22	One of the reasons why we included it in the	21 22	different tests that are run to generate an AET for each one of those tests. So you'll have tests A, B, C and D,			
23	staff report is to give you that perspective, and also	22	and each one of those will generate a different AET because			
24	there is no biological data at the shipyards right now.	24	each test has a different sensitivity.			
25	This next cleanup level I'll be going into	25	Then to address the lowest sensitivity, the			
1	Page 10 some detail because you'll be hearing a lot about AETs, and		Page 12			
2	so I'll try to explain what an AET is. I'm also going to	$\begin{vmatrix} 1\\2 \end{vmatrix}$	lowest AET is selected, and that is the cleanup level that was used at Campbell by selecting the lowest AET of			
3	try and explain the lowest AET, which you may hear come up	$\begin{vmatrix} 2\\ 3 \end{vmatrix}$	multiple toxicity tests.			
4	with other people speaking, toxicity tests used in deriving	4	And to kind of address some of the questions			
5	that AET, and why even use an AET, why are we proposing the		that Dr. Day just brought up, there's different types of			
6	AET that is before you.	6				
7	This next slide comes out of Campbell's work	7	stick in the water or sediment to see if it's toxic or not.			
8	plan. I have it up here to kind of walk you through how	8	You expose sediments to organisms, and then following			
9	Campbell's AET was developed. The yellow bar up there	9	certain protocols on the number that die or stop growing,			
10	represents the concentration of range of the 14 stations	10	you can say there's toxicity or there isn't toxicity.			
11	that were the 14 samples at the stations taken at	11	And these are examples of different types of			
12	Campbell.	12	tests and protocol: polychaete, amphipod, bivalve,			
13	The green dots represent the concentrations	13	echinoderms, microtox, benthic infauna abundance, and these			
14	at which there was no toxicity observed. The red dots	14	marine organisms that are, like I mentioned, exposed to the			
15	represent where there was toxicity observed. And this next	15	sediments, and then that's how toxicity is determined.			
16	slide will break those sample points out. So, again, the	16	After you run one of these tests, it's either a green dot			
17	green dots represent where there was no toxicity observed,	17	or it's a red dot.			
18	and the red dots represent where there was toxicity	18	DR. DAY: And you get the number from the feds or			
19	observed.	19	something like that?			
20	DR. DAY: Toxicity is defined how?	20	MR. RODRIGUEZ: These particular tests were			
21	MR. RODRIGUEZ: Toxicity is defined there's	21	recommended by the Puget Sound Estuary Program in the State			
22	different tests that are run to determine what toxicity is.	22	of Washington.			
23	I can go into detail now, or we can wait a few more slides.	23	Toxicity tests that are considered in the			
24	DR. DAY: Does it kill animals, or is it just a	24	staff report are pulled from the previous slide:			
25	concentration?	25	polychaete, amphipod, bivalves and benthic infauna			
			Dage 0 Dage 12			

Page 9 - Page 12

	CondenseIt ^{1M}					
	Page 13		Page 15			
1	abundance.	1	are brought into this picture.			
2	So the next question is why use an AET, and	2	These next slides will look at the options			
3	to kind of help address this question, I'm going to go	3	the Regional Board has on staff's recommendations. There			
4	ahead and skip on to the next slide before answering it	4	are basically two actions the Board can take. One action,			
5	which talks about the Regional Board's legal authority on	5	the Regional Board can select cleanup levels at the next			
6	sediment cleanup levels.	6	board meeting. Or since there is no biological data at the			
7	Here's a concept diagram of State Board	7	shipyards, the Regional Board can direct the shipyards to			
8	Resolution No. 92-49. There's a lot of information here,	8	go back and do a full comprehensive study and select a			
9	so we'll just focus on two defining lines: the blue	9	cleanup level after that study is complete.			
10	background line on the right-hand side and the red	10	If we focus in on each of these individual			
11	beneficial uses line on the left side.	11	actions, there are several options available to the Board.			
12	In short, 92-49 says that cleanup levels can	12	The Board can set up cleanup levels somewhere near			
13	not be more stringent than background and cannot cause or	13	background which would be the blue background line, or they			
14	threaten to cause a condition of pollution. Pollution is	14	can set it at the beneficial uses line which I introduced			
15	defined as a condition at which beneficial uses are	15	to you as being the AET.			
16	impaired.	16	If the Regional Board picks background or			
17	We've already defined the blue line earlier	17	somewhere near background, staff recommends that no			
18	when we were talking about reference station No. 3. We're	18	additional studies would be necessary since there would be			
19	using reference station No. 3 to say this is where the	19	an extreme level the whole amount of contaminants would			
20	level of concentration for background is at. However, we	20	be removed and staff would not believe there would be any			
21	have not done that for the red line.	21	contaminants left to impact beneficial uses.			
22	There are basically two beneficial uses that	22	However, if the Regional Board picks at the			
23	will define that red beneficial uses line: one, the marine	23	red line at the beneficial uses, and uses the Campbell AETs			
24	habitat and, two, human consumption of fish, shellfish or	24	as the guiding number to set the cleanup levels because			
25	other organisms. First let's focus on human consumption of	25	there are no biological tests at the site, staff recommends			
	Page 14		Page 16			
1	fish. The concern here is that contaminants in the	1	that there be a pre-sampling program. And then based on			
2	sediments will bioaccumulate and biomagnify at higher and	2	the results of the pre-sampling program, the shipyards			
3	higher levels in the organisms that will be harmful to	3	would dredge.			
4	humans.	4	And, basically, action No. 2 would be a full			
5	Based on the information gathered at	5	comprehensive study where the shipyards would not base			
6	Campbell Shipyard when their cleanup level was established	6	their dredging on Campbell's AETs, instead they would			
7	and the California Toxics Rule, we assume that	7	develop their own AETs independent of Campbell's data.			
8	bioaccumulation will not occur at the shipyards at levels	8	These next graphs are intended to help you			
9	higher than background. However, staff is recommending	9	make a decision. They look at the options in a cost curve,			
10	that bioaccumulation studies be done at the shipyards to	10	in cost versus volume of sediments to be dredged. Now that			
11	confirm this assumption.	11	we've already defined that the cleanup is somewhere between			
12	The second beneficial use that I mentioned	12	the background line and beneficial uses line, you can see			
13	earlier has to do with concern about the protection of	13	the four options in between this range and the fifth option			
14	marine habitat. Again, based on studies done at Campbell	14	of no action being outside that range.			
15	Shipyard, staff believes that this will be the driving	15	At this time, it might also be useful when			
16	force, this will be the beneficial use that will be the	16	you're looking at this graph to look at tables 1 and 2 that			
17	driving force for setting up a cleanup level.	17	were included in the staff report. This information, this			
18	So the question is at what concentration is	18	graph is derived from the tables where you have the volume			
19	the beneficial use at what concentration is the	19	of sediments to be dredged at the bottom and cost, and you			
20	beneficial use for marine habitat impacted? And the answer	20	can see where dredging to cleanup levels set at the			
21	is we don't know, which leads us back to the previous	21	Campbell or nearest Campbell is somewhere in the \$2 million			
22	question as to why AETS.	22	mark for NASSCO. And if it's set at ERMs, it's somewhere			
23	AETs are a tool to help us find out at what	23	around the \$8 million mark, and background would be			
24	concentration levels impact the marine habitat which, in	24	somewhere above the \$12 million mark.			
25	turn, defines the beneficial use line and that's why AETs	25	DR. DAY: what's the red vertical line?			
			Dago 12 Dago 16			

and the Matter Street and

Page 13 - Page 16

	Condenselt					
	Page 17		Page 19			
1	MR. RODRIGUEZ: The red vertical line is the	1	This is where ERMs come in. You get an ERM			
2	beneficial uses line. In other words, that's the AET line.	2	and you look at it, and you compare it to the concentration			
3	In this particular instance, it's the Campbell's AET. If	3	that you have, and it tells you is it on the high end or is			
4	you see, this red dot right here represents Campbell's	4	it on the low end compared to the ERM.			
5	AETs.	5	Now, once you have biological testing, ERMs			
6	MR. MINAN: Excuse me, I have a question. How did	6	aren't I don't want to say as important, but they don't			
7	you determine the economic cost of obtaining background	7	carry the same weight because ERM is derived from data at			
8	levels?	8	other places in the U.S.			
9	MR. RODRIGUEZ: All this data was provided to us by	9	• This last slide talks about the practicality			
10	the shipyards. We told them if the Board selected a	10	of the decisions you'll make, what are the outcomes. If			
11	cleanup level at, let's say, background, how much volume	11	the Regional Board in November selects a cleanup level at			
12	would you be dredging and how much would that cost you.	12	background or near background like ERMs, then no additional			
13	We asked them that information for all the	13	studies will be necessary and the shipyards can begin			
14	levels at both NASSCO and Southwest Marine, and they	14	immediate dredging.			
15	provided us that information, and then we summarized it in	15	If the Board selects numbers at the			
16	the tables for you.	16	beneficial uses line using the Campbell AET numbers or			
17	CHAIRMAN BAGLIN: Vicente, a follow-up question to	17	somewhere near the Campbell AET numbers like 20 percent,			
18	that, did they provide detailed information or just the	18	then staff recommends that the shipyards do pre-sampling,			
19	ultimate numbers?	19	biological sampling where there will be a limited amount of			
20	MR. RODRIGUEZ: Just the ultimate numbers.	20	testing that would not be required for the full			
21	This slide is for Southwest Marine; the	21	comprehensive analysis.			
22	previous one was for NASSCO. And just due to the size of	22	Then the results of that pre-sampling will			
23	the facility, NASSCO's background was somewhere over here.	23	determine whether if the results come back that it is			
24	So they would be dredging more than Southwest Marine.	24	not toxic, then they can begin testing, I mean, begin			
25	Southwest Marine is over here because they're a smaller	25	dredging. If they come back that they are toxic, then			
	Page 18		Page 20			
1	facility.	1	additional sampling will be necessary.			
2	DR. DAY: Remind me, the AET is without any	2	And then the third option I have listed is			
3	biological testing, and the ERM is with biological testing?	3	requiring the shipyards to do a full comprehensive analysis			
4	MR. RODRIGUEZ: NO. AETS maybe I should back up	4	to develop their own site-specific AET independent of			
5	a little bit. AETs are developed by doing biological	5	Campbell's data. Then once the result of that study is			
6	testing; however, at the shipyards, Southwest Marine and	6	complete, we would bring it back before you for you to make			
7	NASSCO, there has been no biological testing, and instead		1			
8		7	a decision on cleanup numbers.			
	are relying on biological testing done at a nearby shipyard	8	This concludes my presentation. Are there			
9	are relying on biological testing done at a nearby shipyard which would be Campbell.	9	This concludes my presentation. Are there any questions?			
10	are relying on biological testing done at a nearby shipyard which would be Campbell. DR. DAY: But using the chemical composition of	9 10	This concludes my presentation. Are there any questions? CHAIRMAN BAGLIN: I'll ask a question. Vicente,			
10 11	are relying on biological testing done at a nearby shipyard which would be Campbell. DR. DAY: But using the chemical composition of those?	9 10 11	This concludes my presentation. Are there any questions? CHAIRMAN BAGLIN: I'll ask a question. Vicente, I'm not sure whether it's you or Mr. Richards that might			
10 11 12	are relying on biological testing done at a nearby shipyard which would be Campbell. DR. DAY: But using the chemical composition of those? MR. RODRIGUEZ: Yes. They have no biological	9 10 11 12	This concludes my presentation. Are there any questions? CHAIRMAN BAGLIN: I'll ask a question. Vicente, I'm not sure whether it's you or Mr. Richards that might help me out on this. We have just gone through a science			
10 11 12 13	are relying on biological testing done at a nearby shipyard which would be Campbell. DR. DAY: But using the chemical composition of those? MR. RODRIGUEZ: Yes. They have no biological testing, but they have gone out there and taken chemistry	9 10 11 12 13	This concludes my presentation. Are there any questions? CHAIRMAN BAGLIN: I'll ask a question. Vicente, I'm not sure whether it's you or Mr. Richards that might help me out on this. We have just gone through a science class a little bit on this, and we had a brief mention of			
10 11 12 13 14	are relying on biological testing done at a nearby shipyard which would be Campbell. DR. DAY: But using the chemical composition of those? MR. RODRIGUEZ: Yes. They have no biological testing, but they have gone out there and taken chemistry sampling. Because there is no biological testing, that's	9 10 11 12 13 14	This concludes my presentation. Are there any questions? CHAIRMAN BAGLIN: I'll ask a question. Vicente, I'm not sure whether it's you or Mr. Richards that might help me out on this. We have just gone through a science class a little bit on this, and we had a brief mention of economics in it. And in some of the information that's			
10 11 12 13 14 15	are relying on biological testing done at a nearby shipyard which would be Campbell. DR. DAY: But using the chemical composition of those? MR. RODRIGUEZ: Yes. They have no biological testing, but they have gone out there and taken chemistry sampling. Because there is no biological testing, that's why in the staff report staff recommends that it not be as	9 10 11 12 13 14 15	This concludes my presentation. Are there any questions? CHAIRMAN BAGLIN: I'll ask a question. Vicente, I'm not sure whether it's you or Mr. Richards that might help me out on this. We have just gone through a science class a little bit on this, and we had a brief mention of economics in it. And in some of the information that's been provided to us, it's referring to Water Code Section			
10 11 12 13 14 15 16	are relying on biological testing done at a nearby shipyard which would be Campbell. DR. DAY: But using the chemical composition of those? MR. RODRIGUEZ: Yes. They have no biological testing, but they have gone out there and taken chemistry sampling. Because there is no biological testing, that's why in the staff report staff recommends that it not be as comprehensive as if they were developing their own AETS,	9 10 11 12 13 14 15 16	This concludes my presentation. Are there any questions? CHAIRMAN BAGLIN: I'll ask a question. Vicente, I'm not sure whether it's you or Mr. Richards that might help me out on this. We have just gone through a science class a little bit on this, and we had a brief mention of economics in it. And in some of the information that's been provided to us, it's referring to Water Code Section 13304, as it's stated in one letter that we get, that			
10 11 12 13 14 15	are relying on biological testing done at a nearby shipyard which would be Campbell. DR. DAY: But using the chemical composition of those? MR. RODRIGUEZ: Yes. They have no biological testing, but they have gone out there and taken chemistry sampling. Because there is no biological testing, that's why in the staff report staff recommends that it not be as	9 10 11 12 13 14 15 16 17	This concludes my presentation. Are there any questions? CHAIRMAN BAGLIN: I'll ask a question. Vicente, I'm not sure whether it's you or Mr. Richards that might help me out on this. We have just gone through a science class a little bit on this, and we had a brief mention of economics in it. And in some of the information that's been provided to us, it's referring to Water Code Section 13304, as it's stated in one letter that we get, that mandates that when waters are discharged to the state that			
10 11 12 13 14 15 16 17	are relying on biological testing done at a nearby shipyard which would be Campbell. DR. DAY: But using the chemical composition of those? MR. RODRIGUEZ: Yes. They have no biological testing, but they have gone out there and taken chemistry sampling. Because there is no biological testing, that's why in the staff report staff recommends that it not be as comprehensive as if they were developing their own AETS, but doing some type of pre-sampling to show that at low	9 10 11 12 13 14 15 16 17 18	This concludes my presentation. Are there any questions? CHAIRMAN BAGLIN: I'll ask a question. Vicente, I'm not sure whether it's you or Mr. Richards that might help me out on this. We have just gone through a science class a little bit on this, and we had a brief mention of economics in it. And in some of the information that's been provided to us, it's referring to Water Code Section 13304, as it's stated in one letter that we get, that mandates that when waters are discharged to the state that are pollutants, they have to be cleaned up by the			
10 11 12 13 14 15 16 17 18	are relying on biological testing done at a nearby shipyard which would be Campbell. DR. DAY: But using the chemical composition of those? MR. RODRIGUEZ: Yes. They have no biological testing, but they have gone out there and taken chemistry sampling. Because there is no biological testing, that's why in the staff report staff recommends that it not be as comprehensive as if they were developing their own AETS, but doing some type of pre-sampling to show that at low levels it's not toxic. DR. DAY: And ERMs are	9 10 11 12 13 14 15 16 17 18 19	This concludes my presentation. Are there any questions? CHAIRMAN BAGLIN: I'll ask a question. Vicente, I'm not sure whether it's you or Mr. Richards that might help me out on this. We have just gone through a science class a little bit on this, and we had a brief mention of economics in it. And in some of the information that's been provided to us, it's referring to Water Code Section 13304, as it's stated in one letter that we get, that mandates that when waters are discharged to the state that are pollutants, they have to be cleaned up by the discharger.			
10 11 12 13 14 15 16 17 18 19	are relying on biological testing done at a nearby shipyard which would be Campbell. DR. DAY: But using the chemical composition of those? MR. RODRIGUEZ: Yes. They have no biological testing, but they have gone out there and taken chemistry sampling. Because there is no biological testing, that's why in the staff report staff recommends that it not be as comprehensive as if they were developing their own AETS, but doing some type of pre-sampling to show that at low levels it's not toxic.	9 10 11 12 13 14 15 16 17 18	This concludes my presentation. Are there any questions? CHAIRMAN BAGLIN: I'll ask a question. Vicente, I'm not sure whether it's you or Mr. Richards that might help me out on this. We have just gone through a science class a little bit on this, and we had a brief mention of economics in it. And in some of the information that's been provided to us, it's referring to Water Code Section 13304, as it's stated in one letter that we get, that mandates that when waters are discharged to the state that are pollutants, they have to be cleaned up by the discharger. And then there is a suggestion that State			
10 11 12 13 14 15 16 17 18 19 20	are relying on biological testing done at a nearby shipyard which would be Campbell. DR. DAY: But using the chemical composition of those? MR. RODRIGUEZ: Yes. They have no biological testing, but they have gone out there and taken chemistry sampling. Because there is no biological testing, that's why in the staff report staff recommends that it not be as comprehensive as if they were developing their own AETS, but doing some type of pre-sampling to show that at low levels it's not toxic. DR. DAY: And ERMS are MR. RODRIGUEZ: The ERMS, there is no biological	 9 10 11 12 13 14 15 16 17 18 19 20 	This concludes my presentation. Are there any questions? CHAIRMAN BAGLIN: I'll ask a question. Vicente, I'm not sure whether it's you or Mr. Richards that might help me out on this. We have just gone through a science class a little bit on this, and we had a brief mention of economics in it. And in some of the information that's been provided to us, it's referring to Water Code Section 13304, as it's stated in one letter that we get, that mandates that when waters are discharged to the state that are pollutants, they have to be cleaned up by the discharger. And then there is a suggestion that State Board Resolution 92-49 actually requires dischargers to			
10 11 12 13 14 15 16 17 18 19 20 21	are relying on biological testing done at a nearby shipyard which would be Campbell. DR. DAY: But using the chemical composition of those? MR. RODRIGUEZ: Yes. They have no biological testing, but they have gone out there and taken chemistry sampling. Because there is no biological testing, that's why in the staff report staff recommends that it not be as comprehensive as if they were developing their own AETs, but doing some type of pre-sampling to show that at low levels it's not toxic. DR. DAY: And ERMs are MR. RODRIGUEZ: The ERMs, there is no biological testing. That's why ERMs are used as a tool. ERMs, when	 9 10 11 12 13 14 15 16 17 18 19 20 21 	This concludes my presentation. Are there any questions? CHAIRMAN BAGLIN: I'll ask a question. Vicente, I'm not sure whether it's you or Mr. Richards that might help me out on this. We have just gone through a science class a little bit on this, and we had a brief mention of economics in it. And in some of the information that's been provided to us, it's referring to Water Code Section 13304, as it's stated in one letter that we get, that mandates that when waters are discharged to the state that are pollutants, they have to be cleaned up by the discharger. And then there is a suggestion that State			
10 11 12 13 14 15 16 17 18 19 20 21 22	are relying on biological testing done at a nearby shipyard which would be Campbell. DR. DAY: But using the chemical composition of those? MR. RODRIGUEZ: Yes. They have no biological testing, but they have gone out there and taken chemistry sampling. Because there is no biological testing, that's why in the staff report staff recommends that it not be as comprehensive as if they were developing their own AETS, but doing some type of pre-sampling to show that at low levels it's not toxic. DR. DAY: And ERMS are MR. RODRIGUEZ: The ERMS, there is no biological testing. That's why ERMs are used as a tool. ERMs, when you have a chemistry concentration number, but you don't	 9 10 11 12 13 14 15 16 17 18 19 20 21 22 	This concludes my presentation. Are there any questions? CHAIRMAN BAGLIN: I'll ask a question. Vicente, I'm not sure whether it's you or Mr. Richards that might help me out on this. We have just gone through a science class a little bit on this, and we had a brief mention of economics in it. And in some of the information that's been provided to us, it's referring to Water Code Section 13304, as it's stated in one letter that we get, that mandates that when waters are discharged to the state that are pollutants, they have to be cleaned up by the discharger. And then there is a suggestion that State Board Resolution 92-49 actually requires dischargers to clean up to background levels for the highest water quality			
10 11 12 13 14 15 16 17 18 19 20 21 22 23	are relying on biological testing done at a nearby shipyard which would be Campbell. DR. DAY: But using the chemical composition of those? MR. RODRIGUEZ: Yes. They have no biological testing, but they have gone out there and taken chemistry sampling. Because there is no biological testing, that's why in the staff report staff recommends that it not be as comprehensive as if they were developing their own AETS, but doing some type of pre-sampling to show that at low levels it's not toxic. DR. DAY: And ERMS are MR. RODRIGUEZ: The ERMS, there is no biological testing. That's why ERMs are used as a tool. ERMS, when you have a chemistry concentration number, but you don't have biological information. You don't know if it's toxic	 9 10 11 12 13 14 15 16 17 18 19 20 21 22 23 	This concludes my presentation. Are there any questions? CHAIRMAN BAGLIN: I'll ask a question. Vicente, I'm not sure whether it's you or Mr. Richards that might help me out on this. We have just gone through a science class a little bit on this, and we had a brief mention of economics in it. And in some of the information that's been provided to us, it's referring to Water Code Section 13304, as it's stated in one letter that we get, that mandates that when waters are discharged to the state that are pollutants, they have to be cleaned up by the discharger. And then there is a suggestion that State Board Resolution 92-49 actually requires dischargers to clean up to background levels for the highest water quality which is reasonable. In another letter we had said that it			

Page 17 - Page 20

Prage 21 Prage 22 1 modulos Is ornek kind, you would have to at least require that that 2 Is there a clear standard that we're 2 3 supposed to be listering to? Like, for instance, on 3 4 13304, what is the candification as to what 5 5 We really should be incylementage? 6 6 we really should be incylementage? 6 8 summarized on 02-49, 22-49, when its me to reach the there on the summarized on 10-24-9, 22-49, when its me to reach the there on the summarized on 10-24-9, 22-49, when its me to reach the there on the summarized on 10-24-9, 22-49, when its me to reach the there on the summarized on 10-24-9, 22-49, when its me to reach the there on the summarized on 10-24-9, 22-49, when its is me at lands. It guess cleanup levels will be comparised in the sum at lands its of this sum at lands its of this start on the the there on the summarized on 10-10 there on the sum provide in the sum at lands its of this start on the sum on the sum at lands its of this start on the sum on the sum at lands its of this start on the sum on the sum at lands its or the sum at lands its or the sum on the sum at lands its or the sum on the sum at lands its or the sum at lands its at lands sum at lands its at lands sum at lands its	4						
2 Is there a clear standard flat we're 2 2 2 3 2 2 1304, what is the clear standard flat we're 2 3 are defined as the levels necessary to sestim the 3 1304, what is the clarification as to what 5 4		Page 21		Page 23			
 a supposed to be listening to? Like, for instance, on instance, and instance, and one State Board Resolution? g2-49, what is the clarification us to what summarized in 92-49, the intent is to gather and synthesize all the different parts in Parte-Cologue, and gathering eleanap levels will be to eleanap standards. T guess eleanap levels will be set at background as possible. gathering eleanap levels will be set at background as possible. forth and so m. fuely standards. T guess eleanap levels will be set at background as possible. fuely constrained with it is not for the state of the sources of the state of the sources of the state of the sources of the sources of the sources of the sources of the source of the sources of the source of the sources of the source of the sources of the source of the source	1	methods.	1	some kind, you would have to at least require that that			
4 1330d, what is the mandate? And on State Board Resolution 4 designated beneficial uses. 5 92-49, what is the clarification as to what 5 Here the problem is a little more indirect 6 we really should be implementing? 6 because you're dealing with a situation where the 7 MR ROBRIGUE?: Ishould say, a for of those are 7 Pollutants are not so much in the water column as in the 9 summarized in 52-49, 22-49, the indir is to guther and 9 affects the water quality in the area and affects the 10 low used as a guideline for setting cleanup levels will be 16 beadary on and I think 1 put in your documents quite 13 92-49 does say that cleanup levels will be 16 If offt and as on. 14 eatony go beyond the nonpollution is not 15 including background. In other words, remove - you're 14 background as spossible. 16 indirection 92-49. If the dischager cannot achieve a 17 The para boot not telling the discharger 19 enomad a smuch cleanup as is reasonable, and that is 18 if speak incorrectly. We can tell the shipynels or any 21 Residuent 92-49. If the dischager cannot achieve a 19 form as aremothe or any is treasonable and maximum extem	2	Is there a clear standard that we're	2	pollutant was reduced to the water quality objectives which			
5 92-49, what is the clarification as to what 5 Here the problem is a little more indirect 6 we rally should be implementing? MR. RORGHE2: 1should say, a lot of these are 5 Here the problem is a little more indirect 8 summarized in 92-49, 22-49, the intent is to gather and 5 Here the problem is a little more indirect 10 be used as a guideline for setting cleanup levels or 10 92-49 does say that cleanup levels in the correct 11 11 word. 92-49 does say that cleanup levels will be 13 hedgeround, you still have discretion to require that 12 word. 92-49 does say that cleanup levels is the correct 11 It forth and so on. 13 bedgeround as possible. 13 hedgeround, you still have discretion to require that 14 each to coasing via carting levels (canup as levels cloas to include the base board mach in the size board mach in this 16 discharger that bay cod to clean up is a carting levels 17 to the pois at which it's nou pollutal. 15 here the and so mich cleanup as is reasonable, and that is 20 eanither previous on the size board mach in 16 water and the total vuices in the sign mach, and the mach and as much cleanup	3	supposed to be listening to? Like, for instance, on	3	are defined as the levels necessary to sustain the			
6 we really should be implementing? 6 because you're dualing with a situation where the 7 MR. ROMEGHEZ. I should say, a lot of those are 6 because you're dualing with a situation where the 8 Wintexic all the different parts in Porter-Cologne, and 9 affects the water quality in the wear and affects the 10 betweed as a guideline for string eleman prevels or 10 hereficial uses to include the beathic communities and affects the 11 ord, a faw ting, and there's a simuly list of things that you 10 hereficial uses to include the beathic communities and affect she water quality in the area and affect she string eleman prevents quite 16 bookground as possible. 11 forth and so on. 17 need to consider when setting eleman para levels close to is bookground as possible. 10 directed to get the water to be clean. It has to go back 18 bookground as possible. 11 here a limbhy fill of things that you 19 The part about not telling the discharger 19 demand as much clean. It has tog oback 19 two clean up is true, and John Richards can interrupt that 18 Beokground 2-49. If the discharger cannot achieve a 20 strue tawat quality with is reason	4	13304, what is the mandate? And on State Board Resolution	4	designated beneficial uses.			
9 MR ROREGUEZ ishould say, a lot of those are summarized in 92-49, 92-49, the intent is to gather and synthesize all the different parts in Porter-Collagre, and lot be used as a guideline for setting eleanup levels or i cleanup standards. I guess cleanup levels will be i cleanup standards. I guess cleanup levels will be i set ab sace upon a spossible set ab sace upon a match thick 1 put it in your documents quite i set ab sace upon a spossible i set ab sace upon	5	92-49, what is the clarification as to what	5	Here the problem is a little more indirect			
8 summarized in 92-49, 92-49, the rulent is to gather and 9 statistic presence in the sediments that 9 synthesize all the different parts in Porter-Cologne, and 10 elemany standards. I guess cleanup levels or 11 cleanup standards. I guess cleanup levels will be 14 fetts the water quality in the area and affects the 12 word, 12 If that level of nonpollution is not 13 92-49 does say that cleanup levels will be 13 background, you still have discretion to roquire that 14 set at background as possible. 15 including background, you shou the discretion to 16 background as possible. 16 incretion background as possible. 16 background as possible. 18 Devond that, you have the discretion to 19 The part about not telling the discharger 19 demand as much cleanup as in reasonable, and that is 20 isbarger that they need to clean up to a cleanup to a cleanup to a singta as possible. What's the commatiant get a singta as 21 but we can't meessarily fet (them that they have to do it 23 persists. 22 tesharger that they need to clean up to acleave a singta as possible. What's the carea that is incare and maxinum extent practicable, si	6	we really should be implementing?	6	because you're dealing with a situation where the			
9 synthesize all the different parts in Porter-Cologne, and 10 9 affects the water quality in the area and affects the 11 10 leaved us a guideline for setting eleavup levels or 12 10 Performation is not 13 10 12 word. 11 If that level of nonpollution is not 14 12 13 92-49 does may that eleanup levels will be 14 14 Leanup go beyond the nonpollution level up to and 15 15 sade upon and I think I put if in your documents quite 14 a few times, and there's a laundry list of things that you 16 16 16 orosider when setting cleanup a levels close to 17 including background. In other works, remove - yource 16 16 discharger up as in sanonhole, and that is 16 16 16 17 Ispace and there's a laundry list of things that you 16 16 16 16 16 onside a smuch cleanup as is reasonable, and that is 16 16 16 16 16 discharger up as in the yold that when have to do it 16 16 16 16 16 discharger up as in sanonhole, and that is 16 16 16 16 16 orenoth of that method.	7	MR. RODRIGUEZ: I should say, a lot of those are	7	pollutants are not so much in the water column as in the			
10 be used as a guideline for setting cleanup levels or 10 beneficial uses to include the benthic communities and so 11 cleanup standards. I guess cleanup levels will be 11 forth and so on. 11 13 92-49 does say that cleanup levels will be 13 background, you still have dissection to require that 14 set at background as a close to background as possible. 14 cleanup so beyond the nonpollution level up to and 15 background as possible. 15 including background. In other words, remove - you're 16 background as possible. 18 background as possible. 18 17 the part about not telling the discharger 19 demand as much cleanup as is reasonable, and that is 16 borts or cleanu p is trac, and join Richards are an interry in a tracessarily tell them that they have to do it 21 reasolution 92-49. If the discharger cannot achieve a 12 sign this method or that method. 23 persits. 24 cleanup stanuady they take to do it 18 forkanary tell them that they have to do it 23 persits. 24 cleanup tell the sin this kink in there 2 yossible. What's the canonable and that is linked in there 25 of reasonable	8	summarized in 92-49. 92-49, the intent is to gather and	8	sediments, and it's their presence in the sediments that			
11 clearup standards. I guess clearup levels is the correct 11 forth and so on. 12 Word. 11 forth and so on. 13 92-49 does say that clearup levels will be 13 background, you sill have discretion to require that 14 set at background or as close to background as possible. 14 clearup go beyond the nonpollution level up to and 15 background or as close to background as possible. 16 directed to get the water to be clean. It has to go back 16 background so possible. 18 Beyond the nonpollution level up to and 16 background so possible. 19 Beyond the nonpollution 18 17 to be point at which it's not polluticd. 18 Beyond the nonpolluticd level, then the discharger 10 work oclean up is true, and John Richards can interrupt me 20 an interpretation that the state board made in 21 fispack interthe method. 22 clearup to the nonpolluted level, then the pollution 23 uwe can't necessarily tell them that they have to do it 23 pollution set 24 fistakground levels of water quality work or as high as 19 4 acarmin arount of subjective judgment. Inthe	9	synthesize all the different parts in Porter-Cologne, and	9	affects the water quality in the area and affects the			
12 word 12 If that level of nonpollution is not 13 92-49 does say that cleanup levels will be 14 leanup go beyond the nonpollution level up to and 15 based upon and I think I put it in your documents quite 14 cleanup go beyond the nonpollution level up to and 16 a few times, and there's a laundry list of things thar you 15 including background. In other words, remove you're 16 aced to consider when asting cleanup as levels close to 16 directed to get the water to be clean. It has to go back 17 to post at wich is 'not polluted. 18 Beyond that, you have the discretion to 19 how to clean up is true, and John Richards can interrupt term 14 cleanup to the nonpolluted level, then the pollution 21 batw cc and 'n the state, and Abar.PR: So T guess I'm still looking for, 25 of reasonable and maximum extent practicable, since that's 22 92-49 says to clean up to background levels or as high as reasonable consider. 14 aterm that we also face very often? 24 92-49 says to clean up to background levels or as high as reasonable and maximum extent practicable is 25 25 regarding conomics? MR.RCHARDS: Reasonableness. 14 aterm that we also face v	10	be used as a guideline for setting cleanup levels or	10	beneficial uses to include the benthic communities and so			
13 92-49 does say that cleanup levels will be 13 background or as cleas to background is possible 14 et at background or as cleas to background is possible 14 cleanup go beyond the nonpollution level up to and 16 a few times, and there's a laundry list of things that you 16 directed to get the water to be clean. It has to go back 17 need to consider when setting cleanup as levels close to 17 to be point at which it's not polluted. 18 background as possible. 18 Beeyond thut, you have the discretion to 19 own to clean up is true, and John Richards can interrupt me 20 an interpretation that the state board made in 21 discharger that they need to clean up to acertain level, 22 cleanup to the nonpolluted level, then the pollution 23 but we can't necessarily tell them that they have to do it 24 cleanup to the nonpolluted level, then the pollution 24 toright is method. 25 of reasonable and maximum extent practicable, since that's 25 possible. What's the caveat that is linked in there 2 CLAIMMAN BAGLIN: what's the campanison and meaning 26 sary, "For the best water quality which is reasonable, 4 determining what is reasonable, you would look at tho <t< td=""><td>11</td><td>cleanup standards. I guess cleanup levels is the correct</td><th>11</th><td>forth and so on.</td></t<>	11	cleanup standards. I guess cleanup levels is the correct	11	forth and so on.			
14 set at background or as close to background as possible. 14 clearup go beyond the nonpollution level up to and 15 based upon - and 1 thick 1 put it in your documents quite 15 including background. In other works, remove - you're 16 a few times, and ther's a laundry list of things that you documents quite 16 including background that, you have the discretion to 17 need to consider when setting cleanup as levels close to 18 Beyond that, you have the discretion to 18 background as possible. 18 Beyond that, you have the discretion to 19 often and as much list of cleanup to a certain level, 18 Beyond that, you have the discretion to 14 discharger that they need to cleanup to a certain level, 12 Resolution 92-49. If the discharger cannot achieve a 12 discharger that they need to cleanup to a certain level, 23 persists. 2 frammatonic discretion probins and meaning 25 of reasonable and maximum extent practicable, since that's 2 possible. What's the careand this section to you. It frammatored, comonic. 3 3 exercise a certain amount of subjective y udgment. And 4 decemming what is neasonable, you would loaker the 3 <	12	word.	12	If that level of nonpollution is not			
15 based upon and I think I put it in your documents quite a few times, and there's a laundry list of things that you need to consider when setting cleanup as levels close to background as possible. 15 including background. In other words, remove you're 16 18 background as possible. 16 directed to get the water to be clean. It has to go back 17 19 The part about not telling the discharger 16 16 directed to get the water to be clean. It has to go back 18 19 The part about not telling the discharger 19 19 demand as much cleanup as is reasonable, and that is 20 20 isischarger that they noed to clean up to a certain level, 20 20 cleanup to the nonpolluted level, then the pollution 23 21 for neestord or that method. 22 cleanup to the nonpolluted level, then the pollution 23 25 CHAIRMAN BAGLIN: So I guess I'm still looking for, 24 Page 24 24 26 orsider when sequent, fag. 26 orsider when sequent that is linked in there 27 2 MR. RICHARDS: Reasonableness. 26 14 at mern that we also face very often? 28 Page 24 27 fackground levels of water quality which is reasonable, 26 considering all demands being made, and to be made on thos 27 14 deformining what is reasonable got would look at the 28 deformining what is reasonable got would lo	13	92-49 does say that cleanup levels will be	13	background, you still have discretion to require that			
16 a few times, and there's a laundry list of things that you 16 directed to get the water to be clean. It has to go back 17 need to consider when setting cleanup as levels close to 17 to the point at which it's not polluted. 18 background as possible. 18 Beyond that, you have the discretion to 19 The part about not telling the discharger 19 demand as much cleanup as is reasonable, and that is 20 how to clean up is true, and John Richards can interrupt me 21 Resolution 92-49. If the discharger cannot achieve a 21 its incorrectly. We can tell the shipyards or any 21 Resolution 92-49. If the discharger cannot achieve a 22 cleanup is true, and John Richards can interrupt me 22 cleanup to that. you have the discretion to 23 but we can't necessarily tell them that they have to do it 23 persists. 24 using this method. 24 cleanup to background levels or as high as 25 2 possible. What's the cannot achieves. 4 deforming what is casonable, so: 7 3 regarding coonomics? 4 deforming what is casonable, so: 7 4 deforming what is casonable, so: 6 6	14	set at background or as close to background as possible	14	cleanup go beyond the nonpollution level up to and			
17 need to consider when setting eleanup as levels close to 17 to the point at which it's not polluted. 18 beckground as possible. 18 Beyond that, you have the discretion to 19 The part about not telling the discharger 19 demand as much cleanup as is reasonable, and that is 20 bw to clean up is true, and John Richards can interrupt me 20 a interpretation that the state board made in 21 if 1 speak incorrectly. We can tell the shipyards or any 21 cleanup to the nonpolluted level, then the pollution 22 but we can't necessarily tell them that they have to do it 22 cleanup to the nonpolluted level, then the pollution 23 with is method or that method. 23 certain amount extent practicable, since that's 24 using this method or that method. 24 CHAIRMAN BAGLIN: So I guess I'm still looking for, 25 of reasonable, and there 24 CHAIRMAN BAGLIN: Rot I guess I'm still looking for, 25 meret at mate we also face very ofcn? Page 24 1 a term that we also face very offen? 2 MR. RICHARDS: Reasonable, and the sesonable, and that ellow you to 3 cereatian amount of subjective guess I'm still obving i'm state seconable, you would lock at all of the factors that Mr. Minan mentioned, cononmic	15	based upon and I think I put it in your documents quite	15	including background. In other words, remove you're			
18 background as possible. 18 Beyond that, you have the discretion to 19 The part about not telling the discharger 19 demand as much cleanup as is reasonable, and that is 20 if I speak incorrectly. We can tell the shipyards or any 21 an interpretation that the state board made in 21 discharger that hey need to clean up to a certain level, 22 cleanup to the nonpolluted level, then the pollution 22 using this method or that method. 23 persists. 23 out we can't necessarily tell them that they have to do it 23 cHAIRMAN BAGLIN: So I guess I'm still looking for, 25 of reasonable and maximum extent practicable, since that's 24 92-49 says to clean up to background levels or as high as 1 a term that we also face very offen? Page 24 3 regarding conomics? 3 certrize acertain amount of subjective judgment. fat 4 for factors find MINAN: I can read this section to you. If 5 for factors that Mr. Minan mentioned, economic 6 considering all demands being made, and to be made on thoe start method what the factors. for factors that Mr. Minan mentioned, economic 11 MR. RICHARDS:	16	a few times, and there's a laundry list of things that you	16	directed to get the water to be clean. It has to go back			
19 The part about not telling the discharger 19 demand as much cleanup as is reasonable, and that is 20 how to clean up is true, and John Richards can interrupt me 20 an interpretation that the state board made in 21 if I speak incorrectly. We can tell the shipyards or any 21 Resolution 92-49. If the discharger cannot achieve a 22 discharger that they need to clean up to a certain level, 21 Resolution 92-49. If the discharger cannot achieve a 23 but we can't necessarily tell them that they have to do it 23 gensitie. 22 24 using this method or that method. 23 gensitie. 24 25 CHARMAN BAGLN: So I guess I'm still looking for, 25 f reasonable and maximum extent practicable, since that's 2 possible. What's the caveat that is linked in there 2 m.R. RICHARDS: Rit's the terms that allow you to 3 regarding economics? 4 determining what is reasonable, you would look as all of 4 says, "For the best water quality which is reasonable, 6 considering all demands being made, and to be made on the 7 if background levels of water quality which is reasonable, 7 f and the maximum extent practicable is 12	17	need to consider when setting cleanup as levels close to	17	to the point at which it's not polluted.			
20 how to clean up is true, and John Richards can interrupt me 20 an interpretation that the state board made in 21 if I speak incorrectly. We can tell the shipyards or any 22 cleanup to the onopolluted level, then the pollution 22 but we can't necessarily tell them that they have to do it 23 persists. 24 using this method or that method. 24 CHAIRMAN BAGLIN: What's the comparison and meaning. 25 Of reasonable and maximum extent practicable, since that's Page 24 26 possible. What's the caveat that is linked in there 2 MR. RICHARDS: Reasonableness. 3 regarding economics? 1 a term that we also face very often? 4 MR. RICHARDS: Reasonableness. 1 a term that we also face very often? 6 says, "For the best water quality cannot be restored 7 if background levels of water quality cannot be restored 10 detrimental, economic and social, tangible and intangible." 11 And the maximum extent practicable is 12 CHAIRMAN BAGLIN: Very clear. 11 And the maximum extent practicable is 13 MR. RICHARDS: And that helpful guidance comes out 16 is practicable. And that degends on the extent of the pollution	18	background as possible.	18	Beyond that, you have the discretion to			
21 if J speak incorrectly. We can tell the shipyards or any 21 Resolution 92-49. If the discharger cannot achieve a 22 discharger that they need to clean up to a certain level, 22 cleanup to the nonpolluted level, then the pollution 23 but we can't necessarily tell them that they have to do it 23 persists. 24 using this method or that method. 23 persists. 25 CHARMAN BAGLIN: So I guess I'm still looking for, 25 of reasonable and maximum extent practicable, since that's 2 possible. What's the careaut that is linked in there 3 exercise a certain amount of subjective judgment. In 3 regarding economics? 4 determining what is reasonable, you would look at all of 4 says, "For the best water quality which is reasonable, 6 centrain amount of subjective judgment. In 6 says, "For the best water quality cannot be restored 6 centrain and the total values involved, beneficial and 10 determining what is reasonable, sout and social, tangible and intangible." 1 1 And the maximum extent practicable is 12 CHAIRMAN BAGLIN: It helps. 12 cesantially the same kind of analysis that you would look at the 14 of one of the ea	19	The part about not telling the discharger	19	demand as much cleanup as is reasonable, and that is			
22 discharger that they need to clean up to a certain level, 23 but we can't necessarily tell them that they have to do it 23 persists. 24 using this method or that method. 23 persists. 24 CHAIRMAN BAGLIN: So I guess I'm still looking for, 25 of reasonable and maximum extent practicable, since that's 25 CHAIRMAN BAGLIN: So I guess I'm still looking for, 26 of reasonable and maximum extent practicable, since that's 2 possible. What's the caveat that is linked in there Page 24 3 regarding economics? MR. RICHARDS: Reasonableness. 1 a term that we also face very often? 4 MR. RICHARDS: casonableness. 5 the factors that Mr. Minan mentioned, economic 6 says, "For the best water quality cannot be restored 7 statter duality often are accounting what is reasonable, you would look at the 9 waters and the total values involved, beneficial and to detrimental, economic and social, tangible and intangible." 1 And the maximum extent practicable is 12 CHAIRMAN BAGLIN: The helps. 12 casentially the same kind of analysis that you would have 13 MR. RICHARDS: And that helpful guidance comes out 13 to do. It requires you to again balance all of these	20	how to clean up is true, and John Richards can interrupt me	20	an interpretation that the state board made in			
23 but we can't necessarily tell them that they have to do it 23 persists. 24 using this method or that method. 24 CHAIRMAN BAGLIN: What's the comparison and meaning. 25 CHAIRMAN BAGLIN: So I guess I'm still looking for, 25 of reasonable and maximum extent practicable, since that's 26 Page 24 Page 24 27 possible. What's the caveat that is linked in there 1 a term that we also face very often? 2 possible. What's the caveat that is linked in there 2 MR. RICHARDS: Reasonableness. 3 regarding economics? 3 exercise a certain amount of subjective judgment. In 4 MR. RICHARDS: Reasonableness. 4 determining what is casonable, sing made, and to be made on those 5 6 says, "For the best water quality which is reasonable, of the total values involved, beneficial and 6 considerations, improvement 7 7 attention that belpful guidance comes out 11 And the maximum extent practicable is 6 12 CHAIRMAN BAGLIN: It helps. 12 considerations, ind that belpful guidance comes out 13 to do. It requires you to again balance all of these 14 of one of the early sections of the Porter-C	21	if I speak incorrectly. We can tell the shipyards or any	21	Resolution 92-49. If the discharger cannot achieve a			
24 using this method or that method. 24 CHAIRMAN BAGLIN: What's the comparison and meaning. 25 Of reasonable and maximum extent practicable, since that's 26 Page 22 1 92-49 says to clean up to background levels or as high as 1 2 possible. What's the caveat that is linked in there 2 3 regarding economics? 2 4 MR.RICHARDS: Reasonableness. 4 5 MR.MNAN: I can read this section to you. It 5 6 says, "For the best water quality cannot be restored 6 7 if background levels of water quality cannot be restored 7 8 considering all demands being made, and to be made on those 9 9 waters and the total values involved, beneficial and 10 10 detrimental, economic and social, tangible and intangible." 11 And the maximum extent practicable is 12 CHAIRMAN BAGLIN: I thelps. 11 And the maximum extent practicable is 13 MR.RICHARDS: And that helpful guidance comes out 13 the maximum extent practicable is 14 of one of the early sections of the Porter-Cologne Act that 14 considerations and ab	22	discharger that they need to clean up to a certain level,	22	cleanup to the nonpolluted level, then the pollution			
25 CHAIRMAN BAGLIN: So I guess I'm still looking for, 25 of reasonable and maximum extent practicable, since that's 2 Page 24 1 92-49 says to clean up to background levels or as high as 1 a term that we also face very often? 2 possible. What's the caveat that is linked in there 2 MR. RICHARDS: It's the terms that allow you to 3 regarding cconomics? 3 exercise a certain amount of subjective judgment. In 4 MR. RICHARDS: Reasonableness. 4 determining what is ceasonable, you would look at all of 5 MR. MINAN: 1 can read this section to you. It 5 the factors that Mr. Minan mentioned, economic 6 says, "For the best water quality cannot be restored 7 if atthe water quality or sedmant countion, mprovement 8 considering all demands being made, and to be made on those 9 maint terms of the heard form and the state or all obset made on those 10 detrimental, economic and social, tangible and intangible." 1 And the maximum extent practicable is 12 CHAIRMAN BAGLN: It helps. 11 And the maximum extent practicable is 13 MR. PIERSALL: Very clear. 11 And the maximum extent practicable is 14	23		23	persists.			
Page 22Page 22192-49 says to clean up to background levels or as high as1a term that we also face very often?2possible. What's the caveat that is linked in there3regarding economics?3regarding economics?3extercise a carchia monunt of subjective judgment. In4MR. RICHARDS: Reasonableness.4determining what is reasonable, you would look at all of5MR. MINAN: I can read this section to you. It5the factors that Mr. Minan mentioned, economic6says, "For the best water quality cannot be restored6considering all demands being made, and to be made on those9waters and the total values involved, beneficial and6econsiderations.10detrimental, economic and social, tangible and intangible."10And the maximum extent practicable is12CHAIRMAN BAGLIN: It helps.11And the maximum extent practicable is13MR. RICHARDS: And that helpful guidance comes out13to do. It requires you to again balance all of these14of one of the early sections of the Porter-Cologne Act that14considerations and achieve the greatest amount of cleanup15sort of sets the general state policy in favor of having15and the greatest restoration of background conditions that16cleanu water.17The statute under which you exercise your1817The statute under which you exercise your18and so forth.18cleanup af least of the keyel that you have got to require2and so forth.<	24	using this method or that method.	24	CHAIRMAN BAGLIN: What's the comparison and meaning			
1 92-49 says to clean up to background levels or as high as 1 a term that we also face very often? 2 possible. What's the caveat that is linked in there 2 MR. RICHARDS: It's the terms that allow you to 3 regarding economics? 3 exercise a certain amount of subjective judgment. In 4 MR. RICHARDS: Reasonableness. 4 determining what is reasonable, you would look at all of 5 MR. MINAN: I can read this section to you. It 5 the factors that Mr. Minan mentioned, economic 6 says, "For the best water quality which is reasonable, 6 considerations, the cost of cleanup, the incompatible effect 7 if background levels of water quality cannot be restored 8 are deliar spent an achieving it. You would look at the 9 waters and the total values involved, beneficial and 9 in afther water quality or softment condition, improvement 10 detrimental, economic and social, tangible and intangible." 11 And the maximum extent practicable is 12 CHAIRMAN BAGLIN: It helps. 12 essentially the same kind of analysis that you would have 13 of one of the early sections of the Porter-Cologne Act that 14 considerations, and achieve the greatest amount of leanup 14 <td>25</td> <td>CHAIRMAN BAGLIN: So I guess I'm still looking for,</td> <th>25</th> <td>of reasonable and maximum extent practicable, since that's</td>	25	CHAIRMAN BAGLIN: So I guess I'm still looking for,	25	of reasonable and maximum extent practicable, since that's			
2possible. What's the caveat that is linked in there2MR. RICHARDS: It's the terms that allow you to3regarding economics?3exercise a certain amount of subjective judgment. In4MR. RICHARDS: Reasonableness.4determining what is reasonable, you would look at all of5MR. MINAN: 1 can read this section to you. It5the factors that Mr. Minan mentioned, economic6says, "For the best water quality which is reasonable,6considering all demarks being made, and to be made on those9waters and the total values involved, beneficial and7of either water quality anot be restored10detrimental, economic and social, tangible and intangible."11And the maximum extent practicable is11MR. PIERSALL: Very clear.11And the maximum extent practicable is12CHAIRMN BAGLIN: It helps.12essentially the same kind of analysis that you would have13sort of sets the general state policy in favor of having15and the greatest restoration of background conditions that16clean water.16is practicable. And that depends on the available17The statute under which you exercise your17technology, and it depends on the exet of the pollution18cleanup and abatement authority gives you the authority to18and so forth.19require cleanup of wastes and the abatement of the19CHAIRMAN BAGLIN: There seems to be some presence20consequences of discharges of waste which would include20of evidence that the sediment in the are		Page 22		Page 24			
3regarding economics?3exercise a certain amount of subjective judgment. In4MR. RICHARDS: Reasonableness.4determining what is reasonable, you would look at all of5MR. MINAN: I can read this section to you. It5the factors that Mr. Minan mentioned, economic6says, "For the best water quality which is reasonable,6considering all demands being made, and to be made on those7if background levels of water quality cannot be restored7at all of the factors that Mr. Minan mentioned, economic8considering all demands being made, and to be made on those9atter water quality or sediment condition, improvement9waters and the total values involved, beneficial and9atter water quality or sediment condition, improvement10detrimental, economic and social, tangible and intangible."10considerations.11MR. PIERSALL: Very clear.11And the maximum extent practicable is12CHAIRMAN BAGLIN: It helps.12cssentially the same kind of analysis that you would have13of one of the early sections of the Porter-Cologne Act that14to do. It requires you to again balance all of these16clean water.15and the greatest restoration of background conditions that16clean water.16is practicable. And that depends on the extent of the pollution18cleanup and abatement authority gives you the authority to18and so forth.19require cleanup of wastes and the abatement of the19CHAIRMAN BAGLIN: There seems to be some	1	92-49 says to clean up to background levels or as high as	1	a term that we also face very often?			
4MR.RICHARDS: Reasonableness.4determining what is reasonable, you would look at all of5MR.MINAN: I can read this section to you. It5the factors that Mr. Minan mentioned, economic6says, "For the best water quality which is reasonable,6considerations, the cost of champ, the incremental level7if background levels of water quality cannot be restored7if cillue water quality or suffment couldition, improvement8considering all demands being made, and to be made on those8are reliable spent on achieving it. You would look at the9waters and the total values involved, beneficial and9iterificance of the spent on achieving it. You would look at the10detrimental, economic and social, tangible and intangible."10considerations.11MR.PIERSALL: Very clear.11And the maximum extent practicable is12CHAIRMAN BAGLIN: It helps.12essentially the same kind of analysis that you would lave13MR.RICHARDS: And that helpful guidance comes out13to do. It requires you to again balance all of these14of one of the early sections of the Porter-Cologne Act that14considerations and achieve the greatest amount of cleanup15sort of sets the general state policy in favor of having15and the greatest restoration of background conditions that16cleanup and abatement authority gives you the authority to18and so forth.19require cleanup of wastes and the abatement of the19CHAIRMAN BAGLIN: There seems to be some presence20<	2	possible. What's the caveat that is linked in there	2	MR. RICHARDS: It's the terms that allow you to			
5MR MINAN: I can read this section to you. It5the factors that Mr. Minan mentioned, economic6says, "For the best water quality which is reasonable,6considering all demands being made, and to be made on those7if background levels of water quality cannot be restored7of either water quality or sediment condition, improvement8considering all demands being made, and to be made on those8ner dollar spent on achieving it. You would look at the9waters and the total values involved, beneficial and9numificance of the baseficial use, all these10detrimental, economic and social, tangible and intangible."10considerations.11MR PIERSALL: Very clear.11And the maximum extent practicable is12CHAIRMAN BAGLIN: It helps.12cesentially the same kind of analysis that you would have13of one of the early sections of the Porter-Cologne Act that14of one of the early sections of the Porter-Cologne Act that16clean water.15sort of sets the general state policy in favor of having1516clean water.16is practicable. And that depends on the available17The statute under which you exercise your17technology, and it depends on the extent of the pollution18clean up and abatement authority gives you the authority to18and so forth.19require cleanup of wastes and the abatement of the19CHAIRMAN BAGLIN: There seems to be some presence20consequences of discharges of waste which would include21<	3	regarding economics?	3	exercise a certain amount of subjective judgment. In			
6says, "For the best water quality which is reasonable,6considerations, the cost of clearup, the incremental level7if background levels of water quality cannot be restored7of either water quality or sediment condition, improvement8considering all demands being made, and to be made on those8per dollar spent on achieving it. You would look at the9waters and the total values involved, beneficial and9settimental, economic and social, tangible and intangible."10detrimental, economic and social, tangible and intangible."10considerations.11MR PIERSALL: Very clear.11And the maximum extent practicable is12CHAIRMAN BAGLIN: It helps.12essentially the same kind of analysis that you would have13to do ne of the early sections of the Porter-Cologne Act that14of one of the searel state policy in favor of having1516clean water.16is practicable. And that depends on the available1617The statute under which you exercise your17technology, and it depends on the extent of the pollution18and so forth.19CHAIRMAN BAGLIN: There seems to be some presence20consequences of discharges of waste which would include21it is toxic. That perhaps is rather tangible.21To achieve that, you have got to require22As we're making any determination on the22To achieve that, you have got to require23As we're making any determination on the23the water column, such as acid or a dissolved pollutant o	4		4				
7if background levels of water quality cannot be restored7of either water quality or setiment condition, improvement8considering all demands being made, and to be made on those9per dollar spent on achieving it. You would look at the9waters and the total values involved, beneficial and10detrimental, economic and social, tangible and intangible."1011MR. PIERSALL: Very clear.11And the maximum extent practicable is12CHAIRMAN BAGLIN: It helps.12essentially the same kind of analysis that you would have13MR. RICHARDS: And that helpful guidance comes out13to do. It requires you to again balance all of these14of one of the early sections of the Porter-Cologne Act that14considerations and achieve the greatest amount of cleanup15sort of sets the general state policy in favor of having15and the greatest restoration of background conditions that16clean water.16is practicable. And that depends on the available17The statute under which you exercise your17technology, and it depends on the extent of the pollution18cleanup and abatement authority gives you the authority to18and so forth.19require cleanup of wastes and the abatement of the19CHAIRMAN BAGLIN: There seems to be some presence20consequences of discharges of waste which would include21tis toxic. That perhaps is rather tangible.21To achieve that, you have got to require22As we're making any determination on the22the wa	5		5	the factors that Mr. Minan mentioned, economic			
8considering all demands being made, and to be made on those8per dollar spent on achieving it. You would look at the9waters and the total values involved, beneficial and9significance of the beneficial use, all these10detrimental, economic and social, tangible and intangible."10considerations.11MR. PIERSALL: Very clear.11And the maximum extent practicable is12CHAIRMAN BAGLIN: It helps.12essentially the same kind of analysis that you would have13MR. RICHARDS: And that helpful guidance comes out13to do. It requires you to again balance all of these14of one of the early sections of the Porter-Cologne Act that14considerations and achieve the greatest amount of cleanup15sort of sets the general state policy in favor of having15and the greatest restoration of background conditions that16clean water.16is practicable. And that depends on the available17The statute under which you exercise your17technology, and it depends on the extent of the pollution18cleanup and abatement authority gives you the authority to18and so forth.19require cleanup of wastes and the abatement of the19CHAIRMAN BAGLIN: There seems to be some presence20consequences of discharges of waste which would include20of evidence that the sediment in the areas that we're21taking about is not satisfactory for beneficial use, that22To achieve that, you have got to require23As we're making any determination on the <td>6</td> <td>· · · · · · · · · · · · · · · · · · ·</td> <th>6</th> <td></td>	6	· · · · · · · · · · · · · · · · · · ·	6				
9waters and the total values involved, beneficial and detrimental, economic and social, tangible and intangible."9significance of the beneficial use, all these10detrimental, economic and social, tangible and intangible."10considerations.11MR. PIERSALL: Very clear.11And the maximum extent practicable is12CHAIRMAN BAGLIN: It helps.12essentially the same kind of analysis that you would have13MR. RICHARDS: And that helpful guidance comes out13to do. It requires you to again balance all of these14of one of the early sections of the Porter-Cologne Act that14considerations and achieve the greatest amount of cleanup15sort of sets the general state policy in favor of having15and the greatest restoration of background conditions that16clean water.16is practicable. And that depends on the available17The statute under which you exercise your17technology, and it depends on the extent of the pollution18cleanup and abatement authority gives you the authority18and so forth.19require cleanup of wastes and the abatement of the19CHAIRMAN BAGLIN: There seems to be some presence20of evidence that, you have got to require21talking about is not satisfactory for beneficial use, that21To achieve that, you have got to require23As we're making any determination on the23the water column, such as acid or a dissolved pollutant of25pursuaded that there is an economic argument, can we also	7		7				
10detrimental, economic and social, tangible and intangible."10considerations.11MR. PIERSALL: Very clear.10considerations.12CHAIRMAN BAGLIN: It helps.11And the maximum extent practicable is13MR. RICHARDS: And that helpful guidance comes out13to do. It requires you to again balance all of these14of one of the early sections of the Porter-Cologne Act that14considerations and achieve the greatest amount of cleanup15sort of sets the general state policy in favor of having15and the greatest restoration of background conditions that16clean water.16is practicable. And that depends on the available17The statute under which you exercise your17technology, and it depends on the extent of the pollution18cleanup and abatement authority gives you the authority18and so forth.19require cleanup of wastes and the abatement of the19CHAIRMAN BAGLIN: There seems to be some presence20consequences of discharges of waste which would include20of evidence that the sediment in the areas that we're21pollution and nuisance.21ti stoxic. That perhaps is rather tangible.22To achieve that, you have got to require23As we're making any determination on the23the water column, such as acid or a dissolved pollutant of25pursuaded that there is an economic, if we are to be25the water column, such as acid or a dissolved pollutant of25pursuaded that there is an economic, argument, can we also	8		8				
11MR. PIERSALL: Very clear.11And the maximum extent practicable is12CHAIRMAN BAGLIN: It helps.12essentially the same kind of analysis that you would have13MR. RICHARDS: And that helpful guidance comes out13to do. It requires you to again balance all of these14of one of the early sections of the Porter-Cologne Act that14considerations and achieve the greatest amount of cleanup15sort of sets the general state policy in favor of having15and the greatest restoration of background conditions that16clean water.16is practicable. And that depends on the available17The statute under which you exercise your17technology, and it depends on the extent of the pollution18cleanup and abatement authority gives you the authority to18and so forth.19require cleanup of wastes and the abatement of the19CHAIRMAN BAGLIN: There seems to be some presence20consequences of discharges of waste which would include20of evidence that the sediment in the areas that we're21To achieve that, you have got to require21talking about is not satisfactory for beneficial use, that22To achieve that, you have got to require23As we're making any determination on the23the water column, such as acid or a dissolved pollutant of25pursuaded that there is an economic, if we are to be25the water column, such as acid or a dissolved pollutant of25pursuaded that there is an economic argument, can we also	9		9				
12CHAIRMAN BAGLIN: It helps.12essentially the same kind of analysis that you would have13MR. RICHARDS: And that helpful guidance comes out13to do. It requires you to again balance all of these14of one of the early sections of the Porter-Cologne Act that14considerations and achieve the greatest amount of cleanup15sort of sets the general state policy in favor of having15and the greatest restoration of background conditions that16clean water.16is practicable. And that depends on the available17The statute under which you exercise your17technology, and it depends on the extent of the pollution18cleanup and abatement authority gives you the authority to18and so forth.19require cleanup of wastes and the abatement of the19CHAIRMAN BAGLIN: There seems to be some presence20consequences of discharges of waste which would include20of evidence that the sediment in the areas that we're21to achieve that, you have got to require21it is toxic. That perhaps is rather tangible.23cleanup at least to the level that would equal the water23As we're making any determination on the24other factors included, such as economic, if we are to be25pursuaded that there is an economic argument, can we also			10				
13MR RICHARDS: And that helpful guidance comes out13to do. It requires you to again balance all of these14of one of the early sections of the Porter-Cologne Act that14considerations and achieve the greatest amount of cleanup15sort of sets the general state policy in favor of having15and the greatest restoration of background conditions that16clean water.16is practicable. And that depends on the available17The statute under which you exercise your17technology, and it depends on the extent of the pollution18cleanup and abatement authority gives you the authority to18and so forth.19require cleanup of wastes and the abatement of the19CHAIRMAN BAGLIN: There seems to be some presence20of evidence that the sediment in the areas that we're2121To achieve that, you have got to require22To achieve that, you have got to require22To achieve that, you have got to require23As we're making any determination on the24quality objectives. So if you had a pollutant that was in24other factors included, such as economic, if we are to be25the water column, such as acid or a dissolved pollutant of25pursuaded that there is an economic argument, can we also		-	11	-			
14of one of the early sections of the Porter-Cologne Act that14considerations and achieve the greatest amount of cleanup15sort of sets the general state policy in favor of having14considerations and achieve the greatest amount of cleanup16clean water.15and the greatest restoration of background conditions that17The statute under which you exercise your16is practicable. And that depends on the available18cleanup and abatement authority gives you the authority to18and so forth.19require cleanup of wastes and the abatement of the19CHAIRMAN BAGLIN: There seems to be some presence20consequences of discharges of waste which would include20of evidence that the sediment in the areas that we're21To achieve that, you have got to require21talking about is not satisfactory for beneficial use, that23Cleanup at least to the level that would equal the water23As we're making any determination on the24quality objectives. So if you had a pollutant that was in24other factors included, such as economic, if we are to be25the water column, such as acid or a dissolved pollutant of25pursuaded that there is an economic argument, can we also		•	12				
15sort of sets the general state policy in favor of having15and the greatest restoration of background conditions that16clean water.16is practicable. And that depends on the available17The statute under which you exercise your16is practicable. And that depends on the available18cleanup and abatement authority gives you the authority to18and so forth.19require cleanup of wastes and the abatement of the19CHAIRMAN BAGLIN: There seems to be some presence20consequences of discharges of waste which would include20of evidence that the sediment in the areas that we're21To achieve that, you have got to require21talking about is not satisfactory for beneficial use, that22To achieve that, you have got to require23As we're making any determination on the23the water column, such as acid or a dissolved pollutant of25pursuaded that there is an economic argument, can we also			13	• • •			
16clean water.16is practicable. And that depends on the available17The statute under which you exercise your16is practicable. And that depends on the available18cleanup and abatement authority gives you the authority to18and so forth.19require cleanup of wastes and the abatement of the19CHAIRMAN BAGLIN: There seems to be some presence20consequences of discharges of waste which would include19CHAIRMAN BAGLIN: There seems to be some presence21pollution and nuisance.20of evidence that the sediment in the areas that we're22To achieve that, you have got to require21talking about is not satisfactory for beneficial use, that23Cleanup at least to the level that would equal the water23As we're making any determination on the24quality objectives. So if you had a pollutant that was in24other factors included, such as economic, if we are to be25the water column, such as acid or a dissolved pollutant of25pursuaded that there is an economic argument, can we also	1			· · ·			
17The statute under which you exercise your17technology, and it depends on the extent of the pollution18cleanup and abatement authority gives you the authority to18and so forth.19require cleanup of wastes and the abatement of the19CHAIRMAN BAGLIN: There seems to be some presence20consequences of discharges of waste which would include20of evidence that the sediment in the areas that we're21pollution and nuisance.21talking about is not satisfactory for beneficial use, that22To achieve that, you have got to require23As we're making any determination on the23quality objectives. So if you had a pollutant that was in24other factors included, such as economic, if we are to be25the water column, such as acid or a dissolved pollutant of25pursuaded that there is an economic argument, can we also							
18cleanup and abatement authority gives you the authority to18and so forth.19require cleanup of wastes and the abatement of the19CHAIRMAN BAGLIN: There seems to be some presence20consequences of discharges of waste which would include19CHAIRMAN BAGLIN: There seems to be some presence20consequences of discharges of waste which would include20of evidence that the sediment in the areas that we're21pollution and nuisance.21talking about is not satisfactory for beneficial use, that22To achieve that, you have got to require21it is toxic. That perhaps is rather tangible.23Cleanup at least to the level that would equal the water23As we're making any determination on the24quality objectives. So if you had a pollutant that was in24other factors included, such as economic, if we are to be25the water column, such as acid or a dissolved pollutant of25pursuaded that there is an economic argument, can we also							
19require cleanup of wastes and the abatement of the consequences of discharges of waste which would include pollution and nuisance.19CHAIRMAN BAGLIN: There seems to be some presence of evidence that the sediment in the areas that we're talking about is not satisfactory for beneficial use, that it is toxic. That perhaps is rather tangible.22To achieve that, you have got to require cleanup at least to the level that would equal the water quality objectives. So if you had a pollutant that was in 2519CHAIRMAN BAGLIN: There seems to be some presence of evidence that the sediment in the areas that we're talking about is not satisfactory for beneficial use, that it is toxic. That perhaps is rather tangible.23As we're making any determination on the other factors included, such as economic, if we are to be pursuaded that there is an economic argument, can we also		· · ·					
 consequences of discharges of waste which would include pollution and nuisance. To achieve that, you have got to require cleanup at least to the level that would equal the water quality objectives. So if you had a pollutant that was in the water column, such as acid or a dissolved pollutant of of evidence that the sediment in the areas that we're talking about is not satisfactory for beneficial use, that it is toxic. That perhaps is rather tangible. As we're making any determination on the other factors included, such as economic, if we are to be pursuaded that there is an economic argument, can we also 							
21pollution and nuisance.21talking about is not satisfactory for beneficial use, that22To achieve that, you have got to require22it is toxic. That perhaps is rather tangible.23cleanup at least to the level that would equal the water23As we're making any determination on the24quality objectives. So if you had a pollutant that was in24other factors included, such as economic, if we are to be25the water column, such as acid or a dissolved pollutant of25pursuaded that there is an economic argument, can we also		-					
To achieve that, you have got to require cleanup at least to the level that would equal the water quality objectives. So if you had a pollutant that was in the water column, such as acid or a dissolved pollutant of the water column, such as acid or a dissolved pollutant of							
 cleanup at least to the level that would equal the water quality objectives. So if you had a pollutant that was in the water column, such as acid or a dissolved pollutant of a pursuaded that there is an economic argument, can we also 		-					
24 quality objectives. So if you had a pollutant that was in 25 the water column, such as acid or a dissolved pollutant of24 other factors included, such as economic, if we are to be 25 pursuaded that there is an economic argument, can we also							
25 the water column, such as acid or a dissolved pollutant of 25 pursuaded that there is an economic argument, can we also							
	23	the water column, such as acto or a dissolved pollutant of	25	pursuaded that there is an economic argument, can we also Page 21 - Page 24			

Page 21 - Page 24

	CondenseIt					
	Page 25		Page 27			
1	ask to have the specificity with that that we do, for	1	he can clean up to this level. Is that			
2	instance, for the biological? And that is just not someone	2	MR. RICHARDS: That would be correct, yes, provided			
3	stating that this is not reasonable, this is not	3	that you achieve a cleanup that goes at least to the point			
4	practicable, but here is the evidence that shows income,	4	where the pollution has been abated, wherever you set that			
5	outflow, expenses, profit	5	level, where the beneficial uses are not being the			
6	MR RICHARDS: Absolutely. You can delve into that	6	quality of the water is necessary to sustain the beneficial			
7	to the maximum extent possible. In fact, you should before	7	uses not being impaired.			
8	you make a determination that something is infeasible or	8	MR. PIERSALL: Beneficial use nonimpairment would			
9	not practicable. You should certainly look at more than a	9	be below the highest level.			
10	bald assertion that this is going to cost a lot.	10	MR. RICHARDS: That's right. That would be the			
11	CHAIRMAN BAGLIN: Any more questions?	11	threshold of pollution, if you will.			
12	MR. PIERSALL: John, if it turns out that it is	12	MS. BLACK: If you take a look, as you go through			
13	practicable to clean up to, say, background levels and that	13	the history and Campbell was decided back in '95 to			
14	there's no evidence that the shipyards in question,	14	the cleanup and abatement order to basically Option 4,			
15	whichever one it would be, can't afford to clean it up,	15	they're all kind of clustered together. What would be the			
16	does that kind of preclude us from doing anything except background levels?	16	incontinuity of deciding one level for shipyards, but then			
17 18	MR. RICHARDS: Let me understand your question	17 18	four and a half years ago it was decided another level within the bay? Do you see what I'm saying? Campbell is			
19	concetly. You're saying that it would be determined that	10	one level, but potentially you have			
20	the Board would find that it is practicable to achieve	20	MR. RODRIGUEZ: I think that's where your			
21	background cleanup, and that there is no evidence that it	20	discretion comes in because you do have that range to pick			
22	would be impracticable for the shipyards to achieve that?	22	from.			
23	MR. PIERSALL: That it would be cost prohibitive.	23	DR. DAY: Following up on that, have we set levels			
	yeah.	24	for the Campbell shipyard?			
25	MR. RICHARDS: Then according to the terms of	25	MR. RODRIGUEZ: Yes.			
-	Page 26		· · · · · · · · · · · · · · · · · · ·			
1	92-49, you would be obligated to require cleanup to	1	Page 28 MS. BLACK: Yes, it's in Option 4.			
2	background.	2	DR. DAY: Campbell is where they're going to build			
3	MR. MINAN: Let me ask, I think, a follow-up to	3	a hotel that's going to support the hallpark; is that the			
4	Frank's question, or it may be Frank's question again in a	4	one? That's the shipyard?			
5	slightly different guise. And that is if we were to	5	MR. RODRIGUEZ: The one next to the convention			
6	establish background levels for NASSCO, say, what	6	center.			
7	precedential value would that determination have on all of	7	DR. DAY: And did we do that on the basis of			
8	the other shipyards in the bay? Would we be required	8	biological tests or just on the chemistry?			
9	similarly to treat any other shipyard in the bay according	9	MR. RODRIGUEZ: No, it was quite a bit of			
10	to the standard of background levels?	10	biological testing, that third option I showed on the last			
11	MR. RICHARDS: Yeah, it would certainly establish a	11	slide where they did a full and comprehensive analysis. And			
12	precedent that for that cleanup, background cleanup was	12	then based on that, we brought it before the Board, maybe			
13	practicable, yes. It would establish a precedent that that	13	some of you, I don't think all of you, and the Board			
14	was an appropriate level of cleanup.	14	decided to set the cleanup level at that AET.			
15	MR. PIERSALL: Then each case you would also have	15	DR. DAY: So assuming Ms. Black's point, at least			
16	to look at it and say, is it economically feasible or	16	logically, in order to avoid full employment for lawyers,			
17	MR. RICHARDS: That's true. Practicability might	17	it would be sensible to start out at least at the same			
18	be affected by site-specific conditions.	18	Campbell level. And then if we find evidence to change it			
19	MR. PIERSALL: It wouldn't necessarily, say, set a	19	up, we might change Campbell as well. But at least they're			
20	precedent to say, okay, we set the background level for	20	all linked together, if that makes some sense.			
21	these because we know they can afford to do it, so	21	MR. RODRIGUEZ: It did make sense.			
22	everybody in the bay has to live by that. As opposed to	22	DR. DAY: It depends on who your lawyer is.			
23	saying, okay, background level is the desired result, but	23	MR. PIERSALL: I don't think that the level we set			
24	this guy for other reasons, whatever, can't afford it,	24	for Campbell sets a hard precedence, if I'm correct. Is			
25	it's not economically feasible, and then if he can do it,	25	that right, John?			

Page 25 - Page 28

	Conde	nse	
	Page 29		Page 31
1	MR. RICHARDS: That's correct. It was based on a	1	biological over there and change their levels.
2	site-specific establishment of the AET levels, but the	2	MR. PIERSALL: That's possible. I think part of
3	Board retains the continuing jurisdiction to reassess the	3	the problem is they had enough financing for that hotel
4	adequacy of those levels and the adequacy of the level of	4	that they were supposed to build there, so they're not
5	cleanup under the principles of 92-49.	5	doing anything. I think that probably has a lot to do
6	MR. PIERSALL: Just a question here, if we decided	6	with it.
7	that we made a mistake on Campbell cleanup, can we go back	7	CHAIRMAN BAGLIN: Now we have another subject
8	and revisit that and say you got to clean it up to	8	emerging. Do you have anything else, Vicente?
9	background levels or to another level?	9	MR. RODRIGUEZ: No.
10	MR. RICHARDS: Yes.	10	CHAIRMAN BAGLIN: I have speaker slips from 12
11	MR. PIERSALL: That's not on the Board right now.	11	individuals who would like to comment on this before us.
12	That's just a question. I'm trying to find out our	12	I'm sure, as you all know, we're sent quite a package ahead
13	parameters.	13	of time that we've got a lot of information on. It would
14	CHAIRMAN BAGLIN: Any more questions right now?	14	be very helpful to us if you would be very specific about
15	MR. RODRIGUEZ: I would just like to add another	15	what you support or do not support. And, also, do not feel
16	clarifying point. When the Campbell numbers were developed	16	inclined that you have to get comfortable at the microphone
17	and selected as the cleanup level, it was made clear in the	17	and spend your entire five minutes there.
18	cleanup and abatement order and to the Board that the	18	What I'd like to do is give the first
19	cleanup numbers derived at Campbell was designed for	19	opportunity to speaking to NASSCO and Southwest Marine, if
20	Campbell, and	20	you'd care to take advantage of that. Mr. Hartnett,
21	MR. PIERSALL: Site specific.	21	NASSCO?
22	MR. RODRIGUEZ: Yes. And the intention was not to	22	MR. CHEE: Chairman Baglin, Mr. Hartnett does not
23	set a precedent for using those numbers at other shipyards.	23	represent NASSCO. Mr. Chee is speaking on behalf of
24	What's happening now is there is no biological data at	24	NASSCO.
25	these other shipyards, and instead of looking at a blank	25	CHAIRMAN BAGLIN: Oh, excuse me.
	Page 30		Page 32
1	wall, we're looking at Campbell shipyards to get an idea at	1	MICHAEL CHEE,
2	these other shipyards.	2	MR. CHEE: Excuse me, I was just trying to clarify
3	DR. DAY: I realize Campbell is not before us, but	3	where the controller was for the presentation. Good
4	since we set levels for Campbell back then, have we done	4	afternoon, my name is Mike Chee. I'm the environmental
5	continued testing or monitoring at Campbell?	5	manager at NASSCO. We're located at Harbor Drive and 28th
6	MR. RODRIGUEZ: There has been monitoring under	6	Street as you've seen on the maps before you today.
7	their NPDES program, but not for biological. There has	7	We would like to thank you for the
8	been no biological testing.	8	opportunity to speak today. Obviously this is a very
9	DR. DAY: And they've been cleaning up.	9	important issue for all of us. The next slide that you'll
10	MR. RODRIGUEZ: No. They are currently in	10	see is a recap of staff's slides where they're pointing out
11	violation of their cleanup and abatement order, and the	11	the specific options that have been proposed within the
12	executive officer issued a notice of violation, I believe	12	packets that you've been presented.
13	it was in August.	13	In addition to those options, I'd like to
14	DR. DAY: I see. I'm only trying to remember,	14	just make a couple of specific comments on those options
15	they're not cleaning up because they're not sure it's	15	and a couple of comments on the biological testing that we
16	final or something like that? Why aren't they cleaning	16	are proposing and that you have before you.
17	up?	17	In addition, the additional biological
18	MR. RODRIGUEZ: We have not gotten an official	18	testing that we're proposing or the toxicity testing, it
19	response from Campbell why they have not cleaned up. They	19	will be conducted on several transects that are extending
20	are working on their response. It has been complicated a	20	out from the remediation area. That is, on lines that
21	bit because the port is now actively involved in the	21	extend out from the remediation area, numerous samples will
22	cleanup at Campbell, and so we're told that the response to	22	be taken and analyzed, and those will be extending out from
23	the notice of violation is being worked together with the	23	the existing remediation area.
24	port.	24	What we would then do is propose to evaluate
25	DR. DAY: Maybe we should do some more testing of	25	the test results of those and determine if the remediation

Page 29 - Page 32

	Conde	-nse	
	Page 33		Page 35
1	boundary is statistically different from the reference	1	data base that was developed by NOAA from various sites
2	station within the bay. Because of the additional samples	2	throughout the United States. They were developed without
3	that are being taken, the remediation area can be expanded	3	regard for actual conditions in San Diego Bay, and, more
4	if required to make sure that we demonstrate protection of	4	importantly, NOAA advises that ERMs are not intended as
5	beneficial uses and water quality. Additionally, the	5	cleanup or remediation targets, and also cautions that ERMs
6	toxicity tests will provide other benefits as we establish	6	are not necessarily predictive of toxicity thresholds.
7	a cleanup standard that's protective of San Diego Bay.	7	As far as Option 1, the Board has determined
8	The biological data will support the	8	cleanup levels that are required to protect beneficial uses
9	establishment of cleanup levels that do, in fact, protect	9	at various times in the past and at various locations, but
10	the beneficial uses and water quality, rather than choosing	10	never at background.
11	an arbitrary chemical value. The testing will also address	11	The Board has tailored cleanup to the
12	the peer review comments that were raised concerning the	12	specific site circumstances. Few examples, Paco terminals,
13	Campbell AETs and the transferring of those AETs to the	13	copper was set at 1,000; Shelter Island, 530. Campbell as
14	shipyards. The testing also uses a toxicity standard that	14	we've heard is at 810. And at Convair Lagoon, dredging
15	has been validated in other areas of the country.	15	didn't take place. A cap was placed over the contamination
16	Additionally, the testing is designed to	16	site.
17	achieve the required level of environmental protection	17	We believe that cleanup to background is not
18	without incurring additional delays or unnecessary costs.	18	legally required, and, more importantly, the key goal is
19	Determining the appropriate remediation level through this	19	the protection of the beneficial uses and the water
20	biological testing is consistent with the prior practices	20	quality.
21	the Board has used in setting cleanup standards.	21	This is a chart that you've seen before from
22	Campbell AET approach, when you add to this	22	staff obviously. I think it is a very effective chart. It
23	approach the biological testing that we're proposing, you	23	shows that the risk of pollutants remaining decrease as you
24	have in our opinion the most timely and the most	24	move more towards the background level. It also shows that
25	cost-effective method to achieve this protection of	25	the risk of sediment degradation increases as you move more
	Page 34		Page 36
1	heneficial uses. The additional testing program is a	1	toward the AET level.
2	comprehensive test program, so that if the initial analysis	2	What's not addressed on this chart is
3	does not confirm the selected cleanup levels will protect	3	toxicity, in other words, the actual biological effects
4	beneficial uses, the outer testing area, as I said, will be	4	that you would see if there was any pollutant remaining in
5	expanded until we reach a satisfactory result.	5	the sediment.
6	Option 3 represents an extrapolation from	6	CHAIRMAN BAGLIN: Mr. Chee, you have gone to six
7	the AET values that have been determined by the Board.	7	minutes already, and I know you gave us a letter on October
8	What this option does is it has the benefit of being more	8	4th that had quite a bit in there. Could you please draw
9	timely than Option 5 and more cost effective than Option 1	9	your remarks to a conclusion.
10	and 2.	10	MR. CHEE: This is the last chart, thank you. If
11	The additional testing that will be	11	you add another arrow onto this chart, starting with the
12	conducted on top of the safety factor is really a	12	"no action," toxicity would tend to decrease as you move up
13	belts-and-suspenders-type of approach. It adds the safety	13	the graph.
14	factor or the cushion that staff has referred to within	14	Option 4 with the additional biological
15	their report to this approach.	15	testing that arc proposed will determine at what point as
16	As far as a site-specific AET, no evidence	16	you move up on that graph that no additional biological
17	has been presented or is available to indicate that the	17	effects are observed. If you go beyond that point, as
18	results from this option would be more reliable as an	18	staff has pointed out, there may be, in fact, environmental
19	indicator of protection of beneficial uses and water	19	harm that's caused.
20	quality than with Option 4. It represents an unnecessary	20	To go further up the graph is wasting
21	additional cost to reach the same conclusion that can be	21	effort, and it's wasting money without any additional
22	supported by the proposed testing. The cost of this study	22	environmental benefit. That is what I meant earlier when I
23	alone could begin to approach the cost of the ultimate	23	referred to cost-effective cleanup.
24	remediation.	24	We believe that with approval of additional
25	ERMs, as staff has pointed out, are from a	25	testing and the work plan, we can start the program within

Page 33 - Page 36

	Conde	nse	
	Page 37		Page 39
1	three weeks. We've already submitted all dredging	1	CHAIRMAN BAGLIN: Your name again, sir.
2	applications to the appropriate agencies, and we continue	2	MR. SACKETT: I'm sorry. This is Richard Sackett
3	to voluntarily work with staff and with the Board to try to	3	again with NASSCO.
4	implement a plan that will protect beneficial uses and	4	I beg to differ somewhat with Attorney
5	water quality.	5	Richards' characterization of the cost issue and the cost
6	We would recommend that the Board adopt	6	analysis. We believe that under 92-49 and the code, the
7	Option 4 and authorize us to do the additional toxicity	7	issue of cost is not an absolute cost. It isn't whether we
8	testing. Thank you.	8	can afford to do it or not.
9	CHAIRMAN BAGLIN: Mr. Minan has a question.	9	The question is what's the most effective
10	MR. MINAN: Actually, I have a couple of questions.	10	use of funds in order to achieve the required environmental
11	I'm trying to get an assessment of the economic impact of	11	benefit. Whereas, if I can achieve the environmental
12	the background cleanup, and there are three areas that I	12	benefit for X dollars, I'm not required to spend
13	don't know whether you're the right person to answer this	13	X-plus dollars to achieve more that isn't required by law
14	or maybe one of your staff or colleagues here today would	14	to restore beneficial uses.
15	be able to help me figure out the economic consequences.	15	The key is what do we have to do to restore
16	First, on your building contracts, do you	16	beneficial uses, and we propose a program that we think
17	have an environmental remediation pass-through provision so	17	will address whether or not beneficial uses are, in fact,
18	that some costs that might be related to remediation would	18	being harmed. There's testing that's going to be done, and
19	be passed through to a contractee with you?	19	that will answer that question.
20	MR. CHEE: I'm really not the right person to be	20	MR. MINAN: I appreciate your position. It would
21	asking that question.	21	be interesting to me to know how you deal with the
22	MR. MINAN: Is there somebody who could answer that	22	remediation costs.
23	from your group? I'd also like to know if you've ever made	23	MR. SACKETT: We'll still do that for you.
24	a claim under any contract for remediation cleanup costs	24	MR. MINAN: There's just one other line of inquiry
25	with any of your contractees.	25	that I have of an economic nature, and that is to what
	Page 38		Page 40
1	MR. SACKETT: Richard Sackett on behalf of National	1	extent do your environmental liability insurance provisions
2	Steel & Ship Building. Mr. Minan, I don't have the	2	permit you to make a claim against your insurance companies
3	answers. What I wanted to promise you is that we do	3	that would, in fact, bear all or a significant portion of
4	have I believe the comment period has been extended for	4	the cost of any remediation, because obviously that would
5	a full week, and I'm writing your questions down. I'll be	5	affect significantly the analysis with regards to certainly
6	glad to respond to those in writing and give you the full answer to those.	6	background levels, not so much with regards to what you are
8	MR. MINAN: I appreciate that. There are a couple	7	proposing.
9	other questions that I have also.	8	So those are three areas in the realm of
10	MR. SACKETT: I'm going resume my seat and write	9 10	economics that would be interesting to me. MR. SACKETT: Got the questions, thank you.
11	them down, thank you.	11	MR. PIERSALL: I have a question. Anybody here to
12	MR. MINAN: The second area that I'm interested in	11	answer it?
13	trying to assess the economic impact to not only you but to	12	It seems to me that for about the past 40
14	any of the other shipyards in this area, is to what extent	13	years you guys have been throwing pollutants in our bay,
15	do you expense as an ordinary business expense, any	15	and my question is why you shouldn't be responsible for
16	remediation costs that you might incur with regards to a	16	cleaning up those pollutants that you put in there, period.
17	project like this, or capitalize those costs, or take	17	MR. CHEE: Couple of thoughts on that. I mean, we
18	advantage of Section 198 of the Internal Revenue Code	18	heard in the earlier presentations today about the whole
19	provisions, which I alert you are due to expire at the end	19	issue, nonpoint source runoff from the entire community in
20	of this year. So how you deal with these costs as a	20	this area. And while NASSCO obviously has had storm water
21	practical matter certainly would influence my thinking on	21	discharges from our facility, there has been throughout the
22	the issue.	22	entire watershed area, a lot of discharges that would be
23	MR. SACKETT: I do have somewhat of a reply,	23	considered contaminated stormwater.
24	although it's certainly different. And I think I would beg	24	And I think without the controls being in
25	to differ	25	· · · · · · · · · · · · · · · · · · ·
Ĺ			

Page 37 - Page 40

· · · · ·	Conde	nse	ді
	Page 41		Page 43
1	difficult statement to make, that NASSCO has or any other	1	clean up to to protect beneficial uses and water quality,
2	cntity, whether it's a shipyard or not, has been	2	and that was the point that I was trying to make on the
3	discharging continuously for a 40-year time period.	3	difference between a site AET.
4	MR. PIERSALL: I don't think there's any question	4	DR. DAY: Well, I still don't understand, but I'll
5	that they have been. Now, how much they have in addition	5	think about it.
6	to the storm drain problems, I'm not really sure. But I	6	MR. RICHARDS: Mr. Chairman, I'd like to ask
7	think the studies that have been made in that area pretty	7	Mr. Chee a question. If I'm not mistaken, what you're
8	well point to the shipyards being a major discharger in	8	proposing to do is achieve a cleanup that will be not
9	there.	9	significantly different in terms of toxicity and impact on
10	CHAIRMAN BAGLIN: Any other questions for Mr. Chee?	10	beneficial uses than what exists in the bay at large.
11	DR. DAY: First, why do you suggest that your area	11	MR. CHEE: Correct.
12	or your levels should be set just by your own footprint	12	MR. RICHARDS: Which is to say background.
13	rather than by background No. 3, or background No. 2, or	13	MR. CHEE: Correct.
14	background No. 1?	14	MR. RICHARDS: So you are proposing that NASSCO
15	MR. CHEE: Mr. Day, what we were trying to get to	15	would clean up to what amounts to background, not
16	the point of is that there is a point where instead of just	16	necessarily in terms of chemical concentrations, but in
17	looking at chemical values, you need to look at the	17	terms of toxicity, impacts on the environment, diversity of
18	biological effects that are occurring out in the bay,	18	the community, et cetera, et cetera, et cetera.
19	are you, in fact, causing harmful impact to the bay, are	19	MR. CHEE: That is the key point that we don't want
20	you affecting the beneficial uses, are you affecting the	20	to be just assuming a cleanup standard, but determine the
21	water quality.	21	difference between our site and the reference stations from
22	And without doing toxicity testing, we don't	22	a toxicity standpoint, a biological effects standpoint,
23	believe that you can answer that question by just looking	23	that there is no difference
24	at chemical values whether they're at our site or other	24	MR. RICHARDS: So you'd be saying that background
25	sites for a reference. The toxicity testing is a key	25	might differ in terms of concentrations from reference
	Page 42		Page 44
1	component that is currently missing.	1	station 3, but that the outcome of your cleanup would be a
2	DR. DAY: Perhaps I misunderstood your	2	restoration of the level of beneficial uses, the biologic
3	presentation, but I thought you were disputing the choice	3	diversity, the health of the community that would be
4	of the staff to pick as a comparison station No. 3, and you	4	tantamount to background?
5	wanted a station within your own area.	5	MR. CHEE: Yes, it would.
6	MR. CHEE: I don't believe that was part of the	6	MR. PIERSALL: I have a question on that. Maybe
7	presentation. Are you referring to part of the material	7	I didn't understand the connotation of "background." My
8	that we had submitted to you?	8	definition of "background" would be clean up to the point
9	DR. DAY: No. On the slides.	9	where if the shipyards had never been there, what would the
10	MR. CHEE: We didn't argue with the reference	10	background be there.
11	station.	11	In other words, not to go to some point in
12	DR. DAY: I see, okay. I think I also heard,	12	the bay and say, okay, we'll clean up to this level. Now,
13	perhaps again mistakenly, that doing additional	13	that whole cotton-pickin bay is pretty polluted. I
14	bioassays or testing would cost almost as much as the	14	wouldn't cat a fish out of there, or I wouldn't swim in
15	benefits or something to that effect. What was that	15	there at all, anywhere in the bay. And I wouldn't want the
16	statement?	16	cleanup just to keep it at that level.
17	MR. CHEE: It was the statement that as you if you go in now and do build on the work that has been	17	I mean, we got to start somewhere to clean
18 19	done throughout the bay and do biological testing based on	7000	up that bay. If we just clean it up to the level, to the
117	that, you have a certain expense associated with that.	20	highest level it is right now, we'll never get it cleaned. MR. RICHARDS: I think there is certainly a range
	man, you have a contain EXPONSE associated with that.		of conditions that might be deemed background. The
20	-	111	
20 21	If you now go in to developing a	21	
20 21 22	If you now go in to developing a site-specific AET, you're in essence ignoring all existing	22	background conditions that are addressed in the technical
20 21 22 23	If you now go in to developing a site-specific AET, you're in essence ignoring all existing data and starting again from scratch. So your cost jumps	22 23	background conditions that are addressed in the technical report that you've got do not reflect pristine background
20 21 22	If you now go in to developing a site-specific AET, you're in essence ignoring all existing	22	background conditions that are addressed in the technical

Page 41 - Page 44

r	Condenselt				
	Page 45		Page 47		
1	I think you have to make a judgment about	1	r r		
2	what level of background environmental quality, what level	2	be in order to sustain the beneficial uses.		
3	you're going to set to represent background water quality	3	MR. PIERSALL: I don't think that's true.		
4	and background environmental quality.	4	MR. RICHARDS: If that is not true and background		
5	DR. DAY: Doesn't Porter-Cologne refer to	5	is polluted, then this discussion becomes meaningless, and		
6	background as what exists now?	6	the only acceptable cleanup level is cleanup to the		
7	MR. RICHARDS: Porter-Cologne doesn't really refer	7	threshold of pollution or beyond, but the issue of		
8	to background.	8	background becomes mute. You certainly could not set a		
9	DR. DAY: There's some statements I remember	9	cleanup level below the threshold of pollution.		
10	where	10	CHAIRMAN BAGLIN: May I jump in? I think that		
11	MR. RICHARDS: In Section 13304 it simply says that	11	we're learning a lot through this process. A key thing for		
12	you have the authority to require that waste that has been	12	everyone to remember is we have another hour of testimony		
13	discharged be cleaned up, and the presumption of that	13	to come before us, so we might want to save some of our		
14	language is that all of the waste that was discharged	14	ideas and so on at the end, and we can do it especially if		
15	should be cleaned up.	15	we're giving opinions. Hold that, and let's listen to the		
16	It also says that you have the authority to	16	testimony and move ahead if we can.		
17	require abatement of conditions of pollution and nuisance	17	THE REPORTER: Mr. Baglin, can we take five minutes		
18	associated with that discharge. Porter-Cologne does not	18	before we go on to the rest?		
19	define what "background" is, and it leaves it up to you as	19	CHAIRMAN BAGLIN: If we can reconvene at 3:20.		
20	a board. You as a board establish the minimum levels at	20	(Whereupon, a brief recess was taken.)		
21	which pollution the pollution threshold which is where	21	CHAIRMAN BAGLIN: Good afternoon. If we can		
22	water quality objectives are, and that establishes the	22	reconvene the meeting at this point in time, and I am		
23	water quality that's necessary to sustain the beneficial	23	trying to allow those who are representing the shipyards to		
24	uses that you've identified.	24	come up first. Mr. Hartnett, are you representing		
25	And then the state board's	25	I see here now it's the unions of NASSCO employees, so		
	Page 46		Page 48		
1	anti-degradation policy says that where water quality is	1	you're invited to make your comments.		
2	better than it needs to be in order to sustain the	2			
3	beneficial uses, in other words where it's better than the	3	CHRIS HARTNETT,		
4	water quality objectives, you should not allow degradation	4	MR. HARTNETT: Good afternoon, my name is Chris		
5	of water quality below that background level, which is to	5	Hartnett. I'm a representative of the United Waterfront		
6	say but that is the existing background level at some	6	Council that has six unions and the craft workers that work		
7	point in time, and certainly background levels vary over	7	there at NASSCO every day, approximately 2,000 people.		
8	time.	8	I don't know anything about AETs and ERMs.		
9	But you have to make a policy judgment about	9	I do know about the environment that these 2,000 people		
10	which background level you're going to deal with in setting	10	have to put up with every day. As a ship is completed and		
11	something like a background level as the basis for a	11	put into the water, these people work in an open-bottom		
12	cleanup.	12	dinghy, and they are subject to the spray that comes off of		
13	DR. DAY: If I understand the thrust of	13	the ocean.		
14	Mr. Piersall's question, it wouldn't seem to me to be	14	For instance, today when the wind is		
15	reasonable to expect that we would define background to be	15	blowing, they end up ingesting some of that water that		
16	something that we could somehow extrapolate backwards in	16	comes off of the ocean. They put up with the environment		
17	time to be before the Porter-Cologne Act.	17	that NASSCO has them work in every day, and it's not a		
18	MR. PIERSALL: As I stated a while ago, I	18	healthy environment.		
19	wouldn't want to say, okay, are we going to take a point	19	They don't know anything about AETs and		
20	somewhere in that bay and say that's the background when	20	ERMs. All they know is they go to work every day, and they		
21	the bay is polluted. And I don't think we can we	21	put up with this environment. And we would hope that you		
22	probably had a hard time finding a place in that bay to	22	would take heed to the fact and request that and keep		
23	take a sample that would even qualify for the beneficial uses.	23	NASSCO's feet to the fire, and bring the bay back to something that is a plausible working condition for these		
	4000.	24	someting that is a plausible working condition for these		
24 25	MR. RICHARDS: This discussion all is premised on	25	people to work under every day, whereas now it's not. And		

Page 45 - Page 48

· ·	CondenseIt [™]					
	Page 49		Page 51			
1	I thank you very much.	1	summarize some of these points that we'd just like to bring			
2	CHAIRMAN BAGLIN: Thank you, sir. I believe there	2	to your attention, and then concluding remarks by Mr. Dave			
3	are three representatives from Southwest Marine who wish to	3	Mulliken to finish our presentation. Thank you very much.			
4	talk. First I have Shaun Halvax?	4				
5		5	LUCINDA JACOBS,			
6	SHAUN HALVAX,	6	MS. JACOBS: Thank you. We very much appreciate			
7	MR. HALVAX: Yes, thank you very much. Thank you	7	the opportunity to provide comments, and we also understand			
8	Mr. Chairman, members of the Board, my name is Shaun	8	and appreciate the desire of the regulators and the			
9	Halvax, and I manage environmental affairs for Southwest	9	community to protect and improve the beneficial uses of			
10	Marine. My presentation today is not going to take more	10	San Diego Bay.			
11	than 10 or 12 minutes.	11	We've been working with the shipyards for			
12	CHAIRMAN BAGLIN: 10 or 12 minutes? Is that all	12	several years now and with the staff to develop sediment			
13	three of you combined?	13	cleanup approaches for sediments in the bay that are based			
14	MR. HALVAX: Yes.	14	on sound scientific principles. We agree wholeheartedly			
15	CHAIRMAN BAGLIN: We have five minutes per person.	15	with the staff perspective on Options 1 and 2.			
16	MR. HALVAX: Yes, yes, five minutes per person.	16	The cons for these options far outweigh the			
17	Southwest Marine recognizes its	17	benefits, or the cons outweigh the pros. There's no			
18	responsibility to the sediment quality within the leasehold	18	scientific support for either of these options, and no			
19	since its tenancy at the facility which has been about 20	19	other rational scientific conclusion could be reached.			
20	years. Southwest Marine is looking forward to this board	20	However, we also agree with the staff on Option 6. That			
21	resolving and establishing cleanup standards for the	21	is that no action is not appropriate for the bay.			
22	shipyard.	22	We believe that refinement of the approaches			
23	We believe your staff has done a very good	23	embodied in Options 4 and 5 is the appropriate approach to			
24	job in identifying, assessing and illustrating the data	24	take. These approaches integrate site-specific chemical			
25	that has been accumulated to date on the other sites as	25	and biological data to identify no effects cleanup levels			
	Page 50		Page 52			
1	well as Southwest Marine.	1	for the sediments.			
2	There is a significant amount of	2	The refinements that we offer to these two			
3	chemistry-related data at Southwest Marine. I think	3	options address issues with the proposed testing program.			
4	somebody spoke here earlier about the fact that additional	4	There's a wide range of biological tests of varying degrees			
5	biological assessment is being contemplated to coordinate	5	of ecological relevance that are available. The			
6	that chemistry to look at exactly what's going on in the	6	requirement of the proposed requirement for four different			
7	sediments at Southwest Marine.	7	biological tests with nine different assessment endpoints			
8	We would like to briefly overview some	8	is unprecedented for any environmental investigation of			
9	points that talk to and are related to the alternatives and	9	sediments.			
10	the options being presented, and I would also like to	10	Instead we believe that for sites like the			
11	briefly discuss the costs. Southwest Marine has provided	11	shipyards, which have a limited set of chemicals with a			
12	costs to your staff to look at how each option is derived	12	limited potential to bioaccumulate, it's important to			
13	within those costs.	13	factor in ecological relevance of these different			
14	There are several factors, as you can see by	14	biological tests. For example, the larval tests that are			
15	tables 1 and 2. And generally speaking, for Southwest	15	proposed are generally less ecologically relevant than some			
16	Marine, the ERM is approximately three feet of dredging	16	of the other tests, primarily because the larvae that are			
17	throughout the shipyard. The ERM and background are very	17	used in these tests do not live in or on the sediments.			
18	similar at Southwest Marine because we're a relatively	18	In contrast, the direct measurement of the			
19	small facility.	19	life forms that live in and on the sediments is of the			
20	And then the other end of that, the Campbell	20	highest ecological relevance and is also a direct			
21	AET would be approximately four and a half feet of dredging	21	measurement of the most sensitive beneficial use as defined			
22	within a particular isopleth that is in the dredging plan	22	by the staff. These are the types of issues that we think			
23	that's been designed.	23	need to be considered in refining the testing programs			
24 25	With that, I'd like to introduce Ms. Lucinda Jacobs from Exponent Environmental Group who's going to	24	identified in Options 4 and 5.			
25	Jacobs nom Exponent Environmental Group who's going to	25	We also think that refinements to Options 4			

Page 49 - Page 52

	Condenselt				
	Page 53		Page 55		
1	and 5 are preferred over Option 3 with its 20 percent	1	And I think the reason it's helpful to keep		
2	safety factor primarily because they're based on some very	2	that in mind is because that slight significant difference		
3	sound scientific principles rather than an arbitrary safety	3	really implicates a larger body of law, as Mr. Richards		
4	factor.	4	correctly alluded to nuisance concepts. Indeed if we were		
5	I think in the overall cleanup it's also	5	looking for a legislative framework that was on this kind		
6	important to remember that the act of dredging sediments	6	of problem, probably the closest thing I would say would be		
7	has adverse effects that need to be considered as noted by	7	the Federal Superfund Law, not really the Water Code or the		
8	the staff in their report.	8	Federal Clean Water Act.		
9	And, finally, for both the site	9	• And I say that for the very reason that the		
10	characterization and site cleanup, it's important to	10	Federal Superfund Law does contemplate remediation of		
11	balance the net environmental benefits against the costs,	11	environmental problems that is appropriately		
12	and that's been alluded to several times so far.	12	environmentally protective, but in every instance is cost		
13	We will be addressing these issues in	13	effective.		
14	greater detail in our written comments and encourage you to	14	And I forgot which of the board members		
15	seriously consider these views on these technical issues.	15	asked about this question, the issue of cost effectiveness		
16	Thank you.	16	is not simply a black and white issue. It can be		
17	CHAIRMAN BAGLIN: Thank you.	17	effected or regulated on affordiveness or not afforded;		
18		18	that's not the issue. The issue is what is cost effective		
19	DAVE MULLIKEN,	19	and necessary to achieve the environmentally protected		
20	MR. MULLIKEN: Chairman, I'm not sure I can do much	20	result.		
21	to get these microphones any closer to me. I'm too tall.	21	That is the result that Exponent has studied		
22	I'll just speak up.	22	extensively and is recommending here which is, if you will,		
23	Thank you for taking the time to hear from	23	a suite of testing, biological testing as contrasted to		
24	the representatives of Southwest Marine today. I think	24	chemistry testing in order to be able to intelligently		
25	that the message here is that obviously everyone involved	25	determine what is the environmentally beneficial result		
	Page 54		Page 56		
1	in this in the first instance should be applauded for their	1	that is the result that will be consistent with protecting		
2	extensive efforts that's been devoted to this. And I	2	beneficial uses.		
3	should say perhaps not only the effort that's been devoted	3	I think it is important for us to bear in		
4	to it, but the endurance shown by everyone involved in	4	mind that in understanding what those beneficial uses are,		
5	this. This issue has been before the Board for an	5			
6	extensive period of time.	6	none of the operative planning documents contemplate		
7	Whatever decision the Board makes ultimately	7	eliminating shipyards from the face of San Diego Bay.		
8	has to be grounded on good science. But in this context, I	8	The goal here is to achieve what is		
9	submit to you that good science and cost effectiveness or	9	environmentally beneficial to protect beneficial uses of		
10	the cost-effective approach are one and the same.	10	the water and to do so cost effectively. I think the		
11	Mr. Richards correctly reminded you that the	11	direction the staff seems to be going will accomplish that		
12	operative sections of the Porter-Cologne water code that	12	result, and I understand this is a complex topic, but I		
13	drive this say nothing sufficiently specific to constrain	13	think ultimately it's one that is susceptible from being		
14	your decision and tell you what is the correct answer in	14	resolved in an appropriate manner.		
15	black and white terms.	15	We were determined to stick to our time		
16	Indeed I submit that this entire issue is	16	limits here, and so I thought I could perhaps at least in		
17	something that falls into a gray area. When the	17	part take a crack at answering some of the questions that		
18	Porter-Cologne statute was enacted and Section 13304	18	Mr. Piersall and Mr. Minan had addressed to the NASSCO		
19	cleanup and abatement order provision was incorporated into	19	representatives. But to make sure I didn't miss the		
20	this statute, it envisioned abating discharges to water.	20	opportunity, I did want to make two quick comments, if you		
21	It didn't really contemplate, if you will, in the first	21	will, on process issues.		
22	instance the remediation of sediments. We're dealing with	22	You're still in the evidentiary accumulation		
	a sediment remediation here as opposed to a direct	23	process, if you will. The comment period will remain open		
24	discharge to water which is more or less, if you will, the	24	here for another several days. The staff obviously is		
25	natural and more traditional focus of Section 13304.	25	challenged with digesting a lot of material here. I find		

and the second sec

Page 53 - Page 56

${\bf CondenseIt}^{{}^{\rm TM}}$

-	Condenselt				
	Page 57		Page 59		
1	it somewhat unusual that as we proceed to a decision,	1	MS. CAPRETZ: That's fine, if they can understand		
2	you're doing so without the benefit of the staff	2	it. Now I lost my place.		
3	recommending what they think is the right answer.	3	So the basic bottom line for us is that we		
4	Now, I understand in fairness they're trying	4	have a very simple premise here. The shipyards have		
5	to lay out the array of options and do the very best job	5	illegally discharged pollutants into San Diego Bay, and it		
6	they can in analyzing the pros and cons in each of those,	6	is their responsibility to clean them all up. I think		
7	and I think that's very useful. But as the evidentiary	7	Frank Piersall articulated it best by saying just that, and		
8	accumulation process comes to an end, it seems to me it may	8	that is the bottom line point.		
9	be useful that as you deliberate this issue in November,	9	So what I want to do with this graph is sort		
10	that you have the benefit of the staff recommendation.	10	of show you the universe of what we're talking about. What		
11	A second point that I would say, and I will	11	we have unfortunately my numbers are wrong because of		
12	make it clear on this issue that we simply speak for	12	the recent staff report that I received is we have a		
13	Southwest Marine, but when you have enacted a resolution,	13	total for NASSCO of 131,281 cubic yards of contaminated		
14	whatever that may be in Southwest Marine's case, at least	14	sediment. That's the entire universe of contaminated		
15	it's our view that that should then be followed by a	15	sediment.		
16	cleanup and abatement order. I believe that the statutory	16	So the first question for you is so what do		
17	underpinning, if you will, is Section 13304, and that would	17	we do with all this contaminated sediment? Well, first		
18	be the appropriate thing to do.	18	obviously like you guys have been discussing, you look at		
19	Again, I want to make sure we didn't run	19	the law, what does the law say. Contrary or maybe		
20	over our time. If it's appropriate or if the Board wishes,	20	consistent with John Richards, we believe the law is very		
21	I would be happy to take a crack at a couple of questions	21	simple and straightforward. You must clean up to		
22	that perhaps were not fully answered in the previous	22	background unless background levels cannot be restored,		
23	CHAIRMAN BAGLIN: Since the time limit has been	23	"unless" not "or."		
24	extended for written materials to come in, I think we	24	You cannot clean to backgrounds or a lower		
25	prefer that you probably address them in those materials.	25	level of water quality. You must clean to background		
	Page 58		Page 60		
	MR MULLIKEN: Okay. Thank you very much.	1	unless water quality unless background levels cannot be		
2	CHAIRMAN BAGLIN: The next three speakers: Nicole	2	restored. And the way to determine if background levels		
3	Capretz, Cara Franke and Jim Peugh.	3	cannot be restored is to look at the economic and		
4		4	technological feasibility.		
	NICOLE CAPRETZ, MS. CAPRETZ: Good afternoon, I'll pass this out	5	We've seen no analysis done for this		
6	real quick. As I was thinking about what I was going to	6	threshold question, and so for us it's imperative that this		
8	say oh, my name is Nicole Capretz with the Environmental	7	initial question be answered before we even consider adopting cleanup levels that are lower than background.		
9	Health Coalition.	8	But just for argument sake because staff		
10	CHAIRMAN BAGLIN: Can you also describe what's	10	seems to be going along with the legal interpretation that		
11	being passed out.	11	the legal standard is protecting beneficial uses, I'd just		
12	MS. CAPRETZ: Oh, sure. This is a very rudimentary	12	like to draw your attention to the chart. And what we have		
13	graph of my understanding of the issue that will hopefully	12	obviously is showing all the contaminated sediment. On the		
14	clarify our position and why we hold the position we do. I	14	left-hand corner you see the AET values.		
15	don't know if that will accomplish what I'm hoping it will,	15	This is the level at which the shipyards		
16	but maybe it will.	16	would like to clean up. This means that only and my		
17	So, like I said, last night as I was trying	17	numbers again are wrong, and I clarified them with the		
18	to determine how I was going to approach speaking about	18	staff report only 9 percent of the contaminated sediment		
19	this issue, I wanted to try to distill the issue as much as	19	would be removed. This is providing the bare level, the		
20	possible, try to clarify and simplify what the bottom line	20	bare minimum level of protection for beneficial uses of San		
21	is.	21	Diego Bay.		
22	CHAIRMAN BAGLIN: Sorry to interrupt, but since you	22	The AET levels are at the edge of		
23	passed these out, Art has additional copies and if anyone	23	destruction. If the shipyards add any level of a		
24	who is a party to this wishes to see a copy of what was	24	contaminant onto the sediments at that level, they will		
2	\mathbf{r} \mathbf{j} = 1.1.1 = 1.1.2				
25	passed out, you can get one.	25	become acutely toxic. They will be killing marine life.		

11. . . . 15 P. P. B.

Page 57 - Page 60

-						
	Page 61		Page 63			
1	There's no safety factor involved at the AET. So they're	1	not taking the opportunity to remove as much pollution as			
2	not appropriate for cleanup levels.	2	we can. And, again, it is definitely feasible to remove			
3	Then you look at the AET, plus the staff has	3	all the pollution in this circumstance. It is definitely			
4	proposed a 20 percent safety factor. Well, then again,	4	technologically and economically feasible to restore the			
5	my numbers are wrong you're only going to be removing	5	sediment levels to background, and it's imperative that you			
6	13 percent of contaminated sediment. So what about the	6	do that.			
7	rest of the contaminated sediment? What's going to happen	7	And going to the cost issue because that			
8	to the marine life that's still being exposed to elevated	8	seems to be an issue of concern, in our opinion the only			
9	pollutant levels in the sediment?	9	cost to consider is the price San Diego Bay and the marine			
10	We don't know. Science doesn't really	10	life have had to pay from the onslaught of toxic chemicals			
11	answer that question for us. Science gives us tools to	11	that they've been exposed to.			
12	help us predict what might happen, but certainly we don't	12	In addition, let's not forget too that the			
13	know. All we do know is that there's still going to be	13	public has been subsidizing the use and, I would say, the			
14	elevated levels of pollutants in San Diego Bay. That's not	14	abuse of San Diego Bay by the shipyards. Because the			
15	acceptable.	15	shipyards have not once and for NASSCO's case 40 years			
16	The only analogy I can think of in thinking	16	or Southwest Marine's case 20 years ever had to clean up			
17	about this is if there's a patient who has a malignant	17	the sediment that they've contaminated. In addition,			
18	tumor in their body and the doctor says, well, I've spoken	18	they've profited, they've benefited from not having to			
19	to the HMO and we decided that we're going to remove	19	install pollution control technologies to stop that			
20	9 percent of your malignant tumor because that's the most	20	discharge.			
21	cost-effective thing we can do.	21	And, finally, I think it is somewhat			
22	We feel that doing the risk benefit	22	relevant that the shipyards are in an unprecedented level			
23	analysis, that removing 9 percent will insure that you	23	of financial stability right now. I think I included in my			
24	won't die tomorrow, but it will also insure that we'll be	24	letters some articles discussing the contracts that both			
25	able to spend the least amount of money. Well, this is	25	NASSCO and Southwest Marine have received.			
	Page 62		Page 64			
1	shocking. No one would ever accept that as an acceptable	1	These are shipyards that are very			
2	solution for threatening the life of a human.	2	financially secure and very capable of cleaning up all			
3	Look at it in relation to marine life. What	3	of their contamination, and we urge you to do right by			
4	you're saying is that if you use the AET value and you only	4	San Diego Bay and restore the health of this patient.			
5	remove 9 percent of the sediment, then you are still	5	Please restore the levels to background. Thank you.			
6	risking the life of all the marine life in San Diego Bay.	6	MR. PIERSALL: Nicole, what are you proposing as			
7	Well, we find that a morally bankrupt position and not	7	background level? We had this discussion as to what			
8	tenable and certainly not supported by law or the ultimate	8	background level is, and my understanding is you go out to			
9	goals of the Clean Water Act.	9	a spot in the bay and say, okay, here's the reference and			
10	Then you look at ERM levels. They're	10	you restore it to that. It's not necessarily as pristine			
11	getting much higher up on the confidence level. Again,	11	as if the shipyards have never been there.			
12	what these levels are really telling you they don't tell	12	So you're going out to a bay that's polluted			
13	you a certainty of how much toxicity they're going to be	13	and saying, you restore this part to this polluted part.			
14	removing from the bay, but they give you a predicted level.	14	MS. CAPRETZ: They tried to pick the site where			
15	So the ERMS and I have here that they	15	they feel those sediments would be at if the shipyards were			
16	would remove 95 percent of contaminated sediment. In	16	not there. If the shipyards had not polluted that site,			
17	reality the new chart tells me that it would remove	17	this is the level of cleanliness those sediments would be			
18	61 percent. But certainly we're getting to a more	18	at.			
19	protected level.	19	MR. PIERSALL: How do you pick that?			
20	Background is the only level at which we can	20	MS. CAPRETZ: Well, I believe they pick that based			
21	be truly confident they're removing all of the pollution	21	on sort of the urban runoff that might still exist at the			
22	from San Diego Bay. This is a bay that you guys have	22	shipyard site, and try to identify another site comparable			
23	already said is highly toxic, is not supporting beneficial	23	in San Diego Bay. So that if the shipyards weren't there,			
24	uses of swimming and fishing.	24	then they would have the same level of contamination as			
		1	-			
25	We don't want to leave the legacy behind of	25	another site.			

Page 61 - Page 64

	Page 65		Page 67			
1	MR. PIERSALL: who is "they"?	1	But, you know, using my cancer analogy, it's			
2	MS. CAPRETZ: Oh, the Regional Board staff.	2	sort of like someone who gets chemotherapy. There are side			
3	MS. BLACK: Are you looking for this board to set a	3	effects, but you're always looking to your ultimate goal			
4	goal level in terms of cleanup well, I wrote it down.	4	which is to restore the health of the bay or restore the			
5	So you're looking for a cleanup goal that needs to be set	5	health of the body for the human.			
6	and then cleanup levels? Do you see my question? In other	6	CHAIRMAN BAGLIN: Thank you. Cara Franke?			
7	words	7				
8	MS. CAPRETZ: Yeah, that could be one approach. It	8	CARA FRANKE,			
9	could be that you set the cleanup goal that, A, we want to	9	MS. FRANKE: Hi, good afternoon, Chairman Baglin			
10	remove 100 percent of the toxic sediments, and therefore	10	and board members. My name is Cara Franke. I've been a			
11	the associated cleanup level would be background reference.	11	resident of San Diego for five years now and currently a			
12	Or you could say we want to restore the health of the bay	12	graduate student at San Diego State University.			
13	or the sediments so that there is 0 percent toxicity or	13	Before making your final decision, I urge			
14	2 percent toxicity, and that would be associated with the	14	you to consider the effects that pollution has had on the			
15	cleanup level as well, which would very likely be	15	residents of the community surrounding the shipyards.			
16	background reference.	16	These communities are Barrio Logan, Sherman Heights and			
17	MS. BLACK: So you're looking really from this	17	Logan Heights, and they are adjacent to the shipyards and			
18	board, you're looking for really both. One may be the	18	share water boarders.			
19	goal, the base from which a cleanup decision would be made.	19	Many of the residents in these communities			
20	MS. CAPRETZ: Right. But I just want to reiterate	20	are suffering due in part to the pollution from the			
21	that we feel strongly that the law actually mandates that	21	San Diego shipyards. I'm sorry, I lost my place. The			
22	you clean up to background, and making a decision about	22	sediment pollution in the bay has not allowed the residents			
23	what your goal would be is almost secondary because the law	23	to swim or fish in their neighborhoods, and those who do			
24	in our opinion is very clear about the direction you're	24	are putting their health at risk.			
25	supposed to go, and that is unless you can give me	25	I urge you to put the rights of people			
	Page 66		Page 68			
1	evidence that you cannot restore these levels to	1	before the right of big business and set up cleanup levels			
2	background, then you must restore them to background.	2	to background. This can help to restore both the health			
3	DR. DAY: Do you have an answer to the concern that	3	of the bay and the health and welfare of the San Diego			
4	it may destroy the marine benthic community that's there	4	residents who deserve to swim and fish in their bay.			
5	now?	5	Thank you for your time.			
6	MS. CAPRETZ: That the cleanup may destroy the	6	CHAIRMAN BAGLIN: Thank you. After Mr. Peugh is			
7	DR. DAY: The dredging.	7	Amanda Cross and Mario Terero.			
8	MS. CAPRETZ: Well, I mean, my initial response is	8				
9	to say that the benthic communities there are already	9	JIM PEUGH,			
10	destroyed.	10	MR. PEUGH: I'm Jim Peugh again representing			
11	DR. DAY: That's really not true totally.	11	San Diego Audubon Society. I had a really neat speech and			
12	MS. CAPRETZ: Not totally, that's probably	12	there's so many things I wanted to say. I've already blown			
13	accurate. Like I said, that was sort of my first reaction.	13	it, so I'll just use the introduction from it.			
14	But certainly they're not in good shape. Certainly they're	14	We really want to see copious and healthy			
15	unhealthy, and I think we do have evidence to show that.	15	fish and wildlife in the bay, and we want to see a full			
16	And, in fact, Southwest Marine in a recent	16	range of human uses in the bay. Partial cleanup is not			
17	litigation, a certain part of their facility was actually	17	fair to the citizens of San Diego and the citizens of			
18	shown to have no life forms, to have no benthic community.	18	California, and it's really not fair to future generations.			
19	So certainly there are areas that are dead zones at the	19	Now I'll get into the hardest part to say.			
20	shipyards.	20	Hearing the talk about the AETs, this idea of pushing			
21	I think that our main task is to do the best	21	really close to the threshold of mortality and interpreting			
22	we can to restore the health of the bay and remove the	22	it is a real strange way. First, I'm sure all of you have			
23	contamination. And, yes, there is going to be some	23	dealt with statisticians at one time in your life, and in			
24	fallout. There is going to be some impact to the benthic	24	dealing with outliers, data that doesn't fit the rest of			
25	community that we don't want.	25	the data, is always tough and it's always hard to deal			

Page 65 - Page 68

	Condenselt				
	Page 69		Page 71		
1	with.	1	the sediments.		
2	When you saw on the AET examples where they	2	So if you're cutting it really close like		
3	had the row of green dots and then they had the red dots in	3	this, you've got no guarantee that the measurements you		
4	the other direction, what they were doing was they were	4	make on what the contaminants are on top is going to be		
5	throwing away any data that doesn't agree with where the	5	that way in the future. It won't be there.		
6	maximum green dot is. I can show you the foolishness of	6	Another one was the thing about the		
7	this.	7	statement was that if you're above the AET level, that		
8	If you can imagine a macabre test where	8	you're not disturbing beneficial uses and there is no		
9	we're going to see how we have a line of 20 cars in the	9	biological harm. That doesn't make sense. All it tells		
10	parking spaces along the side of the road, and then we're	10	you is that something didn't die.		
11	going to see which one of those cars, is it car 12 or 18 or	11	There are other forms of biological harm. We		
12	20, you can jaywalk and get across without being killed.	12	know that contamination causes reproductive problems. The		
13	And so we have a bunch of people that have stopped, and	13	AET didn't measure that. So you can have a species or an		
14	we're using them for this test.	14	individual or a group of individuals that will survive, but		
15	And so the first couple of guys run across,	15	they'll never reproduce. Those have really been harmed.		
16	and then they start with car 20 and car 18, and they get	16	We know now that there are levels for		
17	across before the car coming down the street gets them.	17	toxicity that won't kill you, but it will affect your		
18	And then we have sort of a mixed, you know, some people	18	immune system. So the toxicity won't get you, but your		
19	make it and some people don't.	19	immune system won't cope with the next virus that comes		
20	And then there comes along this really young	20	along. That wasn't measured either. So there can be lots		
21	strapping fellow in a car, and he says I can do any of	21	of harm still staying below that AET threshold.		
22	this. He waits until the car gets just four car lengths	22	So, again, the AET threshold is meaningless		
23	from where he's going to run across, and he runs across.	23	for determining biological harm for beneficial uses. And		
24	It happens to be a sports car, it's real little, and he's a	24	the only way I can see that you can get is the full		
25	hurdler and he jumps over it and he makes it.	25	cleanup. And, boy, knowing what background is, I don't		
	Page 70		Page 72		
1	So the apparent effects threshold now is	1	know how you're going to figure that out, but it really has		
2	four car lengths. You can actually get across the street	2	to be taking out all the contaminants that have come from		
3	with only four car lengths to spare. There are bodies all	3	this industrial use.		
4	over, you know, there are red dots down the street that say	4	And you talk about what's practicable. We		
5	that there's lots of mortality here, but this one guy	5	aren't talking about huge numbers, unless I read those		
6	indicates that the threshold is four.	6	graphs wrong. They were talking about in one case to do		
7	They didn't go and look into any of those	7	the full background cleanup was \$8 million, and then the		
8	points to see how they were explained. They didn't look to	8	full background cleanup on the other one is \$12 million.		
9	see if there was a sports car and it was a hurdler. They	9	Those are not huge numbers for a cleanup.		
10	were just throwing the points out if they don't agree with	10	We're talking about a bay that's worth lots		
11	their threshold. That's bizarre; that's not scientific.	11	and lots of billions of dollars to us and future		
12	You cannot functionally use a threshold that's based on	12	generations. We're talking about developments, single		
13	that kind of thought.	13	developments that will go in one of these locations of		
14	The next is we're talking about as far as	14	\$300- and \$400 million. If we can increase the		
15	another safety factor that you're just not getting, you	15	desirability of a property like that, numbers like \$8- to		
16	know, you go out and you make these measurements and you	16	\$12 million just are really not large numbers.		
17	assume that the sediments are stable. You know, at some	17	And then you can go back to		
18	point you say, well, all the contaminants that are still	18	CHAIRMAN BAGLIN: Jim, I'm going to have to ask you		
19	there are down below this, so it's okay. The contaminants	19	to wrap things up.		
20	aren't stable; they're mobile.	20	MR. PEUGH: Okay. I'll try real quick.		
21	Those neat little animals, the worms and the	21	The issue is they're going to go out		
22	crabs and the things that they showed us are moving through	22	and clean up to the point where they have to by these		
23	this mud, and they're moving up and down. Towing cables	23	indicators, and they've indicated that they'll go out to		
24	off barges and ships will drag through the mud and disturb	24	the full background level if they have to. That shows		
25	it. The other things that we do, prop wash will disturb	25	that cleaning to the background level is practicable. So		

and the second second

and the other second

Page 69 - Page 72

	Condenselt					
	Page 73		Page 75			
1	I think just the fact that they've made that offer means	1	Also, you may say no fishing, but these kids			
2	that you have no alternative but to go to the full	2	there, they do not take the trolley nor the bus to get out			
3	background level if you can figure out what that is. Thank	3	of the area. It's very hot. They're there already.			
4	you.	4	There's not much going on for activities for these kids.			
5	CHAIRMAN BAGLIN: Thank you.	5	That's why I'm trying to create a cultural arts center			
6		6	there. But instead this is the way they recreate			
7	AMANDA CROSS,	7	themselves. They go in the water and they you know, I			
8	MS. CROSS: Good afternoon, Chairman Baglin and	8	did that when I was a kid in that area.			
9	board members. My name is Amanda Cross, and I'm a 21-year	9	It's an ongoing thing that goes on no matter			
10	resident of San Diego and a concerned citizen.	10	how many signs you put across there in no matter how many			
11	In the political and social arena today we	11	languages. I'm saying they need to put some showers at the			
12	hear a lot about accountability, holding individuals	12	end of that little park there that was built by the port.			
13	accountable for their actions. It's equally important,	13	So what we've done on our own is we've gone			
14	however, that this be applied to the private sector.	14	and tried to clean up this little beach. There's a little			
15	Private sector companies need to be held accountable for	15	beach. It's called Kakito (phonetic) Beach. And we've			
16	the effects that they have on communities and environments	16	been cleaning it ourselves with the kids. We bring canoes			
17	that they are located in.	17	and a boat there to incite them to join because this water			
18	On that note, I would ask that you hold the	18	source here is right in our backyards, and we have never			
19	shipyards in San Diego accountable for the effects that	19	used it. And it's about time that we start using our own			
20	they have had on San Diego communities, such as Barrio	20	resource; right?			
21	Logan, Sherman Heights and Logan Heights and the	21	So this just happened two or three weeks			
22	environment, and support holding shipyards, San Diego	22	ago. A nice article came out on it in the San Diego Union			
23	shipyards responsible for cleaning up San Diego Bay to	23	in which we say "Kids Take the Yuck Out of the Beach." Now,			
24	background levels. Thank you.	24	the kids went in the water on that day like they always do.			
25	CHAIRMAN BAGLIN: Thank you. Mario Torero?	25	We did not encourage nor discourage. We are just taking			
	Page 74		Page 76			
1	MARIO TORERO,	1	the data down, and the San Diego Baykeepers helped us in			
2	MR. TORERO: We're going to be showing some slides.	2	making this thing happen. They have taken some samples of			
3	This is the map of Barrio Logan. My name is Mario Torero,	3	the water. We have still yet to see what the pollutants			
4	and I am an artist and resident in Barrio Logan in the	4	are.			
5	community. I've been working with Chicano Park for many	5	But this is the area where the community			
6	years.	6	and you know the impact of the numbers are tremendous			
7	This is the area of Chicano Park in the	7	there. And actually some people are just barely			
8	waterfront, and there is the bridge down the middle. And	8	discovering the place because in the past years because of			
9	on the left side is the little park there called Crosby	9	the wars between the barrios, the Shermans and Golden Hills			
10	Street Park. This little area there, it's the only outlet	10	could not come to Logan. But now that's in the past, and			
11	for all the southeast of San Diego, and this is where the	11	so there's more people coming to the waterfront.			
12	people go and have some recreation.	12	Since we cannot keep the people out, we must			
13	Now, in that area there is a pier here next	13	clean the water for them. Even if we built a wall around			
14	to a little beach. Of course it says no swimming nor any	14	NASSCO and the pollutants so they can contain their			
15	fishing. Although just north of this area on the other	15	pollutants while they clean it out, at least stop this from			
16	side of 10th Avenue landing there, there's another pier	16	getting worse anyway.			
17	there in which they can fish right next to the Campbell	17	And the leaflet that I passed around is			
18	cleanup.	18	another event that we're doing this weekend which evolves			
19	Of course, in this pier there in Barrio	19	around cleaning the beach. I called the port yesterday,			
20	Logan, although it says no fishing and no swimming, it	20	and they're going to be going there to clean up only the			
21	looks pretty much like Shelter Island sometimes. Perhaps	21	dry land, but the water area is another situation which has			
22	because people who are in that area do not get out of their	22	to be taken care of. Thank you.			
23	own barrios into other areas, so they go there for	23	CHAIRMAN BAGLIN: Thank you. The last two speaker			
24	recreation. But I know, we know that these people are	24	slips I have, first is Marco Gonzalez and then last is			
1 ~ -						
25	eating the fish.	25	Laura Hunter.			

Page 73 - Page 76

:				
	Page 77		Page 79	
1	MARCO GONZALEZ,	1	which means that they move around quickly. They have the	
2	MR. GONZALEZ: Chairman Baglin, members of the	2	ability to recolonize, and, furthermore, scientists can	
3	Board, my name is Marco Gonzalez. I'm here as counsel for	3	reintroduce these species given one point, they have to	
4	San Diego Baykeeper. I'm here to support EHC and to	4	have clean scdiment to recolonize. That is the imperative.	
5	reiterate some of the points that we made in our letter	5	Now, I want to take you back real quickly to	
6	regarding the sediment cleanup levels.	6	what you saw up on the screen by staff, and that was the	
7	We understand this is a difficult decision	7	description of what apparent effects thresholds was at the	
8	that you have to make, but I'd like to make it much easier	8	Campbell shipyard when they did their site-specific	
9	for you. I'd like to come back and revisit this wonderful	9	determination. You saw a line of green dots. Below that	
10	State Water Board Resolution 92-49 and talk about one word,	10	you saw hash marks with two red dots, solid with two more	
11	that is the word "if."	11	red dots.	
12	Now, those of you up here who are parents	12	Clearly two of those toxic spots were to the	
13	and I think all of you are use this word quite often	13	left of that line that they said was the threshold for	
14	with your children or have in the past, "If you don't clean	14	toxicity. Clearly if you choose anything under the	
15	up your mess, you're not going to go outside."	15	purview of apparent effects thresholds you are going to	
16	"If background levels of water quality	16	admit that you're going to accept some toxicity. That's	
17	cannot be restored," that is unequivocal. Before that you	17	unacceptable. The law says, if you cannot reach background	
18	have this word "reasonable," and you have a comma after	18	levels. We have no showing that we cannot reach background	
19	that clause. Attorneys, we take these sentences and we	19	levels.	
20	break them down into their most simplest picces, and you	20	We've had no economic feasibility studies	
21	have the sentence, "if background levels of water quality	21	shown. Instead what we get is this pullback, and it's not	
22	cannot be restored." Then comes "reasonable."	22	surprising to us that NASSCO would come forward and choose	
23	When you get to the reasonable level of	23	conveniently the least expensive option or choose a method	
24	water quality that you're going to choose if background	24	that will allow them to tweak the science to show what is	
25	levels cannot be restored, then you take into consideration	25	best for them.	
	Page 78	·	Page 80	
1	the full range of social, economic, tangible and intangible	1	And, similarly, we don't find it all that	
2	objects.	2	surprising that NASSCO and Southwest Marine have given you	
3	Now, I think Nicole hit the nail on the	3	a ton of cost numbers without backing those up. It used to	
4	head. This resolution has two parts to it. It says	4	be \$7 million. Somehow it jumped up to \$12 million now.	
5	technological feasibility is one large one. This isn't	1	We need to start asking tougher questions and start	
_	rocket science. You don't have to go out there and perform	6	mandating from them some more concrete evidence of their	
7	some amazing experiment or some amazing disappearance act	7	economic sustainability.	
8	in order to clean up the sediment. You have to go out with	8	It's really disheartening to think about	
9	a big dredge, and you have to pull up a lot of dirt.	9	where these companies in particular make their profits.	
10	Now, where the cost comes in is you've got		Because let's not forget, they are private industry but	
11	to dispose of that. And with all due respect to Mr. Day,		they make their money from contracts with the Navy. You	
12	there is this notion that you're going to resuspend the	12	and I support the Navy. We pay our taxes to the Navy. We	
13	fine particles and that you're going to actually harm not only the communities that are living in the water column	13	pay our taxes to these people who dirty up the bay and then	
14	only the communities that are living in the water column,	14	come back to us and say, sorry, we don't owe you anything	
15 16	but you're going to displace the existing benthic community.	15	more than the very bare minimum, apparent effects	
10	Well, let's look beyond this week or beyond	16	threshold.	
18	this month. We're talking about cleaning up the bay for	17	There is no cost benefit analysis to be made	
10	some period of time in the future. Yes, there are going to	18	here until you've reached that first portion of	
20	be short-term impacts. Yes, when you pull up sediment, you	19	can-you-do-it, and I say we aren't going to meet that.	
20	pull up critters and you're displacing them. We're not	20	When you start looking at the profits that these companies	
21	saying that you're going to have to filter out all the	21 22	generate, \$12 million ain't going to break the bank. So to end on something that Laurie asked	
22	critters and throw them back in the bay.		about what are we asking you to do here, the environmental	
23	But the benthic community as has been shown	23 24	community, to set a management goal and from that get a	
	in repeated studies throughout the bay is fairly vagile,	24	level. I'm going to say the policy that we know you're	
Ľ.	in repeated statues anoughout the day is failing vagite,	23	lover, i in going to say the policy that we know you're	

and the second second

Page 77 - Page 80

CondenseItTM

	Page 81		Page 83	
1	charged with making has already been determined by the	1	that the scientists disagree on it.	
2	state water board. It's not a difficult decision for you.	2	Next, the sediment levels of contamination	
3	I think if you take a step back and look at	3	are very different between Campbell and the other	
4	what is the legally mandated requirement, it's not a cost	4	shipyards. Again, they're not applicable. I want to	
5	benefit analysis. It's not how do we get the best bang for	5	correct one thing that I think I'm worried that Vicente	
6	our buck. It's not let's draw a line to point at which the	6	left an impression that somehow ERMs are not based on	
7	money we spend gives us the most for our return. It says	7	biological data.	
8	can you do background, period.	8	Actually, I believe they are based on	
9	CHAIRMAN BAGLIN: Thank you.	9	biological data, lots of different studies. And it's a	
10		10	median or a 10 percent at which this biological data showed	
11	LAURA HUNTER,	11	effect. I think it's really a measure of confidence level	
12	MS. HUNTER: Yes, again, Laura Hunter from the	12	in terms of biological response, but I don't think it's	
13	Environmental Health Coalition. I always feel really old	13	accurate to say it's not based on any biological data.	
14	when this issue comes up because I've been dealing with it	14	There was a statement made by Mike Chee from	
15	for so long, and, yes, I was there when Campbell's level	15	NASSCO that earlier boards never set a cleanup level at	
16	got set.	16	background. Well, there's a couple responses to that.	
17	And I would really like to just share some	17	I'll just refine it to a very few. First of all, it's	
18	history with you so we can just dispense with even thinking	18	irrelevant. Most of those levels except for Campbell's	
19	or looking at the Campbell's level again when there were	19	were set between 8 and 13 years ago.	
20	two things that were promised us when that level was set.	20	Again, there is a lot of information we have	
21	No. 1 well, let me talk about conditions first of all.	21	now that we didn't have then, and probably the bay is more	
22	The conditions under which that level were	22	polluted now than it was then.	
23	set was, one, we had no exhaustive bay protection toxic	23	I also want to point out this issue of	
24	cleanup study. There's a huge effort that's happened since	24	resuspension because I think that this in this case is a	
25	then. We did not have that. The port had no information	+	red herring. First of all, generally we say the dredging	
	Page 82		Page 84	
1	like that. We were also, very frankly, war weary.	1	······································	
2	Every one of these sediment cleanups that we	2	also has the resuspension effect. Those sediments in the	
3	had been through had been an all-out war through	3	shipyards are getting resuspended every day by the prop	
4	litigation, it went on and on. We were worn out. And this	4		
5	level was accepted as a compromise. We all knew it for two	5	I think where this kind of argument is valid	
	reasons and two reasons only. One, we were promised that	6	1 8	
7	it be no precedent for the other shipyards, and, two, we		you're dealing with is in deep in the sediments. And if it	
8	were going to get fast fast cleanup which we were all demonstrate for because the cleanup had here taking five and	8	is dredged up, it is resuspended and then it is	
9	desperate for because the cleanups had been taking five and six and seven years.	9	biocumulative. So at any level it's dangerous. But	
10 11	Wrong decision, wrong strategy, admittedly.	10	Convair Lagoon has no resuspension mechanism, and we've	
11	Compromise, once again, did not serve the environment. We	11 12	removed any possible resuspension mechanism from that, and	
12	shouldn't have done it, and I think hindsight is 20/20.		that's why boats are kept out of there, so we don't	
14	I want to touch on and, in fact, I'm	13 14	resuspend it. It's not really an applicable issue here. The levels selected for Paco, that was	
15	sure you all remember there had been two one-year	15	copper ore. That was a very very different kind of	
16	extensions to that order, so we really didn't get what we	16	contaminant, a different kind of waste and is not an	
17	thought we were getting.	17	applicable level to use with this point.	
18	I wanted to touch on a couple of other	18	Just a couple other random points in	
19	points relative to Campbell's cleanup. At least one of the	19	response to what I've heard. Insurance companies paid for	
20	peer reviewers said that Campbell's AET was not even	20	lots of sediment cleanup at other sites, and I think you're	
21	appropriately derived for Campbell. Not only is it not	21	on the right track to ask just how are they going to claim	
22	appropriate for our shipyards, but it actually wasn't	22	on that.	
23	appropriately derived for Campbell itself, that there	23	And I want to point out that frankly this is	
24	wasn't enough samples. Other scientists disagree with	24	not all that hard. Look how much dredging the Navy has	
25	that, but I think the best you can say about that level is	25	done in the past few years, millions and millions of cubic	
<u> </u>		1	worke in the past for yours, minions and minions of cubit	

Page 81 - Page 84

CondenseItTM

;	Conde	nse	
	Page 85		Page 87
1	yards they have dug, some of it contaminated. So it's been	1	MR. PIERSALL: One of the things that I would like
2	my experience that the polluters have fought these cleanup	2	to see staff do is come up with, I guess, a numerical
3	orders, but once they've lost, which they always have, the	3	value. If we say, for instance, I would like to see the
4	cleanup gets underway and it goes very quickly.	4	contaminants taken out. Now, I don't know whether that's
5	And it always seems to come down to a	5	to background level or beyond background level or what. But
6	question of will the polluters spend their money fighting	6	I would like to see the contaminants and the toxics
7	cleanup or spend their money cleaning up. And once we get	7	removed, period.
8	them cleaning up, it does not take that long and it's not	8	If that's not possible, I would at least
9	that hard. We urge you to direct them. Thank you.	9	like to see them removed to a certain level, a fairly low
10	CHAIRMAN BAGLIN: Thank you. Those were all of the	10	level. I'm not sure what that level would be, but that's
11	speaker slips that I had on the subject. Did I miss anyone	11	what I would like to get information from the staff as to
12	by any chance? Then I'll close the public comment and call	12	what would be a reasonable level to make sure that as much
13	for board action.	13	toxics be removed as possible. You understand my concern
14	John, could you clarify for us again the	14	there, John?
15	action that you are asking from us today, help put it	15	MR. ROBERTUS: I thought that's what we've been
16	together for us, and then what happens after that.	16	trying to do.
17	MR. ROBERTUS: The action today was to conduct a	17	MR. PIERSALL: well, there's been some question
	public hearing and take testimony on this matter. Because	18	about what is background, and my understanding of what John
19	the staff report was so extensive, and it was a dynamic	19	says is you can go out and you pick some spot, and you say,
20	document, by the time we got it out we immediately were	20	okay, we're going to use that as a background. And if you
21	notified that people wanted more time to look at it. So I	21	do that, then I'd like to know what level of contamination
22	made the decision after talking to the chair to extend the	22	is in that background because I don't know where and how
23	public comment period beyond today's meeting. But today	23	you would select it. I don't know how you would go out on
24	basically afforded the opportunity for the public hearing.	24	that bay and say, well, we'll just select right here and
25	We will be waiting for public comment to	25	use that as a background level.
	Page 86		Page 88
1	come in in written form and close it I'm not sure of the	1	MR. ROBERTUS: Well, we pointed out that there is a
2	date.	2	point in the bay, a location. It was location No. 3 on the
3	MR. RODRIGUEZ: The 19th.	3	overhead that Vicente Rodriguez briefed you on. And we got
4	MR. ROBERTUS: The 19th of this month. And then	4	the highest correlation of the three background points of
	the public comment period would be closed, and we would	5	70 percent with the characteristics of the site and the
6	prepare staff a review of documents and staff comments that	6	characteristic contaminants. The match was the closest of
1	would be provided to you for next month's board meeting,	7	the background locations where we had the chemistry data.
8	regularly scheduled board meeting, to then make a decision	8	So that's what we are using at this point,
9	and have board discussion on the comments that have been	9	and that's our recommendation if that is background. The
10	submitted.	10	the definition for the background point, however, is in
11	It is not anticipated at this point that	11	terms of chemistry, sediment chemistry. We do not have the
12	there would be a further need for public comment in the	12	infauna data, the inventory of what is out there, the
13	oral form, a public forum.	13	biodiversity of what is living in background, and I don't
14	CHAIRMAN BAGLIN: So then it's appropriate now for	14	know that I can do that by the next board meeting. I'm
15	us to if we have any questions, any clarification that we think we need to perhaps discuss that But as for as	15	confident I cannot do that by the next board meeting.
16	think we need to perhaps discuss that. But as far as	16	MR. PIERSALL: I think that's going to have to be
17 18	actually discussion to arrive at might be premature at this point in time because we'll be getting more written for the	17	part of what we're looking for. If we have biological
10	next meeting.	18 19	contamination in there, we don't want to say, well, just remove the chemical data, chemical effects and don't worry
20	So our action will be at the next meeting,	20	
20	and anything right now would be if we have any questions,	20	about the biological. I don't think that's what we want at all, because both of them have got to be part of the
21	elarifications to staff or if we wanted to make any	21	solution.
23*	comments that those who are present, that they may wish to	22	MR. ROBERTUS: Perhaps I can take a couple of
1 ⁴⁰	get written materials back into the file also that would	23	minutes and bring it back to the reference point that I
24			
24	help us in our determination next month.	25	pointed out when this agenda item began today, and that is

Page 85 - Page 88

CondenseltTM

P	Conde		
1	Page 89		Page 91
1	the last time this board looked at this issue, the Board	1	MR. ROBERTUS: Campbell did do it, yes.
2	made a decision to use the AET level at the Campbell	2	MR. PIERSALL: So we do have biological data from
3	shipyard which was derived with what you're calling	3	Campbell.
4	biological information and sediment chemistry information.	4	MR. ROBERTUS: Yes, and that's why that data to
5	And the AET value would be used as it had been at Campbell,	5	use that data at the other two shipyards was requested by
6	it was to be used at these other two shipyards that have	6	NASSCO and Southwest for two reasons. First of all, it's a
7	been discussed today.	7	cleanup level, and second of all, it's an AET value that
8	And at that point in time, there was some	8	was already obtained at great expense by Campbell. They
9	concern that it might not be appropriate to take an AET	9	requested that it be used, and the Board made the decision
10	from one shipyard and just generically transfer it to	10	that it could be used.
11	another one even though staff recommended that because of	11	MR. PIERSALL: So is staff recommending the AET
12	the proximity and the similarity of activities and	12	level from Campbell or the other yards? Is that what
13	pollutants.	13	you're saying, using that as a background level?
14	So since that date March of 1999, we have	14	DR. DAY: No, they gave us five options.
15	been trying to get more information that you could use to	15	MR. ROBERTUS: Not today. I do not have a specific
16	make your decision. And, in fact, the economic information	16	recommendation for you today.
17	is derived from a model that was developed by the state	17	MR. PIERSALL: I'm still trying to get to where you
18	board assisting us. So you have a lot of information about	18	took the background level from. Did we take that from
19	the economics of this decision that you did not have	19	Campbell's yard or some other spot?
20	previously.	20	MR. ROBERTUS: The recommendation at the last board
21	There are a number of other things that are	21	meeting when the Board decided to issue the interim cleanup
22	ongoing, and we will continue to learn more. The problem	22	levels were derived from, first of all, the Campbell
23	is that the longer, the more time it takes the more	23	shipyard cleanup oh, the background? The background was
24	information I will be able to get and bring to you, but the	24	from the three points that were briefed today by Vicente
25	contamination or pollution of the contaminants remain in	25	Rodriguez and not at Campbell.
	Page 90		Page 92
1	place.	1	DR. DAY: They're away from the shipyards.
2	What I can't tell you is whether or not the	2	MR. ROBERTUS: Yes, they're not in the shipyards.
3	cleanup levels at the previous sites in the bay that were	3	DR. DAY: I mean, they explained the background
4	cleaned up to AET either are or are not protective of	4	very carefully.
_			very carefully.
5	beneficial uses. That's one of the problems that we have.	5	MR. PIERSALL: What kind of testing was done in
6	beneficial uses. That's one of the problems that we have. After the cleanup is completed, I can't tell you I like	5 6	
5 6 7			MR. PIERSALL: What kind of testing was done in
6	After the cleanup is completed, I can't tell you I like	6	MR. PIERSALL: what kind of testing was done in those background levels in order to come to that background
6 7	After the cleanup is completed, I can't tell you I like to use the canary in the mine comparison that, yes, it	6 7	MR. PIERSALL: What kind of testing was done in those background levels in order to come to that background level? In other words, if we say, okay, this is the
6 7 8	After the cleanup is completed, I can't tell you I like to use the canary in the mine comparison that, yes, it does in fact now support the array of beneficial uses that exist in the bay at any one of these sites. That's the nature of the decision.	6 7 8	MR. PIERSALL: What kind of testing was done in those background levels in order to come to that background level? In other words, if we say, okay, this is the background level we're talking about, do we know that it's
6 7 8 9	After the cleanup is completed, I can't tell you I like to use the canary in the mine comparison that, yes, it does in fact now support the array of beneficial uses that exist in the bay at any one of these sites. That's the nature of the decision. MR. PIERSALL: It's my understanding that the	6 7 8 9	MR. PIERSALL: what kind of testing was done in those background levels in order to come to that background level? In other words, if we say, okay, this is the background level we're talking about, do we know that it's fairly clean, that it's not toxic?
6 7 8 9 10	After the cleanup is completed, I can't tell you I like to use the canary in the mine comparison that, yes, it does in fact now support the array of beneficial uses that exist in the bay at any one of these sites. That's the nature of the decision. MR. PIERSALL: It's my understanding that the biological data was not considered on the Campbell yard.	6 7 8 9 10	MR. PIERSALL: What kind of testing was done in those background levels in order to come to that background level? In other words, if we say, okay, this is the background level we're talking about, do we know that it's fairly clean, that it's not toxic? MR. ROBERTUS: No, the background levels are areas that are not clean, but they are impacted by all the other what I'll call ambient discharges that have historically
6 7 8 9 10 11	After the cleanup is completed, I can't tell you I like to use the canary in the mine comparison that, yes, it does in fact now support the array of beneficial uses that exist in the bay at any one of these sites. That's the nature of the decision. MR. PIERSALL: It's my understanding that the biological data was not considered on the Campbell yard. MR. ROBERTUS: That's correct. In August of 1995,	6 7 8 9 10 11	MR. PIERSALL: What kind of testing was done in those background levels in order to come to that background level? In other words, if we say, okay, this is the background level we're talking about, do we know that it's fairly clean, that it's not toxic? MR. ROBERTUS: No, the background levels are areas that are not clean, but they are impacted by all the other what I'll call ambient discharges that have historically and are currently impacting the bay, but not the shipyards.
6 7 8 9 10 11 12	After the cleanup is completed, I can't tell you I like to use the canary in the mine comparison that, yes, it does in fact now support the array of beneficial uses that exist in the bay at any one of these sites. That's the nature of the decision. MR. PIERSALL: It's my understanding that the biological data was not considered on the Campbell yard. MR. ROBERTUS: That's correct. In August of 1995, a letter was sent to the shipyards, to three shipyards	6 7 8 9 10 11 12	MR. PIERSALL: What kind of testing was done in those background levels in order to come to that background level? In other words, if we say, okay, this is the background level we're talking about, do we know that it's fairly clean, that it's not toxic? MR. ROBERTUS: No, the background levels are areas that are not clean, but they are impacted by all the other what I'll call ambient discharges that have historically and are currently impacting the bay, but not the shipyards. In other words, we're trying to find out
6 7 8 9 10 11 12 13 14 15	After the cleanup is completed, I can't tell you I like to use the canary in the mine comparison that, yes, it does in fact now support the array of beneficial uses that exist in the bay at any one of these sites. That's the nature of the decision. MR. PIERSALL: It's my understanding that the biological data was not considered on the Campbell yard. MR. ROBERTUS: That's correct. In August of 1995, a letter was sent to the shipyards, to three shipyards requiring and this was by the executive officer's	6 7 8 9 10 11 12 13	MR. PIERSALL: What kind of testing was done in those background levels in order to come to that background level? In other words, if we say, okay, this is the background level we're talking about, do we know that it's fairly clean, that it's not toxic? MR. ROBERTUS: No, the background levels are areas that are not clean, but they are impacted by all the other what I'll call ambient discharges that have historically and are currently impacting the bay, but not the shipyards. In other words, we're trying to find out what parts of the bay are the best representation of thc
6 7 8 9 10 11 12 13 14 15 16	After the cleanup is completed, I can't tell you I like to use the canary in the mine comparison that, yes, it does in fact now support the array of beneficial uses that exist in the bay at any one of these sites. That's the nature of the decision. MR. PIERSALL: It's my understanding that the biological data was not considered on the Campbell yard. MR. ROBERTUS: That's correct. In August of 1995, a letter was sent to the shipyards, to three shipyards requiring and this was by the executive officer's signature at that time requiring them to do a full	6 7 8 9 10 11 12 13 14 15 16	MR. PIERSALL: What kind of testing was done in those background levels in order to come to that background level? In other words, if we say, okay, this is the background level we're talking about, do we know that it's fairly clean, that it's not toxic? MR. ROBERTUS: No, the background levels are areas that are not clean, but they are impacted by all the other what I'll call ambient discharges that have historically and are currently impacting the bay, but not the shipyards. In other words, we're trying to find out what parts of the bay are the best representation of the ambient, the levels of contamination that have come from
6 7 8 9 10 11 12 13 14 15 16 17	After the cleanup is completed, I can't tell you I like to use the canary in the mine comparison that, yes, it does in fact now support the array of beneficial uses that exist in the bay at any one of these sites. That's the nature of the decision. MR. PIERSALL: It's my understanding that the biological data was not considered on the Campbell yard. MR. ROBERTUS: That's correct. In August of 1995, a letter was sent to the shipyards, to three shipyards requiring and this was by the executive officer's signature at that time requiring them to do a full assessment of the contamination at the leaseholds for the	6 7 8 9 10 11 12 13 14 15 16 17	MR. PIERSALL: What kind of testing was done in those background levels in order to come to that background level? In other words, if we say, okay, this is the background level we're talking about, do we know that it's fairly clean, that it's not toxic? MR. ROBERTUS: No, the background levels are areas that are not clean, but they are impacted by all the other what I'll call ambient discharges that have historically and are currently impacting the bay, but not the shipyards. In other words, we're trying to find out what parts of the bay are the best representation of the ambient, the levels of contamination that have come from all other sources without getting too close to any one.
6 7 8 9 10 11 12 13 14 15 16 17 18	After the cleanup is completed, I can't tell you I like to use the canary in the mine comparison that, yes, it does in fact now support the array of beneficial uses that exist in the bay at any one of these sites. That's the nature of the decision. MR. PIERSALL: It's my understanding that the biological data was not considered on the Campbell yard. MR. ROBERTUS: That's correct. In August of 1995, a letter was sent to the shipyards, to three shipyards requiring and this was by the executive officer's signature at that time requiring them to do a full assessment of the contamination at the leaseholds for the shipyards.	6 7 8 9 10 11 12 13 14 15 16 17 18	MR. PIERSALL: What kind of testing was done in those background levels in order to come to that background level? In other words, if we say, okay, this is the background level we're talking about, do we know that it's fairly clean, that it's not toxic? MR. ROBERTUS: No, the background levels are areas that are not clean, but they are impacted by all the other what I'll call ambient discharges that have historically and are currently impacting the bay, but not the shipyards. In other words, we're trying to find out what parts of the bay are the best representation of the ambient, the levels of contamination that have come from all other sources without getting too close to any one. MR. PIERSALL: My concern and my question is, if we
6 7 8 9 10 11 12 13 14 15 16 17 18 19	After the cleanup is completed, I can't tell you I like to use the canary in the mine comparison that, yes, it does in fact now support the array of beneficial uses that exist in the bay at any one of these sites. That's the nature of the decision. MR. PIERSALL: It's my understanding that the biological data was not considered on the Campbell yard. MR. ROBERTUS: That's correct. In August of 1995, a letter was sent to the shipyards, to three shipyards requiring and this was by the executive officer's signature at that time requiring them to do a full assessment of the contamination at the leaseholds for the shipyards. Campbell did, in fact, do that complete work	6 7 8 9 10 11 12 13 14 15 16 17 18 19	MR. PIERSALL: What kind of testing was done in those background levels in order to come to that background level? In other words, if we say, okay, this is the background level we're talking about, do we know that it's fairly clean, that it's not toxic? MR. ROBERTUS: No, the background levels are areas that are not clean, but they are impacted by all the other what I'll call ambient discharges that have historically and are currently impacting the bay, but not the shipyards. In other words, we're trying to find out what parts of the bay are the best representation of the ambient, the levels of contamination that have come from all other sources without getting too close to any one. MR. PIERSALL: My concern and my question is, if we did an analysis of those background levels taken from those
6 7 8 9 10 11 12 13 14 15 16 17 18 19 20	After the cleanup is completed, I can't tell you I like to use the canary in the mine comparison that, yes, it does in fact now support the array of beneficial uses that exist in the bay at any one of these sites. That's the nature of the decision. MR. PIERSALL: It's my understanding that the biological data was not considered on the Campbell yard. MR. ROBERTUS: That's correct. In August of 1995, a letter was sent to the shipyards, to three shipyards requiring and this was by the executive officer's signature at that time requiring them to do a full assessment of the contamination at the leaseholds for the shipyards. Campbell did, in fact, do that complete work and presented it, and today we now have their AET that is	6 7 8 9 10 11 12 13 14 15 16 17 18 19 20	MR. PIERSALL: What kind of testing was done in those background levels in order to come to that background level? In other words, if we say, okay, this is the background level we're talking about, do we know that it's fairly clean, that it's not toxic? MR. ROBERTUS: No, the background levels are areas that are not clean, but they are impacted by all the other what I'll call ambient discharges that have historically and are currently impacting the bay, but not the shipyards. In other words, we're trying to find out what parts of the bay are the best representation of the ambient, the levels of contamination that have come from all other sources without getting too close to any one. MR. PIERSALL: My concern and my question is, if we did an analysis of those background levels taken from those different points, would we have a reasonable level of
6 7 8 9 10 11 12 13 14 15 16 17 18 19 20 21	After the cleanup is completed, I can't tell you I like to use the canary in the mine comparison that, yes, it does in fact now support the array of beneficial uses that exist in the bay at any one of these sites. That's the nature of the decision. MR. PIERSALL: It's my understanding that the biological data was not considered on the Campbell yard. MR. ROBERTUS: That's correct. In August of 1995, a letter was sent to the shipyards, to three shipyards requiring and this was by the executive officer's signature at that time requiring them to do a full assessment of the contamination at the leaseholds for the shipyards. Campbell did, in fact, do that complete work and presented it, and today we now have their AET that is well-known. NASSCO and Southwest Marine never did do that	6 7 8 9 10 11 12 13 14 15 16 17 18 19 20 21	MR. PIERSALL: What kind of testing was done in those background levels in order to come to that background level? In other words, if we say, okay, this is the background level we're talking about, do we know that it's fairly clean, that it's not toxic? MR. ROBERTUS: No, the background levels are areas that are not clean, but they are impacted by all the other what I'll call ambient discharges that have historically and are currently impacting the bay, but not the shipyards. In other words, we're trying to find out what parts of the bay are the best representation of the ambient, the levels of contamination that have come from all other sources without getting too close to any one. MR. PIERSALL: My concern and my question is, if we did an analysis of those background levels taken from those different points, would we have a reasonable level of cleanliness there, or is it still going to be contaminated?
6 7 8 9 10 11 12 13 14 15 16 17 18 19 20 21 22	After the cleanup is completed, I can't tell you I like to use the canary in the mine comparison that, yes, it does in fact now support the array of beneficial uses that exist in the bay at any one of these sites. That's the nature of the decision. MR. PIERSALL: It's my understanding that the biological data was not considered on the Campbell yard. MR. ROBERTUS: That's correct. In August of 1995, a letter was sent to the shipyards, to three shipyards requiring and this was by the executive officer's signature at that time requiring them to do a full assessment of the contamination at the leaseholds for the shipyards. Campbell did, in fact, do that complete work and presented it, and today we now have their AET that is well-known. NASSCO and Southwest Marine never did do that assessment. They did chemistry work, but they never did	6 7 8 9 10 11 12 13 14 15 16 17 18 19 20 21 22	MR. PIERSALL: What kind of testing was done in those background levels in order to come to that background level? In other words, if we say, okay, this is the background level we're talking about, do we know that it's fairly clean, that it's not toxic? MR. ROBERTUS: No, the background levels are areas that are not clean, but they are impacted by all the other what I'll call ambient discharges that have historically and are currently impacting the bay, but not the shipyards. In other words, we're trying to find out what parts of the bay are the best representation of the ambient, the levels of contamination that have come from all other sources without getting too close to any one. MR. PIERSALL: My concern and my question is, if we did an analysis of those background levels taken from those different points, would we have a reasonable level of cleanliness there, or is it still going to be contaminated? If it's going to be contaminated, then it
6 7 8 9 10 11 12 13 14 15 16 17 18 19 20 21 22 23	After the cleanup is completed, I can't tell you I like to use the canary in the mine comparison that, yes, it does in fact now support the array of beneficial uses that exist in the bay at any one of these sites. That's the nature of the decision. MR. PIERSALL: It's my understanding that the biological data was not considered on the Campbell yard. MR. ROBERTUS: That's correct. In August of 1995, a letter was sent to the shipyards, to three shipyards requiring and this was by the executive officer's signature at that time requiring them to do a full assessment of the contamination at the leaseholds for the shipyards. Campbell did, in fact, do that complete work and presented it, and today we now have their AET that is well-known. NASSCO and Southwest Marine never did do that assessment. They did chemistry work, but they never did the workup for the toxicity information because it's very	6 7 8 9 10 11 12 13 14 15 16 17 18 19 20 21 22 23	MR. PIERSALL: What kind of testing was done in those background levels in order to come to that background level? In other words, if we say, okay, this is the background level we're talking about, do we know that it's fairly clean, that it's not toxic? MR. ROBERTUS: No, the background levels are areas that are not clean, but they are impacted by all the other what I'll call ambient discharges that have historically and are currently impacting the bay, but not the shipyards. In other words, we're trying to find out what parts of the bay are the best representation of the ambient, the levels of contamination that have come from all other sources without getting too close to any one. MR. PIERSALL: My concern and my question is, if we did an analysis of those background levels taken from those different points, would we have a reasonable level of cleanliness there, or is it still going to be contaminated? If it's going to be contaminated, then it doesn't make much sense to me to take a contaminated spot
6 7 8 9 10 11 12 13 14 15 16 17 18 19 20 21 22	After the cleanup is completed, I can't tell you I like to use the canary in the mine comparison that, yes, it does in fact now support the array of beneficial uses that exist in the bay at any one of these sites. That's the nature of the decision. MR. PIERSALL: It's my understanding that the biological data was not considered on the Campbell yard. MR. ROBERTUS: That's correct. In August of 1995, a letter was sent to the shipyards, to three shipyards requiring and this was by the executive officer's signature at that time requiring them to do a full assessment of the contamination at the leaseholds for the shipyards. Campbell did, in fact, do that complete work and presented it, and today we now have their AET that is well-known. NASSCO and Southwest Marine never did do that assessment. They did chemistry work, but they never did	6 7 8 9 10 11 12 13 14 15 16 17 18 19 20 21 22	MR. PIERSALL: What kind of testing was done in those background levels in order to come to that background level? In other words, if we say, okay, this is the background level we're talking about, do we know that it's fairly clean, that it's not toxic? MR. ROBERTUS: No, the background levels are areas that are not clean, but they are impacted by all the other what I'll call ambient discharges that have historically and are currently impacting the bay, but not the shipyards. In other words, we're trying to find out what parts of the bay are the best representation of the ambient, the levels of contamination that have come from all other sources without getting too close to any one. MR. PIERSALL: My concern and my question is, if we did an analysis of those background levels taken from those different points, would we have a reasonable level of cleanliness there, or is it still going to be contaminated? If it's going to be contaminated, then it

Construction and Construction

Page 89 - Page 92

<u>CondenseIt</u>[™]

	Conde	nse	
	Page 93		Page 95
1	MR. ROBERTUS: we don't know that. The first	1	Coalition was going to recommend one of those options,
2	actual random sampling of San Diego Bay was done in 1998.	2	would it be Option 1? You know, we had the six options
3	There was previous sampling, but it was always skewed	3	that they were presenting to us.
4	toward locations that were known to have contamination.	4	MS. CAPRETZ: Yeah, I'm forgetting. Was Option 1
5	And the Bight 98 sampling of the bay, the data is	5	clean to background reference?
6	available, but the analysis is not complete.	6	MS. KELLER: To background reference, yes.
7	So I don't know that. The staff in the last	7	MS. CAPRETZ: Right, yes. Is that your question?
8	few years has designated certain points as what we feel are	8	MS. KELLER: Yes, that is my question, and you
9	representative background locations and we've tried to	9	could expand on some written comment too before the 19th.
10	rather than averaging all those values and saying here's an	10	It might be helpful.
11	average background, we've tried to get a background	11	DR. DAY: Could I ask her a question?
12	location that is most representative.	12	MS. CAPRETZ: NO.
13	MR. PIERSALL: It just seems to me it would be an	13	DR. DAY: Did you believe that the three places
14	exercise in futility to pick a spot for background level	14	that the staff chose for background measures were
15	that we have no idea what's there.	15	reasonable places?
16	MR. ROBERTUS: Well, certainly if we picked another	16	MS. CAPRETZ: Yeah, we did. I mean, I'm definitely
17	background location, it would change I would hope very	17	understanding Frank's point, but I think that we're
18	slightly.	18	trying I think what staff was trying to do was find
19	MR. PIERSALL: My concern is can we pick a spot in	19	sites in the bay that are comparable to what the shipyard
20	there that's not contaminated to above the level for the	20	sites would be if they weren't polluting into the
21	community we're trying to protect.	21	environment.
22	CHAIRMAN BAGLIN: I've got some other people who	22	In other words, there's still going to be
23	want to ask some questions. Maybe you should	23	contamination coming into the bay from all different areas,
24	DR. DAY: Is it fair to say that the three spots	24	typically from urban runoff. So it's kind of comparable to
25	that the staff chose for measuring background are currently	25	what other sites would be if they just had urban runoff,
	Page 94		Page 96
	having beneficial use, like sailing and swimming and things	1	
2	like that in the bay?	2	shipyard waste. So, yes, the answer is, yes, we felt that
3	MR. ROBERTUS: Yes.	3	background reference they chose was reasonable.
4	MR. PIERSALL: You can sail right across the area	4	MR. PIERSALL: That's the kind of answer I was
5	where the shipyards are too.	5	looking for.
6	DR. DAY: Also swimming and they're not being	6	CHAIRMAN BAGLIN: How about if Laurie could have
7	condemned, and they're probably the best parts of the bay they can find. Now, it may be that all parts of the bay	7	the floor right now.
9	have some problems, but that's not the issue.	8	MS. BLACK: This is the proposal from NASSCO. It
10	MR. PIERSALL: No, the issue is finding a spot	9	was actually fronted by a letter from Janice Grace
11	that's not contaminated beyond the point of beneficial	10	(phonetic) on September 21. And on page 5 it says, "Moreover, remediation to background levels is not," and
12	uses.		it's underlined, "legally required." So it's not legally
13	DR. DAY: And that's why I asked the question that	12 13	required of NASSCO; however, is it legally required of us
14	I did. They're being used for beneficial use. The three	13	to make sure as we represent the waters, if you will, that
15	background spots that the staff presented to us today are	15	it's to beneficial use? So they may not be legally
16	currently being used as beneficial uses. The area around	16	responsible, but moral is another whole issue. But that
17	the shipyards are not.	17	being said, we have a legal obligation.
18	MR. PIERSALL: Well, just down from the shipyards	18	MR. RICHARDS: I think that the answer to that is
19	in Logan Heights they're down there swimming and playing	19	that's a very simplistic statement to say that it's not
20	and all that. So they are using it.	20	legally required. It's a legal requirement basically.
21	MS. KELLER: Is it appropriate for me to ask a	21	Again, 13304 doesn't say anything about
22	question of a representative from the environmental	22	background, but it doesn't say anything about cleanup
	community?	23	levels. What it says is it gives you the authority to
23			
23 24	CHAIRMAN BAGLIN: Okay.	24	- The second sec
	-	24 25	require cleanup and abatement, and the presumption is that cleanup and abatement requires the removal of all waste and


and the state of the second second

Page 93 - Page 96

CondenseItTM

	Page 97		Page 99
1	the abatement of all pollution.	1	5-hour
2	So I would say that NASSCO is legally	2	MR. MINAN: Well, these are important issues, and
3	required to clean up to background under a rebuttable	3	if it takes 5 hours the answer is yes. If it takes 10
4	presumption, and the state board in interpreting that	4	hours
5	language in resolution 98-92 said that background is the	5	CHAIRMAN BAGLIN: How about can I ask you, your
6	starting point for your analysis. And in order to get to a	6	positions have been stated here. Can I start down at this
7	cleanup level that is less good than background and this	7	side and get yours and hopefully we'll get to a conclusion
8	presumes that background is better than it needs to be to	8	tonight.
9	sustain the beneficial uses. To go less than background,	9	MS. BLACK: I believe that this hearing was
10	you have to establish the fact that background is not	10	well-noticed. Anybody who had public comment is here. We
11	attainable.	11	may receive some more materials, some more letters, but
12	So NASSCO or Southwest Marine or, you know,	12	that being said, I don't think that I'm going to need to
13	Joe Bob's Ship and Boatyard would have to rebut the	13	have I have already read a lot of materials here, and
14	presumption that background is the appropriate cleanup	14	I'm a lay person. I mean, I'm trying to understand the
15	level. It would have to show that it's not practical to	15	science.
16	achieve that cleanup level, and then we would set the	16	I don't believe that anybody else is going
	alternative cleanup level.	17	to be able to stand up and give me any more information
18	Remember that you cannot have I mean, you	18	than I already need to come to some conclusions. I may
19	cannot set a cleanup level that does not achieve	19	receive more materials, and I welcome them to read them
20	unpollutedness. That's the question that Frank is raising	20	over the next month. So I would vote to close the public
21	is whether the reference sites satisfy the threshold of	21	hearing.
22	unpollutedness.	22	MS. KELLER: I'm a little bit conflicted. I agree
23	CHAIRMAN BAGLIN: Can I jump in? I see that Grace	23	with Laurie, but then I agree with Jack. I'd like to hear
24	is about to run out of paper, and we have a lot of things I	24	what Counsel John Richards has to say about what are the
25	know that we have to talk about on this. But I'd like to	25	legal ramifications of us closing the public comment
	Page 98		Page 100
1	get direction on where you want to go now for our next	1	period, the public hearing.
2	get direction on where you want to go now for our next meeting when we will have further written comments coming	2	period, the public hearing. MR. RICHARDS: I think in this case you're dealing
2	get direction on where you want to go now for our next meeting when we will have further written comments coming back.	2 3	period, the public hearing. MR. RICHARDS: I think in this case you're dealing with a policy question rather than a legal one. I think
2 3 4	get direction on where you want to go now for our next meeting when we will have further written comments coming back. Do you at this point in time as a board	2 3 4	period, the public hearing. MR. RICHARDS: I think in this case you're dealing with a policy question rather than a legal one. I think that Laurie is correct in saying that there has been
2 3 4 5	get direction on where you want to go now for our next meeting when we will have further written comments coming back. Do you at this point in time as a board and we've gone through this before, and I don't know if I	2 3 4 5	period, the public hearing. MR. RICHARDS: I think in this case you're dealing with a policy question rather than a legal one. I think that Laurie is correct in saying that there has been adequate notice.
2 3 4 5 6	get direction on where you want to go now for our next meeting when we will have further written comments coming back. Do you at this point in time as a board and we've gone through this before, and I don't know if I ever want to again want to close off public comment at	2 3 4 5 6	period, the public hearing. MR. RICHARDS: I think in this case you're dealing with a policy question rather than a legal one. I think that Laurie is correct in saying that there has been adequate notice. You are providing an opportunity for people
2 3 4 5 6 7	get direction on where you want to go now for our next meeting when we will have further written comments coming back. Do you at this point in time as a board and we've gone through this before, and I don't know if I ever want to again want to close off public comment at this point in time? It will not be reopened at the next	2 3 4 5 6 7	period, the public hearing. MR. RICHARDS: I think in this case you're dealing with a policy question rather than a legal one. I think that Laurie is correct in saying that there has been adequate notice. You are providing an opportunity for people to review the staff report and provide written comments.
2 3 4 5 6 7 8	get direction on where you want to go now for our next meeting when we will have further written comments coming back. Do you at this point in time as a board and we've gone through this before, and I don't know if I ever want to again want to close off public comment at this point in time? It will not be reopened at the next meeting. We will consider what staff provides us with new	2 3 4 5 6 7 8	period, the public hearing. MR. RICHARDS: I think in this case you're dealing with a policy question rather than a legal one. I think that Laurie is correct in saying that there has been adequate notice. You are providing an opportunity for people to review the staff report and provide written comments. So I think that in terms of due process, we can defend the
2 3 4 5 6 7 8 9	get direction on where you want to go now for our next meeting when we will have further written comments coming back. Do you at this point in time as a board and we've gone through this before, and I don't know if I ever want to again want to close off public comment at this point in time? It will not be reopened at the next meeting. We will consider what staff provides us with new written comments. Or do you want to reopen it for public	2 3 4 5 6 7 8 9	period, the public hearing. MR. RICHARDS: I think in this case you're dealing with a policy question rather than a legal one. I think that Laurie is correct in saying that there has been adequate notice. You are providing an opportunity for people to review the staff report and provide written comments. So I think that in terms of due process, we can defend the actions that you have taken by providing this opportunity
2 3 4 5 6 7 8 9 10	get direction on where you want to go now for our next meeting when we will have further written comments coming back. Do you at this point in time as a board and we've gone through this before, and I don't know if I ever want to again want to close off public comment at this point in time? It will not be reopened at the next meeting. We will consider what staff provides us with new written comments. Or do you want to reopen it for public comment at the next meeting again?	2 3 4 5 6 7 8 9 10	period, the public hearing. MR. RICHARDS: I think in this case you're dealing with a policy question rather than a legal one. I think that Laurie is correct in saying that there has been adequate notice. You are providing an opportunity for people to review the staff report and provide written comments. So I think that in terms of due process, we can defend the actions that you have taken by providing this opportunity for public comment, by providing further opportunity for
2 3 4 5 6 7 8 9 10 11	get direction on where you want to go now for our next meeting when we will have further written comments coming back. Do you at this point in time as a board and we've gone through this before, and I don't know if I ever want to again want to close off public comment at this point in time? It will not be reopened at the next meeting. We will consider what staff provides us with new written comments. Or do you want to reopen it for public comment at the next meeting again? MR. PIERSALL: I propose we close it, and we go	2 3 4 5 6 7 8 9 10 11	period, the public hearing. MR. RICHARDS: I think in this case you're dealing with a policy question rather than a legal one. I think that Laurie is correct in saying that there has been adequate notice. You are providing an opportunity for people to review the staff report and provide written comments. So I think that in terms of due process, we can defend the actions that you have taken by providing this opportunity for public comment, by providing further opportunity for written comments, and you do not need to provide further
2 3 4 5 6 7 8 9 10 11 12	get direction on where you want to go now for our next meeting when we will have further written comments coming back. Do you at this point in time as a board and we've gone through this before, and I don't know if I ever want to again want to close off public comment at this point in time? It will not be reopened at the next meeting. We will consider what staff provides us with new written comments. Or do you want to reopen it for public comment at the next meeting again? MR. PIERSALL: I propose we close it, and we go with what staff gets from the comment period and have	2 3 4 5 6 7 8 9 10 11 12	period, the public hearing. MR. RICHARDS: I think in this case you're dealing with a policy question rather than a legal one. I think that Laurie is correct in saying that there has been adequate notice. You are providing an opportunity for people to review the staff report and provide written comments. So I think that in terms of due process, we can defend the actions that you have taken by providing this opportunity for public comment, by providing further opportunity for written comments, and you do not need to provide further opportunities for comment to satisfy the requirements of
2 3 4 5 6 7 8 9 10 11 12 13	get direction on where you want to go now for our next meeting when we will have further written comments coming back. Do you at this point in time as a board and we've gone through this before, and I don't know if I ever want to again want to close off public comment at this point in time? It will not be reopened at the next meeting. We will consider what staff provides us with new written comments. Or do you want to reopen it for public comment at the next meeting again? MR. PIERSALL: I propose we close it, and we go with what staff gets from the comment period and have staff's position at the next meeting and discuss it from	2 3 4 5 6 7 8 9 10 11 12 13	period, the public hearing. MR. RICHARDS: I think in this case you're dealing with a policy question rather than a legal one. I think that Laurie is correct in saying that there has been adequate notice. You are providing an opportunity for people to review the staff report and provide written comments. So I think that in terms of due process, we can defend the actions that you have taken by providing this opportunity for public comment, by providing further opportunity for written comments, and you do not need to provide further opportunities for comment to satisfy the requirements of due process. Whether you feel that you need to provide
2 3 4 5 6 7 8 9 10 11 12 13 14	get direction on where you want to go now for our next meeting when we will have further written comments coming back. Do you at this point in time as a board and we've gone through this before, and I don't know if I ever want to again want to close off public comment at this point in time? It will not be reopened at the next meeting. We will consider what staff provides us with new written comments. Or do you want to reopen it for public comment at the next meeting again? MR. PIERSALL. I propose we close it, and we go with what staff gets from the comment period and have staff's position at the next meeting and discuss it from there.	2 3 4 5 6 7 8 9 10 11 12 13 14	period, the public hearing. MR. RICHARDS: I think in this case you're dealing with a policy question rather than a legal one. I think that Laurie is correct in saying that there has been adequate notice. You are providing an opportunity for people to review the staff report and provide written comments. So I think that in terms of due process, we can defend the actions that you have taken by providing this opportunity for public comment, by providing further opportunity for written comments, and you do not need to provide further opportunities for comment to satisfy the requirements of due process. Whether you feel that you need to provide further opportunities to satisfy public concerns, it
2 3 4 5 6 7 8 9 10 11 12 13	get direction on where you want to go now for our next meeting when we will have further written comments coming back. Do you at this point in time as a board and we've gone through this before, and I don't know if I ever want to again want to close off public comment at this point in time? It will not be reopened at the next meeting. We will consider what staff provides us with new written comments. Or do you want to reopen it for public comment at the next meeting again? MR. PIERSALL: I propose we close it, and we go with what staff gets from the comment period and have staff's position at the next meeting and discuss it from there. MR. MINAN: I'd be inclined to reject that approach	2 3 4 5 6 7 8 9 10 11 12 13 14 15	period, the public hearing. MR. RICHARDS: I think in this case you're dealing with a policy question rather than a legal one. I think that Laurie is correct in saying that there has been adequate notice. You are providing an opportunity for people to review the staff report and provide written comments. So I think that in terms of due process, we can defend the actions that you have taken by providing this opportunity for public comment, by providing further opportunity for written comments, and you do not need to provide further opportunities for comment to satisfy the requirements of due process. Whether you feel that you need to provide further opportunities to satisfy public concerns, it becomes a different issue.
2 3 4 5 6 7 8 9 10 11 12 13 14 15	get direction on where you want to go now for our next meeting when we will have further written comments coming back. Do you at this point in time as a board and we've gone through this before, and I don't know if I ever want to again want to close off public comment at this point in time? It will not be reopened at the next meeting. We will consider what staff provides us with new written comments. Or do you want to reopen it for public comment at the next meeting again? MR. PIERSALL: I propose we close it, and we go with what staff gets from the comment period and have staff's position at the next meeting and discuss it from there. MR. MINAN: I'd be inclined to reject that approach since there may be materials that are distributed to the	2 3 4 5 6 7 8 9 10 11 12 13 14 15 16	period, the public hearing. MR. RICHARDS: I think in this case you're dealing with a policy question rather than a legal one. I think that Laurie is correct in saying that there has been adequate notice. You are providing an opportunity for people to review the staff report and provide written comments. So I think that in terms of due process, we can defend the actions that you have taken by providing this opportunity for public comment, by providing further opportunity for written comments, and you do not need to provide further opportunities for comment to satisfy the requirements of due process. Whether you feel that you need to provide further opportunities to satisfy public concerns, it becomes a different issue. MS. KELLER: I understand what you're saying.
2 3 4 5 6 7 8 9 10 11 12 13 14 15 16	get direction on where you want to go now for our next meeting when we will have further written comments coming back. Do you at this point in time as a board and we've gone through this before, and I don't know if I ever want to again want to close off public comment at this point in time? It will not be reopened at the next meeting. We will consider what staff provides us with new written comments. Or do you want to reopen it for public comment at the next meeting again? MR. PIERSALL: I propose we close it, and we go with what staff gets from the comment period and have staff's position at the next meeting and discuss it from there. MR. MINAN: I'd be inclined to reject that approach since there may be materials that are distributed to the Board that are worthy of continuing public comment. This	2 3 4 5 6 7 8 9 10 11 12 13 14 15	period, the public hearing. MR. RICHARDS: I think in this case you're dealing with a policy question rather than a legal one. I think that Laurie is correct in saying that there has been adequate notice. You are providing an opportunity for people to review the staff report and provide written comments. So I think that in terms of due process, we can defend the actions that you have taken by providing this opportunity for public comment, by providing further opportunity for written comments, and you do not need to provide further opportunities for comment to satisfy the requirements of due process. Whether you feel that you need to provide further opportunities to satisfy public concerns, it becomes a different issue. MS. KELLER: I understand what you're saying. I mean, I can vote right now on the whole issue, so I
2 3 4 5 6 7 8 9 10 11 12 13 14 15 16 17	get direction on where you want to go now for our next meeting when we will have further written comments coming back. Do you at this point in time as a board and we've gone through this before, and I don't know if I ever want to again want to close off public comment at this point in time? It will not be reopened at the next meeting. We will consider what staff provides us with new written comments. Or do you want to reopen it for public comment at the next meeting again? MR. PIERSALL: I propose we close it, and we go with what staff gets from the comment period and have staff's position at the next meeting and discuss it from there. MR. MINAN: I'd be inclined to reject that approach since there may be materials that are distributed to the	2 3 4 5 6 7 8 9 10 11 12 13 14 15 16 17	period, the public hearing. MR. RICHARDS: I think in this case you're dealing with a policy question rather than a legal one. I think that Laurie is correct in saying that there has been adequate notice. You are providing an opportunity for people to review the staff report and provide written comments. So I think that in terms of due process, we can defend the actions that you have taken by providing this opportunity for public comment, by providing further opportunity for written comments, and you do not need to provide further opportunities for comment to satisfy the requirements of due process. Whether you feel that you need to provide further opportunities to satisfy public concerns, it becomes a different issue. MS. KELLER: I understand what you're saying. I mean, I can vote right now on the whole issue, so I think I'll just go with Laurie. I'm a little bit curious
2 3 4 5 6 7 8 9 10 11 12 13 14 15 16 17 18	get direction on where you want to go now for our next meeting when we will have further written comments coming back. Do you at this point in time as a board and we've gone through this before, and I don't know if I ever want to again want to close off public comment at this point in time? It will not be reopened at the next meeting. We will consider what staff provides us with new written comments. Or do you want to reopen it for public comment at the next meeting again? MR. PIERSALL: I propose we close it, and we go with what staff gets from the comment period and have staff's position at the next meeting and discuss it from there. MR. MINAN: I'd be inclined to reject that approach since there may be materials that are distributed to the Board that are worthy of continuing public comment. This is an extraordinarily important issue.	2 3 4 5 6 7 8 9 10 11 12 13 14 15 16 17 18	period, the public hearing. MR. RICHARDS: I think in this case you're dealing with a policy question rather than a legal one. I think that Laurie is correct in saying that there has been adequate notice. You are providing an opportunity for people to review the staff report and provide written comments. So I think that in terms of due process, we can defend the actions that you have taken by providing this opportunity for public comment, by providing further opportunity for written comments, and you do not need to provide further opportunities for comment to satisfy the requirements of due process. Whether you feel that you need to provide further opportunities to satisfy public concerns, it becomes a different issue. MS. KELLER: I understand what you're saying. I mean, I can vote right now on the whole issue, so I
2 3 4 5 6 7 8 9 10 11 12 13 14 15 16 17 18 19	get direction on where you want to go now for our next meeting when we will have further written comments coming back. Do you at this point in time as a board and we've gone through this before, and I don't know if I ever want to again want to close off public comment at this point in time? It will not be reopened at the next meeting. We will consider what staff provides us with new written comments. Or do you want to reopen it for public comment at the next meeting again? MR. PIERSALL: I propose we close it, and we go with what staff gets from the comment period and have staff's position at the next meeting and discuss it from there. MR. MINAN: I'd be inclined to reject that approach since there may be materials that are distributed to the Board that are worthy of continuing public comment. This is an extraordinarily important issue. I realize the benefit and the efficiency of	2 3 4 5 6 7 8 9 10 11 12 13 14 15 16 17 18 19	 period, the public hearing. MR. RICHARDS: I think in this case you're dealing with a policy question rather than a legal one. I think that Laurie is correct in saying that there has been adequate notice. You are providing an opportunity for people to review the staff report and provide written comments. So I think that in terms of due process, we can defend the actions that you have taken by providing this opportunity for written comment, by providing further opportunity for written comments, and you do not need to provide further opportunities for comment to satisfy the requirements of due process. Whether you feel that you need to provide further opportunities to satisfy public concerns, it becomes a different issue. MS. KELLER: I understand what you're saying. I mean, I can vote right now on the whole issue, so I think I'll just go with Laurie. I'm a little bit curious why we extended the public comment period, if you can shed some light on that maybe.
2 3 4 5 6 7 8 9 10 11 12 13 14 15 16 17 18 19 20	get direction on where you want to go now for our next meeting when we will have further written comments coming back. Do you at this point in time as a board and we've gone through this before, and I don't know if I ever want to again want to close off public comment at this point in time? It will not be reopened at the next meeting. We will consider what staff provides us with new written comments. Or do you want to reopen it for public comment at the next meeting again? MR PIERSALL. I propose we close it, and we go with what staff gets from the comment period and have staff's position at the next meeting and discuss it from there. MR MINAN: I'd be inclined to reject that approach since there may be materials that are distributed to the Board that are worthy of continuing public comment. This is an extraordinarily important issue. I realize the benefit and the efficiency of closing it at this point, but I am concerned that there may	2 3 4 5 6 7 8 9 10 11 12 13 14 15 16 17 18 19 20	 period, the public hearing. MR. RICHARDS: I think in this case you're dealing with a policy question rather than a legal one. I think that Laurie is correct in saying that there has been adequate notice. You are providing an opportunity for people to review the staff report and provide written comments. So I think that in terms of due process, we can defend the actions that you have taken by providing this opportunity for written comment, by providing further opportunity for written comments, and you do not need to provide further opportunities for comment to satisfy the requirements of due process. Whether you feel that you need to provide further opportunities to satisfy public concerns, it becomes a different issue. MS. KELLER: I understand what you're saying. I mean, I can vote right now on the whole issue, so I think I'll just go with Laurie. I'm a little bit curious why we extended the public comment period, if you can shed
2 3 4 5 6 7 8 9 10 11 12 13 14 15 16 17 18 19 20 21	get direction on where you want to go now for our next meeting when we will have further written comments coming back. Do you at this point in time as a board and we've gone through this before, and I don't know if I ever want to again want to close off public comment at this point in time? It will not be reopened at the next meeting. We will consider what staff provides us with new written comments. Or do you want to reopen it for public comment at the next meeting again? MR. PIERSALL: I propose we close it, and we go with what staff gets from the comment period and have staff's position at the next meeting and discuss it from there. MR. MINAN: I'd be inclined to reject that approach since there may be materials that are distributed to the Board that are worthy of continuing public comment. This is an extraordinarily important issue. I realize the benefit and the efficiency of closing it at this point, but I am concerned that there may be certain materials that are given to staff that people	2 3 4 5 6 7 8 9 10 11 12 13 14 15 16 17 18 19 20 21	 period, the public hearing. MR. RICHARDS: I think in this case you're dealing with a policy question rather than a legal one. I think that Laurie is correct in saying that there has been adequate notice. You are providing an opportunity for people to review the staff report and provide written comments. So I think that in terms of due process, we can defend the actions that you have taken by providing this opportunity for public comment, by providing further opportunity for written comments, and you do not need to provide further opportunities for comment to satisfy the requirements of due process. Whether you feel that you need to provide further opportunities to satisfy public concerns, it becomes a different issue. MS. KELLER: I understand what you're saying. I mean, I can vote right now on the whole issue, so I think I'll just go with Laurie. I'm a little bit curious why we extended the public comment period, if you can shed some light on that maybe. CHAIRMAN BAGLIN: I can check very easily.
2 3 4 5 6 7 8 9 10 11 12 13 14 15 16 17 18 19 20 21 22	get direction on where you want to go now for our next meeting when we will have further written comments coming back. Do you at this point in time as a board and we've gone through this before, and I don't know if I ever want to again want to close off public comment at this point in time? It will not be reopened at the next meeting. We will consider what staff provides us with new written comments. Or do you want to reopen it for public comment at the next meeting again? MR. PIERSALL: I propose we close it, and we go with what staff gets from the comment period and have staff's position at the next meeting and discuss it from there. MR. MINAN: I'd be inclined to reject that approach since there may be materials that are distributed to the Board that are worthy of continuing public comment. This is an extraordinarily important issue. I realize the benefit and the efficiency of closing it at this point, but I am concerned that there may be certain materials that are given to staff that people may oppose and object to, may not have an opportunity to	2 3 4 5 6 7 8 9 10 11 12 13 14 15 16 17 18 19 20 21 22	 period, the public hearing. MR. RICHARDS: I think in this case you're dealing with a policy question rather than a legal one. I think that Laurie is correct in saying that there has been adequate notice. You are providing an opportunity for people to review the staff report and provide written comments. So I think that in terms of due process, we can defend the actions that you have taken by providing this opportunity for public comment, by providing further opportunity for written comments, and you do not need to provide further opportunities for comment to satisfy the requirements of due process. Whether you feel that you need to provide further opportunities to satisfy public concerns, it becomes a different issue. MS. KELLER: I understand what you're saying. I mean, I can vote right now on the whole issue, so I think I'll just go with Laurie. I'm a little bit curious why we extended the public comment period, if you can shed some light on that maybe. CHAIRMAN BAGLIN: I can check very easily.

Page 97 - Page 100



STATE OF CALIFORNIA REGIONAL WATER QUALITY CONTROL BOARD SAN DIEGO REGION



Wednesday, October 11, 2000 9:00 a.m.

Metropolitan Wastewater Dept. Auditorium 9192 Topaz Way San Diego, California

The Regional Board requests that all lengthy comments be submitted in writing in advance of the meeting date. To ensure that the Regional Board has the opportunity to fully study and consider written material, it should be received in the Regional Board's office <u>no later than 5:00 P.M. on</u> <u>Wednesday, September 27, 2000</u>. If the submitted written material is more than 5 pages or contains foldouts, maps, etc., <u>20 copies</u> must be submitted for distribution to the Regional Board members and staff. <u>Written material submitted after 5:00 P.M. on Wednesday, October 4, 2000</u> will not be provided to the Regional Board members.

Pursuant to Title 23, California Code of Regulations, Section 648.2, the Regional Board may refuse to admit written testimony into evidence unless the proponent can demonstrate why he or she was unable to submit the material on time or that compliance with the deadline would create a hardship. If any other party demonstrates prejudice resulting from admission of the written testimony, the Regional Board may refuse to admit it.

Except for items designated as time certain, there are no set times for agenda items. Items may be taken out of order at the discretion of the Chairman.

- 1. Roll Call and Introductions
- 2. PUBLIC FORUM: Any person may address the Regional Board at this time regarding any matter within the jurisdiction of the Board which is <u>not</u> on the agenda. Presentations will be limited to five minutes. Submission of information in writing is encouraged.
- 3. Minutes of Board Meeting of September 13, 2000
- 4. Chairman's, Board Members', State Board liaison's and Executive Officer's Reports: These items are for Board discussion only. No public testimony will be allowed, and the Board will take no formal action.

Consent Calendar: Items 5 through 6 are considered non-controversial issues. (NOTE: If there is public interest, concern or discussion regarding any consent calendar item or a request for a public hearing, then the item(s) will be removed from the consent calendar and considered after all other agenda items have been completed)

- 5. NPDES Permit Issuance, Wesselink and Son Dairy, Riverside County (Tentative Order No. 2000-206, NPDES No. CA0109321) (John Phillips).
- 6. Waste Discharge Requirements: City of San Diego South Bay Water Reclamation Facility, San Diego County (Tentative Order No. 2000-203) (Dat Quach).

Remainder of the agenda (Non-Consent Items):

7. Adoption of an Order Concerning Administrative Assessment of Civil Liability against the City of San Diego for Sanitary Sewer Overflows. The Board will act on testimony received during the June 14, 2000 hearing and the discussion of Supplemental Environmental Projects during the August 30, 2000 meeting. The Board will consider adoption of an order addressing assessment and suspension of monetary penalties in consideration of Supplemental Environmental Projects (Tentative Order No. 2000-103) (Rebecca Stewart).

- 8. NPDES Permit Renewals (Todd Stanley):
 - a. South Bay Boatyard, Discharge to San Diego Bay (Tentative Order No. 2000-213, NPDES No. CA0109126), San Diego County.
 - b. Driscoll Custom Boats, Discharge to San Diego Bay (Tentative Order No. 2000-207, NPDES No. CA0109061), San Diego County.
 - c. Driscoll's West, Discharge to San Diego Bay (Tentative Order No. 2000-208, NPDES No. CA0109070), San Diego County.
 - d. Koehler Kraft, Discharge to San Diego Bay (Tentative Order No. 2000-210, NPDES No. CA0109096), San Diego County.
 - e. Nielsen-Beaumont Marine, Discharge to San Diego Bay (Tentative Order No. 2000-211, NPDES No. CA0109100), San Diego County.
 - f. Knight and Carver Yachtcenter, Discharge to San Diego Bay (Tentative Order No. 2000-209, NPDES No. CA0109088), San Diego County.

- g. Shelter Island Boatyard, Discharge to San Diego Bay (Tentative Order No. 2000-212, NPDES No. CA0109118), San Diego County.
- h. Oceanside Marine Center, Inc., Discharge to Oceanside Harbor (Tentative Order No. 2000-215, NPDES No. CA0109304), San Diego County.
- i. Driscoll Mission Bay, Discharge to Mission Bay (Tentative Order No. 2000-214, NPDES No. CA0109291), San Diego County.
- j. Dana Point Shipyard, Discharge to Dana Point Harbor (Tentative Order No. 2000-216, NPDES No. CA0109312), Orange County.
- 9. San Diego Bay Sediment Cleanup Levels. The Board will consider adoption of resolutions establishing Bay-bottom sediment cleanup levels for the following shipyards:
 - a. National Steel & Ship Building Company (NASSCO) (Tentative Resolution No. 2000-122) (Vicente Rodriguez).
 - b. Southwest Marine (Tentative Resolution No. 2000-123) (Vicente Rodriguez).
- 10. Status Report on the United States Navy Programs for Environmental Protection (John Robertus).
- 11. Report on Total Maximum Daily Load (TMDL) Programs in California. Dave Smith of the United States Environmental Protection Agency will provide his agency's perspective on TMDL development and implementation (David Barker).
- 12. Status Report on Tentative Order No. 2001-01, Waste Discharge Requirements for Discharges of Urban Runoff From the Municipal Separate Storm Sewer Systems (MS4s) Draining the Watershed of the County of San Diego, the Incorporated Cities of San Diego County and the San Diego Unified Port District (NPDES Permit No. CA0108758) (Deborah Jayne).
- 13. *Executive Session* Consideration of Initiation of Litigation. The Regional Board may meet in closed session to consider initiating criminal prosecution against persons who are alleged to have violated the Porter-Cologne Water Quality Control or the federal Clean Water Act.
- 14. *Executive Session* Discussion of Pending Litigation. The Regional Board may meet in closed session to discuss pending litigation.
- Executive Session Discussion of Ongoing Litigation.
 The Regional Board may meet in closed session to discuss ongoing litigation for the following case: Non-compliance with Cease and Desist Order No. 96-52, Referral of International Boundary and Water Commission to the Attorney General by Order No. 99-61.
- 16. *Executive Session* Personnel. The Regional Board may meet in closed session to consider personnel matters involving exempt employees [Authorized under Government Code Section 11126(a)].

17. Arrangements for Next Meeting and Adjournment.

Wednesday, November 8, 2000 - 9:00 a.m.

City of Encinitas Council Chambers 505 South Vulcan Encinitas, California

Notifications

A. On July 27, 2000, the Executive Officer issued Complaint No. 2000-166 to the City of Oceanside for violations of effluent limits contained in NPDES Order No. 2000-11. The violations meet the criteria of Water Code Section 13385 and are therefore "serious violations." Complaint No. 2000-166 proposed a mandatory minimum penalty of \$3000. On August 28, 2000, the City of Oceanside submitted a check for \$3000 in settlement of Complaint No. 2000-166 (Todd Stanley).

B. On July 27,2000, the Executive Officer issued Complaint No. 2000-167 to the City of Escondido for violations of effluent limits contained in NPDES Order No. 99-72. The violations meet the criteria of Water Code Section 13385 and are therefore "serious violations." Complaint No. 2000-167 proposed a mandatory minimum penalty of \$3000. On August 15, 2000, the City of Escondido submitted a check for \$3000 in settlement of Complaint No. 2000-167 (Chiara Clemente).

C. Pending 401 Water Quality Certification Applications (Stacey Baczkowski).

The State Water Resources Control Board revised State regulations for the 401 Water Quality Certification Program; these revisions went into effect on June 24, 2000. The revised regulations [23 CCR § 3830-3869] may be found at:

http://www.swrcb.ca.gov/water laws/index.html or http://www.calregs.com/.

Section 3858 (a) states "The executive director or the executive officer with whom an application for certification is filed shall provide public notice of an application at least twenty-one (21) days before taking certification action on the application, unless the public notice requirement has been adequately satisfied by the applicant or federal agency. If the applicant or federal agency provides public notice, it shall be in a manner and to an extent fully equivalent to that normally provided by the certifying agency. If an emergency requires that certification be issued in less than 21 days, public notice shall be provided as much in advance of issuance as possible, but no later than simultaneously with issuance of certification."

Public notice of pending 401 Water Quality Certification applications within the San Diego Region is available on the Regional Board's web site at:

http://www.swrcb.ca.gov/rwqcb9/Programs/401 Certification/401_certification.html,

or by calling Paul Lemons at 858-467-3728 with questions about a specific project.

D. Public notification of Regional Board staff concurrence with the Corrective Action Plan (CAP) for a leaking underground fuel tank site (Site 21580) at Marine Corps Base Camp Pendleton, California (Jody Mae Ebsen).

On April 13, 2000 the RWQCB received a revised (CAP) proposing corrective actions at the leaking underground fuel tank Site 21580. Actions include excavation of fuel-contaminated soils and regular groundwater monitoring. The case files, site investigation reports, and the CAP are available for public review at the RWQCB office. The inclusion of this public notice as part of the RWQCB agenda fulfills the agency's obligation for public notification of the CAP document referenced above, pursuant to California Code of Regulations (CCR), Title 23, Division 3, Chapter 16, Article 11, Section 2728(a).

E. Public notification of Regional Board staff concurrence with Corrective Action Plan (CAP) for a leaking underground fuel tank site (Site 2459) at Marine Corps Base Camp Pendleton, California (Jody Mae Ebsen).

On March 22, 2000 the RWQCB received a revised (CAP) proposing corrective actions at leaking underground fuel tank Site 2459. Actions include implementation of biosparging and bioventing systems to enhance in-situ biodegradation of residual groundwater pollutants. The case files, site investigation reports, and the CAP are available for public review at the RWQCB office. The inclusion of this public notice as part of the RWQCB agenda fulfills the agency's obligation for public notification of the CAP document referenced above, pursuant to California Code of Regulations (CCR), Title 23, Division 3, Chapter 16, Article 11, Section 2728(a).

en en en el la completa de la comple

en es ans en l'éléctres es l'actific de consignes que serve

EHC 002447

Agenda Notice for October 11, 2000

NOTES:

A. <u>GENERAL STATEMENT</u>

The primary duty of the Regional Board is to protect the quality of the waters within the region for all beneficial uses. This duty is implemented by formulation and adopting water quality plans for specific ground or surface water basins and by prescribing and enforcing requirements on all domestic and industrial waste discharges. Responsibilities and procedures of the Regional Water Quality Control Board come from the State's Porter-Cologne Water Quality Act and the Nation's Clean Water Act.

The purpose of the meeting is for the Board to obtain testimony and information from concerned and affected parties and make decisions after considering the recommendations made by the Executive Officer.

B. CONSENT CALENDAR

All the items appearing under the heading "Consent Calendar" will be acted upon by the Board by one motion without discussion, provided that any Board member or other person may request that any item be considered separately and it will then be taken up at a time as determined by the Chairman.

Any person may request a hearing on an item on the Consent Calendar. If a hearing is requested, the item will be withdrawn and the hearing will be held at the end of the regular agenda.

C. <u>HEARING PROCEDURES</u>

Hearings before the San Diego Regional Board are not conducted pursuant to Chapter 5 of the California Administrative Procedure Act, commencing with Section 11500 of the Government Code. Regulations governing the procedures of the regional boards are codified in Chapter 1.5, commencing with Section 647, of the State Water Resources Control Board regulations in Division 3 of Title 23 of the California Code of Regulations.

Testimony and comments presented at hearings need not conform to the technical rules of evidence provided that the testimony and comments are reasonably relevant to the issues before the Board. Testimony or comments that are not reasonably relevant, or that are repetitious, will be excluded. Cross examination may be allowed by the Chairman as necessary for the Board to evaluate the credibility of factual evidence or the opinions of experts.

The Chairman will allocate time for each party to present testimony and comments, to question other parties if appropriate; the Chairman may allocate additional time for rebuttal or for a closing statement; time may be limited due to the number of persons wishing to speak on an item, or the number of items on the Board's agenda, or for other reasons.

Page 6

Unless modified by the Chairman, presentations will be made in the following order (the Chairman may allow questions regarding each persons testimony or comments after that person has finished speaking; Board Members, counsel, and staff may ask questions at any time):

- 1) Regional Board Staff
- 2) Discharger
- 3) Other Interested Persons
- 4) Closing Statements or Rebuttal by Discharger and Other Interested Persons
- 5) Recommendation for Action by Regional Board Staff

Note: If a hearing is requested on an item withdrawn from the consent calendar, the party requesting the hearing will testify first and the Regional Board staff will testify last.

All parties providing direct testimony are requested to remain for the entire hearing to be available for questioning.

The hearing will be closed after the staff recommendation; the Board may deliberate and act immediately following the hearing, or at some other time.

D. CONTRIBUTIONS TO REGIONAL BOARD MEMBERS

Persons applying for or actively supporting or opposing waste discharge requirements or other Regional Board orders must comply with legal requirements if they or their agents have contributed or proposed to contribute \$250 or more to the campaign of a Regional Board member for elected office. Contact the Regional Board for details if you fall into this category.

E. <u>PROCEDURAL INFORMATION</u>

The Regional Board may meet in closed session to deliberate on a decision to be reached based upon evidence introduced in an adjudicatory hearing [Authority: Government Code 11126(d)]; or to consider the appointment, employment or dismissal of a public employee to hear complaints or charges brought against a public employee [Authority: Government Code Section 11126(a)].

The Regional Board may break for lunch at approximately noon at the discretion of the Chairman. During the lunch break Regional Board members may have lunch together. Regional Board business will not be discussed.

Agenda items are subject to postponement. A listing of postponed items will be posted in the meeting room. You may contact the designated staff contact person in advance of the meeting day for information on the status of any agenda item.

F. AVAILABILITY OF EXECUTIVE OFFICER'S REPORT AND AGENDA MATERIAL

A copy of the written Executive Officer's Report can be obtained by contacting the staff office. A limited number of copies are available at the Regional Board meeting. Agenda Notice for October 11, 2000

EHC 002450

Details concerning other agenda items are available for public reference during normal working hours at the Regional Board's office. The appropriate staff contact person, indicated with the specific agenda item, can answer questions and provide additional information. For additional information about the Board, please see the attached sheet.

G. <u>PETITION OF REGIONAL BOARD ACTION</u>

Any person affected adversely by a decision of the California Regional Water Quality Control Board, San Diego Region (Regional Board) may petition the State Water Resources Control Board (State Board) to review the decision. The petition <u>must</u> be received by the State Board within 30 days of the Regional Board's meeting at which the adverse action was taken. Copies of the law and regulations applicable to filing petitions will be provided upon request.

NOTE: If the State Board accepts a petition for review, the Regional Board will be required to file the record in the matter with the State Board. The costs of preparing and filing the record are the responsibility of the person(s) submitting the petition. The Regional Board will contact the person(s) submitting a petition and inform them of the payment process and any amounts due.

H. <u>HEARING RECORD</u>

Material presented to the Board as part of testimony (e.g. photographs, slides, charts, diagrams etc.) that is to be made part of the record must be left with the Board. Photographs or slides of large exhibits are acceptable.

All Board files, exhibits, and agenda material pertaining to items on this agenda are hereby made a part of the record.

ACCESSIBILITY

I.

The facility is accessible to people with disabilities. Individuals who require special accommodations are requested to contact Ms. Lori Costa at (858) 467-2357 at least 5 working days prior to the meeting. TTY users may contact the California Relay Service at 1-800-735-2929 or voice line at 1-800-735-2922.

i konstanta Monting Libertu ortaniana ortanian politik (ortania) ortania anteana indee eto ane aguar dan Social Beroma i Societario de Constanto de Constanto Sumando Beratikardo anteo esto esto esto esto. I

o generalis e e en el conserva e conserva e el conserva e en encarse e conserva e en secura generalis e en entre de comercia e este encarse forma e conserva e en encarse en el este encarse en encarse e encarse e encarse encarse Agenda Notice for October 11, 2000

DIRECTIONS TO REGIONAL BOARD MEETING

Metropolitan Wastewater Department City of San Diego Auditorium 9192 Topaz Way San Diego

Take I-15 to Clairemont Mesa Blvd. Go west on Clairemont Mesa Blvd. one mile to Complex Street - turn right. Complex Street curves to the left and turns into Topaz Way. The MWD building and main parking lot are on the right but if you continue about a half a block (just before Kearny Villa Road), there is another parking lot on the left.

Page 9

CALIFORNIA REGIONAL WATER QUALITY CONTROL BOARD SAN DIEGO REGION

9771 Clairemont Mesa Boulevard, Suite A San Diego, California 92124-1324

Information: (858) 467-2952 CALNET: (8) 734-2952

BOARD MEMBERS	CITY OF RESIDENCE	APPOINTMENT CATEGORY
Wayne Baglin - Chair	Laguna Beach	Municipal Government
Thomas B. Day - Vice Chair	San Diego	Undesignated Public
Frank Piersall	San Diego	Industrial Water Users
Laurie Black	San Diego	Water Quality
John Minan	San Diego	Water Quality
Janet Keller	Laguna Beach	Recreation/Wildlife
Vacant	[3] A. M. M. Martin, "A set of the first of the first one finance of the first one of th	Water Supply
Vacant		County Government
Vacant	na an ann an Anna an An Anna anna a	Irrigated Agriculture

Executive Staff

John H. Robertus, *Executive Officer* Arthur L. Coe, *Assistant Executive Officer* Lori Costa, *Executive Assistant*

<u>State Board Staff Counsel</u> John Richards

<u>State Board Member Liaison</u> Pete Silva

WATERSHED BRANCH ichael McCann, *Supervising Engineer*

Watershed Protection Northern Region

Robert Morris, *Sr. Water Resource Control Engineer* Rosalind Dimenstein, *Associate WRC Engineer* Stacey Baczkowski, *Environmental Specialist III* David Gibson, *Environmental Specialist III* Elizabeth Lair, *Environmental Specialist II* Christopher Means, *Environmental Specialist I*

Watershed Protection Southern Region

Mark Alpert, Senior Engineering Geologist Kristin Schwall, Assoc. Water Resource Control Engr Dat Quach, Associate Water Resource Control Engr Cynthia Gorham-Test, Environmental Specialist III Phil Hammer, Environmental Specialist III Jane Ledford, Environmental Specialist II

Compliance Assurance

Frank Melbourn, *Assoc Water Resource Control Engr* Rebecca Stewart, *Sanitary Engineering Associate*

Publicly Owned Treatment Works Compliance Brian Kelly, Senior WRC Engineer

Todd Stanley, *Water Resource Control Engineer* Thiara Clemente, *Environmental Specialist II*

ictor Vasquez, *Water Resource Control Engineer* Mona Dougherty, *Water Resource Control Engineer* Robert Baker, *Retired Annuitant*

Industrial Compliance

John Phillips, Senior WRC Engineer Paul Richter, Associate Water Resource Control Engr Hashim Navrozali, Water Resource Control Engineer Dan Phares, Water Resource Control Engineer Whitney Ghoram, Sanitary Engineering Associate Gloria Fulton, Sanitary Engineering Associate Don Perrin, Retired Annuitant

<u>Marine Waters</u>

Peter Michael, Environmental Specialist IV

Inland Surface Waters Greig Peters, Environmental Specialist IV

Watershed Management Coordinator Bruce Posthumus, Senior WRC Engineer

WATER RESOURCE PROTECTION BRANCH David Barker, Supervising Engineer

Land Discharge Unit

John Odermatt, Senior Engineering Geologist Carol Tamaki, Assoc. Water Resource Control Engr Brian McDaniel, Associate Engineering Geologist Craig Carlisle, Associate Engineering Geologist Amy Fortin, Engineering Geologist

Site Mitigation & Cleanup Unit

John Anderson, Senior Engineering Geologist Charles Cheng, Associate Engineering Geologist Vacancy, Associate Engineering Geologist Laurie Walsh, Water Resource Control Engineer Peter Peuron, Environmental Specialist III

Tank Site Mitigation & Cleanup Unit

Julie Chan, Senior Engineering Geologist Corey Walsh, Associate Engineering Geologist Sue Pease, Environmental Specialist III Jody Ebsen, Engineering Geologist Kelly Dorsery, Engineering Geologist Water Quality Standards Unit

-2-

Deborah Jayne, Supv. Environmental Specialist IV Linda Pardy, Environmental Specialist III Alan Monji, Environmental Specialist III Lisa Brown, Environmental Specialist III Lesley Dobalian, Environmental Specialist II Tom Alo, Water Resource Control Engineer Kyle Olewnik, Water Resource Control Engineer

International Border Activities Vicente Rodriguez, Water Resource Control Engineer

Information Systems Management Bob Rossi, Staff Information Systems Analyst

<u>Business Support Services Unit</u> Vacant, *Regional Administrative Officer*

Information Management Rina Dalyot, *Information Systems Technician* Michael Gallina, Office Assistant

Administrative Support Services Diane Welch, *Staff Services Analyst* Vacancy, *Staff Services Analyst* Denise Smith, *Office Technician* Equilla Harris, *Office Technician*

er en Artikise († 1999) 1935 - Balan Song, andre en en en en en Garan Balan Song, andre en en en en en en Balan Signar en et en en en en en en en en Garan Andre en en en en en en en en en andre en en Arrester en en en en en

[24] M. Shee Manager M. Harrison, A. K. Samara, and S. Samara, and Sam Samara, and Samara,

Revised 9/22/00

o politica antipara com anores antipara la coma Presenta da Anerona antipalpera en la

al and a state of the later of

Memorandum

To

: Mr. John Robertus, Executive Officer San Diego Regional Water Quality Control Board ONTROL BOARD 9771 Clairemont Mesa Blvd, Suite A San Diego, CA 92124-1331 2000 DCI 16 P 12: 18

: Department of Fish and Game From

Subject : Comments for Consideration on Resolution Nos. 2000-122 and 2000-123 that Establish Shipyard Sediment Cleanup Levels for Southwest Marine Inc. and National Steel and Shipbuilding Co. (NASSCO) and Corresponding Staff Report Dated October 6, 2000

Department of Fish and Game (Department) staff have reviewed the subject resolutions and corresponding staff report that identify several options being considered for the determination of sediment cleanup levels at Southwest Marine Inc. and NASSCO Shipyards located on San Diego Bay. The Department received the revised staff report on October 10, 2000. We understand that the deadline for the submission of comments has been extended to October 19, 2000. It should be noted that the Department has previously commented on this subject in a memorandum to you dated March 24, 1999. The Department again wishes to state that we are in complete agreement that cleanup of contaminated sediments at Southwest Marine Inc. and NASSCO is vital to the protection of fish and wildlife resources found in San Diego Bay. We appreciate the Shipyard's willingness to voluntarily clean up the contaminated sediments at their respective facilities. However, before the shipyards embark on this very necessary and costly effort, the Department believes that cleanup levels identified by some of the options in the staff report are questionable and need to be modified.

It is our understanding that the use of site-specific Apparent Effects Threshold (AETs) limits developed for the Campbell Shipyard are still being considered as part of Option 4 (p. 38-40) in the revised staff report. Although Option 4 includes additional monitoring, it is our continued opinion that sediment cleanup levels established at 810 parts per million (ppm) for copper, 820 ppm for zinc, 231 ppm for lead, 4.2 ppm for mercury, and 0.95 ppm for polychlorinated biphenyls (PCBs) are not sufficiently protective of fish and wildlife resources found in San Diego Bay. Option 3 is also problematic because it utilizes the Campbell Shipyard AETs as a baseline, then builds in an arbitrary 20% safety factor to reduce the cleanup levels. No scientific justification for the 20% safety factor is given in the report. Cleanup levels for copper, lead, zinc, and PCBs were developed for Campbell Shipyard in the early 1990s, and the mercury cleanup level was developed for a site in Commercial Basin (now known as America's Cup Harbor) in San Diego Bay. According to the provisions of Cleanup and Abatement Order No. 95-21, issued for the Campbell Shipyard, the AETs identified for Campbell were to be used only at the Campbell site, and Order No. 95-21 strictly prohibited their use anywhere else in San Diego Bay. In addition, the data used to develop the Campbell AETs included sites that showed toxicity. Toxicity was also shown at the Commercial Basin site.

Our concern for these cleanup levels stems not only from our review of the Campbell and Commercial Basin studies, but also from new information that has become available since the AETs for these sites were established In our previous correspondence dated March 24, 1999, the Department provided tables of data from the Bay Protection and Toxics Hot Spot (BPTHS) Program that summarized statewide sediment data on copper, zinc, lead, mercury, and PCBs. Mr. John Robertus October 13, 2000 Page Two

The BPTHS data was collected after the Campbell study and includes information from several sites within San Diego Bay. The BPTHS data indicate that several sites around California had concentrations of copper above 400 ppm, zinc above 630 ppm, lead above 171ppm, mercury above 1.54, and PCBs above 0.865 ppm. Sites that had sediment at these concentrations were classified as being in the top 5% worst sites in the State and were associated with acute toxicity. For copper, 86% of the samples at 400 ppm or above showed acute toxicity. Acute toxicity percentages for lead at 171 ppm was 89%, for zinc at 630 ppm - 74% acute toxicity, for mercury at 1.54ppm - 59% acute toxicity, and PCBs at 0.95 ppm - 63% acute toxicity. It should be noted that the same amphipod test was utilized to determine toxicity for both the Campbell study and the BPTHS study. Most importantly, the cleanup levels proposed in Option 3 and Option 4 are significantly higher than the top 5% worst sites in California and would be acutely toxic to benthic organisms.

Additional justification for our concerns can be found in screening guidelines produced by the National Oceanic and Atmospheric Agency (NOAA). These guidelines identify AETs for copper (390 ppm), zinc (410 ppm), mercury (0.41 ppm) and PCBs (0.130 ppm). We note that the NOAA AETs for these constituents are also well below those that would be established by implementing Options 3 or 4. Lastly, the State of Washington has recently passed legislation that establishes cleanup criteria based on AETs for Puget Sound. All of the Puget Sound AETs are well below those identified in Options 3 and 4.

In addition to the above information, it should be noted that your own agency's peer review process determined that the use of the Campbell AETs was not appropriate. Additionally, the staff report indicates that the chemical composition of the sediments at the three shipyards is significantly different when they are compared to each other (p.26, Table 4). The staff report goes on to state that "Because of the high percentages (60%-90%) of the significant differences observed in the analyses, the use of Campbell Shipyard's AET values as sediment cleanup values at NASSCO and Southwest Marine may not be appropriate." (p. 26).

Given the above information, the Department believes that the sediment cleanup levels identified in Options 3 and 4 would not be protective of the beneficial uses established for San Diego Bay. We strongly urge the Regional Water Quality Control Board to consider Option 1 (cleanup to background) or Option 5 (development of site-specific cleanup levels for Southwest Marine and NASSCO) as the most reliable and protective measures for the fish and wildlife resources that utilize San Diego Bay. If Option 5 is chosen, the Department requests that we be allowed to participate in the effort to develop the site-specific cleanup levels for these two facilities. With respect to Option 2, which identifies the use of the NOAA Effects Range Median (ERMs) sediment guidelines as the appropriate cleanup levels, our concerns are similar to those identified in your staff report. ERMs were not meant to be used as criteria, but rather as a screening tool.

The Department hopes that the ongoing process will produce sediment cleanup levels that are truly protective of the fish and wildlife resources that utilize San Diego Bay, and we appreciate the opportunity to review and comment upon the proposed project. As always, Mr. John Robertus October 13, 2000 Page Three

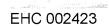
Department personnel are available to discuss our concerns, comments, and recommendations in further detail. To arrange for discussion, please contact Mr. William Paznokas, Environmental Specialist, 4949 Viewridge Ave., San Diego, CA 92123, telephone (619) 467-4218.

Robert N. Tasto, Supervisor Project Review and Water Quality Program Marine Region

cc: Mr. William Paznokas Department of Fish and Game San Diego, California

> Ms. Patty Wolf, Regional Manager Marine Region Department of Fish and Game Los Alamitos, California

(a) Elementaria Additional States (Additional Additional) (Additional) (Addition



November 6, 2000

TO: Vincente Rodriguez, Alan Monji, Tom Alo, CRWQCB-San Diego Region
 FROM: Brett Betts, Washington Department of Ecology, Sediment Management Unit
 SUBJECT: Comments on Regional Board Report Final Sediment Cleanup Levels NASSCO & Southwest Marine Shipyards San Diego Bay - California Regional Water Quality Control Board San Diego Region

I have reviewed the subject report and have the following general and specific comments. Feel free to email or call me if you have any questions regarding my comments.

General Comments

1. **Human Health.** In my review, I didn't see much information on relating human health risk to sediment concentrations. This routinely requires development of a site-specific biota to sediment accumulation factor (BSAF) to relate tissue concentrations that represent the range of acceptable risk to humans with a sediment concentration for the chemical(s) of concern. If a BSAF cannot be developed, tissue levels can be regulated/monitored to protect human health. I have provided specific comments below on particular chemicals of concern and Ecology's experience on development of human health protection levels.

2. **Apparent Effects Threshold values.** There is no documentation provided on your development activities regarding AETs in the past, and so its difficult to provide any comment on their strength and usability. I believe you know that Ecology recently proposed revisions to the AET method for development of sediment criteria in 1999. These changes regarded identification of outliers and reference stations and represent upgrades based on use of best available scientific methods. Tom Gries is a good contact for more information.

3. **Recontamination potential.** In the pros and cons discussion on each alternative, there was little information on recontamination potential and only a brief analysis of natural recovery via SEDCAM. For your information, Ecology views this model as simplistic and generally unacceptable for final recontamination potential evaluations. Ecology recommends use of the Water Quality Analysis Simulation Program (WASP5) to evaluate recontamination potential. For your information, we do consider recontamination potential and natural recovery evaluations to have different purposes although they may use some of the same information.

4. Larval testing. Ecology uses larval sediment bioassays for sediment biological testing including the following oyster, mussel, sand dollar and sea urchin species: Crassostrea gigas, Mytilus edulis, Dendraster excentricus and Stronglyocentrotus purpuratus and S. droebachiensis, respectively.

5. **Benthos**. From the report, it appears total benthic infaunal abundance has been used to define impacts. Were additional benthic endpoints considered/evaluated? Of course, there are many more benthic endpoints and the issue of concern should be assessment of the endpoint's sensitivity to sediment chemical contamination. Ecology previously developed and adopted a Puget Sound AET for major taxa abundance (Crustacea, Mollusca, Polychaeta) in 1991, and that endpoint has been criticized as unacceptably insensitive. Confounding this issue is the overall knowledge that abundance in Puget Sound benthos can change seasonally up to 50%.

Since 1991, Ecology has used EPA Region 10 grant monies to evaluate and prioritize the use of additional benthic endpoints for regulatory use. Currently, Ecology's recommended endpoints for discriminating low contaminant level benthic impacts are Schwarz Dominance Index, enhanced polychaete abundance, Mollusca abundance, Crustacea abundance, and total richness. These recommendations appear in <u>Puget Sound Reference Value Project, Task 3: Development of Benthic Effects</u> <u>Sediment Quality Standards</u> and I will mail you a copy of this report.

6. **Campbell Shipyards/Shelter Island Boatyard**. It wasn't clear to me whether these yards had completed cleanup or whether only cleanup levels had been developed and accepted. Because these yards seem pivotal to the report analyses, additional information could be presented evaluating the impacts of actual cleanup if it has occurred.

7. **Reference Area Performance Standards for sediment quality.** The subject report describes selection of reference stations for comparison to sediment samples from one or more shipyards. Please see comment #11 and Attachment 1 below. I'm sending also sending you a copy of our final 1991 report <u>Reference Area Performance Standards for Puget Sound</u> for your review if you desire.

8. **Cleanup study/report topics.** I know from our discussion at the recent SCCWRP sediment course on the Queen Mary that you were interested in any information Ecology could forward to you regarding the topics we look for in cleanup studies and reports and examples of our reviews. While I'm still searching for good examples, Attachment 2 below is the proposed language for cleanup study requirements from the June 1999 draft of our Sediment Management Standards (SMS) rule. While

this update of the SMS rule was never adopted, it represents our best thinking on requirements for sediment cleanup studies. This draft improves on the language and content currently contained in the adopted 1995 SMS rule.

8. **SEDGUAL.** As I was reading through the report, I couldn't help thinking how I would have added several more figures showing San Diego Bay, the shipyards of interest, bathymetry, known sediment stations, projected remediation areas, reference stations of concern and possibly other features of interest. Additionally, Arc View and Spatial Analyst paired with SEDQUAL are able to estimate sediment impact areas using an inverse distance weighted analysis applied to sediment station data for individual chemicals of concern. Recommend you strongly consider use of these tools in the future.

Specific Comments

1. Page 7, Regional Board Peer Review Follow-up, Sentence 2. I assume this was a typo, that you did actually disagree with some peer comments as identified later in the analyses you provided.

2. Page 15, Timeline. While I'm well aware of sediment cleanup projects that represent careers, e.g., Eagle Harbor and Commencement Bay in Washington State, these long-term projects are usually associated with embayment areas and multi-party liability state and federal superfund investigations. And these efforts can demonstrate completion of significant remedial investigation and feasibility study efforts.

I was pretty surprised and dismayed to see your documentation of ten years of effort for the subject sites. Did sediment investigations proceed? Its not clear if they were started or completed by the companies involved or by the state. Adding some documentation to the timeline regarding site investigation work could be helpful to the unknowing reader.

3. Page 19, last paragraph, page 20, first and fourth paragraphs. This discussion regarding bioaccumulation of arsenic, mercury, butyltin species and PCBs in tissues is significant. These results were apparently discounted as within the range of concentrations reported in fish from other locations in San Diego Bay. I recommend some reconsideration of whether San Diego Bay tissue levels are at levels that represent a threat to human health. The mercury levels AET recommended in the Shelter Island Boatyard discussion strike me as extremely high and potentially insensitive to tissue accumulation/human health risk issues. For your information, Ecology has regulated sediment cleanups in Puget Sound sediments based on human health concerns for PCBs at 1.2 ppm (TOC)

3

at the Puget Sound Naval Shipyard (regulated to 90% Puget Sound reference quality) and for Mercury at 1.2 ppm (dry) in Bellingham Bay, using risk assessment and a regression analysis between local crab tissue and sediment concentrations to identify the sediment cleanup level.

4. Page 21, Peer Review Panel and comments. While the peer review panel was apparently chosen on the basis of "professional experience and reputation concerning bay sediment analysis, and benthic chemistry and toxicity," their experience and knowledge on development and use of the AET methodology was not identified. I am not aware that any of these individuals would be considered an AET expert, much less supportive of the development and use of AETs. Perhaps your review of their qualifications or Tom Gries' knowledge of these scientists supports continued consideration of these scientists as AET experts.

I didn't take the time to review Appendix B on your webpage, but I have the following comments:

Steve Bay - Contamination patterns are different therefore use of the AETs are not appropriate. This comment addresses the robustness of the dataset used to establish the Campbell Shipyard AETs, i.e., 15 stations, and because this dataset is low in number, the AETs may represent site-specific conditions only. Of course, contamination "patterns" are primarily affected by discharge characteristics and physical forces in the receiving water. What I believe Mr. Bay is referring to is the range of chemical contamination seen in the two different locations and whether they are significantly different. If they are different, then the reliability of a particular chemical AET does come into question. While I strongly support your efforts to develop and use AET values for sediment management, Ecology has not used AETs based on less than 50 stations to regulate site-specific cleanup. This does not mean you can't use your 15 station AET values, but that you must accept that there is higher uncertainty with their use. This means that not only could the AETs you have developed change significantly, but also that additional AETs, e.g., mussel, could be substantially more sensitive and drive potential cleanup values to far more stringent levels.

<u>Insufficient data support the AET values' reliability</u>. See my general comment regarding your AET development activities. Were reliability analyses completed?

Russel Fairey – <u>The Campbell Shipyard dataset is insufficient and</u> <u>unsuitable for application of the AET approach.</u> This is a pretty interesting comment and my thoughts on quantity of data are identified above. Regarding unsuitability, in Puget Sound a very limited amount of data was rejected as unsuitable for AET development, primarily due to matrix effects. So, while "unsuitability" is not unheard of, it is certainly not very common and I would be very interested in the specifics of Mr. Fairey's rationale regarding this comment.

The shipyards physical, chemical and biological data are not similar enough. Its interesting to note that Mr. Todd Thornburg's comments were exactly opposite. These kinds of physical analyses are easy to complete and I see by your responses later in the report you consider the sediments similar.

<u>Cleanup levels using an AET approach do not provide the level of</u> <u>environmental protection for the management area.</u> I assume Mr. Fairey is commenting on the sensitivity of the AETs that were developed at Campbell Shipyard, and I would agree that more sensitive AETs may be developed. Given the apparent mandate to protect to background levels, this is an appropriate comment suggesting that the existing AETs may not be stringent enough. The reliability analyses could help answer this question also.

Todd Thornburg - <u>Sediments exhibit low toxicity</u>. This could really speak to the need for additional biological tests, e.g., larval species that may be more sensitive to the chemicals of concern. It also appears none of the peer reviewers commented on human health issues?

<u>Campbell Shipyards AETs are consistent with sediment management</u> <u>standards.</u> I am interested in whose sediment management standards Mr. Thornburg is referring to, as there are some differences from Ecology's sediment management standards, e.g., mercury and PCBs.

5. Page 23, last paragraph. I understand why you recommend the need for an additional biological test, but recommend caution regarding your language "A less desirable alternative is to rely on a total benthic infauna abundance study as the additional test." Often we characterize the goal as to protect benthos and human health, and therefore it is counterintuitive to say benthic analyses is less desirable. I assume you are speaking to the sensitivity of the total abundance endpoint and I as state above, there may well be more sensitive benthic endpoints. In any case, recommend you word this response carefully to distinguish the issue and your rationale clearly.

6. Page 24, Grain size. The discussion here could be improved by some reference to actual ranges of grain size and TOC evaluated, rather than just referring to the statistical test results, i.e., let the reader evaluate the ranges. Maybe this information was in Appendix C, which I didn't review.

7. Page 25/26, Tables 3 and 4. These kind of comparisons make me wonder about what the range of contaminant levels were in the separate locations and which values were used in the statistical evaluations, i.e., means, median, geometric mean. These type analyses often say more about the statistical methods used, than the actual data compared. Some review and discussion of the individual and composite datasets for normality/homogeneity would help the reader too.

8. Page 27, Paragraph 1. Assume you meant "quantity of acid volatile sulfides."

Paragraph 2. The last sentence suggests diversity measures were analyzed. Are results from diversity endpoint measurements available? If so, recommend they be discussed in the report.

Last paragraph. "The AET approach has been used throughout the country..." I'd be interested in your information supporting this claim for strictly selfish reasons. You also recommend cleanup levels can be set at more stringent levels to block for "uncertainties in the data" later on in this paragraph. Which uncertainties are your referring to and why are they important?

9. Page 28, Evaluation of Most Sensitive Beneficial Use, paragraph 2. This states the overt assumption that the benthic community represents the most sensitive beneficial use needing protection from contaminated sediments. In Washington State, human health often sets the most sensitive beneficial use for sediment contamination from PCBs and PAH compounds. Is consideration of human health included in this stated assumption?

10. Page 30, Evaluation of Most Sensitive Beneficial Use, last paragraph. Although site-specific bioaccumulation testing is wise, I assume this just addresses laboratory bioaccumulation tests, not field collected tissue samples. Will field tissue samples be collected? Of course, the difficulty here with human health assessments, is to relate any tissue levels to sediment cleanup levels and post-cleanup monitoring programs. Has any consideration been given to development of BSAF values? How will sediment cleanup values be identified to protect for human health risks?

11. Page 32, Background Reference Stations. This discussion was pretty difficult to understand without having the supporting analyses in Appendix E, which I didn't take the time to review. Ecology defines background differently from reference. We use background as essentially a localized ambient sediment quality condition often used in the context of sediment quality conditions upcurrent/upstream from a particular

discharge; as I often say to determine if one discharger's peanut butter (sediment contaminant) is contaminating another discharger's chocolate (sediment quality condition). Ecology uses reference stations primarily for bioassay testing and they represent a pristine, non-anthropogenically contaminated sediment quality condition which is characteristic of a sitespecific sediment quality for grain size, TOC and other chemical and physical attributes.

We never use the term "background reference" but I believe you mean a localized reference condition. And I'm not sure we would endorse the use of the chemical comparisons in the manner that they were conducted, but its pretty hard to understand what was done by just reading this paragraph.

Our reference stations do have "natural" levels of heavy metals, and also levels of PCBs; PCBs are ubiquitous throughout Puget Sound. But we generally state that reference stations should be well removed from any source of human-caused sediment contamination. I will send you a copy of the 1991 <u>Reference Area Performance Standards for Puget Sound</u> by mail, but have itemized key maximum contaminant levels recommended in the report (Attachment 1). These chemical values represent the 90th percentile by distribution of chemical concentrations found in acceptable reference embayments in Puget Sound. Of course, no reference sediment may exhibit adverse biological effects in benthos or laboratory bioassays. Finally, your Table 6 values for PCBs and mercury strike me as unacceptably high.

(a) a set of the set of the first set of the last set of the se

7

EHC 002430

Attachment 1

Recommended Reference Area Performance Standards - Maximum Allowable Chemical Contamination (Dry Weight) (Table 13 in <u>Reference Area Performance Standards for Puget Sound</u>)

8

Metals (mg/kg)

<u>motore</u>
Arsenic22
Cadmium1.5
Chromium85
Copper53
Lead20
Mercury0.15
Nickel42
Silver0.32
Zinc103

Nonionic Organic Compounds (ug/kg)

LPAH-----200 HPAH-----330 Total PCBs-----47

Total Organic Carbon--2.5%

EHC 002431

Attachment 2 - Draft SMS rule language

WAC 173-204-560 Cleanup study.

(1)Purpose. This section describes cleanup study plan and report standards which meet the intent of cleanup actions required under authority of chapter 90.48 and/or 70.105D RCW, and/or this chapter.

(2) Where a sediment cleanup action occurs under the authority of the chapter 70.105D RCW, the department shall consider compliance with the cleanup study requirements of this section as satisfying the remedial investigation/feasibility study requirements of Chapter 173-340 WAC. However, cleanup actions required under authority of chapter 70.105D RCW must also comply with applicable administrative procedures and public participation requirements associated with performing remedial investigations and feasibility studies. Where there are inconsistencies between this chapter and chapter 173-340 WAC for establishing site identification, site investigation and reporting, cleanup standards, remedies selection, and sampling and analysis, chapter 173-204 WAC shall govern.

(3) The cleanup study plan and report standards in this chapter include activities to collect, develop, and evaluate sufficient information to enable consideration of cleanup alternatives and selection of a site-specific sediment cleanup standard before making a cleanup decision. The cleanup study and report may be separate reports or combined, as approved by the department. Each person performing a cleanup action to meet the intent of this chapter shall submit a cleanup study plan and cleanup study report to the department for review and written approval before implementing any onsite sampling, investigation and cleanup action, except as identified in WAC 173-204-550(3)(d). The department may approve the cleanup study plan as submitted, may approve the cleanup study plan with appropriate changes or additions, or may require preparation of a new cleanup study plan.

(4) The scope of a cleanup study plan shall depend on the specific site informational needs, the site hazard, the type of cleanup action proposed, and the authority cited by the department to require clean up. In establishing the necessary scope of the cleanup study plan, the department may consider cost mitigation factors, such as the financial resources of the person(s) responsible for the cleanup action. In all cases sufficient information must be collected, developed, and evaluated to enable the appropriate selection of a cleanup standard under WAC 173-204-570 and a cleanup action decision under WAC 173-204-580. The sediment cleanup study plan shall address:

(a) Public information/education;

(b) Evaluation of site investigation and cleanup alternatives;

- (c) Sampling plan and recordkeeping; and
- (d) Site safety.

These cleanup study subjects may be included in one sediment cleanup study plan or be submitted as separate plans for review and approval by the department.

(5) The cleanup study plan shall encourage coordinated and effective public involvement commensurate with the nature of the proposed cleanup action, the level of public concern, and the existence of, or potential for adverse effects on biological resources and/or a threat to human health. The department may determine that public information and involvement programs conducted under other authorities or programs meet the intent of this subsection. The cleanup study plan shall address proposed activities for the following public information/education and participation subjects:

(a) When public notice will occur, the length of the comment periods accompanying each notice, establishment and maintenance of a mailing list of interested persons requesting notice, the potentially affected vicinity, and any other areas to be provided notice;

(b) Where public information repositories will be located to provide site information to the public;

(c) Methods for providing information to the public, such as, press releases, public meetings, fact sheets, etc.;

(d) Comment periods. All public notices shall indicate the public comment period on the proposed action. Unless stated otherwise, comment periods shall be for at least thirty days;

(e) Coordination of public participation requirements mandated by other federal, state, or local laws;

(f) Methods of identifying the public's concerns. The methods of identifying the public's concerns may include: interviews, questionnaires, meetings, contacts with community groups or other organizations which have an interest in the site, establishing a citizen advisory group for the site, or obtaining advice from an appropriate regional citizens' public advisory committee;

(g) Methods of addressing the public's concerns and conveying information, proposed alternatives and decisions to the public;

(h) Amendments to the planned public involvement activities; and

(i) Any other elements that the department determines to be appropriate for inclusion in the cleanup study plan.

(6) The content of the cleanup study plan for the site investigation and cleanup alternatives evaluation is determined by the type of cleanup action selected as defined under WAC 173-204-550. As determined appropriate by the department, the cleanup study plan shall report available information and address collection of additional necessary information for the following subjects:

(a) Introduction (general site information). The introduction shall clearly explain why the cleanup study is being performed and define the objectives of the study. The study introduction shall include general site information including but not limited to: (i) Project title;

(ii) Name, address and phone number of the project proponent and coordinator; and

(iii) A legal description of the cleanup site.

(b) Site description, summary of existing information and collection of additional information. This section of the work plan shall provide a review of each category of information that was collected during the site hazard assessment stage. This summary shall report available information and address collection of additional necessary information for the following subjects:

(i) Identification of current and past legal ownership of the site and surrounding area;

(ii) Identification of past and present owners and operators of contaminant source discharges to the vicinity of the site; and

(iii) Characterization of sediment quality at the site and surrounding vicinity using available chemical, biological and risk assessment data;

(iv) Characterization of key site and surrounding area features and conditions including a map(s) to identify, where possible, the following features:

(A) Site and neighboring property boundaries;

(B) Associated shoreland surface topography and site subsurface bathymetry;

(C) Locations in the vicinity of the site that may be considered areas of special importance including:

(I) Spawning areas;

(II) Nursery areas;

(III) Waterfowl feeding areas;

(IV) Shellfish harvesting areas;

(V) Public fishing piers;

(VI) Areas used by species of economic importance;

(VII) Tribal areas of significance;

(VIII) Areas determined to be ecologically unique;

(IX) Water supply intake areas;

(X) Areas used for primary contact public recreation;

(XI) Waterbody locations that are listed under section 303d of the federal Clean Water Act;

(D) Surface and subsurface structures;

(E) Utility line locations and type;

(F) Location of existing or planned navigation lanes, channel markers or buoys;

(G) Current and ongoing point and nonpoint wastewater or stormwater discharges to the site and vicinity; and

(H) Other pertinent information determined necessary by the department.

(v) Area and volume dimensions, if known, or estimates of the site;

(vi)The site boundary defined by the individual contaminants exceeding the applicable sediment quality standards of WAC 173-204-320 through 173-204-340 at the point where the concentration of the contaminant would meet:

(A) The applicable sediment quality standards of WAC 173-204-320 through 173-204-340; and

(B) The applicable minimum cleanup level of WAC 173-204-520; and

(C) Recommended site-specific sediment cleanup standards of WAC 173-204-570.

(c) Project administration. Project administration, coordination and communication. This section of the cleanup study plan should provide information on the project coordinator's proposed coordination methods for task management, quality control, and communications with and between local, state and federal agencies, contractors, subcontractors, and laboratories.

(d) Site investigation. This section of the cleanup study plan shall describe the field investigation, sampling and analysis, and other site physical information collection activities that will take place during the study. The rationale and objectives for each activity shall be identified.

(i) Surface water and sediments. Investigations of surface water hydrodynamics and sediment transport mechanisms to characterize significant hydrologic features such as: Site surface water drainage patterns, quantities and flow rates, areas of sediment erosion and deposition including estimates of sedimentation rates, and actual or potential contaminant migration routes to and from the site and within the site. Sufficient surface water and sediment sampling shall be performed to adequately characterize the areal and vertical distribution and concentrations of contaminants. Recontamination potential of sediments which are likely to influence the type and rate of contaminant migration, or are likely to affect the ability to implement alternative cleanup actions shall be characterized;

(ii) Geology and ground water system characteristics. Investigations of site geology and hydrogeology to adequately characterize the physical properties and distribution of sediment types, and the characteristics of ground water flow rate, ground water gradient, ground water discharge areas, and ground water quality data which may affect site cleanup alternatives evaluations;

(iii) Climate. Information regarding local and regional climatological characteristics which are likely to affect surface water hydrodynamics, ground water flow characteristics, and migration of sediment contaminants such as: Seasonal patterns of rainfall; the magnitude and frequency of significant storm events; prevailing wind direction and velocity;

(iv) Chemical contamination of surface water, sediment and fish and shellfish tissue. Sufficient surface water, sediment and fish and shellfish sampling and analyses shall be conducted to adequately characterize the area and vertical distribution and quantity of chemical contamination.

12

Additionally, fish and/or shellfish tissue sampling and analyses shall be conducted to adequately complete risk assessments for chemical contaminant threats to human health and to characterize the site on the basis of human health threat.

(v) Biological effects from site sediments. Acute and chronic sediment toxicity testing using the confirmatory sediment biological tests identified in WAC 173-204-310 and the biological effects criteria stipulated in WAC 173-204-320(3) and 173-204-520(3), as appropriate, may be performed to confirm the results of chemical tests and to evaluate the interactive effects of multiple chemical contaminants at the site.

(vi) Characterization of sediments for potential removal. At a minimum, sediments that may be proposed for potential removal shall be chemically evaluated as follows:

(A) Areas that could be dredged as part of a cleanup action may be sampled using composited samples over depth at individual stations to characterize the chemical contamination; and

(B) The potential for sediment chemical contaminant mobility and loss in sediments proposed for removal shall be evaluated using elutriate, column leaching and column settling tests or other appropriate tests approved by the department.

(vii) Characterization of sediment fate and transport and natural recovery processes. Site physical, chemical and biological effects shall be evaluated to adequately characterize key factors responsible for the addition to or loss from chemical contaminant levels in site sediments. At a minimum, site sampling and testing shall include:

(A) Surface water current measurements at the water surface and sediment surface;

(B) Identification of surface sediment deposition and resuspension rates using Lead 210 dating and site sediment traps; and

(C) Other tests as determined by the department.

(viii) Land use. Information shall be collected to characterize human populations exposed or potentially exposed to sediment contaminants released from the site and present and proposed uses and zoning for shoreline areas contiguous with the site; and

(ix) Natural resources and ecology. Information shall be collected to determine the impact or potential impact of sediment contaminants from the site on natural resources and ecology of the area such as: Sensitive environment, local and regional habitat, plant and animal species, and other environmental receptors.

(e) Sediment contaminant sources. Sufficient information should be collected on all sources of contamination to site sediments to allow a determination of what source control activities must be performed to ensure the long-term success of site cleanup actions. A description of the location, quantity, areal and vertical extent, concentration and sources of active and inactive waste disposal and other sediment contaminant discharge sources which affect or potentially affect the site must be included. Where determined relevant by the department, the following information shall be obtained by the department from the responsible discharger:

(i) The physical and chemical characteristics, and the biological effects of site sediment contaminant sources;

(ii) The status of source control actions for permitted and unpermitted site sediment contaminant sources; and

(iii) A recommended compliance time frame for known permitted and unpermitted site sediment contaminant sources which affect or potentially affect implementation of the timing and scope of the site cleanup action alternatives.

(f) Data management and analysis. This section of the cleanup study shall describe how environmental and other data collected during the field investigation will be managed and analyzed.

(g) Human health risk assessment. This section of the cleanup study shall describe the techniques that will be used to perform human health risk assessments using data collected during the hazard assessment and during the field investigation. The current and potential threats to human health that may be posed by sediment site contamination shall be evaluated using a risk assessment procedure approved by the department. The human health risk assessment should include:

(i) Discussion of the relevance of available data to human exposure including a discussion of any confirmational fish/shellfish tissue data or bioaccumulation test results collected in conformance with WAC 173-204-310;

(ii) Documentation on the proposed use of site-specific exposure parameters established in conformance with WAC 173-204-520(4); and

(iii) Recommendations and rationale for site-specific cleanup standards for human health protection (WAC 173-204-570).

(h) Applicable state and federal laws and development of cleanup standards. This section of the cleanup study must present the methods and sources of information that will be used to identify applicable state and federal laws and criteria and the methods that will be used to develop proposed cleanup standards. For purposes of this chapter, the term "applicable state and federal laws" includes legally applicable requirements and relevant and appropriate requirements.

(i) Cleanup action alternatives. The cleanup study plan shall present the methods and sources of information that will be used to develop and evaluate the cleanup action alternatives for the site. A preliminary list of technologies to be considered in developing cleanup action alternatives must be presented, and the method that will be used to screen the technologies and combine them into cleanup action alternatives must be described. The cleanup study plan shall also describe the criteria that will be used to screen the technologies and combine them into cleanup action alternatives. (j) The cleanup study plan shall describe the methods to used to comply with the State Environmental Policy Act.

(7) The cleanup study plan shall address proposed sampling and recordkeeping activities to meet the standards of WAC 173-204-600, Sampling and testing plan standards, and WAC 173-204-610, Records management, and the standards of this section.

(8) The cleanup study plan shall address proposed activities to meet the requirements of the Occupational Safety and Health Act of 1970 (29 U.S.C. Sec. 651 et seq.) and the Washington Industrial Safety and Health Act (chapter 49.17 RCW), and regulations promulgated under those acts. These requirements are subject to enforcement by the designated federal and state agencies. Actions taken by the department under this chapter do not constitute an exercise of statutory authority within the meaning of section (4)(b)(1) of the Occupational Safety and Health Act.

(9) In cases where the person(s) responsible for clean up is not able to secure access to sample sediments on lands subject to a cleanup study plan approved by the department, the department may facilitate negotiations or other proceedings to secure access to the lands. Requests for department facilitation of land access for sampling shall be submitted to the department in writing by the person(s) responsible for the cleanup action study plan.

(a) A set in the product of the set of th

the second second

EHC 002438

November 6, 2000

TO:Vincente Rodriguez, Alan Monji, Tom Alo, CRWQCB-San Diego Region**FROM:**Brett Betts, Washington Department of Ecology, Sediment
Management Unit

SUBJECT:

Comments on Regional Board Report Final Sediment Cleanup Levels NASSCO & Southwest Marine Shipyards San Diego Bay - California Regional Water Quality Control Board San Diego Region

I have reviewed the subject report and have the following general and specific comments. Feel free to email or call me if you have any questions regarding my comments.

General Comments

1. **Human Health.** In my review, I didnÁt see much information on relating human health risk to sediment concentrations. This routinely requires development of a site-specific biota to sediment accumulation factor (BSAF) to relate tissue concentrations that represent the range of acceptable risk to humans with a sediment concentration for the chemical(s) of concern. If a BSAF cannot be developed, tissue levels can be regulated/monitored to protect human health. I have provided specific comments below on particular chemicals of concern and EcologyÁs experience on development of human health protection levels.

2. Apparent Effects Threshold values. There is no documentation provided on your development activities regarding AETs in the past, and so its difficult to provide any comment on their strength and usability. I believe you know that Ecology recently proposed revisions to the AET method for development of sediment criteria in 1999. These changes regarded identification of outliers and reference stations and represent upgrades based on use of best available scientific methods. Tom Gries is a good contact for more information.

3. **Recontamination potential.** In the pros and cons discussion on each alternative, there was little information on recontamination potential and only a brief analysis of natural recovery via SEDCAM. For your information, Ecology views this model as simplistic and generally unacceptable for final recontamination potential evaluations. Ecology recommends use of the Water Quality Analysis Simulation Program (WASP5) to evaluate recontamination potential. For your information, we do consider recontamination potential and natural recovery evaluations to have different purposes although they may use some of the same information.

4. Larval testing. Ecology uses larval sediment bioassays for sediment biological

testing including the following oyster, mussel, sand dollar and sea urchin species: Crassostrea gigas, Mytilus edulis, Dendraster excentricus and Stronglyocentrotus purpuratus and S. droebachiensis, respectively.

5. Benthos. From the report, it appears total benthic infaunal abundance has been used to define impacts. Were additional benthic endpoints considered/evaluated? Of course, there are many more benthic endpoints and the issue of concern should be assessment of the endpointÁs sensitivity to sediment chemical contamination. Ecology previously developed and adopted a Puget Sound AET for major taxa abundance (Crustacea, Mollusca, Polychaeta) in 1991, and that endpoint has been criticized as unacceptably insensitive. Confounding this issue is the overall knowledge that abundance in Puget Sound benthos can change seasonally up to 50%.

Since 1991, Ecology has used EPA Region 10 grant monies to evaluate and prioritize the use of additional benthic endpoints for regulatory use. Currently, EcologyÁs recommended endpoints for discriminating low contaminant level benthic impacts are Schwarz Dominance Index, enhanced polychaete abundance, Mollusca abundance, Crustacea abundance, and total richness. These recommendations appear in Puget Sound Reference Value Project, Task 3: Development of Benthic Effects Sediment Quality Standards and I will mail you a copy of this report.

6. **Campbell Shipyards/Shelter Island Boatyard**. It wasnÁt clear to me whether these yards had completed cleanup or whether only cleanup levels had been developed and accepted. Because these yards seem pivotal to the report analyses, additional information could be presented evaluating the impacts of actual cleanup if it has occurred.

7. **Reference Area Performance Standards for sediment quality.** The subject report describes selection of reference stations for comparison to sediment samples from one or more shipyards. Please see comment #11 and Attachment 1 below. IÁm sending also sending you a copy of our final 1991 report Reference Area Performance Standards for Puget Sound for your review if you desire.

8. Cleanup study/report topics. I know from our discussion at the recent SCCWRP sediment course on the Queen Mary that you were interested in any information Ecology could forward to you regarding the topics we look for in cleanup studies and reports and examples of our reviews. While IÁm still searching for good examples, Attachment 2 below is the proposed language for cleanup study requirements from the June 1999 draft of our Sediment Management Standards (SMS) rule. While this update of the SMS rule was never adopted, it represents our best thinking on requirements for sediment cleanup studies. This draft improves on the language and content currently contained in the adopted 1995 SMS rule.

8. **SEDQUAL.** As I was reading through the report, I couldnÁt help thinking how I would have added several more figures showing San Diego Bay, the shipyards of interest, bathymetry, known sediment stations, projected remediation areas, reference stations of concern and possibly other features of interest. Additionally, Arc View and Spatial Analyst paired with SEDQUAL are able to estimate sediment impact areas using an inverse distance weighted analysis applied to sediment station data for individual chemicals of concern. Recommend you strongly consider use of these tools in the future.

Specific Comments

1. Page 7, Regional Board Peer Review Follow-up, Sentence 2. I assume this was a typo, that you did actually disagree with some peer comments as identified later in the analyses you provided.

2. Page 15, Timeline. While IAm well aware of sediment cleanup projects that represent careers, e.g., Eagle Harbor and Commencement Bay in Washington State, these long-term projects are usually associated with embayment areas and multi-party liability state and federal superfund investigations. And these efforts can demonstrate completion of significant remedial investigation and feasibility study efforts.

I was pretty surprised and dismayed to see your documentation of ten years of effort for the subject sites. Did sediment investigations proceed? Its not clear if they were started or completed by the companies involved or by the state. Adding some documentation to the timeline regarding site investigation work could be helpful to the unknowing reader.

3. Page 19, last paragraph, page 20, first and fourth paragraphs. This discussion regarding bioaccumulation of arsenic, mercury, butyltin species and PCBs in tissues is significant. These results were apparently discounted as within the range of concentrations reported in fish from other locations in San Diego Bay. I recommend some reconsideration of whether San Diego Bay tissue levels are at levels that represent a threat to human health. The mercury levels AET recommended in the Shelter Island Boatyard discussion strike me as extremely high and potentially insensitive to tissue accumulation/human health risk issues. For your information, Ecology has regulated sediment cleanups in Puget Sound sediments based on human health concerns for PCBs at 1.2 ppm (TOC) at the Puget Sound Naval Shipyard (regulated to 90% Puget Sound reference quality)

and for Mercury at 1.2 ppm (dry) in Bellingham Bay, using risk assessment and a regression analysis between local crab tissue and sediment concentrations to identify the sediment cleanup level.

4. Page 21, Peer Review Panel and comments. While the peer review panel was apparently chosen on the basis of ‰professional experience and reputation concerning bay sediment analysis, and benthic chemistry and toxicity, their experience and knowledge on development and use of the AET methodology was not identified. I am not aware that any of these individuals would be considered an AET expert, much less supportive of the development and use of AETs. Perhaps your review of their qualifications or Tom GriesÁ knowledge of these scientists supports continued consideration of these scientists as AET experts.

I didnÁt take the time to review Appendix B on your webpage, but I have the following comments:

Steve Bay - Contamination patterns are different therefore use of the AETs are not appropriate. This comment addresses the robustness of the dataset used to establish the Campbell Shipyard AETs, i.e., 15 stations, and because this dataset is low in number, the AETs may represent site-specific conditions only. Of course, contamination ‰patterns are primarily affected by discharge characteristics and physical forces in the receiving water. What I believe Mr. Bay is referring to is the range of chemical contamination seen in the two different locations and whether they are significantly different. If they are different, then the reliability of a particular chemical AET does come into question. While I strongly support your efforts to develop and use AET values for sediment management, Ecology has not used AETs based on less than 50 stations to regulate site-specific cleanup. This does not mean you canAt use your 15 station AET values, but that you must accept that there is higher uncertainty with their use. This means that not only could the AETs you have developed change significantly, but also that additional AETs, e.g., mussel, could be substantially more sensitive and drive potential cleanup values to far more stringent levels.

<u>Insufficient data support the AET values</u> reliability. See my general comment regarding your AET development activities. Were reliability analyses completed?

Russel Fairey - <u>The Campbell Shipyard dataset is insufficient and unsuitable for</u> <u>application of the AET approach</u>. <u>This is a pretty interesting comment and my</u> thoughts on quantity of data are identified above. Regarding unsuitability, in Puget Sound a very limited amount of data was rejected as unsuitable for AET development, primarily due to matrix effects. So, while ‰unsuitability is not unheard of, it is certainly not very common and I would be very interested in the specifics of Mr. FaireyÁs rationale regarding this comment.

The shipyards physical, chemical and biological data are not similar enough. Its interesting to note that Mr. Todd ThornburgÁs comments were exactly opposite. These kinds of physical analyses are easy to complete and I see by your responses later in the report you consider the sediments similar.

<u>Cleanup levels using an AET approach do not provide the level of environmental protection for the management area. I assume Mr. Fairey is commenting on the sensitivity of the AETs that were developed at Campbell Shipyard, and I would agree that more sensitive AETs may be developed. Given the apparent mandate to protect to background levels, this is an appropriate comment suggesting that the existing AETs may not be stringent enough. The reliability analyses could help answer this question also.</u>

Todd Thornburg - Sediments exhibit low toxicity. This could really speak to the need for additional biological tests, e.g., larval species that may be more sensitive to the chemicals of concern. It also appears none of the peer reviewers commented on human health issues?

<u>Campbell Shipyards AETs are consistent with sediment management standards.</u> I am interested in whose sediment management standards Mr. Thornburg is referring to, as there are some differences from EcologyÁs sediment management standards, e.g., mercury and PCBs.

5. Page 23, last paragraph. I understand why you recommend the need for an additional biological test, but recommend caution regarding your language ‰A less desirable alternative is to rely on a total benthic infauna abundance study as the additional test. Often we characterize the goal as to protect benthos and human health, and therefore it is counterintuitive to say benthic analyses is less desirable. I assume you are speaking to the sensitivity of the total abundance endpoint and I as state above, there may well be more sensitive benthic endpoints. In any case, recommend you word this response carefully to distinguish the issue and your rationale clearly.

6. Page 24, Grain size. The discussion here could be improved by some reference to actual ranges of grain size and TOC evaluated, rather than just referring to the statistical test results, i.e., let the reader evaluate the ranges. Maybe this information was in Appendix C, which I didnÁt review.

7. Page 25/26, Tables 3 and 4. These kind of comparisons make me wonder about what the range of contaminant levels were in the separate locations and

which values were used in the statistical evaluations, i.e., means, median, geometric mean. These type analyses often say more about the statistical methods used, than the actual data compared. Some review and discussion of the individual and composite datasets for normality/homogeneity would help the reader too.

8. Page 27, Paragraph 1. Assume you meant ‰quantity of acid volatile sulfides.Â

Paragraph 2. The last sentence suggests diversity measures were analyzed. Are results from diversity endpoint measurements available? If so, recommend they be discussed in the report.

Last paragraph. ‰The AET approach has been used throughout the countryÿÂ IÁd be interested in your information supporting this claim for strictly selfish reasons. You also recommend cleanup levels can be set at more stringent levels to block for ‰uncertainties in the data later on in this paragraph. Which uncertainties are your referring to and why are they important?

9. Page 28, Evaluation of Most Sensitive Beneficial Use, paragraph 2. This states the overt assumption that the benthic community represents the most sensitive beneficial use needing protection from contaminated sediments. In Washington State, human health often sets the most sensitive beneficial use for sediment contamination from PCBs and PAH compounds. Is consideration of human health included in this stated assumption?

10. Page 30, Evaluation of Most Sensitive Beneficial Use, last paragraph. Although site-specific bioaccumulation testing is wise, I assume this just addresses laboratory bioaccumulation tests, not field collected tissue samples. Will field tissue samples be collected? Of course, the difficulty here with human health assessments, is to relate any tissue levels to sediment cleanup levels and post-cleanup monitoring programs. Has any consideration been given to development of BSAF values? How will sediment cleanup values be identified to protect for human health risks?

11. Page 32, Background Reference Stations. This discussion was pretty difficult to understand without having the supporting analyses in Appendix E, which I didnÁt take the time to review. Ecology defines background differently from reference. We use background as essentially a localized ambient sediment quality condition often used in the context of sediment quality conditions upcurrent/upstream from a particular discharge; as I often say to determine if one dischargerÁs peanut butter (sediment contaminant) is contaminating another dischargerÁs chocolate (sediment quality condition). Ecology uses reference stations primarily for bioassay testing and they represent a pristine, nonanthropogenically contaminated sediment quality condition which is characteristic of a site-specific sediment quality for grain size, TOC and other chemical and physical attributes.

We never use the term ‰background reference but I believe you mean a localized reference condition. And IÁm not sure we would endorse the use of the chemical comparisons in the manner that they were conducted, but its pretty hard to understand what was done by just reading this paragraph.

Our reference stations do have ‰natural levels of heavy metals, and also levels of PCBs; PCBs are ubiquitous throughout Puget Sound. But we generally state that reference stations should be well removed from any source of humancaused sediment contamination. I will send you a copy of the 1991 Reference <u>Area Performance Standards for Puget Sound by mail</u>, but have itemized key maximum contaminant levels recommended in the report (Attachment 1). These chemical values represent the 90th percentile by distribution of chemical concentrations found in acceptable reference embayments in Puget Sound. Of course, no reference sediment may exhibit adverse biological effects in benthos or laboratory bioassays. Finally, your Table 6 values for PCBs and mercury strike me as unacceptably high.

Attachment 1

Recommended Reference Area Performance Standards - Maximum Allowable Chemical Contamination (Dry Weight) (Table 13 in Reference Area Performance Standards for Puget Sound)

<u>Metals (mg/kg)</u> Arsenic-----22 Cadmium-----22 Chromiumÿÿÿÿ85 Copper-----53 Lead-----20 Mercury-----0.15 Nickel-----42 Silver-----0.32 Zinc-----103

Nonionic Organic Compounds (ug/kg) LPAH-----200 HPAH------330 Total PCBs-----47

Total Organic Carbon--2.5%

Attachment 2 - Draft SMS rule language

WAC 173-204-560 Cleanup study.

(1)Purpose. This section describes cleanup study plan and report standards which meet the intent of cleanup actions required under authority of chapter 90.48 and/or 70.105D RCW, and/or this chapter.

(2) Where a sediment cleanup action occurs under the authority of the chapter 70.105D RCW, the department shall consider compliance with the cleanup study requirements of this section as satisfying the remedial investigation/feasibility study requirements of Chapter 173-340 WAC. However, cleanup actions required under authority of chapter 70.105D RCW must also comply with applicable administrative procedures and public participation requirements associated with performing remedial investigations and feasibility studies. Where there are inconsistencies between this chapter and chapter 173-340 WAC for establishing site identification, site investigation and reporting, cleanup standards, remedies selection, and sampling and analysis, chapter 173-204 WAC shall govern.

(3) The cleanup study plan and report standards in this chapter include activities to collect, develop, and evaluate sufficient information to enable consideration of cleanup alternatives and selection of a site-specific sediment cleanup standard before making a cleanup decision. The cleanup study and report may be separate reports or combined, as approved by the department. Each person performing a cleanup action to meet the intent of this chapter shall submit a cleanup study plan and cleanup study report to the department for review and written approval before implementing any onsite sampling, investigation and cleanup action, except as identified in WAC 173-204-550(3)(d). The department may approve the cleanup study plan as submitted, may approve the cleanup study plan with appropriate changes or additions, or may require preparation of a new cleanup study plan.

(4) The scope of a cleanup study plan shall depend on the specific site informational needs, the site hazard, the type of cleanup action proposed, and the authority cited by the department to require clean up. In establishing the necessary scope of the cleanup study plan, the department may consider cost mitigation factors, such as the financial resources of the person(s) responsible for the cleanup action. In all cases sufficient information must be collected, developed, and evaluated to enable the appropriate selection of a cleanup standard under WAC 173-204-570 and a cleanup action decision under WAC 173-204-580. The sediment cleanup study plan shall address:

(a) Public information/education;

(b) Evaluation of site investigation and cleanup alternatives;

(c) Sampling plan and recordkeeping; and

(d) Site safety.

These cleanup study subjects may be included in one sediment cleanup study plan or be submitted as separate plans for review and approval by the department.

(5) The cleanup study plan shall encourage coordinated and effective public involvement commensurate with the nature of the proposed cleanup action, the level of public concern, and the existence of, or potential for adverse effects on biological resources and/or a threat to human health. The department may determine that public information and involvement programs conducted under other authorities or programs meet the intent of this subsection. The cleanup study plan shall address proposed activities for the following public information/education and participation subjects:

(a) When public notice will occur, the length of the comment periods accompanying each notice, establishment and maintenance of a mailing list of interested persons requesting notice, the potentially affected vicinity, and any other areas to be provided notice;

(b) Where public information repositories will be located to provide site information to the public;

(c) Methods for providing information to the public, such as, press releases, public meetings, fact sheets, etc.;

(d) Comment periods. All public notices shall indicate the public comment period on the proposed action. Unless stated otherwise, comment periods shall be for at least thirty days;

(e) Coordination of public participation requirements mandated by other federal, state, or local laws;

(f) Methods of identifying the publicÁs concerns. The methods of identifying the publicÁs concerns may include: interviews, questionnaires, meetings, contacts with community groups or other organizations which have an interest in the site, establishing a citizen advisory group for the site, or obtaining advice from an appropriate regional citizensÁ public advisory committee;

(g) Methods of addressing the publicÁs concerns and conveying information, proposed alternatives and decisions to the public;

(h) Amendments to the planned public involvement activities; and

(i) Any other elements that the department determines to be appropriate for inclusion in the cleanup study plan.

(6) The content of the cleanup study plan for the site investigation and cleanup alternatives evaluation is determined by the type of cleanup action selected as defined under WAC 173-204-550. As determined appropriate by the department, the cleanup study plan shall report available information and address collection of additional necessary information for the following subjects:

(a) Introduction (general site information). The introduction shall clearly explain why the cleanup study is being performed and define the objectives of the study. The study introduction shall include general site information including but not limited to:

(i) Project title;

(ii) Name, address and phone number of the project proponent and coordinator; and

(iii) A legal description of the cleanup site.

(b) Site description, summary of existing information and collection of additional information. This section of the work plan shall provide a review of each category of information that was collected during the site hazard assessment stage. This summary shall report available information and address collection of additional necessary information for the following subjects:

(i) Identification of current and past legal ownership of the site and surrounding area;

(ii) Identification of past and present owners and operators of contaminant source discharges to the vicinity of the site; and

(iii) Characterization of sediment quality at the site and surrounding vicinity using available chemical, biological and risk assessment data;

(iv) Characterization of key site and surrounding area features and conditions including a map(s) to identify, where possible, the following features:

(A) Site and neighboring property boundaries;

(B) Associated shoreland surface topography and site subsurface bathymetry;

(C) Locations in the vicinity of the site that may be considered areas of special importance including:

(I) Spawning areas;

(II) Nursery areas;

(III) Waterfowl feeding areas;

(IV) Shellfish harvesting areas;

(V) Public fishing piers;

(VI) Areas used by species of economic importance;

(VII) Tribal areas of significance;

(VIII) Areas determined to be ecologically unique;

(IX) Water supply intake areas;

(X) Areas used for primary contact public recreation;

(XI) Waterbody locations that are listed under section 303d of the federal Clean Water Act;

(D) Surface and subsurface structures;

(E) Utility line locations and type;

(F) Location of existing or planned navigation lanes, channel markers or buoys;

(G) Current and ongoing point and nonpoint wastewater or stormwater discharges to the site and vicinity; and

(H) Other pertinent information determined necessary by the department.

(v) Area and volume dimensions, if known, or estimates of the site;

(vi)The site boundary defined by the individual contaminants exceeding the applicable sediment quality standards of WAC 173-204-320 through 173-204-340 at the point where the concentration of the contaminant would meet:

(A) The applicable sediment quality standards of WAC 173-204-320 through 173-204-340; and

(B) The applicable minimum cleanup level of WAC 173-204-520; and

(C) Recommended site-specific sediment cleanup standards of WAC 173-204-570.

(c) Project administration. Project administration, coordination and communication. This section of the cleanup study plan should provide information on the project coordinatorÁs proposed coordination methods for task management, quality control, and communications with and between local, state and federal agencies, contractors, subcontractors, and laboratories.

(d) Site investigation. This section of the cleanup study plan shall describe the field investigation, sampling and analysis, and other site physical information collection activities that will take place during the study. The rationale and objectives for each activity shall be identified.

(i) Surface water and sediments. Investigations of surface water hydrodynamics and sediment transport mechanisms to characterize significant hydrologic features such as: Site surface water drainage patterns, quantities and flow rates, areas of sediment erosion and deposition including estimates of sedimentation rates, and actual or potential contaminant migration routes to and from the site and within the site. Sufficient surface water and sediment sampling shall be performed to adequately characterize the areal and vertical distribution and concentrations of contaminants. Recontamination potential of sediments which are likely to influence the type and rate of contaminant migration, or are likely to affect the ability to implement alternative cleanup actions shall be characterized;

(ii) Geology and ground water system characteristics. Investigations of site geology and hydrogeology to adequately characterize the physical properties and distribution of sediment types, and the characteristics of ground water flow rate, ground water gradient, ground water discharge areas, and ground water quality data which may affect site cleanup alternatives evaluations;

(iii) Climate. Information regarding local and regional climatological characteristics which are likely to affect surface water hydrodynamics, ground water flow characteristics, and migration of sediment contaminants such as: Seasonal patterns of rainfall; the magnitude and frequency of significant storm events; prevailing wind direction and velocity;

(iv) Chemical contamination of surface water, sediment and fish and shellfish tissue. Sufficient surface water, sediment and fish and shellfish sampling and analyses shall be conducted to adequately characterize the area and vertical distribution and quantity of chemical contamination. Additionally, fish and/or shellfish tissue sampling and analyses shall be conducted to adequately complete risk assessments for chemical contaminant threats to human health and to characterize the site on the basis of human health threat.

(v) Biological effects from site sediments. Acute and chronic sediment toxicity testing using the confirmatory sediment biological tests identified in WAC 173-204-310 and the biological effects criteria stipulated in WAC 173-204-320(3) and 173-204-520(3), as appropriate, may be performed to confirm the results of chemical tests and to evaluate the interactive effects of multiple chemical contaminants at the site.

(vi) Characterization of sediments for potential removal. At a minimum, sediments that may be proposed for potential removal shall be chemically evaluated as follows:

(A) Areas that could be dredged as part of a cleanup action may be sampled using composited samples over depth at individual stations to characterize the chemical contamination; and

(B) The potential for sediment chemical contaminant mobility and loss in sediments proposed for removal shall be evaluated using elutriate, column leaching and column settling tests or other appropriate tests approved by the department.

(vii) Characterization of sediment fate and transport and natural recovery processes. Site physical, chemical and biological effects shall be evaluated to adequately characterize key factors responsible for the addition to or loss from chemical contaminant levels in site sediments. At a minimum, site sampling and testing shall include:

(A) Surface water current measurements at the water surface and sediment surface;

(B) Identification of surface sediment deposition and resuspension rates using Lead 210 dating and site sediment traps; and

(C) Other tests as determined by the department.

(viii) Land use. Information shall be collected to characterize human populations exposed or potentially exposed to sediment contaminants released from the site and present and proposed uses and zoning for shoreline areas contiguous with the site; and

(ix) Natural resources and ecology. Information shall be collected to determine the impact or potential impact of sediment contaminants from the site on natural resources and ecology of the area such as: Sensitive environment, local and regional habitat, plant and animal species, and other environmental receptors.

(e) Sediment contaminant sources. Sufficient information should be collected on all sources of contamination to site sediments to allow a determination of what source control activities must be performed to ensure the long-term success of site cleanup actions. A description of the location, quantity, areal and vertical extent, concentration and sources of active and inactive waste disposal and other sediment contaminant discharge sources which affect or potentially affect the site must be included. Where determined relevant by the department, the following information shall be obtained by the department from the responsible discharger:

(i) The physical and chemical characteristics, and the biological effects of site sediment contaminant sources;

(ii) The status of source control actions for permitted and unpermitted site sediment contaminant sources; and

(iii) A recommended compliance time frame for known permitted and unpermitted site sediment contaminant sources which affect or potentially affect implementation of the timing and scope of the site cleanup action alternatives.

(f) Data management and analysis. This section of the cleanup study shall describe how environmental and other data collected during the field investigation will be managed and analyzed.

(g) Human health risk assessment. This section of the cleanup study shall describe the techniques that will be used to perform human health risk assessments using data collected during the hazard assessment and during the field investigation. The current and potential threats to human health that may be posed by sediment site contamination shall be evaluated using a risk assessment procedure approved by the department. The human health risk assessment should include:

(i) Discussion of the relevance of available data to human exposure including a discussion of any confirmational fish/shellfish tissue data or bioaccumulation test results collected in conformance with WAC 173-204-310;

(ii) Documentation on the proposed use of site-specific exposure parameters established in conformance with WAC 173-204-520(4); and

(iii) Recommendations and rationale for site-specific cleanup standards for human health protection (WAC 173-204-570).

(h) Applicable state and federal laws and development of cleanup standards. This section of the cleanup study must present the methods and sources of information that will be used to identify applicable state and federal laws and criteria and the methods that will be used to develop proposed cleanup standards. For purposes of this chapter, the term ‰applicable state and federal laws includes legally applicable requirements and relevant and appropriate requirements.

(i) Cleanup action alternatives. The cleanup study plan shall present the methods and sources of information that will be used to develop and evaluate the cleanup action alternatives for the site. A preliminary list of technologies to be considered in developing cleanup action alternatives must be presented, and the method that will be used to screen the technologies and combine them into cleanup action alternatives must be described. The cleanup study plan shall also describe the criteria that will be used to screen the technologies and combine

them into cleanup action alternatives.

(j) The cleanup study plan shall describe the methods to used to comply with the State Environmental Policy Act.

(7) The cleanup study plan shall address proposed sampling and recordkeeping activities to meet the standards of WAC 173-204-600, Sampling and testing plan standards, and WAC 173-204-610, Records management, and the standards of this section.

(8) The cleanup study plan shall address proposed activities to meet the requirements of the Occupational Safety and Health Act of 1970 (29 U.S.C. Sec. 651 et seq.) and the Washington Industrial Safety and Health Act (chapter 49.17 RCW), and regulations promulgated under those acts. These requirements are subject to enforcement by the designated federal and state agencies. Actions taken by the department under this chapter do not constitute an exercise of statutory authority within the meaning of section (4)(b)(1) of the Occupational Safety and Health Act.

(9) In cases where the person(s) responsible for clean up is not able to secure access to sample sediments on lands subject to a cleanup study plan approved by the department, the department may facilitate negotiations or other proceedings to secure access to the lands. Requests for department facilitation of land access for sampling shall be submitted to the department in writing by the person(s) responsible for

the cleanup action study plan.



Campbell Industries Foot of 8th Ave. & Harbor Drive P.O. Box 121870, San Diego, CA 92112-1870 Telephone: (619) 233-7115 Tele Fax: (619) 233-5259

> ين. 12

CAMPBELL INDUSTRIES CAMPBELL SHIPYARD NPDES REPORT FILE: 7 02/2000-11/2000 03-0041.03 STATUS: C

November 8, 2000

VIA MESSENGER

John H. Robertus Executive Officer California Regional Water Quality Control Board San Diego Region 9771 Clairemont Mesa Blvd., Suite A San Diego, CA 92124-1324

Re: Campbell Industries' Comments on the AET Process for Developing Bay-Bottom Sediment Cleanup Standards (RWQCB Resolutions Nos. 2000-122 and 2000-123)

Dear Mr. Robertus:

Campbell Industries (Campbell) appreciates the additional time granted by the Regional Water Quality Control Board (RWQCB) to provide comments in support of the scientific integrity of the Apparent Effects Threshold (AET) approach to develop sediment cleanup standards. The issue is particularly important to Campbell, as the AET approach was applied at the Campbell site to develop those site-specific sediment cleanup standards adopted in Cleanup and Abatement Order (CAO) No. 95-21.

A. Introduction

-

The Campbell shipyard sediment standards were developed jointly by Campbell and the RWQCB staff at considerable expense (over \$2 million) during the course of approximately seven years. The remediation of the soils and sediments are planned to coincide with the demolition and redevelopment of the site. Campbell ceased all operations at the shipyard on September 30, 1999 and entered into an agreement with the Port on November 16, 1999 to prepare the site for hotel redevelopment. RWQCB issued a Notice of Violation on August 24, 2000 based on the grounds that the remediation had not been completed by June 1, 2000. Campbell is working jointly with the Port to provide a revised schedule for completion. To date, the site has been demolished and extensively assessed and re-assessed. Over the last year, more than 10,000 additional regional soil and sediment data points have been obtained and analyzed. Campbell is in a position to proceed with remediation once revised soil and sediment work plans are approved and the Army Corps of Engineers issues an appropriate dredging permit, which has been pending for over one year.

03-0041.03

Designers and Builders of the World's Finest Tuna Purse Seine Vessels.
 Three Floating Dry Docks
 Naval Architecture and Engineering Departments
 Complete Shop Facilities.
 Southern California's Leading Ship Repair Yard for Commercial and Navy Vessels Located in the Heart of San Diego Bay.

These comments supplement the preliminary October 19 comments submitted by Campbell following developments at the October 11 Board hearing concerning the AET process for bay-bottom sediments. Although the October 11 agenda indicated discussions would pertain to other shipyards, much of the discussion apparently centered on the Campbell site and its AET cleanup levels. Campbell was surprised by these reports. In response to these developments, Campbell promptly requested that the original October 19 deadline for public input be extended through November 8 so that Campbell could obtain the hearing transcript and understand the basis for the Board's concerns.

B. <u>The AET Process is Scientifically Sound and Increasingly Accepted Across the</u> <u>Country</u>

The attached comments from sediment quality experts, Lucinda Jacobs, Ph.D., of Exponent and John Herzog, Ph.D., of Hart Crowser, discuss the scientific integrity of the AET process at the Campbell site and the increasing acceptance of the AET approach across the country. Both experts have extensive sediment remediation and AET experience in the State of Washington, which has led the nation on this issue. Dr. Jacobs was involved in the development of the AET standards at the Campbell site in the early 1990s. Dr. Herzog also brings considerable Puget Sound expertise to the Campbell project and is working on behalf of Campbell with the RWQCB staff to develop an updated sediment work plan.

The practical considerations in favor of maintaining the AET approach at the former Campbell shipyard have been outlined in our October 19 preliminary submittal. These considerations include (i) the enormous investment of time and resources in developing the AET standards for the Campbell site, (ii) the legacy of substantial third party and municipal discharges into the shipyard leasehold since the early part of this century, and (iii) the adverse impacts to the future ballpark redevelopment.

Even assuming "background" could be defined in a Bay that has received well over a century's worth of industrial, military, and municipal deposits, a "background" program is fundamentally flawed because it is not rooted in toxicology and science. It is rooted in the notion that all "human impact" must be reversed, once argued by environmentalists in the aftermath of pervasive agricultural use of DDT from the 1940s through 1972 to control insects and the usage of lead additives in fuels through 1970s and 1980s. Although DDT and lead now exist at detectable ambient "background" levels throughout California and the world as a result of past usage, it is not subject to serious dispute that levels exist at which neither substance presents a material threat to human health or the environment. In recognition of this fact, even most environmentalists now recognize that all past industrial releases cannot feasibly be reversed to pre-industrial era "background." Simply put, the AET process focuses more on toxicity than removing every molecule from San Diego Bay.

.

> C. <u>The AET Opponents Erroneously Assert That the "Law" Requires Sediments to be</u> Dredged to "Background" Sediment Conditions

Of particular concern, the Environmental Health Coalition (EHC), Bay Keeper and the San Diego Audubon Society (collectively, the "AET opponents") erroneously state that the "law requires cleanup" to "background" sediment conditions. No such law exists. Indeed, as Paragraph 33 of the CAO recognizes "[t]here are currently no sediment quality objectives established for use in California." The Porter-Cologne Act regulates <u>discharges to water</u>. It does not regulate <u>sediment quality</u> or sediment conditions reflective of over 100 years of accumulated regional discharges to San Diego Bay. Only the State of Washington has adopted numerical sediment quality standards, and these standards are <u>based upon AET principles</u>.

State Water Resources Control Board (State Board) Resolution 92-49 was cited repeatedly by the AET opponents during the October 11 hearing in an effort to shoehorn established water quality policies into a new sediment quality program. Properly read, Regulation 92-49 is a compilation of various <u>water quality</u> "policies" and "procedures." Indeed, no court has applied Resolution 92-49 to impose new sediment quality standards. Nor has the State Board ever interpreted Resolution 92-49 to require any sediment-dredging project attain sediment background conditions. Campbell is not aware of a single dredging project in California where any Regional Board has purported to apply Resolution 92-49 as legal authority to require dredging to "sedimentary background" levels.

Although Resolution 92-49 was in existence for three years before the Board adopted the Campbell CAO 95-21, the State never attempted to invoke it in connection with Campbell's sediment cleanup levels. The Campbell CAO and AET standards are legally based on the site's 1985 NPDES permit and Section 13304 of the Porter-Cologne Act relating to <u>discharges</u> to water of certain shipyard repair byproducts.

Unfortunately, much confusion has been created by the AET opponents in loosely equating impacts to the regional benthic community arising from shipyard sediment quality and ambient ocean "water quality." Sediment quality and water quality are <u>not</u> equivalent. Impacted sediments may or may not affect water quality depending upon, for example, the extent of contact with the water column or isolation of the sediments by physical barriers (such as further sediment deposits, a site cap, or a bulkhead for impacted downtown San Diego soils).

EHC has overreached before on the issue of San Diego Bay sediments, seeking in 1991 to apply the federal and state anti-degradation policies for water quality to prohibit <u>all</u> treated or untreated construction dewatering, cleanup dewatering and permanent dewatering discharges to San Diego Bay. <u>See In the Matter of the Petition of Environmental Health Coalition</u>, SWRCB Order WQ 91-10; 1991 WL 214438 (Sept. 26, 1991), a copy of which is attached as Exhibit 3. In response to growing evidence of high levels of groundwater pollution in downtown San Diego, this Board adopted in 1991 effluent limits in the General NPDES Permit for San Diego Bay that required treatment of all dewatering activities so that discharges would be cleaner than the receiving Bay waters. EHC appealed.

The State Board rejected EHC's position to stop all discharges to the Bay, concluding that it "would be tantamount to prohibition of all ground water cleanup activity and new construction in downtown San Diego." Of note, in attempting to forbid dewatering discharges altogether to the Bay, <u>EHC proposed</u> biological testing of sediments "as a reliable indicator of possible adverse impacts to aquatic life." Not only does EHC now depart from its earlier 1991 support of biological testing of sediments, which Campbell has already undertaken, it fails to consider the practical consequences of its "sediment background" proposal, such as resuspension of contaminants, upland disposal of sediments.¹

In 1992, the very year Resolution 92-49 was adopted by the State Board, EHC challenged another sediment remediation project in San Diego Bay. Specifically, it opposed the RWQCB's upward adjustment of the site-specific sediment cleanup level for copper at Paco Terminals in National City, which level was raised from 1000 to 4000 mg/kg. See In the Matter of the Petition of Environmental Health Coalition and Eugene J. Sprofera, SWRCB Order No. WQ 92-09; 1992 WL 297157 (Sept. 17, 1992), a copy of which is attached as Exhibit 4. Paco Terminals stored and loaded copper ore in National City in the late 1970s. The "background" sediment copper concentration in San Diego Bay at the time was apparently 110 mg/kg.

In 1992, the Paco Terminals site-specific cleanup level for copper was modified by this Board from nine times "background" for copper (1000 mg/kg) to 36 times "background" (4000 mg/kg). The copper level outlined in the CAO was adjusted upward by this Board based on the submittal of additional sediment data that showed 4000 mg/kg of copper in the sediment would maintain copper concentrations in the water column at less than 5 μ g/l (6-month median). The Board concluded 5 μ g/l of copper in water would sufficiently protect beneficial uses in San Diego Bay.

Upon review, the State Board stated that it could not conclude that the available data established with sufficient accuracy that the 4000 mg/kg sediment standard would maintain water concentrations at Paco Terminals below the numerical water quality objective for copper of $2.9 \mu g/l$ (1-hour average), as outlined in the 1974 "Enclosed Bays and Estuaries Plan." The State

,

-

It is noteworthy that the AET opponents stated at the October 11 hearing that they are willing to accept re-suspension of contaminants into the San Diego Bay water column and shallow sediments through extensive dredging. The National Academy of Sciences, however, is expected to issue a seminal report on dredging this fall. This report is expected to evaluate the effectiveness of extensive dredging. In August 2000, General Electric completed an evaluation of 26 dredging projects, which concluded that dredging may actually re-suspend significant contamination and leave behind even higher concentrations of contaminants in surface sediments. A copy of this evaluation report is attached as Exhibit 5. The dredging report further demonstrates that sediment cleanups across the country are based upon mainly principles of toxicology and not default "background" conditions. The Board should await and consider the forthcoming National Academy of Sciences report on dredging projects.

Board elected to reinstate the 1000 mg/kg cleanup level at Paco Terminals (9 times background) unless and until more site-specific testing on copper was conducted at 36 times background that showed concentrations in the water column remained below 2.9 μ g/l, the 1-hour standard for copper outlined in the Enclosed Bays and Estuaries Plan.

In challenging the adjustment to the Paco Terminal sediment cleanup level, EHC stated, as here, that the 4000 mg/kg sediment cleanup level would violate the Porter-Cologne Act Section 13304 (discharges to water) and all related state water policies. Of note, EHC argued in favor of the initial 1000 mg/kg sediment standard for copper (or nine times "background"). At Paco Terminals, EHC apparently never took the position that the 110 mg/kg "background" Bay concentration for copper should be the cleanup level or was "required by law."

The State Board also never suggested that Resolution 92-49 governs Paco Terminals sediment quality or mandates "background" sediment conditions in San Diego Bay. The State Board in fact acknowledged, as does Paragraph 33 of CAO 95-21, that numerical sediment quality standards <u>do not exist</u> in California. At the Paco Terminals site, the focus of the State Board was to determine whether available site-specific testing of sediments would effectively confirm that dissolved copper concentrations in the water column would be maintained within the 1-hour numerical <u>water</u> standards outlined in the State's Enclosed Bays and Estuaries Plan.

The AET approach at Campbell is even more protective than the approach at Paco Terminals. Whereas, in 1992 the standard for copper cleanup at Paco Terminals was 1000 mg/kg, it is 810 mg/kg at Campbell. However, EHC contradicts its prior position before this Board, arguing at this juncture in favor of "sediment background" or a "no human contact" standard instead of focusing more appropriately on water quality or biological data. This is the functional equivalent of seeking to reverse all background concentrations of DDT or lead in California relating to past agricultural and industrial practices. Unlike today, EHC never took the position at Paco Terminals that Resolution 92-49 required the attainment of background conditions for copper. Rather, EHC argued in favor of a standard <u>well above background</u>, citing the same authority it purports nine years later requires cleanup to standards that existed "before human contact."

The AET opponents also ignore the accumulated impacts to sediments from decades of storm water discharges from the adjoining Switzer Creek and municipal discharges from the City incinerator and Eighth Avenue storm drain, both of which impact the Campbell site directly. It is not subject to serious dispute that these non-shipyard sources have degraded water quality generally around the shipyard which, in turn, have led to deposits and impacts to regional sediments. To be clear, despite the AET opponents' aggressive misinterpretations of water quality law, Resolution 92-49 is not a sediment quality statute. Nor does this Resolution purport to apply to discharges to the Bay unrelated to Campbell.

Nevertheless, at the October 11 hearing, the AET opponents repeatedly maligned the Campbell standards as "improper" and "bad precedent," never once addressing the increasing scientific acceptance of the AET process across the country and the years of successful AET

SD_DOCS\243143.2 [W97]

application in Puget Sound and elsewhere. The process is highly deliberative, in Campbell's case taking over seven years and approximately \$2 million in studies and assessment to develop appropriate standards in conjunction with the staff. Ignoring the weight of scientific and empirical evidence, the AET opponents demand that this Board -- irrespective of cost consequences and decades of municipal discharges -- compel certain Port tenants to restore San Diego Bay to those conditions that existed "before any human impact." This position resembles EHC's 1991 proposal to prohibit further development in downtown San Diego. Given the extensive use of the Bay by the City, military and various utilities for disposal purposes in the 1800s and 1900s, one would have reach back well over 120 years across the entire Bay even to meet EHC's "no human impact" standard.

Campbell understands that various comments were also made at the last hearing regarding the availability of insurance. Campbell's insurance carriers have thus far denied all claims made by the former shipbuilder under its policies in connection with CAO 95-21. While Campbell disputes the basis for the carriers' denial, it would be erroneous to conclude that Campbell can rely upon insurance.

D. <u>Conclusion</u>

In summary, the AET opponents attempt to shoehorn water quality policies that do not even purport to regulate sediment quality into a draconian sediment program. In so doing, EHC completely contradicts its prior representations to this Board. The long-term impacts of such a non-AET program on the Port, terminal operations and small boatyards have never been addressed. The AET opponents overlook decades of military, industrial and municipal practices that have led to accumulated deposits in Bay sediments, assuming incorrectly that Campbell or other individual Port tenants are solely responsible. As discussed in our October 19 comments, the third party impacts are significant and cannot be overlooked.

The weight of science flatly contradicts the position of the AET opponents. The law also fails to support their position. In short, the AET process works well at the Campbell site, and there is no reason to believe that this scientific approach would not work well at other sites. Thank you for your courtesy and consideration of this important matter.

H. Allen Fernstrom

ATTACHMENTS

cc: Vicente R. Rodriguez (RWQCB) (20 copies) Tom Alo (RWQCB) John Richards, Esq. (SWRCB)

SD_DOCS\243143.2 [W97]

INDEX OF EXHIBITS IN SUPPORT OF CAMPBELL INDUSTRIES NOVEMBER 8, 2000 COMMENTS ON THE AET PROCESS

EXHIBIT	DESCRIPTION
1	Comments of Lucinda Jacobs, Ph.D. of Exponent, dated November 7, 2000
2	Comments of John Herzog, Ph.D. of Hart Crowser, dated November 7, 2000
3	In the Matter of the Petition of Environmental Health Coalition,
	SWRCB Order WQ 91-10; 1991 WL 214438 (Sept. 26, 1991) [Dewatering Matter]
4	In the Matter of the Petition of Environmental Health Coalition and Eugene J.
	Sprofera
	SWRCB Order No. WQ 92-09, 1992 WL 297157 (Sept. 17, 1992)
	[Paco Terminals Matter]
5	"Environmental Dredging: An Evaluation of its Effectiveness in Controlling Risks,"
	General Electric Company Corporate Environmental Programs, Albany New York
	(Aug. 2000)
6	August Felando, "The Last Boat from Tunaville: A History of San Diego's Tuna
	Industry," San Diego Lawyer, p. 32 (Nov./Dec. 2000)



Apparent Effects Threshold—Background and Rationale for Use in San Diego Bay

Lucinda Jacobs, Ph.D.

The Apparent Effects Threshold (AET) approach is a proven, technically sound method that has been used to develop site-specific sediment quality values for the Campbell Shipyard site. I participated directly in the development of the sediment cleanup levels for Campbell Shipyard from 1990 to 1995.

The primary impetus for this technical memorandum is the recent attacks on the AET approach by individuals who are not fully informed of the technical basis of the AET approach or its developmental background. Cleanup to AET has been described as cleanup to the "edge of destruction," which is inflammatory rhetoric with no basis in fact. Cleanup to background levels, which has been advanced by some as the only protective cleanup alternative, would in fact be cleanup to arbitrarily defined numerical values with no relationship to potential adverse effects. The fact that cleanup to background would be the most costly alternative in no way makes it better or technically defensible.

Cleanup to background is not science-based. All of the various methods that have been used to develop sediment quality values (e.g., AET values, equilibrium partitioning values, the National Oceanic and Atmospheric Administration's ER-L and ER-M, U.S. Fish and Wildlife's NEC values) have demonstrated that adverse effects occur well above background levels. The whole purpose of developing effects-based cleanup levels is to optimize the effectiveness of the cleanup. As cleanup levels approach background, the potential for "false positives" increases. Time and resources are spent to clean up sediments that do not warrant cleanup. Furthermore, cleanup results in short-term injury to the benthic infauna that inhabit the sediment. This technical memorandum provides background on the development of the AET approach, its validation by technical peer review and regulatory agencies, and its application in San Diego Bay.

Background

The AET approach is a method used to identify chemical concentrations in sediments above which statistically significant biological effects are expected to occur. The method was first developed in the mid-1980s for use at the Commencement Bay Superfund site, a heavily industrialized harbor in Tacoma, Washington. The method was subsequently reviewed by a U.S. Environmental Protection Agency (EPA) science advisory board (U.S. EPA 1989), which determined that:

The method has major strengths in its ability to determine biological effects and assess interactive chemical effects. The method is considered by the subcommittee to contain sufficient scientific merit that, with appropriate validation, it could be used to estimate sediment quality at specific sites.

They stated further:

The Subcommittee recognizes the Apparent Effects Threshold Approach is a credible step toward development of a technically defensible tool for managing contaminated sediments. The approach provides a constructive beginning towards assessing the impact of mixtures of chemicals as they occur in actual situations. Such innovative empirical approaches that assess actual contamination and concomitant effects are encouraged and applauded by the Subcommittee.

In the time since its initial application in Commencement Bay, the AET approach has been used by other regulatory programs in the development of guidelines for the protection of aquatic life. The Urban Bay Toxics Action Program, initiated in 1984 in the

,

State of Washington, was a multiphase program to control pollution of urban bays in Puget Sound, and was a major component of the Puget Sound Estuary Program (PSEP). Major funding and overall guidance for the program was provided by the EPA Office of Wetlands, Oceans, and Watersheds. In the PSEP, AET values were used in conjunction with site-specific biological tests in the assessment of sediment contamination to define and rank problem areas.

In 1985, the Puget Sound Dredged Disposal Analysis (PSDDA) program was initiated to develop environmentally safe and publicly acceptable options for unconfined, open-water disposal of dredged material that was being removed for navigational purposes. PSDDA is a cooperative program conducted under the direction of the U.S. Army Corps of Engineers. AET values were used to develop chemical-specific guidelines to determine whether biological testing on contaminated dredged material was needed prior to dredging and disposal.

Washington State adopted sediment management regulations, referred to as Sediment Management Standards, in April 1991. These standards address both sediment source control and sediment cleanup activities. The regulations include standards for a large number of chemicals that commonly occur in sediments. These numerical values were developed using the AET approach.

Chris Ingersoll of the U.S. Fish and Wildlife Service used an approach similar to the AET approach to develop sediment quality values for the Great Lakes (Ingersoll et al. 1996). He called these freshwater sediment quality values No Effects Concentrations (NECs). The primary differences between NEC values and AETs are that NECs were also calculated for pore water concentrations (AETs have only been developed for whole sediment samples) and comparisons were made to a laboratory control rather than a field reference sample.

Since their development, the AET approach and the closely related NEC approach have been used throughout the United States to develop sediment quality values, cleanup levels, and decision criteria.

Overview of Technical Approach

The AET approach is included in EPA's *Sediment Classification Methods Compendium* (U.S. EPA 1992). As discussed in that document, the AET approach can be used to:

- Determine the spatial extent and relative priority of areas of contaminated sediment
- Identify potential problem chemicals in impacted sediments and focus cleanup on potential sources
- Define and prioritize laboratory studies for determining cause-effect relationships
- With appropriate safety factors, screen sediments in regulatory programs that involve extensive biological testing.

For remedial action programs, the AET approach can be used to address the following specific regulatory needs (U.S. EPA 1992):

- Provide a preponderance of evidence for narrowing a list of problem chemicals measured at a site
- Provide a predictive tool for cases in which site-specific biological testing results are not available
- Enable designation of problem areas within a site

CUT 005799

 $\mathsf{H}^{\mathcal{X}}$

- Provide a consistent basis on which to evaluate sediment contamination and to separate acceptable from unacceptable conditions
- Provide an environmental basis for triggering sediment remedial action
- Provide a reference point for a cleanup goal.

AET values are derived using a straightforward mathematical formula that relates biological and chemical data from field collected samples. For a given data set, the AET for a particular chemical is the highest "no-effects" sediment concentration, above which a particular biological effect (e.g., reduced growth of a particular test species) is always observed. The biological response at the location with the next highest chemical concentration (i.e., the station or stations above the AET) often reflects fairly mild or limited biological responses. For example, at Campbell Shipyard, a statistically significant adverse response was detected at only 4 of the 14 test stations for the amphipod test,¹ and ranged from 26 to 36 percent mortality. Although these stations were defined as impacted and used to develop cleanup levels for Campbell Shipyard, it is not unusual to see this level of response in clean reference areas simply due to physical conditions (e.g., sediment grain size) or variations in organism sensitivity. AETs are not just derived from lethal (i.e., mortality) endpoints. For example, at Campbell Shipyard, the growth of *Neanthes*, a polychaete worm, was evaluated.

When multiple biological tests are conducted, a corresponding number of AETs are generated for each chemical of interest. The lowest of these values is commonly referred to as the LAET, and represents the most protective sediment quality value for a particular

¹ The amphipod test used at the Campbell Shipyard site used the organism *Rhepoximius abronius*. This test method has been developed and refined by researchers throughout the country. The method is formalized in protocols of EPA and the American Society for Testing and Materials. This organism was originally selected as a test organism because it lives in the sediments and is considered sensitive to toxic chemicals.

chemical. The environmentally protective LAET was used as the cleanup level at the Campbell Shipyard site.

The occurrence of biologically impacted stations below the AET of a single chemical does not imply that AET values in general are not protective against biological effects, only that a single chemical may not account for all stations with biological effects.

Use of the AET Approach in San Diego Bay

The AET approach was used at the Campbell Shipyard site because it is a sound scientific method that uses a preponderance of evidence to develop site-specific sediment quality values. It is a widely accepted approach that has been approved for use by EPA (U.S. EPA 1989, 1992) and has been incorporated into a number of regulatory programs. The work done at Campbell Shipyard is some of the earliest work done on marine sediments using integrated biological and chemical testing. Staff members of the San Diego Regional Water Quality Control Board (RWQCB) were closely involved with the design and implementation of the sediment investigation. Port staff were also kept apprised of the process throughout the investigation and remedy development.

The use of the AET approach at the Campbell Shipyard site was first proposed in the study proposal, which was submitted to RWQCB staff in 1990 (PTI 1990). This work culminated in the *Remedial Action Alternatives Analysis Report* (PTI 1993). The cleanup levels for the Campbell Shipyard site, which are based on AET values, were approved and incorporated into the Cleanup and Abatement order, which was finalized in 1995. The Campbell Shipyard investigation is still one of the most thorough and rigorous environmental investigations conducted in San Diego Bay. Chemical analyses, sediment toxicity testing, benthic infauna enumeration, and bioaccumulation analyses (i.e., analysis of fish and shellfish) were conducted at the site to assess potential hazards not only to aquatic organisms that live on the site, but to humans and wildlife that could consume fish and shellfish from the site. Both the tests and test interpretation methods used at the

Campbell Shipyard site have withstood the test of time, and are still being used

throughout the country. There is no technically defensible reason to revisit the cleanup

levels developed for Campbell Shipyard or to reject their use at this site.

References

Ingersoll, C.G., P.S. Haverland, E.L. Brunson, T.J. Canfield, F.J. Dwyer, C.E. Henke, N.E. Kemble, D.R. Mount, and R.G. Fox. 1996. Calculation and evaluation of sediment effect concentrations for the amphipod *Hyalella azteca* and the midge *Chironomus riparius*. J. Great Lakes Res. 22(3):602–623.

PTI. 1990. Study proposal: Campbell Shipyard sediment characterization – Phase 2. Prepared for Campbell Industries, San Diego, CA. PTI Environmental Services, Bellevue, WA.

PTI. 1993. Campbell Shipyards: remedial action alternatives analysis report. Prepared for MARCO Seattle, Seattle, WA. PTI Environmental Services, Bellevue, WA.

U.S. EPA. 1989. Report of the sediment criteria subcommittee: evaluation of the apparent effects threshold (AET) approach for assessing sediment quality. SAB-EETFC-89-027. U.S. Environmental Protection Agency, Office of the Administrator, Science Advisory Board, Washington, DC.

U.S. EPA. 1992. Sediment classification methods compendium. EPA 823-R-92-006. U.S. Environmental Protection Agency, Office of Water.

e cum second 🤁

www.hartcrowser.com



Tel 206.324.9530

Anchorage November 7, 2000 John H. Robertus **Executive Officer Beston** California Regional Water Quality Control Board San Diego Region 9771 Clairemont Mesa Blvd., Suite A San Diego, California 92124-1324 Chicago Re: Apparent Effects Threshold (AET) Methodology as Applied to Determining Sediment Cleanup Criteria at the Campbell Shipyard Site 1-6897-01 Denver Dear Mr. Robertus: On behalf of Campbell Industries, Hart Crowser is submitting this letter describing the use of Apparent Effects Threshold (AET) methods for development of sediment cleanup criteria at Fairbanks the Campbell Shipyard in San Diego, California. Presently, Hart Crowser is the primary technical contractor to Campbell Industries for remediation of the Campbell Shipyard site in San Diego, California. ¹Jersey City This letter was prepared in response to recent criticism on the effectiveness of the AET approach voiced at meetings of the San Diego Regional Water Quality Control Board. Recently, cleanup to the AET has been misleadingly described as cleanup to the "edge of destruction." Alternatively, cleanup to background levels has been misleadingly proposed by AET opposition groups as being the only environmentally protective solution to sediment Juneau contamination in San Diego Bay. We believe that these claims have no sound basis based on the following: Utilization of AET methodology for developing sediment quality criteria is protective of Long Beach marine organisms residing in soft bottom sediments; Remediation strategies utilizing the AET approach will result in cleanup of contaminated sediments posing an ecological risk at the Campbell Shipyard site; and Portland Cleanup to background is not science-based or cost-effective since remediation would be performed to arbitrarily defined levels which have no relationship to the potential adverse effects of contamination. Seattle 1910 Fairview Avenue East Seattle, Washington 98102-3699 Fax 206.328.5581

CUT 005804

California Regional Water Quality Control Board November 6, 2000 J-6897-01 Page 2

The primary purpose of utilizing effects-based cleanup levels (such as AET) is to optimize the environmental protectiveness and cost-effectiveness of sediment cleanup.

Apparent Effects Thresholds

The AET approach is a scientifically proven approach for developing site-specific sediment cleanup criteria for the protection of the benthic community in bays and estuaries. The AET approach integrates bulk sediment chemistry, sediment bioassay data, and biological effects data to determine sediment chemical concentrations above which adverse environmental effects to the benthic community are predicted to always occur. Bioassay tests (where organisms are exposed to site sediment) are performed to measure acute toxic effects using different species. Acute tests measure percent survival, and chronic tests measure growth suppression of organisms exposed to test sediments. Typically, both acute and chronic tests are performed when determining site-specific cleanup criteria. Results from the test sediment bioassays are compared to results of similar tests performed on reference sediment. The reference sediment (i.e., background sediment) is substantially free of contaminants and has similar physical properties (i.e., grain size) as the test sediment. Statistical comparisons of the site sediment bioassay results to reference bioassay results are performed to determine the effect of contaminants on the test species. Biological effects testing, which entails examination of site-specific samples, include the identification and counting of benthic species present in the site and reference sediments. Here as in the case of bioassay testing, statistical comparisons are made between the test sediments and the reference sediments to determine the effect of sediment contaminants on the test species.

In addition to biological analysis, sediment chemistry is determined for each sample. These chemical data are synthesized with the biological testing data to determine the "effects" and "no-effects" distributions for each test sample. The AET is the chemical concentration above which an adverse effect in a specific biological test always occurs. Thus, AETs are specific to individual chemicals and biological tests. For example, each biological test will have its own unique AET for a particular chemical concentration where adverse effects are always observed. For the Campbell Shipyard project, the site-specific AET value for each chemical was selected as the lowest observed effects concentration (LAET) from the three biological tests performed on a given sample. Use of the LAET is considered conservative since it is derived from the lowest observed effects concentration from a suite of tests which consider multiple endpoints (i.e., benthic abundance and acute or chronic effects on marine organisms). The conservative nature of this approach achieves the San Diego Regional Water Quality Control Board's beneficial use goal—protection of marine organisms at the Campbell Shipyard site. Therefore, the use of AET as sediment remediation criteria enables

California Regional Water Quality Control Board San Diego Region November 7, 2000 J-6897-01 Page 3

this approach achieves the San Diego Regional Water Quality Control Board's beneficial use goal—protection of marine organisms at the Campbell Shipyard site. Therefore, the use of AET as sediment remediation criteria enables properties with contaminated sediments to be remediated and achieves the beneficial use goal.

The major advantages of the AET approach are that combined chemical effects can be considered and there is no constraint on the type of chemical contaminant or observed biological effect. Additionally, because observed biological effects always occur above the AET, the approach provides sediment cleanup criteria values based on clear evidence of biological impact to the benthic community based on the sediment chemistry. Thus, the site-specific AET values can be used to predict whether biological effects to the benthic community could be expected based on the sediment chemistry.

Regulatory Acceptance of AET Methodology to Determine Sediment Cleanup Criteria

The State of Washington and the U.S. Environmental Protection Agency (EPA) Region 10 have adopted the use of AET for identifying and prioritizing sediment cleanup sites and for determining the site-specific sediment cleanup standards at multiple sites in Washington including the Commencement Bay Superfund site, Harbor Island Superfund site, Whatcom Waterway, and Eagle Harbor Superfund site. The AET approach was also adopted by state and federal resource agencies, including the Army Corps of Engineers, for use in dredged material management programs in Washington and Oregon. Additionally, AETs are currently being utilized or considered for determining sediment cleanup criteria in areas of California, Oregon, Hawaii, the northeast United States, and in Canada.

Conclusions

The AET approach is scientifically proven and accepted by other resource agencies. This methodology is designed to be protective of the marine organisms by consideration of contaminant effects. The application of this method at the Campbell Shipyard site by the San Diego Regional Water Quality Control Board is a completely valid approach for establishing environmentally protective and cost-effective sediment cleanup standards.

California Regional Water Quality Control Board November 6, 2000 J-6897-01 Page 4

We appreciate this opportunity to submit these comments on behalf of Campbell Industries.

Sincerely,

HARTEROWSER, INC.

JOHN M. HERZOG PH.D. Sédiment Quality Specialist

F:\Docs\Jobs\689701\CampbellShipyard.doc

 $\label{eq:states} \left\{ \begin{array}{ll} \frac{1}{2} \frac{\partial u_{1}}{\partial t} \\ \partial u_{2} \end{array} \right\} = \left\{ \begin{array}{ll} \frac{1}{2} \frac{\partial u_{2}}{\partial t} \\ \partial u_{2} \end{array} \right\}$

ω

Found Document Rank(R) 1 of 1

Database CAENV-ADMIN

Citation 1991 WL 214438 (Cite as: 1991 WL 214438 (Cal.St.Wat.Res.Bd.))

> State Water Resources Control Board State of California

> *1 IN THE MATTER OF THE PETITION OF ENVIRONMENTAL HEALTH COALITION ORDER NO. WQ 91-10 September 26, 1991

For Review of Waste Discharge Requirements Order No. 90-31 for Ground Water Dewatering Waste Discharges to San Diego Bay or Tributaries Thereto Issued by the California Regional Water Quality Control Board, San Diego Region. NPDES Permit No. CA0108707. Our File No. A-686

BY THE BOARD:

On May 23, 1990, the State Water Resources Control Board (State Board or Board) received a petition from the Environmental Health Coalition (EHC). The petition sought review of Waste Discharge Requirements Order No. 90-31 (the General Permit) which was issued by the Regional Water Quality Control Board, San Diego Region (Regional Board) on April 23, 1990.

The time limit for reviewing this petition expired on August 4, 1991 (23 C.C.R., Section 2052). Therefore, the Board is reviewing the contentions raised in the petition on its own motion (Water Code Section 13320).

I. BACKGROUND

Order No. 90-31 is a General NPDES Permit [FN1] which regulates ground water dewatering discharges to San Diego Bay and its tributaries. [FN2] There are three types of dewatering operations covered by the permit. The first, cleanup dewatering, is done to treat polluted ground water. The second, construction dewatering, is done during construction in order to keep the construction site The third, permanent dewatering, is done to prevent ground water intrusion dry. into the portions of a building which are located below the water table. At the time the General Permit was adopted, it was expected that most of the permitted discharges would be approximately 10,000 to 15,000 gallons per day, and that some of the discharges would be up to 500,000 gallons per day. In recent years, numerous areas of ground water pollution in San Diego have been discovered, particularly in the downtown area which neighbors San Diego Bay. Most of this pollution has been caused by petroleum and related compounds discharged from leaky underground tanks. The great scope of the ground water

pollution problem has led to increased cleanup dewatering operations, and has increased the likelihood that these pollutants will be intercepted by construction and permanent dewatering operations.

Regional Board staff proposed adoption of a General Permit to cover all dewatering discharges to San Diego Bay and held a workshop in November, 1989 to receive comments and suggestions regarding regulation of such discharges. Then, in April, 1990 the Regional Board adopted Order No. 90-31.

Order No. 90-31 permits construction dewatering, cleanup dewatering, and existing permanent dewatering discharges. It prohibits new permanent dewatering

Copr. (C) West 2000 No Claim to Orig. U.S. Govt. Works

1991 WL 214438 (Cite as: 1991 WL 214438, *1 (Cal.St.Wat.Res.Bd.))

discharges. [FN3]

Due to high levels of four pollutants, copper, mercury, tributyltin (TBT), and polychlorinated biphenyls (PCBs), San Diego Bay is listed in this Board's 1990 Water Quality Assessment (WQA) as having impaired water quality and has been placed on several Clean Water Act-mandated lists of impaired water bodies. These lists are the 131.11 list (segments which may be affected by toxic pollutants); 303(d) list (water quality limited segments where objectives or goals may not be attainable with BAT/BCT); the 304(1) list (the "Long List", narrative or numeric objectives are violated or beneficial uses are impaired); and the 319 list of surface waters with nonpoint source problems. The beneficial uses in San Diego Bay that are considered impaired are ocean commercial and sport fishing, shellfish harvesting, and marine habitat.

*2 The predominant sources of TBT and copper in San Diego Bay are outside the control of the dischargers to be covered under the General Permit. These sources include urban runoff and antifouling paints from marine vessels. A major source of copper pollution comes from copper ore deposits in the vicinity of Paco Terminal. The 1990 WQA states that urban runoff and industrial activities are the sources of PCBs and mercury.

At the time the Regional Board issued the General Permit, the State Board had not yet adopted the California Enclosed Bays and Estuaries Plan (EBE Plan) (adopted April 1991). The Enclosed Bays and Estuaries Policy (EBE Policy), which was adopted in 1974, does not contain any numerical water quality standards. The Regional Board took guidance from the California Ocean Plan (Ocean Plan) (revised September 1988) and the U.S. Environmental Protection Agency's (EPA) 1986 Water Quality Criteria (the Gold Book). Effluent limitations in the General Permit are based on the Ocean Plan or on the Water Quality Control Plan for the San Diego Region (Basin Plan). If ground water is polluted with petroleum related wastes, the General Permit requires treatment based on best available technology economically achievable for removal of contaminants listed in the General Permit. Ground water which complies with effluent limitations without treatment need not be treated.

II. Preliminary Issue

There is an issue which should be addressed before petitioner's contentions are considered. It is a restriction of the area in which discharges are permitted under the General Permit.

The title of the General Permit and numerous provisions of the General Permit indicate that it is regulating discharges to San Diego Bay or "tributaries thereto" (General Permit Sections A.7., A.8., A.9., and B.1.). Major tributaries to San Diego Bay are the Sweetwater and Otay Rivers.

On the other hand, none of the findings in the General Permit deal with water bodies which are tributary to San Diego Bay. For example, there is no finding regarding the beneficial uses of these rivers. The record submitted to the State Board by the Regional Board contains no evidence which pertains to these rivers. The record focuses exclusively on discharges to San Diego Bay. Moreover, the Fact Sheet presented to the Regional Board when the General Permit was adopted indicates that discharges are to be permitted to "San Diego Bay and storm drains or other conveyances tributary to San Diego Bay." It appears, therefore, that the Regional Board intended to limit discharges

Copr. (C) West 2000 No Claim to Orig. U.S. Govt. Works

Westlaw.

under the permit to San Diego Bay and not its tributaries. Even if this was not the Regional Board's intent, there is not an adequate record to support permitting discharges to tributaries to San Diego Bay. The title of the General Permit and pertinent provisions of the General Permit should be amended to confine discharges to San Diego Bay and storm drains or other conveyance systems tributary thereto.

II. CONTENTIONS AND FINDINGS

*3 Contention: <u>Petitioner asserts that additional discharges into San Diego</u> Bay should be prohibited based on the antidegradation policy in 40 C.F.R., Section 131.12. [FN4]

Finding: The relevant portions of 40 C.F.R., Section 131.12 (Antidegradation Policy) state:

"The antidegradation policy and implementation methods shall, at a minimum, be consistent with the following:

"(1) Existing instream water uses and the level of water quality necessary to protect the existing uses shall be maintained and protected.

"(2) Where the quality of the waters exceed levels necessary to support propagation of fish, shellfish, and wildlife and recreation in and on the water, that quality shall be maintained and protected unless the State finds, after full satisfaction of the intergovernmental coordination and public participation provisions of the State's continuing planning process, that allowing lower water quality is necessary to accommodate important economic or social development in the area in which the waters are located. In allowing such degradation or lower water quality, the State shall assure water quality adequate to protect existing uses fully. Further, the State shall assure that there shall be achieved the highest statutory and regulatory requirements for all new and existing point sources and all cost-effective and reasonable best management practices for nonpoint source control." [FN5]

Petitioners allege that because the Bay is water quality impaired, all discharges to the Bay should be prohibited (40 C.F.R., Sections 131.12(a)(1) and 122.4(i)). Petitioners are not correct. Water quality impairment in San Diego Bay is caused by only four waste constituents: copper, mercury, TBT, and PCBs. Discharges of those four pollutants to San Diego Bay should be prohibited only if such discharges contribute to violations of water quality objectives.

Discharges of copper, mercury, TBT, and PCBs will not contribute to violations of water quality objectives if they are discharged at levels which do not exceed those objectives. Effluent meeting water quality objectives can only improve water quality in San Diego Bay where waste levels exceed water quality objectives due to sources other than these discharges. In other words, if these discharges comply with water quality objectives, they will be cleaner than the receiving water. [FN6]

At the time that the Regional Board adopted the General Permit, there were no numerical water quality objectives for mercury, copper, TBT, and PCBs established for enclosed bays. Since that time, the State Board has promulgated, in the EBE Plan, numerical water quality objectives for the protection of aquatic life and human health which apply to San Diego Bay. (Plan pp. 2-7, A1-1). The EBE Plan includes methods for calculating effluent limitations in order to implement the water quality objectives (Plan pp. 11-

Copr. (C) West 2000 No Claim to Orig. U.S. Govt. Works

Westlaw.

1991 WL 214438 (Cite as: 1991 WL 214438, *3 (Cal.St.Wat.Res.Bd.))

12). If the effluent limitations in the General Permit for mercury, copper, TBT, and PCBs are amended to implement these numerical water quality objectives, discharges of those constituents would be permissible. Therefore, this Order amends the effluent limitations in the General Permit for these four constituents.

*4 The EBE Plan provides that when the ambient background concentration of a substance in a receiving water body equals or exceeds the water quality objective, the effluent limitations must be set at the water quality objective (EBE Plan p. 11). [FN7]

The ambient background concentrations in San Diego Bay for mercury, copper, TBT, and PCBs exceed water quality objectives in the Plan (1990 WQA). The effluent limitations in the General Permit for mercury, PCB, and copper should be amended to conform with the water quality objective in the EBE Plan. [FN8] The effluent limitation for mercury should be amended to add a 30-day average of .025 ug/l [FN9] and a 1-hour average of 2.1 ug/l. The effluent limitation for copper should be amended to add a 1-hour average of 2.9 ug/l. The effluent limitation for PCBs should be amended to add a 30-day average of .00007 ug/l.

There is no effluent limitation for TBT included in the General Permit. An effluent limitation for TBT should be added to the General Permit at the level of the water quality objective established by the EBE Plan. The effluent limitation for TBT should be a 30-day average of .005 ug/l.

Other waste constituents covered by the General Permit exist in San Diego Bay at levels which do not violate receiving water objectives. Because the Bay waters are of high quality as to those other waste constituents, discharges containing those constituents should be analyzed pursuant to the second paragraph of the Antidegradation Policy (40 C.F.R., Section 130.12(a)(2)) and State Board Resolution No. 68-16, "Statement of Policy With Respect to Maintaining High Quality of Waters in California" (Resolution No. 68-16).

There is not sufficient evidence in the record to determine whether or not discharge of these waste constituents will degrade the water quality of San Diego Bay if they are discharged at levels provided in the General Permit. Nonetheless, even if degradation will occur, the General Permit contains a finding which concludes that the permit complies with the Antidegradation Policy and Resolution No. 68-16. (General Permit, Finding 20). There is ample evidence in the record to support this finding. [FN10]

As required by the Antidegradation Policy and Resolution No. 68-16, the effluent limitations in the General Permit are sufficiently stringent that discharges will not unreasonably affect present or anticipated beneficial use of the Bay or cause a condition of pollution or nuisance. [FN11]

The express reason for issuing the General Permit was the discovery of high levels of hydrocarbon pollution in the City of San Diego, particularly in the downtown area which neighbors San Diego Bay. The General Permit is intended to facilitate ground water cleanup and to assure that construction dewatering operations do not inadvertently discharge pollutants. Temporary construction dewatering operations cannot be avoided in a high ground water area like San Diego. The need for temporary cleanup dewatering is obvious. Polluted ground water must be pumped in order to treat it and the treated water must be disposed of. The General Permit further limits the impact of ground water dewatering discharges by prohibiting new permanent discharges.

*5 The Regional Board considered all feasible alternatives to discharging to

1991 WL 214438 (Cite as: 1991 WL 214438, *5 (Cal.St.Wat.Res.Bd.))

San Diego Bay. Reuse of ground water was rejected because of its high salt content. Reinjection is not feasible in the densely urbanized City because it could destabilize existing buildings. The City of San Diego has refused to accept dewatering discharges into its sewer because these waters displace limited capacity for wastewater which requires treatment. Discharge into the City's sewer may not be desirable because it increases the burden on the City's collection and treatment system which is already in violation of Federal and State requirements (United States and State of California v. City of San Diego, (United States District Court, Southern District of California) Civ.No. 88-1101-B). In any event, we lack authority to compel the City to accept these wastes. There was a lengthy discussion of alternatives at the November 1989 workshop and Regional Board staff invited all workshop participants, including petitioner, to suggest alternatives. No feasible alternatives were suggested at the workshop or in later communications with the Regional Board. [FN12]

In the absence of alternative discharge points, prohibition of discharge to San Diego Bay would be tantamount to prohibition of all ground water cleanup activity and new construction in downtown San Diego. It has already been noted that ground water pollution is pervasive in downtown San Diego. Cleanup of this ground water is required by State law (Water Code Section 13304). Much of downtown San Diego has been designated as a redevelopment area, which means the local government has determined that the area is blighted and that encouragement of new development in the area is an important public interest (Health and Safety Code Section 33000 et seq.). It is common knowledge that the presence of polluted ground water beneath a property makes sale or development financing of that property difficult if not impossible. It has already been noted that some temporary ground water dewatering cannot be avoided for building construction in downtown San Diego.

Discharges in accordance with the General Permit are necessary to accommodate important economic and social development in the area in which San Diego Bay is located, and will be consistent with maximum benefit to the people of the State. If these discharges were prohibited, there would be unquestionable substantial adverse social and economic impacts due to inability to clean up severe ground water pollution and inability to redevelop downtown San Diego. The stringent effluent limitations in the General Permit, many at a level more stringent than the numerical water quality objectives in the EBE Plan, will adequately protect aquatic life and human health in San Diego Bay and assure that water quality degradation, if any, will be minimal.

Contention: The discharge should be prohibited because it is municipal wastewater and industrial process waters.

*6 Finding: The discharges under the General Permit are not municipal wastewater or industrial process waters as those terms are used in the EBE Policy.

The EBE Policy Prohibition 1 provides,

"New discharges of municipal wastewaters and industrial process waters (exclusive of cooling water discharges) to enclosed bays and estuaries, other than the San Francisco Bay-Delta system, which are not consistently treated and discharged in a manner that would enhance the quality of the receiving waters above that which would occur in the absence of the discharge, shall be prohibited."

The term "industrial process waters" is not defined in the EBE Policy, but this

1991 WL 214438 (Cite as: 1991 WL 214438, *6 (Cal.St.Wat.Res.Bd.))

Board discussed the meaning of the term in Order No. 88-4 as follows: "[It] makes sense to construe "industrial process water" as a discharge which is a by-product or integral part of an industrial process. Storm water and other flows which are incidental to the operation of a business such as a boatyard, should not be covered." (emphasis added)

This interpretation is consistent with the EPA definition of "process wastewater" in 40 C.F.R., Section 122.2,

"any water which during manufacturing or processing, comes into direct contact with or results from the production or use of any raw material, intermediate product, finished product, by-product, or waste product." (emphasis added)

Ground water is being discharged in this case. This ground water may contain waste products which became dissolved in the water due to spills or leaks from gas stations or industrial facilities. But, like stormwater, the ground water did not contact these wastes "during manufacturing or processing". This ground water is not an "integral part of an industrial process". Therefore, the discharges under the General Permit are not industrial process water discharges.

Petitioner argues that some of the discharges permitted under the General Permit are municipal wastewater because at one time similar discharges were disposed of into the municipal sewer system. The term "municipal wastewater" is not defined in the EBE Policy. However, discussion regarding the discharge of municipal wastewater in the Appendix to the EBE Policy indicates that this term refers to discharges of treated sewage and industrial wastewater by public agencies and not to individual waste streams which are disposed of into municipal sewers. This interpretation is supported by Exhibit D of the Appendix which lists municipal wastewater discharges. The discharges on the list are all controlled by public agencies. This is also consistent with the EPA definition of "municipality" in 40 C.F.R., Section 122.2:

"a city, town, borough, county, parish, district, association or other public body created by or under state law and having jurisdiction over disposal of sewage, industrial wastes, or other wastes, or an Indian tribe or an authorized Indian tribal organization, or a designated and approved management agency under section 208 of CWA."

*7 Contention: The monitoring program in the General Permit is inadequate because it does not require monitoring of the effects of the discharge on the sediments, the benthic community, the indigenous biota, or aquatic resources used for human consumption.

Finding: The following receiving water limitations are in the General Permit: "The discharge of ground water from any site shall not, separately or jointly with any other discharge, cause violations of the following water quality objectives in San Diego Bay:

"1. Physical Characteristics

"d. The rate of deposition of solids and the characteristics of solids in San Diego Bay sediments shall not be changed such that benthic communities are degraded.

"2. Chemical Characteristics

"d. The concentration of substances set forth in discharge Specification B.1 in marine sediments shall not be increased to levels which would degrade indigenous biota.

"3. Biological Characteristics

Copr. (C) West 2000 No Claim to Orig. U.S. Govt. Works

CUT 005814

1991 WL 214438 (Cite as: 1991 WL 214438, *7 (Cal.St.Wat.Res.Bd.))

"a. Marine communities, including vertebrate, invertebrate, and plant species, shall not be degraded." (General Permit pp. 10-11)

Petitioner asserts that the Regional Board cannot enforce these receiving water limitations unless each discharger monitors sediments and benthic life. However, direct monitoring of sediments and the benthic community is not the most appropriate method for determining compliance with these narrative receiving water limitations given the nature and character of the proposed discharges. Toxicity testing, including acute and chronic toxicity, should provide a reliable indicator of possible adverse impacts on aquatic life.

The need for benthic monitoring around discharge points is especially necessary when a dilution factor is assumed as a part of the permit. Benthic fauna monitoring is necessary to verify dilution factors and is dependent on the nature of the receiving waters, the discharge regime (e.g. intermittent, highly variable, or constant), the flow volume, the location of the discharge, and access. Without a reasonably constant discharge, it would be difficult to differentiate between adverse effects resulting from discharge constituents and those resulting from flow regimes. These difficulties can be compounded by the number of discharge locations. In this case, there is not a dilution factor in the General Permit and discharges are not constant but are variable and temporary. For these reasons, selection of an appropriate monitoring program must be left to best professional judgment (BPJ) to attain results to determine whether a discharge will or has adversely affected the biological integrity of the receiving waters.

As a zero dilution factor is assumed for discharges under this Permit, whole effluent toxicity would probably be a more reasonable water quality characteristic to monitor for this type of discharge. This measurement would provide a concentration which can be used as an index to judge whether a potential adverse effect exists. The General Permit presently contains an acute toxicity limit of 0.05 Tua as a six-month median and 0.59 Tua as an instantaneous maximum, based on BPJ, with no limit for chronic toxicity. An acute toxicity limit, as specified in the General Permit, of 0.59 Tua expressed as an instantaneous maximum translates into a test result of 90 percent survival of a test species in 100 percent effluent. The requirement of "no acute toxicity" is defined in the EBE Plan as a toxicity level where survival of the test organism in 100 percent effluent (undiluted) exceeds 90 percent for at least 50 percent of the time and survival is not less that 70 percent for less than 10 percent of the time in a 96-hour static or continuous-flow test.

*8 The EBE Plan sets an acute toxicity requirement of no toxicity and a chronic toxicity limit of 1.0 Tuc as a daily average. Thus, the General Permit's acute toxicity limit is stricter than that contained in the EBE Plan and should be retained. The monitoring and reporting program in the General Permit already provides for acute toxicity monitoring.

The General Permit contains no requirement for chronic toxicity. Because direct monitoring of benthic life is not required, the General Permit should include an effluent limitation of 1.0 Tuc toxicity so that a more accurate understanding of impacts on aquatic life can be obtained. Chronic toxicity monitoring can be performed at the same intervals for toxicity monitoring which are already provided in the General Permit.

Because these are intermittent and often relatively short term discharges, it would be difficult to determine their effect on the benthic community as

1991 WL 214438 (Cite as: 1991 WL 214438, *8 (Cal.St.Wat.Res.Bd.))

compared to other factors affecting that community. The inclusion of a chronic toxicity effluent limitation and monitoring requirement in the Permit will provide a reasonable estimate of the long-term impacts of the discharges on marine communities and should be sufficient for these types of discharges. Contention: The monitoring program in the General Permit is inadequate because effluent monitoring is too infrequent.

Findings: Petitioner asserts that testing for total petroleum hydrocarbons should be done more frequently. The General Permit provides for monthly monitoring for certain individual petroleum compounds: benzene, ethylbenzene, toluene and xylene (BETX). Total petroleum hydrocarbons are monitored only quarterly.

This monitoring schedule is appropriate. BETX molecules are more soluble and more transportable than other, larger hydrocarbon compounds. Therefore, they are more likely to be detected in water samples and are a greater threat to water quality. The detection levels for these substances is sufficiently low to assure detection of effluent limitation violations.

The petitioner is also concerned that there could be months of violations before detection under the monitoring schedule in the General Permit.

Prohibition A.7. and Reporting Requirement E.14. of the General Permit provide that each discharger must demonstrate how ground water is to be treated in order to comply with effluent limitations. It also permits the discharger to provide a contingency plan instead of providing treatment in advance of discharge. Tt. is implicit in this requirement that the discharger must prove that the proposed discharge will comply with effluent limitations before starting discharge. This provision should be clarified to assure that ground water will be tested before discharge and that the discharger assesses possible sources of contaminants which might be intercepted by the dewatering system. This demonstration should cover all waste constituents listed in the General Permit. It should also include all waste constituents in Tables 1 and 2 of the EBE Plan unless the Regional Board determines with reasonable certainty that particular waste constituents are unlikely to be present in the discharge stream, or that a particular discharge is so low in volume that it will have no significant adverse impact on water quality. (EBE Plan, p. 10, memorandum from Edward Anton, Acting Chief, Division of Standards and Assessment, State Board to Robert S. Dodds, Assistant Executive Officer, Regional Water Quality Control Board, Lahontan Region, May 7, 1991). This would assure that the Regional Board had adequate information to determine the risk of contaminants in the discharge, determine which constituents are likely to be present, and determine the treatment system needed to comply with effluent limitations. Given this procedure in advance of discharge, the frequency of monitoring required in the permit is adequate.

III. SUMMARY AND CONCLUSIONS

*9 1. There is not sufficient evidence on the record to permit discharges to tributaries to San Diego Bay.

2. San Diego Bay is a water quality limited segment because of high levels of copper, mercury, PCBs, and TBT. In order to comply with the Federal Antidegradation Policy and Resolution No. 68-16, effluent limitations in the General Permit for copper, mercury, and PCBs should be amended to water quality objective levels in the EBE Plan, and effluent limitations for TBT should be

Copr. (C) West 2000 No Claim to Orig. U.S. Govt. Works

Westlaw.

1991 WL 214438 (Cite as: 1991 WL 214438, *9 (Cal.St.Wat.Res.Bd.))

added to the General Permit in accordance with water quality objectives in the EBE Plan.

3. The discharge of copper, mercury, PCBs, and TBT at levels required by the General Permit as amended will not degrade water quality in San Diego Bay.

4. The General Permit, as amended, does not violate the Federal Antidegradation Policy or State Water Resources Control Board Resolution No. 68-16.

5. The Regional Board adequately evaluated alternatives before adopting the General Permit.

6. A waste load allocation is not necessary before discharge to San Diego Bay of copper, mercury, PCBs, and TBT can be permitted at levels not exceeding water quality objectives.

7. The discharges permitted by the General Permit are not discharges of municipal wastewater or industrial process water.

8. Monitoring sediments and benthic life is not appropriate in this case; monitoring for acute and chronic toxicity should be required instead.

9. The monitoring schedule in the General Permit is adequate but the certification reporting requirement should be clarified and monitoring requirements for TBT and chronic toxicity should be added.

IV. ORDER

IT IS HEREBY ORDERED that

(1) The title of the General Permit is amended to read:

"General Waste Discharge Requirements for Ground Water Dewatering Discharges to San Diego Bay and Storm Drains or Other Conveyance Systems Tributary Thereto".

The location of discharges permitted under the General Permit is limited to San Diego Bay and storm drains or other conveyance systems tributary thereto.

(2) B. DISCHARGE SPECIFICATIONS, Table 1 on pages 9 and 10 of the General Permit are amended as follows:

a. For copper, add a 1-hour average of 2.9 ug/l

b. For mercury, add a 30-day average of .025 ug/l and a 1-hour average of 2.1 ug/l

c. For PCBs, add a 30-day average of .00007 ug/1

d. Add an effluent limitation for TBT of a 30-day average of .005 ug/l

e. Add an effluent limitation for chronic toxicity of 1.0 Tuc and a provision in accordance with Chapter III, Part D of the EBE Plan (1991).

(3) E. REPORTING REQUIREMENTS, Paragraph 14 on page 22 of the General Permit is amended by adding the following to the end of the paragraph:

"The report shall demonstrate, to the satisfaction of the Executive Officer, that the proposed discharge will comply with effluent limitations. The report shall include data from testing of groundwater which will be the source of the discharge and shall include a risk assessment of possible sources of contaminants which might be intercepted by the dewatering system. Testing shall be performed for all waste constitutents listed in this permit. Testing shall also include all waste constituents listed in Table 1 and 2 of the EBE Plan adopted by the State Water Resources Control Board unless the Executive Officer determines with reasonable certainty that particular waste constituents are unlikely to be present in the discharge stream or that a particular discharge is so low in volume that it will have no significant adverse impact on water

Copr. (C) West 2000 No Claim to Orig. U.S. Govt. Works

Westlaw.

1991 WL 214438 (Cite as: 1991 WL 214438, *9 (Cal.St.Wat.Res.Bd.))

quality."

*10 (4) D. GROUNDWATER DISCHARGE MONITORING, on page 3 of the Monitoring and Reporting Program No. 90-31 is amended by adding requirements for monitoring tributlytin in units of ug/L by grab sample with a quarterly minimum frequency of analysis and a quarterly reporting frequency and by adding requirements for monitoring chronic toxicity by grab sample according to standards specified in the EBE Plan (1991) with a semiannual minimum frequency of analysis and a semiannual reporting frequency.

IT IS FURTHER ORDERED that in all other respects, the petition is denied.

FN1 The State Board and the Regional Boards are authorized to issue General Permits by EPA under 40 C.F.R., Section 122.28 (54 Fed.Reg. 40664). Pursuant to 40 C.F.R., Section 122.28, a General Permit may be issued to cover a category of point source discharges located in a specific geographic area if the sources all:

(a) involve the same or substantially similar types of operations;

(b) discharge the same types of wastes;

(c) require the same effluent limitations or operating conditions;

(d) require the same or similar monitoring; and

(e) are more appropriately controlled under a general permit than under individual permits.

FN2 Dewatering is a process by which ground water is actively pumped out and removed from an area at a rate greater than the rate of recharge.

FN3 The General Permit defines "permanent dewatering" as dewatering operations for structures which (1) are not designed or constructed to withstand hydrostatic pressure or do not preclude infiltration of ground water, and (2) require removal of ground water to prevent water infiltration to the structure(s). A project is a "new" permanent dewatering project if it had not submitted a complete report of waste discharge or applied for a building permit before the Order was adopted.

FN4 The petition contained numerous allegations which were not supported in petitioner's points and authorities. On June 12, 1990, State Board staff notified petitioner that the petition was incomplete because it lacked a statement of points and authorities. On June 29, 1990 petitioner submitted a statement of points and authorities. This Order addresses only those contentions covered in the statement of points and authorities. Any other allegations in the petition are deemed incomplete and are therefore dismissed.

FN5 The final portions of this regulation are not included because San Diego Bay has not been declared an outstanding national resource and thermal discharges are not at issue here.

FN6 Likewise, if effluent limitations for mercury, copper, TBT, and PCBs are set at water quality objectives, there is no need to establish a waste load allocation before these discharges are permitted.

FN7 The EBE Plan contains the following formula for calculating effluent

Westlaw.

1991 WL 214438 (Cite as: 1991 WL 214438, *10 (Cal.St.Wat.Res.Bd.))

limitations which applies to the facts in this case as follows: Ce = Co + D(CO - Cb), when Co>Cb, and Ce = Co, when Co<or = Cb, Where Ce = the effluent concentration limit for the substance, Co = the water quality objective for the substance to be met in the receiving water body, Cb = the ambient background concentration of the substance in the receiving water body, and D = the allocated dilution ratio, expressed as parts receiving water per part wastewater, based on mixing zone provisions. Ambient background concentration (Cb) means the median concentration of a

substance, in the vicinity of a discharge which is not influenced by the discharge. Ambient concentration shall be determined using analytical methods at least as sensitive as those used to determine compliance with effluent limitations.

FN8 The Regional Board has argued in its response to the petition that high levels of copper do not exist throughout the Bay but that they are found in isolated "hot spots". It is possible that "ambient background concentrations" of copper or other pollutants within the vicinity of a particular discharge may be less than water quality objectives. However, lacking evidence of which locations in the Bay may have ambient background concentrations which are less than water quality objectives and because the General Permit authorizes discharge throughout the Bay, the Regional Board determination that the entire Bay is water quality limited should be followed. However, individual NPDES permits or a General Permit which limits discharge locations may rely on site specific data, including but not limited to, ambient background concentrations of pollutants, and may contain effluent limitations calculated pursuant to alternatives authorized in the EBE Plan.

FN9 ug/l = micrograms per liter.

FN10 The State Board provides guidelines for an antidegradation analysis in the State Board's Administrative Procedures Update 90-004. These are recommendations and not regulations.

FN11 The effluent limitations in the Permit are sufficiently stringent to protect existing beneficial uses of the Bay, considering the temporary and variable nature of the discharges. With the exception of the effluent limitations for silver, the limitations in the General Permit will provide water quality protection which is as stringent or more stringent than the numerical water quality objectives for those constituents in the EBE Plan. This Order does not set an effluent limitation for silver because the record does not contain information regarding the Bay's assimilative capacity for silver. The adoption of the EBE Plan after the time that the General Permit was issued does not invalidate the General Permit. The Regional Board does have the power to review the General Permit and determine what changes, if any, should be made to bring it into conformity with the EBE Plan. (Water Code Section 13263(e)). The Regional Board should do so.

FN12 Petitioner contends that the Regional Board did not adequately evaluate

Westlaw.

19991 WIL 221443838 (Crites as: 19991 WIL 2214438, 190 (Call Ste West Res Bad))

alternatives. As noted here, there was substantiall exploration of alternatives. This contention will not be dissuased separately. 1991 WL 214438 (Call StV.Wat.Res.Bd.) END OF DUCLIMENT

COBER (C) West 2000 No Claim to Dirig U.S. GOVI. WYYKS

L.



4

-

Found Document Rank(R) 1 of 1

Database CAENV-ADMIN

Citation 1992 WL 297157 (Cite as: 1992 WL 297157 (Cal.St.Wat.Res.Bd.))

> State Water Resources Control Board State of California

*1 IN THE MATTER OF THE PETITION OF ENVIRONMENTAL HEALTH COALITION AND EUGENE J. SPROFERA ORDER NO. WO 92-09 September 17, 1992

For Review of Cleanup and Abatement Order No. 85-91, Addendum No. 7, of the California Regional Water Quality Control Board, San Diego Region. Our File Nos. A-775 and A-775(a).

BY THE BOARD:

On December 9, 1991, the California Regional Water Quality Control Board, San Diego Region (Regional Water Board) adopted Addendum No. 7 to Cleanup and Abatement Order No. 85-91. Cleanup and Abatement Order No. 85-91 required Paco Terminals, Inc., the discharger, to cleanup and abate discharges of copper ore to the San Diego Bay. Addendum No. 7 amended Cleanup and Abatement Order No. 85-91 by relaxing the cleanup level of copper contaminated sediment in the San Diego Bay from 1,000 milligrams per kilogram (mg/kg) to 4,000 mg/kg. On January 8, 1992, the Environmental Health Coalition and Eugene Sprofera ("Petitioners") filed timely but incomplete petitions for review of Addendum No. 7. The Petitioners later supplemented the petitions and the petitions were deemed complete on April 24, 1992. The Petitioners' primary contention is that the 4,000 mg/kg sediment cleanup level does not comply with the State Water Resources Control Board's (State Water Board's) Water Quality Control Plan for the Enclosed Bays and Estuaries of California ("EBE Plan") and other Board requirements. [FN1]

I. BACKGROUND

In the late 1970s, Paco Terminals, Inc. (Paco Terminals) began conducting copper ore storing and loading activities at the National City Marine Terminal (NCMT) in San Diego, which it leased from the San Diego Unified Port District ("Port District"). The Regional Water Board issued permits to Paco Terminals (Waste Discharge Requirements Order Nos. 79-72 and 84-50, NPDES Permit No. CA0107930). The permits regulated the storage and loading of copper ore, prohibited the discharge of copper to the San Diego Bay, and required Paco Terminals to follow a best management practices plan to prevent discharges. In 1985, Regional Water Board staff inspected Paco Terminals' facility and discovered copper discharges to the Bay in violation of the permits. The Regional Water Board issued Cleanup and Abatement Order No. 85-91, naming Paco Terminals as the responsible party for the discharges. Order No. 85-91 was revised in 1989 to include the Port District as a responsible party. Both parties are hereinafter referred to as the "Dischargers." [FN2]

Cleanup and Abatement Order No. 85-91 required Paco Terminals to remove copper contaminated sediment to attain the background level of 110 mg/kg of copper in sediment in San Diego Bay and to attain a level of 5 micrograms per liter (ug/1)

Copr. (C) West 2000 No Claim to Orig. U.S. Govt. Works

CUT 005822

Westlaw.

1992 WL 297157 (Cite as: 1992 WL 297157, *1 (Cal.St.Wat.Res.Bd.))

(6-month median) copper in the water column. [FN3] In response to Order No. 85-91, Paco Terminals provided a report on the distribution of copper contaminated sediments, evaluated the effects of copper on the marine environment, and evaluated the cost and feasibility of cleanup alternatives. The report indicated that copper concentrations in the sediment near the NCMT pier face ranged from 2,300 mg/kg to 28,600 mg/kg. Copper concentrations in the water column ranged from 10 ug/l to 21 ug/l and copper concentrations in the interstitial water (the water between the particles that make up the bay bottom sediments) ranged from 80 ug/l to 480 ug/l (average 214 ug/l).

*2 Addendum No. 1 to Order No. 85-91, issued November 13, 1987, revised the Order. It required the Dischargers to reduce the sediment copper concentration in the affected portion of the San Diego Bay to a sediment copper concentration less than 1,000 mg/kg (dry weight). (Throughout this Order, the mg/kg levels are for dry weight copper.) The Regional Water Board based the cleanup level on several factors. The Board concluded that the benthic community in the area of NCMT was "impoverished" prior to the commencement of Paco Terminals' operations. It was therefore not possible to determine conclusively the impact of Paco Terminals' operations on the aquatic environment. The Board found, however, that data from the State Mussel Watch Program indicated that copper ore contaminated sediment significantly contributes to very elevated copper concentrations found in mussels in the area of Paco Terminals compared to mussels in other areas. Based on this data, the Board found that a significant amount of copper ore is migrating from the sediment into the water column. The Regional Water Board found that the copper contaminated sediment caused the exceedance in the water column of 5 ug/l, the level established in Order No. 85-91. The Board concluded that a sediment copper concentration of less than 1,000 mg/kg would attain 5 ug/ l of copper in the water column and would protect the beneficial uses in the San Diego Bay.

Addenda Nos. 5 and 6 to Order No. 85-91 revised the schedules for compliance with the Order. In addition, they allowed the Dischargers to propose an alternate cleanup strategy, i.e., a less stringent sediment copper cleanup level, if they could demonstrate that a less stringent cleanup level would protect beneficial uses, comply with State Water Board Resolution 68-16 ("Statement of Policy With Respect to Maintaining High Quality of Waters in California"), EPA's Antidegradation Policy (40 C.F.R. 131.12), and with the State Water Board's most recent "Water Quality Control Plan for Enclosed Bays and Estuaries of California" (EBE Plan). The addenda also required the Dischargers to submit a report concerning the alternative of transporting copper contaminated sediment to a copper production facility for copper extraction (the "mining company option"). [FN4]

Based on their consultants' study of alternative cleanup strategies, the Dischargers requested that the Regional Board revise the cleanup level from 1,000 mg/kg to 4,000 mg/kg. The Dischargers' report analyzed remediation alternatives. The report designated two categories of sediments. Sediments near the NCMT contain copper in concentrations as high as 58,269 mg/kg. Level I consists of sediments containing greater than 1,000 mg/kg but less than 2,000 mg/kg copper (13,200 cubic yards). Level II consists of sediments containing greater than 2,000 mg/kg copper (9,800 cubic yards). The mining company option was identified in the report as the best alternative for disposal of the Level II materials. Options for the Level I material included ocean disposal, bulkhead

1992 WL 297157 (Cite as: 1992 WL 297157, *2 (Cal.St.Wat.Res.Bd.))

disposal, and landfill disposal. [FN5] The Dischargers' report also concluded that the copper ore did not have an impact on beneficial uses in the San Diego Bay primarily because of the nature of copper ore. Unlike other types of copper discharged to the San Diego Bay (antifouling paints, etc.), the copper ore discharged from Paco Terminals is not expected to be toxic to aquatic organisms because in the oxygen free sediments it is expected to be stable, highly insoluble, and thus largely unavailable to affect aquatic life. Further, the copper ore tends to sink into the sediment so it is unavailable to most organisms. The Dischargers asserted in their response to these petitions that the EBE Plan does not apply to sediment cleanups in the Bay, but if it did the cleanup level of 4,000 mg/kg would not contribute to a violation of the 2.9 ug/l standard in the Plan.

*3 After a hearing, the Regional Water Board adopted Addendum No. 7 to Order No. 85-91 revising the cleanup level as proposed by the Discharger. The Board made findings, based on the additional technical information provided by the Dischargers, that 4,000 mg/kg copper is an appropriate sediment cleanup level. They found that the 4,000 mg/kg level would protect the beneficial uses of the Bay. Addendum No. 7 is the subject of the petitions.

Due to high levels of four pollutants, including copper, San Diego Bay is listed in the State Water Board's 1990 Water Quality Assessment as having impaired water quality and has been placed on several Clean Water Act-mandated lists of impaired water bodies. The beneficial uses that are considered impaired include shellfish harvesting and marine habitat. As this Board noted in State Water Board Order No. WQ 91-10, a "major source of copper pollution comes from copper ore deposits in the vicinity of Paco Terminal". [FN6] According to Regional Board staff estimates, if Paco Terminals were to comply with the 1,000 mg/kg cleanup level, four to five percent of the material it discharged to the Bay would be removed.

Cleanup and Abatement Order No. 85-91 has been the subject of several Addenda which amend the compliance schedule. Addendum No. 7 requires sediment removal to be completed by April 1, 1993.

II. CONTENTIONS AND FINDINGS [FN7]

1. Contention: The Petitioners contend that the revised cleanup level of 4,000 mg/kg will violate the EBE Plan, State Water Board Resolution 68-16, and other applicable requirements of the State and Regional Water Boards and request that the State Water Board reinstate the 1,000 mg/kg cleanup level.

Finding: The revised cleanup level of 4,000 mg/kg does not comply with the requirements applicable to cleanup and abatement orders under Water Code Section 13304 and it is likely to violate the EBE Plan, Resolution No. 68-16, and other requirements. The appropriate cleanup level is 1,000 mg/kg.

Order No. 85-91 was issued under Water Code Section 13304. Section 13304 requires that any person who has discharged or discharges waste into waters of the state in violation of any waste discharge requirement or other order or prohibition issued by a Regional Water Board or the State Water Board is required to cleanup and abate the effects thereof. This Board recently adopted State Water Board Resolution No. 92-49 which describes the policies and procedures that apply to the investigation and cleanup and abatement of discharges under Water Code Section 13304. As stated in Resolution 92-49,

1992 WL 297157 (Cite as: 1992 WL 297157, *3 (Cal.St.Wat.Res.Bd.))

"dischargers are required to cleanup and abate the effects of discharges in a manner that promotes attainment of background water quality, or the highest water quality which is reasonable if background levels of water quality cannot be restored ...". [FN8] In setting the cleanup level, Water Code Section 13000 states that consideration should be given to "all demands being made and to be made on the waters and the total values involved, beneficial and detrimental, economic and social, tangible and intangible". Alternative cleanup levels less stringent than background must comply with State Water Board Resolution 68-18; not unreasonably affect present and anticipated beneficial use of such water; and not result in water quality less than that prescribed in the Water Quality Control Plans and Policies adopted by the State and Regional Water Boards. Order No. 85-91 requires compliance with these requirements.

*4 Water Quality Control Plans and Policies that apply to the situation at the NCMT include the EBE Plan [FN9] and State Water Board Resolution No. 68-16. The EBE Plan establishes narrative and numerical water quality objectives to ensure the reasonable protection of beneficial uses and the prevention of nuisance. The Plan states that discharges of waste shall not cause a violation of these objectives. The Plan contains the numerical water quality objective for copper in the water column of 2.9 ug/l (1-hour average). The Plan contains several narrative water quality objectives including the following: (1) "The concentrations of toxic pollutants in the water column, sediments, or biota shall not adversely affect beneficial uses." (2) "Enclosed bays and estuarine communities and populations, including vertebrate, invertebrate, and plant species, shall not be degraded as the result of the discharge of waste." The Plan does not establish numerical objectives for sediment. However, to comply with the Plan the sediment must not contain levels of copper that would cause the exceedance of the numerical objective in the water column or a violation of the narrative objectives.

State Water Board Resolution 68-16 states that existing water quality shall be maintained unless a change will be "consistent with the maximum benefit to the people, will not unreasonably affect present and anticipated beneficial uses of such water and will not result in water quality less than that prescribed in the policies". Discharges are required to meet requirements that will result in the best practicable treatment or control ...".

It is undisputed that the Dischargers violated the Waste Discharge Requirements and are therefore subject to Water Code Section 13304. Reports prepared by the Dischargers indicate that attainment of a cleanup level of 110 mg/kg (background) is not feasible because it would require removal of approximately 575,000 cubic yards of sediment. Removal of that much sediment would be extremely expensive and might have adverse impacts on the marine environment. Thus, an alternative cleanup level is appropriate.

This Board concludes that a cleanup level of 1,000 mg/kg would comply with the requirements described above. With regards to compliance with the EBE Plan, the record indicates that 1,000 mg/kg is the cleanup level that is most likely to attain the numerical standard in the EBE Plan of 2.9 ug/l (1-hour average). The record is not conclusive in determining what levels would comply with the narrative standards to protect beneficial uses contained in the EBE Plan. Information provided by the Petitioners indicates that several species of marine organisms suffer toxic effects where sediment levels are at or below 390 mg/kg. Further, the Regional Water Board concluded in Order No. 85-91 and Addendum No.

1992 WL 297157 (Cite as: 1992 WL 297157, *4 (Cal.St.Wat.Res.Bd.))

1 that data from the State Mussel Watch Program demonstrate that the copper contaminated sediment has affected the marine environment and that the contaminated sediment is continuing to discharge copper to the water column. The Dischargers assert that information from studies performed by their consultants demonstrate that the copper they discharged to the Bay is not toxic to aquatic life because it is stable, highly insoluble, and thus largely unavailable to affect aquatic life. They assert that even at levels as high as 19,800 mg/kg no impacts to aquatic life would occur. The conclusions reached by the Dischargers are not supported by their studies. The Dischargers' study contains no tests that would isolate copper as a contributing factor to the adverse effects investigated and does not evaluate the effects of copper at proposed cleanup levels. In general, the studies presented were designed to address whether the remediation site is adversely affected, but were not designed to discriminate among various concentrations of copper. [FN10] Thus, it cannot be concluded that a level of 4,000 mg/kg will comply with the EBE Plan requirements. *5 Since the 1,000 mg/kg cleanup level is likely to comply with the 2.9 mg/l objective in the EBE Plan, that level would also comply with Resolution 68-16, which requires compliance with State and Regional Water Board plans and policies. [FN11] Other factors to be considered in determining the maximum benefit to the people, as required by Resolution 68-16, include the impacts of leaving contaminated sediment in the Bay. As noted above, the San Diego Bay is listed in the State Water Board's 1990 Water Quality Assessment as having impaired water quality due, in part, to high levels of copper. As this Board noted in Order No. WQ 91-10, a "major source of copper pollution comes from copper ore deposits in the vicinity of Paco Terminals." Due to high levels of copper in Bay Waters, the Bay has no assimilative capacity for copper. The Regional Water Board found in Order No. 85-91 that the failure to remove copper contaminated sediment to the 1,000 mg/kg level would impair the ability of the San Diego Bay to support the designated beneficial uses as other sources of pollution are eliminated. The record indicates that dredging is likely to occur in the vicinity of the NCMT in the future. Disposal of such contaminated dredged material is likely to be difficult since EPA has so far prohibited ocean disposal of such sediment from the NCMT. Leaving contaminated sediment in the Bay would unfairly shift the burden to others to dispose of the sediment. The cleanup level of 4,000 mg/kg adopted by the Regional Water Board as

The cleanup level of 4,000 mg/kg adopted by the Regional Water Board as proposed by the Dischargers does not comply with the applicable requirements. The Dischargers proposed the 4,000 mg/kg level based on several factors. As the Dischargers stated in the December 9, 1991, Regional Water Board meeting where the level was adopted, it was proposed because it is the level determined to be a hazardous waste for purposes of disposal in a Class I landfill under Title 22 California Code of Regulations. It is undisputed that the number is irrelevant for purposes of cleanup standards in the marine environment. As noted above, the Dischargers have not provided adequate information to establish that the 4,000 mg/kg level will protect beneficial uses. Other information in the record indicates that a level of 1,000 mg/kg will comply with the EBE Plan's numerical standard of 2.9 ug/l.

The Dischargers also assert that by adopting 4,000 mg/kg as the cleanup level they will save approximately \$3.6 million in cleanup costs and that such economic concerns are appropriate to consider in setting cleanup standards. Economic considerations, while relevant to setting cleanup levels, are not the

1992 WL 297157 (Cite as: 1992 WL 297157, *5 (Cal.St.Wat.Res.Bd.))

only factors. This Board stated in adopting Resolution No. 92-49 that economics is one factor to be considered in determining cleanup levels. [FN12] In this regard it should be noted that a 1,000 mg/kg level is well above the 110 mg/kg background level and would result in cleanup of only four to five percent of the contaminated sediment. To allow a further relaxation would violate applicable water quality control plans and policies of the State and Regional Water Boards. The Dischargers also state that agreements reached in negotiations between the parties to their lawsuits are contingent upon the 4,000 mg/kg level. Developing a cleanup level based on private negotiations between parties who will benefit by a less stringent cleanup level does not necessarily result in compliance with the applicable water quality requirements. [FN13]

***6** Cleanup efforts should be initiated as soon as possible consistent with Order No. 85-91. Nothing in this order precludes the dischargers from asking us for a modification of the cleanup standards provided that cleanup is proceeding and provided that any modification is based on additional testing and studies acceptable to State Water Board staff.

2. Contention: Petitioner Mr. Eugene Sprofera contends that the Regional Water Board improperly excluded him from presenting testimony at the hearing held to consider Addendum No. 7.

Finding: The Regional Water Board's action in refusing to allow Mr. Sprofera to present testimony at the public hearing violated the applicable regulations (23 California Code of Regulations Section 647, et seq.). The Regional Water Board staff's response to Mr. Sprofera's petition states that the Regional Water Board has since been advised about their misunderstanding of the rules. This error, however, was harmless in this situation since Mr. Sprofera provided his comments in his petition to this Board.

III. SUMMARY AND CONCLUSIONS

1. The cleanup level adopted in Addendum No. 7 to Cleanup and Abatement Order No. 85-91 does not comply with Section 13304 of the Water Code, the EBE Plan, and State Water Board Resolution 68-16.

2. The cleanup level that will likely comply with the applicable requirements is 1,000 mg/kg (dry weight) copper in the sediment.

III. ORDER

IT IS HEREBY ORDERED that:

1. Order No. 2 of Addendum No. 7 to Cleanup and Abatement Order No. 85-91 is revised to read:

"Paco Terminals and Port District shall reduce the sediment copper concentration in the affected portion of San Diego Bay to a sediment copper concentration less than 1,000 mg/kg (dry weight)."

IT IS FURTHER ORDERED that in all other respects, the petition is denied. IT IS FURTHER ORDERED that the discharger may ask the State Water Board for a modification of the cleanup order provided that cleanup is proceeding consistent with Order No. 85-91 and provided that any request for modification is based on additional tests and studies acceptable to State Water Board staff.

FN1 The petitioners have filed two separate petitions that raise some similar

1992 WL 297157 (Cite as: 1992 WL 297157, *6 (Cal.St.Wat.Res.Bd.))

issues. Where appropriate, issues specific to one of the petitions will be identified.

FN2 In 1989, the Regional Water Board adopted Addendum No. 3 to Order No. 85-91 adding the San Diego Unified Port District as a responsible party. The State Water Board affirmed Addendum No. 3 in Order No. WQ 89-12.

FN3 The requirements in Order No. 85-91 were based on the Water Quality Control Plan. Ocean Waters of California because the May 1974 Enclosed Bays and Estuaries Policy (EBE Policy) does not contain numerical water quality objectives. The Order required the Dischargers to remove copper contaminated sediment to levels that would attain the following levels in the water column; 5 ug/l (6-month median), 20 ug/l (daily maximum), and 50 ug/l (instantaneous maximum). The Enclosed and Estuaries Plan (EBE Plan), adopted in April 1991, includes the water quality objective for copper of 2.9 ug/l (1-hour average). Addendum No. 5 of Order No. 85-91 required the Dischargers to comply with the EBE Plan upon its adoption.

FN4 The mining company option is the result of negotiations between parties in state and federal lawsuits concerning the cleanup. Parties to the negotiations include Paco Terminals, the Port District, several mining companies that supplied the copper ore to Paco Terminals, manufacturers of equipment that malfunctioned during copper loading operations, and numerous insurance companies. The mining company option was suggested when the U.S. Environmental Protection Agency indicated that it would not permit ocean disposal of the copper contaminated sediment.

FN5 The report indicated that the cost of the mining option for Level II materials (greater than 2,000 mg/kg) is \$3,790,000 and the cost for bulkhead disposal of Level II materials (1,000 to 2,000 mg/kg) is \$1,250,000. Approximately \$500,000 additional costs was common to all remedial options. Land remediation has already cost the Dischargers \$1,300,000. The bulkhead option would require extending the wharf by building a new bulkhead and using the sediment as backfill to support the bulkhead. The ocean disposal option was rejected by the U.S. Environmental Protection Agency.

FN6 State Water Board Order No. WQ 91-10 concerned the regulation of discharges into the San Diego Bay from ground water dewatering activities in San Diego. The Order required that permits for these discharges be amended to add the water quality objectives in the EBE Plan for copper, mercury, and PCBs. A lawsuit was filed challenging Order No. WQ 91-10 and actions of the Regional Water Board in failing to establish total maximum daily loads, wasteload allocations, and load allocatrions for the San Diego Bay. Environmental Health Coalition v. State Water Resources Control Board, San Diego County Superior Court, Case No. 644648 (filed November 6, 1991).

FN7 Other contentions raised by petitioners are denied for failure to raise substantial issues. 23 CCR Section 2052(a)(i); People v. Barry, 194 Cal.App.3d 158, 339 Cal.Rptr. 349 (1987).

1992 WL 297157 (Cite as: 1992 WL 297157, *6 (Cal.St.Wat.Res.Bd.))

FN8 State Water Resources Control Board Resolution No. 92-49 (Policies and Procedures for Investigation and Cleanup and Abatement of Discharges Under Water Code Section 13304) was adopted in 1992 after issuance of Order No. 85- 91, including the Addenda. However, the policies relevant to this order and described in Resolution 92-49 existed prior to the Resolution. The Regional Water Board applied these policies in adopting Order No. 85-91.

FN9 The San Diego Bay is an enclosed bay within the meaning of the Enclosed Bays and Estuaries Plan.

FN10 See State Water Board Division of Water Quality Staff Report (Comments on the Woodward-Clyde Report on Copper Pollution at the National City Marine Terminal, San Diego Bay) (August 18, 1992). Generally, the Woodward-Clyde Report provides some support for a cleanup level of 1,000 mg/kg copper, some indication that 2,000 mg/kg copper should be considered, and no support for the proposed 4,000 mg/kg cleanup level. The Report contains no analysis concerning the 2.9 ug/l water quality objective, but does indicate that the water quality objective is regularly exceeded both in nearby locations and at the site.

FN11 Resolution 68-16 also requires the use of the "best practicable treatment or control of the discharge". There appears to be no dispute concerning the proposed method of removing the sediment or the capability of the proposed method to remove to the 1,000 mg/kg level. The State Water Board has interpreted Resolution 68-16 to incorporate the federal antidegradation policy, 40 C.F.R. s 131.12(a).

FN12 Water Code Section 13241, relied on by the Dischargers, allows economics to be considered in setting water quality objectives in water quality control plans. That section, however, does not apply to cleanup levels established under Section 13304. State Water Board Resolution No. 92-49 states that the financial and technical resources available to the discharger should be considered in determining schedules for the cleanup.

FN13 Obviously, a less stringent cleanup level will cost less to attain. The Dischargers stated in the record that the mining company option is feasible and the best alternative for sediments with copper concentrations greater than 2,000 mg/kg. They also suggested at least two feasible options for disposal of sediments with copper concentrations between 1,000 and 2,000 mg/kg. The current cost estimate for cleanup of sediments greater than 1,000 mg/kg (\$7.5 million) is within the range contemplated by the Regional Water Board when the cleanup level was initially established at 1,000 mg/kg (\$475,000 to \$17 million). The Port District has stated that the estimated value of the copper ore concentrate handled by Paco Terminals was approximately \$1.5 billion. 1992 WL 297157 (Cal.St.Wat.Res.Bd.)


END OF DOCUMENT

and the second sec

(UTI)

ENVIRONMENTAL DREDGING:

An Evaluation of Its Effectiveness in Controlling Risks



General Electric Company Corporate Environmental Programs Albany, New York

Prepared with assistance from: Blasland, Bouck & Lee, Inc. Applied Environmental Management, Inc.

August 2000

ENVIRONMENTAL DREDGING:

An Evaluation of Its Effectiveness in Controlling Risks

Introduction

This paper examines the role of environmental dredging in the efforts to reduce risks and protecting human health and the environment from chemicals in sediments. Bioaccumulative chemicals are a particular focus because reduction to levels acceptable to some regulatory agencies requires achieving low residual concentrations in water and sediments in contact with water. Achieving this goal now and in the future is problematic. It warrants careful analysis to determine which portion of the contaminants in sediments is bioavailable and an accurate assessment of the capabilities and limitations of the various remedial technologies, including dredging, to achieve these low levels. Despite increasing reliance upon dredging, to date there has been no systematic evaluation of how effective environmental dredging projects have been in controlling risks from contaminants in sediments. However, a sufficient number of projects have been undertaken that allow such an evaluation to be made, which provides an opportunity to learn what works and what does not.

To that end, this paper reviews major sediment remediation projects undertaken in the United States and summarizes key aspects of these projects, such as the objectives of the sediment remediation projects, the technologies being employed, and the capabilities and limitations of those technologies. Finally, recommendations are provided on needed programmatic change. Supporting documentation and project details are provided in the associated tables and appendices.

The key findings of this paper are:

- Dredging has become the "default" remedy for contaminated sediments.
- The current approach for evaluating the ability of dredging remedies to control risk lacks rigor and is not based on a sound scientific understanding of contaminant dynamics in aquatic systems.
- There has not been a systematic experience-based review of the capabilities and limitations of dredging technology in reducing risks posed by contaminated sediments. Thus, an opportunity exists to apply lessons learned from the current base of experience that can help guide future decision-making.
- Based on an evaluation of projects in the United States, we now have real information on the capabilities and limitations of dredging technology. The data on post-dredging residual contaminant levels in surface sediments, production rates, and costs need to be more rigorously used in the evaluation of dredging technology in sediment remedy decisions.
- While much effort is dedicated to evaluating risk posed by contaminated sediments, there has been no equivalent effort to evaluate risks from implementing remedies. No guidance is available on how to perform such evaluations nor on how to compare the potential benefits of a project to

the impacts. Given the potential impacts to local communities and the aquatic ecosystem, there should be confidence that the risk reduction benefits are real and out-weigh the adverse impacts. In general, risks from site contaminants are often overstated because they are based on conservative assumptions under the guise of the precautionary principle and typically assume unrealistic exposure scenarios for these risks.

The national sediment remediation program needs to incorporate these findings and recognize the technical limitations and inherent disadvantages of dredging. This will require a decisional framework that incorporates the considerations identified and discussed in this paper. It will also require coherent and thorough data collection and analysis. If conditions before and after a remedy are not measured, one cannot tell whether dredging has made conditions better or worse.

Background

Risk to human health and the environment from contaminants in sediments is a concern to both state and federal governments. Approximately 100 of the sites targeted for cleanup under the Comprehensive Environmental Response. Compensation. and Liability Act (CERCLA) involve aquatic-related contamination (NRC, 1997). The U.S. Environmental Protection Agency (EPA) estimates that about 10% of the sediment underlying our waterways, some 1.2 billion cubic yards, is contaminated and may need some form of cleanup or recovery effort (EPA, 1997a).

Dredging. including both wet and dry excavation, for environmental restoration ("environmental dredging") is increasingly used in an attempt to manage the risks posed by contaminated sediments. In contrast, the goal of navigational dredging, which has long been used to maintain waterways for commercial shipping and other maritime purposes, is to remove large volumes of sediments, not to reduce risk.

This paper evaluates current efforts by the government to manage risks from contaminated sediments in waterways, with particular focus on the effectiveness of dredging to control risks to human health and the environment – the method most commonly employed to control those risks. Although government policy states that the goal of sediment remediation is "risk reduction" to protect human health and the environment, this evaluation shows that cleanup decisions rarely contain a clear line of reasoning showing how the selected project will achieve these goals. Further, both government and private parties have failed to assess whether remedial efforts have been successful. Indeed, our review shows no evidence that sediment cleanups performed to date have effectively reduced risks to human health or the environment. Nevertheless, environmental dredging has become the default remedy for contaminated sediments. Most of the decisions appear to be based on the simple, yet largely incorrect, assumption that removing a percentage of the contaminant mass from the sediment will result in a roughly equivalent reduction in risks. This approach is referred to as "mass removal." Our review shows, however, that this approach is substantially flawed. Environmental dredging and the national program that increasingly promotes it, have not produced the risk reduction that is their central goal.

The information underlying this review is taken primarily from the Major Contaminated Sediment Sites (MCSS) Database, which was commissioned by General Electric Company (available at

,

www.hudsonwatch.com). The MCSS database collects, for the first time, available information concerning remedies at the major contaminated sediment sites in the United States and elsewhere. The fact that such information has not been compiled before underscores one of the key points of this paper: in making decisions at contaminated sediment sites, regulatory agencies have evidently failed to examine what has actually been achieved at other sites and have not incorporated that experience into their decisions. This paper offers a review of experiences at several other sites and points to how this experience can be applied to develop a coherent framework for future decision-making based on the goal of effectively reducing risks to human health and the environment.

Understanding the Problem

An accurate understanding of contaminant fate in waterways is essential to devising an effective strategy to reduce risks posed by chemicals in sediment. We begin with a brief overview of how contaminated sediments create potential risks to human health and the environment. This involves two key concepts. First, it is only the contaminants within the biologically active, upper-most layer of the sediment bed that are available for uptake by sediment-dwelling organisms and fish or susceptible to migration downstream. Second, and a direct corollary to the first point, contaminants buried below the bioavailable zone present a risk only if the overlying sediment is subject to significant erosion or other mechanical disturbance, or if groundwater moves the contaminants upward through the sediments, thus creating the possibility that the buried contaminants might make their way to the surface and become bioavailable. Appendix A provides a more detailed review of sediment contaminant dynamics.

Consequently, if a buried chemical mass is stable and is not and will not become available to the water column or biota, the human health and ecological risks at that site will not be reduced by removing that mass. As obvious as this conclusion is, it is frequently overlooked because the greatest mass of contaminants is often found in buried sediments. It is important to remember that most of the contaminants in sediments are the result of waste disposal practices that began 50 to 60 years ago and largely ceased 20 to 25 years ago. The fact that the chemical mass remains buried 25 to 50 years after it entered the sediment is strong evidence that it is associated with stable sediments and is unlikely to migrate to the surficial bioavailable layer in any significant way. This explains why, at many sites, dredging has not been effective in reducing risks. Dredging is effective in removing sediment mass to, for example, clear a clogged navigational channel. However, removing chemicals that are not available to the food chain or the water column does not reduce risks. In fact, removing the surface layers may expose otherwise stable buried sediments with contaminants at higher concentrations, making them bioavailable and thereby increasing risks.

Thus, although targeting sediment deposits with the highest chemical concentration through dredging (mass removal) may intuitively make sense, thorough analysis to test this intuition is critical. When evaluating remedial options, it is necessary to evaluate both the sources of contaminants to the bioavailable surface layers and the capabilities of different technologies to reduce risks posed by contaminated sediments. The analysis begins with the identification of contaminant sources to the bioavailable surface. If the sources are unstable deposits subject to erosion, then the focus should be on finding and remediating these deposits. If the bioavailable surface layer is not receiving contaminants from elsewhere, then methods for accelerating the remediation of the surface layer should occur. If the

chemicals in the surficial sediments come from on-shore sources, those sources must be controlled. A particularly important consideration, largely overlooked in previous decisions, is the inability of dredging equipment to achieve low levels of contaminants in the bioavailable surface sediments. Last but not least. one needs to compare the potential benefits from dredging (or any other remedy) against the potential harm to the ecosystem and risks to workers and communities. A large-scale dredging project can have devastating impacts on sensitive ecological habitats, and, like any large construction project, carries with it both significant risks to workers and disruption to local communities.

Only after all of these factors are considered can one make a reasoned, well-informed remedy selection. Unfortunately, our review indicates that regulators are not adequately taking these fundamental considerations into account. The bottom line is that a rigorous analysis of the contaminant source and fate in the aquatic system is required before an effective remedy can be evaluated and selected.

Current Regulatory Approach

×

Most contaminated sediment sites are subject to one of the federal or state cleanup programs, such as the federal CERCLA, commonly known as "Superfund," the federal Resource Conservation and Recovery Act (RCRA), or comparable state laws. Although differences exist among these laws, they all have the primary goal of ensuring that cleanups manage risks from contaminants so as to protect human health and the environment.

Although risk management is the stated goal of many sediment remedial projects, experience shows that dredging has become the default remedy for managing contaminated sediments, with little apparent consideration given to whether dredging actually reduces risks. The presumption appears to be that the dredging will effectively control risks even though objective analysis is usually not provided to support such a presumption. For example, of the 54 completed projects in the MCSS database (summarized in Table 1). 50 have used dredging or excavation:

Times Selected
26
24
3
1

Types of Remedies Implemented for 54 Completed Proje	ects
--	------

Three others of the 54 have natural recovery as a component 2 of the overall remedy.

з Portions of two other sites were capped following removal due to elevated surface sediment concentrations.

For the purposes of this paper, dredging is defined as the underwater removal of sediments using mechanical (e.g., clamshell mounted on a barge) or hydraulic (e.g., cutterhead dredge) means. Diverassisted dredging, which involves a diver removing sediments using a flexible suction hose connected to a land- or barge-based pump, is included under the dredging category. Wet excavation involves removal of underwater sediments using conventional excavation equipment (e.g., backhoe positioned on a barge or on shore). Dry excavation involves diverting water flow and dewatering the area targeted for removal. Once dewatered, the sediments are removed using conventional excavating equipment (e.g., bulldozers, backhoes).

It is not clear why dredging has become the default remedy at sediment sites because the basis for selecting dredging as the remedy is generally inconsistent and unclear. Table 2 provides a detailed summary of the stated goals, apparent or known basis for decisions, and reported outcomes relative to remedial goals and specific objectives for 25 sites having 10,000 cubic yards or more removed. A review of the MCSS database shows that decisions at sediment sites rarely are based on site-specific, quantitative analysis of risk. Instead, regulators often use default sediment clean up values or seek to remove a large mass of contaminants regardless of whether such approaches will actually reduce risk. The variability and absence of stated goals is symptomatic of the confusion surrounding sediment remediation and the absence of a clear and consistently applied decision-making framework.

Our analysis also shows that the agencies responsible for these decisions and for implementing or overseeing sediment cleanups have not implemented reasonably thorough programs to assess whether cleanup efforts have successfully reduced risks. Several years of high-quality and comparable data before and after remediation are essential to assess the effectiveness of sediment removal in reducing contaminant levels in fish and the associated reductions in contaminant bioavailability, exposure, and risk. An adequate sampling program, database, and evaluation methodology should include the ability to: 1) distinguish the effect of removal from the effects of other processes such as the natural burial, transport. or containment of chemicals. 2) reduce the uncertainties inherent in field sampling of biota, and 3) account for the long biological half-lives of strongly hydrophobic chemicals, such as PCBs, that can delay the response of fish tissue levels to changes in exposure. These important data are simply not available for virtually all of the sediment remediation projects compiled in the MCSS database. Even the relatively limited amount of data that does exist for a subset of projects does not indicate that the projects conducted to date have resulted in an acceptable level of risk control. What is particularly disturbing in light of this are recent claims by EPA regarding the success of dredging projects. In the March 7, 2000 update to an article originally appearing in Engineering News Record (Hahnenberg, 1999), it is stated: "Results from recent environmental remediation dredging projects demonstrate significant risk reduction is consistently achieved on environmental projects." (A detailed evaluation of EPA's claims can be found in Appendix C). Quite to the contrary, careful review of the existing data shows that: 1) dredging projects are not being carefully monitored and evaluated with respect to achieving risk reduction goals, and 2) where limited monitoring data are available, risk-reduction goals are not being achieved.

A Proposed Risk-Based Decision Framework

It is evident that a risk-based decision-making framework is needed. Such a framework would build from real-world experience at other sites and from an understanding of how contaminants in sediments have the potential to create risks to humans and the environment. This framework needs to answer the appropriate questions for remedial decision making and must be able to document through measurement whether stated remedial goals are achieved. With these concepts in mind, one can develop a simple and straightforward risk-based framework to guide decision making at sediment sites:

- 1. Do chemicals present in bioavailable surface sediments pose an unacceptable risk to human health and the environment?
- 2. Are there active sources that are currently contributing contaminants to the surface sediments in quantities that cause unacceptable risks? If these sources are not controlled or eliminated they will greatly reduce the likelihood that any remedy directed at contaminants already in the sediments will be successful.
- ³ Do the chemicals of concern that are buried below the bioavailable surface sediments have reasonable potential to materially increase contaminant concentrations in the bioavailable surface sediments? Contaminated sediments that are stable and isolated below the surface sediment and not likely to become exposed during future events, such as flooding, do not warrant active remediation.
- 4. If the system and bed are stable, would any active remedial effort (e.g., dredging, capping) materially accelerate natural recovery? Natural recovery is the benchmark against which remedial options must be measured.
- 5. If the answer to 4 is yes, is the accelerated risk reduction outweighed by the potential adverse impacts to human health, the community, and the environment from implementation of the remedy? Decisions should maximize risk reduction and minimize the negative impacts of remedial technologies on the ecosystem and local communities.

In answering these questions, evaluations of remedial options must be based on a comprehensive scientifically sound analysis:

- Decisions must be based on thorough site assessment that is derived from well-conceived, statistically valid monitoring programs that allow a thorough understanding of chemical sources and fate. Where appropriate, these data should be utilized to construct a quantitative site model that will allow for evaluation of remedial alternatives.
- Decisions must be based on a thorough evaluation of *all* sediment management options. Such evaluations must incorporate experience gained from other sites as to the engineering capabilities and limitations of remedial technologies and fairly evaluate the benefits of natural processes and administrative controls to manage risks.

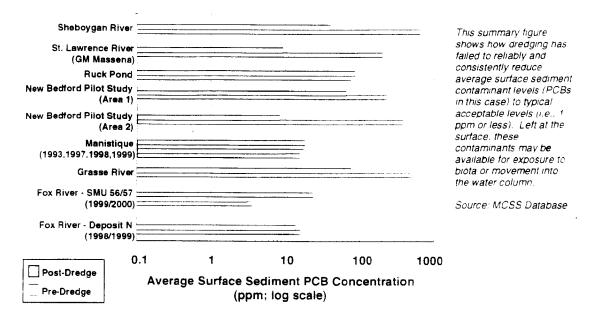
Observations from Environmental Dredging Experience

A review of available information from contaminated sediment sites shows that the environmental dredging projects implemented to date have been relatively small (compared with traditional navigational dredging). costly, and difficult to implement. Moreover, the projects typically have vaguely or inconsistently defined cleanup targets and goals, and their success in achieving risk control has not been documented or demonstrated.

Appendix B provides a summary of results from completed environmental dredging projects that have some post-dredging data available (e.g., contaminant levels in surface sediment, fish, and water). The MCSS database provides additional site information. The primary conclusions drawn from a review of these data are presented below.

1. Environmental dredging has not reduced surface sediment concentrations to acceptable levels.

Cleanup goals and their derivation vary considerably from site to site (i.e., 0.1 ppm to 4.000 ppm for PCBs). However, sediment cleanup goals selected by regulators for bioaccumulative chemicals, such as PCBs, typically are on the order of 1 ppm or less. However, experience has shown that PCB levels of 1 ppm or less have not been consistently achieved through dredging due to the limitations of dredging technologies. Average surface sediment PCB concentrations before and after dredging at several projects are plotted below.

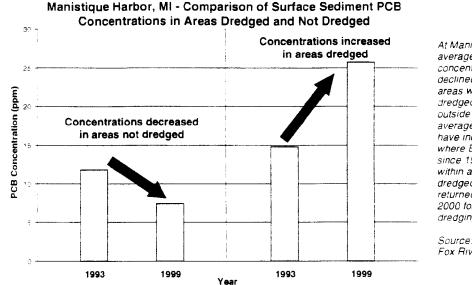


As can be seen, average PCB levels of 1 ppm or less have not been attained at dredging projects in the United States. At the St. Lawrence River in New York, the 1 ppm cleanup goal was not achieved in all six areas sampled: even though some locations were redredged up to 30 times, the average surface sediment PCB level after dredging was still 9.2 ppm. Similarly, after dredging at the Sheboygan River in Wisconsin and the Grasse River in New York (where the objective was to remove all sediment) average surface sediment PCB levels were 39 ppm and 75 ppm, respectively. At Ruck Pond on Cedar Creek in Wisconsin, the pond was dewatered and excavated "in the dry" in an effort to remove all sediment to the extent practicable. Extensive efforts were employed (e.g., squeegees used on a bulldozer blade, vacuum trucks), yet surface sediment averaged 81 ppm PCBs after removal efforts were finished. Based on the experience to date, it has not been demonstrated that dredging will consistently achieve less than 5 ppm PCBs in surface sediments. The central reasons for these poor results are discussed later in this paper in the section on "Technical Limitations of Environmental Dredging."

2. In some cases, dredging has resulted in increased surface sediment contaminant levels.

As shown in the figures below, dredging at Manistique Harbor in Michigan and the Fox River (SMU 56/57) in Wisconsin resulted in increases in surface sediment contaminant levels. At Manistique Harbor, the increase occurred despite three years of dredging. While the project is apparently not yet complete, it is doubtful that the trend set in motion by dredging (i.e., PCB levels progressively increasing, on average, since 1997) can be reversed by dredging alone. At both sites, conditions before dredging showed lower PCB concentrations at the sediment surface and the highest concentrations were observed in deeper sediment. In essence, dredging has exposed the buried sediments either directly or through sloughing in of the excavation wall, leading to increased surface sediment concentrations.

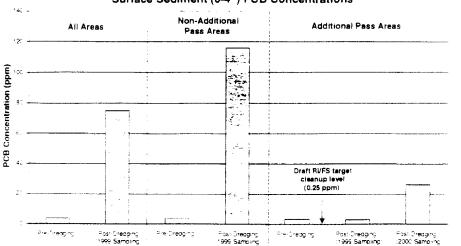
In Manistique Harbor, the average surface sediment PCB levels since 1993 have decreased in areas that have not been dredged, yet increased in areas that were dredged (see figure below and Fox River Group 2000b). This suggests that a natural recovery remedy would have resulted in greater risk reduction than dredging, and that dredging actually has increased potential risks.



At Manistique Harbor. average surface sediment concentrations have declined since 1993 in areas where EPA has not dredged (i.e., data points outside dredging areas), but average concentrations have increased in areas where EPA has dredged since 1997 (i.e., data points within and bordering dredged areas). EPA has returned to the Harbor in 2000 for a fourth season of dredging

Fox River Group. 2000b

At the Fox River SMU 56/57 project, executed by the Wisconsin Department of Natural Resources in 1999, average surface sediment PCB concentrations were 3.6 ppm before dredging and 75 ppm after dredging. Due to schedule and budget constraints, only four small subareas were actually dredged "as designed" (i.e., with additional cleanup passes of the dredgehead). Samples obtained shortly after completion of dredging at these subareas showed average surface sediment PCB levels essentially unchanged (i.e., 3.5 ppm before and 3.2 ppm after dredging). However, as shown in the figure below, subsequent sampling conducted two months after completion of dredging (in early 2000) showed 26 ppm as the average surface sediment PCB levels in these areas.



Fox River, WI - SMU 56/57: Average Pre- and Post-Dredging Surface Sediment (0-4") PCB Concentrations

In late 1999, approxmately 30.000 cy of PCB containing sediment were dredged from SMU 56 51 on the lower Fox River. Monitoring data for ali areas dredged show that average surface sediment PCB concen-trations rose sharply after dredging. For a short period after dredging in areas where additional passes were used. certain subareas remained at pre-dredging average levels

Source: Fox River Group, 2000a

3. Dredging has not been shown to lead to quantifiable reductions in fish contaminant levels.

As noted previously, collection of several years of high-quality and comparable data before and after remediation is critically important to assess the effectiveness of sediment removal in reducing contaminant levels in fish, and the associated reductions in contaminant bioavailability, exposure, and nsk. These data are generally not available.

What data do exist are usually inadequate to assess whether dredging has reduced risks from contaminants in sediments. At the Waukegan Harbor site in Illinois, for instance, the pre-remediation fish tissue data consist of one measurement. At the Ruck Pond site, the pre-remediation study included fish cages that were disturbed and one that was lost completely. Pre- and post-dredging data for Ruck Pond are limited to data collected in only one event each. At Waukegan Harbor, where multiple years of carp data are available after dredging, an increasing trend is evident since the harbor was dredged. The uncertainties associated with these minimal monitoring data limit their utility for quantifying, and therefore demonstrating, whether reductions in fish contaminant levels were in fact achieved through dredging.

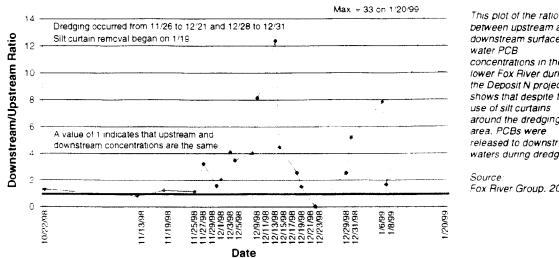
In addition, at several sites monitoring data collected before dredging indicate that natural processes were already reducing chemical concentrations in fish (e.g., Ruck Pond and Michigan's Shiawassee River), and at some sites other actions such as containment were taken (e.g., Waukegan Harbor, Sheboygan River, St. Lawrence River, Ruck Pond). Distinguishing the effects of these elements on fish levels from dredging is not possible. At the Sheboygan River and Grasse River sites, where several years of fish data are available after dredging, trends in fish levels are not evident in the vicinity of the removal actions. The data do not support the conclusion that dredging reduced fish contaminant concentrations. Appendix C presents additional discussion of this issue.

9

-

Dredging releases contaminants.

Dredging unavoidably resuspends sediment and releases associated contaminants in the water column Silt containment systems have been employed at many of the dredging sites in an effort to contain the suspended solids. Although one might think that if suspended solids can be contained, associated contaminants could be as well, this is not always true. Again, there is a paucity of data to evaluate the importance of resuspension and the effectiveness of control. However, there are recent data from projects at the Grasse River and Fox River showing that although silt containment systems generally were effective in containing resuspended solids, increased PCB levels were observed downstream of the dredging (see figure below for Deposit N on the Fox River).



Fox River, WI - Deposit N 1998 Water Column Data: Ratio of Downstream to Upstream Total PCB Concentration

between upstream and downstream surface water PCB concentrations in the lower Fox River during the Deposit N project shows that despite the use of silt curtains around the dredging area, PCBs were released to downstream waters during dredging.

Source Fox River Group, 2000a

In Manistique Harbor, PCB levels in water in the vicinity of the dredging operation were orders of magnitude higher than pre-dredging levels, indicating PCBs were released during dredging (Appendix B).

When released to the water column, the bioavailability of contaminants increases. For example, minnows placed in stationary cages in the Grasse River showed significantly higher PCB uptake during dredging (20 to 50 times higher) and up to six weeks following dredging (2 to 6 times higher) compared with PCB uptake before dredging. These results, combined with the water data, demonstrate increased exposure and potential risks. Given the scarcity of post-dredging data, it is impossible to know how important these releases are in the long term. At a minimum, the release of contaminants will likely delay recovery of the system and therefore must be carefully considered. Further, as project size increases so does project duration, resulting in prolonged impacts.

Contaminants can also be released to the atmosphere during dredging. At the New Bedford Harbor, Massachusetts site, air monitoring documented elevated levels of PCBs downwind of the dredging operation, in some cases exceeding EPA's action level, requiring modifications to the dredge operation.

5. Environmental dredging projects are costly and take a long time to complete.

A common theme observed in evaluating completed projects is that environmental dredging projects generally take longer to complete and cost more than originally anticipated. This is extremely important since cleanup decisions rely heavily on these estimates in weighing and justifying various remedial alternatives. Consequently, *actual* schedule and cost information available from completed projects (see Table 1 and MCSS database) needs to be thoroughly considered when making cleanup decisions. A graphic example of this issue is the Manistique dredging program. In 1995, it was anticipated that the project would take two years to complete at a cost of \$15 million. After five years of dredging the harbor and lower river, and expenditures growing beyond \$39.2 million, the project is still not complete.

The costs for removal projects cover a wide range as shown in Table 1. Costs are highly variable due to: 1) differences in goals from project to project. 2) differences in production (i.e., removal) rates, which are influenced by a wide variety of site-specific variables such as ease of access, and 3) wide differences in disposal costs, which are influenced by disposal method and location and type of contamination. Average unit costs are summarized below, and a more complete list of factors influencing sediment removal costs is provided in Table 3.

- The average cost for the 22 dredging projects with available volume and cost information is \$471 per cubic yard of material removed. The high overall cost is due to two primary factors: low dredging production rates and high costs for disposal. Additional factors that affect the performance of sediment removal are summarized in Table 4. There are a number of uncertainties that also can affect the success of a sediment removal project. Several of the more common uncertainties are also summarized in Table 4. all of which can impact effectiveness. cost. and schedule.
- The average cost for the 19 wet or dry excavation projects with available volume and cost information is \$426 per cubic yard of material removed. The high overall cost reflects the low production rates compared with traditional earth-moving projects (using similar equipment) due to difficulties with accessibility and wet terrain, additional water management requirements for maintaining dry conditions, and high costs for disposal.
- Project duration and cost are heavily influenced by the effective production rates of environmental dredging (i.e., how quickly sediment can be removed). While the production rate is influenced by numerous site-specific factors, a review of completed projects shows that typical production rates of only 3.000 to 7.500 cubic yards per month have actually been achieved. These production rates are extremely low in comparison to navigational dredging, and extrapolation to large-scale projects involving hundreds of thousands of cubic yards of sediment indicate that such projects are likely to be decadal in duration.

6. There is limited environmental dredging experience in large rivers.

Almost all of the projects completed to date have covered limited areas and had relatively straightforward access. Of the 26 dredging projects in the MCSS database (i.e., not including wet/drv excavation projects), the largest project was at Bayou Bonfouca and involved only 169,000 cubic vards. In fact, twothirds of the 26 projects involved removal of 40,000 cubic yards or less. In many of these smaller projects, access and space were available at a responsible party's property in close proximity to the areas to be dredged. This simplifies the implementation by eliminating the need to obtain access to unrelated properties, minimizing transport of sediment, and reducing the schedule and quantities that need to be removed, processed, and disposed of. In fact, projects where access to third-party properties has been required have experienced significant delays in implementation (i.e., Town Branch Creek in Kentucky and the Sheboygan River). For example, barges transporting removed sediment on the Sheboygan River had to travel relatively long distances between the removal areas and the limited number of available land-based access points. Also, shallow water limited the movement of equipment, making the operation inherently slow. In contrast, there is no experience with large-scale environmental dredging projects on extended rivers. With these larger projects, the access, waste management, and disposal issues are likely to be much more problematic. This means that experience at smaller rivers (in terms of ease of implementation) may not apply to larger projects.

7. Advances in dredging technology have been limited.

Specialty dredges, designed to overcome some of the shortcomings of conventional navigational dredges when applied to environmental dredging have their own limitations with respect to remediating large contaminated sediment sites. Japan and the Netherlands have been leaders in developing specialty dredging systems suitable for removing fine-grained contaminated material from harbor and lake bottoms with minimum resuspension. The availability of foreign-made specialty dredges is limited both by law (e.g., the Jones Act) and demand in the United States. Furthermore, their production rates are low compared with production rates of conventional hydraulic dredges. Also, specialty dredges typically have narrow or shrouded dredgehead openings that are particularly susceptible to plugging by debris or vegetation.

Actual production rate data for specialty dredges are sparse, and available data are poorly documented with respect to site conditions and dredge operating parameters. Further, specialty dredges are subject to the same inefficiencies and logistical difficulties as are conventional dredges for environmental dredging.

Of the specialty dredges listed in the table below, the Cable Arm environmental bucket has been used on three major environmental dredging projects in the United States, but it is relatively light-weight, and the absence of "digging" teeth limits its use to unconsolidated (soft) sediments only. In addition, as noted in the table, although minimizing resuspension is an intended feature, actual experience has shown that sediment resuspension with the Cable Arm bucket is still a concern. For the major environmental dredging projects implemented in the United States to date, conventional hydraulic cutterhead and horizontal auger dredges or mechanical clamshells have traditionally been used but with inconsistent results.

.

Features of Several Specialty Dredges

Dredge Type	Feature
Matchbox Cleanup Refresher	Shielded auger or cutterhead to reduce resuspension
Soli-Flo Versi AgEm	High solids, underwater pump located at dredgehead to shorten suction line and allow passage of large solids/objects
Cable Arm Watertight Dry DREdge	Environmental bucket to maximize percent solids and minimize resuspension upon impact and minimize losses to water column upon removal
Pneuma Oozer	Compressed air piston/cylinder pump to minimize resuspension and maximize percent solids

Technical Limitations of Environmental Dredging

Several technical limitations are inherent in environmental dredging. These limitations restrict the effectiveness of sediment removal in reducing contaminant levels in surface sediments. Although dredging can remove significant volumes of sediment and associated contaminant mass, dredging inevitably leaves behind residual materials at the sediment surface. These residuals are attributed to "missing," "mixing," and "messing," which are described below. In addition, dredging introduces new risks to the ecosystem and community.

Missing: Dredging cannot remove all targeted sediment and contaminants.

Even with careful operations, experience has shown that sediments are unavoidably left behind after dredging. According to the Army Corps of Engineers. "No existing dredge type is capable of dredging a thin surficial layer of contaminated material without leaving behind a portion of that layer and/or mixing a portion of the surficial layer with underlying clean sediment" (Palermo, 1991). Because surface sediments play a central role in transferring contaminants to fish and the wider food web, any action that leaves contaminants at the biologically-active sediment surface is unlikely to achieve risk-based goals requiring low part-per-million concentrations of chemicals.

Dredging's inability to reliably remove all sediments and contaminants and create a clean sediment surface results from various factors, including: 1) incomplete spatial coverage in dredged areas as evidenced by cratering of the sediment bed from the action of a mechanical clamshell or creation of windrows and furrows between swaths of a hydraulic dredge; 2) inaccessibility of sediments located in shallow waters where barges and hydraulic dredging equipment cannot operate effectively, located adjacent to or under boulders and debris that cannot be removed, or resting on an irregular hardpan or bedrock bottom: and 3) performing work underwater and out of sight of the operator.

Mixing: Dredging unavoidably mixes sediment targeted for removal with underlying materials.

To remove sediments, a dredge must cut into the sediment bed, which mixes sediments targeted for removal with other sediments either above or below the targeted material. Whether higher-concentration sediments are present at depth and cleaner sediments are present at the surface, or vice versa, the mixing caused by dredging inevitably leaves behind contaminated sediment on the new sediment surface created by the dredge. Many sediment sites have lower concentrations of the target chemical in surface sediments than at depth. This is often due to previous implementation of source controls and ongoing natural recovery through sedimentation and burial. Thus, dredging mixes the lower concentration surficial sediments with deeper, higher-concentration sediments, which can result in elevated residual concentrations at the new sediment surface. This is particularly problematic at sites with stable sediments to the surface and exposing them to biota and the water column. It also is problematic at sites where deeper, more contaminated sediment rests on bedrock because one cannot overcut into cleaner sediments beneath the contaminated layers. For example, this underlying bedrock condition exists at the Manistique Harbor site.

Messing: Dredging resuspends and releases contaminants into the water column.

The physical mixing action of the dredge inevitably stirs up sediments, releasing both suspended and dissolved contaminants to the water column. Although there are devices to reduce resuspension and the dredge operator can modify certain operating parameters such as production rate, no dredging method has totally eliminated local sediment resuspension. Sediment resuspended during dredging will eventually settle on the surficial layer of the area dredged or be transported and redeposited outside or downstream of the removal area. Thus, for contaminants with an affinity for binding to sediments, surface sediments both within and outside the removal area may become more contaminated than before dredging.

The transport of suspended sediments outside the removal area along with increased turbidity can cause a variety of adverse effects in fish, including interference with gill function, enhanced fungal infections of fish embryos, and reduced resistance to disease. In addition, certain chemicals that may be acutely toxic to local biota (e.g., metals, ammonia) may be released during dredging or result in anoxic conditions. Other chemicals released when the sediment bed is disturbed (e.g., nitrogen compounds, phosphorous) may degrade water quality by stimulating algal blooms.

To reduce the negative impacts of downstream sediment transport, environmental dredging areas are typically isolated from the rest of the waterway by a silt curtain or other containment barrier. These systems do not effectively control the transport of dissolved contaminants, and experience shows contaminants (especially in dissolved-phase) typically migrate outside the containment system and downstream (see examples in Appendix B). Once contaminants are dissolved in the water, they also are more apt to volatilize into the atmosphere.¹ Further, the more effective the barrier system is in containing resuspended sediment, the more contaminated sediment will resettle within the removal area. If sediments

¹This situation was encountered at the New Bedford Harbor site where, according to EPA (1997b), "control of airborne PCB emissions did contribute to a slower rate of dredging and thus a longer project duration."

migrate outside the removal area, they can resettle over a larger surface area.² Chemicals in this resettled/residual sediment will be bioavailable, and the sediments will generally be more susceptible to scour than the pre-existing surface sediment since any natural armoring that may have occurred over time is removed during the dredging operation.

The impacts of resuspension are generally considered a short-term effect of dredging since most environmental dredging projects performed to date have been of limited duration. However, for largescale, long-term dredging projects, the cumulative effect of these "short term" impacts could be substantial and must be considered in remedial decision-making.

Dredging introduces new risks to the ecosystem and community.

In 1995. EPA posed the question. "How can dredging affect the environment?" The Agency's response was that "impacts can include benthic disturbance, water quality degradation, impacts on aquatic organisms, and water and soil contamination from disposal of dredged materials" (EPA, 1995). EPA was right. Environmental dredging operations bring with them a myriad of risks and impacts not directly related to what is happening at the sediment surface. For example, dredging can destroy important ecological features of a site, such as vegetation, the benthic environment, and various fish spawning and nursery habitats, not to mention the communities of biota that inhabit the removal areas. Although some reconstruction of habitat can be attempted, impacts are typically observed until recolonization occurs, which may take years. As observed by Suter (1997), "the ecological risks related to remedial activity must be balanced against risks associated with the contaminant to the ecosystem components and against often hypothetical health risks." Unfortunately, these impacts are seldom evaluated with any rigor on environmental dredging projects despite the fact that they are carefully analyzed on proposals for navigational dredging projects.

In addition, environmental dredging operations, on-shore sediment handling and processing equipment (e.g., dewatering, treatment), and transportation of materials (via pipeline, barging, conveyance, trucking) to treatment or disposal facilities are inherently dangerous processes. Environmental dredging operations invariably cause normal commercial shipping and recreational boating near a site to become more hazardous and difficult or restricted. Indeed, large-scale environmental dredging projects could take decades and severely impair portions or all of a waterway during active operations. Such disruptions can have devastating economic impacts on a local community's use of the waterway for tourism or other commercial purposes. Again, the impacts from these types of projects in terms of injuries to workers and community members are real, not hypothetical.

As part of the planning process for all types of dredging projects, the Army Corps of Engineers evaluates the potentially detrimental effects of dredging on habitat to ascertain whether dredging must be confined to specific time periods to minimize its adverse environmental impacts. The most persistent concerns are: 1) disruption of avian nesting activities and destruction of bird habitat, 2) sedimentation and turbidity issues involving fish and shellfish spawning, 3) disruption of anadromous fish migrations. 4) entrainment

² Studies of the Yazoo and Yalobusha Rivers in Mississippi indicated that turbidity plumes extended up to one-half mile downstream of dredging activities, even when containment measures were utilized (Wallace, 1992). Similar evidence was noted at the New Bedford Harbor site as discussed in Appendix B.

of juvenile and larval fishes. 5) burial and physical destruction of protected plants. and 6) disruption of recreational activities (Dickerson et al., 1998). It is sensible and prudent to consider and weigh the potential damage to habitat and disruption to ecosystem structure and functioning against whatever environmental benefits might accrue from removal of contaminated sediments.

Clear guidance is needed on the evaluation of actual risks to ecological resources and communities resulting from implementation of environmental dredging projects and how to balance-these risks and impacts relative to any benefits achieved in risk reduction. Currently, detailed guidance does not exist on how to evaluate objectively and quantitatively the negative consequences of sediment remediation projects.

Final Observations and Recommendations

Dredging has historically been used to remove bulk sediments from shipping channels and harbors. It is effective for that purpose. Dredging to reduce risks posed by contaminated sediments is relatively new, and its effectiveness has not been demonstrated. When viewed in the context of risk reduction, there is no sound justification for dredging stable, isolated sediments that contain contaminants that are not and will not migrate to the bioavailable surface sediment layer in any meaningful way. Decision makers often have not recognized the technical limitations of dredging and its potential for adverse ecological and community impacts. If this does not change, the contaminated sediment program will fall short of its goal of effectively reducing risks to human health and the environment. A number of conclusions can be drawn based upon our review of sediment remediation projects undertaken in the United States.

- There is no consistent framework for making cleanup decisions at contaminated sediment sites. The goal of any program should be to effectively control risks. There is a need for a clear, simple-to-apply, risk reduction decision framework. This paper proposes such a framework, which is based on an understanding of sediment dynamics using sound scientific principles.
- Appropriate data-collection programs to acquire the data necessary to measure the effectiveness of remedial techniques in adequately reducing risks at sediment sites have not been developed. As a result, substantial experience cannot be properly incorporated into remedial decisions. This paper and the MCSS database should help fill this gap.
- The limited available data clearly show the limitations of environmental dredging technology:
 - Dredging has not reliably and consistently removed all sediment, restored a "clean enough" sediment surface, or decreased the bioavailability of contaminants. Dredging is unable to reliably and consistently achieve low residual concentrations typically sought in surface sediments, even after repeated passes with the dredging equipment. The residuals left behind after dredging may be at a higher concentration and more bioavailable than before dredging, resulting in increased risk.
 - While environmental dredging typically employs controls to prevent resuspension and release of contaminants during operations, such releases to water, biota, and air occur.

These releases can create unacceptable long-term risks due to redeposition of resuspended sediment and are particularly problematic at large projects, where such releases may occur over a multi-year implementation period.

- Dredging removes material that must then be handled and processed, typically on shore. This can increase the complexity of remediation. Dredging is inherently dangerous, a fact verified by insurance statistics and poses serious short-term risks to workers and the community, and long-term risks to the extent the material must be permanently managed in a disposal facility. Dredging will disrupt or destroy the habitat and biota in the areas in which it is applied. These very real impacts and risks imposed by the remedy need to be balanced against the hypothetical risks posed by the sediment itself.
- Environmental dredging projects are costly and take a long time to complete.

Decision makers should select remedial alternatives that are protective, technically feasible, and costeffective. Other options can be more effective than dredging with fewer negative impacts. Based on the evidence presented in this paper and supporting documents, we offer the following recommendations regarding how environmental dredging should be viewed in managing risk:

- Regulators need to reaffirm that risk reduction is the proper goal of any remedial action.
- How contaminants move in the aquatic system must be evaluated during risk analysis and remedy selection. Risk reduction in aquatic systems is directly linked to a remedy's ability to decrease the probability that fish and other biota are actually or potentially exposed to sediment-bound contaminants. The first step is to control or eliminate active sources of contaminants to the surficial bioavailable sediments. The second step is to evaluate sediment deposit stability to assess whether normal erosion or some extreme events (e.g., high flows, flooding) could mobilize otherwise isolated contaminants being currently buried, thus moving non-bioavailable chemicals into the surface sediment layer. The final step is to evaluate methods to reduce surface concentrations of the contaminants now and in the future so as to minimize their bioavailability. Fair consideration must be given to less disruptive risk controls like natural recovery and administrative controls (e.g., fish consumption advisories).
- Regulators must recognize the technical limitations of dredging that result in the inability of dredging to reliably and consistently achieve low residual contaminant concentrations in surface sediments. They must consider the new and potentially higher risks that might occur from increases in contaminant concentrations in surface sediment, the water column, and ultimately fish tissue concentrations.
- Regulators must consider the real environmental and human impacts of environmental dredging projects. These impacts must be weighed against any hypothetical reduction in risk that might be achieved. Comprehensive policy and guidance in this area are needed.

- The experience at completed projects needs to be considered in making future decisions. Adequate monitoring data and formal plans for pre- and post-remediation evaluation of nsk reduction are essential elements in sediment remediation projects. These types of essential data can reduce uncertainty and allow one to draw sound conclusions regarding the relative effectiveness of remedial activities.
- Regulators must thoroughly consider *actual* schedule and cost information available from completed projects and incorporate this into their decisions. Experience shows that projects completed to date generally have taken longer to complete and cost more than originally anticipated.

References

- Dickerson, D.D., K.J. Reine, and D.G. Clarke. 1998. "Economic Impacts of Environmental Windows Associated with Dredging Operations." *DOER Technical Notes*. TN DOER-E3. Vicksburg. MS. USACE Research and Development Center.
- EPA. 1995. Pollution Prevention Environmental Impact Reduction Checklist for NEPA/309 Reviewers. Prepared for USEPA Office of Federal Activities. Contract #68-W2-0026.
- EPA. 1997a. The Incidence and Severity of Sediment Contamination in Surface Waters of the United States: Volume 1 of the National Sediment Quality Survey. EPA 823-R-97-006 (September 1997).
- EPA. 1997b. Report on the Effects of the Hot Spot Dredging Operations New Bedford Harbor Superfund Site. (October 1997).
- Fox River Group. 2000a. Effectiveness of Proposed Options for Additional Work at SMU 56/57. (March 2000).
- Fox River Group. 2000b. Dredging-Related Sampling of Manistique Harbor: 1999 Field Study. (June 2000).
- Hahnenberg, J. 1999. "Long-term Benefits of Environmental Dredging Outweigh Short-Term Impacts." Engineering News Record. March 22-29, 1999.
- NRC Committee on Contaminated Marine Sediments. 1997. Contaminated Sediments in Ports and Waterways: Cleanup Strategies and Technologies. Washington, D.C. National Academy Press.
- Palermo. M. 1991. "Equipment Choices for Dredging Contaminated Sediments." Remediation.
- Suter, G.W. 1997. "Integration of Human Health and Ecological Risk Assessment." *Environmental Health Perspective*, 105: 1282-1283.
- Wallace. D.L. 1992. "Short- and Long-term Water Quality Impacts from Riverine Dredging." Water Quality '92 Proceedings of the 9th Seminar. USACE Paper W-92.

Tables

 Table 1

 Summary of Remediated Contaminated Sediment Sites

Project	USEPA				Volume Removed	Total Cost	Tota: Unit Cos
Project	Region	gion Of Concern Remediation and Disposal		(cy)	(millions)	(\$/cy)	
Baird & McGuire, MA	1	3-mile sector of the Cochato River and several tributaries	As, DDT, chiordane, PAHs	Dry/wet excavation; on-site incineration ¹ ; natural recovery	4,712	\$0.91	\$191
Bayou Bonfouca, LA	VI	Turning basin and 4,000 ft. of bayou	PAHs	Mechanical dredging; on-site incineration	169.000	\$ 115	\$68 0
Black River, OH	V	Two hotspots totaling 8 acres	PAHs	Hydraulic dredging and mechanical dredging: on-site landfill	60, 00 0	\$ 5	\$8 3
Bryant Mill Pond, Mi	V	22-acre 2,500 ft. long Bryant Mill Pond area of Portage Creek	PCBs	Dry/wet excavation; on-site former dewatering lagoons	165.000	\$7.5 *	\$4 5
Cherry Farm, NY		Approximately 1,600 ft. of shoreline (full length of site) extending about 150 ft. into river	PAHs	Hydraulic dredging; on-site existing disposal pond	42,445	\$2 .2	\$ 52
Convair Lagoon, CA	IX	10-acre embayment	PCBs	Engineered three-layer cap over 5.7 acres	N/A	\$2.75 ³	N/A
DuPont Newport Plant. DE	111	1.5-mile sector of the Christiana River	metais (Pb. Cd, Zn); soivents	Mechanical dredging; on-site landfill disposal	10.000	Not available	
Duwamish Waterway, WA	×	Siip	PCBs	Divers (hand-held dredging techniques); pneumatic dredging; off-site disposal ponds	10,000	Not availab le	
Eagle (West) Harbor, WA	X	Puget Sound Embayment compnsing about 200 acres of West Harbor	PAHs	Mechanical dredging, wet excavation, thin-layer capping, and enhanced natural recovery; nearshore CDF, commercial landfill, and <i>in situ</i> capping	3.000	\$3	\$1,000
Ford Outfali, Mi	V	2.6 acre nearshore area (about 750 ft. long by 150 ft. wide)	PCBs	Mechanical dredging. on-site landfill	28,500	\$5.65	\$198
Formosa Plastics, TX	VI	1.1 acres (about 150 ft. by 350 ft.) in comer of an active turning basin	EDC	Mechanical dredging; commercial landfill	7, 50 0	\$1.4	\$187
Fox River, WI (SMU 56/57)	V	9-acre depositional area in river	PCBs	Hydraulic dredging; commercial landfill	31,000	\$9	\$290
Fox River, WI (Deposit N)	V	approximate 3-acre depositional area	PCBs	Hydraulic dredging: commercial landfill	8,175	\$4 .3	\$525
Gill Creek, NY (DuPont)	11	250-ft. sector of Gill Creek near its confluence with Niagara River	PCBs, PAHs	Dry/wet excavation; commercial landfill	8,020	\$12 ³	\$1,496
Gill Creek, NY (Olin Industrial Welding Site)	Y (Olin II About 1,800 ft. in length BHCs, PAHs, Dry/wet excavation; use a			6,850	not available		
GM (Massena), NY	ssena), NY II 11-acre, 2,500 ft. long PCBs Hydraulic dredging, we		Hydraulic dredging, wet excavation, and capping; commercial landfill ¹	13,250	\$10 ¹	\$755	
Gould (Portland), OR	ortland), OR X 3.1-acre East Doane Lake PAHs Hydraulic		Hydraulic dredging; on-site landfill	11,000	\$3	\$273	
Grasse River, NY	Y II 1-acre nearshore hot spot PCBs Hydraulic dredging, wet in river excavation, and diver-			3,000	\$4.9	\$1,633	
Hooker (102 nd Street), NY	11	25 acres in an embayment in the Niagara River	VOCs, metals	Dry/wet excavation; on-site landfill	28,500	not available	
Housatonic River, MA	1	550-foot sector of the river	PCBs	Dry/wet excavation; commercial landfill	6,000 sediment and banks	\$4.5	\$750
James River, VA	111	81-mile long estuary; 0.6 to seven miles in width	Kepone	In situ; natural recovery	N/A	N/A	N/A

.

×

 Table 1

 Summary of Remediated Contaminated Sediment Sites

Project USEPA Region		Setting	Contaminant Of Concern	Methods of Remediation and Disposal	Volume Removed (cy)	Total Cost (millions)	Total Unit Cost (\$ /cy)
Lake Jamsjon, Sweden	ke Jarnsjon, Sweden N/A 62-acre lake (bank-to- PCBs Hy bank removal)		Hydraulic dredging: on-site dedicated landfill	1 9 6.000 cy	not available	\$ 33	
Lavaca Bay. TX VI One deep and one shallow bay area comprising about 7 acres		mercury	Hydraulic dredging. on-site existing disposal ponds	80,000	not available		
LCP Chemical, GA	IV	13-acre tidally-influenced marsh area; one-half mile of an outfall channel; a separate natural drainage channel	PCBs. mercury	Wet excavation; bucket- ladder dredge; commercial landfill	25,000	S 10	\$40C
Lipari Landfill, NJ	11	18 acres of Alcyon Lake; 5 acres of Chestnut Branch Marsh; Chestnut Branch Stream	multiple organics, inorganics	Dry/wet excavation: some thermal desorption and beneficial reuse; some stabilization and placement	163.500	\$ 50	\$ 306
Loring AFB, ME	1	>2,500 ft. iong Flightline Drainage Ditch; 15-acre Flightline Drainage Ditch Wetland (about 2,000 ft. by 400 ft.); >2,500 ft. Iong East Branch Greenlaw Brook	PCBs. PAHs	Dry/wet excavation; on-site landfill	162.000	\$ 13.85	\$ 85
Love Canal, NY		About 10,000 linear ft. of Black and Bergholtz Creeks	TCDD	Dry/wet excavation; commercial incineration ¹	31,000	\$14	\$ 452
LTV Steei, IN	V	3,500 ft. of intake flume (width ranges from 96-467 ft.)	PAHs, oils	Hydraulic dredging and diver- assisted removal; commercial landfili		\$ 12	\$ 115
Mallinckrodt Baker, NJ (formerly J.T. Baker)	11	Nearshore hotspot (about one-half acre) in the Delaware River	DDT	Dry/wet excavation; on-site landfil	3,7 5 0²	\$ 1.2	\$ 320
Manistique River, Mi	V One 2-acre hot spot in dead-end and back water area; two other hot spots: one of 2 acres in the river and one of 15 acres in the 97-acre harbor		PCBs	Hydraulic dredging; commercial landfill	97,050	\$35.9	\$370
Marathon Battery, NY	arathon Battery, NY II 200 acres of open cove and a small cove in the Lower Hudson River		cadmium	Hydraulic dredging and mechanical dredging; natural recovery; commercial landfill	77,200	\$10 ³	\$ 130
Aarathon Battery, NY ⁵ II 340 acres of backwate		340 acres of backwater marshes and sheltered	cadmium	Dry/wet excavation; commercial landfill	23,000	not available	
ational Zinc, OK VI 5,300 ft. of the north tributary (unnamed) of Eliza Creek		PCBs	Dry/wet excavation; commercial landfill	6,000	not available		
Natural Gas IV 2-mile length of Little Compressor Station, Conehoma Creek MS		PCBs	Dry excavation: commerciai landfili	75,000 (includes floodplain soils)	not available		
New Bedford Harbor, MA	I	Five acres of hot spots in the estuary	PCBs	Hydraulic dredging; commercial landfill ¹	14,000	\$20.1 ³	\$1,436
Newburgh Lake, MI	v	105-acre man-made lake	PCBs	Dry/wet excavation; commercial landfill	588,000	\$11.8	\$20
N Hollywood Dump, TN		40-acre man-made lake adjacent to the Wolf River	pesticides	Hydraulic dredging; 40,000 on-site burial in an isolated oxbow		\$2.4	\$ 60
Ottawa River (Unnamed Trib.), OH	V	Unnamed tributary about 975 ft. long and 90 ft. wide at its mouth, and tapering to 10 ft. wide at its origin	PCBs	Dry/wet excavation; commercial landfill	9,692	\$5	\$516

....

,

· · ·

_

 Table 1

 Summary of Remediated Contaminated Sediment Sites

Project USEPA Region		L Setting	Contaminant Of Concern	Methods of Remediation and Disposal	Volume Removed (cy)	Total Cost (millions)	Total Unit Cost (\$/cy)
Durez inlet of		One-acre cove in the Durez Inlet of the Little Niagara River	DNAPLs (VOCs and semi-volatiles)	Diver-assisted dredging portion to commercial hazardous waste landfili	2. 00 0	not available	
Pioneer Lake, OH	V	200 ft. x 240 ft. (depth 0.5 to 3 ft.) area of southern lake	PAHs	Hydraulic dredging, commercial landfill	11,100	\$ 2.5	\$ 225
Queensbury NMPC. NY	11	An area of the Hudson River extending 180 ft offshore and 800 ft downstream from site	PCBs	Dry/wet excavation, commercial landfill	4,750 ²	\$3.5	\$737
Ruck Pond. WI	V	800-1.000 ft. long by 75- 100 ft. wide impoundment in Cedar Creek	PCBs	Dry/wet excavation, commercial landfili	7, 73 0	\$ 7.5	\$ 970
Sangamo-Weston, SC	IV	7-mile sector of Twelvemile Creek and 730 acres of Lake Hartwell	PCBs	In situ; enhanced sedimentation and natural recovery	N/A	N/A	N/A
Selby Slag, CA	IX	Nearshore area of about 17 acres (fronting on 61.5 acres of shoreline and extending into the water about 280 ft.)	lead	Mechanical dredging; on-site disposal as fill	101,000 ²	\$2.1	\$21
Sheboygan River, WI	V	17 small hot spot areas in the upper 3.2 miles of river immediately downstream of the PRP site	PCBs	Mechanical dredging, wet excavation, and capping; on- site storage (temporary)		\$7'	\$1,842
Shiawassee River, MI	V	A 1.5 mile stretch of the South Branch of the Shiawassee River	PCBs	Dry/wet excavation; commercial landfill	1,805	\$1.3	\$720
Starkweather Creek, Wi		About 1 mile upstream of	mercury (primary); also lead, zinc, cadmium, and oil and grease	Dry excavation; on-site disposal in former dewatening lagoons	15,000	\$ 1.0	\$6 7
Tennessee Products. TN	e Products. IV 2.5-mile sector of the coal tar Dry/wet excavation; off- Chattanooga Creek landfill		Dry/wet excavation; off-site fuel source and commercial landfill	24,100	\$12	\$498	
Town Branch Creek, KY IV		3.5-mile sector of the Town Branch Creek	PCBs	Dry/wet excavation; commercial landfill	17.000 (sediment and banks); 76,000 (floodplains)	\$ 11	\$118
Triana/Tennessee River, AL			N/A	\$ 30	N/A		
United Heckathorn, CA IX Lauritzen Channel ~1.600 ft long by 200 ft wide; Parr Canal about 1,000 ft. long			Mechanical dredging; commercial landfill	108,000	\$7.5 ⁴	\$69	
Velsicol Chemical (Pine V 3-acre hot spot in St. River), MI Louis Impoundment		DDT, HBB, PBB	Dry excavation following stabilization; commercial landfili	35.000	\$7.8	\$246	
Waukegan Harbor (Outboard Marine), iL	v	10 acres of 37-acre harbor; abandoned boat Slip #3; and a North Ditch which flowed directly into Lake Michigan		Hydraulic dredging; Nearshore CDF	38,300	\$15	\$392
Willow Run Creek, MI	V	Edison and Tyler Ponds - 21 acres combined; Willow Run Sludge Lagoon	PCBs	Dry/wet excavation; nearby new on-site landfill	450,000	\$70	\$156

•

_

Table 1 Summary of Remediated Contaminated Sediment Sites

Project	USEPA Region	Setting	Contaminant Of Concern	Methods of Remediation and Disposal	Volume Removed (cy)	Total Cost (millions)	Total Unit Cost (\$/cy)
ROUNDED TOTALS					2.77 4.43 0 ⁶	\$ 522.3⁵	\$462 [¢] (MEAN)

1. Does not include disposal cost. Several years delay to determine disposal method.

2. Final volume is a range: midpoint is listed.

Cost is a range: midpoint is listed.
 Cost listed is a midpoint; actual not determined.

Listed twice since both dredging and dry excavation were used
 Does not include sites without either volume or cost data.

_

Achievement of Primary Goal	Likely accomplished, particularly since fill was added to the dredged areas. However, post- monitoring consists of the state annual monitoring program for water, sediment, and figh and seems hit or miss. Also, it is unclear if targeted surface PAH levels were achieved since a sediment contact and swimming advisory is still in effect due to PAHs in sediment samples exceeding EPA guideline values, but not verified.	Too soon to tell Remediation still in progress in Year 5. No postmonitoring program defined as of yet.	Likely accomplished, but not verified.	Too soon to tell, post-monitoring in progress
Achievement of Remedial Target	Depth horizon achieved; no analy:ical verification	In progress, consistent achievement of 10 ppm or less proving difficult	Depth horizon achieved; no analytical verification	Depth horizon (penetration into "old bay mud") achieved; 20 samples for chemical analysis collected from top 6 inches of final dredged surface for informational purposes (several exceeded 0 59 ppb DDT)
Remediation Method	Mechanical dredging followed by fill	Hydraulic dredging	Hydraulic dredging and diver-assisted removal	Mechanical dredging
Relationship of Target to Goal	Direct	Default level after using biola to sediment accumulation factor (BSAF) to estimate a target sediment level, then increasing the estimate to 10 ppm PCBs, which EPA justified based on cleanup levels at other EPA projects, the likelihood of achieving <10 ppm, and future natural burial	Direct	Indirect (calculated in the ecological risk assessment)
Sediment Remedial Target	Depth horizon to achieve <1300 ppm PAHs	10 ppm PCBs	Depth horizon (removal down to original bottom)	Remove all "young bay mud" to achieve <0.59 ppm DDT.
Basis for Primary Goal	Human health risk assessment	Human health risk assessment	Clean Water Act Consent Decree	Ecological risk assessment
Primary Goal	Reduce PAH human contact risk to <10 ⁻⁴ and minimize threat to aquatic biota.	Reduce PCB in fish levels, reduce carcinogenic and noncarcinogenic risks to <10 ⁴ and <1, respectively, except for high-end subsistence and some high-end recreational exposure from fish consumption.	Remove all oil-contaminated sediments from a 3,500-foot man-made intake channel.	Achieve EPA marine chronic water quality criteria of 1 part per trillion (ppt) DDT; achieve human health surface water criteria of 0.6 ppt DDT; achieve the National Academy of the National Academy of Sciences action levels for DDT in fish to protect fish-eating birds
Project	Bayou Bonfouca. LA (169,000 cy)	Manistique River, Mi ¹ (97,050 cy)	LTV Steel, IN'(109,000 cy)	United Heckathorn, CA'(108.000 cy)

 Table 2
 V.S. Sediment Remediation Projects Implemented (>10,000 cy) – Primary Goal versus Outcome

-

 Table 2
 Table 2

 U.S. Sediment Remediation Projects Implemented (>10,000 cy) – Primary Goal versus Outcome

•

Project	Primary Goal	Basis for Primary Goaf	Sediment Remedial Target	Relationship of Target to Goal	Remediation Method	Achievement of Remedial Target	Achievement of Primary Goal
Marathon Battery, NY ⁽ (102,000 cy)	Eliminate adverse ecologicalEcologicalRemove top 1 foot ofimpacts by achieving 100 ppmassessment basedsediment in areascadmium in sediment in Easton "weight oftargeting 10 ppmFoundry Cove (EFC) Marsh andevidence," bioassaycadmium, remove to10 ppm cadmium in other areastests, and<100 ppm cadmium	Ecological assessment based on "weight of evidence," bioassay tests, and comparison with ambient water quality standards		None other than 95% cadmium mass removal predicted	Hydraulic and mechanical dredging, dry excavation	Removed more than top 1 foot, decided to take verification samples for analysis in some areas; achieved an average of 25 ppm cadmium in EFC Marsh; achieved an average of <10 ppm cadmium in EFC and near pier	Post-monitoring in progress. Two years of reported results are inconclusive.
Black River, OH'(60,000 cy)	Remove all PAH- and metal- contaminated sediments	Clean Air Act Consent Decree	Depth horizon (removal down to "hard bottom" or "bedrock")	Direct	Hydraulic and mechanical dredging	Depth horizon achieved; no analytical verification	Likely accomplished, but not verified.
Cherry Farm, NY ¹ (Niagara River)(42,445 cy)	Reduce PAH-related risks to benthic aquatic life and fish.	Ecological and biotoxicity testing: literature review for ecotoxicity of PAHs	Depth horizons based on characterization data to achieve 20 ppm PAHs in the top 1 foot; 50 ppm PAHs below 1 foot	Vague: target levels set by negotiation and by comparing prevailing PAH levels to upstream background levels	Hydraulic dredging	Achieved depth horizons based on bathymetry, no analytical verification	Hydraulic dredging Achieved depth horizons based Unknown; post-monitoring program on bathymetry: no analytical being negotiated. verification
N Hollywood Dump. TN ¹ (40-acre iake)(40,000 cy)	Restore the pesticide- contaminated fishery in the lake so that it is suitable for human consumption	Human health risk assessment	Remove or isolate pesticide - contaminated surface sediments.	Direct	Fish harvesting first, then part hydraulic dredging/part direct burial	Achieved	Too soon to tell; long-term bi- annual fish and sediment sampling in progress
Outboard Marine, IL (Waukegan Harbor) (38,300 cy)	Eliminate PCB flux from the harbor into Lake Michigan.	Hydrodynamic modeling	50 ppm PCBs in the harbor, 500 ppm PCBs in Slip #3	Direct for the harbor, unknown for the 500 ppm target in Slip #3	Hydraulic dredging	Unknown. No analytical verification. Dredged to a predefined depth in the harbor to the reportedly uncontaminated sand layer.	Unknown. Some limited analysis of surface samples at undefined locations in the harbor over four years after dredging exhibited 3 to 9 ppm PCBs. PCB levels in harbou fish are trending downward
Ford Outfall, MI (River Raisin)'(28.500 cy)	Reduce PCB levels in fish.	Risk analysis by EPA	10 ppm PCBs after removal down to the native clay layer	Direct	Mechanical dredging	Partially achieved Removal to refusal was accomplished. Verification by field test kits, then 14 samples (one per quadrant) for laboratory analysis; seven quadrants had insufficient sediment to collect; four quadrants exhibited 0.5 to 7 ppm PCBs; three quadrants exhibited 12 to 20 ppm PCBs	Unknown No formal post- monitoring program identified Results of fish samples and caged fish studies from a monitoring program performed by MI Department of Environmental Quality (MDEQ) are not yet available Two post removal sediment core samples taken by MDEQ from the dredged area exhibited 50 and 110 ppm PCBs

Page 2 of 5

-

Project	Primary Goal	Basis for Frimary Goal	Sediment Remedial Target	Relationship of Target to Goal	Remediation Method	Achievement of Remedia; Target	Achievement of Primary Goal
New Bedford Harbor, MA'(14,000 cy)	Remove PCB mass at an optimum "residual concentration to volume removed" ratio and reduce PCB flux to the water column (interim measure)	Mass removal calculations; flux modeling studies conducted by PRPs; water column data	4,000 ppm PCBs in five acres of hot spots	Direct	Hydraulic dredging	Achieved based on a limited number of verification samples (15 composite samples ranging from 67 to 2.068 ppm PCBs)	Achieved based on a limited Achieved mass removal. Water number of verification samples column data post-dredging (if 15 composite samples ranging collected) not obtained. PCBs in from 67 to 2,068 ppm PCBs) surface sedment samples in the Upper Harbor increased 32% on average, following hot spot dredging
GM (Massena), NY'(13,800 cy)	Reduce PCB levels in fish.	Human health risk assessment	Achieve 1 ppm PCBs and remove as much sediment as technically feasible	Vague: 0.1 ppm PCBs desired, but 1 ppm selected based on technical feasibility	Hydraulic dredging	Not achieved. Average residual PCB tevels at completion in six dredged quadrants across 11 acres ranged from 3 to 27 ppm with a maximum of 90 ppm	Two annual post-dredging fish monitoring programs completed. No discernible trends other than a slight increase in fish PCB concentration in Year 2 versus Year 1
Gould (Portland), OR'(11,000 cy)	Vague: spparently protect from direct contact risk and remove lead-contaminated surface (0 to 2 feet) sediments that exceed the extraction procedure (EP) toxicity concentration.	Applicable or relevant and appropriate requirement (ARAR)	5 ppm lead	Not identified	Hydraulic dredging followed by filling in the 3.1 acre lake	Achieved based on verification sampling	Apparently achieved
Newburgh Lake, Mi ² (588,000 cy)	Restore 105-acre lake depth and restore fishery.	Not identified.	Depth horizon which will both restore depth and remove the detectable PCBs	Direct	Dry excavation supplemented by hydraulic dredging in undrained bypass channel through the lake	Depth horizon achieved; no analytical verification	Achieved, but no analytical verification. Fish harvested and restocked. Post-monitoring not identified
Willow Run Creek. Mi²(450,000 cy)	Eliminate adverse ecological impacts.	Ecological assessment based on ecological ingestion modeling. then feasibility and compliance with MI Environmental Response Act 307	Removal to 21 ppm or 1 ppm PCBs below waterline depending on locale: removal to 21 ppm or 2 3 ppm PCBs above waterline	Direct	Dry excavation	Achieved based on verification sampling	Unknown. No formal post- monitoring is planned.
Lipari Landfill, NJ ² (163,500 cy)	Reduce human health risk from direct contact with or air exposure to targeted VOCs to below 10 ⁴	Human health risk assessment	Depth horizon 6 inches into the underlying Kirkwood Clay layer to achieve nondetect for bis(2-chloro-ethyl)ether	Direct	Dry excavation	Depth horizon achieved except in areas where no Kirkwood Clay was encountered, in which instances excavated 18 inches below a level extrapolated from adjacent contiguous clay layers, no analytical verification	Depth horizon achieved except Apparently achieved, particularly in areas where no Kirkwood since clean fill was also placed Clay was encountered, in No post-monitoring identified. which instances excavated 18 inches below a level extrapolated from adjacent contiguous clay layers, no analytical verification

,

•••

 Table 2

 U.S. Sediment Remediation Projects Implemented (>10,000 cy) – Primary Goal versus Outcome

Page 3 of 5

Table 2
U.S. Sediment Remediation Projects Implemented (>10,000 cy) – Primary Goal versus Outcome

Achievement of Primary Goal	Reportedly achieved based on Unknown and probably too early verification sampling. Sample results not obtained or reviewed. However, as tated in the Action Memorandum, "the nature of the removal is, however, expected to minimize the need for post- removal sile control, at least in the Bryant Mill Pond area."	Too soon to tell. A long-term environmental and wetlands monitoring plan was finalized In late 1998.	Probably achieved, but no details obtained.	Too soon to tell. One foot of fill added to remediated areas. No post-monitoring identified	Achieved Visual confirmation only.	Too soon to tell. Post- monitoring planned after all of remediation is completed	Substantial progress One target species reached the 5 ppm standard in the 10-year attainment period, two species did not but they exhibit 80 to 90% DDT reductions in the 10 years Annual monitoring continuing
Achievement of Remedial Target	Reportedly achieved based on t verification sampling. Sample results not obtained or reviewed	Apparently achieved based on verification sampling for PCBs and less rigorous testing for five other indicator compounds	No details obtained	Areal and depth horizon achieved; no analylical verification	Achieved. Visual confirmation only.	Achieved sediment removal to extent practical but not always 0 1 ppm in 30% of 3.5 miles of creek so far. Work on remaining 2.5 miles on hold pending resolution of access issues.	Achieved
Remediation Method	Dry excavation	Dry excavation	Dry excavation	Dry excavation	Dry excavation	Dry excavation	Stream diversion, direct burial, and some natural recovery
Relationship of Target to Goal	Unknown	Direct	Direct	vague	Direct	Direct	Vague, basically a "try it and see what happens" approach
Sediment Remedial Target	10 ppm PCBs	Various for specific contaminants (e.g., 1 ppm Aroctor 1260, 35 ppm total PAHs)	1 ppb 2,3,7,8-TCDD (CDC action level)	Remove out to a "clean" boundary line and to a depth horizon dictated by characterization data	Remove all visual coal tar material	0.1 ppm PCBs	Rechannelization and direct burial of the two isolated tributaries (2.5 miles) containing an estimated 93% of the DDT mass
Basls for Primary Goał	Ecological risk assessment along with direct observation of by ercontinuing releases by ercontinuing from banks	Hurnan health and ecological risk assessments	Evaluation of various health advisories for dioxin from multiple sources such as NY Department of Health, Canadian agencies, and FDA		Non-time critical fi removal action	State environmental agency evaluation and Circuit Court Judgment	Negotiated agreement and Consent Decree to restore the fishery
Primary Goal	Mitigate the public health threat posed by direct human and wildlife contact and mitigate threats posed to aquatic fife and wildlife by ongoing releases (i.e. source control) to the Kalamazoo River.	Reduce human health risk to below 10 ⁻⁶ and below a hazard index of 1 and eliminate adverse ecological impacts.	k from fish	Vague: apparently reduce risk from fish ingestion to below 10 ⁴ to 10 ⁴ and a hazard index of 1 and reduce water concentrations to below state water quality standards.	Remove visual coal tar material from several thousand feet of the creek (interim measure).	Reduce PCB in fish levels to <2 ppm FDA limit.	Triana/Tennessee Reduce DDT in fish levels to <5 River, AL ² (no removal)
Project	Bryant Mill Pond, MI (Kalamazoo River) ² (165,000 cy)	Loring AFB, ME ² (162,000 cy)	Love Canal, NY ² (31.000 cy)	Hooker (102 rd Street), NY ² (28,500 cy)	Tennessee Products, TN ² (24,100 cy)	Town Branch Creek. KY ² (17,000 cy)	Triana/Tennessee River, AL ² (no removal)

Page 4 of 5

-

Achievement of Primary Goal	Natural burial by clean sediments is continuing to decrease the bioavailability of Kepone. Crab/oyster Kepone levels dropped from 0.8 to 0.1- 0.2 ppm from 1976 through 1985. The commercial fishing ban was lifted in 1988. only a subsistence fish eating advisory remains.	Too soon to tell. Annual monitoring in progress. No reports yet available for review.
Achievement of Remedial Target	Ϋ́́Υ	Too soon to tell
Remediation Method	Natural recovery	Natural recovery, modeling predicts 2 ppm levels in fish will be reached by 2004
Relationship of Target to Goal	NIN	Default level, per the Record of Decision: The time for how to eight year old largemouth bass to achieve 2 ppm for the range of sediment compared to a baseline. It was determined that fish PCB levels decline at about the same rate regardless of sediment cleanup goal. Therefore, 1 ppm was selected based on technical feasibility.
Sediment Remedial Target	eroz	1 ppm PCBs
Basis for Primary Gual	Technical impracticability of achieving FDA limits in fish by remediation	Technical impracticability of achieving risk- based concentrations in fish by remediation: existence of an ARAR (the FDA limit); and the voluntary nature of fish consumption
Primary Goal	Allow natural recovery of fish and biota to below FDA limit for Kepone (0.3 ppm in fish and 0.4 ppm in blue crabs).	Sangamo-Weston, SC ³ (no Reduce PCB in fish levels to removal) <2 ppm FDA limit by natural recovery.
Project	James River, VA ³ (no removal)	Sangamo-Weston, SC'(no removal)

 Table 2

 U.S. Sediment Remediation Projects Implemented (>10,000 cy) – Primary Goal versus Outcome

Notes:

True dredging projects
 Dry excavation projects
 Natural recovery projects

TABLE 3

COST FACTORS ASSOCIATED WITH SEDIMENT REMOVAL

- A. Extent of Sediment Subject to Removal
 - Larger Extent = Larger Costs
 - Economies of Scale Advantages Significantly Diminish with Larger Projects
- B. Dredge production rate which is primarily dependent upon:
 - unique site conditions such as access, water depth, debris/vegetation, and free oil
 - the targeted sediment depth or cleanup level
 - limitations in land-based water management facilities
 - operational controls imposed to limit resuspension
 - whether or not verification sampling is performed during dredging
- C. Disposal cost which is dependent upon type of contaminant, and type and location of disposal facility. Commercial disposal facilities tend to be more costly, but may be appropriate for smaller projects or may be required under regulation (e.g., RCRA, TSCA)
 - The disposal methods for 50 completed removal projects were: offsite landfill or pond (26); onsite landfill, pond/CDF, or burial (15); offsite thermal treatment (2); onsite thermal treatment (3); other, such as stabilization and beneficial reuse (4); disposal method not selected or unknown (2). (Note: Two of the projects used a combination of 2 disposal methods)
- D. Access: Availability of upland areas for staging, sediment processing, and disposal (if on-site) can significantly affect cost and the absence of such areas in fact makes a project infeasible. Limited access can result in higher costs due to.
 - More extensive river-based transport of sediment
 - Costs to obtain access from property owners
 - More extensive land-based transport of sediment
- E. Presence of Rocks, Vegetation, and Debris: The presence of obstructions not only impacts dredge selection, but may require multiple equipment types to be used, which will increase costs.

Page 1 of 1

TABLE 4

PERFORMANCE FACTORS ASSOCIATED WITH SEDIMENT REMOVAL

A. Performance Metrics – Primary Risk-Based Measurements of the Effectiveness of Removal

- Bioavailable Surface Sediment Characteristics Before and After Removal
 - Chemical Contamination Levels
 - Organic Carbon Levels
 - Physical Characteristics (Affecting Mobility)
 - Density
 - Geotechnical (Cohesion, etc.)
 - Bathymetry (verify amount removed and geometry)
- Biota Concentrations Before and After Removal
 - Resident Fish
 - Other Site-Specific Species
 - Caged Fish (Controlled Study Bioavailability Indicator)
 - Can Also Be used During Removal
- Water Column Data Before, During, and After Removal
 - Chemical Contamination Levels
 - Total Suspended Solids (TSS)
 - Turbidity (sometimes an indicator of TSS)
- Ambient Air Concentrations Before, During, and After Removal
 - Need for measurement is Chemical and Site-Specific

B. Factors Affecting Performance of Sediment Removal

- Aquatic Environment Characteristics
 - Water Body Type (Lake, River, Harbor, Estuary, Bay)
 - Water Level Fluctuations (Tides, Seiche, etc.) Can affect accessibility to sediment
 - Water Velocities Will affect selection and performance of dredge equipment and resuspension controls
 - Water Depth Will affect accessibility and equipment selection
- Sediment Characteristics
 - Presence of Debris (rock, timber, man-made objects) will require removal or will limit effectiveness of removal; even with removal may create cavities which may limit removal of remaining sediment
 - Sediment Depth Deeper sediment removal drives multiple dredge passes, more likely to leave furrows/windrows and higher removal volumes to account for side sloughing
 - Subbottom Characteristics (Below Contamination) Bedrock, hard pan, and irregularity all act to reduce effectiveness of removal by inherently leaving material behind
 - Sediment Type (Sand, Gravel, Silt, Clay) Fines will tend to be resuspended and either migrate, desorb contamination, and/or settle (in the removal area or elsewhere in system); also clays tend to clog hydraulic dredges
 - Type of Contamination Highly sorptive chemicals will tend to stay with solids; less sorptive compounds more likely to be released to water column
 - Chemical Concentration Profile Higher contamination at depth will have a tendency to result in higher concentrations remaining after removal
- Removal Equipment Selected dredging (or removal through water column) inherently limits capability to accurately remove sediment since operator can't see sediment to be removed
 Hydraulic dredges (Numerous Types Available)
 - Resuspension inevitable, although generally less than mechanical removal

Page 1 of 2

TABLE 4

PERFORMANCE FACTORS ASSOCIATED WITH SEDIMENT REMOVAL

- Material left behind due to "furrowing", irregular subbottom, settling, or resuspended material
 - Releases with transport pipeline malfunctions/breaks
- Mechanical Dredges (Primarily Clamshells)
 - Resuspension inevitable; recent innovations (Cable Arm. Bonacavor) claim to reduce, but can't eliminate
 - Material left behind due to "cratering", sloughing, irregular subbottom, settling of resuspended material
- Excavation in "Dry" Conditions
 - Air emissions (dust, chemical) may need to be controlled
 - Material left behind due to irregular subbottom. "smearing', equipment tracking, wet slurry conditions from infiltration
- Resuspension Control System Suspended silt curtains, sheetpiling typically used to minimize migration of inevitable sediment resuspension. None are watertight, so releases are inevitable. The higher degree of containment will act to allow reuspended sediment to settle within removal area, less containment will allow material to settle outside removal area.
- Disposal Method
 - Onsite (landfill, confined disposal facility) vs. offsite commercial facilities
 - The method of disposal will affect the dredge technology selection, and limit sediment removal rates (due to dewatering and water treatment requirements)
- Predisposal Processing This factor is primarily defined by the disposal method and may include
 - Primary settling
 - Dewatering
 - Stabilization/Solidification
 - Water Treatment
 - The extent of pre-processing required will drive the need for space, affect dredge selection, affect production rates (may increase project duration), and increase risk of contaminant release (more unit processes)

C. Uncertainties Associated with Sediment Removal

- Unpredictability of Sediment Concentration After Removal
- Bioavailable Surface Sediment Concentration Affects Biota Levels and Water Column concentrations
- Highly Variable Results Achieved Elsewhere (see Table 1 and 2)
- Numerous Variables Involved (see Table 3) which Essentially Prohibit Prediction of Results at a Given Site
- This Uncertainty Must be Recognized Before Embarking on Sediment Removal Project
- Site Conditions Never Entirely Predictable
- Underwater Environment Compounds This Common Uncertainty at All Contaminated Sites
- Surprises Are Inevitable
 - Volumes Tend To Increase
 - Debris Tends to Be More Extensive
- Project Schedule and Cost (refer to Cost Factors in Table 3)
- Weather Unpredictability Can Affect Schedule and Cost
- Extent of Winter Weather Affects Overall Schedule
 - Freeze-up Significantly Reduces or Prohibits Removal Productivity and Interferes with Land-Based Water Handling and Treatment
- Items A and B above Also Impact Schedule and Cost

Page 2 of 2

Appendices

Appendix A

1

Surface Sediments Play Key Role in Driving Risk

法官員に見たい後にもたかのためにとなるときなか


のないない

į.

APPENDIX A - Surface Sediments Play Key Role in Driving Risk

Contaminants accumulate in sediments if they possess chemical properties that cause them to associate preferentially with the particulate matter that forms the sediment. These same properties tend to cause such contaminants to accumulate in biotic tissue and to become more concentrated as they are transferred through the food web. As a result, ingestion of fish is typically the prevailing human and ecological exposure pathway at contaminated sediment sites.⁴

The transfer of a contaminant from sediment to fish is initiated by direct transfer from sediments to benthic animals or by the flux of contaminant from the sediment to the water column and the transfer from water to animals living in the water column. Either way, the sediments involved in the transfer are those close to the sediment-water interface. Sediments buried below the surface "mixed" layer subject to disturbance by hydrodynamic forces or inhabited by benthic animals typically provide almost no contribution to the transfer process. This is so because the contaminant's propensity to associate with the sediment particulate matter greatly inhibits its ability to migrate from below the mixed layer into the mixed layer.



The size of the surface mixed layer depends on the nature of the sediment particles, the magnitude of the forces placed on the sediments by currents and waves and the depth to which infaunal benthic animals mix sediments in a process termed "bioturbation." In most cases, bioturbation is the controlling factor. Studies have shown that depths can range up to about 20 centimeters, but are typically on the order of 10 centimeters or less in sandy substrate (Palermo et al., 1998). Below this hydrologically and biologically active surface layer, contaminants may be locked in the consolidated deeper sediments and, according to the IJC (1997), "once buried in deep sediment, particles are often considered lost to the system" and thus unavailable for transport or exposure. In these cases, newer sediments with continually lower concentrations deposit on the surface and gradually bury those older sediments having higher concentrations representative of past discharges. These long-buried contaminated sediments remain unavailable

¹ Major transport mechanisms include downstream migration of contaminated fine-grained materials that are suspended within the overlying water column (carried as a portion of bed load); partitioning to dissolved organic matter; or available as dissolved-phase in the water column (Paris, et al. 1978; Valsaraj et al., 1997).

for biological exposure and therefore pose no appreciable associated risks. In the words of a guidance document from EPA's Assessment and Remediation of Contaminated Sediments (ARCS) Program (EPA, 1998):

Humans, aquatic organisms and wildlife will generally only be exposed to sediment contaminants in the uppermost active layer of the sediment deposits. Hence, contaminated sediments separated from the overlying water by a surface layer of relatively clean sediments may not represent an ongoing risk to humans aquatic organisms or wildlife. [I]n fact, as ARCS and other coring studies have shown, the most contaminated sediments may be located well below the surface sediment (i.e., in older sediments)."

These factors combine to suggest that in order for dredging (or any other remedy) to be effective in reducing exposure and associated risks, it must "break the link" between the surface sediment source of contaminants and the fish and other receptors within the system's food webs. If remediation can effectively reduce surface sediment concentrations, bioavailability will be reduced and subsequent exposure to all receptors along the food chain from benthic organisms to fish and on to humans and wildlife also will be reduced. Remedial actions that do not address these linkages will not be effective in reducing bioavailability, exposure, and potential risks (IJC, 1997). Thus, any action that fails to create a sufficiently clean sediment surface will not be effective in achieving the desired risk reduction.

REFERENCES

- ATSDR. 1998. Toxicological Profile for PCBs.
- Crivelli, A.J., 1983. "The Destruction of Aquatic Vegetation by Carp." Hydrobiology. V106. p. 37-41.
- Edgington, D.N., "The Effects of Sediment Mixing on the Long-Term Behavior of Pollutants in Lakes." in Transport and Transformation of Contaminants Near the Sediment-Water Interface, J.V. DePinto, W. Lick and J.F. Paul eds., Lewis Publishing, p. 307-328, 1994.
- IJC. Sediment Priority Action Committee. "Overcoming Obstacles to Sediment Remediation in the Great Lakes Basin". 1997.
- Jepsen, R., J. Roberts and W. Lick. "Effects of Bulk Density on Sediment Erosion Rates." Water, Air and Soil Pollution, Vol 99, p. 21-31, 1997.
- Matisoff, G. "Mathematical Models of Bioturbation", in Animal/Sediment Relations. McCall and Tevasz eds., Plenum Press, NY, NY, p 289-330, 1982.
- McNeil, J. C. Taylor, and W. Lick, "Measurement of Erosion of Undisturbed Bottom Sediments with Depth." Journal of Hydraulic Engineering, Vol 122, p 316-324, 1996.
- Meijer, ML, MW de Haan, A W Breukelaar and H. Buiteveld, 1990, "Is reduction of the Benthivorous Fish an Important Cause of High Transparency Following Biomanipulation in Shallow Lakes?". Hydrobiology. V200/201 p 303-315.
- Palermo, M. S. Maynord, J. Miller, Miller and D. Reible, "Guidance for In-Situ Subaqueous Capping of Contaminated Sediments", EPA-905-B96-004, Great Lakes National Program Office, Chicago, IL, 1998.
- Paris, D.F., W.C. Steen and G.L. Baughman, "Role of Physico-Chemical Properties of Aroclors 1016 and 1242 in Determining their Fate and Transport in Aquatic Environments," *Chemosphere*, Vol. 4, p 319-325, 1978.
- Reible, D.D., V. Popov, K.T. Valsaraj, L.J. Thibodeaux, F. Lin, M. Dikshit, M.A. Todaro, and J.W. Fleeger, "Contaminant Fluxes from Sediment Due to Tubificid Oligochaete Bioturbation", Water Research, Vol. 30, p. 704-714, 1996.
- Robbins, J.A., "Stratographic and Dynamic Effects of Sediment Reworking by Great Lakes Zoobenthos", Hydrobiologicia, Vol 92, p 611-622, 1982.
- USEPA 1998. "EPA's Contaminated Sediment Management Strategy", EPA 823-F-98-001. Office of Water, Washington, DC, April 1998
- Valsaraj, K.T., L.J. Thibodeaux, D.D. Reible, "A Quasi-Steady-State Pollutant Flux Methodology for Determining Sediment Quality Criteria." *Environmental Toxicology and Chemistry*, Vol 116, p 391-396, 1997.
- Vanoni, V.A., Sedimentation Engineering, ASCE Manuals and Reports on Engineering Practice -#54. American Society of Civil Engineers, 1975.

Appendix B

Environmental Dredging – Site Profiles

APPENDIX B – Environmental Dredging – Site Profiles

Compared to navigational dredging. environmental dredging is in its infancy. Through 1999, only about 50 sediment removal projects have been completed, compared with the many hundreds of navigational dredging projects completed over many decades. These 50 projects largely exclude small projects [i.e., less than 3.000 cubic yards (cy)]. since these smaller projects typically represent spill cleanups. interim measures. or "hot-spot" removal actions that are much less representative of larger-scale dredging. Monitoring data at these 50 sites is typically lacking and sporadic. Indeed, the International Joint Commission (IJC) (1999) notes that for 38 remediation projects in the Great Lakes region, "only two currently have adequate data and information on ecological effectiveness." Further, the IJC suggests that "much greater emphasis be placed on postproject monitoring of effectiveness of sediment remediation." that "a high priority be placed on

This appendix summarizes several casestudy examples of dredging.

Among the many sites referenced or mentioned in this paper, the following sites are reviewed in greater detail within this appendix:

- Grasse River, NY
- St. Lawrence River, NY
- Sheboygan River, WI
- Lake Järnsjön, Sweden
- Fox River, WI (2 projects)
- Duwamish Waterway, WA
- River Raisin, MI
- Manistique River/Harbor, MI
- Shiawassee River, MI
- Ruck Pond, WI
- Waukegan Harbor, IL
- New Bedford Harbor, MA

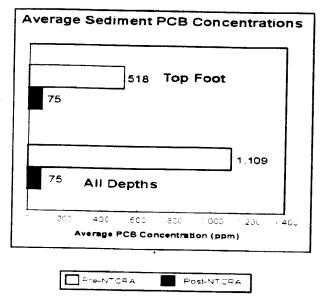
monitoring ecological benefits and beneficial use restoration." and that "additional research is essential to ... forecast ecological benefits and monitor ecological recovery and beneficial use restoration in a scientifically defensible and cost effective fashion" (IJC, 1999). Of the 50 completed projects, 25 are polychlorinated biphenyl (PCB) sites (see Table 1), and of these 25, 13 have some data that are useable for assessing how effective dredging has been. Each of these sites are discussed below.

As described in Appendix A, the level of PCBs accumulated by fish depends on the concentration of PCBs found in surface sediment and the water column. Although PCB concentrations in fish may be the most important source of potential risks to humans and wildlife, it can take years for PCB concentrations in fish to respond to a dredging project. In addition, there are limited fish data available for completed environmental dredging projects. Thus, PCB concentration in residual surface sediment provides a more immediate and the most important measurement of the effectiveness of dredging in reducing human and ecological risks. This appendix discusses the available data for residual PCB concentrations in surface sediment, the water column, and fish tissue for several environmental dredging projects. A more thorough evaluation of fish data at many of these sites is provided in the paper titled "Effectiveness of Sediment Removal: An Evaluation of EPA Region 5 Claims Regarding Twelve Contaminated Sediment Removal Projects" (FRG. 1999), which is included as Appendix C. Additional information on these sites and other sediment removal projects can be found in the Major Contaminated Sediment Sites (MCSS) database.

Grasse River - Massena, New York

Between July and September 1995, Alcoa, Inc. removed approximately 3.000 cy of sediment and boulders/debris from two areas of the Grasse River due to elevated levels of PCBs (up to 11.000 mg/kg). The removal areas covered approximately 1 acre of the Grasse River (i.e., a river area and adjacent outfall structure). The goal of the removal action was to remove all sediment within these areas to the extent practicable. Nearly 400 cy of boulders were removed from a "boulder zone" with a mechanical long-stick excavator (with a specialized perforated bucket) mounted on a barge. The sediments were removed using a horizontal auger hydraulic dredge. Sediments were dewatered and disposed with the boulders and debris in an on-site landfill (BBL, 1995b). Sediments within the outfall structure were removed using small manually directed plain-suction hydraulic hoses.

Sediment Data:



As shown on the figure at left, preremoval PCB surficial sediment concentrations (i.e., top 12 inches in this case) ranged from 12 to 1,780 parts per million (ppm) (average of 518 ppm). After hydraulic dredging was completed in an effort to remove all sediment, an average sediment depth of 4 inches (up to a maximum of 14 inches) remained even after multiple dredge passes. Based on these results, U.S. Environmental Protection Agency (EPA) and its representatives. Alcoa. and the contractors determined that sediment had been removed to the extent practicable (BBL, 1995c). Conditions such as the rocky nature of the river bottom and the presence of hardpan reduced the dredge's effectiveness in removing sediment. It

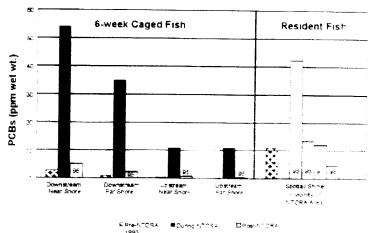
was estimated that approximately 84% of the sediments were removed (along with 27% of the PCB mass in the lower Grasse River). Following removal. residual (surficial) PCB concentrations ranged from 1.1 to 260 ppm (average of 75 ppm). Moreover, at 30% of post-removal sample locations, residual surface sediment PCB concentrations increased relative to pre-removal concentrations (BBL, 1995c). Even in the outfall structure, where operators were able to manually direct vacuum hoses to remove sediment, surface sediment remained with PCB concentrations of 108 ppm (388 ppm PCBs in surface sediment before removal).

Water Data:

During removal activities. a triple-tiered silt curtain system was used in an attempt to contain suspended PCB-containing sediments. The curtains were quite effective in containing suspended sediments, with only one action level exceeded for total suspended solids (TSS) and turbidity. However, elevated PCB water column concentrations were observed; that is, PCBs were present in 88% of the samples collected at a location 2.300 feet downstream of the removal area, while PCB were detected only once at the upstream location. Also, two of the downstream fixed-station filtered samples had quantifiable PCB levels, whereas quantifiable levels were never observed at this location in the pre-removal monitoring.

Fish Data:

In addition to water column PCB level increases during removal, increases in fish levels also were noted during removal. The figure to the right shows both caged fish and spottail shiner data before, during, and after removal. Although limited data are available before removal, it is obvious that sediment removal increased PCB levels in fish during removal, and levels remained elevated for several vears following removal.



Other resident fish (i.e., brown bullhead and smallmouth bass) also were collected and analyzed for PCBs as part of pre- and post-removal monitoring (through 1998) of the Grasse River project. Review of the post-removal monitoring results reveal that there was generally no reduction in potential long-term risks to human health and the environment as a result of these dredging activities. For example, resident fish collected in 1995 immediately following removal exhibited an increase in PCB concentrations. PCB concentrations in resident smallmouth bass and brown bullhead samples collected prior to the removal activities are similar to those collected in 1997 and increased slightly in 1998. Overall, the apparent negative effect of the removal was greater for smallmouth bass than for brown bullhead and was most significant for spottail shiners, with the most significant differences observed in the vicinity of the removal area.

St. Lawrence River - Massena, New York

Between May 8 and December 22, 1995. General Motors (GM) removed approximately 13.250 cy of PCB sediment and associated boulders/cobbles from an approximate 11-acre area of the St. Lawrence River. These materials were dewatered and stockpiled at the GM Powertrain facility for subsequent off-site disposal.

EPA selected a 1 ppm sediment cleanup goal in the St. Lawrence River because it believed it was achievable and provided an acceptable measure of human health protection. In doing so, EPA, believed it had balanced its desire for a very low cleanup level to minimize residual risk with the constraints posed by the limitations of dredging as a means of removing sediment (in Turtle Creek, an applicable or relevant and appropriate (ARAR) cleanup level of 0.1 ppm was set). However, EPA recognized that technical limitations may preclude removal of sediments to this level (EPA, 1990b).

After efforts to utilize a silt curtain containment system failed (due to excessive water velocities), a sheetpile wall was installed around the removal area as a suspension containment measure. Prior to sediment removal, the initial footprint of the sheetpile wall was modified to exclude a cobble and boulder zone. It was agreed by the EPA and GM that the removal of sediment from this area was technically impractical because of large boulders and the potential for slope failures. Within the removal area, boulders and debris were removed mechanically prior to hydraulic dredging.

Sediment Data:

Pre-removal surficial sediment PCB concentrations ranged from non-detect to 4,430 ppm (average of 200 ppm) (ERM, 1993).

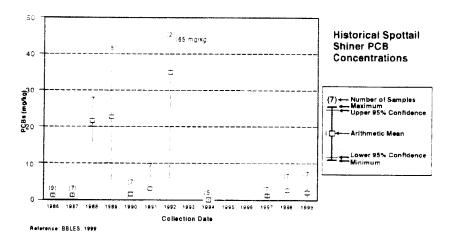
Even after significant passes with a hydraulic dredge were performed (up to 15 to 30 passes in some areas), residual surface sediment in all six removal quadrants remained above the cleanup goal of 1 ppm, with an overall average PCB-concentrations of 9.2 ppm (average PCB concentrations were up to 27 ppm in one quadrant). EPA determined that sediments were temoved to the maximum extent possible. Consequently, EPA "determined that installation of a cap over Quadrant 3, effectively isolating this area from the rest of the river, was the only remaining technically practicable remedial alternative." This area was subsequently capped with a multi-layer granular cover (BBLES, 1996a).

Water Data:

Early on in the sediment removal process, turbidity action levels were exceeded due to turbid water escaping over the top of low sheetpiling sheets. The low sheets were installed according to the design and assured stability of the containment system during storms and high waves from passing ships. To compensate for the low sheets, the contractor installed filter fabric over the low sheets and installed short steel sheets over some of the low sheetpiles. At one point during sediment removal activities, elevated water column turbidity and PCB levels were reported outside of the sheetpile wall. Due to the high concentrations, a silt curtain was installed along the inside of the sheetpile wall. PCBs were also released via air as PCBs were detected at levels exceeding the project action level at the closest downwind sample location.

Fish Data:

The figure below shows total PCB concentrations in spottail shiner (the only species monitored) whole-body composite samples collected from the GM site. PCB levels may have decreased since the late 1980s, but comparison of the pre- and post-remediation data are complicated by factors such as fish sizes, lipid contents, species, mobility, and uncertainties about sampling locations (especially the 1988-89 and 1992 data relative to all other years). Previous sampling locations are important for data comparability over time. Note that remediation occurred in 1995.



The annual monitoring reports describe an anomaly to the apparent general downward trend since the late 1980s: two spottail shiner samples collected by New York State Department of Environmental Protection (NYSDEC) in 1992. The wide difference in concentrations for these two samples (total PCB concentrations of 5.7 mg/kg and 65 mg/kg) is difficult to explain. Similar variability, although not as great, is also evident in the data collected by the Ontario Ministry of the Environment (OME) in 1989. The variability of the data may be due to several factors, including differences in sampling locations, fish lengths and sizes, fish lipid content, or species mobility. In fact, discussions with both NYSDEC and OME regarding sampling locations indicate that the specific sampling locations cannot be determined. This is extremely important given the relative size of the St. Lawrence River [about 2.000 feet wide 250.000 cubic teet per second (cfs)] compared to the area dredged (about 200 feet wide in an embayment). Postdredging sampling locations are well documented, but without pre-dredging location details, one cannot consider the data truly comparable. Regardless, the variability of the data precludes a more detailed evaluation and interpretation of the overall spottail shiner data. As such, the monitoring reports conclude that the significance of the 1997, 1998 and 1999 PCB data, and any apparent trends, will need to be more thoroughly evaluated following the collection of additional data over the next several years.

Sheboygan River - Sheboygan Falls, Wisconsin

Approximately 3.800 in-situ ey of PCB-containing sediments were removed from the Sheboygan River by Tecumseh Products Company (Tecumseh), the only participating potentially responsible party (PRP), from 17 discrete sediment deposits in the Upper River from 1989 through 1991 using a modified "sealed" clamshell mechanical dredge. Dredging was performed within the confines of a silt containment system comprised of an internal geotextile silt screen and external geomembrane silt curtain. In general, a minimum of two dredge passes (and up to four passes in some areas) were performed in each area followed by sampling and analysis. The first dredge material). Following the first pass, the resuspended sediment within the silt containment system was allowed to settle, and a second dredge pass subsequently followed. Additional dredge passes were utilized if post-dredging sampling results exhibited elevated PCB levels (BBLES, 1992: BBL, 1995a, 1998).

Sediment Data:

Pre-removal surficial sediment concentrations ranged from 0.2 to 4.500 ppm (average 640 ppm) in 1987. Post-removal surficial sediment concentrations ranged from 0.45 to 295 ppm (average 39 ppm). Following four dredge passes, one sediment deposit exhibited residual PCB concentrations up to 295 ppm. The EPA and Wisconsin Department of Natural Resources (WDNR) agreed that the sediment had been removed to the extent practicable and directed Tecumseh to cap and armor the deposit to contain the sediment PCB concentrations ranged from 2.6 to 8.2 ppm (average of 5 ppm) with 1.6 to 1,400 ppm (average of 376 ppm) present in subsurface sediment. Following several removal passes, up to 136 ppm remained in a portion of this deposit. Again, the EPA and WDNR directed that that portion of the deposit be capped/armored. Two other deposits also required capping and armoring to contain elevated residual PCB concentrations following dredging. Removed sediments remain in on-site facilities pending final disposal.

Water Data:

Water-column monitoring activities were conducted before, during, and after sediment removal activities by measuring total suspended solids (TSS) and/or turbidity and PCBs. Monitoring data indicated an increase in PCB concentrations in the water column during dredging. As a result, dredging was halted several times during the project due to increased turbidity. PCB water-column concentrations, or visual observations of sediment migration. Specifically, PCBs were detected in one or more fixed downstream sampling stations during 19 of 29 sampling events, with the highest measured concentration of 0.47 ppb detected at a location approximately 500 feet downstream of removal activities. No PCBs were detected at the upstream location during that sampling round. Typical causes of elevated PCB or turbidity levels included water disturbances from boats, breaking ice, barges in motion upstream of the sample locations, damaged silt curtains due to high flows, etc. In addition, PCB concentrations within the silt control system were as high as 8.3 ppb (measured 11 days after dredging activities were completed) (BBL, 1995a).

Fish Data:

The figure at left shows the smallmouth bass data collected during and after removal activities.



0 🗲 A verage

Standard Deviation Note that no pre-removal data are available due to a laboratory problem. There is no apparent downward trend, and therefore no apparent risk reduction, in the Rochester Park vicinity (area where removal activities were concentrated). despite removal of over 95% of the PCB mass from the targeted deposits and 70%overall mass removal from the Upper River. In addition, although a slight downward trend is evident between the Kohler Dams and in the vicinity of Kiwanis Park. after sediment removal. both locations show an increase in 1991. possibly a result of removal activities.

Lake Järnsjön - Sweden

....

Between the Kohler Dams

(just downstream)

Year

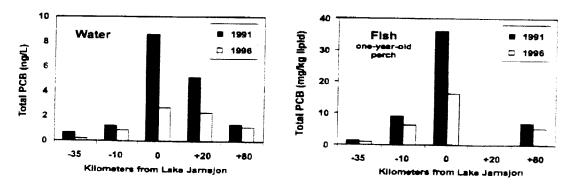
Lake Järnsjön is a 62-acre lake located 72 miles upstream of the mouth of the Eman River in Sweden. In 1993/1994, approximately 196.000 cy of PCB sediments were removed from the lake.

Sediment Data:

Pre-removal PCB concentrations in sediment in 1990 and 1992 ranged from 0.4 to 30.7 ppm (average 8.1 ppm) in the top 1.3 feet and 0.18 to 2.9 ppm (average 1.5 ppm) in the top 0.1 foot (Bremle, Okla, and Larsson, 1998). Sediment remained following dredging with post-removal concentrations ranging from 0.01 to 0.85 ppm (average 0.13 ppm) from the top 0.66 feet (Bremle, Okla and Larsson, 1998).

Water and Fish Data:

Although this project appears to have been successful in reducing surficial sediment PCB concentrations, review of the fish data indicate that PCBs in the lake continue to influence fish concentrations.

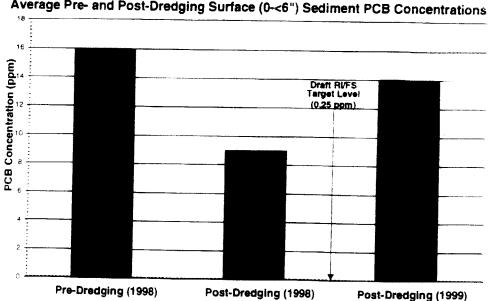


The two graphs shown above depict total lipid-normalized PCB concentrations in fish (oneyear-old perch) and water from the Eman River, comparing 1991 pre-remediation levels with 1996 post-remediation levels. Spatial trends are also apparent and indicate that while PCB concentrations decreased by approximately 50% in Lake Järnsjön, upstream and downstream concentrations were also on the decline likely due to ongoing system-wide natural recovery processes. Finally, it is apparent that even after dredging an estimated 97% of PCB mass from the entire bottom of Lake Järnsjön, lake sediments remain a dominant source of PCBs to fish and the water column (FRG, 1999).

Fox River Deposit N – Kimberly, Wisconsin

Sediment Data:

Approximately 8.200 cy of sediment was removed from a 3-acre area at Deposit N [Note: This volume includes 1.000 cy of sediment from a nearby sediment area (Deposit O)] in the Fox River located near Little Chute and Kimberly. Wisconsin beginning in November 1998 as part of a demonstration project. The project specification for the demonstration project was to remove the majority of the contaminated sediments from the 3-acre area deposit efficiently and in a cost-effective manner, realizing that a thin layer of sediment would be left behind due to the presence of bedrock and the limitations of dredging (Foth & VanDyke, 2000). The sediment volume targeted for removal was approximately 65% of the 11,000 cy present in Deposit N (Foth & VanDyke, 2000). Two rounds of dredging were conducted at Deposit N, the first during November and December 1998 and the second between August and October 1999, since dredging could not be completed in 1998. Subsequent to the removal of approximately 7,200 cy of sediment from Deposit O in October and November 1999. The overall cost of the demonstration project was \$4.3 million, which equates to unit cost of \$525 per cy (Foth & VanDyke, 2000).



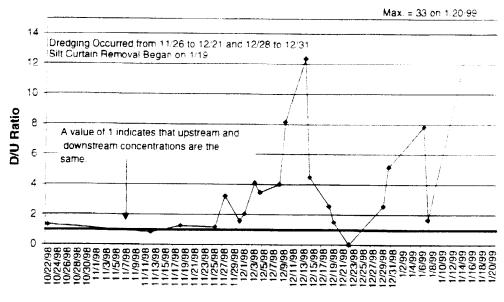
Fox River Deposit N - West Lobe Average Pre- and Post-Dredging Surface (0-<6") Sediment PCB Concentrations

As shown on the above figure, the pre-dredge average surface sediment PCB concentration for Deposit N in 1998. was 16 ppm (BBL. 2000). The 1998 post-dredge average surface PCB concentration was calculated by BBL to be approximately 9 ppm. The 1999 post-dredge average surface PCB concentration is 14 ppm as reported by Foth & Vandyke (2000). Independent calculations by BBL result in a 1999 post-dredge average surface PCB level of 21 ppm.

The pre-dredging average sediment thickness was 2 to 3 feet over fractured bedrock in water depths of approximately 8 feet (Foth & VanDyke, 2000). Shallow bedrock at the site prevented over cutting beneath the sediment and resulted in residual sediment left behind. Post-dredge 1999 probing data collected from the west lobe of Deposit N showed that an average of 5 inches of PCB-containing sediment remained, with as much as 15 inches remaining in one portion of the deposit.

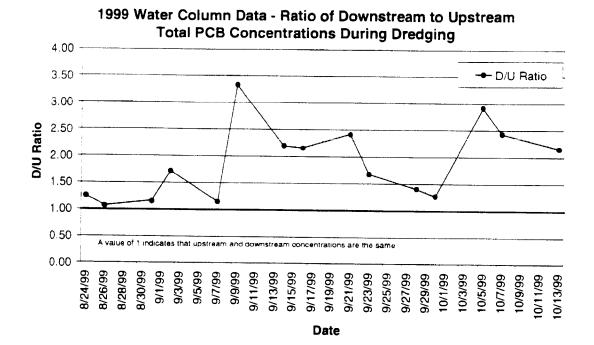
Resuspension Data:

Two rounds of dredging were conducted at Deposit N, the first during November and December 1998 and the second between August and October 1999. In 1998, the dredging area was surrounded by a silt containment system including an 80-mil high density polyethylene (HDPE) flexible plastic barrier and a silt curtain. In addition, two deflection barriers were used to direct water around the local paper mill water intake. No turbidity barrier was used during the 1999 dredging. However, a silt curtain was placed approximately 150 feet or less downstream of the dredge (Foth & VanDyke, 2000). Generally speaking, data from both Deposit N dredging events indicate higher PCB concentrations downstream of the dredging site during dredging, while predredging upstream and downstream PCB concentrations are similar.



1998 Water Column Data - Ratio of Downstream To Upstream Total PCB Concentration

Date



In 1998, the pre-dredging PCB concentrations in upstream and downstream samples were similar, averaging 15 nanograms per liter (ng/L) upstream and 15 ng/L downstream. As indicated in the

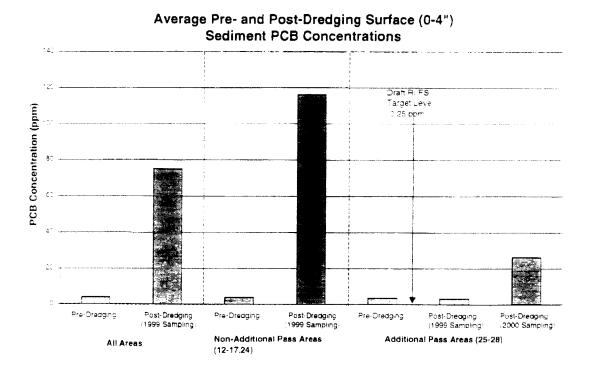
above figures, evaluating the changes in the downstream to upstream PCB concentration (D/U) ratio) indicates that downstream PCB concentrations during dredging exceeded upstream concentrations in both 1998 (by a factor of 1.5 to 12.4) and 1999 (by a factor of 1.1 to 3.3) (BBL, 2000). This trend was not evident in the pre-dredging samples. On average, downstream PCB concentrations were 4.3 times higher than upstream PCB concentrations during 1998 dredging and 1.9 times higher during 1999 dredging (BBL, 2000).

Fox River Sediment Management Unit 56/57 - Green Bay, Wisconsin

Sediment Data:

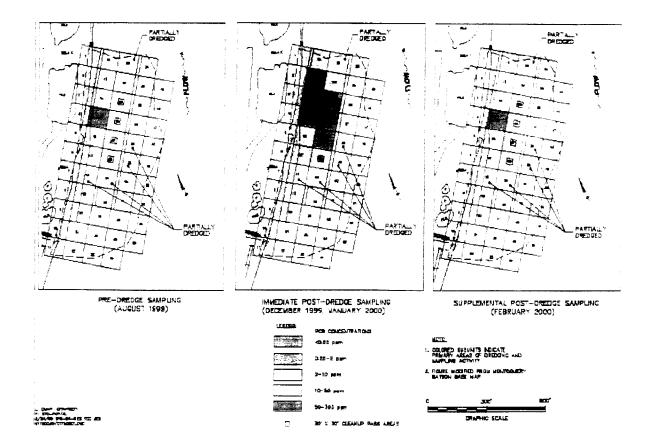
Sediment Management Unit (SMU) 56/57 is a 9-acre area located along the west bank of the Fox River in Green Bay, Wisconsin. Of the 117,000 cy of sediment with PCB concentrations greater than 1 ppm, 80,000 cy were targeted for removal. In August 1999, dredging began and removed approximately 31,500 cy of sediment (mainly from eleven 100-foot by 100-foot subunits) using a hydraulic horizontal auger dredge. The goal of this demonstration project was to understand the implementability. effectiveness and cost of a large-scale sediment removal project. Dredging continued through mid-October 1999, when review of survey information indicated that the dredging process was leaving a very uneven surface on the river bottom. WDNR directed the contractors to stop disturbing new areas and instead redredge areas that had already been disturbed. In December 1999, additional dredging passes were performed on small (30-foot by 30-foot) sections of four subunits designed to remove ridges in the sediment bed left from previous dredging. On average, the additional dredge passes targeted the removal of an additional six inches of sediment.

All of the funds allotted for this demonstration project have been expended with only one-third of the sediment volume removed. The project cost incurred thus far is approximately \$9 million, which equates to a unit cost of approximately \$317 per cy. However, sediment removal is not yet complete in SMU 56/57.



Pre- and post-dredge PCB data were collected by BBL and Montgomery Watson. Pre-dredge surface PCB concentrations collected in the eleven dredged subunits averaged 3.6 ppm and ranged from 1.7 to 5.9 ppm (BBL, 2000). Two rounds of post-dredging sampling were conducted, the initial round in December 1999/January 2000 immediately following dredging and the second round in February 2000. The average surface PCB concentration in the eleven subunits increased to 75 ppm (range: 0.03 to 280 ppm) based on the December 1999/January 2000 sampling event. A subset of seven of the eleven subunits were sampled during the February 2000 events and the resulting average surface PCB concentration was 43 ppm (range: 16 to 110 ppm).

In those four subunits where an additional "cleanup" pass was performed, pre-dredge surface PCB concentrations were 3.5 ppm (range: 2.7 to 4.7 ppm). In December 1999/January 2000 surface PCB levels decreased slightly to an average of 3.2 ppm (range: 0.03 to 10.8 ppm), while the February 2000 sample results indicated an increase in PCB surface concentration to 26 ppm (range: 16 to 34 ppm) in these four subunits (BBL, 2000).

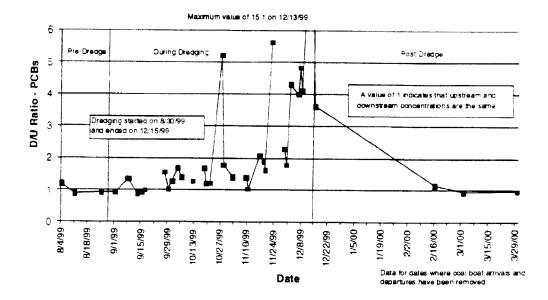


The pre-dredge surface PCB concentration in those seven subunits that did not receive a cleanup pass was 3.7 ppm (range: 1.7 to 5.9 ppm). Results of the December 1999/January 2000 sampling indicate that average surface PCB concentration in these seven subunits to be 116 ppm (range: 32 to 280 ppm). Only three of these seven subunits were sampled in February 2000 and the resulting average surface PCB concentration was 65 ppm (range: 40 to 110 ppm) (BBL, 2000). Surface sediment concentrations pre-, during- and post-dredging are shown in the above figure.

Dredged sediments were dewatered and disposed (as an in-kind service) at a landfill operated by the Fort James Corporation.

Resuspension Data:

The SMU 56/57 dredge area was enclosed by a silt curtain. PCB levels in the water column were monitored pre-, during- and post-dredging. Generally speaking, PCB concentrations were higher downstream of the removal area than upstream during dredging.



Water Column Data - Ratio of Downstream To Upstream Total PCB Concentration

As shown in the adjacent figure, water column PCB data was analyzed through an evaluation of the downstream to upstream PCB concentration (D/U) ratio. Samples collected during coal boat delivery times were removed to eliminate downstream bias, which may be caused by resuspension due to coal boat travel. The pre-dredging upstream and downstream average PCB concentrations were 53 ng/L and 52 ng/L, respectively (resulting in a D/U ratio of approximately 1.0). The overall during-dredging D/U ratio indicates that, on average, PCB concentration were higher in downstream samples by 2.6 times after removing sampling dates that coincided with coal boat arrivals and departures.

Duwamish Waterway - Seattle, Washington

Sediment Data:

A dredging effort was implemented at Slip 1 of the Duwamish Waterway to cleanup sediment from a 255-gallon PCB spill which occurred on September 12. 1974. Pre-removal PCB concentrations at the spill site were detected in excess of 30,000 ppm (Blazevich, 1977). The first phase of remediation was conducted in October 1974 using divers with hand-held dredges to remove approximately 50 cy of sediment (Willmann, 1976). Post-phase I removal concentrations ranged from 1,200 to 1,900 ppm (Blazevich, 1977). Prior to implementation of Phase II dredging activities in 1976. sufficial (top 1 foot) PCB concentrations ranged from non-detect to 42 ppm (average of 4 ppm). Extensive dredging was performed with a PNEUMA pump dredge in an effort to achieve maximum PCB removal near the spill source. After the first dredging pass, sediment PCB concentrations increased to as much as 2,400 ppm. Thus, several passes were employed to achieve maximum removal. According to Willmann (1976), it was originally thought that 4 feet of dredging would be required to sufficiently reduce the concentrations. However, it was found that surface sediment still contained about 200 ppm after 6 feet of material had been removed, so additional dredging to hardpan (a depth of about 10-12 feet) was performed and resulted in residual PCB concentrations of about 10 ppm (Willmann, 1976). Overall, the post-dredge surficial sediment PCB concentrations ranged from 0.2 to 140 ppm (average of $^{-}$ ppm), which were higher than the Phase II pre-removal concentrations of non-detect to 42 ppm (average of 4 ppm).

River Raisin - Monroe, Michigan

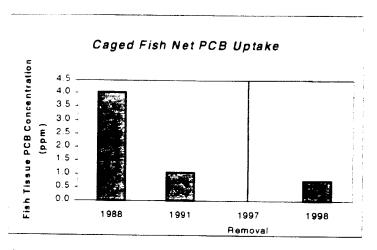
Sediments were removed from an embayment area of the River Raisin adjacent to a former outfall of the Ford Monroe facility. Approximately 27,000 cy of soft sediment were removed from the embayment between April and October 1997 using a mechanical clamshell operation. A silt containment system was also used at the work area perimeter [Metcalf & Eddy (M&E), 1998].

Sediment Data:

Pre-removal surface concentrations ranged from 11 to 28,000 ppm (average of 4,130 ppm) and subsurface concentrations ranged from 0.78 to 29,000 ppm (average of 6,510 ppm) (M&E, 1993). The cleanup goal for this site was removal of PCBs >10 ppm. Despite removal efforts, potential exposure and risk may not have been reduced because, according to M&E (1998). "confirmatory sample collection activities in many dredge-cells were revealing that sediment remained, even though prior dredging to refusal had occurred." Post-removal PCB levels ranged from 0.54 to 20 ppm (arithmetic average of 9.7 ppm), where only four of the 14 data points were usable for the post-dredging calculation. The other seven had immunoassay results >50 ppm and were redredged: however no sediment reportedly remained from which to obtain a final confirmatory samples. Two of the suspected sources of sediment were "a 0-0.5 foot layer of sediment deposited following resuspension during dredging" and "sloughing of sediment outside of the SRA (sediment removal area) into the SRA along the base of the silt curtain" (M&E, 1998). Cells not meeting the 10 ppm cleanup goal in surficial sediments were redredged until PCBs concentrations were less than 10 ppm in the cells.

Fish Data:

As shown on the figure at right. the Michigan Department of Environmental Quality (MDEQ) performed pre-removal caged fish studies at the mouth of the River Raisin in 1988 and 1991 (remediation occurred in 1997). The total PCB concentration was 4.06 ppm in 1988 and 1.07 ppm in 1991 (MDEQ. 1998). ln comparison. the PCB concentration after removal in 1998 was approximately 0.77 ppm. The 1991 concentration was



about 25% of the 1988 concentration (a decrease of about 1 ppm/year), and the 1998 concentration was about 72% of the 1991 concentration (a decrease of about 0.04 ppm/year), thus indicating that natural recovery was taking place prior to removal activities and that removal activities did not have a marked effect in reducing the post-removal caged fish concentrations.

Manistique River and Harbor - Manistique, Michigan

At the Manistique River and Harbor site in Michigan, dredging has been performed in three areas (the North Bay, an area in the River, and the Harbor) to remove PCB sediments. Dredging at the site has been performed using a combination of diver-assisted and hydraulic cutterhead dredging. EPA's goal is to achieve a PCB concentration of 10 ppm at all depths in sediments.

Through the end of 1999, according to the USEPA, a total of less than 100,000 cy of sediment has been dredged and 41.800 tons of dewatered sediments have been shipped to off-site landfills for disposal. The table below summarizes the volumes removed by year.

Year	Volume Removed (cy)	Tons Disposed
1995	10.000 (2)	1.200 (2)
1996	12,500 (2)	2,100 (2)
1997	62,000 ⁽³⁾	12,000 (3)
1998	31,200 (4)	12,600 (4)
1999	25,000 (5)	13,900 (5)
TOTAL	97,000	41.800

Notes:

1. The volumes are based upon USEPA Pollution Reports; volume to date modified by EPA in 1999 to 72,000 cy through 1998.

2. (2) indicates quantities removed from Area B, POLREP #15 and #20

3. (3) indicates quantities removed from Areas C and D, POLREP #40

4. (4) indicates quantities removed from Area D, POLREP #56

5. (5) indicates quantities removed from Areas B and D. POLREP #70

As of November 1999, the cost for the project is over \$35 million. The original budget in 1995 was \$15 million.

Initially. EPA expected the dredging to be completed by the end of 1997. Currently, EPA estimates that dredging will be completed by the end of 2000.

Sediment Data: North Bay (Area B)

Pre-removal sufficial sediment PCB concentrations in the North Bay ranged from non-detect to 62 ppm (average of 8.8 ppm) using data collected in 1995.

The EPA originally dredged the North Bay in 1995 and 1996. These activities were initially performed using diver-assisted dredging to remove sediment along with a layer of wood chips. Subsequent removal was then accomplished using a horizontal auger cutterhead dredge. In September 1996, the EPA declared that dredging operations were completed in the North Bay (Nied, 1996a). Post-dredging sampling of the North Bay by EPA in the fall of 1996 revealed that sediment with PCB concentrations greater than 10 ppm remained. In response, the EPA placed washed gravel in the North Bay in October 1996 to "improve the river bottom in this area as habitat for aquatic species as well as enhance containment of the contaminated residuals which could not be cost effectively recovered from beneath the debris layer during dredging" (Nied, 1996b).

In October 1998. BBL collected five sediment cores in the North Bay to confirm whether EPA had reached the 10 ppm PCB cleanup level. PCB concentrations in surficial (0-3 inches) sediment samples ranged from 1.3 to 1.300 ppm, with two of the five detections being greater than 10 ppm, and an overall arithmetic average of 270 ppm. Some of the subsurface intervals sampled also had PCB concentrations greater than 10 ppm. In April 1999, prior to dredging, EPA collected five cores in the North Bay. PCB concentrations in the surficial samples (0- to 1-foot) ranged from 16 to 116 ppm, and averaged 48 ppm. Based on the results of these sampling efforts. EPA decided to conduct additional dredging in the North Bay, which was conducted in May and June 1999.

After the additional dredging had ceased for the season in 1999, BBL collected nine sediment core samples from the North Bay. In the surficial interval (0-3 inches), PCB concentrations ranged from 0.25 to 15 ppm. One sample had a PCB concentration greater than 10 ppm. Six out of 13 subsurface (deeper than 3 inches) samples had PCB concentrations greater than 10 ppm. with a maximum PCB concentration of 620 ppm.

River Area (Area C)

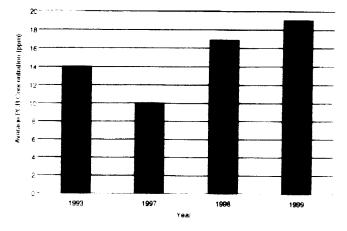
In 1993, an interim geomembrane cap was installed as a temporary measure near an outfall. In 1997, the temporary cap was removed and the sediment was dredged. Sediment PCB concentrations were determined using immunoassay tests to assess whether the clean up goal of 10 ppm was reached. The data document that sediment PCB concentrations remained above 10 ppm. In fact over 20 percent of the samples showed that sediment above 50 ppm was left behind.

Harbor (Area D)

Pre-removal surficial sediment PCB concentrations in the Harbor ranged from non-detect to 340 ppm (average of 14 ppm) using data collected during the Engineering Evaluation/Cost Analysis (EE/CA).

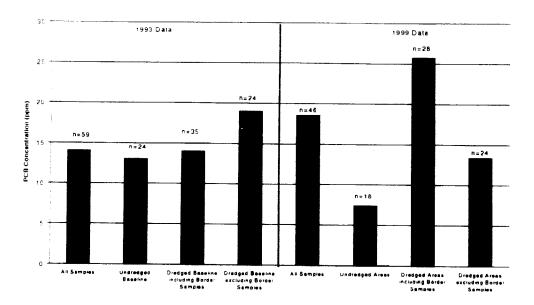
After EPA completed its dredging activities in 1997, 1998, and 1999, BBL collected between 24 and 46 core samples within the harbor. In all years, the samples were distributed throughout the harbor area without bias toward dredged or undredged areas. The average surface sediment PCB data is summarized in the graph below.

Area D -- Average PCB Concentration in Surface Sediments (0-37)



In addition, data from 1993 was compared to data from 1999 to determine whether there was any difference between areas which were dredged and those which were not dredged. The delineation of areas dredged (as provided by EPA) was overlaid with the sampling locations in 1993 and 1999 to categorize locations as either within or outside dredged areas.

Given potential mapping inaccuracies, it is possible that some sample locations may be interpretable either way (hereinafter called border samples). Using best judgement, the border samples would be considered within the dredged areas. However, for completeness, both scenarios have the average surface sediment concentrations plotted below.



Manistique Harbor (Area D) Surface Sediment (0-3*) Average PCB Concentrations

.

,

The figure shows that while the average PCB concentrations in undredged areas in 1999 roughly two-fold lower than in 1993, this was not the case in dredged areas. The apparent decline in undredged areas may be evidence of natural recovery

In addition to sampling by BBL, EPA conducted pre-dredging surveys of the Harbor in 1998 and 1999. In 1998, EPA collected 112 samples in the Harbor, and PCB concentrations ranged from non-detect to 1.250 ppm and averaged 16 ppm. In 1999, EPA collected 124 cores in the Harbor. PCB concentrations in the surficial (0- to 1-foot) sediments ranged from non-detect to 1.096 ppm and averaged 30 ppm. The average concentration both years was greater than 10 ppm and increased from 1998 to 1999, generally consistent with BBL data.

EPA continues to have difficulties achieving the 10 ppm cleanup goal in the Harbor. At the end of the 1999 dredging season, EPA collected sediment samples in the Harbor which showed an average PCB concentration greater than 10 ppm. In the 151 grab samples collected by EPA, PCB concentrations ranged from non-detect to 340 ppm and averaged 20 ppm (compared to 19 ppm average using BBL data).

Water Data:

PCB data are available for surface water samples from the Manistique River and Harbor Site from the early 1980s to 1998. In the early 1980s, Marti and Armstrong (1990) collected five surface water samples from the mouth of the River, and in April-May 1994, EPA collected three surface water samples at the site as part of the Lake Michigan Mass Balance Study. These sample results are presented below:

	Water Co.	iumn Total PCB (Concentrations (pp	Ь)
Sampling Period	Range	Mean	No. of Samples	Reference
Early 1980s	0.007 - 0.043	0.024 ± 0.015	5	Marti and Armstrong.1990
April/May 1994	0.0002 - 0.0021	0.0009	3	EPA; LMMB Study
1995	ND - 0.49	0.10	102	EPA
1996	ND - 3.5	0.62	23	EPA
1997	ND - 0.81	0.26	10	EPA
1998	ND - 0.14	0.081	17	EPA

The average total water column PCB concentrations in 1994 were an order of magnitude lower than the early 1980s data. Considering EPA's surface water PCB data for 1995 through 1998 (during dredging), the mean PCB concentration was 0.19 ppb (range of 0.042 to 3.5 ppb), an order-of-magnitude or more higher than the pre-remediation concentrations. The annual means are as reported in the table above. Of all the years with water column data, the during-dredging periods show the highest mean PCB detections.

Silt containment has been used during dredging of all three areas. In the North Bay, silt containment included plastic sheeting with wooden shoring at the mouth of the Upper Bay and silt barrier (filter fabric). In the River Area, silt containment included silt barrier constructed from surplus wet felt from a nearby paper mill. In the Harbor, a silt barrier was used for containment.

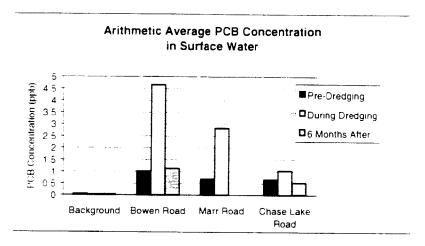
In 1998, BBL performed sediment trap sampling in Manistique Harbor. The results were generally low: however three of the higher detections observed (9.5, 42, and 84 ppm) suggest resuspension of bottom sediments that may have been due to dredging related activity, including dredged sediment transport by barges to and from the work area. Since no pre-dredging data is available, comparisons with preremoval conditions are not possible.

South Branch of the Shiawassee River - Howell, Michigan

In 1982, a backhoe was used to remove PCB-containing sediment from around a factory discharge, and a dragline was used to remove PCB-containing sediments near Bowen Road, 1.2 miles downstream from the plant site. Small pockets of oily sediments also were vacuumed from this stretch. As discussed by Malcolm Pirnie, "although intended to clean up a total of eight miles of the river, the remediation project stopped at the end of 1982 with only 1.5 miles of river remediated. Cost overruns and the presence of contamination extending farther than initially anticipated were identified as reasons for the incomplete removal action" (Malcolm Pirnie, 1995). No post-removal verification sampling was performed to determine if the 10 ppm cleanup goal was achieved. Only visual and olfactory observations were used to determine the extent of dredging [Environmental Research Group (ERG), 1982].

Water Data:

Rice et al. (1984) investigated changes in PCB concentrations in surface water before, during, and after dredging. The results are summarized in the figure below. The two downstream locations show increases in PCB concentrations during dredging: however, the samples collected six months later do not show a significant decrease in PCB concentration when compared to the predredge concen-trations. In fact, it was recognized that "dredging of sediments is likely to cause temporary resuspension of contaminants into the water column which can cause a temporary increase in tissue contaminant concentrations of aquatic biota. Dredging also removed indigenous benthic fauna, which can take years to reestablish" (Malcolm Pirnie, 1995).



Sediment and Fish Data:

The set of graphs presented below show total PCB concentrations in sediment and white sucker fillet samples from the Shiawassee River. Twenty years of data indicate that PCB levels in fish and sediment were undergoing a decline prior to and after the 1982 remediation, which limits the

sufficial sediment samples exhibited PCB concentrations ranging from 8.3 to 280 ppm (antimetic average 81 ppm) (Baird and Associates, 1997).

Fish Data:

The WDNR measured whole-body PCB congener concentrations in caged fathead minnows at three locations before and after the sediment removal operation (Amrhein, 1997). Three cages were placed at each of three stations: a site in Cedar Creek upstream of Ruck Pond called Cedarburg Pond, a site within the downstream end of Ruck Pond, and a site downstream of the Ruck Pond Dam. located just upstream of Columbia Dam.

In July 1994, just before the start of removal, PCBs were measured in caged fathead minnows at the three stations. The average PCB concentrations were 0.12 ppm upstream, 24 ppm at the Ruck Pond station, and 12 ppm at the downstream station (7.1, 1.700, and 630 mg/kg lipid normalized PCB, respectively). The average PCB concentrations measured in caged fish in August and September 1995, about one year after remediation, were 0.09 ppm upstream, 4.2 ppm within the pond, and 11 ppm downstream (2.2, 170, and 360 mg/kg lipid normalized PCB, respectively). These PCB levels in the caged fish collected in Ruck Pond would, at face value appear to have declined 75 to $85\%^{\circ}$ on a wet-weight basis and approximately 90% on a lipid basis after remediation. However, caged fish PCB concentrations at the upstream "background" location also declined 25% wet weight and 70% on a lipid basis one year after remediation, and caged fish concentrations downstream of Ruck Pond declined 10% wet weight and 40% on a lipid basis. The declines upstream of Ruck Pond would indicate that other factors, such as natural recovery processes, or metabolism/feeding differences were occurring.

The other more important issue is that construction activities were taking place in the pond (e.g., stphon installation, work boat traffic, etc.) during the pre-remediation sampling. In fact, all three cages in the pond were displaced from their original locations with one cage unrecovered. This all indicates that the pre-remediation cages in Ruck Pond should not be considered representative of pre-remedial conditions.

Waukegan Harbor – Waukegan, Illinois

Waukegan Harbor is approximately 37 acres in size and is located on Lake Michigan approximately 25 miles north of Chicago. Illinois. Remediation areas in the harbor included boat Ship #3 and the 10-acre Upper Harbor. For the Upper Harbor. EPA concluded that, based on modeling, residual sediment PCB concentrations of between 100 ppm and 10 ppm would result in a negligible PCB influx to Lake Michigan. Based on this, EPA set a 50 ppm PCB cleanup level for the Upper Harbor and calculated that 96% of the PCB mass would be removed from the Upper Harbor if the 50 ppm goal was met (EPA, 1984; 1989).

The original goal of the Record of Decision (ROD) was elimination of PCB flux to Lake Michigan (restoration of the harbor fishery was not a specific objective). Regarding the effectiveness of sediment removal. EPA stated in the ROD's Responsiveness Summary that. "Remedial alternatives based on a sediment cleanup level below 50 ppm raise technical and costeffectiveness concerns. EPA had to consider the technical limitations inherent in the available

Two exposure periods occurred in Ruck Pond. 29 and 37 days. Average PCB levels were greater in the longer exposure, indicating that the fish were not at steady state with respect to their exposure sources. Therefore, pre-and post-remediation comparisons were carried out independently for each exposure period. The range of values given reflects the two comparisons.

The above figure provides average total PCB concentrations in carp collected from the Upper Harbor (with range representing 2 standard errors). While these graphs seem to indicate that PCB levels were lower in 1993 (compared to 1991), they also indicate a general increasing trend since dredging. The lack of adequate pre-remediation data and the fact that fish tissue concentrations have generally been rising since 1994 indicate the presence of other factors that limit the ability to differentiate the effects of various remedial activities (removal and/or containment) in the harbor. In addition, such a significant drop in PCBs from 1991 is inconsistent with expected trends in tissue PCB levels due to rate of natural depuration of PCBs by fish.

New Bedford Harbor - New Bedford, Massachusetts

In 1976, the EPA detected high concentrations of PCBs in marine sediments over a widespread area of New Bedford Harbor (i.e., PCB concentrations up to 250,000 ppm were reported in 1982). From May 1988 to February 1989, the United States Army Corps of Engineers (USACE) performed a full-scale dredging pilot study at the site to assess the performance of dredge equipment, the suitability for the removal of contaminated sediments, and the recommended procedure for operation (USACE, 1990). Three hydraulic dredges were evaluated: hydraulic cutterhead, horizontal auger (mudcat), and matchbox. The study used two small shallow (water depth less than 5 feet) dredging areas, and approximately 10,000 cy of sediments were removed (USACE, 1990).

Sediment Data:

,

Prior to removal, both test areas contained higher concentrations in the surface (top 6-inch) sediments (i.e., average of 226 ppm in Area 1 and 385 ppm in Area 2) compared to subsurface concentrations, which were one to three orders of magnitude lower. Post-removal average residual sediment (top 3-inches) concentrations for each of the dredges tested were as follows:

- cutterhead (Area 1): 80 ppm;
- horizontal auger (Area 1): 66.4 ppm;
- cutterhead (Area 2): 8.6 ppm; and
- matchbox (Area 2): 5.4 ppm.

Note that a theoretical versus actual residual PCB concentration evaluation also was performed, which showed that actual post-removal concentrations were much higher than those theoretically predicted.

Following performance of the Pilot Study, the remediation for the New Bedford site was split into two operable units. EPA issued a ROD for the first operable unit (hot-spot areas, those areas with greater than 4,000 ppm PCBs) in April 1990. The 1990 ROD called for dredging of approximately 10,000 cy of sediment with PCB concentrations greater than 4,000 ppm, dewatering (with effluent treatment), incineration of dewatered sediment, and stabilization of the incineration remains (EPA, 1990a). The dredging portion of this phase was initiated in April 1994 and was completed in September 1995. Over the 1994-1995 construction period, a total of about 14,000 cy were dredged and placed in a confined disposal facility (CDF) nearby, pending determination of final treatment and/or disposal. Pre-dredging surficial sediment samples (upper 2 feet) had PCB concentrations ranging from 4,000 to 200,000 ppm, with an arithmetic average of 25,000 ppm (EPA, 1999a). Initial post-dredging sampling showed up to 3,600 ppm PCBs remained after dredging (personal communication with P. L'Hreaux of USACE, 1996). After the completion of the project, it was estimated by Ebasco Services and the EPA, that only about 45% of the PCBs in the Harbor had been removed by dredging (EPA, 1997).

REFERENCES

- J. Amrhein. 1997. Memorandum: Cedar Creek Cage Fish Study. September 22, 1997.
- Baird and Associates. 1997. Final Report. Milwaukee River PCB Mass Balance Project. Prepared for WDNR. September 4, 1997.
- BBL. 1994. Engineering Evaluation/Cost Analysis. Manistique River and Harbor Site. April 1994.
- BBL. 1995a. Alternative Specific Remedial Investigation Report Sheboygan River and Harbor. October 1995.
- BBL. 1995b. Non-Time-Critical Removal Action Documentation Report Grasse River Study Area, Massena, New York, December 1995.
- BBL. 1998. Feasibility Study for the Sheboygan River and Harbor Site, April 1998.
- BBL. 2000. Effectiveness of Proposed Options for Additional Work at SMU 56/57: Lower Fox River. Green Bay, Wisconsin, March 2000.
- BBLES. 1992, Removal Action Construction Documentation Report for the Sheboygan River and Harbor Site. March 1992.
- BBLES. 1996a. St. Lawrence River Sediment Removal Action Completion Report. June 1996.
- Blazevich, J.N., A.R. Gahler, G.J. Vasconcelos, R.H. Rieck, and S.V.W. Pope, 1977, Monitoring of Trace Constituents During PCB Recovery Dredging Operations, Duwamish Waterway, EPA/9109/9-77-039, August 1977.
- Bremle, G., L. Okla, and P. Larson, 1998 "PCB in Water and Sediment of a Lake after Remediation of Contaminated Sediment, *Ambio*, Vol. 27, No. 5, p. 398-403.
- Canonie Environmental. Inc. 1996. Construction Completion Report: Waukegan Harbor Remedial Action: Waukegan Illinois (July 3, 1996).
- Environmental Protection Agency (EPA), 1984. Superfund Record of Decision: Outboard Marine Corporation Site.
- EPA. 1989. Record of Decision Amendment Outboard Marine, IL, March 30, 1990.
- EPA, 1990a, Record of Decision New Bedford Harbor Superfund Site Hot Spot. April 6, 1990.
- EPA. 1990b. Record of Decision General Motors Powertrain. Massena, New York Superfund Site, December 1990.
- EPA. 1997. Record on the Effects of the Hot Spot Dredging Operations New Bedford Harbor Superfund Site, October 1997.
- EPA. 1999a. Amended Record of Decision New Bedford Harbor Superfund Site Hot Spot, April 1999.

Page 25

- United States AFMX Comps of Engineers (USAGEF, 1990, New Bearland Heather Soupern Past Study - Evaluation of Dreading and Dreadged Material Dispassal May 198
- William P.C. 19976. PEB Transformer Spill Searche. Washington." Journal of Maailous Materials. Vol. 1, p. 361=372.

Appendix C

Effectiveness of Sediment Removal: An Evaluation of EPA Region 5 Claims Regarding Twelve Contaminated Sediment Removal Projects

EFFECTIVENESS OF SEDIMENT REMOVAL:

An Evaluation of EPA Region 5 Claims Regarding Twelve Contaminated Sediment Removal Projects

Submitted to the:

National Academy of Sciences Committee on the Remediation of PCB-Contaminated Sediments

Submitted by:

The Fox River Group as a supplement to the presentation by: J. Paul Doody, P.E. Blasland, Bouck & Lee, Inc.

> September 27, 1999 Green Bay, Wisconsin

TABLE OF CONTENTS

SECTION 1 - INTRODUCTION
SECTION 2 – EVALUATION OF EPA REGION 5 CASE STUDY PROJECTS 4
2.1 – Shiawassee River, Michigan4
2.2 – Lake Jarnsjon, Sweden
2.3 – Waukegan Harbor, Illinois9
2.4 – St. Lawrence River/GM Massena, New York15
2.5 – Ruck Pond, Wisconsin
2.6 – Summary of Case Study Evaluation
SECTION 3 – EVALUATION OF OTHER EPA REGION 5 CLAIMS
3.1 – EPA Claim Regarding Mass Removal as a Measure of Dredging Success .22
3.2 – EPA Claim Regarding the Short-Term Impacts of Dredging
3.3 – EPA Claim Regarding Dredging Unit Costs and Economies of Scale28
SECTION 4 - SUMMARY OF OVERALL EVALUATION
REFERENCES

SECTION 1 – INTRODUCTION

Representatives from Region 5 of the U.S. Environmental Protection Agency (EPA) have published articles and made a series of public presentations promoting the "success" of 12 contaminated sediment removal projects.¹ A close examination of the conclusions drawn by EPA Region 5 raises serious concerns about both the accuracy of the claims and the absence of adequate supporting data to substantiate the claims. For example, in one case broad conclusions are drawn from a single pre-dredging data point: in other cases conclusions are made without regard to sampling location, time, age of fish, length of exposure, or a variety of other parameters; and in still other cases conclusions are advanced by choosing some data points and not others. Despite these weaknesses, EPA presents its findings as conclusive without properly qualifying those conclusions based on known uncertainties and limitations of the underlying data.

EPA cites the 12 projects listed in Table 1 as proof that sediment removal is effective in all cases. If anything, however, these projects prove that remedies can be evaluated only on a site-specific basis. For example, can the Shiawassee River project (removal of just 1.805 cubic yards over 15 years ago) or Ruck Pond (a dry excavation while Cedar Creek was diverted through pipes) really be cited as relevant precedents for selecting appropriate remedies for large and complex river systems? Does mass removal make sense as a general rule when each of the projects cited by EPA demonstrates that contaminants are always left behind to one degree or another after dredging? The standard after all is risk reduction – not mass removal – as reflected in CERCLA, 42 U.S.C. 9605(a)(8)(A), and EPA guidance documents. EPA's Contaminated Sediment Management Strategy (EPA, 1998) requires that EPA "consider a range of risk management alternatives" to reduce risk, including source control, natural attenuation, containment, and removal alternatives.

Focusing on risk reduction, as opposed to mass removal, may make decisions more challenging and complex, but an appropriate understanding of the factors driving risk in aquatic systems (e.g., the availability of contaminants in the biologically active zone of surface sediments) is necessary to improve the health of our lakes, rivers, and harbors. Dredging may very well have its place in certain circumstances, but from a national policy perspective, the focus has to be on the proper management of sediment to reduce risk. These decisions will have to be made on a case-by-case basis reflecting the unique characteristics of each affected water body and the unique physical conditions influencing current and future exposure potential within each system.

¹ For example, EPA's presentations have included "USEPA Sediment Cleanups: Results and Costs of Dredging Projects," given during a televised public information forum called "The ABCs of PCBs" (hosted by the Appleton, Wisconsin chapter of the League of Women Voters), and a June 7, 1999 presentation to the National Academy of Sciences Committee on the Remediation of PCB-Contaminated Sediments. Portions of the presentation materials and related information have been published by EPA Region 5 staff in an article titled "Long-Term Benefits of Environmental Dredging Outweigh Short-Term Impacts," written by James J. Hahnenberg and appearing in *Engineering News Record* (Hahnenberg, 1999).

Table 1 - Sediment Removal Project	cts Evaluated by EPA Region 5
Project Name/Location	Sediment Removed (cubic yards)
Dredging Projects	
Black River. OH ¹	60.000
Lake Jarnsjon, Sweden	196.000
Manistique River/Harbor, MI ²	72.000
River Raisin (Ford Outfall), MI	28.500
St. Lawrence River (GM Massena), NY	13.300
Sheboygan River. WI	3.800
Shiawassee River, MI	1.805
Waukegan Harbor, IL	38.300
Dry Excavation Projects	
Bryant Mill Pond. MI	165.000
Ottawa River Tributary, OH	8.000
Ruck Pond, WI	7.730
Willow Run Creek, MI	450,000
¹ Contaminant of concern is PAHs, not PCBs. ² In progress: value is total volume removed through	the end of the 1998 construction season.
as reported by EPA.	

Although there is limited monitoring data for the 12 projects cited by EPA, scientists and engineers from Applied Environmental Management, Inc. (AEM), Blasland, Bouck & Lee, Inc. (BBL), and others undertook an evaluation to: 1) identify and reconstruct how EPA may have reached its findings (primarily the claims of

several-fold reductions in fish tissue concentrations as a result of sediment removal) and 2) provide a critical review of EPA's claims using all data available in our files and the "Major Contaminated Sediment Sites Database" (AEM, 1999) for the highlighted projects. As noted in Table 1, eight of the 12 projects involved dredging technology, and four relied upon dry excavation techniques. Eleven of the 12 projects targeted polychlorinated biphenyls (PCBs) for remediation, and one targeted polycyclic aromatic hydrocarbons (PAHs).

Section 2 of this paper focuses on EPA's use of fish tissue data as the basis for reaching conclusions regarding the effectiveness of sediment removal, and provides a detailed review of the five case study projects EPA discussed during its June 1999 presentation to the National Academy of Sciences (NAS) Committee on the Remediation of

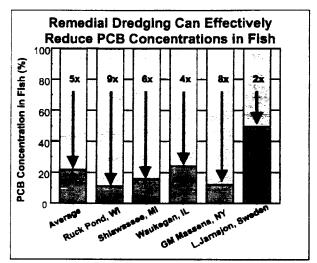


Figure 1 - This is a reproduction of the summary graphic presented by EPA Region 5 during a June 1999 presentation to the NAS Committee on the Remediation of PCB-Contaminated Sediments. The five projects cited formed the basis for EPA's claim that sediment removal resulted in an average 5-fold decrease in fish PCB concentrations.

PCB-Contaminated Sediments (EPA's summary figure is reproduced for reference as Figure 1). In response to that presentation, J. Paul Doody, P.E., a principal engineer at BBL, presented a summary of our evaluation of the five case studies to the NAS committee during its meeting in Green Bay, Wisconsin on September 27, 1999. The five case study projects are the Shiawassee River in Michigan, Lake Jamsjon in Sweden. Waukegan Harbor in Illinois, the St. Lawrence River in New York, and Ruck Pond in Wisconsin.

Section 3 presents our review of three other broad conclusions made by EPA Region 5 regarding the effectiveness of sediment removal: 1) contaminant mass removal is the primary measure of remedial success. 2) short-term adverse impacts of dredging are minor, and 3) unit costs tend to decrease with increasing scale of sediment removal.

Section 4 presents an overall summary of this paper and our findings.

,

SECTION 2 - EVALUATION OF EPA REGION 5 CASE STUDY PROJECTS

EPA Region 5's claims of reductions in contaminant concentrations in fish tissue are based on three hydraulic dredging projects (Lake Jamsjon, Waukegan Harbor, and St. Lawrence River/GM Massena), one mechanical dredging (i.e., wet excavation) project (Shiawassee River), and one mechanical "dry" excavation project after the overlying water column was drained (Ruck Pond). A careful evaluation of the facts for these five case studies provides findings substantially different from those of EPA. This section presents our review of how EPA Region 5 may have reached its conclusions and offers alternative findings and supporting rationale that are apparent from the five projects. We reached three primary conclusions as a result of our evaluation:

- EPA has not demonstrated that the sediment removal actions at the cited projects reduced PCB exposure and risk.
- Reduction of PCB concentrations in fish is a meaningful measure of risk reduction, but the uncertainty associated with limited data availability, data quality concerns, and EPA's selective use of data do not support EPA's conclusions regarding the effects of sediment removal on fish at these sites.
- EPA's analysis does not differentiate the effectiveness of sediment removal from that of several other factors such as source control, containment, capping, or natural attenuation.

Our basis for reaching these conclusions is discussed below within the context of the five case studies highlighted by EPA Region 5.

2.1 - Shiawassee River, Michigan

This Superfund site includes the former Cast Forge Steel Company aluminum die-cast facility and 8 miles of the South Branch Shiawassee River in Howell, Michigan. The South Branch is 15 to 30 feet wide, with a depth of several feet and a floodplain ranging from approximately 100 to 300 feet wide. The river features numerous bars and mud flats, as well as moderate scour areas. Considerable blockage occurs as a result of deadfalls and beaver activities. The waterway is a small river with nominal flow of approximately 15 cubic feet per second (cfs) and spring floods reaching 75 cfs.

The Shiawassee River received discharges of PCBs in hydraulic fluid and wastewater until the 1970s. A Consent Judgment in 1981 led to a removal action in



The Shiawassee River, looking upstream from Bowen Road, which is approximately 1.2 miles downstream of the Cast Forge Plant – the reach that was remediated in 1982.

the river with a cleanup goal of 10 parts per million (ppm) PCBs. In 1982, a backhoe was used to remove PCB-containing material from around the discharge area at the plant site and a dragline was used to remove contaminated sediments from an area in the river near Bowen Road, which is about 1.2 miles downstream of the Cast Forge facility. In addition, small pockets of stream sediments exhibiting an oily appearance were vacuumed from this 1.2-mile reach of the river (ERG, 1982). The remedial action resulted in removal of 1.805 cubic yards of sediments, but no sediment samples were collected to verify achievement of the cleanup goal. Removal was stopped at the end of 1982 due to exhaustion of funds and the presence of PCB contamination extending farther downstream than anticipated.

To assess the effectiveness of the cleanup. University of Michigan researchers measured PCB concentration changes in fish and surface water and evaluated the potential for bioaccumulation of PCBs in the river ecosystem (Rice and White, 1987). Caged fish and clam studies were performed in the river before, during, and after remediation. At all locations downstream from the plant site and in the area of removal, the study indicated an increase in the bioavailability of PCBs following remediation. At the Bowen Road sampling location, for example, the concentration of PCBs (dry weight) in caged fathead minnows increased from 64.5 milligrams per kilogram (mg/kg) to 88 mg/kg after remediation. This increase in concentration was cited as a short-term impact in EPA presentations, but the increase points to the likelihood that the residual PCBs remaining at the sediment surface after dredging increased exposure.

EPA's presentation of its evaluation is limited to just one chart comparing 1981 pre-remediation fish data with 1994 post-remediation data. This approach omits important information such as species and age of fish, type of analysis (fillet or whole body), location in the river, whether the reported concentrations were discrete values or averages, and fish tissue data from years other than 1981 and 1994.² EPA Region 5 relies on limited fish data collected 13 years apart, which ignores other available data, and attempts to use these selective data to illustrate a long-term 6-fold reduction in fish tissue concentrations resulting from the 1982 removal project. EPA's approach is misleading and greatly oversimplifies the rigorous approach that this kind of data analysis requires.

To provide a more careful evaluation and to fill in the missing information, we consulted two documents prepared for the Michigan Department of Natural Resources (MDNR): a remedial investigation (RI) report for the South Branch (Warzyn, 1992) and a report to develop sediment quality objectives for PCBs (Malcolm Pirnie, 1995). These documents provide a great deal of additional data on sediment and fish tissue PCB concentrations over a period of years. Table 2 provides a summary of that data. Note that the fish tissue data are for white sucker, which was the only species of fish sampled during each sampling event between 1977 and 1994.

² In fact, this type of important qualifying information was typically missing from the charts presented by EPA Region 5 for each of the five case studies cited as demonstrating reductions in fish tissue concentrations.

		n Road (stream of plant)		Road (stream of plant)
Year	Sediment (mg/kg dry wt.)	Fish (mg/kg wet wt.)	Sediment (mg/kg dry wt.)	Fish (mg/kg wet wt.)
1974	530		97	
1977	18.6	76	44	47
1980	40 ¹		9.91	
1981	751	19	14	6.7
1982	Remediation performed			
1984		4.2		······································
1 98 7	5.71		3.3	5
1994	0.72	2.56	0.59	1.7

Data source: Malcolm Pirnie (1995) Tables 2-1 and 2-2.

The data reveal that at Marr Road, which is 3.4 miles downstream from the plant and about 2 miles downstream of Bowen Road. PCB concentrations in white sucker samples averaged 47 mg/kg in 1977, but declined to 6.7 mg/kg in 1981 *before remediation took place*. In 1987, five years after sediment removal, remediation did not appear to have had much effect in reducing white sucker PCB concentrations beyond rates already under way from other causes – average concentrations decreased from 6.7 mg/kg in 1981 to 5 mg/kg in 1987 (declines continued through 1994 as well). Similar trends are seen in sediment concentrations at both locations. The RI report (Warzyn, 1992) attributes the reductions in white sucker PCB concentration primarily to natural attenuation, although it is important to note that source control measures implemented at the plant in the late 1970s and early 1980s likely contributed to the observed declines.

Between the plant and Bowen Road, the 1.2-mile reach where remediation took place, dredging may have had some impact on reducing white sucker PCB concentrations. The data for the Bowen Road sampling station show that natural recovery processes were reducing PCB concentrations substantially prior to 1982. However, it is possible, but far from certain as EPA would have one believe, that dredging contributed to the reductions in sediment and fish tissue PCB concentrations seen after 1981 at either the Bowen Road or Marr Road locations.

The uncertainty regarding whether any reductions in fish tissue concentrations occurred due to sediment removal is best illustrated by the trends evident on Figure 2. The graphs for both Marr Road and Bowen Road depict trends that are approximated by straight lines (note log scale), and there is no pronounced acceleration

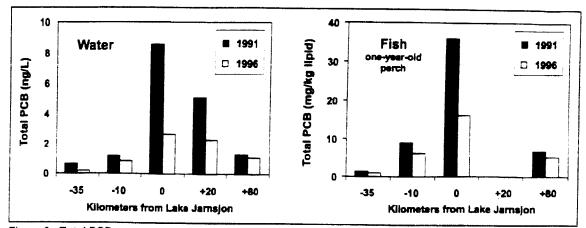
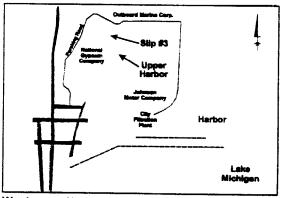


Figure 3 - Total PCB concentrations in fish (one-year-old perch) and water from the Eman River, comparing 1991 pre-remediation levels with 1996 post-remediation levels. Spatial trends are also apparent and indicate that while PCB concentrations decreased by approximately 50% in Lake Jarnsjon, upstream and downstream concentrations were also on the decline likely due to ongoing system-wide natural recovery processes. Finally, it is apparent that even after dredging the entire bottom of Lake Jarnsjon, lake sediments remained a dominant source of PCBs to fish and the water column.

Despite large-scale dredging, PCB levels in fish and surface water after remediation remained greatest in the lake as compared to both upstream and downstream locations. This means that the sediments of the lake remained an important source of PCBs to fish despite dredging an estimated 97% of PCB mass from the entire lake bottom. Taken together, these data indicate that the decline measured at Lake Jarnsjon, and the Eman river as a whole, is at least partly due to system-wide natural recovery processes operating both before and after remediation (Bremle and Larsson, 1998). These observations limit the ability to differentiate the effects that dredging may have had versus the apparent natural recovery processes operating within the system, and call into question the basis of EPA Region 5 claims about the project.

2.3 – Waukegan Harbor, Illinois

Waukegan Harbor is approximately 37 acres in size and is located on Lake Michigan approximately 25 miles north of Chicago. Illinois. Areas targeted for remediation in the harbor included boat Slip #3 and the 10-acre Upper Harbor (see map). For the Upper Harbor. EPA concluded that, based on modeling, residual sediment PCB concentrations of between 100 ppm and 10 ppm would result in a negligible PCB influx to Lake Michigan. Based on this. EPA set a 50 ppm PCB cleanup level for the Upper Harbor and calculated that



Waukegan Harbor is located on Lake Michigan north of Chicago, Illinois. In 1991 and 1992, the Upper Harbor and Slip #3 were remediated.

96% of the PCB mass would be removed from the Upper Harbor if the 50 ppm goal was met (EPA, 1984, 1989).

The original goal of the Record of Decision (ROD) was elimination of PCB flux to Lake Michigan (restoration of the harbor fishery was not a specific objective). Regarding the effectiveness of sediment removal. EPA stated in the ROD's Responsiveness Summary that. "Remedial alternatives based on a sediment cleanup level below 50 ppm raise technical and cost-effectiveness concerns. EPA had to consider the technical limitations inherent in the available dredging technology. Any dredging technique would involve some resuspension of sediment into the water column, and resettling back into the sediment. It may be difficult to assure that lower sediment levels could be achieved given the technological limitations...As further explained, implementation of the proposed remedy essentially eliminates PCB influx to the Lake from the site."

In late 1991 and early 1992, a total of 6.300 cubic yards of sediment with PCB concentrations greater than 500 ppm were hydraulically dredged from Slip #3, and 32,000 cubic yards were hydraulically dredged from the Upper Harbor. Slip #3 was abandoned and prepared as a permanent containment cell. The 6,300 cubic yards were treated by thermal desorption to remove PCBs and then placed in the cell. The 32,000 cubic yards from the Upper Harbor were pumped from the dredge directly to the cell, and then the cell was capped. The dredging of sediments (primarily organic silts) in 10 acres of the Upper Harbor was completed to a designated depth and to a designated sediment layer such as clay till or sand. Characterization data had shown the underlying clay till and sand layers were only slightly contaminated with PCBs. Sampling was performed during dredging to determine sediment consistency (i.e., to determine if the clay or sand layer had been reached), but not to measure residual PCB concentrations (Canonie Environmental, 1996).

No formal post-removal monitoring program was implemented following completion of the dredging, but in April 1996 (over four years after dredging was completed) Illinois EPA reported the results of "...Harbor sediment samples collected to document the effectiveness of dredging." Thirty surface sediment samples (3-inch depth) were collected from 29 locations. Eleven of the samples were archived in a freezer and unanalyzed, and two sample bottles were broken in transit. Results for the other 17 samples (one duplicate) showed PCB concentrations ranging from 3 mg/kg to 9 mg/kg.⁴ Six of the 17 samples were from within the 10 acres of harbor that were dredged and had PCB concentrations of 5 mg/kg to 8 mg/kg. However, these 1996 sediment data are of limited value because no information is presented on physical characteristics of the

,

⁴ The 17 samples were also analyzed for other parameters. The report (Lesnak, 1997) states that all sediment samples contained arsenic (11 to 120 mg/kg), copper (46 to 228 mg/kg), and lead (45 to 188 mg/kg) at levels that classify them as "heavily polluted" based on the guidelines for pollution classification of Great Lakes harbor sediments. Metals, however, were not a consideration in the 1984 ROD or the 1989 ROD Amendment.

in the reduction of fish tissue concentrations related to the remediation event in 1982. The data could just as well be used to support claims of approximately 6-fold reductions at Marr Road and 4-fold declines at Bowen

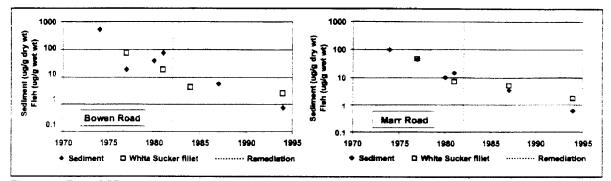


Figure 2 - Total PCB concentrations in white sucker fillet and sediment samples from the Shiawassee River. Twenty years of data indicate that PCB levels in fish and sediment were undergoing a decline prior to and after the 1982 remediation, which limits the ability to differentiate the effects of remediation versus other processes such as natural attenuation or source control. Note that data are plotted on a log scale.

Road between 1977 and 1981 due to natural attenuation.³

EPA Region 5 is overreaching when it states that the data show a 6-fold decline in fish tissue concentrations due to sediment removal, and EPA apparently compared just two data points, 1981 and 1994, to support its claim. When the entire data set is considered, as we have done here, the data do not support the conclusion that sediment removal at the Shiawassee River – *any more than natural attenuation* – was responsible for reductions in fish tissue concentrations. Moreover, the data provide no basis for any claim regarding the *extent* to which reductions in fish tissue concentrations are attributable to sediment removal.

2.2 - Lake Jarnsjon, Sweden

Lake Jamsjon is a 62-acre lake located 72 miles upstream of the mouth of the Eman River in Sweden. PCBs were discharged to the lake from a paper mill that had used recycled paper as raw material. In 1991, 12 core samples from the top 40 cm of lake sediment had PCB concentrations ranging from 0.4 mg/kg to 30.7 mg/kg. Sediment, biota, and water column measurements in the late 1980s and early 1990s indicated elevated PCB levels in fish and an average annual loss of 12 to 15 pounds of PCBs from the lake to the downstream river.

³ A similar conclusion was drawn by MDNR's consultant, Warzyn (1992), who stated that "the 1982 remediation in the reach of the River upstream of Marr Road did not substantially affect the PCB concentration of the edible portion of white suckers." "It appears that the remediation had an effect on PCB concentrations in white suckers near Bowen Road. It was also apparent that the natural spreading of PCBs by sediment transport between 1974 and 1981 substantially decreased the concentration of PCBs in fish from both locations (Marr and Bowen Roads). Without remediation, PCB concentrations were slowly dropping over time in fish at Bowen Road."



Lake Jarnsjon in Sweden during dredging of the enclosed eastern part of the lake. 196,000 cubic yards of sediment were removed in 1993 and 1994. Photo: T. Svahn.

In response to these findings, the entire lake bottom was dredged in 1993-94 to remove PCBs to a target concentration of 0.5 ppm or less (196,000 cubic yards of sediment were removed). Removal depths ranged from 40 cm (1.3 feet) to 160 cm (5.25 feet) Sediment was disposed of in a nearby dedicated landfill. Based on pre- and post-remediation sediment samples, an estimated 97% of the PCBs were removed. Sixty-two post-dredging surface sediment samples collected from across

the lake exhibited PCB concentrations ranging from 0.01 mg/kg to 2.4 mg/kg (most were five-part composites collected from depths of 0 to 20 cm).

Table 3 and Figure 3 present summaries of PCB data for several locations on the Eman River, including Lake Jamsjon. Two years after remediation ended in 1994, average PCB concentrations in Lake Jamsjon surface water had decreased to 2.7 nanograms per liter (ng/L) in 1996 from 8.6 ng/L in 1991. Similarly, average PCB concentrations in year-old perch from the lake, fish that would have hatched in the summer after remediation, declined from 36 mg/kg lipid in 1991 to 16 mg/kg lipid in 1996, which is apparently the 2-fold reduction claimed by EPA Region 5. However, measurements taken downstream and at upstream reference stations showed that PCB levels in water and fish were already declining throughout the 1990s.

Approx.	One-Year	-Old Perch (m	g/kg lipid)	Sur	face Water (ng	g/L)
River Kilometer	Station	1991	1996	Station	1991	1996
-35	1	1.4	0.9	2	0.7	0.2
-10	3	9.1	6.1	4	1.2	0.9
0 (Lake Jamsjon)	5	36	16	5	8.6	2.7
+20		**		6	5.1	2.3
+80	7	6.7	5.2	8	1.3	1.1

samples, and no attempt was made by EPA to compare these results with historical results from the same sample stations. The Illinois EPA assessment report does not attempt to draw conclusions as to the meaning of these results or the success or failure of the remedial dredging, nor does it define any follow-up sampling or other actions (Lesnak, 1997).

EPA and Illinois EPA generated a great deal of publicity regarding the declines in Waukegan Harbor fish tissue PCB concentrations and subsequent easing of the fish consumption advisory, attributing these results to the beneficial effects of harbor dredging. However, the basis for such broad claims is unclear. For example, pre-remediation fish data from Waukegan Harbor are extremely limited. One carp composite sample consisting of two fish and one alewife composite sample consisting of five fish were collected and analyzed in 1991 by the EPA. EPA has indicated that the 1991 alewife data (as well as additional carp data from 1983) should not be used to assess temporal trends because of technical problems associated with the data. Consistent with this, EPA Region 5 did not use the alewife data to assess temporal patterns, but did rely on the single carp sample. Post-remediation data include several fish collected in the Upper Harbor (Station QZ001) and in Lake Michigan in the vicinity of Waukegan Harbor (Station QZB02) between 1992 and 1998. We evaluated the data collected through 1998 to explore temporal trends after remediation. Based upon uncertainty associated with the 1991 alewife value, only the carp data were used for analysis of temporal trends.

As shown in Figure 4, total PCB levels in carp declined from 136 mg/kg lipid in 1991 (based on the single carp

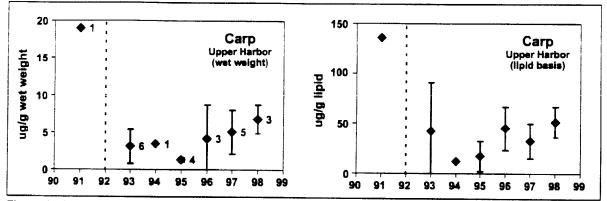


Figure 4 - Average total PCB concentrations in carp collected from the Upper Harbor of Waukegan Harbor. A single carp sample in 1991 apparently forms the basis for EPA characterization of the effects of dredging on fish PCB levels in the Upper Harbor. While these graphs indicate that PCB levels were lower in 1993, the lack of adequate pre-remediation data and the fact that fish tissue concentrations have generally been rising since 1994 indicate the presence of other factors that limit the ability to differentiate the effects of various remedial activities in the harbor. Note that data markers indicate mean values with error bars indicating +/- two standard errors. Numbers next to the mean indicate number of samples.

sample) to an average of 36 mg/kg lipid for the period from 1993 to 1998. Note that the post-dredging data included one value greater than the 1991 value (156 mg/kg lipid, collected in August 1993). The wet-weight-

based fillet concentrations showed a similar pattern, namely, an apparent decline from 19 mg/kg to an average of 3.9 mg/kg. These declines apparently form the basis of EPA's claim about a 4-fold decrease in fish tissue concentrations. However, there are several features of these data that raise questions as to EPA Region 5's conclusion that dredging caused these decreases in Waukegan Harbor fish PCB concentrations, including:

- The actual extent of the decline in fish PCB levels is not clear because only one PCB measurement was
 obtained to establish 1991 pre-dredging levels in carp, and this single value was within the range of
 the concentrations measured after dredging.
- Isolation of Slip #3 by containment likely contributed significantly to decreased exposure, and therefore decreased fish tissue PCB concentrations. The observed impacts on fish concentrations were undoubtedly influenced by the isolation of Slip #3, the most contaminated part of the harbor, as a containment cell. For example, based on the average sediment PCB concentrations measured in Slip #3 and the other areas of the harbor in 1977-78 and 1985-86, containment and isolation of the slip alone equates to a 65% to 75% reduction in the area-weighted average sediment PCB concentrations in the harbor. It is therefore difficult to distinguish between the relative contributions of Slip #3 containment and Upper Harbor dredging, or other factors, in judging the overall declines in fish data.
- The observed decline is inconsistent with the dynamics of the bioaccumulation process. The decline in wet-weight PCB concentration claimed between 1991 and 1993 implies a PCB half-life of approximately nine months within the carp body. We developed a basic bioaccumulation model for carp with weight and lipid fraction similar to those samples in the harbor (approximately 5 kg with a lipid fraction of 13%).⁵ This model is considered realistic in that it computes a biota/sediment

(continued...)

⁵ Bioaccumulation models provide a means by which the bioenergetic and toxicokinetic mechanisms controlling PCB uptake and loss rates can be explored in an integrated. quantitative fashion, subject to the constraints of mass balance and the requirement to match contaminant concentrations measured in the field. Metabolism has in general been found to be insignificant in models of total PCB bioaccumulation (Gobas et al., 1995; Morrison et al., 1997; Connolly, 1991; Connolly et al., 1992). Thus, PCB elimination is slow and metabolism is probably not an important loss mechanism. The carp model included elimination across the gill and growth dilution as the two mechanisms causing PCB concentrations to decline in the fish.

For metabolism to be important in the field, the rate must be significant relative to the other known mechanisms by which PCB concentrations are reduced in fish: elimination by diffusion across the gill surface, and growth. The depuration of PCBs by fish subject to chronic exposure is often very slow, much slower than observed in short-term experiments (de Boer et al., 1994; Lieb et al., 1974; O'Connor and Pizza, 1987; Sijm et al., 1992). Half-lives on the order of years have been measured (de Boer et al., 1994).

The lipid fractions reported are apparently for fillets, but this has not been confirmed and fish aging data are not available for this data set. They were used to represent whole-body lipid contents in the model. In general, whole-body lipid

accumulation factor of 8 grams of organic carbon per gram of lipid, which is within the range of values measured in. for example, Green Bay and Lake Orono (HydroQual. 1995). The calculated depuration half-life in the model is 6.5 years, as depicted on Figure 5. The predicted decline in fish PCB levels following removal of all exposure sources is much slower than the rate apparent in the empirical data. Thus, the observed rate of decline is not consistent with the principles of toxicokinetics and bioenergetics. meaning either the single 1991 value is inaccurate or non-representative, or that the fish sampled after remediation did not accumulate PCBs from the same exposure sources as the single fish sampled in 1991.

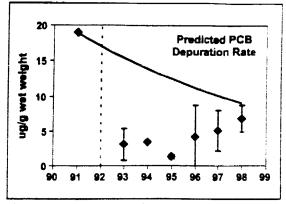


Figure 5 - Average total PCB concentrations in carp collected from the Upper Harbor of Waukegan Harbor. The trend line added to this graph is output from a bioaccumulation/depuration model for carp, assuming all exposure sources have been removed. The predicted half-life for depuration of PCBs is 6.5 years, which is inconsistent with empirical data and indicates that the carp sample in 1991 is not representative and/or the fish sampled after remediation may not have accumulated PCBs from the same sources as the carp sampled in 1991.

• The temporal trends in PCB concentrations in harbor fish are inconsistent with the removal of the local exposure source, meaning other factors must be playing a role in determining fish tissue concentrations. PCB levels in fish are expected to decline monotonically following the removal of the primary exposure source, but as shown in Figures 4 and 5. PCB levels in carp collected in the harbor show an increasing trend. Increases in PCB levels after 1993 were observed in other species as well (e.g., lake trout; see Figure 6). The reasons for the observed increases are not known, but they suggest that there are factors other than containment or harbor dredging controlling PCB levels in the fish of Waukegan Harbor.

It is unlikely that the decline in lake trout PCB levels from 1991 to 1992 was due solely to remediation activities in Waukegan Harbor. First, such a dramatic and rapid decrease could only have occurred if the sediments of Waukegan Harbor provided nearly all of the PCBs to the pelagic food web of the lake trout in Lake Michigan at station QZB02 (outside the harbor). This seems improbable, based on the observation that the lake trout at station QZB02 sampled in the late 1980s and in the mid-1990s appear to have total PCB concentrations that are similar to average levels measured elsewhere in Lake

(...continued)

contents are greater than fillet values. Increasing the whole-body lipid contents would result in a greater half-life, and therefore would show an even slower depuration rate.

Michigan, on the order of 1 mg/kg to 5 mg/kg wet weight in skin-on fillets (Stow et al., 1995).

In addition. Figure 6 shows that a similar temporary decline was observed in lake trout from station QZB02 in 1984-85. The reasons for the declines in 1984-85 and 1991-92 are not known, but it is likely that effective removal of a major exposure source would result in a permanent decline, not a temporary one. Thus, the observation of a decline in lake trout PCB levels in 1991-92, at the same time as the removal action in Waukegan Harbor, may have been fortuitous. The observation of similar declines and subsequent rises within and outside of the harbor suggest that regional processes not related to the sediments of the harbor may have significant impacts on PCB levels in fish collected within the harbor.⁶

In conclusion, the impacts of dredging on PCB levels in Waukegan Harbor fish cannot be quantified for several reasons, including: 1) the usable pre-dredging fish data are limited to one carp sample (with a PCB

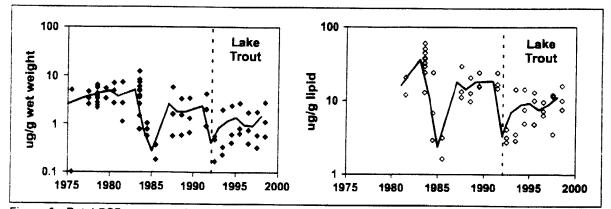


Figure 6 - Total PCB concentrations in lake trout collected from Lake Michigan in the vicinity of Waukegan Harbor (Station QZB02). The data (plotted as symbols) and annualized averages (plotted as lines) indicate a great deal of variability during each sample year and through time. The remediation of the harbor in 1992 cannot account for the declines observed in fish collected near the harbor in 1984-85 and 1991-92, or the recurring increases that are apparent over the past 25 years. The vertical dashed line denotes when remediation occurred.

concentration that lies within the range of the post-dredging measurements). 2) the containment and isolation of Slip #3 most likely contributed significantly to the decline in PCB exposure and fish tissue PCB concentrations. 3) the observed rate of decline is much faster than expected based upon predicted rates of fish

⁶ For example, one member of the NAS Committee asked Mr. Doody during his presentation about the potential influence of zebra mussels that are now widespread in the Great Lakes basin. Zebra mussels filter large quantities of particles and deposit much of that material on the sediment surface in the form of feces and pseudo-feces. Hydrophobic contaminants associated with those particles are thereby transported from the water column to the sediment bed. This can result in decreased availability of such contaminants to strictly pelagic food webs, or to increased availability to food webs associated with benthic invertebrates. Zebra mussels may be playing a part in recent PCB dynamics in Lake Michigan, but their relationship to the trends observed in the Waukegan Harbor vicinity is not clear.


depuration, and 4) the temporal trends in harbor and Lake Michigan fish do not indicate steady declines in PCB concentrations as would be expected after the removal of a primary local exposure source.

2.4 – St. Lawrence River/GM Massena, New York

In November 1995, along the shore of the St. Lawrence River in northern New York State, 13,300 cubic yards of PCB-containing sediments were removed from

an 11-acre nearshore site adjacent to the General Motors facility in Massena. New York. Extensive verification sampling of six dredged sub-areas demonstrated that PCB levels in none of the subareas within the removal area met the 1 ppm PCB cleanup level, even after a significant number of repeated passes of the hydraulic dredge. Average surface sediment PCB levels left in the six subareas ranged from 3 mg/kg to 27 mg/kg PCBs. The 1.72-acre sub-area having the 27 mg/kg average was subsequently capped.

Post-remediation monitoring is being performed in accordance with a St. Lawrence River Monitoring and Maintenance Plan. prepared in



An 11-acre nearshore area along the St. Lawrence River near Massena in northern New York State was dredged in 1995. 13,300 cubic yards of PCB-containing sediment were removed, and residuals in a 1.7-acre area were capped after dredging operations were complete.

1996 upon completion of remediation (BBLES, 1996). One impediment to implementing the monitoring plan, and thus adding uncertainty to the interpretation of associated data, is the fact that a targeted cove with elevated PCB levels adjacent to the remediated area was not remediated due to property access restrictions (which still exist).

According to the monitoring plan, fish monitoring efforts include annual collections of juvenile spottail shiners, a resident minnow species common to the St. Lawrence River. Data describing whole-body PCB concentrations (and lipid content) in spottails are being used to monitor the effects that sediment remediation activities may have on PCB concentrations in nearby populations of St. Lawrence River aquatic biota. The monitoring objective is to provide a measure of the effectiveness of the dredging and sub-area capping in reducing the bioavailability of sediment-based PCBs to resident aquatic biota of the St. Lawrence River and to provide a baseline for future remedial actions in the cove. Annual sampling efforts include the collection of seven whole-body composite samples from each of two sample locations, the nearshore remediation area and the cove, for

a maximum total of 14 samples. Sampling began during the fall of 1997. However, due to access restrictions, spottail shiners still could not be collected from the cove.

Two annual monitoring reports have been issued (BBLES, 1998; 1999), and include spottail shiner wet-weight and lipid-normalized PCB data for the remediation area. According to the two reports, PCB concentrations in spottail shiners collected in 1998 appear slightly higher than those collected in 1997, with an arithmetic mean of seven composite whole-body samples exhibiting 3.6 mg/kg PCBs in 1998 versus 1.2 mg/kg in 1997. However, PCB concentrations remain much lower than data from 1988 and 1989 reported by the Ontano Ministry of Environment (OME) and New York State Department of Environmental Conservation (NYSDEC), but similar to 1990-91 and 1994 data (see Figure 7). Direct comparison of pre-remediation fish data with postremediation data is complicated by uncertainties about collection locations for the pre-remediation fish.

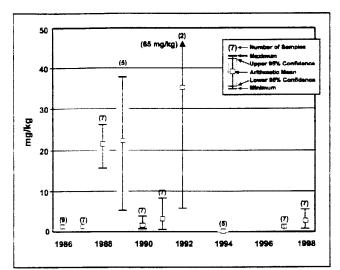


Figure 7 - Total PCB concentrations in spottail shiner wholebody composite samples collected from the GM Massena site on the St. Lawrence River. PCB levels may have decreased since the late 1980s, but the pre-remediation data are limited by factors such as variability (especially the 1988-89 and 1992 data relative to all other years) and the fact that pre-remediation sampling locations cannot be identified in order to make reliable comparisons.

According to BBLES (1999). OME and NYSDEC have indicated that it is not possible to verify the locations where specific preremediation fish were collected.

The monitoring reports describe an anomaly to the apparent general downward trend since the late 1980s: two spottail shiner samples collected by NYSDEC in 1992. The wide difference in concentrations for these two samples (total PCB concentrations of 5.7 mg/kg and 65 mg/kg) is difficult to explain. Similar variability, although not as great, is also evident in the data collected by the OME in 1989. The variability of the data may be due to several factors, including differences in sampling locations, fish lengths and sizes, fish lipid content, or species mobility.


Regardless, the variability of the data precludes a more detailed evaluation and interpretation of the overall spottail shiner data. As such, the monitoring reports conclude that the significance of the 1997 and 1998 PCB data, and any apparent trends, will need to be more thoroughly evaluated following the collection of additional data over the next three years.

We have been unable to reconstruct how EPA Region 5 has used the St. Lawrence River data to calculate an

8-fold reduction in post-remediation fish concentrations, especially when fish data for five of the eight preremediation sampling events show PCB concentrations at levels similar to post-remediation levels. Although fish levels may seem to be on a downward trend, the question of how and where the pre-remediation fish were exposed (i.e., within the 11-acre site, the cove, or the very large St. Lawrence River channel?) precludes a complete and direct comparison, and therefore limits the certainty of any associated conclusions. Clearly, the need for post-dredging capping of a portion of the removal area also makes it difficult to differentiate the effects of dredging versus these other factors.

2.5 – Ruck Pond, Wisconsin

Ruck Pond is one of a series of mill ponds created on Cedar Creek, just upstream of the low-head Ruck Pond Dam in the town of Cedarburg, Wisconsin, north of Milwaukee. In 1994, an impounded 1.000foot section of the creek (Ruck Pond) was drained after a temporary dam was installed on the upstream end and flow was bypassed through siphon piping. The project goal was to remove all soft sediment (contaminated with PCBs) down to bedrock, to the extent practicable. The 60 soft-sediment samples that were collected from depths of 6 to 24 inches just before remediation exhibited PCB concentrations ranging from non-detectable to 2,500 mg/kg (average 76 mg/kg).



Ruck Pond on Cedar Creek in Wisconsin was remediated in 1994 using dry excavation techniques after the stream flow was diverted and the pond drained. 7,730 cubic yards of sediment were removed.

A total volume of 7.730 cubic yards of sediment was removed by dry excavation in 1994 and disposed of at commercial landfills. Despite intensive and painstaking removal efforts over a five-month period, some residual sediment was left on the creek bed. Seven samples of the residual sediment exhibited PCB concentrations ranging from 8.3 mg/kg to 280 mg/kg (average 84 mg/kg). As part of pond restoration efforts, clean materials used for access to the pond were spread along portions of the pond bottom. Although not intended for capping, these materials inevitably provided some containment of the residual sediment, and likely would have reduced (via burial) the relatively high PCB concentrations remaining at the sediment surface that the dredge equipment could not effectively remove.

The Wisconsin Department of Natural Resources (WDNR) measured whole-body PCB congener concentrations

in caged fathead minnows at three locations before and after the sediment removal operation (Amrhein, 1997) Three cages were placed at each of three stations: a site in Cedar Creek upstream of Ruck Pond called Cedarburg Pond, a site within the downstream end of Ruck Pond, and a site downstream of the Ruck Pond Dam, located just upstream of Columbia Dam.

In July 1994, just before the start of removal. PCBs were measured in caged fathead minnows at the three stations. The average PCB concentrations were 0.12 mg/kg upstream, 24 mg/kg at the Ruck Pond station, and 12 mg/kg at the downstream station (7.1, 1.700, and 630 mg/kg lipid, respectively). The average PCB concentrations measured in caged fish in August and September 1995, about one year after remediation, were 0.09 mg/kg upstream, 4.2 mg/kg within the pond, and 11 mg/kg downstream (2.2, 170, and 360 mg/kg lipid, respectively). These PCB levels in the caged fish collected in Ruck Pond appear to have declined 75 to $85\%^{-1}$ on a wet-weight basis and approximately 90% on a lipid basis after remediation. It is apparently on this basis that EPA Region 5 concluded that sediment removal in Ruck Pond resulted in an 9-fold reduction in fish PCB concentrations at the upstream "background" location also declined 25% wet weight and 70% on a lipid basis one year after remediation, and caged fish concentrations downstream of Ruck Pond declined 10% wet weight and 40% on a lipid basis. These declines outside of Ruck Pond indicate that system-wide natural recovery processes may be occurring.

Two years later, samples of resident fish were collected in 1997 by the WDNR and analyzed for PCBs. Fish were collected from two stations: within Ruck Pond and a downstream location. Average total PCB concentrations measured in fillets of four species of resident fish still exceeded the U.S. Food and Drug Administration (FDA) 2 mg/kg tolerance level and ranged from 0.35 mg/kg to 3.1 mg/kg at the station within Ruck Pond, and 1.7 mg/kg to 13.8 mg/kg at the station downstream of Ruck Pond. Fish species included carp, pike, rock bass, and white sucker. We are attempting to obtain lipid values and additional pre-remediation fish data in order to develop a full temporal and spatial comparison.

The reasons for the differences in fish tissue concentrations between the upstream and downstream stations and the Ruck Pond station are unclear. James Amrhein (1997) of the WDNR has indicated that the smaller decline at the Columbia Dam station may be an artifact of cage location. It is also possible that the PCB levels measured at the most downstream station are a more realistic reflection of post-remediation exposure levels than the Ruck Pond station. However, difficulties in implementing the caged fish program may have been a factor.

⁷ Two exposure periods occurred in Ruck Pond, 29 and 37 days. Average PCB levels were greater in the longer exposure, indicating that the fish were not at steady state with respect to their exposure sources. Therefore, pre-and post-remediation comparisons were carried out independently for each exposure period. The range of values given reflects the two comparisons.

For example:

- Pre-remediation cages in Ruck Pond were deployed during the time that pre-removal in-water construction preparations and disturbances were occurring (e.g., work boat traffic, installation of the dam and siphon).
- One of the pre-remediation cages in Ruck Pond was lost: two others were displaced about 100 feet and were not found for removal until 29 and 37 days after placement (rather than the targeted 28 days).
- Pre- and post-exposure periods were in different months (June vs. August) with different water temperatures likely.

In conclusion, the great majority of soft sediment was removed from Ruck Pond; however, elevated PCB levels up to 280 mg/kg remained in residual sediment after remediation. PCB levels in caged fish placed in Ruck Pond one year after remediation exhibited significant declines compared with pre-remediation caged fish. However, at the same time, upstream (background) and downstream caged fish also exhibited substantial declines. The presence of residual PCBs, the disturbance of the pre-remediation cages, and the observation of a decline in fish levels upstream of Ruck Pond, all add considerable uncertainty to EPA's conclusions and attempts to isolate and quantify the effectiveness of dry excavation sediment removal on fish PCB levels. In addition, the pond restoration materials provided some containment of the residual PCBs, thereby further limiting the ability to demonstrate the effectiveness of sediment removal versus other factors.

2.6 - Summary of Case Study Evaluation

The impacts of sediment removal by excavation or dredging are influenced by several site-specific factors, including the presence of pre-existing system-wide natural recovery processes, the potential for resuspension of sediments during remediation, the presence of residual PCBs that can recontaminate the sediment surface after remediation, and modification or destruction of fish habitat as a result of remedial action. Thus, the impacts of sediment removal are likely to vary among sites, and a robust understanding of these impacts should be based on adequate data from many sites. Therefore, the analysis of results from several sediment remediation projects is relevant and critical. The focus on fish tissue PCB concentrations also is reasonable, since risk reduction should be the focus of all remedial activities, and fish ingestion is typically a primary exposure pathway driving both ecological and human health risks.

However, because EPA has not addressed or accounted for each of these factors in its analyses of the five case

study projects (or any of the 12 projects cited overall). EPA cannot support its conclusions regarding the impacts of sediment removal actions on declines in fish tissue PCB levels. This is because the effects of sediment removal at such sites cannot be separated from other recovery processes or remedial actions. including natural attenuation, source control, or containment. At all five sites there is evidence of system-wide changes in biota PCB levels and other factors that make it very difficult to demonstrate sediment removal as the only factor that has led to declines in fish tissue concentrations.

Collection of several years of high-quality and comparable data before and after remediation is critically important to developing a technically sound assessment of the effectiveness of sediment removal in reducing PCB levels in fish, and the associated reductions in PCB bioavailability, exposure, and risk. An adequate sampling program, database, and evaluation methodology should include the ability to: 1) distinguish removal impacts from the effects of other processes such as the natural attenuation, transport, or containment of PCBs. 2) reduce the uncertainties inherent in field sampling of biota, and 3) account for the long biological half-lives of strongly hydrophobic chemicals such as PCBs that can delay the response of fish tissue levels to changes in their degree of exposure. These important pre-condition data are simply not in place for the sediment remediation projects cited by EPA. At the Waukegan Harbor site, for instance, the pre-remediation fish tissue data consisted of one PCB measurement and, at the Ruck Pond site, the pre-remediation study included fish cages that were disturbed and one that was lost completely. The uncertainties associated with these types of monitoring datasets limit their utility for quantifying and therefore demonstrating the impacts of dredging on fish contaminant levels.

The mixed results observed for all five of the case study projects cited by EPA indicate that an emphasis on mass removal efficiency alone as an objective for management of contaminated sediment cannot be relied upon as a measure of the effectiveness of sediment removal in reducing contaminant bioavailability and exposure, and therefore potential risks associated with residual contaminant levels in post-remediation sediments and fish. Evaluations of risk reduction, when based on adequate data and methodology, represent a more technically sound measure of remedial effectiveness than removal efficiency. Thus far, the pre- and post-remediation monitoring programs and EPA's subsequent data analyses have not achieved these basic requirements in order to substantiate its numerous claims regarding the effectiveness of sediment removal.

SECTION 3 - EVALUATION OF OTHER EPA REGION 5 CLAIMS

This section critiques EPA Region 5's three other major assertions regarding the effectiveness of sediment removal, based on the 12 projects cited by EPA (listed in Table 1). These other assertions are:

- Contaminant mass removal is the primary measure of remedial success:
- Short-term adverse effects of dredging are minor; and
- Unit costs tend to decrease with the increasing scale of sediment removal.

3.1 - EPA Claim Regarding Mass Removal as a Measure of Dredging Success

A remedy designed solely to remove a large percentage of the contaminant mass may not lead to reductions in exposure and risk because risk in aquatic systems is driven by the *position* of contaminant mass, not just the *presence* of that mass. This means that contaminants in the biologically active zone of surficial sediments are potentially available for exposure to the benthic and pelagic food webs, but contaminants positioned well below the sediment surface (i.e., buried) do not pose risks because they are not available to various receptors. Nevertheless, in its evaluations EPA Region 5 judged remedial success based on the amount of mass removed without regard to where in the sediment profile the mass was located, whether stated concentration-based cleanup goals were achieved, or whether exposure potential and risk were reduced.

Regarding attainment of stated cleanup goals, EPA Region 5 has not demonstrated that low sediment cleanup levels have been achieved throughout the remedial target area at any of the eight dredging projects cited by Region 5. For one project, the cleanup level was not attainable in any sector of the target area (St. Lawrence River/GM Massena). At three sites, cleanup levels were not achieved in several areas targeted (River Raisin/Ford Outfall, Manistique Harbor, and Lake Jarnsjon). For three projects, the residual contaminant level is unknown because verification sampling and analyses were not performed (Shiawassee River, Waukegan Harbor, and Black River). For one project, no sediment target was set, but PCB levels as high as 295 mg/kg remained after dredging (Sheboygan River).

Six of the 12 projects cited in Table 1 were used by Region 5 to claim that 98% or more PCB mass removal was achieved. However, four were relatively small-scale hot spot removal projects (River Raisin/Ford Outfall, St. Lawrence River/GM Massena, Ottawa River, and Sheboygan River), and two were projects involving removal across the entire bottom of three ponds and a lake (Willow Run Creek and Lake Jarnsjon, respectively). Even if EPA's mass removal claims were relevant to risk reduction, the claim of an average PCB mass removal of 98% or greater is misleading from at least two other standpoints, namely:

- EPA's mass removal calculations are confined only to the targeted area. In the case of hot spot removal projects, there is no recognition that PCB mass present in the water body outside of the targeted area may be considerable and equally as bioavailable as the PCB mass in the targeted area. For example, accounting for the presence of PCB mass in an extended river or stream outside of the target area would add greatly to the pre-dredging mass value and would typically make the calculated percentage of mass removal from a hot spot a much lower and less impressive value.
- Calculating mass removal strictly from a hot spot produces high removal percentages that appear to
 make dredging highly efficient. For rivers, streams, or other water bodies with diffuse and widespread
 contamination, and few or no targetable hot spots (e.g., the Fox River), the ability to remove a high
 percentage of overall PCB mass with a small dredging project may not exist.

Claiming "success" through PCB mass removal calculations ignores the actual project goals and objectives set out in decision documents before the remediation. For example, in Table 4 we have summarized the primary goals, the sediment remedial target, and the outcome for the eight largest projects evaluated by EPA Region 5, including some of the projects mentioned above.⁸ Mass removal is not a stated objective of the remediation effort in any of the eight projects, and achievement of the primary goal or significant risk reduction has not been confirmed for any of these projects.

In summary, contaminant mass removal is an easily defined and calculated result that, at face value, may seem sensible and beneficial. However, mass removal may produce little observable long-term benefit or risk reduction, may result in more harm to the environment than benefit, and as a result, may be an inefficient and even counter-productive method to reduce risk from exposure to contaminated sediments.

⁸ The four smallest projects (less than 10,000 cubic yards removed) were omitted from Table 4 because of their small size and interim or pilot status. Further, the smallest of the four projects (Shiawassee River, removal of 1,805 cubic yards) was implemented 17 years ago, before the site was listed on the National Priorities List and at a time when such projects were less likely to be approached with scientific rigor. Nonetheless, for the two (of these four) small projects cited by EPA Region 5 as attaining 98% mass removal (Ottawa River unnamed tributary and Sheboygan River pilot project), mass removal was not set out as an objective. For the unnamed tributary, the objectives were to reduce the potential for PCB movement and to minimize the potential for human and wildlife exposure. For the Sheboygan River pilot project, the objectives were to test dredging and armoring technologies and to remove sediments with greater than 686 mg/kg PCBs, based on dermal exposure risk (AEM, 1999).

Table 4 - Primary	Table 4 - Primary Goal versus Outcome f	or the Eight Largest Se	for the Eight Largest Sediment Remediation Projects Cited by EPA Region 5	BPA Region 5
Primary Goal	Basis for Goal	Cleanup Goal	Achievement of Cleanup Goal	Achievement of Primary Goal
Willow Run Creek, h	Willow Run Creek, Michigan - 450,000 cubic	yards removed by dry excavation	avalion	
l'iliminate ad verse ecological impacts	Ecological assessment based on ingestion modeling, then feasibility and compliance with MI Act 307	Depending on locale. removal to 21 or 1 ppm PCBs below waterline and 21 or 2.3 ppm above waterline	Achieved: based on verification sampling	Unknown; no formal post-remediation monitoring program is planned
Lake Jarnsjon, Swed	Lake Jarnsjon, Sweden - 196,000 cubic yards i	removed by dredging		
Substantially reduce the transport of ICBs from lake sediments to lake water and downstream system in order to reduce ICB concentrations in hiota	Analysis of sediment, water. and hiota data collected during late 1980s and early 1990s	Maximum 0.5 ppm PC Bs and no more than 25% of the remediated area greater than 0.2 ppm	PCIBs in 8 shallow (undefined) surface samples from east end of lake after remediation ranged from 0.7 to 2.4 ppm; PCBs in 54 composite samples from entire lake bed (0-20 cm depth) ranged from 0.01 to 0.85 ppm.	Apparently achieved: PCB levels in water and year old perch had decreased 2 years after remediation, but PCB levels in water and fish from upstream and downstream reference locations also decreased
Bryant Mill Pond, M	Bryant Mill Pond, Michigan (tributary to Kala	mazoo River) - 165,000 cı	lamazoo River) - 165,000 cubic yards removed by dry excavation	
Time Critical Removal Action to mitigate direct contact exposure and threat to aquatic life/wildlife from ongoing releases	Ecological risk assessment and observation of continuing releases from erosion and sloughing from hanks	10 ppm PCBs	Reportedly achieved based on verification sampling, but sampling avoided the top 3 inches of sediment/soit where IX:1Is could remain bioavailable: no justification of this verification sampling technique given	Reportedly achieved, but may be unknown based on verification sampling that avoided surface materials: Action Mernorandum stated "the nature of the removal is, however, expected to minimize the need for post removal site control, at least in the Bryant Mill Pond area"

23

. __

CUT 005918

,

Primary Goal	Basis for Goal	Cleanup Goal	Achievement of Cleanup Goal	Achievement of Primary Cool
Manistique River an	Manistique River and Harbor, Michigan - 72,	000 cubic yards removed by dredging	by dredging	
Reduce PCB levels in fish to reduce cancer and non-cancer risks to <10-4 and <1 H.1.	Human Health Risk Assessment: risk targets exclude high-end exposure for subsistence and certain recreators	10 ppm PC Bs, which was default level based on BSAF to estimate target, then increased to 10 ppm	In progress, 10 ppm level proving difficult to achieve; PCTs up to 3,000 ppm in residual sediment (Dredge Area 9) were left hehind over winter after the 1998 construction season	Dredging continues in 1999, so too carly to determine after 5 years of dredging; no post-remediation monitoring program yet defined
Black River, Ohio - (Black River, Ohio - 60,000 cubic yards removed by dredging	ed by dredging		
Remove all PAH and metal contaminated sediments	Clean Air Act Consent Decree	Depth horizon (removal down to "hard hottom" or hedrock)	Depth horizon achieved, but no analytical verification	Depth horizon achieved, but no analytical verification
Waukegan Harbor, I	Waukegan Harbor, Illinois - 38,300 cubic yard	ls removed by dredging		
Eliminate PCB flux from the harbor into Lake Michigan	Hydrodynamic modeling	50 ppm PC Bs in the harbor; 500 ppm PCBs in Slip #3	Unknown; no analytical verification; dredging advanced to a pre-defined depth (reportedly to the underlying uncontaminated sand layer)	Unknown; fimited analysis of surface samples from the harbor over 4 years after dredging showed PC1Is from 3 to 9 ppm
River Raisin (Ford C	River Raisin (Ford Outfall), Michigan - 28,500	cubic yards removed by dredging	dredging	
Reduce IXI3 levels in fish	Kisk analysis by F:PA	10 ppm PCBs (after removal down to native clay layer)	Partially achieved; removal to refusal achieved; 3 verification samples had 12-20 ppm PCBs, 4 had 0.5-7 ppm, 7 had insufficient media	Unknown; no formal post-remediation program, but 2 sediment cores had 60-110 ppm PC18s; M10EO fish data not available
St. Lawrence River ((Lawrence River (GM Massena), New York	- 13,300 cubic yards removed by dredging	ved by dredging	
Reduce PCB levels in fish	Human Health Risk Assessment	l pm PCBs	Not achieved; average residual IX:IIs in 6 quadrants ranged from 3-27 ppm with a maximum concentration of 90 ppm	Two annual post remediation fish monitoring events complete; no discernible trends between wears

3.2 - EPA Claim Regarding the Short-Term Impacts of Dredging

EPA Region 5 makes the unfounded claim that PCB losses during dredging are much less than the annual PCB losses from natural erosion. As discussed below, this claim is illogic because it is based on an inappropriate comparison (i.e., comparing losses from discrete removal areas to losses from entire systems) and ignores the fact that PCB mass is not directly related to risk reduction. Even if one were to ignore these flaws, EPA does not present data to support its conclusion

First, comparing average annual erosional losses from an entire contaminated sediment site to losses from the surface area of a *particular* dredging removal area makes no sense because it is an "apples to oranges" comparison. For example, the Deposit N dredging project on the Fox River in Wisconsin, which is targeting just 13,000 cubic yards of sediment (out of the estimated 11 million cubic yards of contaminated sediment in the lower 39 miles of that river), will likely result in losses to the water column that are much less than annual erosional losses from the entire 39 miles of the river. However, this comparison says nothing whatsoever about what the losses to the water column might be if one were to dredge all (or a significant part of) 11 million cubic yards of contaminated sediments. Thus, it is misleading to compare the mass of PCB transport resulting from annual erosional losses with the mass of PCB lost to the water column from dredging.

Second, as noted previously, the mass of PCBs transported by erosional (or other) events is not as important to nsk reduction as the presence and concentration of PCBs in the biologically active zone of surficial sediments. For example, PCB discharges to the Fox River were virtually eliminated in the 1970s, which has allowed over two decades of natural recovery to bury these historical PCB deposits under progressively cleaner layers of fresh sediment from the watershed. This has led to conditions today where surface sediments have low PCB concentrations (most average about 2 mg/kg, which is already lower than EPA cleanup goals at many other sites), and over 85% of PCB mass is buried below one foot or more of cleaner sediment in very depositional areas that are not susceptible to scour at that depth. Therefore, if erosion results in transport and redeposition of these relatively clean surficial sediments, the sediment surface will not become more contaminated over time. Instead, transported sediments mix with clean solids coming in from the watershed so that the mixture that is redeposited will be progressively cleaner over time. The net effect is that PCBs in the surface bioavailable zone will become less available for exposure or transport. On the other hand, if the sediments that are mobilized by dredging come from the more contaminated deep sediment layers, the material transported downstream may, upon redeposition, cause increased exposure because the surficial layer has become more contaminated than pre-dredging conditions. Third, even if one were to ignore the facts that comparing annual erosional losses from an entire contaminated sediment area with losses from a particular dredging project is irrelevant, and that any such comparisons on the basis of mass are misleading, the data that EPA Region 5 cite do not support EPA conclusions. Region 5 used two sites for its comparisons of annual erosional losses to dredging project losses – Manistique River/Harbor and the Fox River.

In the case of the Manistique River and Harbor. EPA used analyses of PCBs in the water column downstream of the silt-curtained dredging areas, then calculated the equivalent PCB load and compared this loading with a prorated (and previously calculated) annual PCB discharge from natural erosion. Since the surface water concentrations measured during dredging were often low or not detectable, the results at first glance appear quite favorable (however, note that although water-column PCB concentrations were low, levels were still higher than pre-dredging values). In the Fox River case, EPA compared previously calculated annual PCB discharges from natural erosion in the river with the estimated loss from a hypothetical sediment dredging project. The estimated loss was set at 2% of the removed sediment mass, an unverified resuspension loss rate from hydraulic dredges based on "engineering judgment." Again, the comparison appears at first glance favorable – PCB losses during hydraulic dredging for a hypothetical Fox River project are predicted as a factor of 2.5 less than those from annual erosion. However, these comparisons need to be evaluated in light of the following points regarding resuspension losses:

- The idea for this type of a sediment resuspension analysis likely originates with the Interagency Review Team Report for the Manistique River (April 1995) in which the team concluded that: 1) "The adverse effects of implementing dredging (the additional 900 pounds of PCBs released to the harbor) are equivalent to 9 years of PCB loading at the current rate; the review team considered this an acceptable tradeoff . . ." and 2) "Even at a 2% release rate, a 280 pound PCB loss during dredging is only equivalent to a 2 to 3 year loss of PCB under existing conditions." This finding is flawed from several standpoints. namely, it is hypothetical, the loss rates and resuspension rates are unsubstantiated, and the above "adverse effects of implementing dredging" assumed two years of dredging and not the actual five or more years of dredging being implemented at the Manistique site.
- Sediment resuspension is a complicated issue and is influenced by numerous variables. We have determined that data collected to date from *all* small- and full-scale dredging projects are sparse and not sufficient for quantifying resuspension rates. Other important unresolved issues regarding resuspension include the fact that: 1) a portion of the resuspended contaminants falls back onto the dredged surface, making attainment of a low cleanup level extremely difficult, particularly if deep sediments containing higher levels of contaminants are resuspended and redeposited on the surface,

and 2) "resuspension plumes" tend to stay close to the bottom as they move away from the dredge, in which case, downstream *surface* water samples may not detect the bulk of resuspended material.

• For multi-year projects with winter shutdowns, the resuspended material that settles onto, and is left on, the surface tends to be loose and unconsolidated and more susceptible to mobilization and downstream transport for months between construction seasons. For example, so-called "short-term" impacts at Manistique Harbor include EPA's leaving sediment PCB concentrations of up to 3,000 mg/kg over the five winter months between construction seasons, as happened at the end of the 1998 season. After years of these "short-term" impacts, they begin to evolve into long-term concerns and opportunities for increased exposure and downstream transport. In short, even though the mass of resuspended material might be relatively small in absolute terms, it may contribute significantly to the risk associated with biological uptake.

3.3 – EPA Claim Regarding Dredging Unit Costs and Economies of Scale

EPA Region 5 concludes that unit costs for sediment remediation decrease as removed sediment volume increases and that very large removal projects will yield much lower unit costs than have been realized on sites to date. This conclusion is not consistent with what is known about the primary determinants of dredging project costs, and is not supported by the cost figures for the projects highlighted by EPA.

The two primary determinants of cost for remedial dredging projects are dredge production rate and disposal cost. Dredge production rate depends on unique site conditions such as access, water depth, and debris: the targeted depth or cleanup level; limitations in land-based water management facilities: and whether verification sampling is performed during dredging. Disposal cost depends on type of contaminant, type of disposal facility (on-site, dedicated nearby, or commercial), and distance of the disposal facility from the site. To a large extent, these variables are not volume-dependent. Economy-of-scale advantages, such as longer use of temporary support facilities and water treatment facilities and possible slightly lower unit disposal costs for large volumes, are small in comparison. As a result, large projects will still be extremely costly.

In an article by EPA Region 5 titled "Dredging: Long-Term Benefits Outweigh Short-Term Impacts" (Pastor, 1999), EPA states that, "Although removing greater volumes increases total costs, economies of scale on larger projects also give you lower unit costs. In other words, as projects increase in size, the cost of removal and treatment and/or disposal per cubic yard of contaminated sediment goes down." To evaluate EPA's claim, we compared total unit cost versus volume of sediment removed for 40 completed projects in the United States:

20 remedial dredging projects and 20 dry/excavation projects.⁹ Although the smallest projects (e.g., pilot-scale removals and others less than 100000 cubic yards) tended to have high unit costs, no clean trends in economi of scale were discernible as unit costs ranged widely from about S50 to S4,500 per, cubic yard with no apparent retarionship to settiment volume removed! Therefore, it is unclear how and on what basis EIPA arrived at its definitive claim regarding the existence of economies of scale.

,

This evaluation is not necessarily a definitive test of HPAS's a daim because, no "yery large", removal project has been implemented, and the projects represent a wirde wariety of site conditions, remedial goals, and discousal "file thos' that are not necessarily directly comparable. Nonetheless, site data were evaluated for apparent, trends, in economy of Scale.

SECTION 4 - SUMMARY OF OVERALL EVALUATION

The purpose of this paper was to review how EPA Region 5 reached its stated conclusions regarding the effectiveness of sediment removal based on the data from the 12 sites listed in Table 1, and to present our own findings and supporting rationale. Our primary conclusions include: 1) EPA has not demonstrated that the sediment removal actions at the 12 cited projects reduced PCB exposure and risk. 2) reduction of PCB concentrations in fish is a meaningful measure of risk reduction, but the uncertainty associated with limited data availability, data quality concerns, and EPA's selective use of data do not support EPA's conclusions regarding the effects of sediment removal on fish at these sites, and 3) EPA's analysis of the 12 sites cannot differentiate the effectiveness of sediment removal from that of several other factors such as source control, containment, capping, or natural attenuation. We also note:

- In many instances, the factual basis for EPA's claims and conclusions is not apparent. References are
 not cited and backup data are not provided. Further, the available data are used selectively by EPA,
 and the impacts of mechanisms other than sediment removal are not adequately recognized or
 accounted for in EPA analyses.
- EPA neither defines the original remediation goal for each project nor fully reports results relative to whether risks were reduced and other remedial goals were achieved. Instead, EPA measures "success" by the degree of mass removal or concentration reduction without regard to risk-based benefits to be achieved. Even on projects with high contaminant mass removal efficiency, residual surface sediment concentrations in the remediated area often exceed stated cleanup goals and remain available for transport or uptake into food webs, which does not serve to reduce risk.
- Contaminant mass removal is an easily defined and calculated result that, at face value, may seem sensible and beneficial. However, mass removal may in fact produce little observable long-term benefit or risk reduction, may result in an overall net harm to valuable habitat and the environment and, as a result, may be an inefficient and even counter-productive expenditure of dollars and resources.
- EPA's data collection and analysis methods for the 12 projects are flawed. In most cases the preremediation fish data are sparse, and monitoring was not planned or documented with the foresight or
 intent of comparison with post-removal data, making EPA's stated conclusions difficult to support.
 Our detailed review (in Section 2) of the five case study projects evaluated by EPA demonstrates how
 the limitations in Region 5's data and methodology make it difficult to determine what, if any,
 beneficial or other effects on fish can be attributed to sediment removal rather than other observed

factors such as natural attenuation.

- EPA's claim that contaminant losses due to sediment resuspension during dredging are temporary and produce only minor short-term impacts is suspect. The claim ignores that fact that contaminant mass, whether in-situ or transported, is not directly related to risk reduction. Rather, contaminated sediment resuspension and redeposition caused by dredging can lead to unacceptable increases in risk as contaminants are made available for transport or biological exposure.
- EPA cannot substantiate its claim that unit costs for sediment remediation decrease as volume of sediment removed increases. In contrast, we have concluded from evaluations of actual cost data that the two primary determinants of cost for remedial dredging projects are dredge production rate and disposal cost, neither of which is very volume-dependent.
- Finally, removal of sediment by dredging or dry excavation is not a cure-all for managing contaminated sediment. On future projects, it is recommended that EPA:
 - Seriously consider the limitations and potential negative impacts associated with sediment removal as a remedy, including an evaluation of overall environmental and social costs and benefits;
 - Not ascribe benefits to sediment removal based on limited or inappropriate data;
 - Provide for sufficient pre-and post-remediation data and analysis to demonstrate benefit. The approach used by EPA for justifying sediment removal at the 12 project sites evaluated here is inconclusive and not technically sound: and
 - Not pursue large dredging projects until the risk-reduction benefits of sediment removal have been adequately demonstrated.

- Amrhein, J. 1997. Memorandum to distribution, regarding the Cedar Creek caged fish study, dated September 22, 1997.
- Applied Environmental Management. Inc. (AEM). 1999. *Major Contaminated Sediment Sites Database*. Produced for General Electric Company with the assistance of BBL. Inc. (see www.hudsonwatch.com)
- BBL Environmental Services, Inc. (BBLES). 1996. St. Lawrence River Monitoring and Maintenance Plan. Syracuse, NY.
- BBLES, 1998. St. Lawrence River Monitoring and Maintenance Annual Report. Syracuse, NY.
- BBLES. 1999. St. Lawrence River Monitoring and Maintenance Annual Inspection Report. Syracuse, NY.
- Bremle, G. and P. Larsson. 1998. "PCB concentration in fish in a river system after remediation of contaminated sediment." *Environmental Science & Technology*. Vol. 32, No. 22.
- Bremle, G., P. Larsson, T. Hammar, A. Helgee, and B. Troedsson. 1998, "PCB In a river system during remediation." Water, Air, Soil Pollution. Vol. 107, pp. 237-250.
- Bremle, G., L. Okla, and P. Larsson. 1998. "PCB in water and sediment of a lake after remediation of contaminated sediment." Ambio. Vol. 27, No. 5.
- Canonie Environmental, Inc. 1996. Construction Completion Report: Waukegan Harbor Remedial Action: Waukegan, Illinois (July 3, 1996).
- Connolly, J.P. 1991. "Application of a food chain model to polychlorinated biphenyl contamination of the lobster and winter flounder food chains in New Bedford Harbor." *Environ. Sci. & Tech.*, 25:760-770.
- Connolly, J.P., T.F. Parkerton, J.D. Quadrini, S.T. Taylor and A.J. Thuman. 1992. "Development and application of a model of PCBs in the Green Bay, Lake Michigan walleye and brown trout and their food webs." Report for Large Lakes Research Station, U.S. Environmental Protection Agency, Grosse Isle, Michigan 48138, Cooperative Agreement CR-815396.
- de Boer, J., F. van der Valk, M.A.T. Kerhoff and P. Hagel. 1994. "8-year study on the elimination of PCBs and other organochlorine compounds from eel (Anguilla anguilla) under natural conditions." Environ. Sci. Technol. 28:2242-2248.
- Environmental Research Group, Inc. (ERG). 1982. Polychlorinated Biphenyl-Contaminated Sediment Removal from the South Branch Shiawassee River. Ann Arbor, MI.

- Gobas, F.A.P.C., M.N. Z'graggen and X. Zhang. 1995. "Time response of the Lake Ontario ecosystem to virtual elimination of PCBs." *Environ. Sci. Technol.* 29:2038-2046.
- Gullbring, P., T. Hammar, A. Helgee, B. Troedsson, K. Hansson, and F. Hansson. 1998. "Remediation of PCBcontaminated sediments in Lake Jarnsjon: investigations, considerations and remedial actions." *Ambio.* Vol. 27, No. 5.
- Hahnenberg, J. 1999. "Long-term benefits of environmental dredging outweigh short-term impacts." Engineering News Record. March 22-29, 1999.
- HydroQual. Inc. 1995. Bioaccumulation of Superlipophilic Organic Chemicals: Data Compilation and Analysis. Prepared for ABT Associates (Bethesda, MD) on behalf of USEPA.
- Lesnak, J. 1997. Assessment of Waukegan Harbor Sediment Contamination, April 1996. Illinois EPA, Bureau of Water.
- Lieb, A.J., D.D. Bills and R.O. Sinnhuber. 1974. "Accumulation of dietary polychlorinated biphenyls (Aroclor 1254) by rainbow trout (Salmo gairdneri)." Agr. Food Chem. 22:638-642.
- Malcolm Pirnie Engineers, Inc. 1995. Development of Sediment Quality Objectives for PCBs for South Branch Shiawassee River. East Lansing, MI.
- Morrison, H.A., F.A.P.C. Gobas, R. Lazar, D.M. Whittle and G.D. Haffner. 1997. "Development and verification of a benthic/pelagic food web bioaccumulation model for PCB congeners in western Lake Erie." Environ. Sci. Technol. 31:3267-3273.
- O'Connor, J.M. and J.C. Pizza. 1987. "Dynamics of polychlorinated biphenyls in striped bass from the Hudson River. III. Tissue disposition and routes for elimination." *Estuaries*. 10:68-77.
- Pastor, S. 1999. "Dredging: long-term benefits outweigh short-term impacts." Fox River Current. USEPA Region 5, September 1999 (see www.epa.gov/region5/foxriver/current/september99/dredging.htm).
- Rice, C.P. and D. S. White. 1987. "PCB availability assessment of river dredging using caged clams and fish." Environmental Toxicology and Chemistry. Vol. 6, No. 4.
- Sijm, D.T.H.M., W. Seinen and A. Opperhuizen. 1992. "Life-cycle biomagnification study in fish." Environ. Sci. Technol. 26:2162-2174.
- Stow, C.A., S.R. Carpenter, L.A. Eby, J.F. Amrhein, and R.J. Hesselberg. 1995. "Evidence that PCBs are approaching stable concentrations in Lake Michigan fishes." *Ecological Applications*. Vol. 5, pp. 258-260.
- United States Environmental Protection Agency (USEPA). 1984. Superfund Record of Decision: Outboard Marine Corporation Site.

USEPA. 1989. Superfund Record of Decision Amendment: Outboard Marine IL.

- USEPA. 1998. EPA's Contaminated Sectiment Management Scratters. Office of Water EPA-823-Rog&001 (April 1998).
- Watzyn. INC. 1992. Remedial Investigation Report, South Branch Striawassee River, Howell, Michigan. Novi MI.

,


CUT 0065928

*-

o FRI MERMEIRO

-

თ



The Last Boat From TUNAVILLE

by August Felando

A History of San Diego's Tuna Industry


as told by the San Diego lawyer who was there

he annual retail consumption of canned tuna in the U.S. is currently more than 2.5 billion cans. That is only 28% of the world's consumption, which has grown at the average of 6% each year for the last 14 years. For shelf items in grocery stores measured by dollar volume per foot of shelf space, canned tuna is third to sugar and coffee.

Last year, a record 600.000 metric tons or the equivalent of all U.S. consumption was taken in the Eastern Pacific Ocean, the traditional fishing grounds for the U.S. tuna fishing fleet for over 70 years.¹ San Diego fishermen were among the pioneers of these productive waters and for decades this city was a major center of tuna landing and processing. But no more.

Why is San Diego no longer an important tuna port?² The answer

is found in knowing what motivates successful U.S. tuna canners and fishermen. For fishermen, it is access to proven fishing grounds near timely and inexpensive unloading and servicing facilities. The dominant drive for the canner is access to a reliable, inexpensive source of supply near a low cost plant location. Foreign tuna canners greatly



Margaret Z, the last tuna super seiner built in San Diego by Campbell Industries in 1989.

benefit from low labor costs, moderate regulatory controls and other cost advantages. Even worse, foreign imports of water packed tuna benefit from very low duty rates in comparison with other major markets. U.S. government laws and regulations and U.S. canner buying policies currently make it too risky and burdensome to operate competitively with fleets of foreign flag seiners.

These are among the many factors reinforcing the widely held view that major canners will not be returning operations to San Diego anytime soon. Even so, San Diego remains a world center for tuna fishing technology, conservation and diplomacy. And the keeper of a rich and unique tuna fishing heritage.

Strong Poles, Strong Backs

The U.S. canned runa industry was born of necessity in 1903 when sardines simply disappeared from the Eastern Pacific. A San Pedro sardine canner named A.J. Halfhill began substituting a little fished species of migrating tuna called "albacore."

By 1907, California "white meat tuna" packed in olive oil was finding wide acceptance in the Italian-American community in New York City. In 1911, at the foot of "F" Street, the first San Diego tuna cannery was in operation, competing against a host of similar operations up north in San Pedro. By the mid-1930s, San Diego had overtaken this competizion in terms of fleet landings and cannery production.

San Diego's preeminence was based on the development here of large "baitboats." fishing vessels designed to carry a large volume of live bait into schools of migrating tuna. Releasing the bait into the tuna starts a feeding frenzy enabling the fishermen to boat the fish with bamboo poles and hooks.

In the summer of 1926, the first of the US tuna clippers. "Atlantic," was launched in San Diego by Campbell Machine Company. Captain Manuel O. Medina's gamble paid off. This new vessel met the need of supplying frozen "light meat tunas" to canners without establishing

Three tuna fisbermen together haul in what could be up to 100 pounds of yellowfin tuna.

Läwver 33



Captain Manuel G. Rosa, second from left in the back row, was one of the great pioneers of the tuna fleet in San Diego. He and his crew are seen here aboard their boat in the 1930's.

risky and costly foreign-based operations.³ A fleet of 292 such boats were built between 1926 and 1959, most in San Diego shipyards for San Diego fishermen.

It is little known that during World War Two, 52 tuna clippers with 600 volunteer fishermen served in support of military operations throughout the Pacific theater, including Guadacanal, Midway, and Okinawa. Twenty one of these vessels and many of their crews never returned.

The war years strengthened the competitiveness of the San Diego tuna industry and set the stage for a major post-war expansion. Between 1945 and 1949. San Diego was the Tuna Capitol of the World. But by 1950, the Japanese tuna industry was starting to penetrate U.S. markets. Ironically, it was a movement largely financed and promoted by the U.S. Government.

The new competition started by selling low cost, duty-free frozen tuna to U.S. canners. Eventually they undercut the canners by selling low cost products directly to U.S. grocers. In response to this challenge, some U.S. canners developed new sources of frozen tuna supply from foreign fishermen operating in the South Atlantic and South Pacific. Tax exemptions, low labor costs and other advantages motivated two major US canners to build canneries in Puerto Rico and American Samoa. These same canners and others next invested in plants located in Peru and Ecuador.

The Purse Seine Revolution


American fishermen responded by changing their fishing tools. Baitboats were replaced by purse seiners which utilize nets to encircle schools of runa without having to rely on the feeding frenzy behavior. In 1958, Captain Lou Brito of San Diego converted his tuna clipper "Southern Pacific" to a purse seiner and proved that the seining of runa in the Eastern Pacific was the way to avoid bankruptcy and find new fishing success. 97 more of the remaining tuna clippers were quickly converted, mostly in San Diego shipyards. By 1961, new U.S. super tuna seiners were under construction alleviating (temporarily at least) the concerns of the few surviving U.S. canners looking for a reliable supply.

Over the past 40 years. 165 super runa seiners entered the U.S. fleet, but most have since left. The seining technology was long ago transferred to *continued on page 47* AUGUST FELANDO managed the affairs of the American Tunaboat Association in San Diego, California, from November 1960 to September 1991. Since that time he has been in sole practice specializing in maritime law and fisheries.

His long career in the fishing industry began in 1946 as a commercial fisherman aboard the albacore baitboat, Treasure Island. He worked aboard several purse seiners fishing for sardines, mackerel, and tuna. He was a co-owner of the tuna clipper Challenger (1951-1958), and managing owner before its conversion to a seiner. He received his L.L.B. degree from Loyola School of Law in 1954, and served from March 1955 to April 1957 as Staff judge Advocate in the United States Air Force.

He has served professionally for many firms, as diverse as Campbell Industries and the Porpoise Rescue Foundation. He was the founder and first president of the National Council for Fishing Vessel Safety and Insurance and has served as a member of numerous government delegations and committees, including as a Fisheries Expert to the US Delegation to the UN Conference on Law of the Sea.

Augie, as he is known to friends and family, continues to work in Point Loma focusing on California commercial fishing history and its opportunities by representing various commercial fishing associations. His family is his life, and a good memory of this life is his goal.



November/December 2000

TUNAVILLE

continued from page 34

fishing nations around the world. Currently, the global fleet is composed of about 400 vessels and 7,000 fishermen.⁴ Only 37 of these are U.S. vessels, 31 operating in the Western Pacific and the rest in the Eastern Pacific from ports other than San Diego.

There are only three U.S. canners left: Star-Kist Sea Food Company. Bumble Bee Seafoods, and Chicken of the Sea International. They operate only six plants, two in California, two in Puerto Rico. and two in American Samoa. Chicken of the Sea operates a plant in San Pedro, the last remaining cannery unloading tuna vessels in the continental U.S. Today, Star-Kist has a U.S. market share of about 48%. Bumble Bee, 23%, and Chicken of the Sea, 17%.

Bumble Bee Seafoods and Chicken of the Sea International have their principal offices, but no plants, in San Diego. Various organizations, representing all segments of the industry, have offices in San Diego. The world's first international organization to study tuna and make conservation recommendations, the Inter-American Tropical Tuna Commission (IATTC), has been located in San Diego since its creation by Treaty in 1949.⁵ Government members are: Costa Rica, Ecuador, El Salvador, France, Japan, Mexico, Nicaragua, Panama, USA, Vanuaru, and Venezuela.

Rough Regulatory Waters

The U.S. laws and policies adversely affect U.S. tuna seiners' access to the commercially viable fishing grounds. For example, up until November 1990, the Magnuson Fishery Conservation and Management Act had protected and benefited the U.S. tuna industry since its adoption in 1976.⁶ Under this statute, amended effective January 1992, the U.S. asserted sovereign rights and exclusive fishery management authority over tuna and other "highly migratory species."

Under this law, the U.S. now recognizes the right of other nations to require permission for fishing tuna within its 200-mile fishing zone. If a vessel is seized for violating foreign claims of jurisdiction recognized by the U.S., then the crew will receive no relief under the Fishermen's Protective Act of 1967 for the losses sustained.⁷ Private insurance to cover such losses does not exist. In addition, under the Lacy Act, the U.S. may impose its own penalties for violating the foreign nation's law and regulation. 3

No regional tuna licensing arrangement exists in the Eastern Pacific. Many coastal nations, from Mexico to Chile, simply will not issue tuna fishing licenses to U.S. tuna boats. A few nations are willing to issue licenses, but the conditions imposed make

November: December 2000

ALAN P. WIENER

Attorney and Counselor at Law

is pleased to announce that he has been awarded the degree of

Master of Dispute Resolution by Pepperdine University School of Law

AV Rated* Twenty Years Experience Practice now limited to Mediation and Dispute Resolution Consultation

Private and Court Panel Mediations conducted in San Diego, Orange and Los Angeles Counties

> Telephone: 858.538.3300 www.AlanWiener.Mediate.com

*CV, BV and AV are registered certification marks of Reed Elsevier Properties Inc., used in accordance with the Martindale-Hubbell certification procedure standards and policies.

Turn a **death** benefit into a **life** benefit.

With Lifetime Settlements through Showley, Archambault & Alexander, we can help you turn your life insurance policy into a substantial liquid financial asset that you can start enjoying today. Here are just a few examples of Lifetime Settlements.

Face Amount: \$1,000.000 Cash Value: \$1,122.00 Male Insured Age: 82 Client sold policy using a Lifetime Settlement for \$85,000

Face Amount: \$750.000 Cash Value: \$48.000 Male insured Age: 77 Client sold policy using a Lifetime Settlement for \$200.000 Face Amount: \$3.206.000 Cash Value: \$0 Male Insured Age: 66 Client sold policy using a Lifetime Settlement for \$68.000

Face Amount: \$1.700.000 Cash Value: \$129.000 Female Insured Age: 81 Client sold policy using a Lifetime Settlement for \$400,000

Showley, Archambault & Alexander 3838 Camino del Rio N., Suite 301, San Diego, CA 92108 619.281.6509 ext. 224 or ext. 225

Lawver 47


purchase of these licenses highly unfeasible. As a practical matter, U.S. tuna seiners do not have access to tuna within the 200 mile fishing zones of 12 territorial fishing countries south of San Diego.

Tuna is abundant outside national 200 mile zones, bur mostly yellowfin tuna, a species that travels with porpoise. The Matine Mammal Protection Act, as amended.⁹ and its implementing regulations have severely limited the ability of US

tuna seiners to hish these schools. Foreign vessels had no such laws to contend with.

Congress enacted the Dolphin Protection Consumer Information Act in 1990.¹⁰ This Act set labeling standards for "dolphin safe" canned tuna sold in the US. This required onboard government observers to confirm that netting techniques cause no porpoise mortality or injury.¹¹ Yet the same law did not allow any part of the carch to be labeled "dolphin-safe."

In 1992, Congress enacted the International Dolphin Conservation Act.¹² This Act banned the sale, purchase, transport, or import of any tuna that was not "dolphin-safe. In 1997, Congress finally enacted new standards by which yellowfin tuna caught by encircling a tuna/ porpoise school could be sold as "dolphin-



Steel tuna clipper Cabrillo prior to launch. C. Arnholt Smith's National Iron Works of San Diego built her in 1954.

safe⁷.¹³ However, litigation has delayed application of these new rules.

The only mitigation available to U.S. tuna seiners to offset these negative impacts has been the South Pacific Tuna Treaty.¹⁴ Under this Treaty, a regional tuna license arrangement permits 50 U.S. flag tuna seiners to fish within the 200 mile fishing zones of 16 South Pacific island states.

Since 1990, federal law has called for the Secretary of State to initiate negotiations with respect to obtaining access for vessels of the United States fishing for runa within the exclusive zones of other nations on reasonable terms and conditions.⁷¹⁴ Ten years have passed, but these negotiations have yet to be undertaken for the traditional Eastern Pacific fishing grounds.¹⁶

A Sunset Industry?

San Diego's canneries and seiners are gone, along with the support businesses that once serviced them. The living memory

of the ciry's fishing heritage also fades with the passage of time. But the search for tuna continues. San Diego waterfront wags say that the canned tuna business is a "sunset" industry. They are right, but only in the sense that the sun never sets on a world hungry for quality canned tuna.

¹ The EPO means 40(N. Lat. (California) to 45(S. Lu. (Chile) to 150 (W. Long, Inear Hawaii).

 2 For 1999, the US's catch was 3.4% of the total tuna catch in the EPO.

³ "Light meat tunas" means runas other than Albacore, namely Yellowfin, Bluefin, Bigeye, and Skipiack.

* "Super Tuna Seiners" means vessels of over 400 gross registered tons.

² 16 U.S.C. 951-961: 50
 C.F.R. Parts 280 and 281

- 6 16 U.S.C. 1801-1882
- ² 22 U.S.C. 1971-1980
- 16 U.S.C. 3377(b)(2)

⁹ 16 U.S. C. 1361-1421; 50
 C.ER. Parts 216, 228-229
 ¹⁰ P. L. FOLKER

22 CL 304-6

11 LATTC reports that 90% of net encirclements on tuna/porpoise schools result in zero mortality and that the annual total porpoise loss i< The annual rate of porpoise

0.1%) is so low as to be "biologically insignificant." The annual rate of porpoise population growth is about 3% to 4%. Decades ago, US fishermen developed the procedures and gear that allow successful porpoise release, creations that benefit foreign tuna fishermen operating in the EPO.

- E.L. 102-523

- Hadren and and
- 97 120 120 120 15 - 120 - 120 - 120
- 17 16 U.S.C. (32 17

⁷⁰ 16 U.S. C. 972-972h implements the "Eastern Pacific Ocean Tuna Fishing Agreement". However, this Agreement has not entered in force because of insufficient signatories.

November/December 2000

¹³ B.L. 105-42

State of California Regional Water Quality Control Board San Diego Region

15

EXECUTIVE OFFICER SUMMARY REPORT February 21, 2001

ITEM:

SUBJECT:

PURPOSE:

DISCUSSION:

The Regional Board will consider affirmation or rescission of Addendum No. 3 to Cleanup and Abatement Order (CAO) No. 95-21 naming the San Diego Unified Port District (Port) as a responsible party for compliance with the CAO; rescission would be based upon a proposal by the Port to undertake cleanup and abatement pursuant to an agreement founded on the Polanco Redevelopment Act (Health & Safety Code Section 33459, et seq.). (Tom Alo)

The purpose of today's hearing is for the Regional Board to receive testimony and consider whether to affirm or rescind the addition of the Port as a person responsible for cleanup or abatement under Section 13304 of the Water Code in CAO No. 95-21. The responsible parties named in CAO No. 95-21, as amended, now include the following: Campbell Industries, Marine Construction and Design Company (MARCO), and the Port of San Diego.

On October 27, 2000 the Regional Board issued Addendum No. 3 to CAO No. 95-21, adding the Port to the list of persons responsible for cleanup and abatement at the Campbell Shipyard site. The Regional Board subsequently stayed the effect of Addendum No. 3 to permit consideration of an alternative approach to cleanup and abatement by the Port using the redevelopment authority of the City of San Diego's Redevelopment Agency (RDA) through a Joint Powers Agreement. The RDA has approved the Joint Powers Agreement with the Port on January 23, 2001. The Board of Commissioners for the Port approved the same Joint Powers Agreement on January 31, 2001.

Campbell Shipyard has been located on the northeastern shore of San Diego Bay since 1926 on property leased from the Port. The Regional Board has regulated discharges of waste associated with shipyard activities at Campbell Shipyard for approximately 40 years under waste discharge requirements implementing applicable NPDES regulations as well as state and regional plans and policies (currently Order No. 97-36). Since 1926, Campbell has operated a shipyard at the site. Campbell's shipyard activities have included the construction of commercial fishing vessels and the repair of naval ships. As a result of market changes, Campbell Industries proposed redeveloping its shipyard site with a hotel. Currently, Campbell has discontinued shipyard operations and existing structures have been removed and demolished.

CAO No. 95-21 was issued on May 24, 1995. CAO No. 95-21 requires cleanup of wastes deposited in soil and bay sediments, or discharged to ground water, and abatement of conditions of pollution or threatened pollution associated with the deposition and discharge of waste; CAO No. 95-21 also establishes soil, groundwater, and sediment cleanup levels for Campbell Shipyards. On February 29, 1996 and November 12, 1997 the Regional Board issued Addenda Nos. 1 and 2, respectively, to CAO No. 95-21 to extend compliance dates; the current deadline for complete cleanup was June 1, 2000.

To date, Campbell Industries and MARCO have not begun cleanup activities at the site. On August 24, 2000, the Regional Board issued Notice of Violation No. 2000-137 for violation of CAO No. 95-21. The Notice of Violation asserts that Campbell Industries and MARCO have violated directives in CAO No. 95-21 that require complete cleanup of soil containing wastes, polluted groundwater, and bay sediment containing wastes at the Campbell Shipyard site by June 1, 2000 (Directives 3, 4, 5, 6, and 7).

The Port holds title to the Campbell Shipyard site, as trustee for the people of the state, and leased the site to Campbell Industries for use as an industrial shipyard. The Port thereby permitted the deposition of waste from Campbell's shipyard operations in soil and bay sediments from which the waste is likely to be, and has been, discharged to both surface water and ground water of the state, causing and threatening to cause conditions of pollution and nuisance. The Port is ultimately responsible for the reasonably foreseeable consequences of its action in leasing the Campbell Shipyard site to Campbell Industries and MARCO, including the obligation to clean up waste and abate conditions of pollution or threatened pollution associated with discharges or deposition of waste from ship construction, modification, repair, and maintenance activities at sites for which it is the trustee. Prior to issuance of NOV No. 2000-137, the Port elected to perform all remaining remediation and demolition actions required under the terms of the Lease Termination Agreement between the Port and Campbell Industries. A remedial action workplan has been submitted by the Port for soil and groundwater cleanup at the site. Regional Board staff is currently reviewing this workplan. A remedial action workplan for bay sediment cleanup will be submitted to Regional Board staff at a later date.

A copy of Addendum No. 3 to CAO No. 95-21 is attached. Regional Board staff is currently revising the Polanco Redevelopment Agreement proposed by the Port. Upon acceptance of the revised agreement by the Port and Regional Board staff, a tentative resolution will be issued by the Executive Officer for consideration by the Regional Board. Staff hopes to include the revised Polanco Redevelopment Agreement and tentative resolution in the supplemental mailing.

None

- 1. Cleanup and Abatement Order No. 95-21
- 2. Addendum No. 1 to CAO No. 95-21
- 3. Addendum No. 2 to CAO No. 95-21
- 4. Addendum No. 3 to CAO No. 95-21
- 5. Notice of Violation No. 2000-137
- 6. Port of San Diego Letter dated August 8, 2000
- 7. San Diego Union-Tribune, Officials Unite to Cleanup Bayfront Site (January 13, 2001)

Staff will provide a recommendation on this matter at the Regional Board meeting.

LEGAL CONCERNS:

SUPPORTING DOCUMENTS:

RECOMMENDATION:

CALIFORNIA REGIONAL WATER QUALITY CONTROL BOARD SAN DIEGO REGION

CLEANUP AND ABATEMENT ORDER NO. 95-21

CAMPBELL INDUSTRIES MARINE CONSTRUCTION AND DESIGN COMPANY

> CAMPBELL SHIPYARDS 501 EAST HARBOR DRIVE SAN DIEGO, CALIFORNIA

> > SAN DIEGO COUNTY

The California Regional Water Quality Control Board, San Diego Region (hereinafter Regional Board) finds that:

NPDES PERMIT STATUS

- On April 22, 1985, the Regional Board adopted Order No. 85-01, NPDES Permit No. CAO107646, Waste Discharge Requirements for Campbell Industries, San Diego County. Order No. 85-01 established waste discharge requirements for a the threatened discharge of pollutants from a ship construction and repair facility to San Diego Bay, a water of the United States.
- 2. On October 23, 1989 the Regional Board adopted Addendum No. 1 to Order No. 85-01. The addendum modifies Monitoring and Reporting Program No. 85-01 to include sediment monitoring requirements and adds the San Diego Unified Port District as a secondary liable responsible party for purposes of compliance with Order No. 85-01, if Campbell Industries fails to comply with the Order and Addenda thereto.
- 3. Order No. 85-01 contains an expiration date of April 22, 1990. The Regional Board can enforce the terms and conditions of an expired permit under the authority of California Code of Regulations, Title 23, Section 2235.4. Section 2235.4 provides that the terms and conditions of expired NPDES permits are automatically continued if the discharger submits a complete application for permit renewal, prior to permit expiration. On October 19, 1989 Campbell Industries submitted a timely application for renewal of Order No. 85-01. Order No. 85-01 is enforceable pursuant to the provisions of Section 2235.4.

SITE LOCATION AND HISTORY

4. Campbell Shipyards (hereinafter Campbell) is located on the northeastern shore of San Diego Bay at 501 East Harbor Drive in the City of San Diego. The site is leased by Campbell Industries from the San Diego Unified Port District.

EHC 005084

\$!/r

Campbell Shipyards

Cleanup and Abatement Order No. 95-21

5. Campbell Industries, operator of Campbell Shipyards, was started by the Campbell Brothers in 1906. Campbell Industries began operation of Campbell Shipyards at its current location adjacent to San Diego Bay in 1926. Campbell Industries primary business has historically been the construction of commercial fishing vessels. Campbell Industries entered the Naval ship repair business in the early 1980's due to a decline in commercial fishing vessel orders.

- 2 -

- 6. A diesel and gasoline tank farm facility, owned and operated by General Petroleum Company, occupied the south parking lot of the Campbell site from at least 1939 to 1956. There is an abandoned diesel pipeline that runs along the southern portion of the Campbell site that may have been connected to the tank farm.
- 7. A San Diego Gas & Electric (SDG&E) facility is located approximately two blocks northeast of the Campbell Shipyards site. Campbell reports that this facility is a likely offsite source of petroleum-contaminated ground water. Petroleum production activities occurred at this site from 1888 through 1984, beginning with the production of oil gas from crude petroleum (in 1888), and followed by the generation of coal gas and oil gas. SDG&E switched from oil gas to natural gas in 1932.
- 8. Campbell Industries' predecessor, Campbell Machine Company, had facility structures that occupied the east parking lot area from the early 1900s to the 1930s. A number of other facilities owned by other entities have occupied all or parts of the east parking lot area, including an ice skating rink, a City of San Diego garbage disposal plant, other machining companies, and truck repair facilities. San Diego Unified Port District (SDUPD) owns and operates a maintenance facility adjacent to the east parking lot.
- 9. Campbell Industries is currently a California Corporation that is a wholly owned subsidiary of Marine Construction and Design Company Holding, Inc. of Seattle (MARCO), located at 2300 West Commodore Way, Seattle, Washington, 98199.
- 10. Campbell Industries proposes to redevel-op the current leasehold. Under the proposed redevelopment plan, the shipyard activities at the site will cease entirely and the site will be converted to a public and commercial

recreational area. Campbell Industries has conducted a site investigation to identify polluted soils, ground water and bay sediment and determine appropriate remedial actions in order to expedite and facilitate the closure of the shipyard site.

DISCHARGERS NAMED IN THIS ORDER

- 11. The following parties are named as "dischargers" in this cleanup and abatement order pursuant to Water Code Section 13304:
 - a) Campbell Industries in their capacity as the operators of Campbell Shipyards at the time when the unauthorized discharges occurred.
 - b) MARCO Seattle in their capacity as the parent company to the operators of Campbell Shipyards.

SHIPBUILDING AND REPAIR SITE OPERATIONS

- 12. Shipbuilding and repair operations at Campbell Shipyards historically encompassed a large number and variety of activities and industrial processes including, but not limited to, formation and assembly of steel hulls; application of paint systems; installation and repair of a large variety of mechanical, electrical, and hydraulic systems and equipment; repair of damaged vessels; removal and replacement of expended/failed paint systems; and provision of entire utility/support systems to ships (and crew) during repair.
- 13. There were three major types of building/repair facilities at Campbell Shipyards, which, together with cranes, enabled ships to be assembled, launched, or repaired. These facilities were floating drydocks, marine railways, and berths/piers. With the exception of berths and piers, the basic purpose of each facility was to separate the vessel from the bay and provide access to parts of the ship normally underwater. Campbell Shipyards had three floating drydocks and three sets of marine railways of varying lengths and capacities. Campbell Shipyards also had five (5) berths. The berths and piers were overwater structures to which vessels were tied during repair or construction activities. Because drydock space was limited and expensive, many operations were conducted pierside. For example, after painting the parts of a ship normally

Campbell Shipyards

Cleanup and Abatement Order No. 95-21

> underwater, the ship was moved from the drydock to a berth where the remainder of the painting would be completed.

- 4 -

14. The primary activities at Campbell Shipyards involved a multitude of industrial processes, many of which were conducted over San Diego Bay waters or very close to the waterfront. As a result of these processes, an assortment of wastes were generated. The industrial processes at Campbell Shipyards included the following:

- a) SURFACE PREPARATION AND PAINT REMOVAL Methods of surface preparation and paint removal included dry abrasive blasting, wet abrasive or slurry blasting, hydroblasting, and chemical paint stripping.
- b) PAINT APPLICATION After preparation, surfaces were painted. Most painting occurred in a drydock and involved the ship hull and internal tanks. Painting was also conducted in other locations throughout the shipyard including piers and berths. Paint application was accomplished by way of air or airless spraying equipment and was a major activity at Campbell Shipyards.
- c) TANK CLEANING Tank cleaning operations used steam to remove dirt and sludges from internal tanks, particularly fuel tanks and bilges. Detergents, cleaners, and hot water may be injected into the steam supply hoses. Campbell reports that wastewater generated has typically been removed and disposed of by outside subcontractors.
- d) MECHANICAL REPAIR/MAINTENANCE/INSTALLATION A variety of mechanical systems and machinery required repair, maintenance, and installation.
- e) STRUCTURAL REPAIR/ALTERATION/ASSEMBLY Structural repair, alteration, and assembly generally involved welding, cutting, and fastening of steel plates or assembly blocks and other industrial processes.
- f) INTEGRITY/HYDROSTATIC TESTING Hydrostatic or strength testing (flushing) was conducted on hull, tanks, or pipe repairs. Integrity testing was also conducted on new systems during ship construction phases.

- g) PAINT EQUIPMENT CLEANING All air and airless paint spraying equipment was generally cleaned following use. Paint equipment cleaning was a major producer of waste, including solvents, thinners, and paint wastes, and sludges.
- h) ENGINE REPAIR/MAINTENANCE/INSTALLATION Automotive repair, ship engine repair, maintenance, and installation generated waste oils, solvents, fuels, batteries, and filters.

- 5 -

- i) STEEL FABRICATION AND MACHINING Fabrication of engine and ship parts occurred at Campbell Shipyards. Cutting oils, fluids, and solvents were used extensively including acetone, methyl ethyl ketone (MEK) and chlorinated solvents.
- j) ELECTRICAL REPAIR/MAINTENANCE/INSTALLATION The repair, maintenance, and installation of electrical systems involved the use of numerous hazardous materials including trichlorethylene, trichloroethane, methylene chloride, and acetone.
- k) HYDRAULIC REPAIR/MAINTENANCE/INSTALLATION The repair, maintenance, and installation of hydraulic systems involved the replacement of spent hydraulic oils.
- 1) TANK EMPTYING Bilge, fuel, and ballast tanks were typically emptied prior to ship repair activities.
- m) FUELING Fueling operations occurred at Campbell Shipyards.
- n) SHIPFITTING Shipfitting was conducted at Campbell Shipyards, and is defined as the forming of ship plates and shapes, etc. according to plans, patterns, or molds.
- BOILER CLEANING Campbell reports that the vessels built and repaired, were primarily diesel vessels. Campbell reports that a few cases involving small auxiliary boiler cleaning on vessels were accomplished by sub-contractors who were required to carry away any spoils.
- p) CARPENTRY Woodworking was conducted at Campbell Shipyards.

Campbell Shipyards

Cleanup and Abatement Order No. 95-21

> q) REFURBISHING/MODERNIZATION/CLEANING Refurbishing, modernization, and cleaning of ships processes were conducted at Campbell Shipyards.

- 6 -

r) AIR CONDITIONING/REFRIGERATION REPAIR Campbell reports that refrigeration repair was done almost exclusively on tuna vessels utilizing ammonia as a refrigerant.

MATERIALS USED

- 15. Materials commonly used at Campbell Shipyards are summarized below beginning with those utilized during floating drydock operations. Although a few specific materials are included, the list consists primarily of major categories.
 - a) ABRASIVE GRIT Typically slag was collected from coalfired boilers and consisting principally of iron, aluminum, silicon, and calcium oxides. Trace elements such as copper, zinc and titanium were also present. Sand, cast iron, or steel shot were also used as abrasives. Enormous amounts of abrasive were needed to remove paint to bare metal; removing paint from a 15,000 square foot hull can take up to 6 days and consume 87 tons of grit. Grit was needed in all dry and wet (slurry) abrasive blasting.
 - b) PAINT Paints contained copper, zinc, chromium, and lead as well as hydrocarbons. Two major types of paints were used on ship hulls:
 - (1) Anticorrosive Paints (primers) Vinyl, vinyl-lead, or epoxy based coatings were used. Others contain zinc chromate and lead oxide.
 - (2) Antifouling Paints were used to prevent growth and attachment of marine organisms by continuously releasing toxic substances into the water. Cuprous oxide and tributyltin fluoride or tributyltin oxide were the principal toxicants in copper-based and organotin-based paints, respectively.
 - c) Miscellaneous materials included the following: Oils (engine, cutting, and hydraulic); Lubricants, Grease; Fuels; Weld; Detergents, Cleaners; Rust Inhibitors; Paint Thinners; Hydrocarbon and Chlorinated

EHC 005089

Campbell Shipyards

Solvents; Degreasers; Acids; Caustics; Resins; _ Adhesives/Cement/Sealants; and Chlorine.

WASTE GENERATED

- 7 .

- 16. Categories of wastes commonly generated by Campbell Shipyards industrial processes included but were not limited to those listed below.
 - ABRASIVE BLAST WASTE: SPENT GRIT, SPENT PAINT, MARINE a) ORGANISMS, RUST Abrasive blast waste, consisting of spent grit, spent paint, marine organisms, and rust was generated in significant quantities during all dry or wet abrasive blasting procedures. The constituent of greatest concern with regard to toxicity was the spent paint, particularly the copper and tributyltin antifouling components, which were designed to be toxic and designed to continuously leach into the water column. Other pollutants in paint included zinc, chromium, and lead. Abrasive blast waste can be conveyed by water flows, become airborne (especially during dry blasting), or fall directly into receiving waters.
 - b) FRESH PAINT Losses occurred when paint ended up somewhere other than its intended location (e.g., drydock floor, bay, worker's clothing). These losses were results from spills, drips, and overspray. Typical overspray losses were estimated at approximately 5% for air spraying; and 1-2% for airless spraying.
 - c) BILGE WASTE/OTHER OILY WASTEWATER This waste was generated during tank emptying, leakages, and cleaning operations (bilge, ballast, fuel tanks). In addition to petroleum products (fuel, oil), tank washwater also contained detergents or cleaners (nitrogen and phosphorus compounds) and was generated in large quantities. Campbell reports that for many years these wastes were disposed of off-site by sub-contractors.
 - d) BLAST WASTEWATER Hydroblasting generated large quantities of wastewater. In addition to suspended and settleable solids (spent abrasive, paint, rust, marine organisms) and water, blast wastewater also contained rust inhibitors such as diammonium phosphate and sodium nitrite.

e) OILS (engine, cutting, and hydraulic) In addition to spent products, fresh oils, lubricants, and fuels were released as a result of spills and leaks from ship or drydock equipment, machinery, and tanks (especially during cleaning and refueling).

- 8 -

- f) WASTE PAINTS/SLUDGES/SOLVENTS/THINNERS These wastes were generated from cleaning paint equipment.
- g) CONSTRUCTION/REPAIR WASTES AND TRASH These wastes included scrap metal, welding rods, slag (from arc welding), wood, rags, plastics, cans, paper, bottles, packaging materials, etc.
- h) MISCELLANEOUS WASTES These wastes included lubricants, Grease; Fuels; Sewage (black and grey water from vessels or docks); Boiler Blowdown, Condensate, Discard; Acid Wastes; Caustic Wastes; Aqueous Wastes (with and without metals).

WASTE AND WATER DISCHARGES TO SAN DIEGO BAY

- 17. Actual and potential waste discharges to San Diego Bay from Campbell are described below. The discharges listed below were either the direct result of an industrial process (drydock, marine railway, or berth operations) or, more commonly, the result of water coming into contact with wastes, typically spent abrasive blast waste. There were numerous sources of waste discharge at Campbell Shipyards including industrial processes; building or repair facilities (e.g., floating drydock); vessels under repair (e.g., cooling water); bay water (e.g., due to tidal influence or wave action); storm water; or other sources.
 - a) FLOATING DRYDOCK DEBALLASTING (tanks) This discharge occurred when the ballast tanks were flooded with San Diego Bay water to lower the drydock and then emptied to raise the drydock. A floating drydock was typically submerged and raised twice for each ship docked.
 - b) FLOATING DRYDOCK SUBMERGENCE/EMERGENCE (platform) This discharge occurred when bay water flowed over the drydock platform each time the dock was sunk. Water was discharged over the ends of the platform and through sally ports and other openings each time the dock was raised. Sinking and raising typically

occurred twice for each ship docked. Campbell reports that in recent years, it has damned the deck of the drydock and is collecting the runoff water, pumping it into tanks, analyzing it and then disposing of it. Campbell also reports that the deck of the drydock is swept clean before submergence.

- c) FIRE PROTECTION SYSTEM DISCHARGE Campbell Shipyards had a fire protection system on the drydock, graving dock, berth, or pier. The system, which was in operation at all times when a ship was docked, consisted of constantly circulating bay water. Campbell reports that chemicals were not added to the system to prevent fouling.
- d) COOLING WATER Cooling water was generated from vessels under repair, drydock equipment, pumps, etc.
- e) Miscellaneous discharges or spills occurred during Floating Drydock Operations; Marine Railway Operations; Berth and Pier Operations; Storm water; Boiler Feedwater.

NPDES PERMIT VIOLATIONS

- 18. NPDES permits in the San Diego Region currently require shipyard and boatyard operators to follow best management practices (BMP) plans to prevent the discharge of substances such as refuse, rubbish, spect abrasive, paint, paint chips, and marine fouling organisms cleaned from ship or boat hulls. The operator of Campbell Shipyards, Campbell Industries, was required to submit a best management practices plan as part of the report of waste discharge for Order No. 85-01. The best management practices plan identified various measures that Campbell Industries would undertake to prevent the discharge of pollutants to San Diego Bay. The best management practices plan was accepted by the Regional Board and is summarized in Findings 8 and 9 of Order No. 85-01.
- 19. Order No. 85-01 contains the following applicable terms and conditions:
 - a) Prohibitions A.2: "The deposition or discharge of refuse, rubbish, materials of petroleum origin, spent abrasives (including old primer and antifouling paint), paint, paint chips, or marine fouling organisms into

- 10 -

Cleanup and Abatement Order No. 95-21

> San Diego Bay or at any place where they would be eventually transported to San Diego Bay is prohibited."

- b) Discharge Specification B.3: "The discharger shall comply with the Water Pollution Control Plan described in Finding No. 9 (of Order No. 85-01)."
- c) Provision D.1: "Neither the treatment nor the discharge of pollutants shall create a pollution, contamination, or nuisance as defined by Section 13050 of the California Water Code."
- d) Provision D.11: "The discharger shall, at all times, properly operate and maintain all facilities and systems of treatment and control (and related appurtenances) which are installed or used by the discharger to achieve compliance with the conditions of the Order."
- 20. Violations noted by Regional Board staff during compliance inspections of Campbell Shipyards from November 20, 1986 to July 31, 1992 are summarized below. This listing is not intended to be a complete listing of all Campbell Industries violations of Order No. 85-01 and prior NPDES permits. This violation listing is intended to illustrate some of the activities at Campbell Shipyards, which resulted in illicit waste discharges to San Diego Bay.

Date	Incident	Provision Violated
	Navy ship undergoing repair at Pier 1 did not have boom extended far enough to catch floating waste material. This resulted in floating waste material in bay not being contained by booms. Sandblasting waste grit stockpiled in yard. Facility does not have berm around transformer containing PCBs, which is a violation of properly operating and maintaining all facilities and systems of treatment and control which are installed or used by the discharger to achieve compliance.	A.2, B.3, D.11

Inspection Violations

- 11 -

	Inspection Violations (continued)	•
Date	Incident	Provision Violated
7/2/87	Dust, Paint, and Oil attributable to Campbell Shipyard operations was found floating in San Diego Bay near the dry dock.	A.2, B.3, D.11
11/20/87	Sandblast abrasive was discharged to San Diego Bay.	A.2, B.3, D.11
8/15/89	Sandblast waste entered bay from three drydocks, a marine railway and several piers. The storm drain had sandblast waste in it. The blasting area's wall is allowing sandblasting waste to go into San Diego Bay.	A.2, B.3, D.11
7/31/90	Blast material was apparent in various areas of the facility. Compressor was leaking oil into nearby San Diego Bay.	A.2, B.3, D.11
11/15/91	Discharger is deficient in controlling illicit waste dischargers to yard areas subject to surface flows, where it could be eventually transported to San Diego Bay.	A.2, B.3, D.11
4/29/92	Test Results of grit samples, from boat works area under the cradle which may be subject to tidal action where it could be eventually transported to San Diego Bay, show significant & hazardous levels of heavy metals.	A.2, B.3, D.1, D.11
7/31/92.	Inadequate implementation of Best Management Practices on dry dock number two. Grit was apparent on the bay surface surrounding dock area.	A.2, B.3, D.11

EHC 005094

BENEFICIAL USES

- 12 -

- The "Water Quality Control Plan, San Diego Basin (9)" 21. (hereinafter Basin Plan) was adopted by the Regional Board on September 8, 1994 and approved by the State Water Resources Control Board (State Board) on December 13, 1994. Subsequent revisions to the Basin Plan have also been adopted by the Regional Board and approved by the State Board.
- The site described in this Order, 501 East Harbor Drive, San 22. Diego, is located in the Lindbergh Hydrologic Subarea (908.21) of the San Diego Mesa Hydrologic Area (908.20) of the Pueblo San Diego Hydrologic Unit (908) as described in the Basin Plan.
- The Basin Plan establishes no designated beneficial uses for 23. ground waters in the San Diego Mesa Hydrologic Area.
- The Basin Plan establishes the following designated 24. beneficial uses for waters of San Diego Bay:
 - Industrial Service Supply a)
 - Navigation b)
 - Water Contact Recreation C)
 - Non-Contact Water Recreation d)
 - Ocean Commercial and Sport Fishing e)
 - Saline Water Habitat f)
 - Wildlife Habitat g)
 - Preservation of Rare and Endangered Species h)
 - Marine Habitat i)
 - Fish Migration i)
 - Shellfish Harvesting k)

WATER QUALITY GOALS FOR SAN DIEGO BAY

The following are water quality goals for San Diego Bay, 25. based on the best professional judgement of the Regional Board.

								the second se	
•	Water	Quality	Goals	for	San	Diego	Bay		
Copper	<u> </u>		2.9	μg/	1				
Lead				μg/					-
Zinc				μg/1					
TBT			0.0	05 µ	g/1				

- 13 -

Water Quality Go.	als for San Diego Bay (continued) -
PCBs	0.00007 µg/l
PAHS	0.031 µg/l
Benzene	21 µg/l
Toluene	300 mg/l
Ethylbenzene	29 mg/l
Fluoranthene	42 μg/l

NPDES MONITORING PROGRAM

Campbell's NPDES permit monitoring program requires sediment 26. monitoring at three (3) Remote Reference Stations. The purpose of these reference stations is to ascertain background chemical constituent concentrations for the purposes of evaluating incremental increases in sediment pollutant concentrations. Reference Station Number 3 is the closest of the three Reference Stations to Campbell Shipyards. Like the monitoring stations at Campbell Shipyards, the Reference Station is subject to many common sources of bay pollutants such as heavy boat or ship traffic and storm drain runoff. The important and obvious distinction between the Reference Station and the Campbell Shipyards monitoring stations, is that the Reference Station is not subject to the discharge of wastes from any shipyard, boatyard or Naval facility operations. A partial summary of the Reference Station Number 3 values from the report titled "Campbell Marine, NPDES Permit, Marine Sediment Monitoring and Reporting, Fourth Semi-Annual Report, June 1994" is presented below. This report was prepared for Campbell Marine by Ecosystems Mgt. Assoc. Inc. and submitted to the Regional Board on June 29, 1994.

Summary of	Reference Station No. 3
Constituent	Average Values (mg/kg)
Arsenic Cadmium Chromium Copper Lead Mercury Nickel LPAH HPAH PCB PCT	6.18 0.238* 34.5 80.6 33.8 0.354* 9.97 3.74* 6.44* 0.0724* 4.61*

Summary of R	eference Station No. 3 (continued)
Constituent	Average Values (mg/kg)
TBT	0.005*
TPH (Total)	41.9*
Silver	0.618*
Zinc	147

*Calculated average values include some sample results that were below the detection level; one-half the detection level sample result was used in the calculation.

The Regional Board believes it is reasonable to use the average values for Reference Station No. 3 summarized above, for the purposes of evaluating incremental increases in bay sediment pollutant concentrations at Campbell Shipyards.

27. Campbell's NPDES permit also requires sediment monitoring of eleven (11) Stations in San Diego Bay at Campbell Shipyards (CMB01-11), and four stations, CMB-STD 01, 02, 03, and 04 each located at the outlet of four storm drains which are tributary to the San Diego Bay at the Campbell Shipyard site. One storm drain outfall is located in Campbell's immediate area (CMB-STD-03), and three storm drain outfalls are located outside of Campbell's immediate area (CMB-STD 01,02,04). Below is a partial summary of the average values of these monitoring Stations for the period December 1992 to June 1994.

Summary of	Campbell Stations CMB 01-11
Constituent	Average Values (mg/kg)
Arsenic	22.8
Cadmium	1.12
Chromium	143
Copper	961
Lead	238
Mercury	1.944
Nickel	24.6
LPAH	3.31'
HPAH	13.84 [†]
PCB	0.6072'
PCT	9.70'
TBT	1.201
TPH (Total)	99 . 1'
Silver	1.10
Zinc	1015

Data available only from stations CMB 01,04,08. *Calculated average values include some sample results that were below the detection level; one-half the detection level sample result was used in the calculation.

- 14 - •

Summary of Storm Drain	Stations-Avera	
Constituent	CMB-STD-03	CMB-STD-01,02,04
Arsenic	20.9	6.12
Cadmium	1.55	0.472
Chromium	162.5	28.5
Copper	722	119
Lead	283	110
Mercury	0.783	0.466
Nickel	37.2	5.91*
LPAH	no data	0.17*
HPAH	no data	1.05*
PCB	no data	0.0245*
PCT	no data	7.83*
TBT	0.061	0.045
TPH (Total)	no data	36.4*
Silver	1.1*	0.259*
Zinc	1372	264

'Data available only from station CMB-STD-01 *Calculated average values include some sample results that were below the detection level; one-half the detection level sample result was used in the calculation.

The NPDES monitoring data shows that all average constituent concentrations at Stations CMB 01-11 exceed the designated average background concentrations for Reference Station No. 3 except for low molecular weight PAHs. Storm Drains 1, 2 and 4 are tributary to the Campbell shipyard site but have a discharge point outside of the main area where major shipyard activities occurred. The outlet of Storm Drain 3 is located directly adjacent to areas where shipyard activities were conducted. The data indicates that constituent concentrations are significantly higher at Storm Drain 3 as compared to the other storm drains. The data indicates that the average constituent concentrations at Storm Drains 1, 2, and 4 exceed background values for cadmium, copper, lead, PCT, TBT and zinc. Average constituent concentrations markedly exceed background values at Storm Drain 3 for all constituent values. The higher concentrations at storm drain 3 are indicative of Campbell Shipyard activities and not storm water influence.

PTI TECHNICAL RÉPORTS

28. PTI Environmental Services prepared the following reports on behalf of Campbell Industries to determine appropriate remedial actions at the site:

Campbell Shipyards

Cleanup and Abatement Order No. 95-21

> a) "Study Proposal Campbell Shipyards Sediment Characterization - Phase 2" dated July 1990 was submitted to the Regional Board by Campbell Industries on July 16, 1990. This Study Proposal contains sediment data from samples taken by the Regional Board in 1989 and a 1989 Campbell Industries study.

- 16 -

- b) "Data Report, Campbell Shipyards, Sediment Characterization - Phase 2" Volumes 1 and 2 dated June 1991, for MARCO Seattle was submitted to the Regional Board by Campbell Industries on July 1, 1991. This Data Report summarizes additional sediment data collected during Phase 2 at Campbell Shipyards.
- c) "Campbell Shipyards Remedial Action Alternatives Analysis Report" (RAAAR) dated October 1993, for MARCO Seattle was submitted to the Regional Board by Campbell Industries on November 15, 1993. The purpose of the RAAAR is to summarize the results of the sediment studies referenced above and to identify and evaluate whether sediment remediation would be warranted prior to redevelopment of the site, also included are Remedial Alternatives.
- d) On October 13, 1994, Campbell Industries submitted a report entitled "Campbell Shipyards, Site Investigation and Corrective Action Report, Soil and Groundwater (SI/CAR)" dated October 1994, prepared by PTI Environmental Services. The purpose of the SI/CAR is to summarize the results of the soil and groundwater studies conducted at Campbell Shipyards and to identify and evaluate candidate remedial alternatives for the site prior to redevelopment.

PTI BAY SEDIMENT DATA

29. Below is a partial summary of the San Diego Bay sediment data contained in the July 1990 PTI report:

- 17 -

Cleanup and Abatement Order No. 95-21

Summary o	f	Sediment	Data	Collected	by	San	Diego	Regional
-		Water Qu	ality	Control B	loar	d, 1	989	

Constituents	Concentration Range (mg/kg)	Constituents	Concentration Range (mg/kg)
TOC	9,380 - 66,100	Lead	30.1 - 231 <0.763 - 2.62
PCB ² Arsenic	0.17 - 3.3 4.50 - 29.0	Mercury Nickel	8.60 - 20.9
Cadmium	<0.486 - 2.14	Silver	1.37 - 7.26
Chromium	40.2 - 257	Zinc TBT ³	245 - 902
Copper	194 - 1,190		1.2 - 13

Summary of Sediment Data Collected by CAMPBELL SHIPYARDS, 1989

Constituents	Concentration Range (mg/kg)	Constituents	Concentration Range (mg/kg)
Arsenic	7.30 - 107	Silver	< 1.00 - 4.90
Cadmium	2.60 - 23.4	Zinc	68.4 - 2,870
Chromium	6.00 - 369		
Copper	28.8 - 2,010	TBT ³	< 0.006 - 0.99
Lead	11.7 - 399	TPH ⁴	73 - 5,000
Mercury	< 0.280 - 3.90	LPAH⁵	0.340 - 7.70
Manganese	54.6 - 1,570	HPAH⁵	0.250 - 74.0
Nickel	6.30 - 41.5	PCB ²	0.053 - 7.10

= Undetected at level shown <

¹TOC = Total Organic Carbon

²PCB = Total Polychlorinated Biphenyls

³TBT = Tributyltin ⁴TPH = Total Petroleum Hydrocarbons ⁵LPAH = Total Low Molecular Weight Polycyclic Aromatic Hydrocarbons ⁶HPAH = Total High Molecular Weight Polycyclic Aromatic Hydrocarbons

30. San Diego Bay sediment samples from the June 1991 PTI report are summarized below:

BAY SEDIMENT SAMPLES

Constituent	CONCENTRATION RANGE at Reference Stations	CONCENTRATION RANGE at Site Stations
Arsenic	7.2 - 80.4 mg/kg	11.5 - 66.6 mg/kg
Cadmium	0.30 - 0.80 mg/kg	0.02 - 2.3 mg/kg
Chronīium(total)	43.0 - 142 mg/kg	35.0 - 480 mg/kg
Copper	55.0 - 179 mg/kg	75.0 - 2,500 mg/kg
Lead	27.1 - 128 mg/kg	60.9 - 1,100 mg/kg

Campbell Shipyards

	BAY SEDIMENT SAMPLES (CON	ntinued)			
Constituent	CONCENTRATION RANGE	CONCENTRATION RANGE			
conservations	at Reference	at Site Stations			
	Stations				
Mercury	0.18 - 0.74 mg/kg	0.11 - 3.05 mg/kg			
Nickel	14.0 - 25.0 mg/kg	14.0 - 70.0 mg/kg			
Silver	0.50 - 1.60 mg/kg	0.40 - 28.0 mg/kg			
Zinc	150 - 304 mg/kg	168 - 2,600 mg/kg			
Monobutyltin	17.8 - 96.9 µg/kg	7.56 - 537 µg/kg			
Dibutyltin	14.2 - 29.1 µg/kg	4.79 - 454 µg/kg			
Tributyltin	51.5 - 124 µg/kg	52.9 - 16,300 µg/kg			
Tetrabutyltin	4.44 - 22.0 µg/kg	0.969 - 7.3 µg/kg			
LPAH ¹	990 - 5,200 µg/kg	21 - 16,000 µg/kg			
HPAH ²	146 - 19,000 µg/kg	350 - 96,000 µg/kg			
Diesel fuel	18 - 28 mg/kg	17 - 130 mg/kg			
Petroleum oil	870 - 1,800 mg/kg	620 - 4,400 mg/kg			
Total PCBs ³	8.9 – 880 µg/kg	17 - 8,100 μg/kg			
Total PCTs ⁴	89 – 1,200 µg/kg	110 - 3,400 μg/kg			
LPAH = Total Low Molecular Weight Polycyclic Aromatic Hydrocarbons 'HPAH = Total High Molecular Weight Polycyclic Aromatic Hydrocarbons 'HPAH = Total High Molecular Weight Polycyclic Aromatic Hydrocarbons					

CENTMENT CAMPLES (continued)

- 18 -

'PCB = Total Polychlorinated Biphenyls
'PCT = Total Polychlorinated Terphenyls

- The data listed in the two preceding findings show that a 31. large majority of the constituent concentrations at the site exceed background levels at the NPDES monitoring program reference station No. 3.
- The PTI RAAAR report states that petroleum hydrocarbon and 32. polynuclear aromatic hydrocarbon contamination along the shoreline in the vicinity of Dry Docks 1 and 2, particularly the presence of oil and PCBs, suggests that oil underlying the site, and possibly deriving from the oil production and storage facilities located upland of the Campbell Shipyards facility, has leaked through the bulkhead and infiltrated the adjacent sediments.

PTI SEDIMENT QUALITY OBJECTIVES

There are currently no sediment quality objectives 33. established for use in California....Sediment quality objectives are currently under development by the State Board pursuant to Chapter 5.6 Section 13390 et. seq. of the California Water Code. In the absence of such objectives,

site-specific sediment quality objectives were developed by PTI, using the following methods:

- a) WATER QUALITY OBJECTIVES Determination of the limiting sediment concentration that would not cause California Enclosed Bays and Estuaries Plan water quality objectives to be exceeded. (Note - In 1994, the Bays and Estuaries Plan was rescinded, and is currently being redrafted by the California State Water Resource Control Board.)
- b) TOXICITY Determination of site specific advanced effects threshold (AET) sediment toxicity values. AET is defined as the sediment concentration of a contaminant above which statistically significant (P<0.05) adverse effects for a particular biological indicator are always expected relative to appropriate reference conditions. Sediment concentrations in excess of AET values may be indicative of historical and/or current shipyard waste discharges and may also adversely affect the water quality and beneficial uses of the water.
- 34. PTI's development of sediment quality objectives, based on conformance to the Bays and Estuaries Plan, required the determination of the relationship between the concentration of the chemical in water and the concentration of the chemical in sediments. Chemical concentrations in pore water were directly related to chemical concentrations in sediment, by the following two methods:
 - The direct measurement approach This approach was a) applied to copper, lead, zinc, and TBT. PTI reported that sediment/water concentration ratios varied at the different sampling stations, probably because the behavior of metals is controlled by complex set of processes, including complexation with dissolved ligands, varying affinities of different chemicals for different particle types and surfaces, and oxidation/reduction reactions. PTI also reports it is likely the measured pore metal water concentrations for copper, lead, zinc, and TBT are overestimates of actual concentrations because clean techniques were not used (or required) at the time samples were collected. -Recent guidance from EPA recommends that clean sample handling techniques be used for metal levels in the low $\mu q/l$ range. Otherwise, substantial contamination can

> occur resulting in measured concentrations that are higher than actual concentrations. This guidance was not in place at the time the samples were collected.

Derived partition coefficient - Sediment quality, for organic chemicals, used partition coefficient values derived from the scientific literature. These partition coefficients, and estimated sediment quality objectives are summarized below:

SEDIMENT QUALITY OBJECTIVES ESTIMATED FROM CALIFORNIA ENCLOSED BAYS AND ESTUARIES PLAN WATER QUALITY OBJECTIVES

Chemical	California Enclosed Bays and Estuaries Plan Water Quality Objectives (µg/L)	Partition Coefficient (L/kg sediment)	Estimated Sediment Qualit Objective (mg/k dry weight)	
Copper	2.9	3.4x10 ⁵	99	90
Lead	5.6	2.3x10 ⁶	13,	000
Zinc	86	6.6x10 ⁴	5,	700
TBT	0.005	7.2×10^{3}	0.033	
			Organic	Dry
		. L/kg Organic	Carbon	Weight
		Carbon (K _{oc})	(mg/kg)	(mg/kg)
PAH	0.031	6.3x104	1.9	0.039
PCB	0.00007	4.0x10 ⁵	0.03	0.0007

35. PTI's development of AET site-specific sediment quality objectives, presented below, were derived from observed relationships between biological data (i.e., sediment toxicity tests and in situ benthic infauna assessed and integrated into sediment quality objectives to define sitespecific cleanup levels.

b)

Chemical	Site Specific Sediment Quality Obj.
Copper	810
Lead	231
Zinc	820
Tributyltin	5.75
High molecular weight polycyclic aromatic hydrocarbon	44
Polychlorinated biphenyls	0.95
Total petroleum hydrocarbons	4,300

Summary of AET Site-specific values (mg/kg dry weight)

- 21 -

REGIONAL BOARD BAY SEDIMENT DATA CONCLUSIONS

- 36. Based on the PTI RAAAR report and Campbell Shipyard sediment data and reports described in previous findings the Regional Board concludes the following:
 - a) Copper and zinc share similar distribution patterns with elevated concentrations along the shoreline and adjacent to the dry docks. Concentrations decrease rapidly with increased distance from the site and typically reach background or near background levels just bayward of the docks and piers. The majority of copper and zinc in the bay sediments was caused by Campbell's shipbuilding and repair activities. Copper and zinc are key constituent of the paints used ion ship construction. Copper is also present at elevated concentrations in the blasting slag used in this construction and repair.
 - b) The concentration of lead in bay sediments is elevated with respect to background levels. Lead concentrations adjacent to the four storm drains at the site suggest that these storm drains may contribute lead to bay sediments. Discharges from the Campbell site have also contributed to elevated lead concentrations in bay sediments. Lead was a common constituent of paint used at the site. In addition, lead is present at elevated concentrations in upland soils at the site.

- Mercury distribution patterns are similar to those of c) copper and zinc, but display a much narrower range of concentrations. The highest concentrations are observed along the shoreline and adjacent to the dry docks. Concentrations of mercury decrease to near background levels just bayward of the piers and dry docks. Discharges from the Campbell site have contributed to elevated mercury concentrations in bay sediments. Mercury is not contained in any of the paint currently used at the site; however, it has been used historically in antifouling paints. Mercury concentrations adjacent to Storm drains 2 and 4 indicate that these storm drains have not contributed to the elevated mercury found in bay sediments at the site.
- d) The distribution pattern of TBT is similar to that of copper and zinc. The highest concentrations are found immediately adjacent to the dry docks, with some elevated concentration extending bayward of the site. The majority of TBT in the bay sediments was caused by Campbell's shipbuilding and repair activities. Discharges from the Campbell site have contributed to elevated TBT concentrations in bay sediments. TBT was present as a copolymer in the antifouling paint used at the site.
- Polynuclear Aromatic Hydrocarbons are present in crude e) oil, fuel oils, and crankcase oil. Combustion of this fuel creates contaminated particulates (soot) which falls back on land and may eventually be washed into the bay by storm runoff. Oil spills in San Diego Bay also contribute to elevated concentrations of PAH's in San Diego bay sediments. In general, elevated concentrations of Low Molecular Weight Polynuclear Aromatic Hydrocarbons (LPAH) and High Molecular Weight Polynuclear Aromatic Hydrocarbons (HPAH) are more localized than those of metals and are elevated along the Campbell site shoreline. LPAH concentrations are generally below background throughout the site with the exception of two locations, one location adjacent to the storm drain near the northern end of the Campbell shoreline and another location in the vicinity of the outlet of the large dry dock. HPAH elevated concentrations are generally located along the shipyard shoreline. The LPAH and HPAH concentrations along the shoreline in the vicinity of Dry Docks 1 and 2,

suggests that oil underlying the site has leaked through the bulkhead and infiltrated the adjacent bay sediments. Wastes generated at the site included bilge waste/ other oily wastewater, oils, lubricants, grease, and fuels. LPAH and HPAH concentrations adjacent to the storm drains indicate that these storm drains have not contributed significantly to LPAH and HPAH concentrations in the bay sediment.

- Concentrations of PCBs in bay sediments are above f) background levels along the Campbell shoreline. The higher PCB sediment concentrations (value grater than 1 mg/kg) were generally located in the area where shipyard activities were conducted. Ship hydraulic system and repair and paint application activities were conducted at Campbell. Wastes generated at the site included fresh and spent paint - sludges/ solvents/ thinners, and waste hydraulic oils. These wastes may have contained PCB's in the past. The PCBs may also have originated from the San Diego Gas and Electric facility described in Finding 7. PCB concentrations adjacent to the storm drains at the site indicate that these storm drains did not contribute significantly to PCB concentrations in the bay sediment.
- g) Total petroleum hydrocarbons (TPH) are elevated above background in the bay sediment along the Campbell site shoreline. Concentrations of TPH decrease to near background levels just bayward of the piers and dry docks. The sources of TPH are the same as described for PAH's.
- h) Waste discharges from Campbell Shipyards to San Diego Bay have occurred in violation of Order No. 85-01. It appears that the Best Management Practices plans employed by Campbell Industries were either inadequate or were being ineffectively implemented to prevent waste discharges to San Diego Bay.
- The contaminated bay sediments present at Campbell Shipyards have caused or threaten to cause a condition of pollution as described in California Water Code Section 13050. Bay sediment concentrations of copper, zinc, lead, tributyltin, high molecular weight polynuclear aromatic hydrocarbons (HPAH),polychlorinated biphenyls (PCB), and total petroleum hydrocarbons (TPH) exceed site specific AET

values and thus may adversely affect San Diego Bay beneficial uses.

PTI SOIL AND GROUND WATER DATA

- 24 -

37. Chemical concentrations in soil reported by PTI in the SI/CAR report are summarized below:

	•	· · · ·		Location of Maximum concentration		
Chemical	Detection Frequency	Concentration Range	Units	Station	Depth Horizon (ft bgs)	
TRPH	63/91	5 U - 37,000	mg/kg	B-6	1-1.5	
TPH	36/74	0.5 U - 9,000	mg/kg	B-25	3-3.5	
Naphthalene	10/26	500 U - 5,800,000	µg/kg	B-31-P	3-3.5	
Benzo[a]pyrene	16/26	170 U - 520,00	µg/kg	B-31-P	3-3.5	
Benzene	1/55	500 U - 1,200	µg/kg	MW - 5	7-7.5	
Toluene	7/55	5 U - 4,000	µg/kg	MW-5	7-7.5	
Ethylbenzene	4/55	5 Ū - 390	µg/kg	MW-5	7-7.5	
Xylene	5/55	10 U - 2,100	µg/kg	MW - 5	7-7.5	
1,2 - Dichlorethane	1/48	5 U - 6.1	µg/kg	MW-1-N	8-8.5	
Tetra- chloroethylene	1/48	5 U - 140	µg/kg	E-19	3-3.5	
PCBs	2/14	50 U - 1,800	µg/kg	B-31	3-3.5	
Lead	72/89	0.05 U - 8,300	mg/kg	B-20-P	5-5.5	
Copper	57/58	0.1 U - 1,200	mg/kg	B-38	1-1.5	
Zinc	54/54	3.2 - 4,300	mg/kg_	B-27	1-1.5	

Chemical Concentrations in soil

38. The PTI SI/CAR report identified seven major soil contamination areas:

 a) The south parking lot had total petroleum hydrocarbon soil contamination greater than 1,000 mg/kg at borings B-24, B-25, B-25-P, B-26, and B-42. The vertical extent of elevated petroleum hydrocarbon concentrations extends from the ground surface down to the shallow groundwater surface. The soils in the south parking lot and near MW-5 had detectable concentrations of benzene, toluene, ethylbenzene, and xylene (BTEX) compounds. PTI reports that the south parking lot was a former tank farm facility owned by General Petroleum Company from at least 1939 to 1956. The tank farm may have been the source of this contamination.

- b) The east parking lot had total petroleum hydrocarbon soil contamination greater than 1,000 mg/kg at borings B-31-P, B-32-P, and well MW-1-N. This area also had detectable concentrations of PAHs. Naphthalene, a PAH, was detected as high as 5,800,000 μ g/kg at boring B-31-PAHs were also detected at Boring B-42. 1,2-Ρ. Dichloroethane was detected in MW-1-N soils at 6.1 μ g\kg. Possible sources of PAH's in this area include the City of San Diego garbage disposal plant, other machining companies, and truck repair facilities. Campbell Machine Company, had facility structures that occupied the east parking lot area from the early 1900s to the 1930s. San Diego Unified Port District (SDUPD) owns and operates a maintenance facility adjacent to the east parking lot.
- c) The paint shop/sand blasting area had total petroleum hydrocarbon soil contamination greater than 1,000 mg/kg at boring B-19. PCB was detected in two boreholes near a transformer substation. Soils at B-35 near an electrical and telephone vault and weld shop and B-31 near the paint shop sand blasting area had PCB concentrations of 470 μ g/kg and 1800 μ g/kg respectively. Tetrachloroethylene was detected in B-19 soils at 140 μ g/kg.
- d) A site near the Coast Guard recovery well had total petroleum hydrocarbon soil contamination greater than 1,000 mg/kg at borings B-15 and B-17.
- e) A site along the seawall near the pipe shop area had total petroleum hydrocarbon soil contamination greater than 1,000 mg/kg at borings B-6 and B-37.
- f) A site in the vicinity of well MW-5 had total petroleum hydrocarbon soil contamination greater than 1,000 mg/kg at borings B-29.
- g) A site near the parts warehouse along Harbor Street had total petroleum hydrocarbon soil contamination creater

> than 1,000 mg/kg at borings B-6-P and CS21. Lead, copper, and zinc were found at elevated concentrations in the shallow soils beneath and northwest of the parts warehouse. Campbell reports that lead affected soils may be due to historical uses, including spreading ash from a City of San Diego incinerator that operated in this area.

- 39. The concentrations of all metals that exceeded background and all organic compounds were compared by PTI with riskbased concentrations for industrial soils derived using USEPA methods. PTI found that six of the carcinogenic PAH compounds in soil exceeded the risk based concentration level. PAH compounds are known toxic constituents of total petroleum hydrocarbons. Based on a review of the soil TPH data, the hydrocarbon identification analysis, risk based soil PAH concentrations, and site characteristics, the following site-specific cleanup levels were proposed by PTI:
 - a) PAHs 3.9 mg/kg for toxic equivalent concentrations (TECs) of benzo[a]pyrene.
 - b) Total petroleum hydrocarbons 1000 mg/kg.
- 40. The PTI SI/CAR report summarized the nature and extent of the site ground water contamination as follows:
 - a) Petroleum hydrocarbons PTI reports that Ninyo & Moore performed an investigation of the Campbell shipyards site in 1989. According to this investigation total petroleum hydrocarbons (TPH) concentrations in ground water samples from monitoring wells on the neighboring San Diego Unified Port District (SDUPD) maintenance shop had TPH concentrations ranging from undetected (at 50 μ g/l) to 1,560 μ g/l in MW-9-N immediately upgradient of the east parking lot. Later investigations by Thorne (1990) and Park (1991) indicated that none of the wells they sampled had detectable quantities of petroleum hydrocarbons. TPH was not analyzed during PTI's resampling of site wells in 1993.
 - b) PAH During the December 1993 sampling by PTI, PAHs were detected in three wells at or near the East parking lot. On the Campbell site the two wells were MW-1-N (Naphthalene 600 μ g/l, Acenaphthene 15 μ g/l, and Acenaphthylene 40 μ g/l) and MW-2-N (Naphthalene 34 μ g/kg). Adjacent to the east parking lot on the SDUPD

EHC 005109

maintenance shop the third well with PAHs was MW-9-N (Acenaphthene 20 μ g/l, Fluoranthene 25 μ g/l, Pyrene 35 μ g/l, Benzo [b,k], fluoranthene 11 μ g/l, and Benzo [g,h,i], perylene 10 μ g/l).

- c) BTEX and VOCs During the December 1993 sampling by PTI, seven wells had detectable concentrations of BTEX compounds; four of these wells are on the Campbell Shipyards site. MW-1-P, MW-2-N, and MW-6 had benzene concentrations of 660 μ g/l, 4 μ g/l, and 2 μ g/l, respectively, and MW-1-P had ethylbenzene concentration of 47 μ g/l. In addition, cis-1,2-dichloroethene was detected in MW-8-N, MW-1-P, MW-2-N, and MW-1 at concentrations ranging from 5 to 78 μ g/l. Chlorobenzene was detected in MW-6 at 14 μ g/l and 1,2dichlorethane was detected in two offsite wells, MW-3-N and MW-9-N, at 1 μ g/l.
- d) Pesticides/PCBs Pesticides and PCBs were not detected in ground water by Park in 1991.
- e) Metals Samples from wells MW-8-N, MW-3, and MW-4 were analyzed for dissolved lead, copper, and zinc by PTI in 1993. None of the metals were detected (at a detection limit of 0.5 mg/l) during this round of sampling.
- f) Free product Floating petroleum product was measured in two site wells MW-5 and the Coast Guard recovery well. Floating product samples were analyzed for hydrocarbon identification, BTEX, VOCs, and semivolatile organic compounds (SVOCs). The results of the hydrocarbon identification indicated that 94 percent of the MW-5 sample and 25 percent of the Coast Guard recovery well sample were diesel-range hydrocarbons. No gasoline or heavier oil-range hydrocarbons were identified in the samples.

REGIONAL BOARD GROUND WATER AND SOIL DATA CONCLUSIONS

- 41. Based on review of the PTI, Regional Board and Campbell Shipyard soil and ground water data and reports described in previous findings the Regional Board finds and concludes the following:
 - a) Elevated concentration of total petroleum hydrocarbon (TPH) and polynuclear aromatic hydrocarbons (PAHs) in soil and ground water indicate that historic activities

> in the east parking lot by Campbell Machine Company, the adjacent San Diego Unified Port District (SDUPD) maintenance facility, a City of San Diego garbage disposal plant, other machining companies, and truck repair facilities may have contaminated ground water under the east parking lot of the site.

- b) On-site data indicate that soil contaminants in the east parking lot are degrading and not migrating toward the bay.
- c) The soils in the south parking lot had elevated concentrations of BTEX compounds, PAHs and TPH. Activities at a former tank farm owned by General Petroleum Company from at least 1939 to 1956 may have contaminated soils in the south parking lot.
- Two site wells along the seawall, MW-5 and the Coast d) Guard recovery well, contain floating product. Adjacent wells within 200 feet along the seawall do not contain floating product, suggesting that the two areas are localized and that floating product is not a sitewide problem. Analyses of floating product in the two wells indicate that the product is primarily diesel fuel with some probable mixing with a heavier hydrocarbon fuel, especially in the Coast Guard recovery well. Analytical results also suggest that some degradation of the diesel fuel has occurred in both areas. Most of the diesel-type fuels in these wells may have come from abandoned diesel pipelines that cross the site. The floating product in the recovery well may also be a mixture of other hydrocarbons that have migrated from the former General Petroleum Company tank farm area (the south parking lot), Campbell Shipyard on-site activities involving use of fuel products, or from other sources that could not be identified from the available historical data.
- e) The contaminated soil and ground water present at Campbell Shipyards have caused or threaten to cause a condition of pollution as described in California Water Code Section 13050 because:
 - (1) Floating product on the shallow ground water surface is a potential ongoing source of dissolved or pure-phase releases of petroleum hydrocarbon contamination to the bay if left in place.

- (2) Contaminated soils and ground water containing TPH, PAHs, and BTEX compounds near the bulkhead threaten to cause applicable bay water quality target values to be exceeded. The contaminated soil and ground water has also contributed to elevated concentration of TPH and PAHs in bay sediments adjacent to the shoreline.
- (3) The maximum detected concentrations for six of the carcinogenic PAHs (benzo[a]pyrene, benz[a]anthracene, benzo[b]fluoranthene, chrysene, dibenzo[a,h]anthracene, and indeno[1,2,3cd]pyrene) were higher than the human health riskbased concentrations for contaminated soil ingestion and dermal exposure developed by US EPA.

ALTERNATIVE CLEANUP LEVELS

42. Several alternative bay sediment cleanup levels for the site were evaluated by PTI including (1) no cleanup (with reliance upon natural recovery processes), (2) cleanup to background levels, (3) cleanup to site specific levels, (4) two intermediate cleanup levels between background and the site specific AET objective, and (5) cleanup to levels to conform with Bays and Estuaries water quality objectives. The specific alternative cleanup levels are summarized below.

	Alternative	e Sedimen	t Cleanu	p Levels	(mg/kg)	
Con- stituent	Regional Board Background	Mid Level Cleanup Obj.	PTI LAET* Site- Specific Obj. with safety factor	PTI LAET Site- Specific Obj.	PTI LAET Mid Level Site- Specific Obj.	PTI 2nd LAET Site- Specific Obj.
Copper	. 81	445.3	729	810	1,130	1,450
Zinc	147	483.5	738	820	1,460	2,100
TBT	0.005	2.88	5.18	5.75		
Mercury	0.35	-	-	-		
Lead	34	132.4	207.9	231	365	500
PAH	-	-	39.6	44		
PCB	0.07	0.51	0.855	0.95		
TPH	42	2170.95	3870	4300		
+ TTTC +	TART Lowort	apparent	offorts th	reshold de	veloped by	דיים

Iternative Sediment Cleanup Levels (mg/kg)

*PTI LAET - Lowest apparent effects threshold developed by PTI.

43. PTI considered several alternatives for attaining the various alternative cleanup levels. Offsite confined aquatic disposal was rejected because it was considered highly unlikely that a suitable location would be found within San Diego Bay, and the costs associated with transporting the sediment to the open ocean would be excessive. The natural recovery alternative was rejected by the Regional Board because several of the sediment contaminants at the site are metals and do not biodegrade. These alternatives and costs are summarized below:

5	SUMMARY OF	ESTIMATED	REMEDIA	AL ACTION	COST (i	n Milli	on \$)
				Cleanur	to		
Alternative		Regional Board Back- ground	Mid Level Cleanup Obj.	PTI LAET* Site- Specific Obj. with safety factor	PTI LAET Site- Specific Obj.	PTI LAET Mid Level Site- Specific Obj.	PTI 2nd LAET Site- Specific Obj.
A	Natural Recovery	\$0.07	\$0.07	\$0.07	\$0.07	\$0.07	\$0.07
в	Cap in Place	\$6.7	\$4.5	. \$1.7	\$1.1	\$0.38	\$0.34
С	Hydraulic Dredging	\$27	\$19	\$7.6	\$4.6	\$1.13	\$0.95
D	Mechanical Dredging	\$24	\$17	\$6.7	\$4.1	\$1.01	\$0.85
E	Stabiliza- tion with Offsite Disposal	\$38	\$27	\$11	\$6.4	\$1.56	\$1.3

*PTI LAET - Lowest apparent effects threshold developed by PTI.

The estimated area and volume of contaminated sediment are described below;

ARE	EA AN	D VOLUME	ESTIMATES	5 FOR	CANDIDATE	CLEANUP	SCENARIOS
					Area		Volume
	Cleanup Scenario (acres) (cubic yards						
1.	Bacl	ground			32		100,000
2. Mid-level 20 73,0						73,000	
З.	PTI LAET* with Safety				6.8 28,000		28,000
4.		LAET		- `	4.2		17,000
5.	PTI	LAET Mid	i-level	•	• 1.1		3,700
6.		2nd LAET			0.9		3,000
*PTI	LAET	- Lowest	apparent	effec	ts threshol	d develop	ped by PTI.

- 30 -