,1-16

State of California State Water Resources Control Board DIVISION OF WATER RIGHTS P.O. Box 2000, Sacramento, CA 95812-2000

STATE WATER RESOURCES . CONTROL BOARD

Info: (916) 341-5300, FAX: (916) 341-5400, Web: http://www.waterboards.da.gow/waterrightsn: 0.7

PETITION FOR INSTREAM FLOW DEDICATION WATER RIGHTS

(WATER CODE 1707)

SACRAMENTO

This type of petition is only for projects to preserve or enhance wetlands habitat, fish and wildlife resources, or recreation in or on the water (See Water Code section 1707).

Application ______ Permit _____ License _____ Statement* X SEE ATTACHMENT 1

*For pre-1914 appropriative rights and/or riparian rights - provide an attachment describing the basis of right (points of diversion, place of use, quantities and season of diversion, date of origination, map of point of diversion and place of use (Cal. Code Regs., tit. 23, § 715, et seq.)). Also, if the right has been verified by a court, provide a copy of the court ruling.

I (we) hereby petition for instream flow dedication as shown on the accompanying map and described as follows:

Upstream Location of Flow Dedication Reach of Stream: (Give coordinate distances in California Coordinates, NAD 83, or other ties as allowed by Cal. Code Regs., tit. 23, § 715. Also provide the 40-acre subdivision in which the upstream location of flow dedication reach is located.)

NAD 83 ZONE 10N 548428.029e 4604675.399n NW 1/4 NW 1/4 SEC. 10, T. 43 N., R. 5 W., M.D.B.& M.

Downstream Location of Flow Dedication Reach of Stream:

AT THE USGS GAGE #11517500 (SHASTA RIVER NEAR YREKA, CA): NAD83 10N 534025.088e 4630969.301n

List the quantities dedicated to instream flow in cubic feet per second:

Jan	Feb	Mar	April	May	June	July	Aug	Sept	Oct	Nov	Dec
- Juli			4	4	4	4	4	4			

Will the dedicated flow be diverted from the stream for consumptive use at a downstream location? If so, provide the location and the quantities of flow that will be diverted from the stream. The information for the point of diversion should be provided in California Coordinates, NAD 83, or other ties as allowed by Cal. Code Reg., tit. 23, § 715:

Are there any persons taking water from the stream in the instream flow dedication reach? _____YES

If so, list the name and addresses of the persons taking water from the stream in this stream reach.

SEE ATTACHMENT 2, TABLE 2

THIS CHANGE DOES NOT INVOLVE AN INCREASE IN THE AMOUNT OF THE APPROPRIATION OR SEASON OF USE. I (we) declare under penalty of perjury that the above is true and correct to the best of my (our) knowledge and belief.

Dated	July 16.	, 20 <u>12</u> at	SISKIYOU COUNTY	, California
(J. Mice	Am	- 530-926	-3199
	Signature(s))	Telephone No.	,

NOTE: All petitions must be accompanied by the **fee** (see fee schedule at <u>www.waterboards.ca.gov/waterrights</u>), made payable to the State Water Resources Control Board (State Water Board) and an **\$850** fee made payable to the Department of Fish and Game must accompany the petition. Separate petitions are required for each water right. Separate State Water Board fees are required if both a change and time extension petition are being filed.

California Environmental Protection Agency

State Water Resources Control Board DIVISION OF WATER RIGHTS

P.O. Box 2000, Sacramento, CA 95812-2000

Info: (916) 341-5300, FAX: (916) 341-5400, Web: http://www.waterboards.ca.gov/waterrights

ENVIRONMENTAL INFORMATION FOR PETITIONS*

* Required for all petitions, including change petitions, time extension petitions, wastewater change petitions and instream flow dedication petitions.

Before the State Water Resources Control Board (State Water Board) can approve a petition, the State Water Board must consider the information contained in an environmental document prepared in compliance with the California Environmental Quality Act (CEQA). This form is not a CEQA document. If a CEQA document has not yet been prepared, a determination must be made of who is responsible for its preparation. As the petitioner, you are responsible for all costs associated with the environmental evaluation and preparation of the required CEQA documents. Please answer the following questions to the best of your ability and submit any studies that have been conducted regarding the environmental evaluation of your project. If you need more space to completely answer the questions, please number and attach additional sheets.

1. DESCRIPTION OF PROPOSED CHANGES OR WORK REMAINING TO BE COMPLETED

For a petition to change, provide a description of the proposed changes to your project including, but not limited to, type of construction activity, structures existing or to be built, area to be graded or excavated, increase in water diversion and use (up to the amount authorized by the permit), changes in land use, and project operational changes, including changes in how the water will be used. For a petition for extension of time, provide a description of what work has been completed and what remains to be done. Include in your description any of the above elements that will occur during the requested extension period.

SEE ATTACHMENT 2	
· · · · · · · · · · · · · · · · · · ·	

See Attachment No. 2COUNTY PERMITS

3.

Person contacte	ea:N	r public works department /A	Date of contact:	N/A
Department:	N/A		Telephone: () N/A
County Zoning I	Designation:			
		N/A		
DOI014.		for your project? YES		
General plan	change COth	it □ Watercourse □ O er (explain):	bstruction permit	□ Change of zoning
. Have vou obtain	ed any of the rec	uired permits described a	bove? I YES R	1 NO
If YES, provide a	a complete conv	of each permit obtained		
TATE/FEDERAL	ent No L PERMITS AN	of each permit obtained.	N/A	
☐ See Attachm TATE/FEDERAI Check any addi ☐ Federal Ene ☐ Soil Conserv Board ☐ Coastal Con	L PERMITS AN tional state or fe rgy Regulatory C ation Service	of each permit obtained.	N/A your project: st Service □ Bur s (Div. of Safety o Other (specify)	eau of Land Manageme of Dams) ⊡ Reclamatio
☐ See Attachm TATE/FEDERAI Check any addi ☐ Federal Ene ☐ Soil Conserv Board ☐ Coastal Con	L PERMITS AN tional state or fe rgy Regulatory C ation Service I nmission I Stat	of each permit obtained.	N/A your project: st Service □ Bur s (Div. of Safety o Other (specify) the following infor	eau of Land Manageme of Dams) □ Reclamatio mation:
☐ See Attachm TATE/FEDERAI Check any addi ☐ Federal Ene ☐ Soil Conserv Board ☐ Coastal Con	L PERMITS AN tional state or fe rgy Regulatory C ation Service	of each permit obtained. ID REQUIREMENTS deral permits required for Commission □ U.S. Fore] Dept. of Water Resource te Lands Commission □ — permit is required, provide	N/A your project: st Service □ Bur s (Div. of Safety o Other (specify)	eau of Land Manageme of Dams) □ Reclamatio mation:
☐ See Attachm TATE/FEDERAI Check any addi ☐ Federal Ene ☐ Soil Conserv Board ☐ Coastal Con	L PERMITS AN tional state or fe rgy Regulatory C ation Service I nmission I Stat	of each permit obtained.	N/A your project: st Service □ Bur s (Div. of Safety o Other (specify) the following infor	eau of Land Manageme of Dams) □ Reclamatio mation:
☐ See Attachm TATE/FEDERAI Check any addi ☐ Federal Ene ☐ Soil Conserv Board ☐ Coastal Con	L PERMITS AN tional state or fe rgy Regulatory C ation Service I nmission I Stat	of each permit obtained.	N/A your project: st Service □ Bur s (Div. of Safety o Other (specify) the following infor	eau of Land Manageme of Dams) □ Reclamatio mation:
☐ See Attachm TATE/FEDERAI Check any addi ☐ Federal Ene ☐ Soil Conserv Board ☐ Coastal Con	a complete copy bent No. L PERMITS AN itional state or fe rgy Regulatory C vation Service nmission D Stat cy from which a p PERMIT TYPE	of each permit obtained.	N/A your project: st Service □ Bur s (Div. of Safety o Other (specify) the following infor	eau of Land Manageme of Dams) □ Reclamatio mation:

	See	Attachment	No.	
--	-----	------------	-----	--

d. Have you contacted the California Department of Fish and Game concerning your project? XYES

If YES, name and telephone number of contact: MARK PISANO - 530-842-9322

4. ENVIRONMENTAL DOCUMENTS

a. Has any California public agency prepared an environmental document for your project? NO

If YES, submit a copy of the latest environmental document(s) prepared, including a copy of the notice of determination adopted by the California public agency. Public agency:

- b. If NO, check the appropriate box and explain below, if necessary:
 - □ The petitioner is a California public agency and will be preparing the environmental document.*
 - I expect that the State Water Board will be preparing the environmental document.**
 - I expect that a California public agency other than the State Water Board will be preparing the environmental document.* Public agency:

□ See Attachment No.

Note: When completed, submit a copy of the final environmental document (including notice of determination) or notice of exemption to the State Water Board, Division of Water Rights. Processing of your petition cannot proceed until these documents are submitted.

Note: CEQA requires that the State Water Board, as Lead Agency, prepare the environmental document. The information contained in the environmental document must be developed by the petitioner and at the petitioner's expense under the direction of the State Water Board, Division of Water Rights.

5. WASTE/WASTEWATER

a. Will your project, during construction or operation, (1) generate waste or wastewater containing such things as sewage, industrial chemicals, metals, or agricultural chemicals, or (2) cause erosion, turbidity or sedimentation?

□ YES Ø NO

If YES, or you are unsure of your answer, explain below and contact your local Regional Water Quality Control Board for the following information (See instruction booklet for address and telephone no.):

See Attachment No.

b. Will a waste discharge permit be required for your project?
YES X NO

Person contacted: _____ Date of contact: _____

c. What method of treatment and disposal will be used?

See Attachment No. 6. ARCHEOLOGY a. Have any archeological reports been prepared on this project?

YES XNO b. Will you be preparing an archeological report to satisfy another public agency? c. Do you know of any archeological or historic sites located within the general project area? □ YES X NO If YES, explain: See Attachment No.

7. ENVIRONMENTAL SETTING

Attach <u>two</u> complete sets of color photographs, clearly dated and labeled, showing the vegetation that exists at the below-listed three locations. For time extension petitions, the photographs should document only those areas of the project that will be impacted during the requested extension period.

- Along the stream channel immediately downstream from the proposed point(s) of diversion.
- Along the stream channel immediately upstream from the proposed point(s) of diversion.
- At the place(s) where the water is to be used.

8. CERTIFICATION

I hereby certify that the statements I have furnished above and in the attachments are complete to the best of my ability and that the facts, statements, and information presented are true and correct to the best of my knowledge.

____Signature:_____ Date:

Attachment 1 to Accompany the Petition for Change Instream Flow Dedication (Water Code 1707) For Water Rights within the Shasta River Adjudication and Decree 7035, 1932 RE: Diversion No. 243, Little Springs Creek (4.0 cfs) The Nature Conservancy

Description of the basis of the water right associated with Point of Diversion #243

- 1. Cover page for Shasta River Adjudication and Decree 7035, 1932 (1 page)
- 2. Pages 120-121, paragraph 235 of Shasta River Adjudication and Decree, describing water rights associated with Point of Diversion #243 (2 pages)

State of California Department of Public Works

Martin Strand

ţ

Publications of the Division of Water Resources Edward Hyatt, State Engineer

SHASTA RIVER ADJUDICATION PROCEEDING

JUDGMENT AND DECREE

In the Matter of the Determination of the Relative Rights, Based Upon Prior Appropriation, of the Various Claimants to the Waters of Shasta River and its tributaries, in Siskiyou County, California. No. 7035.

Decree entered December 30, 1932

in Judgment Book 12, page 189.

Springs at a point (designated on Division of Water Rights Map as Diversion 241) which bears approximately N. O^o 30' W., approximately 1420 feet distant from the south quarter corner of Sec. 3, T. 43 N., R. 5 W., M.D.B. & M., being within the NE¹/₄ SW¹/₄ of said Sec. 3, through the Louie-Rose Ditch, and/orat a point(designated on Division of Water Rights Map as Diversion 242) which bears approximately N. O^o 30' W., approximately 1420 feet distant from the south quarter corner of Sec. 3, T. 43 N., R. 5 W., 1420 feet distant from the south quarter corner of Sec. 3, T. 43 N., R. 5 W., 1420 feet distant from the south quarter corner of Sec. 3, T. 43 N., R. 5 W., M.D.B. & M., being within the NE¹/₄ SW¹/₄ of said Sec. 3, through the Coonrod Ditch, and said water to be used for the irrigation of the follow-ing described lands:

5.6 acres in the $SW_{\frac{1}{2}}^{1}$ $SW_{\frac{1}{2}}^{1}$, Sec. 3, T. 43 N., R. 5 W., M.D.B. & M. 16.4 acres in the NET SWT, Sec. 3, T. 43 N., R. 5 W., M.D.B. & M. 26.9 acres in the NW_{4}^{1} SW_{4}^{1} , Sec. 3, T. 43 N., R. 5 W., M.D.B. & M. 26.2 acres in the $NW_{\frac{1}{4}}^{\frac{1}{4}} NW_{\frac{1}{4}}^{\frac{1}{4}}$, Sec. 3, T. 43 N., R. 5 W., M.D.B. & M. 31.2 acres in the $SW_{\frac{1}{4}}^{1}$ $NW_{\frac{1}{4}}^{1}$, Sec. 3, T. 43 N., R. 5 W., M.D.B. & M. 2.1 acres in the SE $\frac{1}{4}$ NW $\frac{1}{4}$, Sec. 3, T. 43 N., R. 5 W., M.D.B. & M. 4, T. 43 N., R. 5 W., M.D.B. & M. 36.3 acres in the NE_{4}^{1} NE_{4}^{1} , Sec. 24.1 acres in the NW_{4}^{I} NE_{4}^{I} , Sec. 4, T. 43 N., R. 5 W., M.D.B. & M. 31.8 acres in the SW4 NE4, Sec. 4, T. 43 N., R. 5 W., M.D.B. & M. 31.4 acres in the SET NET, Sec. 4, T. 43 N., R. 5 W., M.D.B. & M. 21.9 acres in the NET SET, Sec. 4, T. 43 N., R. 5 W., M.D.B. & M. 9.9 acres in the NW_{4}^{T} SW4, Sec. 4, T. 43 N., R. 5 W., M.D.B. & M. 26.1 acres in the SW_{4}^{1} SE_{4}^{1} , Sec. 4, T. 43 N., R. 5 W., M.D.B. & M. 24.9 acres in the SE^{$\frac{1}{4}$} SE^{$\frac{1}{4}$}, Sec. 4, T. 43 N., R. 5 W., M.D.B. & M. 3.5 acres in the NET NWT, Sec. 4, T, 43 N., R. 5 W., M.D.B. & M. 17.2 acres in the SE₁ NW₄, Sec. 4, T, 43 N., R. 5 W., M.D.B. & M. 23.7 acres in the NE₁ SW₄, Sec. 4, T. 43 N., R. 5 W., M.D.B. & M. 18.7 acres in the SWI SWI, Sec. 4, T. 43 N., R. 5 W., M.D.B. & M. 16.1 acres in the SE4 SW4, Sec. 4, T, 43 N., R. 5 W., M.D.B. & M. 22.5 acres in the NW SEA, Sec. 4, T. 43 N., R. 5 W., M.D.B. & M. 6.3 acres in the $NE_{\frac{1}{4}}^{\frac{1}{4}}$ SE¹₄, Sec. 5, T. 43 N., R. 5 W., M.D.B. & M. 13.8 acres in the SE_4^1 SE_4^1 , Sec. 5, T. 43 N., R. 5 W., M.D.B. & M. 15.2 acres in the SE¹/₄, Sec. 33, T. 44 N., R. 5 W., M.D.B. & M. 0.1 acre in the SW_4^{1} SE₄, Sec. 33, T. 44 N., R. 5 W., M.D.B. & M. 451.9 acres--Total,

provided, however, that when said 10.00 cubic feet per second, or any part thereof, is not required for the irrigation of said lands, then such amount or amounts of water not necessary for the irrigation of said lands shall not be withdrawsn from said Big Springs and wasted into Big Springs Creek but shall remain in said Big Springs subject to utilization by and delivery to later appropriators on the stream system to the extent of their appropriative rights as fixed in and by this decree.

235. JOHN LOUIE, MANUEL LOUIE AND FRANK LOUIE,

jointly, are entitled to divert from the natural or developed flow of Little Spring, through the Louie Little Spring Dennis Ditch,

4.00 CUBIC FEET PER SECOND--PRIORITY JUNE 15, 1891, or as much thereof as they directly apply to beneficial use for the purpose hereinafter set forth, during the period between April first and October first of each year; said water to be diverted from said Little Spring at a point (designated on Division of Water Rights Map as Diversion 243) which bears S. 2° 30' E., approximately 1240 feet distant from the northwest corner of Sec. 10, T. 43 N., R. 5 W., M.D.B. & M., being within the NW_4^1 NW_4^1 of said Sec. 10, and said water to be used for the irrigation of the following described lands:

1.9 acres in the NE¹/₄ NE¹/₄, Sec. 9, T. 43 N., R. 5 W., M.D.B. & M. 1.7 acres in the SW¹/₄ NE¹/₄, Sec. 9, T. 43 N., R. 5 W., M.D.B. & M. 23.1 acres in the SE¹/₄ NE¹/₄, Sec. 9, T. 43 N., R. 5 W., M.D.B. & M. 1.5 acres in the SE¹/₄ NM¹/₄, Sec. 9, T. 43 N., R. 5 W., M.D.B. & M. 27.4 acres in the NE¹/₄ SW¹/₄, Sec. 9, T. 43 N., R. 5 W., M.D.B. & M. 3.4 acres in the NM¹/₄ SW¹/₄, Sec. 9, T. 43 N., R. 5 W., M.D.B. & M. 19.4 acres in the SW¹/₄ SW¹/₄, Sec. 9, T. 43 N., R. 5 W., M.D.B. & M. 30.9 acres in the SE¹/₄ SW¹/₄, Sec. 9, T. 43 N., R. 5 W., M.D.B. & M. 33.3 acres in the NE¹/₄ SE¹/₄, Sec. 9, T. 43 N., R. 5 W., M.D.B. & M. 33.3 acres in the SW¹/₄ SE¹/₄, Sec. 9, T. 43 N., R. 5 W., M.D.B. & M. 29.7 acres in the SW¹/₄ SE¹/₄, Sec. 9, T. 43 N., R. 5 W., M.D.B. & M. 33.3 acres in the NW¹/₄ SE¹/₄, Sec. 9, T. 43 N., R. 5 W., M.D.B. & M. 29.7 acres in the NW¹/₄ SE¹/₄, Sec. 9, T. 43 N., R. 5 W., M.D.B. & M. 29.7 acres in the SW¹/₄ SE¹/₄, Sec. 10, T. 43 N., R. 5 W., M.D.B. & M. 29.7 acres in the NW¹/₄ NW¹/₄, Sec. 10, T. 43 N., R. 5 W., M.D.B. & M. 29.7 acres in the NW¹/₄ NW¹/₄, Sec. 10, T. 43 N., R. 5 W., M.D.B. & M.

236. JOHN LOUIE, MANUEL LOUIE AND FRANK LOUIE,

jointly, are entitled to divert from the natural flow of Little Spring Creek, through the Louie Little Spring Middle South Ditch, 0.50 CUBIC FOOT PER SECOND--PRIORITY APRIL 1, 1893, or as much thereof as they directly apply to beneficial use for the purpose hereinafter set forth, during the period between April first and October first of each year; said water to be diverted from said Little 'Spring Creek at a point (designated on Division of Water Rights Map as Diversion 244) which bears approximately N. 20° 30' E., approximately 2860 feet distant from the south quarter corner of Sec. 9, T. 43 N., R. 5 W., M.D.B. & M., being within the NW1 SE1 of said Sec. 9, and said water to be used for the irrigation of the following described Lands:

4.9 acres in the SW1 NE1, Sec. 9, T. 43 N., R. 5 W., M.D.B. & M. <u>11.8</u> acres in the SE1 NW1, Sec. 9, T. 43 N., R. 5 W., M.D.B. & M. <u>16.7</u> acres-Total.

237. JOHN LOUIE, MANUEL LOUIE AND FRANK LOUIE,

jointly, are entitled to divert from the natural flow of Little Spring Creek, through the Louie Little Spring North Ditch, 1.15 CUBIC FEET PER SECOND--PRIORITY APRIL 11, 1892, or as much thereof as they directly apply to beneficial use for the purpose hereinafter set forth, during the period between April first and October first of each year; said water to be diverted from said Little Spring Creek at a point (designated on Division of Water Rights Map as Diversion 245) which bears approximately S. 31° 30' W., approximately 3170 feet distant from the northeast corner of Sec. 9, T. 43 N., R. 5 W., M.D.B. & M., being within the SWH NEH of said Sec. 9, and said water to be used for the irrigation of the following described lands:

21.0 acres in the NW¹/₄ NE¹/₄, Sec. 9, T. 43 N., R. 5 W., M.D.B. & M. 6.1 acres in the SW¹/₄ NE¹/₄, Sec. 9, T. 43 N., R. 5 W., M.D.B. & M. 20.2 acres in the NE¹/₄ NW¹/₄, Sec. 9, T. 43 N., R. 5 W., M.D.B. & M. 2.0 acres in the SE¹/₄ NW¹/₄, Sec. 9, T. 43 N., R. 5 W., M.D.B. & M. 49.3 acres-Total.

Attachment 2 to Accompany the Petition for Change Instream Flow Dedication (Water Code 1707) For Water Rights within the Shasta River Adjudication and Decree 7035, 1932 RE: Diversion No. 243, Little Springs Creek (4.0 cfs) The Nature Conservancy

Project Description

Little Springs Creek is a spring sourced tributary to Big Springs Creek that flows into the Shasta River at River Mile 33.5, providing essential cold water flows and cold water habitat for coho salmon, Chinook salmon, and steelhead trout. 4.0 cubic feet per second (cfs) may be diverted from Diversion Point #243, pursuant to the Shasta River Adjudication and Decree (Decree) in Siskiyou County, California.¹ By this Petition for Instream Flow Dedication (Petition)², TNC seeks to dedicate up to 4.0 cfs to instream uses for the purpose of preserving and enhancing fish and wildlife resources.

TNC owns water rights totaling 7.6 cubic feet per second (cfs) on Little Springs Creek at four different POD's (#243-246) pursuant to the Shasta River Adjudication and Decree (Decree) in Siskiyou County, California. TNC has the sole right to divert water on Little Springs Creek. As set forth in the Decree, this water right is for direct diversion from the natural or developed flow of Little Springs Creek during the period between April 1st and October 1st of each year for beneficial use on 198.5 acres. Diversion #243 has a priority date of June 15, 1891 (Priority 13). Diversions within the Little Springs Creek system are administered as part of the Scott and Shasta Watermaster District (SSWD).³

Pursuant to this Petition, water withdrawals from Diversion #243 in certain circumstances will be reduced or curtailed during some or all of the irrigation season for the purpose of preserving and enhancing fish and wildlife resources in Little Springs Creek, Big Springs Creek and the Shasta River. Decisions about whether and when diversions will be reduced or curtailed will be made by TNC and the Department of Fish and Game in coordination with the Watermaster, based on natural flow conditions, water temperatures, biological needs of fish and wildlife and other relevant considerations.

TNC requests that the water that is subject to this dedication be in addition to water that is, or may in the future be required, to be used for instream purposes to satisfy any applicable federal, state, or local regulatory requirements governing water quantity, water quality, instream flows, fish and wildlife, wetlands, recreation, or other instream beneficial uses. TNC further requests that the California State Water Resources Control Board and all other state and local agencies, as well as the courts, not credit the water subject to this petition towards compliance with any regulatory requirements, including any existing or future minimum instream flow requirements, but rather this water be in addition to (or applied on top of) any future required bypass or minimum instream flow requirements (per §1707 (c) (1)).

¹ Judgment No. 7035 entered into the Superior Court of the State of California in and for the County of Siskiyou on December 30, 1932 (Shasta River Decree).

² As the holder of a pre-1914 appropriative right, TNC is not required to obtain State Water Resources Control Board approval to change the place of use, purpose of use or point of diversion of its water right. Water Code §1706; see also *Barnes v. Hussa* (2006) 136 Cal.App.4th 1358. Nonetheless, TNC submits this Petition pursuant to Water Code §1707 in the interest of ensuring that its proposal to include as a purpose of use *preserving and enhancing fish and wildlife resources* is adequately documented and enforceable.

³ On December 22, 2011, the Siskiyou County Superior Court granted the petition of the Scott and Shasta Watermaster District (SSWD) to replace the Department of Water Resources as watermaster. The SSWD began to provide watermaster services on or about February 1, 2012.

Present Purpose of Use:

Irrigation.

Proposed Purpose of Use:

Irrigation and preserving and enhancing fish and wildlife resources.

Present Place of Use:

Since TNC purchased the property in 2009, irrigation has continued as it had prior to TNC's acquisition. However, since 1932 when the decree was adopted, the place of use for POD #243 has changed. There have been slight changes over time due to improved irrigation infrastructure and more efficient use of other nearby POD's. The acreage listed in Table 1 and shown on Map 1 describes the acres outlined in the decree and also shows the revisions to the place of use. This amendment does not change the total use on any given day for either irrigation or instream benefits and will not exceed the decreed amount of the water right from Diversion #243.

Irrigation Use is Within:	Continu	T			Decreed	Revised
vv (tilli.	Section	Township	Range	8& M	Acres	Acres
						Irrigated
NE ¼ NE ¼	9	T43N	R5W	M.D.	1.9	2.3
SW ¼ NE ¼	9	T43N	R5W	M.D.	1.7	2.1
SE ¼ NE ¼	9	T43N	R5W	M.D.	23.1	23.5
SE ¼ NW ¼	9	T43N	R5W	M.D.	1.5	1.5
NE ¼ SW ¼	9	T43N	R5W	M.D.	27.4	22.9
NW ¼ SW ¼	9	T43N	R5W	M.D.	3.4	0
SW ¼ SW ¼	9	T43N	R5W	M.D.	19.4	0
SE ¼ SW ¼	9	T43N	R5W	M.D.	30.9	10.4
NE ¼ SE ¼	. 9	T43N	R5W	M.D.	26.0	27.9
NW ¼ SE ¼	9.	T43N	R5W	M.D.	33.3	32.8
SW ¼ SE ¼	9	T43N	R5W	M.D.	29.7	32.1
NW ¼ NW ¼	10	T43N	R5W	M.D.	0.2	0.2
				TOTAL	198.5	155.7
·····					acres	acres

Table 1. Revised Place of Use for Diversion #243.

Proposed Place of Use:

Irrigation as described in Table 1 and shown on Map 1. The instream place of use for preserving and enhancing fish and wildlife resources would be an instream dedication reach from the POD (upper limit of project) to the mouth of the Shasta River (lower limit of project), as shown on Map 2 and described as follows:

Upper Location of Flow Dedication Reach (Point of Diversion #243): NAD83 10N 548428.029e 4604675.399n

Downstream location of flow dedication reach (near the mouth of the Shasta River): At the USGS gage # 11517500 (Shasta River near Yreka, Ca): NAD83 10N 534025.088e 4630969.301n

Little Springs Unit Irrigation

Diversion #243 is located at Little Springs Lake, and is approximately 1.3 miles upstream from Little Spring Creek's confluence with Big Springs Creek. The lake is formed by a man-made earthen dam which facilitates the gravity diversion of water at Diversion #243 to lands south of Little Springs Creek and sub-irrigates lands to the north.

The Little Springs Diversions #243-#246 are operated on a combine and rotate basis, are typically on a 10-day rotation, and run on a continuous or as needed basis. To irrigate using Diversion #243, the outfall head gate at Little Springs Lake is closed so that water from the springs raises the level of the impoundment until water flows into the diversion's ditch. Diversion #243 surface irrigates pastures to the south and sub-irrigates pastures to the north. After approximately 24 hours of irrigation with Diversion #243, the outfall head gate is opened to service Diversions #244-#246. By adding the instream use for preserving and enhancing fish and wildlife resources as a beneficial use, the total use on any given day for either irrigation or instream benefits will not exceed the decreed amount of TNC's water rights on Little Springs Creek.

Other Water Diverters in the Project Area

Below is a list of the water diverters in the project area. Those diverters above the bold line have a lower priority than the Priority associated with Diversion Number 243 (Priority 13). These lower priority rights are those rights that will need to be bypassed in the event that there is not enough water in the system to accommodate the instream dedication and all other water rights downstream.

Diversion Number	Present Owner	Address	Quantity	
250A	······································		(cfs)	Priority
	Ekstrom, Roland	2209 Delphic Road, Montague, CA 96064	.25	29
249	Grenada Irrigation District	Post Office Box 307, Grenada, CA 96038	40	27
497	Manley, Robert P Trust	Post Office Box 275 Montague, CA 96064	210	
497	Shanahan, Robert	15034 Shoreline Drive, Weed, CA 96064	.319	26
497	Montague, City Of	Box 428, Montague, CA 96064	.076	26
497	Kosa, James & Margaret	1309 Glenwood Road, Sacramento, CA	.134	26
497	Smiley, Dean	Post Office Box 574, Yreka, CA 96097	.057	26
497	Mchenry, Glen	809 Old Montague Road, Montague, CA 96064	.053	26
497	Debenedetti, John	731 Old Montague Road, Montague, CA 96064	.010	26 26
497	Fasig, Lester H Trust	3507 Greenhorn Road, Yreka, CA 96064	.012	26
497	Dickson, Samantha	695 Old Montague Road, Montague, CA 96064	.027	26
497	Skillen, Linda	Post Office Box 31, Yreka, CA 96097	.013	26
497	Campbell, D. & M.	531 Old Montague Road, Montague, CA 96064	.015	26
497	Silva, B. & C.	Box 538, Angels Camp, CA 95222	.056	26
497	Marvin, Richard	Post Office Box 658, Montague, CA 96064	.038	26
497	Friedman Larry S Trust	3626 E State Highway 3, Montague, CA 96064	.198	26
497	Micke, William A Trust	4100 E Highway # 3, Montague, CA 96064	.712	26
497	Ivar, A. & C.	Post Office Box 0230, Cottonwood, CA 96022	2.177	26
497	Peters, Theodore A TR	201 Holcomb Road, Montague, CA 96064	.226	26
497	Campbell, Karen	409 Holcomb Road, Montague, CA 96064	.031	26
497	Taylor, Laurence E Trust	431 Holcomb Road, Montague, CA 96064	.016	26
497	Silver, James S Trust	Post Office Box 111, Grover Beach, CA 93483	.092	26
497	Terry, H. & D.	520 Holcomb Road, Montague, CA 96064	.070	26
497	Easton, Edwin	Post Office Box 397, Montague, CA 96064	.065	26
497	Meamber, Donald L Jr Trust	5800 Reservoir Road, Montague, CA 96064	.219	26

Table 2. Water Diverters in Project Area

247	The Nature Conservancy	701 S. Mt. Shasta Blvd., Mt. Shasta, CA 96067	1.2	25
419	Shasta River Water	Post Office Box 467, Grenada, CA 96038	42	23
	Assoc.			
420	Adrith Banhart	216 Mason Street, Ukiah, CA 95482	0.2	22
248	The Nature Conservancy	701 S. Mt. Shasta Blvd., Mt. Shasta, CA 96067	1.1	19
250	Marion Family Trust	Box 370, Grenada, CA 96038-0370	1.73	11
250	Root, Beth	Box 28, Grenada, CA 96038	1.05	11
250	Nicoletti, A.	Box 399, Grenada, CA 96038	2.25	11
250	Rice Livestock	1730 A-12 Road, Montague, CA 96064	6.24	11
250	Beck, James	3207 Old Military Rd., Central Point, OR 97502	.63	11
416	Rice, Joe	3333 Tomkins Hill Road, Loleta, CA 95551	1.314	11
416	Banhart, Adrith	216 Mason Street, Ukiah, CA 95482	0.486	11
423	Banhart, Adrith	216 Mason Street, Ukiah, CA 95482	0.15	11
503	Manley, Bob	Post Office Box 275, Montague, CA 96064	1.3	10
503	Fiock, E.C. and Sons	2725 Yreka Ager Road, Yreka, CA 96097	2.6	10
507	Fiock, E.C. and Sons	2725 Yreka Ager Road, Yreka, CA 96097	0.25	9
498	Manley, Bob	Post Office Box 275, Montague, CA 96064	1.2	8
499A-501	Lemos, A & D	3525 E. Hwy 3, Montague, CA 96064	0.7	8
494	Kuck, Elizabeth	6124 Willow Cr. Rd. , Montague, CA 96064	.015	7
494	Frulan, Sandra	4 Latania Ln. , Chico, CA 95926	.235	7
495	Kuck, Elizabeth	6124 Willow Cr. Rd. , Montague, CA 96064	.071	7
495	Frulan, Sandra	4 Latania Ln. , Chico, CA 95926	.029	7
505	Manley, Bob	Post Office Box 275, Montague, CA 96064	0.4	6
421	Kuck and Sons	6124 Willow Creek RD , Montague, CA 96064	.487	5
421	Rizzardo, Mario	2712 Montague Grenada Rd., Montague, CA	.653	5
		96064		3
421	Banhart, Adrith	216 Mason Street, Ukiah, CA 95482	.01	5
422	Kuck, Elizabeth	6124 Willow Creek RD , Montague, CA 96064	.445	5
422	Kuck and Sons	6124 Willow Creek RD , Montague, CA 96064	.496	5
422	Rizzardo, Mario	2712 Montague Grenada Rd., Montague, CA	.159	5
		96064		0
493	Kuck, Dale	10301 Willow Cr. Rd, Montague, CA 96064	.11	5
493	Kuck and Sons	6124 Willow Creek RD , Montague, CA 96064	.041	5
503	Fiock, E.C. and Sons	2725 Yreka Ager Road, Yreka, CA 96097	1.65	4
503	Fiock, Norman Jr.	2334 Fenton Parkway, Apr. # 111, San Diego, CA	.35	4
		92108		·
509	Peters, Michael	323 Main Street, Yreka, CA 96097	1.16	3
509	McDonald, James	Box 1665 , Yreka, CA 96097	.59	3
502	Himmel, Pete	2215 Yreka Ager Road, Yreka, CA 96097-9414	.57	1
502	Spearin, Michael	2219 Yreka Ager Road, Yreka, CA	2.05	1
502	Fiock, E.C. and Sons	2725 Yreka Ager Road, Yreka, CA 96097	.44	1
502	Fiock, Norman Jr.	2334 Fenton Parkway, Apr. # 111, San Diego, CA	.44	1
		92108		-

.

. · ·

Attachment 3 to Accompany the Petition for Change Instream Flow Dedication (Water Code 1707) For Water Rights within the Shasta River Adjudication and Decree 7035, 1932 The Nature Conservancy

Transmittal Letter to Department of Fish and Game for 1707 petitions (1 page)



Shasta River Project 701 South Mt. Shasta Blvd. Mount Shasta, CA 96067 (530) 926-3199 (tel) (530) 926-1850 (fax) www.nature.org

June 25, 2012

Department of Fish and Game 601 Locust Street, Redding, CA 96001 Attn: Karen Kovacs

Dear Ms. Kovacs,

Enclosed you will find a copy of eight 1707 Petitions (Petition for Instream Flow Dedications) for waters rights owned in association with Shasta Big Springs Ranch. These petitions are being submitted to the State Water Resources Control Board, Division of Water Rights with the purpose of adding fish and wildlife as a beneficial use to these water rights.

These eight petitions are for water rights that total 18.11 cubic feet per second (cfs) in the Shasta River Watershed and include the following Points of Diversion (POD):

- 1. Shasta River (PODs #247 and #248)-2.3 cfs
- 2. Big Springs Creek (POD #241)—6.71 cfs
- 3. Little Springs Creek (PODs #243, #244, #245, and #246)-7.6 cfs
- 4. Hole in the Ground Creek (PODs #167, #168, #169, #170, #171, #172)-1.5 cfs

Copies of these petitions have also been provided to local DFG staff, Mark Pisano and Caitlin Bean. An earlier draft was provided to Caitlin Bean for review and comment on July 29, 2011.

Please note that these water rights and the Shasta Big Springs Ranch are encumbered by a conservation easement held by the Department of Fish and Game.

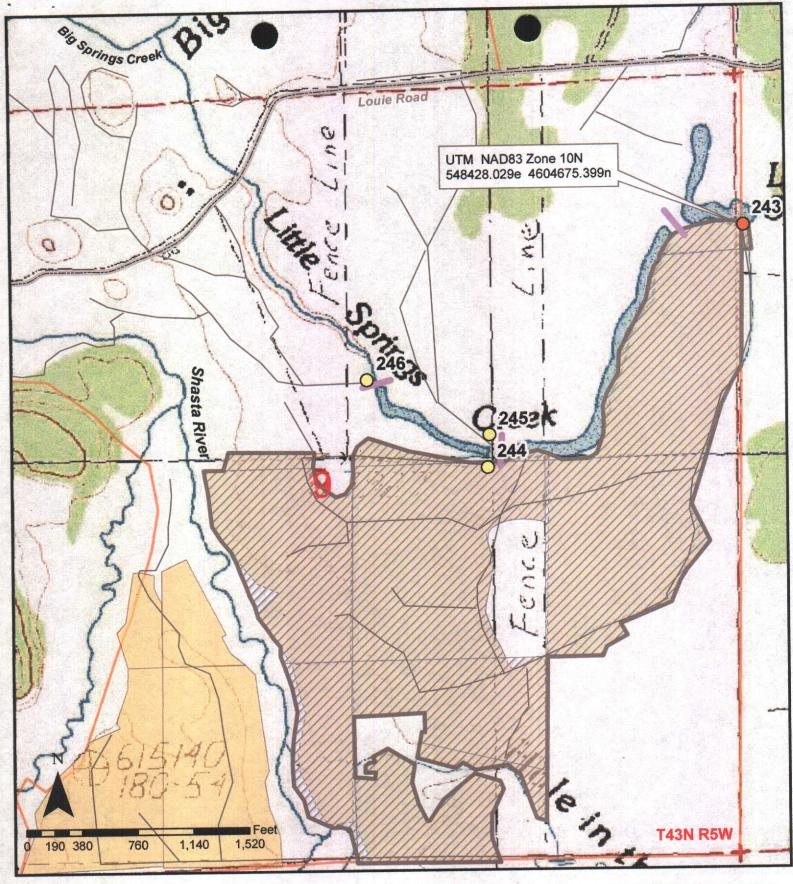
If you have any questions about these Petitions for Instream Flow Dedication, please call me at (530) 926-3199.

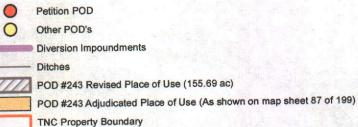
Sincerely,

they the

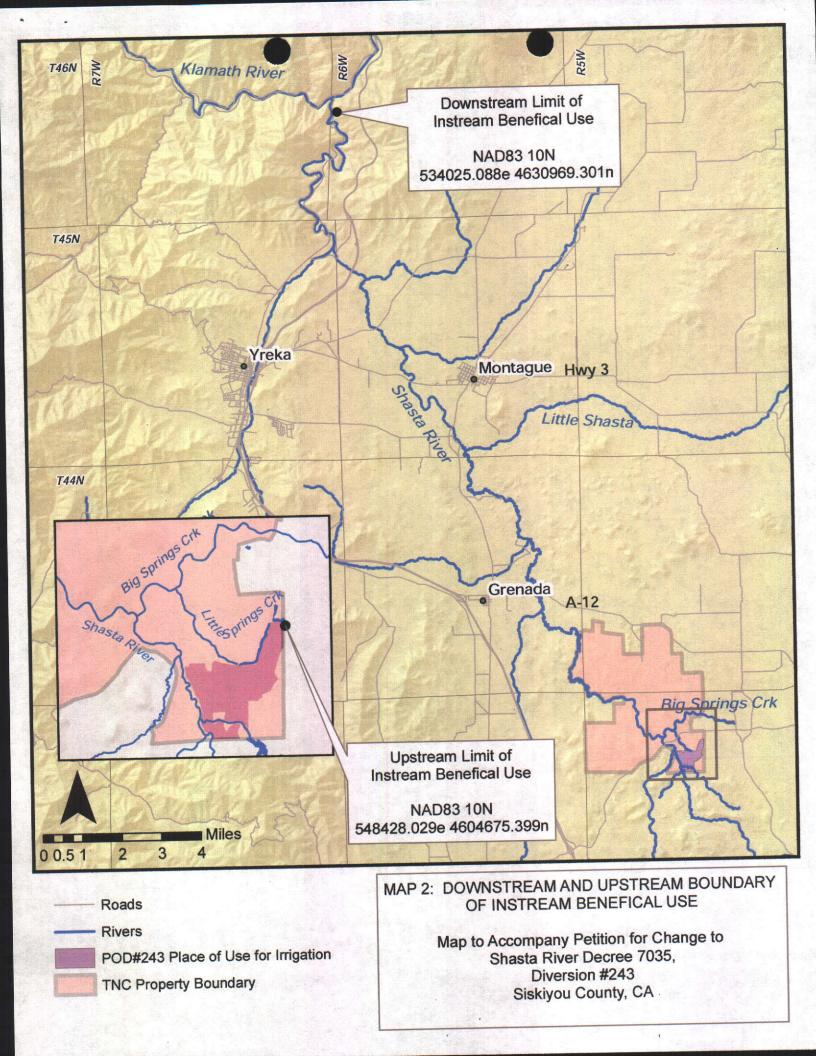
Amy Hoss Project Director, Shasta River Project

cc: Mike McFadden, TNC attorney Gregg Werner, TNC Project Director Mark Pisano Caitlin Bean





MAP 1: PROJECT LOCATION to Accompany Petition for Change to Shasta River Decree 7035, Diversion #243 Siskiyou County, CA







Photos to Accompany the Petition for Change Instream Flow Dedication (Water Code 1707) For Water Rights within the Shasta River Adjudication and Decree 7035, 1932 RE: Diversion No. 243, Little Springs Creek (4.0 cfs) The Nature Conservancy

Photos for Environmental Information Form, Question #7. Environmental Setting



Photo 1 : Diversion #243 Looking immediately upstream at point of diversion. Date Taken: 6/19/2012

Photos to Accompany the Petition for Change Instream Flow Dedication (Water Code 1707) For Water Rights within the Shasta River Adjudication and Decree 7035, 1932 RE: Diversion No. 243, Little Springs Creek (4.0 cfs), The Nature Conservancy



Photo 2: Diversion #243 Looking immediately downstream into Little Springs Creek. Date Taken: 6/19/2012



Photo 3: Diversion #243 place of use (irrigation). Date Taken: 4/20/2012

Photos to Accompany the Petition for Change Instream Flow Dedication (Water Code 1707) For Water Rights within the Shasta River Adjudication and Decree 7035, 1932 RE: Diversion No. 243, Little Springs Creek (4.0 cfs), The Nature Conservancy