






TOP IMAGE: CONCRETE-LINED CHANNEL IMMEDIATELY DOWNSTREAM OF RIALTO WWTP POINT OF DISCHARGE FACING DOWNSTREAM

BOTTOM IMAGE: CONCRETE-LINED CHANNEL IMMEDIATELY DOWNSTREAM OF RIALTO WWTP POINT OF DISCHARGE FACING UPSTREAM






TOP IMAGE: VIEW OF RIALTO WWTP DISCHARGE POINT FACING DOWNSTREAM (SOUTH)
BOTTOM IMAGE: CONCRETE-LINED CHANNEL IMMEDIATELY DOWNSTREAM (SOUTH) OF RIALTO WWTP
DISCHARGE FACING UPSTREAM (NORTH)





TOP IMAGE: RIALTO WWTP POINT OF DISCHARGE FACING UPSTREAM (NORTH)
BOTTOM IMAGE: AREA IMMEDIATELY DOWNSTREAM OF RIALTO WWTP FACING UPSTREAM (NORTH)





TOP IMAGE: AREA IMMEDIATELY UPSTREAM OF RIALTO WWTP POINT OF DISCHARGE FACING DOWNSTREAM (SOUTH) BOTTOM IMAGE: POINT OF VIEW AT RIALTO POINT OF DISCHARGE FACING UPSTREAM (NORTH)