2-14	0/2015 11:16 AM State Water Resources Control Board DIVISION OF WATER RIGHTS ATEMENT OF WATER DIVERSION AND USE NOTE: A Statement is not a Water Right FORMATION AND INSTRUCTION SHEET BEFORE COMPLETING THIS	Submit Form plotted DCa FORM 4-19-13
A. Claima nt ano mation and uired) 10: 46		Barriel aster
Claimant Name(s):	BSTOTE 11C	1
Mailing Address SACRAMENTO 7078 LAKEVI	ICR HWG PRTALUMA, CA.	Zip 94954
Phone Number 707-217-6	851 Email Address (if available) ANDREWFLOCCHIN	1 QAOL.CON
Agent Name (if applicable)		1
Mailing Address	City State	Zip
Phone Number	Email Address (if available)	
Land Owner Name (if different from claimant)		
Mailing Address	City State	Zip
	claim(s) under which you are diverting water.	tive Application
C. Water Course Description (required) Source Name at the point of diversion UNNAMED STRRAM	Tributary to PRTALUMA RIVER	
Latitude/Longitude Measurements: California Coordinate System (NAD	using one of the following methods (check one box and enter coordinates, in 1220 30 57. 105 W 38 10 12. 63 1983):	f applicable):
County (required)	Assessor's Parcel Number(s), if assigned	
Provide Public Land Description to nearest 40	acres (if assigned)	
¼ of the ¼ of Section	, Township, RangeX, B&M	
E. Place of Use Description (required)		Hand Different States
Provide a general description of the area in whether the second s	re or both of the following methods (check box indicating each map attach	ed) PHOto
F. Purpose of Use Description (required)		
Provide a listing of use types (see instructions IRRIGATION Number of Acres (if applicable) 26	for a listing of water uses) POR 26 ACRR VINBYARD Persons Served (if applicable) Stock Watered (if applicable)	plicable)
S022317	CONTINUE TO PAGE 2	PO IO: 50873

Additional copies of this form, instructions on how to complete this form and water right information can be obtained at http://www.waterboards.ca.gov/waterrights/water issues/programs/diversion use/. This form version will expire on 12/31/2011.

PAGE 2 of 2: INITIAL STATEMENT OF WATER DIVERSION AND USE

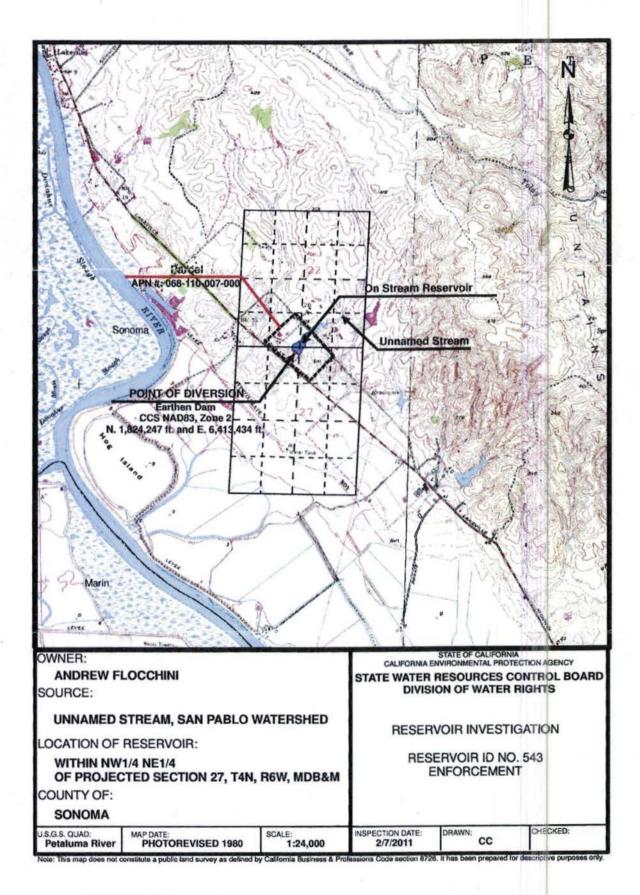
CLAIMANT NAME	_
DIVERSION MORKS N	

SOURC	E/TRIBUT	TARY		_	_			DIV	ERSION	WORK	S NAME				
G. Divers	sion Work	s Descrip	tion (requ	ired)						1.12			SSIGT.		
Name of Diversion Works, if named. Year in which diversion commenced (or specify										specify ne	nearest known year)				
List any r	elated exis	sting water	rights, if a	pplicable (for exampl	e, an app	propriativ	ve right u	ising the s	ame di	version w	orks).			
CORDER TO CONTRACT	iversion F Gravity	Start Start Start	ect one) Creek Pu	mp		Well Pun	np		Othe	r (plea	se specify):			
Method o	f Measure ne box)	ment:	Weir Electric M	eter	R	Flume Estimate				e Flow I r (pleas	Meter se specify):			
Capacity	of Diversio	on Works (specify uni	_	_	gpd	Сара	city of SI	torage Ta	nk or R		if applicabl Gallons		re-feet	
H. Quant	ity of Wat	er Diverte	d (Require	ed - if amo	ounts are a	available	, list be	low - oth	nerwise c	heck m	nonths in	which div	ersion occu	urred)	
			diverted ea							11	-	Gallons	Acr		
Year	Jan X	Feb	Mar	Apr	Мау	Jun	Jul	A	Aug S	бер	Oct	Nov	Dec	Total 3.4	
I. Recent	Water Us	e				K-AN	Real			21/2	12.77				
Provide th	ne annual	water use	in recent y	ears:		num <u>2</u>				G	allons		Acre-feet		
Minimum _S									Gallons			Acre-feet			
J. Maxim	um Rate d	of Diversi	on (if avail	lable)	12.5421		-2 a F			10 St	-				
If availabl	e, provide	the maxim	num rate o	fdiversion	achieved i	in each m	nonth as	measure	ed in (che	ck one	box)		fs 🗌 gpr	n 🗌 gpd	
Year	r Jan Feb Mar Apr		Ma	May Ju		n Jul		Aug Si		Oct	Nov	Dec			
K. Miscel	llaneous V	Water Use	(answer	only section	ons applic	able to y	our div	ersion)		12-22	1 AV		25-26-		
Water Co	nservation YES	: Are you	currently e	mploying a	any method	ds of wate	er conse	rvation?							
If yes, des	scribe any	water con	servation e	efforts in c	urrent use.										
Water Qu desalinati	on facility	Vastewate or water p	olluted by	waste to a	ou now or degree that	have you at unreas	u been u onably a	sing recl	laimed wa uch water	ter fron for othe	n a waster er benefici	water treat al uses?	ment facility	E.	
Conjuncti	YES ve use of s YES	surface wa	iter and gro	NO oundwater NO	: Are you u	ising grou	undwate	r in lieu c	of surface	water?	Ų,				
		Statement	t (required		e Shin	1	100		1.1.1	1015			(19455)	•	
I declare	under nen	alty of peri	ury that the	e informati	on in this s	tatement	ofwate	r diversio	on and us	e is true	e to the he	est of my k	nowledge an	d belief	
*DATE:	9/2	9/11		at	501	201	nn					alifornia	i chi cugo chi		
*SIGNAT		28	Flo	uh		(county)								
*PRINTEI	D NAME:_	AND	(first name)	. (r	J. niddle ini	tial)	FL	OC C (last na	1 1 1 1	NI				
COMPAN	IY NAME:	FIC	occHu	UI'E	sta	R L	LC	_		_					
	UPON CO	MPLETIC	ON OF THI	SSTATE				ORTING		ENTAT		MAPS A):	

S022317

State Water Resources Control Board Division of Water Rights PO Box 2000 Sacramento, CA 95812-2000

Additional copies of this form, instructions on how to complete this form and water right information can be obtained at http://www.waterboards.ca.gov/waterrights/water issues/programs/diversion use/. This form version will expire on 12/31/2011.



S022317

Division of Water Rights Inspection (Flocchini) 02/07/2011

Page 5 of 5



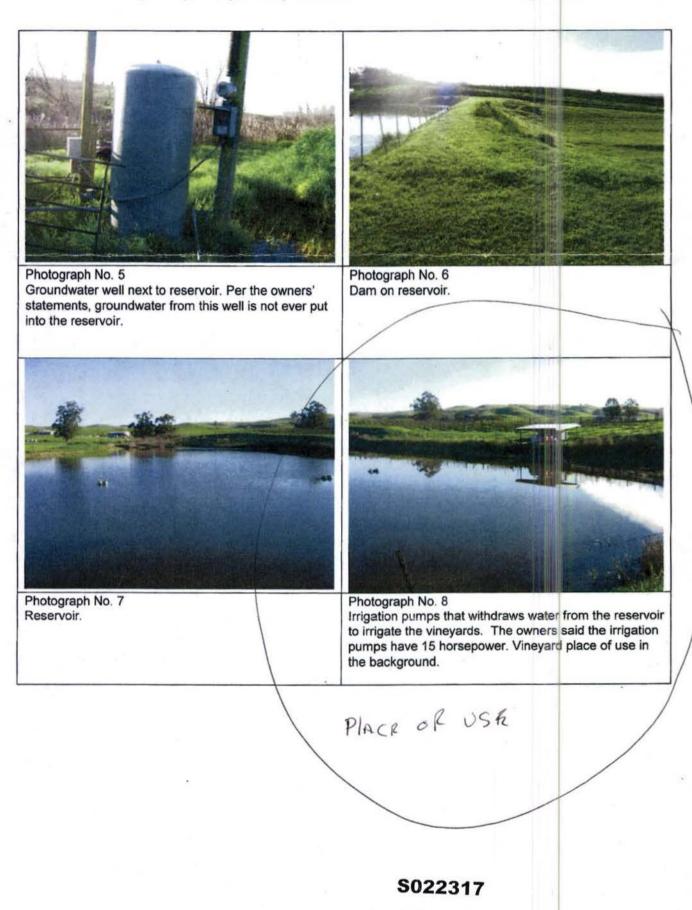
Photograph No. 9 Spillway downstream from reservoir.



Photograph No. 10 Weir structure on spillway.

Division of Water Rights Inspection (Flocchini) 02/07/2011


Page 4 of 5



Division of Water Rights Inspection (Flocchini) 02/07/2011

Page 3 of 5

Photographs:



WE DO NOT IRRIGHT ANY Proture with Ang water