




Office of Energy Projects August 2011

FINAL ENVIRONMENTAL IMPACT STATEMENT FOR HYDROPOWER LICENSE SURRENDER



KILARC-COW CREEK HYDROELECTRIC PROJECT – FERC PROJECT NO. 606 CALIFORNIA

FEDERAL ENERGY REGULATORY COMMISSION
OFFICE OF ENERGY PROJECTS
888 FIRST STREET, NE
WASHINGTON, DC 20426

FINAL ENVIRONMENTAL IMPACT STATEMENT FOR HYDROPOWER LICENSE SURRENDER

Kilarc-Cow Creek Hydroelectric Project—FERC Project No. 606 California



Federal Energy Regulatory Commission
Office of Energy Projects
Division of Hydropower Administration & Compliance
888 First Street, NE
Washington, DC 20426

August 2011

COVER SHEET

a. Title: License Surrender for the Kilarc-Cow Creek Hydroelectric Project,

FERC Project No. 606

b. Subject: Final Environmental Impact Statement (FEIS)

c. Lead Agency: Federal Energy Regulatory Commission

d. Abstract: On March 12, 2009, Pacific Gas and Electric filed an application to

surrender its license for the Kilarc-Cow Creek Hydroelectric Project (FERC Project No. 606), located on Old Cow Creek, South Cow Creek, and tributaries in Shasta County, California. The project consists of two developments, Kilarc and Cow Creek. The two developments operate independently and are located in two different subwatersheds. The Kilarc development has an installed capacity of 3.23 megawatts (MW) and the Cow Creek development has an

installed capacity of 1.44 MW.

Of the total 184.32 acres of land within the project boundary, 1.87 acres of federal lands are administered by the U.S. Bureau of Indian Affairs. The project generates an average of about 31,100 megawatt hours (MWh) annually.

The staff's recommendation is for the license surrender as proposed, with additional staff recommendations.

e. Contact: CarLisa Linton-Peters

Federal Energy Regulatory Commission

Office of Energy Projects 888 First Street, NE Washington, DC 20426

Carlisa.linton-peters@ferc.gov

(202) 502-8416

f. Transmittal: This FEIS was prepared by Commission staff on the application filed

by PG&E to surrender the license for the existing Kilarc-Cow Creek Hydroelectric Project is being made available to the public on or about August 16, 2011 as required by the National Environmental Policy Act of 1969.¹

¹ National Environmental Policy Act of 1969, amended (Public Law [Pub. L.] 91-190, 42 United States Code [U.S.C.] 4321-4347, January 1, 1970, as amended by Pub. L. 94-52, July 3, 1975, Pub. L. 94-83, August 9, 1975, and Pub. L. 97-258, §4(b), September 13, 1982).

FOREWORD

The Federal Energy Regulatory Commission (Commission), pursuant to the Federal Power Act (FPA)² and the U.S. Department of Energy Organization Act,³ is authorized to issue licenses for up to 50 years for the construction and operation of nonfederal hydroelectric developments subject to its jurisdiction, on the necessary conditions:

That the project...shall be such as in the judgment of the Commission will be best adapted to a comprehensive plan for improving or developing a waterway or waterways for the use or benefit of interstate or foreign commerce, for the improvement and utilization of water-power development, for the adequate protection, mitigation, and enhancement of fish and wildlife (including related spawning grounds and habitat), and for other beneficial public uses, including irrigation, flood control, water supply, and recreational and other purposes referred to in section 4(3)...⁴

Moreover, section 6 of the FPA allows licensees to voluntarily surrender existing licenses to the Commission and cease operation of their facilities. The Commission may require such other conditions not inconsistent with the FPA as may be found necessary to provide for the various public interests to be served by the project. Compliance with such conditions during the license surrender period is required. The Commission's Rules of Practice and Procedure allow any person objecting to a licensee's compliance or noncompliance with such conditions to file a complaint noting the basis for such objection for the Commission's consideration.

² 16 U.S.C. §791(a)-825r, as amended by the Electric Consumers Protection Act of 1986, Pub. L. 99-495 (1986) and the Energy Policy Act of 1992, Pub. L. 102-486 (1992), and the Energy Policy Act of 2005, Pub. L. 109-58 (2005).

³ Pub. L. 95-91, 91 Stat. 556 (1977).

⁴ 16 U.S.C. §803(a) (2008).

⁵ 16 U.S.C. §803(g) (2008).

⁶ 18 Code of Federal Regulations §385.206 (2008).

This page intentionally left blank

TABLE OF CONTENTS

COVER SHEET	i
FOREWORD.	iii
TABLE OF CONTENTS	V
LIST OF FIGURES	xi
LIST OF TABLES	.xiii
ACRONYMS AND ABBREVIATIONS	XV
EXECUTIVE SUMMARY	. xix
1.0 INTRODUCTION	1
1.1 APPLICATION	
1.2 PURPOSE AND NEED FOR ACTION	
1.3 STATUTORY AND REGULATORY REQUIREMENTS	
1.3.1 Federal Power Act	5
1.3.1.1 Section 18 Fishway Prescriptions	
1.3.1.2 Restoration of Federal Lands	5
1.3.2 Clean Water Act	
1.3.3 Endangered Species Act	
1.3.4 Magnuson-Stevens Fishery Conservation and Management Act	
1.3.5 National Historic Preservation Act	
1.4 PUBLIC REVIEW AND CONSULTATION	
1.4.1 Pre-Filing Consultation	
1.4.2 Responses to Public Notice	
1.4.3 Scoping	11
1.4.4 Summary of Comments Received	
1.4.5 Comments on DEIS	
2.0 PROPOSED ACTION AND ALTERNATIVES	
2.1 EXISTING PROJECT FACILITIES AND OPERATIONS	
2.2 NO-ACTION ALTERNATIVE	
2.3 PROPOSED ACTION	
2.3.1 Proposed Decommissioning of Project Facilities	
2.3.2 Proposed Termination of Project Operation	
2.3.3 Proposed Environmental Measures	
2.3.4 Agency Response to Licensee's Proposal	
2.3.5 Discussion of Water Rights	
2.4 ACTION ALTERNATIVE 1	
2.5 ACTION ALTERNATIVE 2	35
2.6 ALTERNATIVES CONSIDERED BUT ELIMINATED FROM FURTHER	2-
ANALYSIS	
3.0 ENVIRONMENTAL ANALYSIS	
3.1 GENERAL SETTING	
3.2 SCOPE OF CUMULATIVE EFFECTS	46

3.2.1 Geographic Scope	46
3.2.2 Temporal Scope	47
3.3 ANALYSIS OF PROPOSED ACTION AND ACTION ALTERNATIVES	47
3.3.1 Geologic and Soil Resources	48
3.3.1.1 Affected Environment	48
3.3.1.2 Environmental Effects of Proposed Action	51
3.3.1.3 Environmental Effects of Action Alternative 1	55
3.3.1.4 Environmental Effects of Action Alternative 2	
3.3.1.5 Environmental Effects of No Action	
3.3.2 Water Resources	
3.3.2.1 Water Quantity	
3.3.2.1.1 Affected Environment	
3.3.2.1.2 Environmental Effects of Proposed Action	
3.3.2.1.3 Environmental Effects of Action Alternative 1	
3.3.2.1.4 Environmental Effects of Action Alternative 2	
3.3.2.1.5 Environmental Effects of No Action.	
3.3.2.2 Water Quality	
3.3.2.2.1 Affected Environment	
3.3.2.2.2 Environmental Effects of Proposed Action	
3.3.2.2.3 Environmental Effects of Action Alternative 1	
3.3.2.2.4 Environmental Effects of Action Alternative 2	
3.3.2.2.5 Environmental Effects of No Action	
3.3.3 Fisheries and Aquatic Resources	
3.3.3.1 Affected Environment	
3.3.3.2 Environmental Effects of Proposed Action	
3.3.3.3 Environmental Effects of Action Alternative 1	
3.3.3.4 Environmental Effects of Action Alternative 2	
3.3.3.5 Environmental Effects of No Action	
3.3.4 Botanical Resources	
3.3.4.1 Affected Environment	
3.3.4.2 Environmental Effects of Proposed Action	
3.3.4.3 Environmental Effects of Action Alternative 1	
3.3.4.4 Environmental Effects of Action Alternative 2	
3.3.4.5 Environmental Effects of No Action	
3.3.5 Wildlife	
3.3.5.1 Affected Environment	
3.3.5.2 Special Status Species	
3.3.5.3 Environmental Effects of Proposed Action	
3.3.5.4 Environmental Effects of Action Alternative 1	
3.3.5.5 Environmental Effects of Action Alternative 2	
3.3.5.6 Environmental Effects of No Action	
3.3.6 Rare, Threatened, and Endangered Species	
3.3.6.1 Affected Environment	. 148

3.3.6.2	Environmental Effects of Proposed Action	152
3.3.6.3	Environmental Effects of Action Alternative 1	
3.3.6.4	Environmental Effects of Action Alternative 2	157
3.3.6.5	Environmental Effects of No Action	159
3.3.7 Re	creational Resources	160
3.3.7.1	Affected Environment	160
3.3.7.2	Environmental Effects of Proposed Action	168
3.3.7.3	Environmental Effects of Action Alternative 1	171
3.3.7.4	Environmental Effects of Action Alternative 2	172
3.3.7.5	Environmental Effects of No Action	173
3.3.8 La	nd Use	174
3.3.8.1	Affected Environment	
3.3.8.2	Environmental Effects of Proposed Action	180
3.3.8.3	Environmental Effects of Action Alternative 1	194
3.3.8.4	Environmental Effects of Action Alternative 2	195
3.3.8.5	Environmental Effects of No Action	196
3.3.9 Ae	esthetics	196
3.3.9.1	Affected Environment	196
3.3.9.2	Environmental Effects of Proposed Action	200
3.3.9.3	Environmental Effects of Action Alternative 1	
3.3.9.4	Environmental Effects of Action Alternative 2	203
3.3.9.5	Environmental Effects of No Action	
3.3.10 So	cioeconomics	204
3.3.10.1	Affected Environment	204
3.3.10.2	Environmental Effects of Proposed Action	208
3.3.10.3	Environmental Effects of Action Alternative 1	
3.3.10.4	Environmental Effects of Action Alternative 2	217
3.3.10.5	Environmental Effects of No Action	218
3.3.11 Cu	ıltural Resources	218
3.3.11.1	Affected Environment	
3.3.11.2	Environmental Effects of Proposed Action	230
3.3.11.3	Environmental Effects of Action Alternative 1	
3.3.11.4	Environmental Effects of Action Alternative 2	234
3.3.11.5	Environmental Effects of No Action	
3.4 CUMU	JLATIVE EFFECTS ANALYSIS	
3.4.1 Pa	st Actions	235
3.4.1.1	Geology and Soil	235
3.4.1.2	Water Quantity	
3.4.1.3	Water Quality	
3.4.1.4	Fisheries	
3.4.1.5	Land Use.	
3.4.1.6	Cultural Resources	
	oposed Action	

3.4.2	2.1 Geology and Soil	238
3.4.2	2.2 Water Quantity	238
3.4.2	· · · · · · · · · · · · · · · · · · ·	
3.4.2	2.4 Fisheries	239
3.4.2	2.5 Land Use	240
3.4.2	2.6 Cultural Resources	240
3.4.3	Action Alternative 1	240
3.4.3	3.1 Geology and Soil	240
3.4.3	3.2 Water Quantity	241
3.4.3	3.3 Water Quality	241
3.4.3	3.4 Fisheries	241
3.4.3	3.5 Land Use	241
3.4.3	3.6 Cultural Resources	241
3.4.4	Action Alternative 2	242
3.4.4	1.1 Geology and Soil	242
3.4.4	1.2 Water Quantity	242
3.4.4	4.3 Water Quality	242
3.4.4	I.4 Fisheries	242
3.4.4	L5 Land Use	243
3.4.4	6.6 Cultural Resources	243
4.0 CC	NCLUSIONS AND RECOMMENDATIONS	245
	OMPARISON OF ALTERNATIVES	
4.1.1	Geologic and Soil Resources	245
4.1.2	Water Resources	
4.1.3	Fisheries and Aquatic Resources	248
4.1.4	Botanical Resources.	
4.1.5	Wildlife	
4.1.6	Rare, Threatened, and Endangered Species	
4.1.7	Recreation	253
4.1.8	Land Use	
4.1.9	Aesthetics	
4.1.10	Socioeconomics	
4.1.11	Cultural Resources	
4.1.12	Summary of Comparison of Alternatives	
	CONOMIC ANALYSIS	
	NAVOIDABLE ADVERSE IMPACTS	
4.3.1	Water Resources	
4.3.2	Fisheries and Aquatic Resources	
4.3.3	Botanical Resources.	
4.3.4	Wildlife	
4.3.5	Recreation	
4.3.6	Land Use	
4.3.7	Socioeconomics	270

4.	3.8 Cultural Resources	270
4.	3.9 Summary of Impacts	270
	COMMISSION STAFF RECOMMENDATIONS	
4.5	CONSISTENCY WITH COMPREHENSIVE PLANS	278
5.0	LITERATURE CITED	282
6.0	LIST OF PREPARERS	288
7.0	LIST OF RECIPIENTS	290
8.0	COMMENTS ON DRAFT EIS	1
APPEI	NDIX A: STAFF RESPONSE TO COMMENTS ON DEIS	A-1

This page intentionally left blank

LIST OF FIGURES

Figure 1.	General vicinity of the Kilarc-Cow Creek Project, FERC Project No. 606.	
	(Source: PG&E, 2009a)	
Figure 2.	Kilarc-Cow Creek Project, Location of Existing Facilities. (Source: PG&E,	
	2009a)	
Figure 3.	Features of the Kilarc Development. (Source: PG&E, 2009a)	
Figure 4.	Features of the Cow Creek Development. (Source: PG&E, 2009a)25	
Figure 5.	Wells and springs in the vicinity of the Kilarc forebay. (Source: Staff)70	
Figure 6.	Map of regional recreation areas. (Source: PG&E, 2009a)	
Figure 7.	Map showing Kilarc Development land ownership. (Source: PG&E, 2009a)	
Figure 8.	Map showing Cow Creek Development land ownership. (Source: PG&E,	
	2009a)	
Figure 9.	Location of Abbott Diversion on Hooten Gulch and Abbott Ditch. (Source:	
	Tetrick Ranch and ADU, 2009)	
Figure 10.	KOP 1 is a point directly north of Kilarc powerhouse on Fern Road East, a	
	travel corridor to the project area. (Source: PG&E, 2009a)	
Figure 11.	KOP 2 overlooks Kilarc forebay to the northwest from the Kilarc day use	
	area. (Source: PG&E, 2009a)	

This page left intentionally blank

LIST OF TABLES

Table 1.	Responses to the May 12, 2009, Public Notice of PG&E's application.	
	(Source: Staff)	9
Table 2.	Scoping Comments. (Source: Staff)	2
Table 3.	Additional Comments. (Source: Staff)	2
Table 4.	Comments on the DEIS. (Source: Staff)	7
Table 5.	Proposed schedule of decommissioning activities. (Source: PG&E, 2009a	
	as modified by Commission Staff)	6
Table 6.	Flows recorded by PG&E at gage CB2 in the Kilarc main canal downstream	1
	of the minimum flow return to Old Cow Creek. (Source: PG&E, 2009f,	
	modified by staff)6	0
Table 7.	Flows in the Old Cow Creek bypassed reach under the existing license	
	calculated from estimated unimpaired flow at the Kilarc diversion dam and	
	flows in the Kilarc main canal diverted for project use. (Source: Staff)6	
Table 8.	Flows recorded by PG&E at gage CB8 in the Cow Creek main canal.	
	(Source: PG&E, 2009f, modified by staff)6	3
Table 9.	Flows in the South Cow Creek bypassed reach under the existing license	
	based on estimated unimpaired flow at the Cow Creek diversion dam and	
	flow in the Cow Creek main canal. (Source: Staff)6	4
Table 10.	Estimated flows in the Old Cow Creek bypassed reach under the Proposed	
	Action. (Source: Staff)6	5
Table 11.	Comparison of flows in the Old Cow Creek bypassed reach under the	
	Proposed Action and licensed conditions. (Source: Staff)	
Table 12.	Estimated flows in the South Cow Creek bypassed reach under the Proposed	f
	Action. (Source: Staff)	1
Table 13.	Comparison of flows in the South Cow Creek bypassed reach under the	
	Proposed Action and licensed conditions. (Source: Staff)	
Table 14.	Example of splitting flows between the main Kilarc diversion canal and the	
	Old Cow Creek bypassed reach under AA1, and comparison to existing	
	licensed conditions. (Source: Staff)	
Table 15.	Example of splitting flows between the main Cow Creek diversion canal and	d
	the South Cow Creek bypassed reach under AA2, and comparison to	
	existing licensed conditions. (Source: Staff)	7
Table 16.	Estimated flows in the Kilarc main canal and bypassed reach of Old Cow	
	Creek as a percentage of total estimated flows in Old Cow Creek at the	
	diversion dam under the No-Action Alternative. (Source: Staff)	8
Table 17.	Estimated flows in the Cow Creek main canal and bypassed reach of South	
	Cow Creek as a percentage of total estimated flows in South Cow Creek at	
	the diversion dam under the No-Action Alternative. (Source: Staff)8	0

Table 18.	Water quality objectives for selected parameters of concern for the Kilarc-
	Cow Creek Project. (Source: Central Valley Regional Water Quality
	Control Board, 2007)81
Table 19.	Recreational facilities within 60 miles of the Kilarc-Cow Creek Project.
	(Source: PG&E, 2008 and 2009 and Stienstra, 2000 and 1999 as cited in
	PG&E, 2009a, as modified by Commission staff)
Table 20.	Project area utility facility property taxes, 2000 to 2009. (Source: PG&E,
	2010a)
Table 21.	Farm statistics for Shasta County and California. (Source: California State
	Board of Education [SBOE], 2010 and U.S. Census Bureau, 2008b)208
Table 22.	Cultural resources identified within the Kilarc Development APE. (Source:
	Siskin et. al., 2009)
Table 23.	Cultural resources identified within the Cow Creek Development APE.
	(Source: Siskin et. al., 2009)
Table 24 .	Comparison of estimated average monthly flow conditions in the bypassed
	reach of Old Cow Creek at the Kilarc main diversion dam under the existing
	license, Proposed Action, and Alternatives. (Source: Staff)
Table 25.	Comparison of estimated average monthly flow conditions in the bypassed
	reach of South Cow Creek at the Cow Creek Diversion Dam under the
	existing license, Proposed Action, and Alternatives. (Source: Staff)247
Table 26 .	Comparison of key environmental issues at each development under the
	various alternatives. (Source: Staff)
Table 27.	Summary of levelized annual costs for measures required under Action
	Alternative 1 and Action Alternative 2 in 2009 dollars. (Source: Staff) 263
Table 28.	Summary and Comparison of Impacts under the Proposed Action, Action
	Alternative 1, Action Alternative 2, Davis Hydro Alternative, Community
	Proposal, Leave-In-Place Alternative, and No-Action Alternative. (Source:
	Staff) 274
Table A.	Staff Response to Public Comments on the Draft EIS issued June 22, 2010. 1

ACRONYMS AND ABBREVIATIONS

AA1 Action Alternative 1
AA2 Action Alternative 2
AC alternating current

ac-ft acre-feet

ADA Americans with Disabilities Act Adjudication 1969 Cow Creek Adjudication

ADU Abbott Ditch Users APE area of potential effects Basin Plan Water Quality Control Plan BA biological assessment biological evaluation BEBIA Bureau of Indian Affairs BLM Bureau of Land Management best management practice **BMP**

BO Biological Opinion

Cal FIRE California Department of Forestry and Fire Protection

Cal Fish and Game
Cal PUC
California Public Utilities Commission
Cal SC
California state species of concern
California DOF
California Department of Finance
California RPS
Renewable Portfolio Standard

California SBOE California State Board of Education

California SWRCB California State Water Resources Control Board

CEQA California Environmental Quality Act

CFP California fully protected
CFR Code of Federal Regulations

cfs cubic feet per second

CNPS California Native Plant Society
Corps U.S. Army Corps of Engineers

Commission Federal Energy Regulatory Commission

CRWQCB California Regional Water Quality Control Board CVRWQCB Central Valley Regional Water Quality Control Board

CWA Clean Water Act

CZMA Coastal Zone Management Act

DC direct current

DEIS draft environmental impact statement

DO dissolved oxygen

DOI Department of the Interior DPS distinct population segment

EFH essential fish habitat

EIS environmental impact statement

ESA Endangered Species Act
ESU evolutionarily significant unit

°F degrees Fahrenheit FC federal candidate FD federal delisted

FEIS final environmental impact statement FERC Federal Energy Regulatory Commission

Forest Service U.S. Department of Agriculture, Forest Service

FPA Federal Power Act
FR Federal Register
ft foot or feet

ft² square foot or square feet ft msl feet above mean sea level FT federally threatened

FWS U.S. Fish and Wildlife Service

GANDA Garcia and Associates

in. inch (es)

JRP Historical Consulting Services and the California

Department of Transportation

KOP key observation point kWh kilowatt hour(s)

LCC Land Conservation Commitment LCCP land conservation and conveyance plan

LCP land conservation plan licensee Pacific Gas and Electric LSA license surrender application

Magnuson-Stevens Act Magnuson-Stevens Fishery Conservation and

Management Act

mg/kg milligrams(s) per kilogram mg/l milligram(s) per liter

mm millimeter(s)

MOA memorandum of agreement MMP mitigation and monitoring plan

MPR market price referent

MW megawatt MWh megawatt hour

National Register
NCPC
Northern California Power Company
NEPA
National Environmental Policy Act
NHPA
National Historic Preservation Act

NMFS National Oceanic and Atmospheric Administration,

National Marine Fisheries Service

NOI notice of intent

NPS National Park Service

NTU nephelometric turbidity units

PAOT people-at-one-time
PEL probable effect level
PG&E Pacific Gas and Electric

PM&E protection, mitigation, and enhancement

project Kilarc-Cow Creek Project

Proposed Action PG&E's proposal

Pub. L. Public Law

RTE rare, threatened, or endangered

SA special animal

SCO Shasta County Ordinance

SE state endangered

SHN Consulting Engineers & Geologists and Vestra

Resources, Inc.

SHPO State Historic Preservation Officer

SPI Sierra Pacific Industries

sq mi square mile(s)

Stewardship Council Pacific Forest and Watershed Land Stewardship

Council

TCP traditional cultural property

TEL threshold effect level total personal income

TRPA Thomas R. Payne & Associates

TU Trout Unlimited
U.S.C. United States Code
USGS U.S. Geological Survey
VAOT vehicles-at-one-time

VELB valley elderberry longhorn beetle

WL watch list

WVCFC Whitmore Volunteer Community Fire Company

This page intentionally left blank.

EXECUTIVE SUMMARY

On March 12, 2009, Pacific Gas and Electric (PG&E) filed an application to surrender its license for the Kilarc-Cow Creek Hydroelectric Project (FERC No. 606). The Kilarc-Cow Creek Project is an existing project operating under an annual license since 2007. The Kilarc-Cow Creek Project is located on Old Cow Creek, South Cow Creek, and tributaries in Shasta County, California. Of the total 184.32 acres of land within the project boundary, 1.87 acres are held in trust by the United States under the jurisdiction of the Bureau of Indian Affairs.

Proposed Action

The project consists of two forebays and five diversion dams; 20 canal sections, flumes, tunnels, and associated spillways; one siphon; two penstocks; and two powerhouses with associated tailraces, switchyards, and transmission facilities. The project operates in a run-of-river mode, has an installed capacity of 4.6 MW, and generates an average of 31,100 MWh annually. Additional detail about the project is provided in section 2.1, *Existing Project Facilities and Operations*.

In its application, PG&E proposes to surrender the license for operation of the project and to decommission and remove or modify several project features, including: (1) remove diversion dams and allow for free passage of fish and sediment; (2) leave in place some diversion dam abutments and foundations to protect stream banks and provide grade control; (3) leave in place and secure powerhouse structures during decommissioning with an option for preservation of powerhouse structures for future reuse; (4) remove electric generators, turbines, and other equipment; (5) grade and fill forebays; and (6) in consultation with affected landowners, leave in place, breach, or fill canal segments and remove metal and wood flume structures. Additionally, PG&E proposes to retire access roads to the project where possible. Under PG&E's proposal (Proposed Action), the removal of the project facilities would take three years, followed by at least two years of maintenance and monitoring of the site restoration work.

Alternatives Considered

This final environmental impact statement (FEIS) analyzes the effects of project decommissioning and recommends conditions for surrender of the project license. In addition to PG&E's proposal, we consider three other alternatives: (1) Action Alternative 1 (AA1)—surrender the Cow Creek Development as proposed by PG&E, and retain sufficient infrastructure at the Kilarc Development to maintain the Kilarc forebay for recreation; (2) Action Alternative 2 (AA2)—surrender the Kilarc Development as proposed by PG&E, and retain sufficient infrastructure at the Cow Creek Development to maintain flow in Hooten Gulch so that the Abbot Ditch Users (ADU) can continue to

access their water right at the current point of diversion; and (3) No Action—continued project operation with no changes.

Action Alternative 1—Retaining Kilarc Forebay

The purpose of AA1 is to ensure continued recreational access at the Kilarc forebay. Those facilities of the Kilarc Development required to maintain the forebay would be improved to provide fish passage and to increase flows to the bypassed reach. The remainder of the Kilarc Development and the entire Cow Creek Development would be decommissioned as described in PG&E's Proposed Action. In AA1 we analyze: the impacts of the surrender and removal of the Cow Creek diversion dam, the maintenance of the Kilarc forebay and related infrastructure, and the installation of a new fish passage facility at the Kilarc main canal diversion dam and a fish screen at the entrance to the Kilarc main canal. This alternative does not include generation. This alternative assumes that an interested entity with adequate financial resources can be immediately identified to take over operation and maintenance of the remaining Kilarc facilities and monitoring required by resource agencies. Final Commission approval of the surrender of license would be dependent upon the licensee's compliance with all the conditions the Commission may require in any order accepting surrender of the Kilarc-Cow Creek license.

Action Alternative 2—Retaining Flow to ADU

The purpose of AA2 is to maintain flow in Hooten Gulch to ensure continued flow to ADU (ADU can continue to access water at the current point of diversion). Those facilities of the Cow Creek Development required to maintain flow to Hooten Gulch would be improved to provide fish passage and to increase flow to the bypassed reach. The remainder of the Cow Creek Development and the entire Kilarc Development would be decommissioned as described in PG&E's Proposed Action. In AA2, we analyze the impacts of the surrender and removal of the Kilarc diversion dam, the maintenance of the South Cow Creek main canal, and the installation of an upgraded fish passage facility at the South Cow Creek diversion dam. This alternative does not include generation. This alternative assumes that an interested entity with adequate financial resources can be immediately identified to take over operation and maintenance of the remaining facilities and monitoring required by resource agencies. Final Commission approval of the surrender of license would be dependent upon the licensee's compliance with all the conditions the Commission may require in any order accepting surrender of the Kilarc-Cow Creek license.

Proposed Action, as Modified by Staff

Under the Proposed Action, as modified by staff, the project would be decommissioned as proposed by PG&E with the inclusion of all of its proposed mitigation measures. In addition staff would include the following additional recommendations and any mandatory conditions:

A. Staff Additional Recommendations—

- PG&E should file with the Commission documentation of providing the wellowners located downgradient of the Kilarc forebay ample notice before commencement of draining the Kilarc forebay.
- PG&E should include Sierra Pacific Industries' requirement to maintain its access roads to minimum specifications when used during the Proposed Action within the project boundary.
- PG&E should file with the Commission documentation of its cooperation with Tetrick Ranch and ADU regarding the date at which water delivery to the Hooten Gulch will cease.
- Any order issued should include the terms and conditions found in the Biological Opinion from NMFS filed with the Commission on March 1, 2011.
- *B. Mandatory conditions*—The DOI reserves its authority for fishway prescriptions, but decommissioning as proposed by PG&E would remove any project-related obstacles to fish passage. Additionally, once the Commission accepts surrender of the license its authority to impose conditions on the project ceases. The California State Water Resources Control Board is expected to issue a water quality certification for the proposed decommissioning by July 30, 2011; conditions in the certification are not known at this time.

No-Action Alternative

Under the No-Action Alternative, the Kilarc-Cow Creek Project would continue to operate as it does today, under the terms and conditions of the existing annual license. There would be no disturbance of existing environmental conditions at the site, and there would be no new environmental protection, mitigation, or enhancement measures.

Public Involvement and Areas of Concern

Pre-Filing of PG&E's Application

The Commission's regulations (18 Code of Federal Regulations sections 4.38 and 6.1) require that applicants consult with appropriate resource agencies, Indian tribes, and other entities before filing an application for surrender of license. Before filing its license surrender application (LSA), PG&E held public meetings in Whitmore, Redding, and Palo Cedro, California, on March 27, May 15, and May 16, 2007, respectively. On June 13 and 14, 2007, PG&E hosted a public site visit at the project facilities. PG&E discussed the preliminary proposed decommissioning plan at meetings in Redding and Palo Cedro, California, on September 12 and 13, 2007, and held additional meetings on November 7 and 8, 2007, to discuss comments received during the 30-day comment period and the resource issues to be addressed in the LSA. PG&E consulted with federal and state resource agencies in spring and summer 2008, holding several meetings and conducting a site visit. PG&E issued the draft LSA at meetings held on September 9 and

10, 2008, in Redding and Palo Cedro, California. PG&E collected comments from interested parties and addressed them in the final LSA.

Post-Filing of PG&E's Application

On May 12, 2009, the Commission issued a notice that PG&E's application for surrender of license was accepted for filing, and soliciting comments, protests, and motions to intervene on this application. After the application was filed, Commission staff conducted scoping to determine what issues and alternatives should be addressed. Commission staff issued a scoping document to interested parties on September 15, 2009. Scoping meetings were held in Palo Cedro, California, on October 19, 2009, and in Redding, California, on October 22, 2009. In addition, two days of environmental site reviews of the project facilities were open to the public. On February 19, 2010, the Commission issued a notice of intent to complete an environmental impact statement as the National Environmental Policy Act document in lieu of an environmental assessment due to the scope of the issues.

The primary issues associated with surrendering the project license are: the potential socioeconomic effects on ADU, the potential loss of the Kilarc forebay as a recreation site and source of water for fire protection, and potential effects of dam removal on fish passage and habitat.

On June 22, 2010, Commission staff issued the DEIS for comment on the LSA. On July 14, 2010, Commission staff held a public meeting to receive comments on the DEIS in Redding, CA. Subsequently, based on requests filed by Shasta County, on July 29, 2010, staff issued a notice of its decision to host a second public meeting. On August 17, 2010, staff held a second public meeting at the Whitmore Community Center in Whitmore, CA.

Effects of Proposed Action

Geologic and Soil Resources—Under PG&E's proposal, the removal of the Mill Creek, North Canyon Creek, and South Canyon Creek diversion dams would restore the annual peak runoff magnitude, and the associated sediment transport capacity of these channels. Stored sediment behind the Kilarc and South Cow Creek diversion dams would be released.

Water Resources— Two forebays would be permanently lost. Enhancement of stream flows in the bypassed reaches would result from an increase in the average monthly flows and by restoration of natural seasonal flows. Annual peak stream flows would increase slightly.

Fisheries and Aquatic Resources—The removal of project features and the cessation of diversions would return the bypassed reaches to more natural flow conditions, and sediment transport and deposition, which is expected to result in long-term benefits for aquatic species. Short-term adverse effects on resident fish and habitat due to possible stranding during impoundment drawdowns would be mitigated by PG&E's proposed environmental measures.

Botanical Resources—A riparian and wetland system more natural to the seasonal and cyclic hydrologic conditions that prevailed prior to the project would be established. Vegetation associated with wetlands, swales, and seeps that have become established adjacent to project facilities could be adversely affected, as could vegetation in the path of new or improved access roads needed for the Proposed Action. The riparian area within Hooten Gulch may be reduced as flows downstream of the Cow Creek powerhouse would end. Mountain lady's slipper and big-scale balsam-root, special status species, would be unavoidably affected, and soil disturbance and water level alterations may provide for the adverse establishment and spread of invasive plant species.

Terrestrial Resources—Wildlife species sensitive to noise, lighting, and human activity may be temporarily affected, and there may be some mortality of non- or minimally mobile wildlife species. The discontinuation of Cow Creek powerhouse operations during spring would minimize potential effects on amphibians and turtles. The proposed environmental measures by PG&E would help mitigate any minor effects on roosting bat species, habitat for special status bird species, and nesting non-status birds

Rare, Threatened, and Endangered Species—Protection through avoidance of any elderberry shrubs would protect potential habitat for the valley elderberry longhorn beetle. Water temperatures in the South Cow Creek bypassed reach likely would be reduced, but likely would continue to exceed criteria for coldwater fisheries. Federally-listed fish species would benefit from greater, unrestricted access to valuable spawning, feeding, nursery, and overwintering habitats. Measures included in the Biological Opinion from NMFS would be included in any order issued.

Recreation—Many local residents and disabled recreators, who have traditionally used the Kilarc forebay and the day use area for recreational activities, would be adversely affected over the long-term because access to the Kilarc forebay and the recreation facilities would no longer exist. Other comparable recreation areas that provide similar recreational opportunities exist within driving distance of the project, but those alternative areas are of lower quality and would be inconvenient for many local stakeholders to access.

Land Use—PG&E's proposal would cause short-term minor adverse effects at the project due to effects of removal of project facilities on land use from the disposition of project facilities at each development. Disturbance by equipment operation and the construction of new access roads would occur. Adverse effects on fire suppression from the removal of the Kilarc forebay would be long-term and moderate due to the removal of the Kilarc forebay. The removal of augmented water flows to Hooten Gulch, and the resulting loss of flows to the Abbott Diversion, would have major long-term adverse effects on local uses of flows for domestic, agricultural, and hydropower uses.

Aesthetics—The removal of the Kilarc forebay area as a visual resource, and termination of the public's right to access this area, represents a long-term adverse effect. However, this effect would be minor because sightseeing and scenic views are possible

from other recreational areas in the general area. Any impacts to aesthetic and visual resources at the Cow Creek Development would be minor due to project facilities being located on private lands that are inaccessible to the general public.

Socioeconomics—Adverse effects to socioeconomics would occur under PG&E's proposal, including: (1) reduced property taxes paid to Shasta County by about \$41,547 annually; (2) the flow in Abbott Ditch would cease to irrigate the 312 acres of crop and pasture lands that support, in part, Tetrick Ranch and ADU farming and ranching operations; and (3) the Tetrick Hydroelectric Project would likely shut down, which would represent a loss of a source of revenue for its current owner. These adverse effects would be relatively minor effects to the overall region but major adverse effects to those entities directly affected.

Cultural Resources—The signed memorandum of agreement between the State Historic Preservation Officer and the Commission would provide mitigation for the major long-term unavoidable adverse effects on historical resources at the Kilarc and Cow Creek Developments.

Economics—In section 4.2, *Economic Analysis*, we estimate the total construction cost for the alternatives identified above. Our analysis shows that the cost would be approximately \$9,000,000 for the Proposed Action and for the Proposed Action, with additional staff recommendations.

Staff Conclusions

Based on our independent review and evaluation of the environmental and economic effects of the Proposed Action, AA1, AA2, and the No-Action Alternative with the best available information at the time of this analysis, we recommend the Proposed Action, with staff additional recommendations and mandatory conditions, as the preferred action. We recommend this because: (1) the environmental protection, mitigation and enhancement measures proposed by PG&E in its LSA, along with staff's additional recommendations, would adequately protect most environmental resources affected by the Proposed Action and should restore projects lands to a good condition; (2) there are no proponents currently in place to ensure the long-term maintenance or needed upgrades to facilities left in place or under AA1 or AA2; and (3) section 6 of the Commission's regulations allow licensees to surrender existing project licenses and cease project operation.

Under the Proposed Action, with staff additional recommendations, the Commission would authorize the decommissioning of the Kilarc and Cow Creek Developments. However, the surrender of license would become effective only after all required plans have been approved by the Commission and after all decommissioning activities at both developments and all mitigation measures are adequately completed. In addition, the water quality certificate conditions remain outstanding, but would be made part of any order issued.

This page intentionally left blank.

1.0 INTRODUCTION

1.1 APPLICATION

On March 13, 2009, Pacific Gas and Electric (PG&E or licensee) filed an application to surrender its project license for the Kilarc-Cow Creek Hydroelectric Project (FERC Project No. 606). The Federal Energy Regulatory Commission (FERC or the Commission), under the authority of the Federal Power Act (FPA), licenses and oversees the operation of non-federal hydroelectric projects in the United States. Moreover, section 6 of the FPA allows licensees to voluntarily surrender existing licenses to the Commission and cease operation of their facilities.

The Kilarc-Cow Creek Project (project) was licensed on February 8, 1980, with a termination date of March 27, 2007. The project has a total installed capacity of 4.67 megawatts (MW), and generates an average of 31,100 megawatts hours (MWh) annually (PG&E, 2009a). The project is located on Old Cow Creek, South Cow Creek, and tributaries in Shasta County, California, and consists of two developments (Kilarc and Cow Creek) (Figure 1). The project consists of two forebays; five diversion dams; 20 canal sections, flumes, tunnels, and associated spillways; one siphon; two penstocks; and two powerhouses with associated tailraces, switchyards, and transmission facilities.

A total of 184.32 acres of land are within the project boundary. Of this total, 1.87 acres are held in trust by the United States under the jurisdiction of the Bureau of Indian Affairs (BIA) for which PG&E has acquired rights for project purposes.

Prior to filing a surrender application, PG&E began the process for relicensing the project in 2002 by filing the notice of intent (NOI) with the Commission. In 2002, PG&E met with interested parties and resource agencies, including the U.S. Department of Commerce, National Oceanic and Atmospheric Administration's National Marine Fisheries Service (NMFS or NOAA Fisheries), U.S. Fish and Wildlife Service (FWS), California Department of Fish and Game (Cal Fish and Game), and California State Water Resources Control Board (California SWRCB) to discuss relicensing the project. PG&E used the results of these early meetings to prepare and file its application for new license first stage consultation document in June 2002 where PG&E proposed 28 different studies to address the issues developed through the early consultation process. PG&E received comments from NMFS, FWS, Cal Fish and Game, and California SWRCB. PG&E incorporated the comments where appropriate and modified the study plans.

After performing the relicensing studies, the resource agencies identified several measures that could be recommended for implementation to protect, mitigate, or enhance the area's resources, including: (1) increased minimum flows in bypassed reaches; (2) an

⁷ 16 U.S.C. § 791(a)-825(r).

upgraded fish ladder at South Cow Creek diversion dam; and (3) installation of new fish passage facilities on Old Cow Creek at the Kilarc main diversion dam.

PG&E concluded in early 2004 that the cost of providing the protection, mitigation, and enhancement (PM&E) measures for the resources affected by the project would outweigh the economic benefit of generation at the project over the life of a new license. In February 2004, PG&E notified interested parties about its decision to pursue decommissioning as an alternative to relicensing the project. PG&E started discussions on relicensing options and decommissioning alternatives at an interagency meeting held in March 2004. Interested parties expressed their interest in collaboratively working on the development of a decommissioning agreement with PG&E, and offered comments regarding project effects. Representatives included NMFS, FWS, the Bureau of Land Management (BLM), Cal Fish and Game, California SWRCB, Shasta County, Trout Unlimited (TU), and Friends of the River, among others. Consequently, several meetings were held in April 2004, with the purpose of identifying subject areas to be included in a formal project agreement and the desired conditions for each subject area post-decommissioning.

At the conclusion of the meetings, interested parties formulated an Agreement, which they signed on March 30, 2005. Under the Agreement, PG&E would not seek a new license for the project, but instead would surrender the project under the terms and conditions of the Agreement. PG&E would operate the project until the current license expired (on March 27, 2007) and then on an annual license basis thereafter until the project was either acquired by another applicant or decommissioned.

On March 31, 2005, PG&E filed that Agreement which was signed by the FWS, Cal Fish and Game, National Park Service (Pacific West Region) (NPS), California SWRCB, NOAA Fisheries, TU, and Friends of the River (FR). Attachment A of the Agreement contains a list of the desired conditions resulting from this Agreement.

In April 2005, Commission staff issued a notice soliciting applications for the project. Potential applicants were to file a NOI by July 7, 2005. In June 2005, the Redding City Council elected not to file a NOI for the project based on the high cost to relicense the project relative to the income expected from power production documentation. That same month, Synergics Energy Services gave notice that it intended to file an application within 18 months under the Traditional Licensing Process. However, neither Synergics Energy Services nor any other entity filed a license application within the required time.

On March 10, 2008, PG&E issued a solicitation of interest for operation of the Kilarc forebay as a recreation facility. The original letter contained a guidance document to assist interested parties in evaluating whether they would be capable of operating the Kilarc facility as required. Completed solicitation of interest forms were due back by April 24, 2008. No completed forms were received by PG&E.

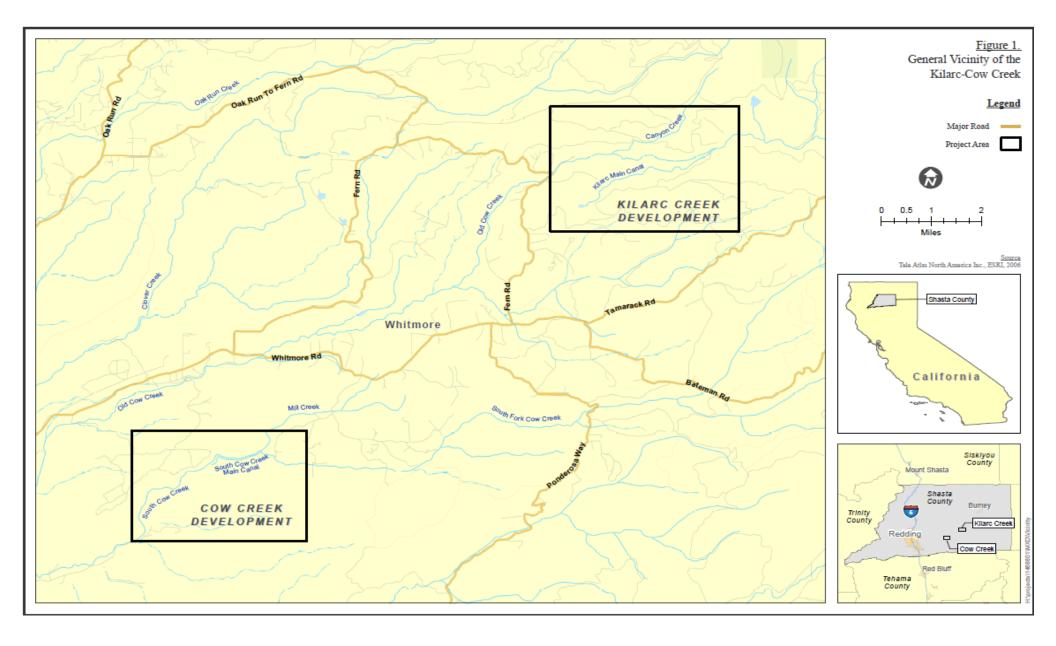


Figure 1. General vicinity of the Kilarc-Cow Creek Project, FERC Project No. 606. (Source: PG&E, 2009a).

Under the Commission's regulations at 18 Code of Federal Regulations (CFR) 6.1, an application for surrender of a project license, other than a minor license or transmission line, must be filed by the licensee in the same manner as the application for license. Pursuant to 18 CFR 16.25, where a licensee does not file an application for new license after indicating it intended to, the Commission issues notice seeking other applicants. In this case, no new license applications were received in response to the Commission's notice. Pursuant to 18 CFR 6.2, a project license may be surrendered only when the licensee has fulfilled the obligations under the license as prescribed by the Commission and project lands are restored to a satisfactory condition.

On March 13, 2009, PG&E filed an application to surrender its license to operate the Kilarc-Cow Creek Project and to decommission and remove project facilities (PG&E, 2009a). On May 12, 2009, Commission staff issued a public notice accepting the license surrender application (LSA) and soliciting motions to intervene, protests and comments, and recommendations. NMFS, DOI, and Cal Fish and Game timely filed, on July 7, 10, and 10, 2009, respectively, recommendations based on the March 30, 2005 agreement between the parties. The agencies' recommended conditions are the protection, mitigation, and enhancement measures proposed by PG&E, which we summarize in section 2.3.3, *Proposed Environmental Measures*.

The National Environmental Policy Act of 1969 (NEPA), the Commission's regulations, and other applicable laws require that we independently evaluate the environmental effects of surrendering the project license as proposed, and consider reasonable alternatives to the Proposed Action. On September 16, 2009, the Commission issued a public notice of scoping meetings and environmental site reviews to assist it in identifying the scope of the environmental issues that should be analyzed in the NEPA document. Scoping meetings and environmental site reviews were held on October 19 to 22, 2009. On the basis of comments filed in response to the scoping notice and comments made at the scoping meeting, Commission staff issued a NOI to prepare an environmental impact statement (EIS) on February 19, 2010. The Commission prepared a draft EIS (DEIS) to describe and evaluate the probable effects, including site-specific and cumulative effects of PG&E's proposal (Proposed Action) and reasonable alternatives to the Proposed Action. The DEIS was issued on June 22, 2010.

1.2 PURPOSE AND NEED FOR ACTION

The Commission must decide what conditions should be included in any surrender order issued. In addition to power and development, under the FPA the Commission must give equal consideration to the purposes of energy conservation; the protection, mitigation of damage to, and enhancement of fish and wildlife (including related

⁸ National Environmental Policy Act of 1969, as amended (Public Law [Pub. L.] 91-190. 42 U.S.C. 4321-4347, January 1, 1970, as amended by Pub. L.94-52, July 3, 1975, Pub. L.94-83, August 9, 1975, and Pub. L.97-258, Section 4 [b], September 13, 1982).

spawning grounds and habitat); the protection of recreational opportunities; and the preservation of other aspects of environmental quality.

In accordance with NEPA and the Commission's regulations (18 CFR Part 380), this FEIS assesses the effects associated with the proposed surrender and decommissioning of the project, evaluates alternatives to PG&E's Proposed Action, and makes recommendations to the Commission on whether or not to approve PG&E's application, and if approved, recommends conditions to become part of any surrender order issued.

In this FEIS, we assess the environmental and economic effects of the Proposed Action, the No-Action Alternative (today's status quo), and two Action Alternatives (Action Alternative 1 (AA1) and Action Alternative 2 (AA2)) developed by Commission staff to address comments received in scoping. Important issues that are addressed include: fish passage; effects to rare, threatened, or endangered (RTE) species; change in water quantity, protection of water quality; changes to wildlife habitat and wetlands; access to recreation; land use; impacts to socioeconomics and cultural resources.

1.3 STATUTORY AND REGULATORY REQUIREMENTS

1.3.1 Federal Power Act

1.3.1.1 Section 18 Fishway Prescriptions

Section 18 of the FPA states that the Commission is to require construction, operation, and maintenance by a licensee of such fishways as may be prescribed by the Secretaries of the U.S. Department of Commerce or the U.S. Department of the Interior (DOI).

DOI reserved its authority for fishway prescriptions in a letter dated July 10, 2009. Decommissioning of project facilities as proposed by PG&E would eliminate the existing project facilities that currently may obstruct fish passage.

1.3.1.2 Restoration of Federal Lands

The project contains 1.87 acres held in trust by the United States under the jurisdiction of the BIA, and for which PG&E has acquired rights for project purposes. Section 6.2 of the Commission's regulations (18 CFR 6.2) requires a licensee for a project located on Federal lands to restore the lands to a condition satisfactory to the Department having supervision over such lands and annual charges will continue until such restoration has been satisfactory completed. Implementation of the decommissioning plan and additional staff recommended measures would ensure that Federal lands are adequately restored.

1.3.2 Clean Water Act

Under section 401 of the Clean Water Act (CWA), an applicant for a federal license or permit for an activity which may result in a discharge into United States waters

must first obtain from the state pollution control agency in which the discharge originates certification that any such discharge will comply with applicable water quality standards. PG&E originally applied to California SWRCB for water quality certification on August 18, 2009; it simultaneously withdrew and refiled its application on July 30, 2010.

1.3.3 Endangered Species Act

Section 7 of the Endangered Species Act (ESA) requires federal agencies to ensure that their actions are not likely to jeopardize the continued existence of federally-listed endangered or threatened species or result in the destruction or adverse modification of the critical habitat of such species.

On April 23, 2008, PG&E requested that the Commission designate PG&E as the non-federal representative for informal consultation under the ESA with FWS and NMFS pertaining to project decommissioning. Pursuant to section 7 of the ESA, Commission staff granted the request in a letter issued June 16, 2008.

The federally-threatened Central Valley steelhead (*Oncorhynchus mykiss* distinct population segment [DPS]) and portions of its designated critical habitat are found in the action area of the proposed project. Early coordination for ESA section 7 consultation with NMFS included several meetings in August and December 2008. On April 30, 2009, PG&E submitted a draft biological evaluation (BE) to NMFS. Several phone communications followed, and NMFS submitted comments on the draft BE to PG&E on June 12, 2009.

On August 26, 2009, PG&E filed a BE with the Commission, in which PG&E determined that the Proposed Action may directly or indirectly affect listed fish species managed by NMFS, including the Central Valley steelhead. PG&E determined that the Proposed Action is not likely to adversely affect Central Valley spring-run Chinook salmon (*O. tshawytscha*), as this species is not likely to occur within the action area. Most of the components of the Proposed Action are designed and anticipated to result in long-term beneficial effects to steelhead and Chinook salmon and designated critical habitat in the action area.

On July 8, 2009, PG&E submitted a letter to FWS requesting concurrence with the determination of not likely to adversely affect the federally threatened California redlegged frog (*Rana aurora draytonii*), federally threatened valley elderberry longhorn beetle (*Desmocerus californicus dimorphus*), and the fisher (*Martes pennanti*), a candidate species. FWS submitted a letter dated September 10, 2009, concurring with the determination, provided PG&E's proposed conservation measures for the California redlegged frog were implemented. This letter concluded informal consultation with FWS, provided there were no modifications to the project that may result in new potential effects to these species.

In response to PG&E's BE, the Commission requested additional information on the effects of the proposed project on the California red-legged frog and valley elderberry longhorn beetle (VELB) in a letter to PG&E dated September 16, 2009. PG&E filed a

response on October 6, 2009, explaining the informal consultation that took place regarding these two species. The Commission staff finds that no further section 7 consultation is needed with the FWS.

The Commission issued a biological assessment (BA) to FWS and NMFS on May 6, 2010. On May 19, 2011, NMFS received the filing from the Commission and started formal Section 7 consultation. On March 1, 2011, the NMFS filed its Biological Opinion (BO) on the Proposed Action and its effects on the Federally-listed threatened spring-run Chinook salmon, threatened Central Valley steelhead, and their designated critical habitat.

Our analysis of project effects on threatened and endangered species is presented in section 3.3.6, *Rare, Threatened, and Endangered Species*.

1.3.4 Magnuson-Stevens Fishery Conservation and Management Act

The Magnuson-Stevens Fishery Conservation and Management Act (Magnuson-Stevens Act) requires federal agencies to consult with NMFS on all actions that may adversely affect essential fish habitat (EFH). EFH in Cow Creek and its tributaries has been designated for the Central Valley steelhead but not for the federally threatened Central Valley spring-run Chinook salmon. NMFS filed recommendations pursuant to the Magnuson-Stevens Act on July 7, 2009. In this letter, NMFS stated that the PM&E measures proposed by PG&E would satisfy the requirements of the Magnuson-Stevens Act.

Additionally, as part of its BO, filed with the Commission on March 1, 2011, NMFS stated that decommissioning of the project will not adversely affect the EFH of Pacific salmon and adopts the ESA conservation recommendations of the BO as the EFH conservation recommendation.

1.3.5 National Historic Preservation Act

Section 106 of the National Historic Preservation Act (NHPA) requires that every federal agency "take into account" how each of its undertakings could affect historic properties. Historic properties are districts, sites, buildings, structures, traditional cultural properties (TCPs), and objects significant in American history, architecture, engineering, and culture that are eligible for or listed in the National Register of Historic Places (National Register). The Commission is to seek concurrence with the State Historic Preservation Officer (SHPO) on any finding of effect or no effect for historic properties, and allow the Advisory Council on Historic Preservation an opportunity to comment. In the event that Indian tribe properties are identified, section 106 requires that the Commission consult with any potentially interested Indian tribes that might attach religious or cultural significance to such properties.

By letter dated April 23, 2008, PG&E requested that the Commission designate PG&E as the non-federal representative for the purpose of section 106 consultation with the California SHPO pertaining to the mitigation of the effects of the proposed project

decommissioning on historic resources. Pursuant to 36 CFR § 800.2(c)(4), Commission staff granted PG&E's request in a letter issued June 16, 2008.

In March 2008, PG&E requested searches of the Native American Heritage Commission and local historical societies for records of individuals with interest or information concerning the project and its history. Based on the lists received, PG&E distributed letters to local tribes and individuals seeking information regarding cultural resources in the project area on April 10, 2008.

By letter dated September 17, 2008, PG&E requested concurrence from the California SHPO on the following items: (1) the Kilarc and Cow Creek powerhouses are eligible for the National Register; (2) the Kilarc and Cow Creek hydroelectric systems (canals, bridges, dams, flumes, siphons, tunnels, spillways, berms, forebays, and penstocks) are not eligible individually or as components of historic districts due to their lack of integrity; and (3) avoidance of the five unevaluated prehistoric sites is appropriate for the purposes of decommissioning the systems. By letter dated November 4, 2008, the California SHPO replied with concurrence on the determination of eligibility and finding of effect, and concurred with the findings and conclusions of the section 106 technical report prepared for the project. A memorandum of agreement (MOA) between the California SHPO and the Commission has been drafted to mitigate for unavoidable adverse effects to sites eligible for the National Register caused by surrender activities. By letter dated March 22, 2010, the Commission requested comments on the surrender application and mitigation measures from the Advisory Council on Historic Preservation, as well as the California SHPO and any interested Indian tribes. No additional comments have been received to date. In July 2011, the MOA was signed by the Commission and sent to the California SHPO for concurrence and signature.

Effects of the Proposed Action on cultural resources are discussed in section 3.3.11, *Cultural Resources*.

1.4 PUBLIC REVIEW AND CONSULTATION

1.4.1 Pre-Filing Consultation

The Commission's regulations (18 CFR sections 4.38 and 6.1) require that applicants consult with appropriate resource agencies, Indian tribes, and other entities before filing an application for surrender of license. Pre-filing consultation must be complete and documented according to the Commission's regulations. To begin consultation under the license surrender process, PG&E held several public meetings in Whitmore, Redding, and Palo Cedro, California, on March 27, May 15, and May 16, 2007, respectively. Notices for these public meetings and all subsequent public meetings were placed in local newspapers, and letters were sent to interested parties. During the meetings, PG&E explained the license surrender process, and solicited comments from interested parties to assist in identifying issues of concern prior to developing a preliminary proposed decommissioning plan. On June 13 and 14, 2007, PG&E hosted a public site visit at the project facilities.

At September 12 and 13, 2007, meetings in Redding and Palo Cedro, PG&E issued the preliminary proposed decommissioning plan to interested parties and discussed the scope of decommissioning. After a 30-day public comment period, PG&E reviewed comments received, developed a response to comments table, and held additional meetings on November 7 and 8, 2007, to discuss comments and resource issues to be addressed in the LSA. Based on these meetings, PG&E finalized the scope of additional studies that would be prepared for the draft LSA.

PG&E consulted with federal and state resource agencies in spring and summer 2008, holding several meetings and conducting an environmental site review. On July 25 and August 21, 2008, PG&E distributed letters to all interested parties to inform them of project status, and PG&E issued the draft LSA at meetings held on September 9 and 10, 2008, in Redding and Palo Cedro, California. The meeting on September 9 also began a 60-day comment period for the draft LSA, which ended on November 8, 2008. PG&E collected comments from interested parties and addressed them in the final LSA.

1.4.2 Responses to Public Notice

On May 12, 2009, the Commission issued a "notice of application accepted for filing, soliciting motions to intervene and protests, ready for environmental analysis, and soliciting comments, recommendations, and terms and conditions." The deadline for filing comments was July 11, 2009, and reply comments from PG&E were due August 25, 2009. Table 1 includes a record of all comments filed in response to the public notice.

Table 1. Responses to the May 12, 2009, Public Notice of PG&E's application. (Source: Staff)

Commenting Entity	Date Filed	Type of Comment
Tetrick Ranch	June 12, 2009	Comment
Ruth Patrick	June 15, 2009	Protest
Tetrick Ranch	June 15, 2009	Meeting Request
KC, LLC (doing business as KC Hydro, supported by Davis Hydro)	June 19, 2009	Motion to Intervene, Comments
Nancy Martin	June 25, 2009	Comments, Protest
R. Snider	June 25, 2009	Comments, Protest
Susan Bradfield	June 29, 2009	Comments, Protest

⁹ Several comments were received after the filing deadline, but were still considered in this FEIS

Commenting Entity	Date Filed	Type of Comment
NMFS	July 7, 2009	Motion to Intervene, Comments, Recommended Terms and Conditions
Tuscan Heights Lavender Gardens	July 6, 2009	Comments, Protest
DOI, Office of the Solicitor	July 6, 2009	Motion to Intervene
Paul & Maria Burnham	July 6, 2009	Comments, Protest
David W. Albrecht	July 9, 2009	Comments, Protest
TU and Friends of the River	July 9, 2009	Motion to Intervene
California SWRCB, Division of Water Rights	July 9, 2009 and July 14, 2009	Comments
DOI, Office of Environmental Policy and Compliance	July 10, 2009	Recommendations, Terms and Conditions
David W. Albrecht	July 10, 2009	Motion to Intervene
David W. Albrecht	July 10, 2009	Comments, Protest
Cal Fish and Game	July 10, 2009	Motion to Intervene, Comments, Recommendations
Save Kilarc Committee	July 13, 2009	Motion to Intervene, Comments
Shasta Historical Society	July 13, 2009	Motion to Intervene
Tetrick Ranch, Abbott Ditch Users (ADU), and Shasta County	July 13, 2009	Motion to Intervene, Comments
KC Hydro	July 13, 2009	Motion to Intervene, Comments
Shasta County	July 14, 2009	Comments, Protest
Save Kilarc Committee	July 16, 2009	Comments, Protest
KC Hydro	July 21, 2009	Reply Comments
George McCart	July 27, 2009	Comments, Protest
Save Kilarc Committee	August 17, 2009	Comments, Protest
Davis Hydro	August 25, 2009	Reply Comments
Laura Carnley, Save Kilarc Committee	August 25, 2009	Reply Comments

Commenting Entity	Date Filed	Type of Comment
T. and K. Wroe and T. Kamp, Save Kilarc Committee	August 25, 2009	Reply Comments
Frank Galusha, Save Kilarc Committee	August 27, 2009	Reply Comments
Tetrick Ranch	August 25, 2009	Supplemental Comments
PG&E	August 20, 2009	Reply to Motions to Intervene
Steve Nevares, PG&E	August 20, 2009	Affidavit in Support of PG&E's Reply
Evergreen Shasta Power, LLC	January 22, 2010	Motion to Intervene Out-of-Time
Sierra Pacific	January 22, 2010	Motion to Intervene Out-of-Time

1.4.3 Scoping

The NEPA scoping process was completed as part of the opportunity for public input on the LSA. To support and assist the environmental review, the Commission formally initiated the public scoping process for the project on September 15, 2009, with issuance of the scoping document. Commission staff conducted an evening public meeting on October 19, 2009, in Palo Cedro, California, and a daytime agency scoping meeting, which was also open to the public, on October 22, 2009, in Redding, California. All interested individuals, organizations, and agencies were invited to attend one or both of the scoping meetings, and to assist Commission staff in identifying the scope of the environmental issues that should be analyzed in the DEIS on the Proposed Action. There was also a public environmental site review on October 20 and 21, 2009.

Any person who was unable to attend a public scoping meeting, or desired to provide further comment, was encouraged to submit written comments and information to the Commission by October 16, 2009. Table 2 includes a record of all comments filed in response to the scoping document, meetings, and environmental site review.

¹⁰ Several comments were received after the filing deadline, but were still considered in this DEIS. Commission staff indicated at the public scoping meeting that staff would accept scoping comments for a reasonable amount of time after the conclusion of the October 22, 2009 meeting.

 Table 2.
 Scoping Comments. (Source: Staff)

Commenting Entity	Date Filed
David W. Albrecht	October 8 and October 13, 2009
David W. Albrecht	October 14, 2009
Robert J. Roth	October 14, 2009
Robert J. Roth	October 14, 2009
Thomas "Glenn" Dye, Save Kilarc Committee	October 15, 2009
Robert J. Roth	October 16, 2009
Frank Galusha	October 16, 2009
Tetrick Ranch	October 16, 2009
NMFS	October 16, 2009
David W. Albrecht	October 16, 2009
KC Hydro	October 16, 2009
Shasta County	October 19, 2009
Thomas "Glenn" Dye, Save Kilarc Committee	October 19, 2009
Thomas "Glenn" Dye, Save Kilarc Committee	October 22, 2009
Robert Carey	October 22, 2009
Robert J. Roth	October 23, 2009
Davis Hydro	October 26, 2009
KC Hydro	October 26, 2009
Tetrick Ranch	October 30, 2009

After the conclusion of the initial scoping period, Commission staff received additional comments that were addressed in the DEIS, and are listed below in Table 3.

 Table 3.
 Additional Comments. (Source: Staff)

Commenting Entity	Date Filed
NMFS	November 9, 2009
Sierra Pacific	November 12, 2009

Commenting Entity	Date Filed
Davis Hydro	November 12, 2009
NMFS	November 12, 2009
Julie Ann Garcia	November 16, 2009
Evergreen Shasta Power	November 16, 2009
Robert J. Roth	November 16, 2009
Individual	November 16, 2009
Laura Carnley	November 30, 2009
James Fletter	December 14, 2009
FWS	December 15, 2009
Shasta County	December 16, 2009
Maggie Trevelyan	December 18, 2009
Cal Fish and Game	December 22, 2009
Cal Fish and Game	December 24, 2009
Erik Poole	December 30, 2009
Tetrick Ranch	December 30, 2009
Sierra Pacific	December 30, 2009
Sierra Pacific	January 4, 2010
Erik Poole	January 14, 2010
Erik Poole	January 19, 2010
Maggie Trevelyan, Save Kilarc Committee	January 20, 2010
Tetrick Ranch, ADU, Shasta County, Sierra Pacific Industries, Inc., and Evergreen Shasta Power, LLC	January 22, 2010
Randy Carnley	January 25, 2010
Laura Carnley	January 25, 2010
Joan and Earl Wetmore	January 25, 2010
KC Hydro	January 25, 2010
Maggie Trevelyan, Save Kilarc Committee	January 27, 2010
Sandy Winters	January 27, 2010
Thomas "Glenn" Dye	January 29, 2010
Davis Hydro	February 3, 2010

Commenting Entity	Date Filed
Davis Hydro	February 5, 2010
KC Hydro	February 5, 2010
Jerry and Mary Richmond	February 5, 2010
FWS	February 5, 2010
NMFS	February 8, 2010
Cal Fish and Game	February 8, 2010
Thomas "Glenn" Dye, Save Kilarc Committee	February 8, 2010
Lynette Gooch	February 8, 2010
Richard and Lynette Gooch, Tuscan Heights Lavender Gardens LLC, The Vineyards at Tuscan Heights	February 9, 2010
PG&E	February 10, 2010
James and Sita Sherman	February 11, 2010
California SWRCB	February 11, 2010
PG&E	February 11, 2010
Brian Johnson, Trout Unlimited and Kelly L. Catlett, Friends of the River	February 16, 2010
Peter Hufford, Hufford Ranch	February 16, 2010
Richard and Lynette Gooch, Tuscan Heights Lavender Gardens LLC, The Vineyards at Tuscan Heights	February 16, 2010
David W. Albrecht	February 16, 2010
Laura Carnley, Thomas "Glenn" Dye, Ruth Patrick, Kathy Roth, Friends of Cow Creek Preserve	February 16, 2010
Arthur M. Tilles	February 19, 2010
California SWRCB	February 19, 2010
Tetrick Ranch, ADU, Shasta County, Sierra Pacific Industries, Inc., and Evergreen Shasta Power, LLC	February 22, 2010
KC Hydro	February 22, 2010
KC Hydro	March 26, 2010
KC Hydro	March 29, 2010

Commenting Entity	Date Filed
Todd Wroe	March 29, 2010
KC Hydro	April 8, 2010
KC Hydro	April 12, 2010
KC Hydro	April 16, 2010
Earl and Joan Wetmore	April 21, 2010
KC Hydro	April 21, 2010
Davis Hydro	April 26, 2010
National Marine Fisheries Service	May 10, 2010
Susan Gummerus	May 16, 2010

1.4.4 Summary of Comments Received

Other than PG&E's and the resource agencies' comments, the majority of the comments filed are from local residents who object to the licensee's proposed surrender of the project. The comments include recommendations for another entity to: assume power generating operations at the project; maintain the Kilarc forebay for recreational and fire-fighting purposes; maintain current flows in Hooten Gulch for continued access to existing points of diversion; and implement alternative measures to enhance fish habitat and address agency concerns regarding fish passage. The comments include statements by Shasta County and several private entities, and a petition signed by 129 individuals. Commission staff developed two Action Alternatives to address these comments. These alternatives are described in section 2.4, Action Alternative 1, and section 2.5, Action Alternative 2, and the environmental effects of these alternatives are discussed in section 3.0, Environmental Analysis.

Local landowners downstream of the Cow Creek Development comment that decommissioning the project would remove their source of irrigation water, which would affect their livelihoods as ranchers. These effects are addressed in section 3.3.2, *Water Resources*, and in section 3.3.10, *Socioeconomics*. Several commenters suggest that decommissioning the Cow Creek forebay may affect local groundwater availability, which is discussed in section 3.3.2, *Water Resources*. Some commenters dispute the current limitations imposed on anadromous fisheries by the existing dams or question the importance of opening fish passage. These comments are addressed in section 3.3.3, *Fisheries and Aquatic Resources*. Several commenters mention impacts to riparian and wetland habitat if flows are not available for Hooten Gulch and Abbott Ditch after decommissioning. These impacts are addressed in section 3.3.4, *Botanical Resources*.

Some commenters raise concerns about the potential loss of cultural and recreational resources, and the loss of the Kilarc forebay as a source of water for fighting forest fires; these comments are addressed in sections 3.3.7, *Recreational Resources*, 3.3.8, *Land Use*, 3.3.9, *Aesthetics*, and 3.3.11, *Cultural Resources*. Some commenters mention the loss of a renewable source of energy and the expense of decommissioning; these comments are addressed in section 3.3.10, *Socioeconomics*. One commenter expresses concern about the possibility that mine tailing contaminants may have built up behind the dam and that these could be released during decommissioning. This comment is addressed in section 3.3.1, *Geologic and Soil Resources*.

On January 22, 2010, Tetrick Ranch, ADU, Shasta County, Sierra Pacific Industries, Inc., and Evergreen Shasta Power, LLC, filed a document titled an offer of settlement, which makes several recommendations. The filing makes comments and recommendations similar to those previously filed by Tetrick Ranch, ADU, Shasta County, Sierra Pacific Industries, Inc., and Evergreen Shasta Power. These comments and recommendations are addressed in section 3.0, *Environmental Analysis*, under the appropriate resource sections as stated above. NMFS, Cal Fish and Game, PG&E, FWS, and TU with Friends of the River filed responses objecting to the recommendations, on February 8, 8, 10, 11-12, and 16, 2010, respectively. California SWRCB filed a response to the recommendations on February 19, 2010, noting that it neither supports nor objects to the recommendations and maintains its independent regulatory authority. Other comments were filed objecting to or supporting the recommendations. Tetrick Ranch, ADU, Shasta County, Sierra Pacific Industries, Inc., and Evergreen Shasta Power, LLC, filed reply comments on February 22, 2010.

On January 25, 2010, KC Hydro filed a request for Commission determination of voluntary licensing and termination of license surrender proceedings. PG&E filed a response on February 10, 2010.

On May 10, 2010, NMFS filed additional comments stating that it has received no convincing evidence that the proposed alternatives mentioned above (which retain existing dams, fish ladders and screens, and would divert more than 90 percent of instream flows from the river) would provide a higher conservation value for the resources than PG&E's Proposed Action.

1.4.5 Comments on DEIS

The following entities commented on our DEIS, issued June 22, 2010, pursuant to the public notice requesting comments. The public notice established an original commenting deadline of August 9, 2010. However, by notice dated July 1, 2010, staff extended the deadline to filing comments on the DEIS until August 25, 2010. These comments and our responses are included in Appendix A of this FEIS.

¹¹ This offer of settlement is known by staff as the Community Proposal, see section 2.6, *Alternative Considered but Eliminated from Further Analysis*.

Table 4.Comments on the DEIS. (Source: Staff).

Commenting Entity	Date Filed
The Kilarc Foundation	June 23, 2010
Tetrick Ranch	June 24, 2010
Davis Hydro, LLC.	June 23, 2010
Pacific Gas and Electric Company	June 24, 2010
Shasta County Board of Supervisors	June 29, 2010
Robert Baiocchi of California Fisheries and	July 6, 2010
Water Unlimited	
Shasta County Board of Supervisors	July 6, 2010
Maggie Trevelyan	July 7, 2010
Congressman Wally Herger	July 12, 2010
California Department of Fish and Game	July 9, 2010
National Marine Fisheries Service	July 13, 2010
Residents of Whitmore and Shasta County	July 22, 2010
John Higley	July 22, 2010
Margret Wagner	July 22, 2010
Jeanie Theobald	July 26, 2010
Davis Hydro, LLC	July 26, 2010
Congressman Wally Herger	July 26, 2010
James E. Hawley	July 26, 2010
Pacific Gas and Electric Company	August 5, 2010
The Kilarc Foundation	August 6 and 9, 2010
KC Hydro	August 10, 2010
California Department of Forestry and Fire	August 11, 2010
Protection – Shasta-Trinity Unit	
Margaret Trevelyan	August 16, 2010
Save Kilarc Committee	August 17, 2010
Charles and Debbie Nicora	August 17, 2010
Heidi Silva	August 17, 2010
California Department of Fish and Game	August 20, 2010
John R. Higley	August 22, 2010
Betsy Bivin	August 24, 2010
National Marine Fisheries Service	August 24, 2010
Lyle Todd and Kimberly Wroe	August 24, 2010
Davis Hydro, LLC	August 25, 2010
Tetrick Ranch and Evergreen Shasta Power LLC	August 25, 2010
People of Whitmore and Shasta County	August 25, 2010
KC Hydro	August 25, 2010

Commenting Entity	Date Filed
Pacific Gas and Electric Company	August 25, 2010
California State Water Resources Control	August 25, 2010
Board	
Lori Newsom	August 25, 2010
California State Water Resources Control	August 25, 2010
Board	-
George DeFillipo	August 25, 2010
Evergreen Shasta Power, LLC	August 25, 2010 (Motion to Intervene)
Thomas Glenn Dye	August 25, 2010
Eick Poole	August 25, 2010
U.S. Department of the Interior	August 25, 2010
Frank Galusha	August 25, 2010
Save Kilarc Committee	August 25, 2010
Sierra Pacific Industries	August 25, 2010 (Motion to Intervene)
Friends of the River and Trout Unlimited	August 25, 2010
Tracy Edwards	August 25, 2010

Comments filed on the DEIS after the comment period, yet still considered in this FEIS:

Commenting Entity	Date Filed
Congressman Wally Herger	August 26, 2010
Don and Sandy Winter	August 27, 2010
George DeFillipo	August 30, 2010
Jerry and Mary Richmond	September 2, 2010
Pacific Gas and Electric Company	September 7, 2010
California Department of Fish and Game	September 7, 2010
Robert Keech	September 15, 2010
Congressman Wally Herger	September 16, 2010
David Albrecht	September 17, 2010
Pacific Gas and Electric Company	September 24, 2010
Frank Galusha	September 27, 2010
Robert Keech	October 5, 2010
Pacific Gas and Electric Company	October 10, 2010
Robert Keech	January 7, 2011
Davis Hydro, LLC	January 14, 2011
NOAA Fisheries	February 24, 2011
Davis Hydro, LLC	March 22, 2011
Davis Hydro, LLC	March 23, 2011
PG&E	March 29, 2011
Davis Hydro, LLC	April 7, 2011

See the table in Appendix A for staff's response to all comments on the DEIS.

This page intentionally left blank.

2.0 PROPOSED ACTION AND ALTERNATIVES

In accordance with NEPA guidelines, this FEIS considers the licensee's Proposed Action, the No-Action Alternative, and two Action Alternatives developed by Commission staff to address comments received in scoping.

2.1 EXISTING PROJECT FACILITIES AND OPERATIONS

The project is located in Shasta County, California, about 30 miles east of the city of Redding, near the community of Whitmore. The project covers two separate drainage areas, Old Cow Creek (Kilarc Development) and South Cow Creek (Cow Creek Development), which are part of the Cow Creek watershed. Cow Creek drains to the Sacramento River.

The project has a total installed capacity of 4.67 MW, has generated on average 31,100 MWh of electricity annually, and has an estimated dependable capacity of 1.6 MW. Actual annual energy production for the two developments over the past three years averaged 21,272 MWh. PG&E historically used project power to meet the needs of its electric customers. The project is an "eligible renewable energy source" under California's Renewable Portfolio Standard (California RPS), which requires that 20 percent of an electrical corporation's retail sales be procured from eligible renewable energy resources no later than December 31, 2010. In order to replace the electricity production of this project, another source of renewable energy would need to be obtained. PG&E forecasts that lower cost, emission-free, and California RPS eligible renewable energy would be available to replace it.

The Kilarc and Cow Creek Developments were constructed between 1903 and 1907. The developments are presented separately below since they operate independently and are located in two different subwatersheds.

Kilarc Development

Water is diverted from North Canyon Creek into the North Canyon Creek canal at the North Canyon Creek diversion dam (Figures 2 and 3) and is conveyed to South Canyon Creek. Water is diverted from South Canyon Creek into the South Canyon Creek canal at the South Canyon Creek diversion dam. Water from South Canyon Creek canal flows into the South Canyon Creek siphon, which conveys water into the Kilarc main canal. Water is diverted from Old Cow Creek into the Kilarc main canal at the Kilarc diversion dam. Water from the Kilarc main canal flows to the Kilarc forebay and through the penstock to the Kilarc powerhouse; water is returned to Old Cow Creek near the powerhouse about 4 miles downstream from the Kilarc diversion dam. The current minimum flow requirement at the Kilarc diversion dam is 3.0 cubic feet per second (cfs).

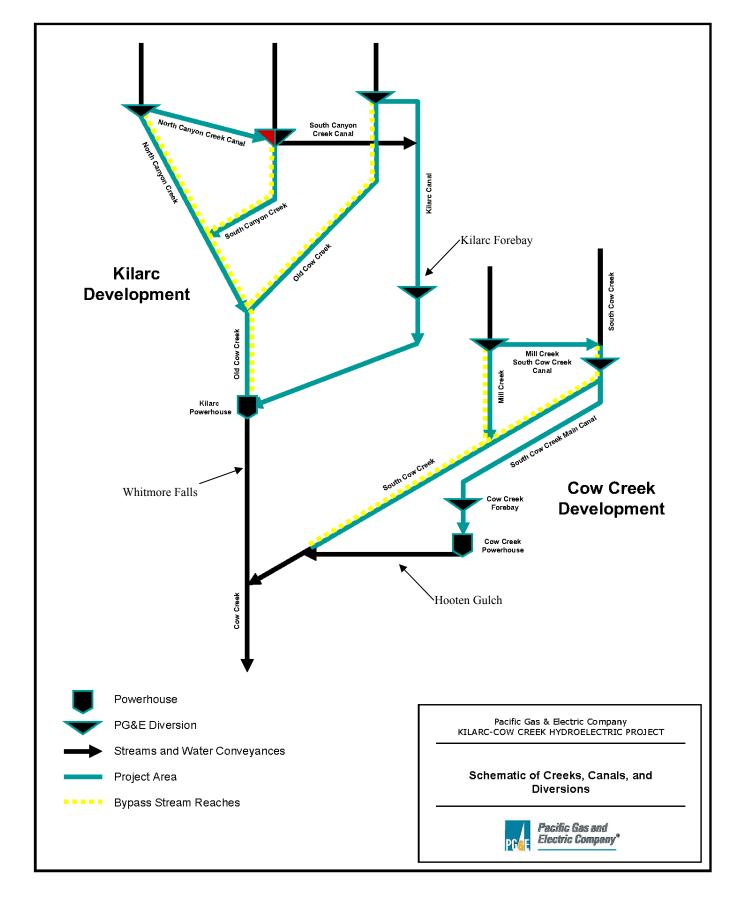


Figure 2. Kilarc-Cow Creek Project, Location of Existing Facilities. (Source: PG&E, 2009a)

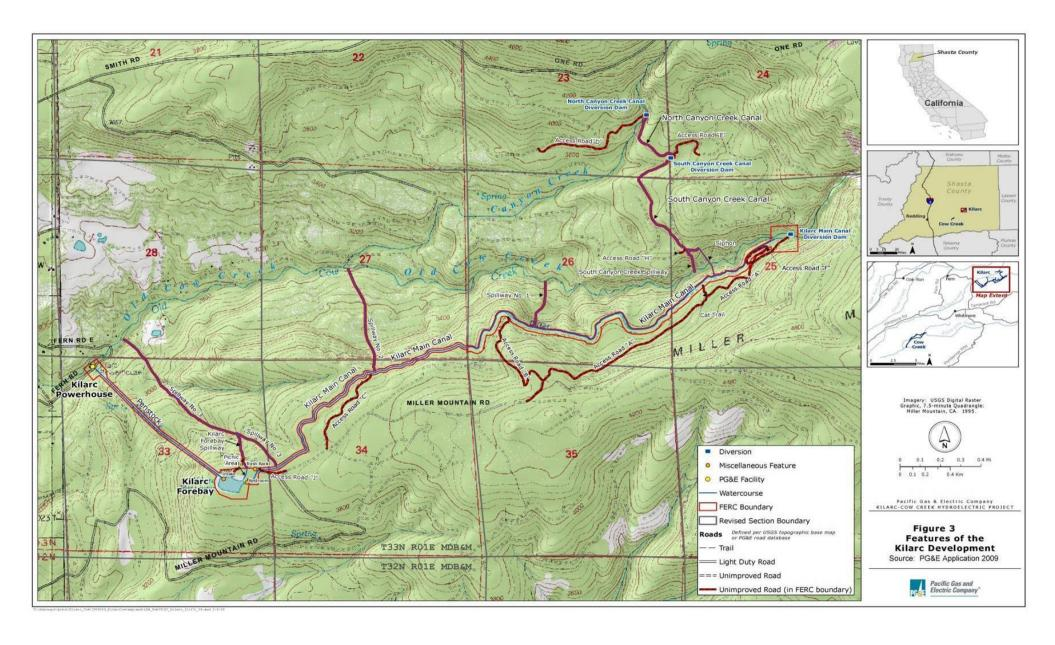


Figure 3. Features of the Kilarc Development. (Source: PG&E, 2009a)

The dam at the Kilarc forebay is earth-filled and has a maximum height of 13 feet (ft). The Kilarc penstock is 4,801 ft long and has a maximum flow capacity of 43 cfs. The spillway at the Kilarc forebay is rated for 50 cfs, which is the Kilarc main canal's approximate capacity. The elevation of the Kilarc forebay is about 3,779 feet above mean sea level (ft msl). The forebay has a gross and useable storage capacity of 30.4 acre-feet (ac-ft) and has a surface area of 4.5 acres. Water level fluctuation in the forebay during normal operation is about 1 ft. The Kilarc powerhouse is located at 2,580 ft msl and is designed for semi-automatic operation with forebay level control. The powerhouse operates unattended with alarms connected to PG&E's Pit 3 powerhouse (which is part of FERC Project No. 233). The Kilarc powerhouse is a 65-ft-wide by 40-ft-long steel frame structure composed of rubble masonry walls and a corrugated iron roof.

The Kilarc Development operates as a run-of-river facility, which uses the natural flow and elevation drop of Old Cow Creek to generate electricity. The Old Cow Creek watershed encompasses about 80 square miles (sq mi), including 25 sq mi located upstream from the Kilarc diversion dam. Average yearly runoff at the dam is 48,900 acft, about 55 percent of which is diverted to the Kilarc powerhouse.

Cow Creek Development

Water is diverted from Mill Creek into the Mill Creek-South Cow Creek canal at the Mill Creek diversion dam (Figures 2 and 4). Water is diverted from South Cow Creek into the South Cow Creek main canal at the South Cow Creek diversion dam and flows to the Cow Creek forebay. From the forebay, water flows through the penstock to Cow Creek powerhouse and is discharged into Hooten Gulch, and back into South Cow Creek about 4 miles downstream from the South Cow Creek diversion dam. The current minimum flow requirement at the South Cow Creek diversion dam is 4.0 cfs under normal water year criteria and 2.0 cfs under dry water year criteria.

The Cow Creek forebay dam is earth-filled and has a maximum height of 16 ft; the forebay has a surface area of 1 acre and a gross and useable storage capacity of 5.4 ac-ft. The forebay elevation is about 1,555 ft msl, and water surface elevation varies by about 1 ft during normal project operations. The Cow Creek penstock is 4,487 ft long. The spillway at Cow Creek forebay is rated for 50 cfs, which is the South Cow Creek main canal's approximate capacity. The Cow Creek powerhouse is located at 856 ft msl and is a steel truss structure that is about 53.5 ft long by 35 ft wide. The Cow Creek powerhouse is designed for semi-automatic operation, with forebay level control. It operates unattended, with alarms connected to the Pit 3 powerhouse.

Hooten Gulch is an existing area that receives augmentation flows from the Cow Creek powerhouse.

The Cow Creek Development operates as a run-of-river facility. The South Cow Creek watershed encompasses about 78 sq mi, including 53 sq mi located upstream from the south Cow Creek diversion dam. Average annual runoff at the dam is 79,500 ac-ft, about 37 percent of which is diverted to the Cow Creek powerhouse.

2.2 NO-ACTION ALTERNATIVE

Under the No-Action Alternative, the Kilarc-Cow Creek Project would continue to operate as it does today, under the terms and conditions of the existing annual license. There would be no disturbance of existing environmental conditions at the site, and there would be no new environmental protection, mitigation, or enhancement measures. The No-Action Alternative does not include the measures that the resource agencies would recommend under new license. The No-Action Alternative represents existing conditions and serves as our baseline for evaluating the effects of the licensee's Proposed Action and the two Action Alternatives

The existing license for the 4.67 MW project requires PG&E to continuously discharge a minimum flow of 3.0 cfs into Old Cow Creek at the Kilarc main diversion dam. The license also requires PG&E to continuously discharge into South Cow Creek at the South Cow Creek diversion dam a minimum flow of 4.0 cfs under normal water year criteria and 2.0 cfs under dry water year criteria.

2.3 PROPOSED ACTION

The following action is proposed by PG&E in its LSA (PG&E, 2009a):

2.3.1 Proposed Decommissioning of Project Facilities

PG&E proposes to surrender the license for operation of the Kilarc-Cow Creek Project and to decommission and remove or modify several project features, including: (1) remove diversion dams and allow for free passage of fish and sediment; (2) leave in place some diversion dam abutments and foundations to protect stream banks and provide grade control; (3) leave in place and secure powerhouse structures during decommissioning with an option for preservation of powerhouse structures for future reuse; (4) remove electric generators, turbines, and other equipment; (5) grade and fill forebays; and (6) in consultation with affected landowners, leave in place, breach, or fill canal segments and remove metal and wood flume structures. Additionally, PG&E proposes to retire access roads to the project where possible. PG&E would develop detailed engineering and management plans for decommissioning of the project facilities after the Commission issues an order approving decommissioning. After the Commission approves these plans and after PG&E obtains any other required permits, PG&E would commence decommissioning activities in phases beginning with either the Kilarc or Cow Creek Development and then proceeding to decommission the other development.

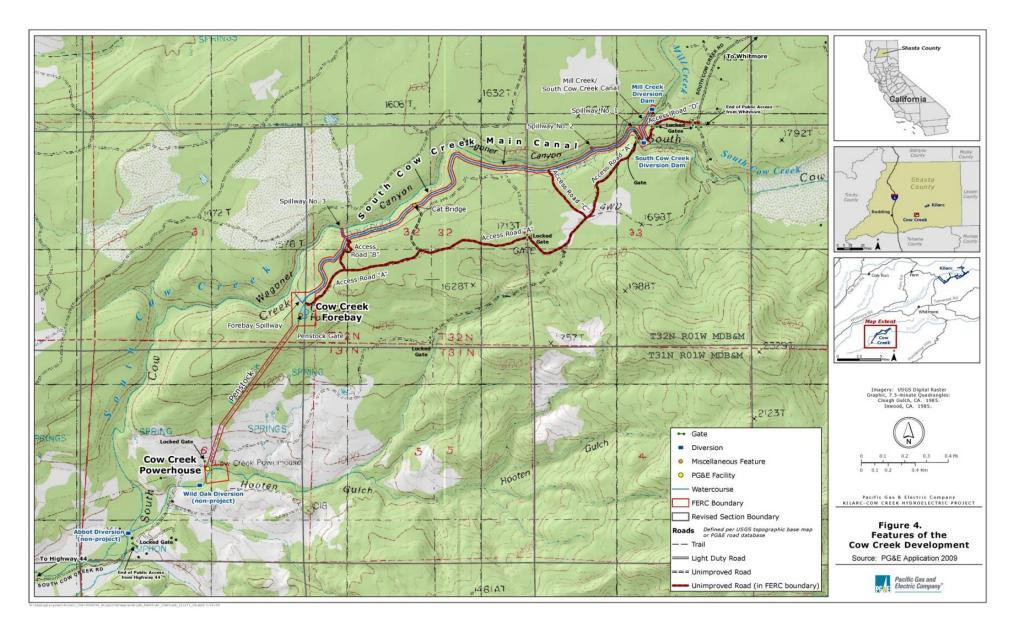


Figure 4. Features of the Cow Creek Development. (Source: PG&E, 2009a)

Table 5 presents PG&E's forecasted range of dates when decommissioning activities would take place. The dates may change as the schedule proceeds.

Table 5. Proposed schedule of decommissioning activities. (Source: PG&E, 2009a as modified by Commission Staff)

Description of Decommissioning	Forecast Range of Dates	
Activity	Start	End
PG&E develops detailed engineering and management plans and obtains permits for decommissioning	After June 2011	June 2011 to June 2013
PG&E decommissions project and ceases generation	After June 2011 to June 2013	June 2013 to June 2016
PG&E conducts post-decommissioning monitoring	June 2013 to June 2016	June 2015 to June 2018
The Commission approves decommissioning	June 2015 to June 2018	_

2.3.2 Proposed Termination of Project Operation

PG&E would continue operating the project, or some portion thereof, until decommissioning activities make such operation infeasible. Power generation would continue until facilities required for generation are removed or decommissioned. It is expected that removal of the project facilities would take three years, followed by at least two years of maintenance and monitoring of the site restoration work overseen by the Commission. Any additional monitoring would be supervised by other agencies.

2.3.3 Proposed Environmental Measures

Exhibit E of the LSA contains the following site-specific protection, mitigation, and enhancement measures proposed by PG&E for decommissioning of the project.

Geology and Soils

Measure GEOL-1: Soil erosion and sedimentation control best management practices (BMPs). To ensure the effectiveness of the long-term BMPs, PG&E would conduct post-construction monitoring for two years within the stream channel and for one year in all other construction areas.

Measure GEOL-2: Stormwater pollution prevention BMPs. PG&E would identify all potential pollutant sources, including sources of sediment (e.g., areas of soil exposed by grading activities, soil/sediment stockpiles) and hazardous

pollutants (e.g., from petroleum products leaked by heavy equipment or stored in maintenance areas). Also, PG&E would identify any non-storm-water discharges and implement BMPs to protect streams from potential pollutants and minimize erosion of topsoil.

Measure GEOL-3: Landslide control. PG&E would prepare detailed design plans and specifications to minimize the potential for landslides.

Geomorphology

Measure GEOM-1: Sediment release measures. Following removal of the South Cow Creek and Kilarc main diversion dams, PG&E would reshape the downstream face of the sediment wedge left in place at each diversion structure to an appropriate angle of repose. PG&E also would form a pilot thalweg to ensure temporary fish passage. The final design would be based on the best available information at the time prior to implementation, in consultation with NMFS, FWS and Cal Fish and Game. PG&E would allow the sediments remaining behind the diversions after excavation of the pilot channel to redistribute downstream during natural high flow events.

Measure GEOM-2: Bank erosion measures. PG&E would conduct monitoring for two years after removal of the Kilarc main canal and South Cow Creek diversion dams. The monitoring would be conducted after spring runoff, as soon as weather permits access to the sites and flows are low enough that the streambanks can be easily observed. PG&E would identify any areas of active erosion or undercutting, or areas that appear to be susceptible to erosion. If during the monitoring assessment, PG&E observes significant erosion or bank undercutting, then PG&E would implement and install erosion control measures, as feasible, in the channel.

Water Quality

Decommissioning project facilities may affect water quality through the addition of sediments or hazardous materials to the creeks. To address these effects, PG&E would implement measures GEOL-1 and GEOL-2.

Aquatic Resources

Measure AQUA-1: Isolated construction area. To minimize deconstruction effects at the five diversion dams and the Kilarc tailrace (where instream construction would be required), PG&E would isolate the construction area from the active stream using coffer dams or other such barriers. PG&E would route water around the construction area in pipes or by removing the dam in two or more phases, allowing the flow to move down the other portion of the stream, while the isolated portion of the dam is removed.

Measure AQUA-2: Fish rescue in isolated construction area. After a work area is isolated, PG&E would conduct a fish rescue to remove any fish trapped in the

work area. PG&E would relocate these fish to an area of suitable habitat within Old Cow Creek or South Cow Creek downstream of the work area.

Measure AQUA-3: Sensitive periods for steelhead and Chinook salmon. PG&E would conduct decommissioning work at the South Cow Creek diversion dam from July through September when adult anadromous salmonids are not present in South Cow Creek. In addition, PM&E measure GEOL-2 would be implemented to control sediment input, and thus turbidity, into the stream channels through use of sediment control BMPs.

Measure AQUA-4: NMFS passage guidelines for anadromous salmonids. If the South Cow Creek diversion dam cutoff walls become fish passage barriers, PG&E would modify these cutoff walls or implement other appropriate measures to meet NMFS passage guidelines (drop, velocity, depth, roughened channel, and other site-specific factors) for anadromous salmonids. PG&E would consult with NMFS on designs to provide adequate fish passage.

Measure AQUA-5: Fish passage monitoring. To assess the efficacy of PM&E measure GEOM-1 and monitor for any potential development of long-term barriers, PG&E would monitor fish passage conditions from upstream of the current sediment accumulations above the dam to a point about 10 channel widths downstream of the dam after the diversions are removed. PG&E would conduct monitoring for two years after decommissioning of each diversion dam. In each year of monitoring, PG&E would conduct monitoring once after the first major runoff event (as access conditions and staff safety allow) and once again later in the year, during the low-flow season, when the condition of the streambed can be more easily assessed.

Measure AQUA-6: Consultation with Cal Fish and Game. PG&E would consult with Cal Fish and Game on fish management options (including reduced stocking, increased catch limits, and other measures) to reduce the number of fish in the Kilarc forebay prior to decommissioning, with the intent of minimizing the number of fish needing to be rescued.

Measure AQUA-7: Fish rescue in canals and forebays. PG&E would conduct fish rescues, as needed, to rescue any fish that remain in these waters during the decommissioning process. These fish would be relocated to suitable areas to be determined in consultation with Cal Fish and Game, FWS and NMFS.

Measure AQUA-8: Retain fish screen in South Cow Creek main canal. PG&E would retain the fish screen in the South Cow Creek main canal until after any fish rescue, if needed, is complete and the canal is closed off so fish can no longer enter the canal.

Measure AQUA-9: Cow Creek powerhouse operations. PG&E would discontinue Cow Creek powerhouse operations in the spring when natural flow is present upstream of the powerhouse to avoid fish being stranded or trapped in isolated

pools and subsequently dying through predation, dehydration, or poor water quality conditions.

Measure AQUA-10: Hooten Gulch bank stability. PG&E would remove the gunite in Hooten Gulch and install replacement bank stabilization measures during the summer when the gulch is dry.

Wildlife Resources

Measure WILD-1: Pre-Construction surveys and avoidance and protection actions for amphibians, reptiles, and birds. PG&E would conduct preconstruction surveys for amphibians (foothill yellow-legged frog and California red-legged frog), reptiles (pond turtles), and any other individual at risk prior to construction activities at the diversions, forebays, and powerhouse tailraces, using standard protocols, including FWS species-specific protocols. If a California red-legged frog is found, PG&E would stop construction work and notify FWS; construction activity would recommence upon FWS approval.

PG&E would conduct pre-construction surveys for nesting birds if vegetation removal is scheduled during the breeding period (generally March 1 – September 1). If an active nest occupied by a special-status species or by other species protected by the Migratory Bird Treaty Act is found, PG&E would avoid the area and construction activities would be restricted to an appropriate distance to avoid nest disturbance until nestlings have fledged.

Measure WILD-2: Environmental training. PG&E would conduct environmental sessions with construction personnel to provide information on special-status species potentially present in the area and the avoidance/minimization measures to be implemented.

Measure WILD-3: Pre-construction surveys and avoidance and protection actions for raptors. PG&E would conduct pre-construction surveys for raptors at protocol or standard distances and at appropriate times of the day or year. If an active raptor nest is found within the survey area, PG&E would avoid the nest and restrict deconstruction activities to an appropriate distance to avoid nest disturbance until nestlings have fledged.

Measure WILD-4: Pre-construction surveys and mitigation measures for elderberry shrubs. PG&E would conduct protocol pre-construction elderberry surveys within 100 ft of any deconstruction activities that could affect vegetation. If an elderberry shrub with one or more stems greater than 1 inch (in.) in diameter could be directly or indirectly affected by the activities, then any required measures in the range of the valley elderberry longhorn beetle (FWS, 2003, as cited in PG&E, 2009a) would be implemented.

Measure WILD-5: Pre-construction surveys for bats. If deconstruction activities are initiated between March 1 and September 30, PG&E would conduct preconstruction surveys for bats at the tunnels and powerhouses.

Measure WILD-6: Wildlife exclusion from tunnels. PG&E would seal off project tunnels at both ends for public safety, which would exclude wildlife from entry or habitation.

Measure WILD-7: Speed limit on access roads. PG&E would implement a speed limit of 15 miles per hour on project roads and temporary access roads while decommissioning activities are conducted.

Botanical Resources

Measure BOTA-1: Mitigation and monitoring plan (MMP). PG&E would prepare and implement an MMP for effects to riparian and wetland vegetation, and, in consultation with private landowners, the restoration of abandoned or temporary roadbeds to include compaction issues, seeding, mulching, and planting as part of the permitting process. The MMP would be developed in consultation with the U.S. Army Corps of Engineers (Corps), Cal Fish and Game, and California SWRCB.

Measure BOTA-2: Pre-construction surveys. PG&E would conduct pre-construction surveys for special-status plants in all areas that would be disturbed by decommissioning activities.

Measure BOTA-3: Avoidance of special-status plants. PG&E would avoid any identified populations of special-status plants to the extent practical.

Historic Resources

Measure HIST-1: Documentation. An MOA has been signed to address the unanticipated discovery of human remains, and the long-term management and treatment of the National Register-eligible powerhouses. As stipulated in the MOA, PG&E would prepare photographic, architectural, and written documentation that meets Historic American Building Survey and Historic American Engineering Record standards prior to commencing decommissioning activities.

Measure HIST-2: Securing Buildings. PG&E would secure the two powerhouse structures from unwanted entry, provide adequate ventilation to the interiors, shut down or modify the existing utilities and mechanical systems, and employ maintenance and monitoring measures for the buildings.

Archaeological Resources

Measure ARCH-1: Archaeological resources summary. PG&E would avoid all ground-disturbing activities in the vicinity of the five identified eligible or unevaluated archaeological sites. A qualified PG&E or consulting archaeologist would monitor project activities if they occur within 50 feet of these identified resources. If PG&E cannot avoid ground-disturbing activities at or near the five sites, PG&E would conduct formal evaluations of the sites' eligibility for listing in

the National Register and California Register of Historic Resources, and contact the California SHPO prior to any disturbance.

Measure ARCH-2: Unanticipated archaeological sites. If archaeological resources are accidentally disturbed during decommissioning activities, PG&E would immediately stop all work within the immediate vicinity, contact the California SHPO, and have a qualified archaeologist evaluate the discovery and provide recommendations, if an archaeological monitor is not already present.

Measure ARCH-3: Encountering human remains. If human remains are encountered as a result of decommissioning activities, PG&E would immediately stop all work in the vicinity and immediately contact the county coroner and the California SHPO. In addition, a qualified PG&E or consulting archaeologist would be contacted immediately to evaluate the discovery, if a monitor is not already present. If the human remains are Native American in origin, then PG&E would request that the coroner notify the Native American Heritage Commission within 24 hours of this identification.

Land Use

Measure FIRE-1: Spark arrestors. PG&E would equip earth-moving and portable equipment with internal combustion engines with a spark arrestor to reduce the potential for igniting a wildland fire.

Measure FIRE-2: Fire suppression equipment. PG&E would maintain appropriate fire suppression equipment during the highest fire danger period, from April 1 to December 1.

Measure FIRE-3: Flammable materials. On days when a burning permit is required, PG&E would remove flammable materials to a distance of 10 ft from any equipment that could produce a spark, fire, or flame, and PG&E would maintain the appropriate fire suppression equipment.

Measure FIRE 4. Portable gas-powered tools. On days when a burning permit is required, PG&E would not use portable tools powered by gasoline-fueled internal combustion engines within 25 ft of any flammable materials.

2.3.4 Agency Response to Licensee's Proposal

NMFS, DOI, and Cal Fish and Game concur with the measures proposed (see Section 2.3.3, *Proposed Environmental Measures*) by PG&E. DOI reserves its authority for fishway prescriptions, but decommissioning as proposed by PG&E would remove any project-related obstacles to fish passage. PG&E applied to California SWRCB for water quality certification on August 18, 2009 and simultaneously withdrew and refiled its application on July 30, 2010. Conditions of the water quality certificate are unknown at this time.

2.3.5 Discussion of Water Rights

The Proposed Action and Action Alternatives would change the distribution of flows in Old Cow Creek and South Cow Creek. Many people filed comments regarding water rights and the distribution of flow in South Cow Creek and the Hooten Gulch under the Proposed Action and Action Alternatives.

Under the Proposed Action, the change in the distribution of flow to the Hooten Gulch below the Cow Creek powerhouse would adversely impact the existing ADU diversion and the Tetrick Hydroelectric Project. Under the Proposed Action, the Hooten Gulch would not have sufficient flows to fulfill the ADU water right at the current point of diversion (See section 3.3.2.1 Water Quantity). In addition, the Tetrick Hydroelectric Project ¹³ would not be able to continue to generate if flows from the Cow Creek powerhouse are discontinued. Various parties interpret the adjudicated location and history of the ADU diversion differently. This has led to a dispute over water rights and a disagreement regarding appropriate mitigation for the impact to ADU and Tetrick Ranch.

In the case of the ADU diversion, PG&E and ADU have different interpretations of where the ADU diversion is located according to the 1969 adjudication. PG&E argued that the adjudication allows for the ADU to divert their water right from South Cow Creek – not Hooten Gulch. Additionally, PG&E stated that water rights are an issue to be determined by the State of California, not the Commission, and PG&E did not propose any mitigation for the loss of access to the existing point of diversion. The ADU argued that the current point of diversion is allowed under the adjudication and that PG&E should be required to mitigate for the loss of access to the water right at the current point of diversion.

In comments filed on August 13, 2009, Tetrick Ranch stated that, "Prior to the installation of the present PG&E water conveyance system, the Tetrick Ranch and the Abbott Ditch Users had their own diversions and water conveyance system." In addition, Tetrick Ranch stated that, "before the construction of the Project, the ADU had a water diversion located in the main channel of South Cow Creek approximately 1,500 feet north of the confluence of Hooten Gulch and South Cow Creek." Tetrick Ranch also

¹³ The Tetrick Hydroelectric Project (FERC Project No. 6594) is a privately owned mini-hydro facility with a generating capacity of 110 kilowatts located just downstream of the Cow Creek tailrace. This facility operates pursuant to a conduit exemption issued by the Commission in 1982 (see 21 FERC ¶ 62,446 (1982)). Project No. 6594 currently obtains water from the Cow Creek powerhouse flows released to Hooten Gulch. This project is referred to as Wild Oak Development in the PG&E LSA and the Poulton Hydroelectric Project in comments from Tetrick Ranch/ADU.

stated that the change in location of the ADU diversion was moved as part of an agreement under which PG&E's predecessor would be able to use ADU's water allocation to generate electricity and, in exchange PG&E's predecessor paid for moving the diversion. In an August 25, 2010 filing, ADU refuted the idea that the ADU diversion was relocated at the time the Cow Creek Development was constructed.

The record of comments made regarding this issue is more extensive that what has been described above. However, these comments present the conflicting positions on the ADU water right issue in this proceeding. It is clear from these comments that the facts regarding the ADU water right are in dispute. The authority to interpret and adjudicate water rights is reserved for the States. In addition, Section 27 of the FPA reserves to the States the authority to enforce alleged violations of state water rights.¹⁴ Whether or not the Proposed Action would violate the water rights of others is a matter to be determined by the State of California, not the Commission.

For the purpose of this FEIS, Commission staff has an obligation to evaluate the impacts of the Proposed Action, including the cessation of flows to Hooten Gulch downstream of the Cow Creek powerhouse. The environmental impacts of discontinuing powerhouse flows to Hooten Gulch is thoroughly characterized and analyzed below under each resource area. In this analysis, Commission staff assumes that the existing points of diversion for ADU and Tetrick Ranch will remain in place and will utilize natural flows from Hooten Gulch when available.

Several commenters state that, following PG&E's abandonment of its water rights, other interested parties may gain those water rights thereby reducing the anticipated benefits under the Proposed Action. These commenters suggest that Commission staff take into consideration the future potential for others to acquire those water rights and the environmental impact of those supposed future diversions.

In comments filed July 10, 2009, DOI stated that, "It is our understanding that because the area is adjudicated, and the water rights are non-consumptive, there should not be an opportunity for a third party to come in and claim the abandoned water." In comments filed July 14, 2009, the California SWRCB states that, "PG&E, the California Department of Fish and Game, and the State Water Board staff have met and agree that PG&E's plan to abandon their water rights is the appropriate course of action to facilitate Project decommissioning."

In its evaluation of the surrender application, the Commission must only consider those actions that are related to the application pending before the Commission and are in

¹⁴ See <u>City of Tacoma</u>, 71 FERC ¶ 61,381 at 62,489 (1995) and <u>Skokomish Indian Tribe v. FERC</u>, No. 95-70656 (9th Cir. Jan. 29, 1996).

the foreseeable future. The future disposition of PG&E's abandoned water rights is entirely unknown at this time. In addition, the resource agencies participating in this proceeding have confidence that the abandonment of PG&E's water rights (as part of the Proposed Action) would result in realized environmental benefits and that it is unlikely that another entity would have an opportunity to attain the abandoned water rights in the future. Therefore, in this FEIS, staff's analysis is based on PG&E abandoning its water rights as described in its application for surrender.

2.4 ACTION ALTERNATIVE 1

Under Action Alternative 1 (AA1) the Kilarc forebay and related infrastructure would be maintained in order to provide recreational access. Features of the Kilarc Development that are not necessary for forebay maintenance would be removed as described in the Proposed Action. PG&E would decommission the Cow Creek Development as described in the Proposed Action, and PG&E would implement all of the PM&E measures proposed for the Cow Creek development. No power generation would occur at either project development.

In the Kilarc Development, the North and South Canyon diversions, canals, and siphon would be decommissioned as described in the Proposed Action in order to address resource agency concerns regarding fish passage. The penstock intake, penstock, powerhouse, and switchyard would also be decommissioned as described in the Proposed Action, and the tailrace would be filled as described in the Proposed Action.

A fish passage facility would be designed and installed at the Kilarc main canal diversion dam to support upstream passage of steelhead trout, and fish passage would be monitored during salmon and steelhead migratory periods. A fish screen would be designed and installed at the entrance to the Kilarc main canal to block entrainment of resident and anadromous fish from Old Cow Creek into the canal (see Section 3.3.2.2.3 and 4.2).

In consultation with NMFS, FWS and Cal Fish and Game, the division of flows between the Kilarc main canal and Old Cow Creek channel would be evaluated under various flow conditions to optimize habitat and water quality conditions in Old Cow Creek and the Kilarc forebay. The Kilarc main canal diversion dam and canal intake would be modified as necessary to adjust for delivery of a target flow to the main canal and a revised minimum instream flow to the bypassed reach.

The Kilarc main canal structures and overflow spillways would be upgraded and maintained. Alternative configurations to maintain circulation and water quality in the Kilarc forebay would be evaluated (e.g., relocation of spillway, construction of a berm separating the diversion canal discharge and spillway, modification of penstock intake to serve as primary spillway), and the preferred configuration would be designed and implemented. The Kilarc forebay would be left in place, and Cal Fish and Game would continue management and stocking of the forebay for a rainbow trout put-and-take recreational fishery. The access road and public facilities at the Kilarc forebay, including

access for the disabled, ¹⁵ would be maintained, with installation of additional signage as necessary.

This alternative assumes that an interested entity with adequate financial resources can be immediately identified to take over operation and maintenance of the remaining Kilarc facilities, implement improvements for fish passage, and conduct any monitoring required by resource agencies. Under AA1, PG&E would be responsible for decommissioning the Cow Creek Development and those portions of the Kilarc Development not required to maintain the Kilarc forebay. These facilities would be decommissioned as described in the Proposed Action. PG&E would not be responsible for the implementation of the upgrades to project facilities or the design and installation of fish passage facilities. Final Commission approval of the project surrender of license would be dependent upon completion of these conditions.

In their comments on the DEIS, many stakeholders and community members state that AA1 and AA2 are not economically feasible, that no one was proposing them, and that staff should instead analyze other alternatives that have been put forth. Commission staff developed this alternative specifically to address the numerous comments regarding the desired retention of the Kilarc Forebay as a recreation site. This alternative analyzes what environmental measures would be required in order to leave project facilities in place in order to meet the goal of retaining the Kilarc Forebay. We do not include a hydropower generation component because the impacts of such operation are already considered under the No-action alternative. Staff addresses the comments regarding analyses of specific alternatives proposed during this proceeding in section 2.6 *Alternatives Considered but Eliminated from Further Analysis* below.

Commission staff recognizes that this alternative would require certain water rights to be in place and that the disposition of water rights under this alternative would be a matter to be determined by the California SWRCB. In addition, this alternative would require the use of PG&E project facilities and the sale, lease, or use of project facilities as described under this alternative would be at PG&E's discretion.

2.5 ACTION ALTERNATIVE 2

Under Action Alternative 2 (AA2), the South Cow Creek main canal would be maintained in order to ensure continued flow to ADU, and an upgraded fish passage facility at the South Creek diversion dam would be installed. PG&E would decommission the Kilarc Development as described in the Proposed Action, and PG&E would implement all of the mitigation and enhancement measures proposed in its LSA for that development. No power generation would occur at either project development.

¹⁵ The Kilarc recreation facilities are not compliant with the Americans with Disabilities Act (ADA) guidelines, but disabled persons can and do use these facilities because there is fairly wide access across a level area to the forebay shoreline and the picnic areas and restroom can be accessed from flat terrain and nearby parking.

In the Cow Creek Development, the Mill Creek diversion dam and canal and the Cow Creek powerhouse and switchyard would be decommissioned as described under PG&E's Proposed Action. The existing fish ladder and fish screen at the South Cow Creek diversion dam would be removed, and a new fish passage facility that meets current standards would be designed and installed in its place to improve upstream passage of migratory salmonids. Fish passage would be monitored during salmon and steelhead migratory periods. A new fish screen that meets current standards would be designed and installed at the entrance to the South Cow Creek main canal to block entrainment of resident and anadromous fish from South Cow Creek into the canal.

The South Cow Creek diversion dam and canal intake would be modified as necessary to provide to the main canal a flow adequate to provide 13.13 cfs for ADU. All flow above 13.13 cfs would be released to the South Cow Creek bypassed reach below the diversion dam. The main canal structures and overflow spillways would be upgraded and maintained. The Cow Creek forebay would be filled and graded, and the main canal extended through the former forebay area to the penstock intake. The penstock and tailrace would be maintained for discharge to Hooten Gulch.

Access and maintenance agreements would need to be developed with private landowners as necessary to maintain access roads to the South Cow Creek main canal diversion dam, canal, and penstock.

This alternative assumes that an interested entity with adequate financial resources can be immediately identified to take over operation and maintenance of the remaining Cow Creek facilities, implement improvements for fish passage, and conduct any monitoring required by resource agencies. Under AA2, PG&E would be responsible for decommissioning the Kilarc Development and those portions of the Cow Creek Development not required to provide water to the Hooten Gulch. These facilities would be decommissioned as described in the Proposed Action. PG&E would not be responsible for the implementation of the upgrades to project facilities or the design and installation of fish passage facilities. Final Commission approval of the project surrender of license would be dependent upon completion of the conditions described for the Cow Creek and Kilarc Developments.

Commission staff developed AA2 specifically to address the numerous comments regarding retention of the existing ADU diversion. This alternative analyzes what environmental measures would be required in order to leave project facilities in place in order to meet that goal. However, the issues involved with this alternative are the same as those addressed above under AA1, see Section 2.4.

2.6 ALTERNATIVES CONSIDERED BUT ELIMINATED FROM FURTHER ANALYSIS

Davis Hydro Alternative

On June 18, 2009, Davis Hydro¹⁶ filed an alternative for consideration titled, An Alternative to the Demolition of the Kilarc Hydropower Project. The Davis Hydro proposal is supplemented in numerous additional filings including: a letter filed February 22, 2010, where Davis Hydro submits two more alternatives which build on earlier suggested alternatives; a July 26, 2010 filing summarizing its participation and documents filed during this proceeding; an August 25, 2010 filing of comments on the DEIS and an outline of its proposals and progress to date; and an updated summary of the Davis proposal filed on January 14, 2011. The many alternatives that Davis Hydro proposes include similar variations on the same theme and are all summarized in the January 14, 2011 filing. In summary, Davis Hydro proposes to maintain the Kilarc Development for hydropower operations while using project infrastructure and revenue to conduct fisheries restoration work. Several fisheries restoration projects would be funded by revenues from operating the Kilarc Development. The Davis Alternative includes operating the Kilarc development as it is now for a source of green electricity, except the Kilarc canal will become a multipurpose headrace, research, public outreach, and education facility. Davis Hydro proposes that the old transformer building by the powerhouse would become a research station equipped with bench space, offices, living facilities, and various fish labs because the major component of the proposal if anadromous fish restoration. The Davis Alternative does not include any plan for the Cow Creek Development.

Davis Hydro proposes to maintain water diversions and instream flows very similar to those under the current license. Some variations include minor changes in flows during certain time periods, mostly for fisheries enhancements in the canals or other built infrastructure (for example: at night during the spring; during spawning and/or juvenile downstream migration). However, instream flows would remain largely the same as they exist under the current license. Davis Hydro states that the goal of the fisheries restoration work would be to restore and enhance the steelhead fishery in Old Cow Creek. Davis Hydro's proposals also include modifying existing infrastructure such as: installing fish screens; installing inflatable dams, introducing spawning gravel and woody debris; and constructing additional flumes. The proposals rely significantly on creating new spawning and juvenile rearing areas in the canals and forebay. The bypassed reach of Old Cow Creek would not play a significant role in Davis Hydro's steelhead restoration projects. Davis Hydro also suggests off-site mitigation projects but does not elaborate on what those projects would entail.

¹⁶ Many filings have been made by KC Hydro LLC, Davis Hydro LLC, and Sackheim Consulting. These parties are working in collaboration with each other. For clarity, we refer to this group and their filings collectively as Davis Hydro.

The Davis Hydro Alternative is similar to the No-Action Alternative, where flows are maintained at the Kilarc Development as currently licensed. Therefore, the environmental effects of the Davis Hydro Alternative are largely analyzed in the range of alternatives included in this FEIS. The Davis Hydro Alternative would result in the similar conditions as under the existing license for all of the following resource areas: Botanical, Wildlife, Recreation, Aesthetic, Land Use, Cultural, and Socioeconomics. These conditions are described under the Affected Environment sections, and analyzed under the No-Action Alternative section for each resource area.

The Davis Hydro Alternative would likely provide a benefit to public outreach by involving the local community in various ways such as the proposed planting efforts; creating summer jobs for local youth; increasing community awareness; and connecting young people and their families to the health of the river through education, according to its January 14, 2011 filing.

The modifications to project works under the Davis Hydro Alternative would result in similar impacts to geology and soils resources as described in section 3.3.1.3, *Environmental Effects of Action Alternative 1* for the Kilarc Development. Construction and ground disturbance would cause short-term minor adverse impacts to these resources. Because flows would remain very similar to existing conditions, water quality conditions in the bypassed reach of Old Cow Creek and downstream of the project would remain as they currently are. Construction could cause short-term temporary impacts to water quality, mainly by increasing turbidity. These impacts would be similar to the water quality impacts described in section 3.3.2.2.3, *Environmental Effects of Action Alternative 1* for the Kilarc Development. With regard to Fisheries Resources, the Davis Hydro Alternative would not increase flow in the bypassed reach of Old Cow Creek. Therefore, aquatic habitat and fish passage would remain the same as it currently exists in the bypassed reach.

Much of the Davis Hydro Alternative does not consist of concrete plans but possibilities, which would require the completion of studies (outside the scope of this proceeding) in order to determine if such measures would be feasible and/or beneficial. Its fisheries enhancement methods are largely experimental, untested, and speculative. For example, in its June 19, 2009 filing, Davis Hydro states that a fish screen could be located downstream of the existing gauging station below the Kilarc diversion dam; however, Davis states that the exact use and even the need for the fish screen would be determined at a later date.

Cal Fish and Game, FWS, and NMFS have filed comments on many occasions that unequivocally state that those agencies do not support the Davis Hydro Alternative, and even Davis Hydro states that its methods are untested, experimental, and may not result in an enhanced fishery. In summary, the agencies state, and we agree, that the Davis Hydro Alternative: does not use established fisheries management practices; lacks scientific support or literature documentation; is highly experimental and untested; and provides no evidence that it is economically feasible. In a letter to Cal Fish and Game,

filed with the Commission on February 3, 2010, Davis Hydro agrees with many of Cal Fish and Game's concerns stating that their methods are experimental and untested. In its June 26, 2010, filing Davis Hydro agrees that the agencies concerns regarding Davis' proposals are, "...serious and reasonable."

The Davis Hydro Alternative does not include any increase in flows in the bypassed reach of Old Cow Creek which has been identified by Commission staff and the resource agencies as an important measure to improve aquatic habitat for all aquatic resources. The Davis Hydro proposed fisheries mitigation methods are untested and experimental and are not recommended by the fisheries resource agencies. There is not sufficient information, science, or detail presented by Davis Hydro for Commission staff to determine that Davis Hydro's fisheries enhancement measures would likely result in benefits to fisheries resources. In fact, Davis Hydro presents a myriad of possibilities which may or may not be implemented after appropriate studies are conducted.

In addition, Davis Hydro states that fisheries enhancement measures would be funded by project revenues. However, the Davis Hydro Alternative does not present any financial analysis or cost estimates to support its conclusion that project revenues would be sufficient to fund its proposed measures. There is no evidence that Davis Hydro's mitigation and enhancement measures could be funded by operation of the Kilarc Development. Many of the genetic studies, facilities upgrades, and monitoring measures included in the Davis Hydro Alternative would be expensive to implement and maintain. Commission staff cannot analyze whether the measures proposed in the Davis Hydro Alternative are economically feasible or if revenue from hydropower operations at the Kilarc Development would be sufficient to fund them because the Davis Hydro Alternative lacks the specificity for Commission staff to do so.

Additionally, all of the measures contained within the Davis Hydro Alternative require that PG&E lease, sell, give, or by some other means transfer the right to use project infrastructure to Davis Hydro (or the Kilarc Trust). Despite many opportunities to do so, at the time of this analysis PG&E has not indicated that they have any intent to enter into an agreement by which the Davis Hydro Alternatives could be implemented using PG&E-owned facilities.

Due to the lack of detail, scientific foundation, and scientific analysis, in addition to the reasons discussed above, Commission staff does not recommend the Davis Hydro Alternative and eliminates it from further detailed consideration in this FEIS.

Community Proposal

On January 22, 2010, Tetrick Ranch, ADU, Shasta County, Sierra Pacific Industries, Inc., and Evergreen Shasta Power, LLC filed a Community Proposal. ¹⁷ The

¹⁷ The filing was titled an "Offer of Settlement"; however, the filing is unilateral and is a settlement agreement in name only. Neither PG&E (the licensee), nor the federal and state resource agencies that are involved in the Kilarc-Cow Creek surrender are

Community Proposal includes maintaining project infrastructure and diversions for continued hydropower generation at both the Kilarc and Cow Creek Developments.

At the Kilarc Development, the Community Proposal includes no major changes. The Community Proposal states that the North Canyon Creek Diversion Dam and Canal would be removed and would provide an additional 2.5 cfs of minimum flows to the bypassed reach of Old Cow Creek. However, these diversions have not been operated in over seven years, in part, because of the requirement to meet superior downstream water rights on South Canyon Creek. Therefore, contrary to the Community Proposal's statement, removing these small diversion dams is not expected to increase minimum flows, especially during periods of low flow where the increase in flows would be most beneficial.

Because there are no major proposed changes, the Community Proposal would result in the same environmental conditions at the Kilarc Development as under the existing license for all resource areas. These conditions are described under the Affected Environment sections and analyzed under the No-Action Alternative for each resource area below

At the Cow Creek Development, the Community Proposal includes minor increases in flow to the bypassed reach of South Cow Creek. The increases in flow would depend on total flows at the South Cow Creek diversion dam and the time of year. Flows under the Community Proposal do not differ significantly from current licensed conditions, particularly during low flow periods. The Community Proposal would provide less flow and fewer benefits to aquatic habitat for aquatic resources in the bypassed reach than the Proposed Action, AA1, and AA2.

The Community Proposal states that Evergreen Shasta Power would seek to improve the fish ladder at the South Cow Creek diversion dam. The proposal states that improvements are contingent upon resource agency consultation and available funds. If improvements to the fish ladder were made in consultation with the resource agencies, fish passage for resident and anadromous fish could be improved on South Cow Creek. However, in response to the Community Proposal, fisheries resource agencies state that current flows in the bypassed reach present fish passage issues. Therefore, it is not

parties to the filing. In the context of hydropower license proceedings, the Commission has stated that a "settlement" that is not supported by the licensee or any of the resource agencies with jurisdiction in the matter is not truly a settlement, but is rather simply a recitation of the filer's position in this case. See *Erie Boulevard Hydropower*, *L.P.*, 117 FERC ¶ 61,189 at Pg.63 (2006). This does not mean that we will not consider and, where appropriate, adopt recommendations made by entities other than the licensee or the resource agencies. Indeed, in this instance, the recommendations were considered by staff as we examined the range of alternatives.

40

certain if improvements in the fish ladder would result in benefits to fish passage without increases in flows in the bypassed reach.

During scoping, Evergreen Shasta Power and Tetrick Ranch proposed improving salmonid habitat in the Hooten Gulch and South Cow Creek downstream of the confluence with Hooten Gulch. However, Cal Fish and Game state that the Hooten Gulch lacks the complexity (sinuosity, cover, multiple habitat types) that is found in the bypassed reach of South Cow Creek. During the site visit in October 2009, Commission staff also observed conditions in the Hooten Gulch and agree with Cal Fish and Game's assessment. Furthermore, staff notes that much of the immediate riparian land of the Hooten Gulch downstream of the powerhouse is grazing pasture where cows have direct access to the stream. In addition to providing more complexity, the bypassed reach offers a more buffered (vegetated and inaccessible to livestock) riparian corridor than that observed in the Hooten Gulch.

The Community Proposal also includes a provision for contributing to a fund for environmental measures to be implemented in the Cow Creek watershed for a 25-year period. The Commission generally does not favor environmental enhancement funds as a preferred mitigation measure. The Commission prefers to require specific measures to resolve specific project impacts; particularly where it is not clear to what extent the funds would be used for activities that are related to the project. The fund in the Community Proposal is not specific to project-related impacts.

On February 8, 2008 (and expanded on in a filing on May 10, 2010), NMFS unequivocally objects to the Community Proposal on both procedural and substantive grounds. NMFS states that the proposal does not provide a substantial basis to indicate that fisheries benefits would be likely, practical, or beneficial. All of the resource agencies, with the exception of California SWRCB (which neither opposes nor advocates the Community Proposal) object to the Community Proposal because it does not provide the increased instream flows considered necessary for the enhancement of aquatic resources.

The Community Proposal is similar to the No-Action Alternative in that it continues diversions very similar to the existing conditions. At the Cow Creek Development, this alternative would result in the same conditions as under the No-Action Alternative for all of the following resource areas: Botanical, Wildlife, Recreation, Aesthetic, Land Use, Cultural, and Socioeconomics. These conditions are described under the Affected Environment sections, and analyzed under the No-Action Alternative section for each resource area.

The proposal to upgrade the South Cow Creek fish ladder and modify project works to better control flows would result in similar impacts to geology and soils resources as described in section 3.3.1.4, *Environmental Effects of Action Alternative 2* for the Cow Creek Development. Construction and ground disturbance would cause short-term minor adverse impacts to these resources.

Because flows would remain very similar to existing conditions, water quality conditions in the bypassed reach of South Cow Creek and downstream of the project would remain as they currently are. Any construction could cause short-term impacts to water quality, mainly by increasing turbidity. These impacts would be similar to the water quality impacts described in section 3.3.2.2.4, *Environmental Effects of Action Alternative 2* for the Cow Creek Development.

As discussed above, the Community proposal does not include increases in flows in the bypassed reaches of Old Cow and South Cow Creeks which have been identified by Commission staff and the resource agencies as an important measure to improve aquatic habitat for aquatic resources. Even if upgrades to the fish ladder on South Cow Creek are implemented, they may not improve fish passage without additional flows in the bypassed reach.

Lastly, in the January 22, 2010 filing describing the Community Proposal, Evergreen Shasta Power LLC proposes a monetary amount that it would pay PG&E for the acquisition of project property (\$1.1 million or fair market value). The filing also states that Evergreen Shasta would prepare two exemption applications (dividing the developments into two projects) at its own expense (at an estimated cost of one million five hundred dollars) consistent with the proposal (described above) to ensure continuation of the existing project features. Therefore, this Community Proposal requires that PG&E lease, sell, give, or by some other means transfer the right to use project infrastructure to Evergreen Shasta Power, LLC. Despite many opportunities to do so, at the time of this analysis PG&E has not filed with the Commission or indicated that they have any intent to enter into an agreement by which the Community Proposal could be implemented using PG&E-owned facilities.

For the reasons discussed above, Commission staff does not recommend the Community Proposal and eliminates it from further detailed consideration in the FEIS.

Leave Facilities In-Place Alternative

Commission staff has considered leaving facilities at the Kilarc and Cow Creek Developments in place. The purpose of this alternative would be to maintain current infrastructure necessary for a possible future license at the facility. There would be no construction measures under this alternative. Under this alternative, there would be no power generation at either development. The diversion dams would not be removed; the diversion dam abutments and foundations would remain in place; the two powerhouses would be secured after dismantling or making inoperative the electric generators, turbines, and other equipment necessary for operation. The two forebays would not be filled-in as proposed but would remain in place, as would the penstocks, all canal segments and flume structures. No additional access roads would be constructed and existing roads would be retired in place.

PG&E would be required to file a plan, for Commission approval, ensuring that the project is inoperable and meets all safety standards before any surrender would

become effective. Under the leave-facilities-in place alternative, there would be no or minimal disturbance to the existing environment. There would be no new environmental protection, mitigation, or enhancement measures, as recommended by the resource agencies in their 2005 agreement with PG&E. Under the leave facilities in-place alternative, the diversions required for project operation (at each development) would be discontinued. The gates on the diversion dams would be closed ensuring that water does not pass through the canals. All flows would pass through the natural channels of Old Cow and South Cow Creeks, increasing flows through the bypassed reaches. This alternative would leave the project's canals, forebays, and penstocks in place but they would not continue to receive flows through the existing project. Any necessary fish rescues to eliminate stranding in the canals would be required. The forebays would not be filled-in as under the Proposed Action. The reservoir levels would be dependent on natural precipitation and evaporation. Therefore, the reservoirs could not be expected to be a reliable source of fire prevention water. There would be less fish passage than currently exists at Cow Creek and no improved fish passage would occur at Kilarc. Fish stocking measures at the Kilarc forebay would cease. Additionally, because no discharges would occur from the Cow Creek powerhouse, Hooten Gulch would return to its natural, ephemeral condition as observed upstream of the powerhouse.

The environmental impacts of leaving the facilities in place have been examined throughout our analysis of both the No-Action Alternative and the Proposed Action for the various resource areas. The impacts on the various resources, as a result of eliminating water diversions, would be the same as under the Proposed Action except there would be no adverse construction-related impacts. Project infrastructure would continue to present barriers to fish passage for resident and anadromous fish as described under the No-Action Alternative. Therefore, staff is not analyzing the leave facilities in-place alternative separately throughout this FEIS.

Staff does not consider the leave-in-place alternative reasonable because: (1) there is uncertainty regarding the time frame that such facilities would remain abandoned and the facilities would require maintenance; (2) the Commission would no longer be responsible to oversee compliance and any needed maintenance, and the Commission could no longer require PG&E to decommission project works in the future; (3) there is uncertainty that PG&E would ever sell such facilities to another party (which would also fall outside the purview of the Commission); (4) there is uncertainty regarding what would occur to the federal lands within the project that are currently held in trust by the U.S. Bureau of Indian Affairs; (5) there would be no significant environmental benefits under this alternative and enhancement measures would not be required without oversight in place; and (6) the Commission could not require PG&E to continue to maintain the fish passage facilities on South Cow Creek after decommissioning so fish passage on South Cow Creek would decrease. For the above stated reasons, Commission staff does not recommend the leave facilities in-place alternative and eliminates it from more detailed analysis in this FEIS. However, an overall comparison of all alternatives, including leave facilities in-place, can be found in Section 4.0, Tables 26 and 28.

This page intentionally left blank

3.0 ENVIRONMENTAL ANALYSIS

In this section, we describe the environmental setting for the Proposed Action and the scope of our cumulative effects analysis. We also present our analysis of the environmental effects of the Proposed Action and Action Alternatives. Sections are organized by resource area (water resources, recreation, etc.). Under each resource area, we first describe the existing conditions (Affected Environment). The existing condition is the baseline against which the environmental effects of the Proposed Action and Action Alternatives are compared, including an assessment of the effects of proposed mitigation, protection, and enhancement measures, and any potential cumulative effects of the Proposed Action. Our conclusions and recommended measures are discussed in section 4.0, *Conclusions and Recommendations*.

3.1 GENERAL SETTING

The project is located in Shasta County. Shasta County is located in north-central California, at the northern end of the Sacramento Valley. The Sacramento River Basin covers 27,210 sq mi. The principal streams are the Sacramento River and its larger tributaries: the Pit, Feather, Yuba, Bear, and American Rivers to the east; and Cottonwood, Stony, Cache, and Putah Creeks to the west. Major reservoirs and lakes include Shasta, Oroville, Folsom, Clear Lake, and Lake Berryessa (Central Valley Regional Water Quality Control Board, 2007 as cited in PG&E, 2009a).

The Cow Creek watershed encompasses about 430 sq mi and drains the base and foothills of Mount Lassen in a southwest direction into the Sacramento River. The basin area is roughly bordered by Highway 299 to the north, Highway 44 to the south, and Highway 89 to the east. Cow Creek watershed is divided into five sub-basins: Little Cow Creek, Oak Run Creek, Clover Creek, Old Cow Creek, and South Cow Creek.

The project is located in the foothills at the southern end of the Cascade Mountain Range. The elevation within the project area ranges from about 856 ft msl at the Cow Creek powerhouse to 3,940 ft msl at the North Canyon Creek diversion dam. The topography varies from gently rolling low hills near the Cow Creek powerhouse to steep, narrow canyons in the upper Old Cow Creek drainage. The project area encompasses a range of scenery characteristic of the foothills of the Cascades, varying from the narrow and steep river canyons and densely vegetated river banks with conifer forest in the upper watershed to open rolling foothills with grasses and oak and pine trees with a sparse and scattered overstory in the lower watershed. The lower watershed of the project area typifies livestock rangelands vegetated with sparsely occurring oak and pine.

¹⁸ Unless otherwise noted, the sources of our information are PG&E's LSA (PG&E, 2009a), PG&E's Additional Information Requested response letter (PG&E, 2009b), and additional information filed by PG&E.

The western flanks of the Cascade and Sierra Nevada ranges gradually rise from the eastern margin of the Great Valley of California. This gradual rise causes warm moist air coming off the Pacific Ocean to condense as it cools while moving up the slope, bringing precipitation and snow. The climate of the area fluctuates with the seasons, with warm dry summers (with possible thunderstorms) and cold wet winters, and regular snowfall above 4,000 ft msl. The mean annual temperature is 59.3 degrees Fahrenheit (°F). Temperature extremes span from a high of 110°F in July to a low of 14°F in January. Based on the record from 1920 to 1994, normal annual total precipitation is 33.99 in., with the highest monthly precipitation of 5.46 in. occurring in January.

The project is located about 30 miles east of the city of Redding, near the community of Whitmore (Figure 1). The project occupies property owned by PG&E, or property for which PG&E has acquired the necessary land rights. Land adjacent to the project is privately owned, and access to many of the project features is gained via easements over private roads and property. Much of the Kilarc Development is surrounded by property owned by Sierra Pacific Industries. Property adjacent to the Cow Creek Development has a number of private owners, including several large ranches.

Shasta County categorizes land uses of the project area as timber production, exclusive agricultural, and unclassified. These designations are intended for lands that are unimproved and are planned to remain open in character. Other land uses in the project area include national forest, hydroelectric project facilities, transportation systems, recreation, and conservation.

3.2 SCOPE OF CUMULATIVE EFFECTS

According to the Council on Environmental Quality's (CEQ) regulations for implementing NEPA, a cumulative effect is an effect on the environment that results from the incremental effect of the action when added to other past, present, and reasonably foreseeable future actions, regardless of what agency or person undertakes such other actions. Cumulative effects can result from individually minor but collectively significant actions taking place over a period of time to include hydropower and other land and water development activities. Based on information in the LSA, agency comments, other filings related to the project, and staff analysis, we have identified five resources that have the potential to be cumulatively affected by the cessation of operation and decommissioning of facilities at the Kilarc-Cow Creek Project: geologic and soil resources, water resources (flow distribution, water temperature), aquatic resources (migratory fish species), land use, and cultural resources.

3.2.1 Geographic Scope

The geographic scope of the analysis defines the physical limits or boundaries of the Proposed Action's effects on the resources. Because the Proposed Action would affect the resources differently, the geographic scope for each resource would vary. For water resources, the change in flow to the bypassed reaches following decommissioning of the project would affect water use and water quality, particularly water temperature.

Therefore, the geographic scope considered for analysis of the Cow Creek Development extends from the pools at the upstream diversion dams on Mill Creek and South Cow Creek to the first diversion on South Cow Creek downstream of Hooten Gulch to include the Tetrick Hydroelectric Project and Abbott Ditch Diversion (Figure 4). For the Kilarc Development the geographic scope for water resources extends from the project diversion dams at North Canyon Creek, South Canyon Creek, and Old Cow Creek downstream to the head pool of the Olsen Hydropower Project downstream of the Kilarc tailrace on Old Cow Creek (Figure 3). Old Cow Creek (Figure 3).

For fisheries resources, the geographic scope of analysis extends from the upstream-most project facilities downstream to the confluence of Cow Creek and the Sacramento River. This geographic scope is chosen because availability, access, and quality of fish spawning and nursery habitat for the listed Central Valley species units of steelhead trout and Chinook salmon would be affected in the Cow Creek Basin by this Proposed Action.

3.2.2 Temporal Scope

The temporal scope of our cumulative effects analysis includes past, present, and future actions and their possible cumulative effects on each resource. The temporal scope looks into the future, concentrating on the effect of reasonably foreseeable future actions on the resources. The historical discussion is, by necessity, limited to the amount of available information for each resource.

3.3 ANALYSIS OF PROPOSED ACTION AND ACTION ALTERNATIVES

PG&E's proposed license surrender includes: (1) remove diversion dams to stop water diversions and to allow for free passage of fish and sediment; (2) leave in place some diversion dam abutments and foundations to protect stream banks and provide grade control; (3) leave in place and secure both powerhouse structures during decommissioning with an option for preservation of powerhouse structures for future reuse; (4) remove electric generators, turbines, and other equipment; (5) grade and fill forebays; and (6) in consultation with affected landowners, leave in place, breach, or fill canal segments and remove metal and wood flume structures. Additionally, PG&E proposes to retire access roads to the project where possible.

¹⁹ Abbott Ditch Diversion spans Hooten Gulch a few feet above its confluence with South Cow Creek and consists of an 8- to 10-ft-tall concrete weir topped with removable wooden flashboards. This diversion is not part of the Kilarc-Cow Creek Project and belongs to private land owners.

²⁰ The Olsen Hydroelectric Project (FERC Project No. 8361) diverts water from Old Cow Creek 1.2 miles downstream of the Kilarc powerhouse. This project operates pursuant to a minor license issued by the Commission in 1987 (see 39 FERC ¶ 62,025 (1987)).

3.3.1 Geologic and Soil Resources

3.3.1.1 Affected Environment

The project is in the Cascade Range geomorphic province, which occupies the eastern half of the Cow Creek watershed, including the headwaters of South Cow Creek and Old Cow Creek. In general, the soils in the vicinity of project facilities are stony and rocky loam. These soils are typically composed of weathered volcanic or sedimentary rock, with low to moderately high hydraulic conductivity, and moderate available water capacity. The thickness of soil over the upper bedrock surface varies, but in general is less than 5 ft.

Under its broadest categorization, most of Old Cow Creek, South Cow Creek, and Hooten Gulch are identified as alluvial channel types. Alluvial streams are characterized by channels that can erode, transport, and deposit sediments, such that they are self-forming and self-maintained (Dunne and Leopold, 1978 as cited in PG&E, 2009a). Although the channels are predominantly alluvial types, field observations identified many short segments of the bypassed reaches dominated by bedrock interspersed between the alluvial segments. These bedrock segments are highly stable, and exert some control on the vertical bed stability throughout the alluvial segments.

Studies conducted by PG&E characterize the percentage of cobble, gravel, sand, and silt that are stored behind the dams, as well as the chemical composition of the sediments in storage, focusing on the presence of heavy metals (see section 3.3.2.2, *Water Quality*). Topographic surveys were used to estimate the volume of sediment in storage behind the Kilarc main canal and South Cow Creek diversion dams; longitudinal profiles were also surveyed to quantify the local stream gradient through the diversions.

The steeper alluvial bypassed reaches of Old Cow and South Cow Creeks are considered supply-limited systems; that is, the transport capacity (ability of flow to move sediment) is much greater than the available sediment supply. Although these channels have a large sediment supply, their capacity to transport the sediment load greatly exceeds the available material. The Old Cow and South Cow Creek's channels are also supply-limited due to the abundance of relatively immobile bedrock, boulder, and cobble material comprising the channel. Flow rates up to bank full discharge move the finer (silt, sand, and gravel) material over the more stable larger bed elements that are present. However, much higher and relatively infrequent flows are necessary to mobilize the large bed elements comprising the cascade and step-pool channel types.

In contrast, Hooten Gulch is a pool-riffle/plane-bed channel type and is considered transitional between supply-limited and transport-limited reaches. This means that finer and more easily mobilized bed material is stored along the channel (primarily in pools and mixed with the larger bed material) and the capacity to transport the finer sediments is not much greater relative to the available supply.

The diversions at Old Cow and South Cow Creeks have virtually no water storage capacity and relatively little sediment storage capacity. PG&E reports that sediments

have filled the impoundments behind both the Kilarc main canal and South Cow Creek diversion dams. Consequently, under existing conditions bedload is transported along the streambed, passing over the impounded sediments and dams into the downstream bypassed reaches. The run-of-river diversion facilities on South Cow Creek and Old Cow Creek also have limited capacity to attenuate high stream flows, because both developments have limited capacity (50-52 cfs) to divert peak flows through their main canals as well as negligible storage capacity. At higher flows capable of mobilizing bed material, a relatively high percentage of the flow will pass over the diversion dams. Thus, existing project operations likely have had very limited influence on either the natural sediment regime or the sediment transport characteristics of these streams except in the immediate vicinity of the project diversions.

There are three other project diversion dams: North Canyon Creek and South Canyon Creek diversion dams in the Kilarc Development, and Mill Creek diversion dam located on Mill Creek within the Cow Creek Development. All of these impoundments are very small in size, and thus have very small volumes of stored sediment or water storage capacity and almost no effect on downstream flow and sediment transport at higher flows under existing operations.

Kilarc Development

Upstream of the Kilarc main canal diversion dam, the Old Cow Creek channel has a cascade bedform, exemplified by steep gradients, large boulder bed elements, and random distribution of bedform types. The channel of the Old Cow Creek bypassed reach is entirely classified as cascade/step-pool. Hillside failures have occurred immediately upstream (about 700 ft) of the Kilarc main diversion dam. These failures periodically deliver large quantities of sediment and large woody debris to the channel. However, as discussed previously, the capacity of Old Cow Creek to transport this material is high, and storage of gravel and finer material through the bypassed reach is limited to small, interspersed pools and occasional bars. In alluvial systems, fine sediments are typically deposited in pools. The proportion of fine sediment (percent of pool surface area) present in pools in Old Cow Creek is very low. The average pool bed surface area covered with fine sediment is similar in pools above and below the Kilarc main canal diversion dam, with 14 and 13 percent coverage respectively. Channel bed characteristics in the bypassed reach indicate that fine material (sand, silt, and clay) supplied from bank erosion in the reach is transported downstream relatively quickly.

Most of the sediment (76 to 99 percent of the sample by weight) stored in the impounded area behind the Kilarc main canal diversion dam is gravel (2 to 64 millimeter (mm) [0.08 to 2.5 in.]) or cobble- to boulder-sized (cobble is greater than 64 mm [2.5 in.], and boulder is at least 256 mm [10.1 in.]) material. PG&E estimates the potential volume of stored sediment behind the Kilarc main canal diversion dam to be about 580 cubic yards (0.36 ac-ft). The stream gradient above the Kilarc main canal diversion dam is very steep (about 6.7 percent), and below the Kilarc main canal diversion dam the gradient is about 5.3 percent. PG&E estimates that stream gradients within the

impounded area would adjust to about 6.3 percent following removal of the dam. These steep gradients would promote very high sediment transport rates during bank full and higher flow events.

Cow Creek Development

Upstream of the South Cow Creek diversion dam, to almost 3 miles directly downstream of the South Cow Creek diversion dam, bank stability ratings are moderately high to high. For the entire bypassed channel length surveyed below the South Cow Creek diversion dam, bank stability rating is generally high with a few areas of low bank stability. Areas of low bank stability are primarily located near isolated hillslope failures within the gorge. In the first 750 ft of Hooton Gulch upstream of the Cow Creek powerhouse, bank material is rated moderately stable. In this reach, there was evidence that livestock grazing has caused bank erosion. Further upstream, there is low bank stability where friable mudstone is actively sliding into the channel. Downstream of the Cow Creek powerhouse to the confluence with South Cow Creek, the channel banks are moderately stable. Within the first 0.5 mile below the powerhouse, one 90-ft-long section of Hooten Gulch was actively eroding into the channel.

Overall, the proportion of fine sediments in South Cow Creek upstream of the diversion dam is low. The fine sediment storage in pools in the South Cow Creek bypassed reach is similar to that above the South Cow Creek diversion dam (11 percent). This indicates that past project operations have had little effect on the deposition and storage of fine sediments in South Cow Creek.

Hooten Gulch has a much greater amount of fine sediment covering the bed surface of its pools (56 percent average) than either Old Cow Creek or South Cow Creek. The dominant bed particle size in Hooten Gulch upstream from the Cow Creek powerhouse (within the surveyed reach) consists of cobble, with mixtures of boulder, sand, and gravel. Sand deposits are evident on the dry streambed in Hooten Gulch above the Cow Creek powerhouse.

Downstream from the Cow Creek powerhouse, the dominant particle size is gravel and cobble. Although fine sediment is not a dominant component of the bed material along Hooten Gulch, it is the dominant component of the eroding hillsides downstream of the powerhouse. This fine-grained eroded sediment is delivered to the channel and is deposited in pools or mixes with coarser particles on the bed of Hooten Gulch and downstream on South Cow Creek. Fine sediments cover most of the bed surface of the pool on South Cow Creek at the confluence with Hooten Gulch. Although there is no "delta" of fine sediment deposition at the mouth of Hooten Gulch or in South Cow Creek downstream of the confluence pool, it is obvious that Hooten Gulch is actively contributing fine sediment to South Cow Creek. Existing flows in South Cow Creek are adequate to transport and disperse fine sediments downstream and prevent accumulation of high bedloads of fine material in the vicinity of Hooten Gulch.

Most of the sediment (78 to 100 percent of the sample weight) stored behind the South Cow Creek diversion dam is gravel or cobble to boulder sized material. Although the sediment collected from this area ranges from silt to cobble-sized particles, silt is virtually absent, and sand represents less than 10 percent of the stored sediment.

3.3.1.2 Environmental Effects of Proposed Action

The two primary effects of the Proposed Action on soil and sediment resources are associated with: short-term erosion potential during deconstruction activities and filling of project infrastructure (e.g., canals, flumes, forebays, intake structures); and longer term mobilization and redistribution of sediment accumulated upstream of the project diversion dams following removal of those structures. The magnitude of change in the flow and sediment regime under existing licensed conditions compared to unregulated conditions for the Proposed Action was in part evaluated by assessing the change in the magnitude of geomorphically significant streamflow. The geomorphically significant streamflow is approximated as the bank full discharge, or the flow that occurs at an interval of about one and one-half years. Streamflows that are less than the bank full discharge can influence aquatic habitat or riparian conditions, but have very little influence on sediment transport or channel morphology. These lower streamflows are usually not adequate to transport sufficiently large volumes or particle sizes of sediments that comprise the typical bedload fraction of these waters.

Kilarc Development

Based on the general geomorphology and soil conditions at the Kilarc Development, the erosion potential would be lowest on gentler slopes with relatively high hydraulic conductivity, such as in the vicinity of the Kilarc forebay spillway near the downstream end of the Kilarc main canal down to Old Cow Creek (Aiken stony loam). Higher erosion potential of fine materials, which can adversely affect water quality, would occur on steep slopes with lower conductivity soils such as the Cohasset very stony loam, which underlies the Kilarc penstock and Kilarc forebay spillway in the vicinity of the Kilarc powerhouse. PG&E proposes to plug, but not remove the penstock; therefore, disturbance of this area would be minimal with only minor potential for erosion in the short-term during closing of the penstock.

The potential volume of stored sediment behind the Kilarc diversion dam that would be susceptible to scour, redistribution, and downstream transport during stream channel incision following the removal of the Kilarc main canal diversion dam is estimated to be about 580 cubic yards (0.36 ac-ft) (North State Resources, 2008). PG&E proposes to allow sediments to be redistributed downstream by natural high flow events, specifically bank full (about 1,324 cfs) or greater. Field survey results indicate that between 40 and 50 percent of the active stream channel is occupied by boulders; thus, about 230 to 290 cubic yards (0.14-0.18 ac-ft) of this stored material in the form of boulders would not be readily mobilized except at very high flows greater than bank full.

Under the Proposed Action, accumulated sediments from behind the diversion dam would be redistributed downstream, and natural gradients, flow regimes, and sediment transport characteristics should develop similar to those characteristic of stream reaches upstream of the project diversion and downstream of the Kilarc tailrace. This process would be enhanced by the creation of a temporary artificial channel through the accumulated sediment (PM&E Measure GEOM-1). Re-establishing the natural steep gradients through the existing impoundment would promote very high sediment transport rates during bank full and higher flow events. We expect that most of the finer accumulated sediment material (cobble sized and smaller) would be readily mobilized during bank full storm events and the larger boulder sized material would be mobilized only during extreme flood events. It is unknown how long it would take for Old Cow Creek to naturally mobilize and transport this volume of sediment as the rate would be dependent upon the frequency, duration, and magnitude of flood events at bank full or higher following dam removal.

Because the diversion has had minimal effect on the higher flows through the bypassed reach under existing licensed conditions, following implementation of the Proposed Action, the magnitude and frequency of full, natural, geomorphically significant peak flows along Old Cow Creek would be virtually the same as under existing project operations. Consequently, undercutting and erosion of banks would be expected to be minimal, which should be ensured by the control measures PG&E proposes (PM&E Measure GEOM-2).

The other two diversions in the Kilarc Development (the North Canyon Creek and South Canyon Creek diversion dams) have not operated to provide flows to the Kilarc Development during the last seven years because of the requirement to meet superior downstream water rights on South Canyon Creek, maintenance costs, and the relatively small volume of water provided to the development. Sediments most likely have been passing over these small diversions into the downstream reaches throughout most of the period of the existing license. The removal of the North Canyon Creek and South Canyon Creek diversion dams during the decommissioning of project facilities would result in little to no change in magnitude and frequency of full, natural, peak runoff, and the associated sediment transport capacity of these channels. The relatively small volume of accumulated sediment would eventually be transported downstream.

Our Analysis

The Proposed Action would have short term, minor impacts to geologic and soil resources during construction and following the removal of diversion dams. Staff finds that the PM&E measures PG&E proposes would be adequate to identify, control, and manage the potential for erosion and sedimentation in the short-term during construction activity (PM&E Measures GEOL-1, GEOL-2, and GEOL-3) and over the long-term as natural flows and hydrographs become re-established and reconfigure channel morphometry (PM&E Measures GEOM-1 and GEOM-2).

Cow Creek Development

Based on the general geomorphology and soil conditions, the erosion potential would be lowest on gentler slopes with relatively high hydraulic conductivity as found in the vicinity of the Cow Creek forebay and along portions of the South Cow Creek main canal. Underlying much of the South Creek main canal is mostly bedrock and weathered bedrock. This bedrock has a very low erosion potential and has a very low potential to deliver fine sediments to streams. There is higher erosion potential of fine materials, on the steep slopes along a portion of the penstock and in the vicinity of the Cow Creek powerhouse. PG&E proposes to plug the penstock and leave it in place, which would minimize the potential for short-term erosion effects in this area. Except for removal of the switchyard adjacent to the powerhouse, disturbance in the vicinity of the powerhouse would be minimal and managed with appropriate BMP measures (PM&E Measures GEOL-1 and GEOL-2).

PG&E proposes BMPs to manage storm water and control soil erosion in the vicinity of temporary access roads and where removal of project infrastructure or backfilling of canals and other project infrastructure would result in removal of protective vegetation and exposure of unprotected soil to storm water runoff. Implementation and maintenance of BMPs would be particularly important in areas with steep slopes and soils sensitive to erosion. PG&E would prepare plans and specifications to protect steep slopes vulnerable to landslides and mass wasting in the vicinity of construction activity for removal or filling of project structures (PM&E Measure GEOL-3). Although peak flows would be similar under the Proposed Action to those under the current license (see section 3.3.2.1.1, *Affected Environment*), restoration of full flows and a natural hydrograph has the potential to affect erosion of stream banks within the bypassed reach. PG&E proposes monitoring these areas for two years after removal of the diversion dam and implement erosion control measures as needed (PM&E Measure GEOM-2)

A private landowner at the South Cow Creek diversion has identified several areas with steep slopes that exhibit scars from historic work at the diversion dam and the discharge from the Mill Creek canal to South Cow Creek, and emphasized the need to reconfigure those slopes as part of the process of decommissioning to prevent slope failure and erosion potential. This owner comments that the design specification for the alignment of the temporary artificial channel through accumulated sediment above the diversion dam must account for the location and meander of the channel below the diversion dam in order to avoid directing flows that could destabilize the right bank (facing downstream). PG&E proposes PM&E measures that address both of these concerns (PM&E Measures GEOL-3, GEOM-1, and GEOM-2).

Channel slopes are moderate upstream and downstream of the diversion dam (about one percent). It is unknown how long it would take for South Cow Creek to naturally mobilize and transport sediment accumulated behind the dam, as it would be dependent upon the frequency, duration, and magnitude of flood events at bank full (2,614 cfs) or higher following dam removal. Most of the finer material (cobble-sized

and smaller) would readily mobilize under typical flow patterns and the larger boulder sized material would mobilize only during extreme flood events. Over time, most of the 1,400 cubic yards of sediment would move downstream through the bypassed reach. PG&E proposes to leave portions of the sill and wing walls in place as a bed elevation control and to prevent erosion of sensitive bank areas (PM&E Measure GEOM-2) in the vicinity of the diversion dam. PG&E proposes monitoring to ensure that these remaining structures do not become barriers to upstream fish migration (PM&E Measures AQUA-4 and AQUA-5).

The diversion facility on South Cow Creek typically operates as a run-of-river facility with negligible ability to attenuate high stream flows, due to the limited capacity to divert and handle peak flows in the main canal and the lack of significant water storage capacity in the upstream impoundment. Thus, the diversion dam has negligible effect on downstream passage of bank full and higher flows. Consequently, undercutting and erosion of banks would be minimal, and would be ensured by the measure PG&E proposes (PM&E Measure GEOM-2).

Following an initial period of uncertain duration during which accumulated sediments from behind the diversion dam would be redistributed downstream, natural gradients, flow regimes, and sediment transport characteristics should develop similar to those characteristic of stream reaches upstream of the project diversion. Because the diversion has had minimal effect on the higher flows through the bypassed reach under licensed conditions, following implementation of the Proposed Action, the magnitude and frequency of full, natural, geomorphically significant peak flows along South Cow Creek would be virtually the same as under existing project operations. Re-establishing the natural gradients through the impoundment would enhance sediment transport rates during high flow events.

Final detailed engineering design drawings for the Proposed Action and specifically removal of the diversion dam would: evaluate the hydraulic characteristics of the channel through the reaches immediately above and below the dam; provide detail of the alignment and profile of the temporary channel (PM&E Measure GEOM-1); propose adequate protection of the adjacent banks to minimize the potential for bank destabilization and erosion (PM&E Measure GEOM-2); and provide a monitoring plan to ensure short- and long-term protection of adjacent stream bank channel and water quality (PM&E Measure GEOM-2). Appropriate detail for sediment and erosion control BMPs also would be included in this design package (PM&E Measures GEOL-1 and GEOL-2).

The impoundment associated with the Mill Creek diversion dam is small in size, with a very small volume of stored sediment. Sediments most likely have been passing over this small diversion into the downstream reach throughout most of the period of the existing license. The proposed removal of the Mill Creek diversion dam would not affect the magnitude and frequency of peak flows and the associated sediment transport capacity of this channel.

The Proposed Action would have short term, minor impacts to geologic and soil resources during construction and following the removal of diversion dams. Staff finds that the PM&E measures proposed by PG&E would be adequate to identify, control, and manage the potential for erosion and sedimentation in the short-term during construction activity (PM&E Measures GEOL-1, GEOL-2, and GEOL-3) and over the long-term as natural flows and hydrographs become re-established and reconfigure channel morphometry (PM&E Measures GEOM-1 and GEOM-2).

3.3.1.3 Environmental Effects of Action Alternative 1

Kilarc Development

Under AA1, there would be potential short-term effects due to ground disturbance and erosion during: construction of the new fish ladder and fish screen; modification of the spillway and gates at the Kilarc main canal diversion dam; and deconstruction of the North and South Canyon diversion and canal structures. Construction activity and associated soil disturbance during decommissioning of the Kilarc powerhouse and North and South Canyon diversions would have the same potential effects and associated PM&E measures (Measures GEOL-1, GEOL-2, and GEOL-3) as described for the Proposed Action at these locations. Additional short-term effects could occur at the Kilarc forebay during construction to reconfigure the location of the spillway relative to the main canal discharge to the Kilarc forebay. Effects at the forebay could be minimized by temporarily discontinuing flows through the canal and lowering the water level in the forebay so that construction activities could be conducted on dry land with appropriate BMPs. Continued use of the existing penstock for the normal discharge from the forebay rather than modifying the existing spillway would minimize construction activities within the forebay.

Action Alternative 1 would restore flows that more closely reflect natural sediment transport and distribution dynamics in the Old Cow Creek bypassed reach compared to existing flow conditions. Most of the sediment trapped behind the existing Kilarc diversion dam would remain in place, although some material in the immediate vicinity of the dam may be released in order to construct the new fish ladder and screen and modify the spillway to increase minimum flows. After initial redistribution of sediment trapped behind the North and South Canyon Creek diversion dams, sediment transport in the bypassed reaches of these two creeks would be similar to existing sediment transport conditions.

Our Analysis

Action Alternative 1 would have short-term, minor impacts to geologic and soil resources during construction. Implementation of mitigation measures similar to the Proposed Action (PM&E Measures GEOL-1, GEOL-2, GEOL-3, and GEOM-2), including sediment and erosion control BMPs, and monitoring during construction activities, should minimize soil erosion. The long-term environmental effects of AA1 on

geology and soil resources in and adjacent to Old Cow Creek would be similar to those effects observed under current license conditions.

Cow Creek Development

The environmental effects on geology and soils and the proposed PM&E measures at the Cow Creek Development under AA1 would be the same as described under the Proposed Action (see section 3.3.1.2, *Environmental Effects of Proposed Action*).

3.3.1.4 Environmental Effects of Action Alternative 2

Kilarc Development

The environmental effects on geology and soils and proposed PM&E measures at the Kilarc Development under AA2 would be the same as described under the Proposed Action.

Cow Creek Development

Under AA2, there would be potential for short-term effects due to disturbance and erosion during removal and reconstruction of the fish ladder and fish screen, any necessary modification of the spillway and gates at the South Cow Creek main canal diversion dam, and deconstruction of the Mill Creek diversion and canal structures. These effects and associated PM&E measures (Measures GEOL-1, GEOL-2, and GEOM-3) would be similar to those described for the Proposed Action. Construction activity and associated soil disturbance during decommissioning of the Cow Creek powerhouse would have the same potential effects as described for the Proposed Action. Additional short-term effects could occur at the Cow Creek forebay during construction to fill and grade the forebay, and extend the main canal to the penstock intake. Construction activities at the Cow Creek forebay would be conducted with no flows diverted through the canal. The implementation of appropriate and adequate BMPs and monitoring during construction activities described above would minimize soil erosion effects and prevent potential associated adverse effects on water quality.

Most of the sediment that has accumulated upstream of the South Cow Creek diversion dam would remain in place, although a portion of the bed material in the immediate vicinity of the dam could be removed to facilitate modifications to the spillway, fish ladder, and fish screen. Accumulation of sediment behind the Mill Creek diversion dam is relatively minor. Removal of the diversion dam would result in dispersal of accumulated sediments during subsequent high flow events in Mill Creek. Following this early mobilization and downstream transport of accumulated sediments at the Mill Creek diversion dam, sediment transport would revert to more natural conditions in this stream.

Under AA2, minimum flows through the South Cow Creek bypassed reach would significantly increase from the 3-5 cfs minimum flow required under the license (see section 3.3.2.1, *Water Quantity*). Restoration of a more natural flow regime would

provide more natural sediment transport and distribution dynamics in this bypassed reach, not dissimilar to conditions under the Proposed Action.

Our Analysis

Action Alternative 2 would have short term, minor impacts to geologic and soil resources during construction. Implementation of mitigation measures similar to the Proposed Action (PM&E Measures GEOL-1, GEOL-2, GEOL-3, and GEOM-2), including sediment and erosion control BMPs, and monitoring during construction activities, should minimize soil erosion. The long-term environmental effects of AA2 on geology and soil resources in and adjacent to South Cow Creek would be similar to those effects observed under current license conditions.

3.3.1.5 Environmental Effects of No Action

Kilarc Development

Under the No Action Alternative, the Kilarc Development would continue to operate and water diversions would remain the same as currently exist. Geology, soil, and sediment conditions would not change from those described in section 3.3.1.1, *Affected Environment*.

Under the No-Action Alternative, no new construction would occur that could increase the potential for erosion during runoff events. Development infrastructure and adjacent areas would continue to be well vegetated, armored, or generally protected from erosion. Occasional failure of steep banks along tributaries in the watershed is a natural occurrence and routine source of material for maintenance and replenishment of coarse gravel, cobble, and boulder substrate in streambeds. With no change in the hydrodynamics at the diversion dam and through the bypassed reach from the existing license conditions, substrate distribution and dynamics would not change from existing conditions. Sediment accumulated upstream of the Kilarc main canal diversion dam would remain in place and would not be redistributed in the bypassed stream channel of Old Cow Creek. The scoured plunge pool below the diversion dam and other pool habitat in the bypassed reach would be unchanged with a limited supply of gravel.

Our Analysis

Long- and short-term sediment transport dynamics in Old Cow Creek and North and South Canyon Creeks below the respective diversion dams would be the same as under the current license. Potential short-term effects on soil erosion associated with construction under the Proposed Action would not occur and associated PM&E measures would not be implemented. Bank stability would be unchanged from the current conditions.

Cow Creek Development

Under the No-Action Alternative, the Cow Creek Development would continue to divert flows for power generation. With no change in the hydrodynamics at the diversion dam and through the bypassed reach from the existing license conditions, substrate

distribution and dynamics would not change from existing conditions. Sediment accumulated upstream of the Mill Creek diversion dam and the South Cow Creek main canal diversion dam would remain in place and would not be redistributed to the bypassed stream channel of South Cow Creek. The scoured plunge pool below the South Cow Creek diversion dam and other pools in the bypassed reach would be unchanged with a limited supply of gravel relative to flow capacity for mobilization of sediment material. The shotcrete armoring installed to protect the bank against erosion in Hooten Gulch at the Cow Creek powerhouse tailrace would remain in place.

Our Analysis

Long- and short-term sediment transport dynamics in South Cow Creek and Mill Creek below the respective diversion dams would be the same as under the current license. Potential short-term effects on soil erosion associated with construction under the Proposed Action would not occur and associated PM&E measures would not be implemented. Bank stability would be unchanged from the current conditions.

3.3.2 Water Resources

3.3.2.1 Water Quantity

3.3.2.1.1 Affected Environment

The project is located in the Cow Creek watershed, which encompasses 430 sq mi and drains the base and foothills of Mount Lassen in a southwest direction into the Sacramento River. The Kilarc Development is located on Old Cow Creek, while the Cow Creek Development is located on South Cow Creek (Figures 2, 3, and 4). Old Cow Creek drains an 80-sq-mi basin and originates at 6,500 ft elevation in the LaTour Demonstration State Forest. Old Cow Creek flows 32 miles, conjoining with several smaller creeks, before its confluence with South Cow Creek, three miles east of Millville. South Cow Creek drains a 78-sq-mi basin and originates at 5,800 ft elevation in the LaTour Demonstration State Forest (Beck and Rowe, 2008 as cited in PG&E, 2009a). South Cow Creek flows 28.5 miles, with several tributary streams combining before its confluence with Old Cow Creek near State Route 44.

Streamflow in Old Cow Creek and South Cow Creek originates from runoff during precipitation events, snowmelt in the winter and spring, and contributions from groundwater (baseflow) during the dry season. Both streams are affected by diversions for hydroelectric generation and agriculture. Stream flow data (collected by the U.S. Geological Survey [USGS] and PG&E) are available from several gages located throughout the Cow Creek watershed. However, there are no gages upstream of the project area on either Old Cow or South Cow Creeks. There are no recorded flow data for diversions at project facilities on North and South Canyon Creeks and Mill Creek or other non-project diversions within these sub-basins. USGS gages monitor minimum flow releases to the bypassed reaches of Old Cow Creek and South Cow Creek. PG&E records diverted flows in the Kilarc main canal and South Cow Creek main canal;

however, these gages are not maintained and operated to the accuracy specifications of USGS gages.

The project is in the Cascade Range geomorphic province, which occupies the eastern half of the Cow Creek watershed, including the headwaters of South Cow and Old Cow Creeks. The most widespread rock type in the Cascade Range province is the Tuscan Formation. According to the California Division of Water Resources (California DWR) the project is located in the Millville Subbasin of the Redding Groundwater Basin (California DWR, 2004). The Tuscan Formation is the primary water-bearing unit in the Millville Subbasin aquifer system. The primary source of recharge to the groundwater aquifer is by infiltration of stream flows. Infiltration of applied water and precipitation contribute to recharge the alluvium. There is not specific yield data for the Millville Subbasin and therefore, groundwater storage capacity estimates cannot be made.

Kilarc Development

For the Kilarc Development, PG&E can divert up to 2.5 cfs from North Canyon Creek, 7.5 cfs from South Canyon Creek, and 52 cfs from Old Cow Creek for use at the Kilarc powerhouse. The minimum instream flow requirement at the Kilarc main diversion dam is 3 cfs. This requirement is met by releasing water back to Old Cow Creek from the Kilarc main canal a few hundred feet downstream of the Kilarc main canal diversion dam. A gage (USGS No. 11372325) measures the minimum instream flow by measuring the flow at the canal spillway. Based on records from this gage, average monthly minimum flow discharges since 1983 have been 3 to 4 cfs. Flows within the bypassed reach, including any spill at the diversion dam, are not measured. The only tributary within the bypassed reach, Canyon Creek, is small and adds less than 10 percent to the flow of Old Cow Creek.

PG&E records flows in the Kilarc main canal (gage CB2) downstream of the minimum flow spillway to the Old Cow Creek bypassed reach. Table 6 presents the average, maximum, and minimum monthly flows measured by this gage between 1969 and 2000. This gage is not rated to USGS standards and gaps exist in the dataset from which these statistics were calculated; however, it provides the only available estimate of flows diverted for project use from Old Cow Creek over the period of record. Average monthly flows in the canal for this period ranged from 25 cfs in September to 46 cfs in May. During normal operations for this period, the canal minimum monthly flows ranged from 0 to 21 cfs, while the maximum flows in the main canal ranged from 34 to 108 cfs.

Table 6. Flows recorded by PG&E at gage CB2 in the Kilarc main canal downstream of the minimum flow return to Old Cow Creek. (Source: PG&E, 2009f, modified by staff)

Month	Average Monthly Flow (cfs)	Maximum Monthly Flow (cfs)	Minimum Monthly Flow (cfs)
January	37	51	2
February	42	85	9
March	43	53	21
April	45	62	18
May	46	57	15
June	37	52	13
July	32	49	16
August	26	38	16
September	25	34	16
October	26	36	12
November	30	48	6
December	37	108	0

Flow in the Old Cow Creek bypassed reach during the winter and storm water runoff periods can be significantly greater than minimum required flows; however, flow volumes are unknown because there is no gage that measures flows that spill over the Kilarc main diversion dam. PG&E estimated total historical flows at the Kilarc main diversion dam by developing flow statistics for USGS gages on Cow Creek at Millville (No. 113740000) and South Canyon Creek near Millville (No. 11372200) and adjusting those flows for the drainage area at the dam (23.8 square miles) (PG&E 2009a). These represent an estimate of total flows in Old Cow Creek at the Kilarc main canal diversion dam.

In order to estimate flows in the bypassed reach under licensed conditions, staff subtracted flows diverted for project use (flows in the canal summarized in Table 6) from PG&E's modeled flow data over the same time period (1969-2000). Table 7 presents estimated average, maximum, and minimum flows in the Old Cow Creek bypassed reach under existing licensed conditions. The calculated difference between the data sets is

²¹ The modeled flow data from PG&E includes flow estimates from 1950-2000, however staff limited its analysis to those years for which Kilarc canal flow data are also available (1969-2000).

occasionally negative as a result of variability and uncertainty associated with the two data sources. However, minimum flow gage records indicate that there was a monthly average minimum flow of 2 cfs in the bypassed reach during this period. Therefore, to generate the flow statistics presented in Table 7, all average monthly flow values less than 2 cfs were assumed to be at least 2 cfs. The estimated monthly average flows in the bypassed reach under licensed conditions range from about 8 cfs in October to 103 cfs in January.

Table 7. Flows in the Old Cow Creek bypassed reach under the existing license calculated from estimated unimpaired flow at the Kilarc diversion dam and flows in the Kilarc main canal diverted for project use. (Source: Staff)

Month	Average Monthly Flow (cfs)	Maximum Monthly Flow (cfs)	Minimum Monthly Flow (cfs)
January	103	337	2
February	95	333	2
March	88	308	2
April	52	117	2
May	59	234	2
June	38	142	2
July	31	63	2
August	30	53	7
September	14	36	2
October	8	29	2
November	25	149	2
December	57	234	2

The Kilarc forebay has a surface area of about 4.5 acres and a gross useable storage capacity of 30.4 ac-ft. The water surface elevation varies by about 1 ft during normal operations. During wildfire emergencies in the area, the Kilarc forebay is used as a water supply for fire suppression, which we discuss further in section 3.3.8, *Land Use*, and section 3.3.9, *Aesthetics*.

Groundwater recharge in the Old Cow Creek watershed is primarily from infiltration of stream flows and rainfall (California DWR, 2004). Based on an annual rainfall of 44 in., the project area receives a mean annual precipitation volume of 145,622 ac-ft. Regionally, groundwater discharge occurs along stream valleys and flat low-

gradient meadows to the west and northwest of the groundwater basin. Groundwater basins in the vicinity of the Kilarc forebay encompass an area of 2,297 acres.

Cow Creek Development

For the Cow Creek Development, PG&E can divert up to 20 cfs from Mill Creek to South Cow Creek upstream of the diversion dam and 50 cfs from South Cow Creek for use at the Cow Creek powerhouse. The German Ditch diversion is located upstream from PG&E's diversion for the South Cow Creek main canal. PG&E holds shares in the South Cow Creek Ditch Association that allow the utility to retain up to 1.44 cfs in the German Ditch to be delivered to Mill Creek. The water then flows to PG&E's Mill Creek diversion dam and into the Mill Creek-South Cow Creek canal where it is diverted by PG&E for generation at the Cow Creek powerhouse. An additional 2 cfs is left in South Cow Creek at the German Ditch and diverted at PG&E's South Cow Creek main canal for generation at the Cow Creek powerhouse.

The Cow Creek Forebay has a surface area of one acre and a gross useable storage capacity of 5.4 acre feet, at an elevation of 1,537.2 ft msl. The water surface elevation of the Cow Creek Forebay varies by approximately one foot during normal operations.

The minimum instream flow requirement to the bypassed reach of South Cow Creek is 4.0 cfs under normal water year criteria and 2.0 cfs under dry water year criteria. This requirement is met by releases from the South Cow Creek main canal through the fish ladder at the South Cow Creek diversion dam. Released flows are recorded at the fish ladder (USGS gage No. 11372080); flow in the bypassed reach, including spill at the diversion dam, is not measured by this gage. Average monthly flow releases since 1984 from the fish ladder are 4 to 5 cfs.

PG&E recorded flows in the main canal (gage CB8) from 1969-1995. Table 8 presents the average, maximum, and minimum monthly flows measured by this gage over this time period. Although this gage is not rated to USGS standards and gaps exist in the dataset, it provides the best available information for flows diverted for project use from South Cow Creek over the period of record. Average monthly flows for this period ranged from 20 cfs in August to 53 cfs in April. During normal operations for this period, the minimum monthly flow recorded in the canal was 0 cfs in November and the maximum monthly flow of 168 cfs in December. During major runoff events, flows in excess of the nominal 50-cfs capacity can enter the canal, but flows in excess of the canal capacity are discharged back to South Cow Creek through a spillway located downstream of the main canal gage.

62

²² Under the license, a dry year is defined as any 12-month period beginning May 1st in which the natural unimpaired runoff of the Sacramento River above Bend Bridge, near Red Bluff, for the April 1 to July 31 period will be 70 percent or less of the 50-year average for such a period as computed by the State.

Table 8. Flows recorded by PG&E at gage CB8 in the Cow Creek main canal. (Source: PG&E, 2009f, modified by staff)

Month	Average Monthly Flow (cfs)	Maximum Monthly Flow (cfs)	Minimum Monthly Flow (cfs)
January	48	62	27
February	51	74	26
March	52	67	25
April	53	80	18
May	48	67	6
June	38	58	13
July	25	48	8
August	20	40	8
September	21	30	5
October	29	57	5
November	38	64	0
December	51	168	23

Flow in the South Cow Creek bypassed reach during the winter and storm water runoff periods can be significantly greater than minimum required flows; however, the actual volumes are unknown because there is no gage that measures flows that spill over the South Cow Creek main canal diversion dam. PG&E estimated flows at the South Cow Creek diversion dam by developing flow statistics for USGS gages on Cow Creek at Millville (No. 113740000) and South Canyon Creek near Millville (No. 11372200) and adjusting those flows for the drainage area at the dam (47 square miles) (PG&E 2009a).

In order to estimate flows in the South Cow Creek bypassed reach under licensed conditions, staff subtracted flows diverted for project use (flows in the canal summarized in Table 8) from PG&E's modeled flow data over the same time period (1969-1995). Table 8 presents estimated average, maximum, and minimum monthly flows in the South Cow Creek bypassed reach under existing licensed conditions. The calculated difference between the data sets is occasionally negative as a result of variability and uncertainty associated with the two data sources. However, minimum flow gage records indicate that there was a monthly average minimum flow of at least 4 cfs in the bypassed reach during this period. Therefore, to generate the flow statistics presented in Table 9, all average monthly flow values less than 4 cfs were assumed to be at least 4 cfs. On average,

monthly flows in the bypassed reach under licensed conditions range from about 6 cfs in August and September to 204 cfs in January.

Table 9. Flows in the South Cow Creek bypassed reach under the existing license based on estimated unimpaired flow at the Cow Creek diversion dam and flow in the Cow Creek main canal. (Source: Staff)

Month	Average Monthly Flow (cfs)	Maximum Monthly Flow (cfs)	Minimum Monthly Flow (cfs)
January	204	711	4
February	185	588	4
March	196	671	4
April	126	264	12
May	74	312	4
June	30	210	4
July	10	44	4
August	6	25	4
September	6	21	4
October	9	45	4
November	55	304	4
December	123	486	4

The Cow Creek powerhouse currently discharges water into Hooten Gulch, which flows into South Cow Creek. Upstream of the powerhouse, Hooten Gulch is an ephemeral stream with flow only during periods of rain or snow melt. There is no stream flow gage on Hooten Gulch. The Tetrick Hydroelectric Project, an exempt mini-hydro facility, is located on Hooten Gulch downstream of the Cow Creek powerhouse. The facility relies on discharges from the South Cow Creek powerhouse to operate and releases all flows back into Hooten Gulch. The Tetrick Hydroelectric Project has a generating capacity of 110 kilowatts and has operated since 1984.

Abbott Ditch, an irrigation diversion downstream of the Tetrick Hydroelectric Project, diverts water from Hooten Gulch for consumptive use. The diversion dam for Abbott Ditch is located a short distance upstream of the confluence of Hooten Gulch with South Cow Creek. The ADU is entitled, as described in the state court adjudication of the watershed (California SWRCB, 1969), to divert 13.13 cfs from the natural flow of the east channel of South Cow Creek.

3.3.2.1.2 Environmental Effects of Proposed Action

Kilarc Development

Under the Proposed Action, PG&E's water rights would be abandoned and flows previously diverted for power generation would remain in Old Cow Creek downstream of the diversion dam. Increased stream flows in the bypassed reaches of North and South Canyon Creeks and Old Cow Creek would result from restoration of the natural seasonal hydrograph for these waters. Table 10 presents estimated average, maximum, and minimum monthly flows in Old Cow Creek in the bypassed reach under the Proposed Action. Staff calculated flows under the Proposed Action by adding flows historically diverted for project use (Table 6) to estimates of flow in the Old Cow Creek bypassed reach under the existing license (Table 7).

Table 10. Estimated flows in the Old Cow Creek bypassed reach under the Proposed Action. (Source: Staff)

Month	Average Monthly Flow (cfs)	Maximum Monthly Flow (cfs)	Minimum Monthly Flow (cfs)
January	140	388	4
February	137	419	11
March	131	361	23
April	97	179	20
May	105	291	17
June	75	194	15
July	62	112	18
August	56	91	23

²³ In comments filed August 24, 2010, Tetrick Ranch and Evergreen Shasta Power state that the Water Quantity section is flawed because the increase in flows under the Proposed Action does not account for the consumptive water rights on South Cow Creek. The increase in flows in the bypassed reach of South Cow Creek under the Proposed Action does not include the ADU diversion of 13.13 cfs because, as stated above, we assume that the ADU diversion will remain at its current location and utilize flows from Hooten Gulch when available. Based on this assumption, the ADU diversion would not affect flows in the South Cow Creek bypassed reach under the Proposed Action. In addition, Action Alternative 2 analyzes flow scenarios in the bypassed reach if the ADU diversion continues to be diverted at the South Cow Creek diversion dam. Therefore, Commission staff has analyzed the full range of flow scenarios in this FEIS.

Month	Average Monthly Flow (cfs)	Maximum Monthly Flow (cfs)	Minimum Monthly Flow (cfs)
September	39	70	17
October	33	65	14
November	55	197	7
December	94	342	2

Particularly during low flow periods (less than about 55 cfs), the Proposed Action would significantly increase flows through the bypassed reach of Old Cow Creek compared to the minimum instream flows of 2 to 4 cfs under licensed conditions. The removal of project features and the cessation of diversions would return the bypassed reach to more natural conditions of flow.

Table 11 presents a comparison of average monthly flows in the Old Cow Creek bypassed reach under the Proposed Action and licensed condition. During late summerearly fall (July to October) when natural flows are typically at their annual low, the percent increase in monthly average flows under the Proposed Action compared to the licensed condition is estimated between 87-313 percent. During the period of the year when natural flows are typically high (December-May) the percent increase is estimated between 36-87 percent.

Table 11. Comparison of flows in the Old Cow Creek bypassed reach under the Proposed Action and licensed conditions. (Source: Staff)

Month	Proposed Action (Average Monthly Flow from Table 9) (cfs)	License Condition (Average Monthly Flow from Table 6) (cfs)	% Flow Increase Under Proposed Action
January	140	103	36
February	137	95	44
March	131	88	49
April	97	52	87
May	105	59	78
June	75	38	97
July	62	31	100
August	56	30	87

Month	Proposed Action (Average Monthly Flow from Table 9) (cfs)	License Condition (Average Monthly Flow from Table 6) (cfs)	% Flow Increase Under Proposed Action
September	39	14	179
October	33	8	313
November	55	25	120
December	94	57	65

Under the Proposed Action, annual peak stream flows in the bypassed reach of Old Cow Creek would increase slightly. The estimated bank full stream flow (1.5-year recurrence) capable of sediment mobilization and stream channel maintenance for Old Cow Creek (1,047 cfs) has been reduced relatively little by project operations (4.8 percent), assuming a maximum diversion rate of 50 cfs.

Several commenters raise concerns regarding flooding as a result of the increase in flows under the Proposed Action. Only flows in the currently bypassed stream reaches would increase under the Proposed Action. Flows downstream of the Kilarc powerhouse would remain the same as under existing conditions. In addition, as discussed above, bankfull and higher flood flows in the bypassed reach have been minimally affected by hydropower operations and would increase only slightly under the Proposed Action. Therefore, no additional flooding would occur as a result of the Proposed Action.

The Proposed Action would eliminate the 4.5 acre Kilarc forebay and associated flows. Removal of the Kilarc diversion dam and main canal would terminate the source of water to the forebay, and the forebay would be drained, filled, and graded (see sections 3.3.3, *Fisheries and Aquatic Resources* and 3.3.4, *Botanical Resources*). The forebay would no longer provide a source of water for local forest fire suppression or recreation. The effects of the loss of this waterbody as a fire suppression resource and a recreational resource are discussed in more detail under: section 3.3.8, *Land Use*; section 3.3.9, *Aesthetics*; and section 3.3.7, *Recreational Resources*.

Many commenters state that the dewatering of the Kilarc forebay may have the potential to indirectly affect water supply wells located in proximity to the forebay. Several commenters mention the fractured rock geomorphology of the region, and the potential for the Kilarc Forebay to be directly recharging ground water wells via fractured rock substrate.

In order to assess the potential impact of dewatering the Kilarc forebay on local wells, Commission staff reviewed available information from the California DWR, hydrogeologic information, groundwater studies, and comments and information filed by PG&E and the public. Very little is known about the local groundwater supply. A

groundwater study of eastern Shasta County (Department of Water Resources, Northern District, 1984) was conducted at a regional scale that does not provide sufficient details of local hydrogeologic conditions to assess whether removal of the Kilarc forebay could affect local groundwater resources.

In 2008, PG&E contacted 11 well owners downgradient of the Kilarc forebay. The purpose of contacting the well owners was to get information regarding the location, depth, use, and yield of wells to analyze what, if any, impact the draining of the Kilarc forebay would have on the wells. Only one well owner responded and indicated that his well was no longer in use.

In comments filed September 24, 2010, PG&E reiterates its position that the removal of the forebay is not likely to have a significant impact on regional groundwater resources. First, PG&E notes that the leakage through the forebay is limited by the deposition and accumulation of fine sediments in the forebay. Second, PG&E estimates that the amount of groundwater infiltration that is occurring through the forebay is small compared to annual groundwater recharge in the project area. Third, PG&E demonstrates through several calculations and an account of an event at the project which stopped flow into the forebay, that there is insignificant groundwater infiltration through the forebay. Last, PG&E states that, under the Proposed Action, the water that would have infiltrated through the forebay and canal would instead percolate through Old Cow Creek and continue to contribute to local groundwater resources.

In their response to PG&E comments, filed on October 12, 2010, Tetrick Ranch and Evergreen Shasta Power state that PG&E's calculations rely on a single event during a period of naturally high soil saturation and, therefore, are not indicative of the full effect of the Kilarc Forebay on local groundwater. Tetrick Ranch and Evergreen Shasta Power also state that neither the DEIS nor PG&E demonstrates any understanding of how many residents rely on groundwater or where the wells are located.

Our Analysis

The Proposed Action would have a long-term beneficial impact on water quantity in the Old Cow Creek bypassed reach by increasing average monthly flows (between 36-313 percent), especially during low-flow conditions. In addition, annual peak stream flows in the bypassed reach of Old Cow Creek would increase slightly. However, the Proposed Action would not cause increased flooding in the bypassed reach or downstream of the project.

Based on PG&E's application and comments filed on the record for this proceeding, Commission staff mapped the location of wells and springs potentially affected by the dewatering of the Kilarc forebay (Figure 5). Under the Proposed Action, water that currently flows through the Kilarc canal and forebay would instead flow in Old Cow Creek.

Commission staff agrees with PG&E's assertion that water infiltration through the forebay into the groundwater system is likely minimal due to the deposition and

accumulation of fine sediments in the forebay. PG&E's information package regarding the continued maintenance of Kilarc facilities for recreation states that the Kilarc forebay requires periodic dredging due to the ongoing accumulation of fine sediments. The need to periodically dredge the forebay is evidence of the ongoing deposition and accumulation of fine sediment in the forebay.

Under the Proposed Action, flow would increase in Old Cow Creek from the main diversion dam downstream to the point where the powerhouse discharges into the creek. All flow upstream of the diversion dam and downstream of the powerhouse discharge would not change under the Proposed Action. The increase in flow in the currently bypassed section of Old Cow Creek would provide a similar, if not greater, opportunity for water to infiltrate through the stream bottom and into the groundwater system as may currently occur through the forebay. Water would more readily infiltrate through Old Cow Creek because the canal and forebay are designed for the containment and storage of water and are less permeable than the natural stream channel. In addition, the canal and forebay are located only a short distance (less than one mile at most and often much less) from the bypassed reach of Old Cow Creek; therefore, patterns of infiltration and areas of recharge under the Proposed Action would be similar to existing conditions.

Several commenters mention the fractured rock geomorphology of the region, and the potential for the Kilarc Forebay to be directly recharging ground water wells via fractured rock substrate. However, commenters merely imply that, because there is fractured rock in the region, there may be a fracture which directly connects the forebay and one or more of the wells in the area. Commenters do not provide, nor did Commission staff locate, any reasoning or evidence that such connections exist between the forebay and local wells.

Because streamflow is the most significant contributor to the local groundwater aquifer (California DWR 2004), and the majority of stream flows in the project area would remain the same, it is unlikely that groundwater recharge would significantly change as the result of the Proposed Action. In addition, based on the proximity of the wells and springs identified in Figure 5 to Old Cow Creek and its tributaries, it is likely that those tributaries and streams are a more significant source of groundwater recharge for those wells and springs than the Kilarc forebay. Therefore, Commission staff concludes that the Proposed Action would not have a significant adverse impact on groundwater resources in the project area.

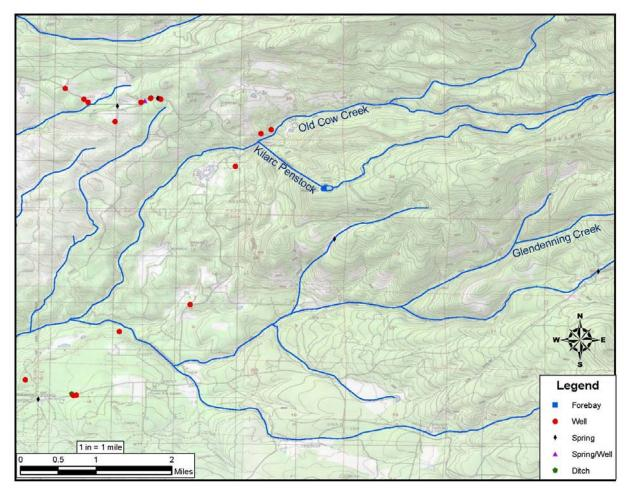


Figure 5. Wells and springs in the vicinity of the Kilarc forebay. (Source: Staff)

Commenters recommend that the Commission require mitigation for any adverse impact to wells as a result of the Proposed Action. The Kilarc-Cow Creek Project is operated by PG&E under annual licenses granted by the Commission. As a project feature, the Kilarc forebay is subject to the requirements of the project license and may be modified at any time during the license period. Further, pursuant to the Commission's regulations, there is no guarantee that the project would be relicensed in the future and/or continue to operate in the same manner in the future. Given this information, landowners should have no reasonable expectation to believe that the Kilarc forebay, exclusively a project facility, would remain in its present form and provide benefits to their wells indefinitely. As stated above, Commission staff concludes that the Proposed Action will not have any significant impact on groundwater resources in the project area. However, even if the Proposed Action does affect any well owner, the Commission will defer to state law with respect to any remedies that may be available to well owners whose wells are found to be adversely affected by the removal of the Kilarc forebay.

Cow Creek Development

Under the Proposed Action, PG&E's water rights would be abandoned and flows previously diverted for power generation would remain in South Cow Creek below the diversion dam through the bypassed reach. Increased stream flows in the bypassed reaches of Mill Creek and South Cow Creek would result from restoration of the natural seasonal hydrograph. Table 12 presents estimated average, maximum, and minimum monthly flows in the bypassed reach of South Cow Creek under the Proposed Action. Staff calculated flows under the Proposed Action by adding flows historically diverted for project use (Table 8) to estimates of flow in the South Cow Creek bypassed reach under the existing license (Table 9).

Table 12. Estimated flows in the South Cow Creek bypassed reach under the Proposed Action. (Source: Staff)

Month	Average Monthly Flow (cfs)	Maximum Monthly Flow (cfs)	Minimum Monthly Flow (cfs)
January	252	773	31
February	236	663	30
March	249	738	29
April	179	344	29
May	122	380	10
June	68	268	17
July	35	92	12
August	26	65	12
September	27	51	9
October	38	102	9
November	93	368	4
December	174	654	27

The Proposed Action would significantly increase flows through the bypassed reach of South Cow Creek compared to the minimum monthly instream flows of 4 to 6 cfs under licensed conditions. The removal of project features and the cessation of diversions would return the bypassed reach to more natural conditions of flow.

Table 13 presents a comparison of average monthly flows in the South Cow Creek bypassed reach under the Proposed Action and existing licensed condition. During summer-early fall (July to October) when natural flows are typically at their annual low,

the increase in monthly average flows under the Proposed Action compared to the licensed condition is estimated between 264-334 percent. During the period of the year when natural flows are typically high (December-May), the increase in flow is estimated between 23-65 percent.

Table 13. Comparison of flows in the South Cow Creek bypassed reach under the Proposed Action and licensed conditions. (Source: Staff)

Month	Proposed Action (Average Monthly Flow from Table 9) (cfs)	License Condition (Average Monthly Flow from Table 8) (cfs)	% Flow Increase Under Proposed Action
January	252	204	23
February	236	185	28
March	249	196	27
April	179	126	42
May	122	74	65
June	68	30	125
July	35	10	264
August	26	6	334
September	27	6	325
October	38	9	329
November	93	55	70
December	174	123	41

Under the Proposed Action, annual peak stream flows on South Cow Creek would increase slightly. The estimated bank full stream flow (1.5-year recurrence) capable of sediment mobilization and stream channel maintenance for South Cow Creek (2,057 cfs) has been reduced relatively little by project operations (2.4 percent), assuming a maximum diversion rate of 50 cfs.

Several commenters are concerned with flooding as a result of increased flows under the Proposed Action. Staff recognizes that only the flows in the current bypassed reach would increase under the Proposed Action. Flows downstream of the confluence of Hooten Gulch and South Cow Creek would remain the same as under existing conditions. In addition, as discussed above, bankfull and higher flood flows in the bypassed reach have been minimally affected by hydropower operations and would increase only slightly

under the Proposed Action. Therefore, no additional flooding would occur as a result of the Proposed Action.

The Proposed Action would eliminate the one acre Cow Creek forebay and associated flows. Removal of the Cow Creek diversion dam and main canal would terminate the source of water to the forebay, and the forebay would be drained, filled, and graded (see sections 3.3.3, *Fisheries and Aquatic Resources* and 3.3.4, *Botanical Resources*).

The Proposed Action would return flows in the Hooten Gulch to their natural, ephemeral condition as is currently observed upstream of the Cow Creek powerhouse. Under the Proposed Action, there will not be sufficient flow in the Hooten Gulch to satisfy the Tetrick Hydroelectric Project or ADU water right during a large portion of the year. Additional discussion of the economic effects of cessation of generating flows from the Cow Creek Development on these water users is provided in section 3.3.10, Socioeconomics.

PG&E holds shares in the South Cow Creek Ditch Association for a portion (1.44 cfs) of the water diverted at the German Ditch upstream of the South Cow Creek diversion dam. Upon decommissioning, PG&E proposes to divest its shares in the South Cow Creek Ditch Association under the Proposed Action. PG&E's 1.44 cfs water right would generally account for less than a 10 percent increase in unimpaired flow at the location of the South Cow Creek diversion dam even during low flow periods.

Removal of the diversion dams would occur during the period of seasonal low flows. During construction activities to remove the diversion dam and excavation of the temporary channel through the accumulated upstream sediment, the entrance to the diversion canal would be closed and flows would be diverted around the construction activity to the downstream bypassed channel (PM&E Measure AQUA-1). Over an unknown period of time, natural flows would reconfigure a natural channel, mobilizing and transporting sediment accumulated upstream of the dam (see section 3.3.1, *Geologic and Soil Resources*). The existing drainage patterns in the vicinity of the development's infrastructure (e.g., canals, spillways, the Cow Creek forebay, powerhouse tailrace) could change as a result of removal of these structures and regrading. These activities are expected to have minimal effects on runoff and overall stream flows given implementation of proposed PM&E measures (Measures GEOL-1 and GEOL-2).

Our Analysis

The Proposed Action would have a long-term beneficial impact on water quantity in the South Cow Creek bypassed reach by increasing average monthly flows (between 23-334 percent), especially during low flow conditions. In addition, annual peak stream

²⁴ There is no record of flows in the Hooten Gulch above project structures; therefore, staff is unable to quantify how often flow in the gulch will be insufficient to meet the ADU water right.

flows in the bypassed reach of Old Cow Creek would increase slightly. However, the Proposed Action would not cause increased flooding in the bypassed reach or downstream of the project.

The Proposed Action would result in the permanent loss of the one acre Cow Creek forebay. In addition, flows in Hooten Gulch would be significantly less than under licensed conditions, but would resemble the ephemeral condition of the gulch as currently exists upstream of project structures. There would be a permanent loss of flow available in the Hooten Gulch which would negatively impact the ability of the Tetrick Hydroelectric Project and ADU to access their full water rights at the current points of diversion.

3.3.2.1.3 Environmental Effects of Action Alternative 1

Kilarc Development

Under AA1, the diversion of flow from Old Cow Creek would continue at the Kilarc diversion dam, in order to maintain the Kilarc forebay as a recreational and fire safety resource. Under this alternative, flow would continue to be divided between the bypassed reach and the Kilarc main canal at the diversion dam. The amount of flow diverted to maintain the Kilarc forebay would be less than flows currently diverted for project operations, resulting in more flow in the bypassed reach.

Ultimately the proportion of flow delivered to the canal and the bypassed reach would be determined in consultation with the resource agencies and would likely require a period of monitoring and adaptive management to evaluate the optimum split. Studies of aquatic habitat and water quality conditions in the bypassed reach and the Kilarc forebay would be needed to provide a scientific basis for determining the optimum split in flow at the diversion dam under various seasonal flow conditions and during dry years versus normal and wet years. In addition, upgrades to the canal, such as lining the canal to prevent leakage, could be required in order to minimize water loss and return more flow to the bypassed reach.

For the purpose of this assessment, and based on resource agency comments on the DEIS, increased flows to the bypassed reach are a priority. For this analysis we assume a minimum flow to the bypassed reach of 20 cfs. Following fulfillment of the 20 cfs minimum flow to the bypassed reach, flow would be diverted into the canal up to a flow of 20 cfs to maintain the Kilarc Forebay. With the goal of maximizing flow in the bypassed reach, flow up to the capacity of the canal (50 cfs) would not be necessary to maintain the forebay and any flow in Old Cow Creek above 40 cfs (minimum flow of 20 cfs plus 20 cfs in the canal) would go into the bypassed reach. We estimate the average monthly flows for this sample scenario in the Old Cow Creek bypassed reach and Kilarc diversion canal in Table 14. Average flow in the bypassed reach under AA1, was calculated using the estimated total flow at the Kilarc main diversion dam without project diversions (Table 10) and then adjusting to provide the 20 cfs minimum flow to the bypassed reach and up to 20 cfs in the canal to maintain the forebay. Estimated average

monthly flows under this alternative would be between 20 cfs and 120 cfs. This would represent a 17 to 150 percent increase in average monthly flows in the bypassed reach compared to existing licensed conditions.

Table 14. Example of splitting flows between the main Kilarc diversion canal and the Old Cow Creek bypassed reach under AA1, and comparison to existing licensed conditions. (Source: Staff).

Month	Average Monthly Flow in Bypass Under AA1 (cfs)	Average Monthly Flow in Canal Under AA1 (cfs)	% Flow Increase in Bypass Under AA1
January	120	20	17
February	117	20	23
March	111	20	26
April	77	20	48
May	85	20	44
June	55	20	45
July	42	20	37
August	36	20	21
September	20	19	43
October	20	13	150
November	35	20	42
December	74	20	30

Under AA1, the North and South Canyon Creek diversion dams would be removed as described in the Proposed Action. Full natural flows and the normal seasonal hydrograph would be permanently restored to both North and South Canyon Creeks.

Our Analysis

Action Alternative 1 would have a long-term beneficial impact on water quantity in Old Cow Creek by increasing flows (estimated between 17 and 150 percent) in the bypassed reach. In addition, annual peak stream flows in the bypassed reach of Old Cow Creek would increase slightly. Action Alternative 1 would maintain Kilarc forebay in a similar condition to that which currently exists. No additional flooding would occur and groundwater resources would not be negatively impacted under this alternative.

Cow Creek Development

The environmental effects on water quantity at the Cow Creek Development under AA1 would be the same as described under the Proposed Action (see section 3.3.2.1.2).

3.3.2.1.4 Environmental Effects of Action Alternative 2

Kilarc Development

The environmental effects on water quantity at the Kilarc Development under AA1 would be the same as described under the Proposed Action (see section 3.3.2.1.2).

Cow Creek Development

Under AA2, the diversion of flow from South Cow Creek would continue at the Cow Creek diversion dam, in order to provide flow in the Hooten Gulch so that the ADU can continue to access their water right at the current point of diversion. Under this alternative, flow would continue to be divided between the bypassed reach of South Cow Creek and the Cow Creek main canal at the diversion dam. The amount of flow diverted to the Hooten Gulch would be less than that currently diverted for project operations, resulting in more flow in the bypassed reach.

In the DEIS, Commission staff calculated flows under this alternative by assuming a continued diversion of 20 cfs at the South Cow Creek diversion dam. This quantity included the ADU allotment of 13.13 cfs and an additional amount to account for evaporation and leakage. In comments on the DEIS, filed August 25, 2010, the DOI states that the South Cow Creek main canal would continue to age and the allowance for evaporation and leakage to lead to greater withdrawals over time. In addition, DOI states that water rights do not typically include additional amounts of water to account for aging infrastructure. Therefore, DOI suggests that the quantity diverted be limited to the ADU allotment. Similarly, in comments filed August 20, 2010, Cal Fish and Game states that it is its understanding under the Cow Creek Adjudication, ADU can only take the amount for their water right at the point of diversion, which does not account for evaporation or leakage. In response to these comments, we modify AA2 to analyze the diversion of only the 13 13 cfs allotted to ADU

For purposes of this assessment, we assume a minimum flow of 4 cfs is maintained in the bypassed reach. Following fulfillment of the 4 cfs minimum flow to the bypassed reach, flow would be diverted into the canal up to a flow of 13.13 cfs for delivery to the Hooten Gulch. Any flow in South Cow Creek above 17.13 cfs (minimum flow of 4 cfs plus 13.13 cfs in the canal) would go into the bypassed reach. We have estimated the average monthly flows in the South Cow Creek bypassed reach and Cow Creek canal under this example in Table 15. Average flow in the bypassed reach under AA2 was calculated using the estimated total flow at the Kilarc main diversion dam without project diversions (Table 12) and then adjusting to provide 4 cfs minimum flow to the bypassed reach and up to 13.13 cfs in the canal. Estimated average monthly flows in the bypassed reach under this alternative would be between 13 and 239 cfs. This

would represent a 17 to 180 percent increase in average monthly flows in the bypassed reach compared to licensed conditions.

Table 15. Example of splitting flows between the main Cow Creek diversion canal and the South Cow Creek bypassed reach under AA2, and comparison to existing licensed conditions. (Source: Staff)

Month	Average Monthly Flow in Bypass Under AA2 (cfs)	Average Monthly Flow in Canal Under AA2 (cfs)	% Flow Increase in Bypass Under AA2
January	239	13.13	17
February	222	13.13	21
March	236	13.13	20
April	166	13.13	32
May	109	13.13	47
June	54	13.13	81
July	22	13.13	126
August	13	13.13	119
September	14	13.13	117
October	25	13.13	180
November	80	13.13	46
December	160	13.13	31

This alternative would require more accurate monitoring of flows in the diversion canal and bypassed reach of South Cow Creek in order to better regulate the diversion and to document the range and variability of flows available in South Cow Creek through this reach. Studies would need to be conducted to determine the efficiency of the existing diversion canal and Hooten Gulch for delivery of water to meet the ADU water rights; specifically, how much water is lost through evaporation, leakage, and infiltration between the Cow Creek diversion dam on South Cow Creek and the Abbott Ditch diversion dam on Hooten Gulch. In addition, upgrades to the canal, such as lining the canal to prevent leakage, could be required in order to minimize water loss and return more flow to the bypassed reach. Under this alternative, flows in the segment of Hooten Gulch between the Abbot Ditch diversion and the confluence with South Cow Creek would decrease to zero except during periods of rain or snow melt.

Action Alternative 2 would have a long-term beneficial impact on water quantity in South Cow Creek by increasing flows (estimated between 17 and 180 percent) in the bypassed reach. In addition, annual peak stream flows in the bypassed reach of South Cow Creek would increase slightly. Action Alternative 2 would maintain flows in Hooten Gulch to allow ADU to continue to access their water right at the current point of diversion. In addition, under AA2 the Tetrick Hydroelectric Project could continue to operate, although with less generation than under the existing flow conditions.

3.3.2.1.5 Environmental Effects of No Action

Under the No-Action Alternative, the Kilarc-Cow Creek Project would continue to operate under the same conditions as the existing annual license. The quantity of water available to aquatic resources in the bypassed reaches would not change from those described in section 3.3.2.1.1, *Affected Environment*. During periods of low flow in the South Cow and Old Cow Creeks, flows through the bypassed reaches would be about 2 to 5 cfs.

Kilarc Development

Under the No-Action Alternative, the distribution of water in Old Cow Creek between the main canal and the bypassed reach would remain the same as the current licensed condition. The surface area, volume, and elevation of the Kilarc forebay would remain the same as it currently exists. Table 16 presents estimated flow conditions in the Kilarc main canal (average from Table 6) and the bypassed reach of Old Cow Creek (average from Table 7) under the No-Action Alternative as a percentage of total estimated flows in Old Cow Creek at the diversion dam (combined averages from Tables 6 and 7). During periods of naturally low flow in Old Cow Creek (July-October), on average, an estimated 77 percent of total flows would continue to be diverted for project use.

Table 16. Estimated flows in the Kilarc main canal and bypassed reach of Old Cow Creek as a percentage of total estimated flows in Old Cow Creek at the diversion dam under the No-Action Alternative. (Source: Staff)

Month	Average Monthly Flow in Canal (% of total) (cfs)	Average Monthly Flow in Bypass (% of total) (cfs)	Total Average Monthly Flow at Diversion Dam (cfs)
January	37 (26)	103 (74)	140
February	42 (30)	95 (70)	137
March	43 (33)	88 (67)	131
April	45 (46)	52 (54)	97

Month	Average Monthly Flow in Canal (% of total) (cfs)	Average Monthly Flow in Bypass (% of total) (cfs)	Total Average Monthly Flow at Diversion Dam (cfs)
May	46 (43)	59 (57)	105
June	37 (49)	38 (51)	75
July	32 (51)	31 (49)	62
August	26 (47)	30 (53)	56
September	25 (64)	14 (36)	39
October	26 (77)	8 (23)	33
November	30 (54)	25 (46)	55
December	37 (40)	57 (60)	94

Under the No-Action Alternative, flows in Old Cow Creek would continue to be diverted for project use. During periods of low flow, on average, up to 77 percent of flow would be diverted to the Kilarc main canal, with at least 23 percent remaining in the bypassed reach. The No-Action alternative would not change any project structures or capacities; thus, water quantity conditions would be the same as historic (licensed) conditions given similar weather patterns.

Cow Creek Development

Under the No-Action Alternative, the distribution of water in South Cow Creek between the main canal and the bypassed reach would remain the same as the current licensed condition. The surface area, volume, and elevation of the Cow Creek forebay would remain the same as it currently exists. Flows from the powerhouse would continue to be discharged to the Hooten Gulch and flows would be available for the Tetrick Hydroelectric Project and the existing Abbot Ditch diversion.

Table 17 presents estimated flow conditions in the Cow Creek main canal (average from Table 8) and the bypassed reach of South Cow Creek (average from Table 9) under the No-Action Alternative as a percentage of total estimated flows in South Cow Creek at the diversion dam (combined averages from Tables 8 and 9). During periods of naturally low flow in South Cow Creek (July-October), on average, up to 77 percent of total flows would continue to be diverted for project use.

Table 17. Estimated flows in the Cow Creek main canal and bypassed reach of South Cow Creek as a percentage of total estimated flows in South Cow Creek at the diversion dam under the No-Action Alternative. (Source: Staff)

Month	Average Monthly Flow in Canal (% of total) (cfs)	Average Monthly Flow in Bypass (% of total) (cfs)	Total Average Monthly Flow at Diversion Dam (cfs)
January	48 (19)	204 (81)	252
February	51 (22)	185 (78)	236
March	52 (21)	196 (79)	249
April	53 (30)	126 (70)	179
May	48 (39)	74 (61)	122
June	38 (56)	30 (44)	68
July	25 (73)	10 (27)	35
August	20 (77)	6 (23)	26
September	21 (76)	6 (24)	27
October	29 (77)	9 (23)	38
November	38 (41)	55 (59)	93
December	51 (29)	123 (71)	174

Under the No-Action Alternative, flows in South Cow Creek would continue to be diverted for project use. During periods of low flow, on average, up to 77 percent of flow would be diverted to the Cow Creek main canal, with 23 percent remaining in the bypassed reach. There would be no negative impact to ADU and Tetrick Ranch because flows to Hooten Gulch would continue as they currently exist. The No-Action alternative would not change any project structures or capacities; thus, water quantity conditions would be the same as historic (licensed) conditions given similar weather patterns.

3.3.2.2 Water Quality

3.3.2.2.1 Affected Environment

The *Water Quality Control Plan* (Basin Plan) for the Sacramento River and San Joaquin River Basins (Central Valley Regional Water Quality Control Board, 2007) identifies the beneficial uses of all water bodies in the two basins. All waters of the Cow Creek watershed have the following designated uses: irrigation, stock watering, power,

water-contact recreation, other non-contact recreation, cold freshwater habitat, coldwater migration, warmwater and coldwater spawning, and wildlife habitat.

The Basin Plan also establishes water quality objectives to protect these beneficial uses. Objectives for water quality parameters for the Cow Creek watershed that are typically relevant for hydropower projects are listed in Table 18.

Table 18. Water quality objectives for selected parameters of concern for the Kilarc-Cow Creek Project. (Source: Central Valley Regional Water Quality Control Board, 2007)

Parameter	Standard		
Dissolved oxygen (DO)	Not less than 7.0 milligrams per liter (mg/l) at any time.		
	Monthly median of the mean daily DO concentration shall not fall below 85 percent of saturation in the main water mass, and the 95 percentile concentration shall not fall below 75 percent of saturation.		
Temperature	At no time or place shall the temperature be increased more than 5°F above natural receiving water temperature.		
Turbidity	Waters shall be free of changes in turbidity that cause nuisance or adversely affect beneficial uses. Increases in turbidity attributable to controllable water quality factors shall not exceed the following limits:		
	Where natural turbidity is between 0 and 5 nephelometric turbidity units (NTUs), increases shall not exceed 1 NTU.		
	Where natural turbidity is between 5 and 50 NTUs, increases shall not exceed 20 percent.		
	Where natural turbidity is between 50 and 100 NTUs, increases shall not exceed 10 NTUs.		
	Where natural turbidity is greater than 100 NTUs, increases shall not exceed 10 percent.		
	In determining compliance with the above limits, appropriate averaging periods may be applied provided that beneficial uses will be fully protected. Exceptions to the above limits will be considered when a dredging operation can cause an increase in turbidity.		

Kilarc Development

PG&E conducted a water quality study of the waters of the Kilarc Development in 2003. Water samples were collected from eight stations in the Old Cow Creek watershed

in March and October. Parameters measured in these samples were general chemical constituents, minerals, trace metals, nutrients, polychlorinated biphenyls, and coliform bacteria. PG&E measured DO, temperature, specific conductance, pH, and turbidity at nine stations in the watershed. These parameters were measured once each month in March, May, June, July, August, and September. PG&E also conducted continual temperature monitoring (data collected at 20-minute intervals) at these nine stations from May 14 to September 30, 2003.

In the 2003 water quality study, measured DO concentrations ranged from 8.1 to 11.1 mg/l, and thus were always above the minimum water quality objective (7 mg/l). Turbidity ranged from less than 0.1 to 5.8 NTUs, representing the natural range for undisturbed water in the watershed at the time of these measurements. Except for one minor exceedance of the pH objective, and temperature (discussed below) water quality consistently met the state's objectives for the other parameters that PG&E monitored.

In general, stream temperatures are lower at the upstream end of the project area and higher with distance downstream in the bypassed reach:

North Canyon Creek upstream of diversion	40 to 57°F
South Canyon Creek upstream of diversion	45 to 53°F
Old Cow Creek upstream of diversion	39 to 62°F
Old Cow Creek upstream of Kilarc powerhouse discharge	42 to 71°F
Old Cow Creek downstream of Kilarc powerhouse discharge	43 to 65°F

PG&E found that mean daily temperature of the bypassed reach between the Kilarc main diversion and upstream of the tailrace discharge increases by 5 to 9°F during portions of the months of July, August, and September. This increase exceeds the water quality objective of a maximum 5°F increase, but is attributable to a combination of natural warming of the creek through equilibrium with the warm summer air temperatures and reduced flow in the bypassed reach (which increases travel time in the bypassed reach and allows a longer period for equilibrium with air temperature). The return water from the powerhouse tailrace reduces mean stream temperature by up to 4°F relative to the water temperature in the bypassed reach immediately upstream of the Kilarc powerhouse.

PG&E also evaluated the chemical composition of the sediment stored upstream of the Kilarc main canal diversion dam because of the potential effect on water quality if sediment is disturbed during the proposed dam removal or sediment dredging. PG&E collected four sediment samples upstream of the dam. Two samples were initially analyzed for mercury, methyl mercury, copper, silver, and arsenic because of the natural occurrence of these metals in the geologic formations of the watershed. PG&E compared the results of the sediment analyses to screening values developed by several national agencies. Mercury and arsenic concentrations in the sediment were below screening levels. Silver concentrations, for which no screening levels were determined, were

consistent with national background levels. Methyl mercury, for which no screening levels were determined, was present at less than one percent of the total mercury concentration, demonstrating no substantive biological conversion.

Copper concentrations (34.2 and 51.2 milligrams per kilogram [mg/kg]) were close to or above the Threshold Effect Level (TEL)²⁵ (35.7 mg/kg) (Buchman, 2004; Canadian Council of Ministers of the Environment, 2000), but was well below the Probable Effect Level (PEL)²⁶ (197 mg/kg). All four samples were then analyzed for total copper and leachable copper. Leachable copper is considered more representative of the copper that could be released to the water column and become available to organisms. In three of these four samples, total copper concentrations (37.5, 43.5, and 58.3 mg/kg) were above the TEL, but below the PEL; however, leachable copper concentrations (7.2, 8.1, and 19.1 mg/kg) were below the TEL. In the fourth sample, total copper and leachable copper concentrations (819 and 1,120 mg/kg, respectively) were above the PEL.

Cow Creek Development

In 2003, PG&E conducted a water quality study of the waters of the Cow Creek Development similar to that of the Kilarc Development. Water samples were collected from four stations in the South Cow Creek watershed in March and October. Data on DO, temperature, specific conductance, pH, and turbidity were measured at eight stations once each month in March, May, June, July, August, and September; and continual temperature data (20-minute intervals) were collected at these eight stations from May 14 to September 30, 2003.

Measured DO concentrations ranged from 7.3 to 11.2 mg/l, which is above the minimum water quality objective (7 mg/l). Turbidity ranged from less than 0.1 to 8.5 NTUs, representing the natural range in the watershed at the time of these measurements.

The temperature of Mill Creek was similar upstream and downstream of the diversion (51 to 71°F). In South Cow Creek, stream temperature above the diversion was generally similar to temperature upstream of Hooten Gulch and upstream of the return of the powerhouse discharge through Hooten Gulch:

The screening level at which an effect may be caused to stream organisms.

²⁶ The higher screening level at which effects to stream organisms are considered probable.

South Cow Creek upstream of diversion	45 to 80°F
South Cow Creek upstream of Hooten Gulch	48 to 79°F
Hooten Gulch downstream of powerhouse discharge	48 to 77°F
South Cow Creek downstream of Hooten Gulch	48 to 84°F

Data from the PG&E study indicate that that mean daily temperature of the bypassed reach between the South Cow Creek diversion to upstream of the tailrace discharge increased by 1 to 3°F, less than the water quality objective of a maximum 5°F increase. As with Old Cow Creek, the increase is attributable to a combination of natural warming of the creek through equilibrium with the warm summer air temperatures and reduced flow in the bypassed reach (which increases travel time in the bypassed reach and allows a longer period for equilibrium with air temperature). Except for two minor exceedances of the pH objective, water quality consistently met the state's objectives for the other parameters that PG&E monitored.

PG&E also evaluated the chemical composition of two sediment samples collected upstream of the South Cow Creek diversion dam in 2007. Mercury, copper, and arsenic concentrations in the sediment were below screening levels, and silver concentrations were consistent with national background levels. Methyl mercury was present at less than one percent of the total mercury concentration, demonstrating no substantive biological conversion.

3.3.2.2.2 Environmental Effects of Proposed Action

The removal of project features and the cessation of diversions would return the bypassed reaches to more natural conditions of flow which could affect the water temperature regime of the bypassed reaches and associated habitat conditions for aquatic resources. The Proposed Action would affect water quality at both developments similarly.

The Proposed Action could affect water quality in the short-term in three principal ways: (1) increased turbidity during instream construction; (2) increased turbidity from stormwater runoff during construction; and (3) accidental release of oil or hazardous materials associated with construction activities. Instream construction activities that could affect turbidity include removal of all or parts of the five diversion dams, partial removal of sediment upstream of the Kilarc main canal diversion dam and South Cow Creek diversion dam, and realignment of the Old Cow Creek and South Cow Creek channels at the main diversion dams. The resource agencies concur with PG&E's approach to manage and direct the natural mobilization and redistribution of sediment trapped upstream of the project diversion dams (PM&E Measure GEOM-1). Disturbance of upland areas in conjunction with removal of upland project features and construction and upgrading of construction access roads have the potential to increase turbidity during storm water runoff events.

As we discuss above, in section 3.3.1, *Geologic and Soil Resources*, PG&E proposes to mitigate for potential effects related to soil erosion by employing BMPs for soil erosion and sedimentation (PM&E Measure GEOL-1). PG&E also proposes to minimize turbidity during instream construction work by using coffer dams or similar barriers (PM&E Measure AQUA-1). PG&E proposes to minimize the risk of accidental releases associated with construction equipment by implementing BMPs for storm water pollution prevention (PM&E Measure GEOL-2).

Kilarc Development

Under the Proposed Action, construction activities during removal of project features and filling and grading would disturb soil and have the potential to adversely affect water quality during runoff events by increasing turbidity and releasing nutrients into the water column. PG&E proposes mitigation measures including the use of BMPs (PM&E Measures GEOL-1, GEOL-2) and cofferdams or other barriers (PM&E Measure AQUA-1), in order to minimize short-term effects of construction on water quality in Old Cow Creek. The disturbance and release of sediments from behind the Kilarc main diversion dam during the removal of dam is not expected to have a measureable effect on heavy metal concentrations in the water column. Even though one sediment sample in the Kilarc Development exhibited concentrations exceeding the TEL for copper, water column concentrations of copper in the creek do not exceed state water quality objectives, indicating no significant release of copper from the sediment to the water column.

Over the long term, the primary effect of the Proposed Action on water quality in the Old Cow Creek watershed would be changes in water temperature after the water currently diverted for power generation under the existing license remains in the bypassed reach of Old Cow Creek. According to PG&E's 2003 water quality study, mean daily stream temperature during July through September can warm by 5 to 9°F in the bypassed reach compared to water temperature upstream of the Kilarc main diversion dam. The temperature in the Kilarc forebay is generally 2 to 4°F cooler than the temperature of Old Cow Creek immediately upstream of the Kilarc powerhouse discharge. Although the discharge from the powerhouse reduces the downstream temperature of Old Cow Creek, water temperature in this reach of Old Cow Creek is still more than 5°F warmer than the temperature upstream of the Kilarc main canal diversion dam during portions of the summer.

Increased flows in the bypassed reach of Old Cow Creek under the Proposed Action, are expected to decrease the stream temperature of the bypassed reach because the increased flow would decrease travel time and would reduce the duration of exposure to higher air temperature. The potential effect of water temperature on fish is discussed below in section 3.3.3, *Fisheries and Aquatic Resources*. The return of the diverted flow to Old Cow Creek is not expected to have any measureable effects on other water quality parameters, all of which currently meet state water quality objectives.

Our Analysis

Under the Proposed Action, construction activities would disturb sediments and would cause minor, short-term impacts to water quality. PG&E's proposed mitigation measures (PM&E Measures GEOL-1, GEOL-2, and AQUA-1) should minimize or avoid these impacts to the extent possible. Over the long-term, temperatures in the bypassed reach of Old Cow Creek would decrease slightly due to the increase in flows in the bypassed reach. The Proposed Action would not have any long term, measureable effect on other water quality parameters, all of which currently meet state water quality objectives.

Cow Creek Development

The Proposed Action has the potential to impact water quality in the bypassed reach of South Cow Creek. Construction activities during removal of project features and filling and grading would disturb soil and have the potential to adversely affect water quality during runoff events by increasing turbidity and releasing nutrients into the water column. PG&E proposes mitigation measures including the use of BMPs (PM&E Measures GEOL-1, and GEOL-2) and cofferdams or other barriers (PM&E Measure AQUA-1), in order to minimize short-term effects of construction on water quality in South Cow Creek. In PG&E's water quality study, metal concentrations in sediments in the Cow Creek Development area were either undetected or fell below Basin Plan criteria. Therefore, the disturbance and release of sediments from behind the Cow Creek main diversion dam, during the removal of dam, would not have a measureable effect on heavy metal concentrations in the water column.

Over the long term, the primary effect of the Proposed Action on water quality in the South Cow Creek watershed would be changes in water temperature after the water currently diverted for power generation under the existing license remains in the bypassed reach of South Cow Creek. According to PG&E's 2003 water quality study, in July and August 2003, mean daily stream temperature in South Cow Creek upstream of the Cow Creek powerhouse discharge was typically 2 to 4°F higher than the temperature of the creek upstream of the South Cow Creek diversion dam. Although flows through the South Cow Creek bypassed reach would significantly improve during periods of low flow (late summer through early fall, see section 3.3.2.1 *Water Quantity*), elevated water temperatures between 70 and 80 °F would continue to characterize this reach, as there is minimal change in maximum water temperatures between the reach of South Cow Creek above the South Cow Creek main canal diversion dam and the lower end of the bypassed reach above Hooton Gulch under the existing license.

Stream temperature in this reach during summer is largely influenced by equilibration with warmer air temperature; increased flows would reduce the time and exposure to higher air temperatures. Despite increased flows and shorter transit time through the South Cow Creek bypassed reach under the Proposed Action, it is unlikely that water temperatures would significantly improve to be more consistent with management objectives. The number of days during July and August when the daily

mean exceeds 65°F and the maximum exceeds 75°F near the lower end of the bypassed reach could decrease slightly. We discuss the potential effect of water temperature on fish in section 3.3.3, *Fisheries and Aquatic Resources*. The return of the diverted flow to the South Cow Creek bypassed reach would not have any measureable effects on other water quality parameters, all of which currently meet state water quality objectives.

Our Analysis

Under the Proposed Action, construction activities would disturb sediments and would cause minor, short-term, adverse impacts to water quality. PG&E's proposed mitigation measures (PM&E Measures GEOL-1, GEOL-2, and AQUA-1) would minimize or avoid these impacts to the extent possible. Over the long-term temperatures in the bypassed reach of South Cow Creek would decrease slightly due to the increase in flows in the bypassed reach. In addition, the Proposed Action would not have any long-term, measureable effect on other water quality parameters, all of which currently meet state water quality objectives.

3.3.2.2.3 Environmental Effects of Action Alternative 1

Kilarc Development

Action Alternative 1 would split flows in Old Cow Creek upstream of the diversion dam between the canal and the bypassed reach in order to maintain the Kilarc forebay, and would provide higher flows to the bypassed reach than under the existing license, particularly during low flow periods, to enhance water quality and aquatic habitat. The effects of AA1 on water quality would be similar to the Proposed Action for the Kilarc Development.

Construction activities associated with AA1, including the removal of project structures that are not needed to maintain the Kilarc forebay, and upgrades to existing infrastructure to improve fish passage, have the potential to impact water quality by increasing erosion. Mitigation measures similar to PG&E's proposed mitigation measures for the Proposed Action (PM&E Measures GEOL-1, GEOL-2, and AQUA-1) would minimize or avoid these impacts to the extent possible.

Over the long term, DO and turbidity, which currently meet water quality standards in the bypassed reach, would continue to meet standards with the increased flows under this alternative. Given the increase in flows and shorter transit time through the Old Cow Creek bypassed reach, water temperatures upstream of the existing Kilarc tailrace would decrease slightly, with the probability that maximum water temperatures would remain below 70°F and the mean daily water temperature would remain below 65°F throughout the year. As stated in section 3.3.2.1.3, *Environmental Effects of Action Alternative 1*, implementation of this alternative would include an evaluation of the effect of the flow division (between the canal and the bypassed reach) on water temperatures in the bypassed reach and in the Kilarc forebay, particularly during low flow periods in summer and early fall to ensure that both continue to meet water temperature targets for coldwater fisheries (see section 3.3.3, *Fisheries and Aquatic Resources*).

Our Analysis

Under AA1, construction activities would disturb sediments and cause minor, short-term impacts to water quality. Mitigation measures similar to PG&E's proposed mitigation measures for the Proposed Action (PM&E Measures GEOL-1, GEOL-2, and AQUA-1) would minimize or avoid these impacts to the extent possible. Over the long-term temperatures in the bypassed reach of Old Cow Creek would decrease slightly due to the increase in flows in the bypassed reach. In addition, the AA1 would not have any long-term, measureable effect on other water quality parameters, all of which currently meet state water quality objectives.

Cow Creek Development

The environmental effects on water quality, and proposed PM&E measures, at the Cow Creek Development under AA1 would be the same as described under the Proposed Action.

3.3.2.2.4 Environmental Effects of Action Alternative 2

Kilarc Development

The environmental effects on water quality, and proposed PM&E measures, at the Kilarc Development under AA1 would be the same as described under the Proposed Action

Cow Creek Development

Action Alternative 2 would split flows in South Cow Creek upstream of the diversion dam between the canal and the bypassed reach in order to continue to provide flows to Hooten Gulch, and would provide higher flows to the bypassed reach than under the existing license, particularly during low flow periods, to enhance water quality and aquatic habitat. The effects of AA2 on water quality would be similar to the Proposed Action for the Cow Creek Development.

Construction activities associated with AA2, including the removal of project structures that are not needed to provide flows to Hooten Gulch, and upgrades to existing infrastructure to improve fish passage, have the potential to impact water quality by increasing erosion. Mitigation measures similar to PG&E's proposed mitigation measures for the Proposed Action (PM&E Measures GEOL-1, GEOL-2, and AQUA-1) would minimize or avoid these impacts to the extent possible.

Over the long term, DO and turbidity, which currently meet water quality standards in the South Cow Creek bypassed reach, would continue to meet standards with the increased flows under this alternative. Given the increased flows and shorter transit time through the South Cow Creek bypassed reach, water temperatures in the bypassed reach would decrease slightly, and the number of days during July and August when the daily mean exceeds 65°F and the maximum exceeds 75°F near the lower end of the bypassed reach could decrease slightly. We discuss the effects of these temperatures on coldwater fisheries in section 3.3.3, *Fisheries and Aquatic Resources*.

Our Analysis

Under AA2, construction activities would disturb sediments and would cause minor, short-term, adverse impacts to water quality. Mitigation measures similar to PG&E's proposed mitigation measures for the Proposed Action (PM&E Measures GEOL-1, GEOL-2, and AQUA-1) would minimize or avoid these impacts to the extent possible. Over the long-term, temperatures in the bypassed reach of South Cow Creek would decrease slightly due to the increase in flows in the bypassed reach. In addition, AA2 would not have any long-term, measureable effect on other water quality parameters, all of which currently meet state water quality objectives.

3.3.2.2.5 Environmental Effects of No Action

Kilarc and Cow Creek Developments

Water quality under the No-Action Alternative would remain the same as observed under the existing license, as described in section 3.3.2.2.1, *Affected Environment*. There would be no change from current operating conditions, and temperature, DO, turbidity, and sediment chemical composition would remain the same as under current licensed conditions.

3.3.3 Fisheries and Aquatic Resources

3.3.3.1 Affected Environment

The distribution and abundance of fish within the Cow Creek watershed have been greatly affected by historic fish management goals and stocking activities. Cal Fish and Game has focused primarily on creating independent populations of resident and anadromous salmonids within the Cow Creek watershed. Three major stocking plans have existed since 1930 (SHN Consulting Engineers & Geologists and Vestra Resources, Inc. [SHN], 2001 as cited in PG&E, 2009a):

- From 1930 to 1940, Cal Fish and Game stocked mostly rainbow and Loch Levin brown trout fingerlings and subcatchables.
- From 1940 to the 1980s, Cal Fish and Game stocked primarily catchable rainbow trout, with the total number of fish stockings decreasing over time.
- In the 1980s and 1990s, the number of fish stocked within the watershed increased due to additional steelhead stocking by FWS. Chinook salmon were also stocked extensively during these decades.

The actual number of fish stocked within each subwatershed is unclear; however, species other than rainbow trout comprised less than 21 percent of the total number of fish stocked until 1980 (SHN, 2001 as cited in PG&E, 2009a). From 1981 to 1990, Chinook salmon comprised 67 percent and steelhead comprised 17 percent of the total number of fish stocked within the watershed. Steelhead stocking increased in 1991-2000, comprising 94 percent of the total number of fish stocked. Since 1970, Old Cow and South Cow Creeks have been important areas for resident rainbow trout stocking.

Stocking of catchable rainbow trout at the Kilarc forebay began in 1951 and has continued at an approximate frequency of once every two to three weeks and before major holidays (personal communication, P. Overton, Cal Fish and Game, October 2003 as cited in PG&E, 2009a).

Kilarc Development

Rainbow trout were the most abundant species in Old Cow Creek in the vicinity of the project facilities during PG&E's relicensing studies. This species comprised more than 90 percent of the total number of fish at all sites sampled during summer and fall. Other species present include sculpin (most likely riffle sculpin) and brown trout. A few Sacramento pikeminnow were observed at the site downstream of the Kilarc powerhouse tailrace. Sampling conducted in summer and fall 2003 indicates that population densities within the bypassed reach are generally similar to or higher than those at sampling sites upstream and downstream of the bypassed reach.

The intake at the Kilarc main canal diversion dam is unscreened; thus, fish can enter the canal from Old Cow Creek. The unlined sections of the canal provide some habitat for smaller fish, as these sections have cover in the form of cobbles and smaller boulders, as well as aquatic and overhanging terrestrial vegetation. Habitat appears to be more favorable at the upstream end of the canal. However, fish densities were higher at the downstream end of the canal near the Kilarc forebay. Rainbow and brown trout were caught in low numbers at both sampling locations in the canal. Nearly all trout captured were less than 150 millimeters (mm) in length, and more than two-thirds were less than 75 mm. Rainbow trout were the most abundant species during summer sampling, whereas brown trout were most abundant in the fall.

The Kilarc forebay provides recreational fishing opportunity that is accessible to the handicapped (see section 3.3.7 *Recreational Resources*). The forebay is stocked by Cal Fish and Game with catchable rainbow trout numerous times throughout the year. Cal Fish and Game had stocked the lake within about a week of both sampling events during the 2003 relicensing study. Only a small portion of captured rainbow trout appeared to be of wild origin. During the summer electrofishing effort, about 80 percent of the fish caught in the Kilarc forebay were naturally produced brown trout. It was suggested that these brown trout either use springs within the forebay or migrate up and potentially through the canal to spawn, as there are no natural tributaries to the impoundment. Brown trout collected during the summer sampling event ranged in size from 54 to 320 mm, but none were less than 76 mm in the fall. Hatchery-reared rainbow trout were more abundant than wild rainbow trout during both sampling events. Rainbow trout comprised 15 to 17 percent of the fish collected in the Kilarc forebay, and most of these were large (greater than 225 mm). Golden shiners were also captured during both sampling events. However, they comprised less than five percent of the total number of fish caught. Gill net sampling collected generally larger brown and rainbow trout (165-390 mm). Brown trout accounted for 69 percent of the catch in the summer gill net sampling, and rainbow trout accounted for 62 percent in the fall.

According to PG&E's habitat studies, the project bypassed reach generally provides suitable habitat for salmonids, with a good mix of riffle, run, and pool (27 to 36 percent of each major habitat type). Cover is generally abundant in each habitat type, ranging from an average of 34 percent in riffles to 59 percent in deep pools. Most cover is provided by large cobble, boulders, and surface turbulence. Large woody debris and rootwads also provided significant amounts of cover, especially in pools and within the 3 miles of the bypassed reach immediately above the Kilarc powerhouse. Aquatic and terrestrial vegetation provide minimal cover within the bypassed reach. The stream is shaded by riparian vegetation and the canyon walls.

Temperature monitoring data collected in May through September 2003 show that the mean daily temperature is consistently below 66°F throughout the bypassed reach even during summer low flow periods. These water temperatures are slightly higher than the optimal temperatures for growth and survival of steelhead fry, but well within their tolerance range (Moyle, 2002 as cited in PG&E, 2009a) and below the California SWRCB 68°F guideline for coldwater streams. Stream temperatures were lowest at the upstream end of the project area and increased progressively with distance downstream in the bypassed reach. Although temperatures increased by 7 to 9°F through the project bypassed reach, temperatures within the bypassed reach generally remained suitable for steelhead. The return water from the tailrace reduces stream temperature in Old Cow Creek by up to 4°F relative to water temperature immediately above the powerhouse, depending on time of year (see section 3.3.2.2, *Water Quality*). The cooling effect of return flows below the powerhouse is most pronounced during periods of low flow when releases to the bypassed reach at the diversion dam are at or close to the minimum required instream flow.

Substrate within the bypassed reach was dominated by boulders (58 percent), cobble (28 percent), and bedrock (eight percent). Gravel, sand, and finer material comprised only six percent of the substrate material in the bypassed reach. Spawning gravel available within the Old Cow Creek bypassed reach was rated fair to good quality for rainbow trout and steelhead, and poor to fair for Chinook salmon. About 12,400 and 13,100 square feet (ft²) of spawning gravel were identified for steelhead and Chinook salmon, respectively. Spawning gravel preferred by resident rainbow trout was available in smaller quantities (about 5,600 ft²). The largest areas of good to excellent quality spawning gravel observed within the Old Cow Creek bypassed reach for steelhead and rainbow trout was located in a short reach between 1.2 to 1.6 miles above the Kilarc powerhouse tailrace and 3.1 to 4.4 miles above the tailrace. The best spawning gravel for Chinook salmon was also located 3.1 to 4.4 miles above the tailrace.

Historically, Old Cow Creek was managed for anadromous fish downstream of Whitmore Falls and for resident trout upstream. Whitmore Falls is 11 river miles upstream of the confluence of Old Cow Creek with South Cow Creek and 9.3 miles downstream of the Kilarc powerhouse (Figure 2). The 12- to 14-ft high falls were considered impassable to anadromous salmonids for many years. Harvey (1997) reported that no anadromous fish or their carcasses were observed upstream of Whitmore Falls.

However, upon re-evaluation by Cal Fish and Game and NMFS, Whitmore Falls was reclassified in 2003, and Cal Fish and Game and NMFS no longer consider it a barrier to upstream migration (PG&E, 2009f). Both resource agencies believe that salmon and steelhead may be able to pass above Whitmore Falls under high flow conditions, particularly during winter and wet years (personal communication, A. Manji, Cal Fish and Game, December 2003 as cited in PG&E, 2009a). The reclassification of the barrier at Whitmore Falls has led Cal Fish and Game and NMFS to revise their management objectives for the area in the vicinity of the Kilarc Development to include anadromous salmonids and restoration of steelhead. Many members of the public, KC Hydro, Tetrick Ranch, the ADU and Save Kilarc Committee disagree and state that there is lack of scientific evidence that fish can pass above Whitmore Falls.

The timing of salmonid migration relative to typical seasonal runoff patterns affects which anadromous species and the frequency with which they may potentially migrate upstream past Whitmore Falls to utilize the project area. Upstream migration of steelhead trout occurs primarily between November and January when natural flows are relatively high. Thus, according to Cal Fish and Game and NMFS, the opportunity exists when Central Valley steelhead could pass above Whitmore Falls and utilize the project area. Spring-run Chinook salmon were not reported to inhabit Cow Creek and its tributaries in the NMFS status report, when the species was being considered for listing under the ESA (Myers et al., 1998 as cited in PG&E, 2009a); however, recent sightings in Old Cow Creek below Whitmore Falls during PG&E's relicensing studies were consistent with spring-run Chinook. The resource agencies and PG&E concur that these fish were likely strays from other streams and not a spring-run population in the Cow Creek watershed, or more specifically in the project area. Because fall-run Chinook salmon migrate upstream in August through December, they would not be able to access the project area on Old Cow Creek in most years, as flows would rarely be sufficient for them to pass above Whitmore Falls during the main portion of their migration season.

One barrier still considered impassable by Cal Fish and Game and NMFS is an unnamed (OC-11) 12-ft-high falls located 2.7 miles upstream of the Kilarc powerhouse. This natural barrier prevents access to the high-quality spawning substrate identified between 3.1 and 4.4 miles above the Kilarc tailrace. Another barrier between this falls and the Old Cow Creek diversion dam is an unnamed boulder cascade (OC-12) about 30 ft high, with a 30 percent gradient, and less than adequate jump pools (i.e., all pools were less than 0.5 ft). Although the difficulty for salmonids to negotiate this barrier is considered high (8 to 10 on a scale of 10), barrier OC-12 is still considered passable because a side channel may provide passage at higher flows exceeding 70 cfs (ENTRIX, 2007 as cited in PG&E, 2009a).

Cow Creek Development

The bypassed reach of South Cow Creek has three geomorphically distinct subreaches providing distinctly different aquatic habitat: (1) Wagoner Canyon; (2) the segment immediately upstream from the canyon to the diversion dam; and (3) the segment immediately downstream of the canyon to the confluence of Hooten Gulch. Average gradient within South Cow Creek is moderate above and below Wagoner Canyon (1.5-4.3 percent), but is much greater within Wagoner Canyon, ranging from 4.9 to 8.6 percent. The morphology of both Wagoner Canyon and the areas upstream and downstream of the canyon is a V-shaped valley with incised channels. Wagoner Canyon, however, is much more confined by steep canyon walls. Below Wagoner Canyon, the level of confinement decreases and the stream is wider and shallower. Within and upstream of Wagoner Canyon, the stream is narrower and deeper.

Consistent with these habitat differences, there are distinct differences in the species composition of the fish community associated with the reach downstream of Wagoner Canyon compared to within and upstream of the canyon. The fish community below Wagoner Canyon is diverse and includes (in order of decreasing numerical abundance) California roach, speckled dace, rainbow trout, Sacramento pikeminnow, Sacramento sucker, riffle sculpin, and smallmouth bass (ENTRIX, 2007 as cited in PG&E, 2009a). Chinook salmon were present in low numbers during summer, and were absent during fall. The reverse was true for largemouth bass. The overall density of fish in the bypassed reach below Wagoner Canyon more than doubled between the summer and fall sampling events as a result of increases in roach, dace, sucker, and pikeminnow densities. The overall density of rainbow trout decreased by 26 percent in the bypassed reach between summer and fall, but the density of larger rainbow trout (greater than 150 mm in length) increased. The fish community at the sites within and upstream of Wagoner Canyon exhibited very low diversity consisting of only two species, California roach and rainbow trout, with roach being more numerous than rainbow trout. The abundance of both species decreased between the summer and fall sampling periods.

California roach and riffle sculpin were the most common fish species utilizing Hooten Gulch habitat downstream of the powerhouse tailrace. Additionally, two rainbow trout were observed during the summer sampling event. Roach were the most numerous species present comprising 60 percent of the community in summer and 95 percent of the population in fall. Overall, the number of fish observed during the fall sampling event was similar to that in the summer sampling event. Anecdotal information from local residents indicates that steelhead utilize Hooten Gulch seasonally. If steelhead spawn in Hooten Gulch, fry and juveniles are susceptible to entrainment into the unscreened Abbott Ditch diversion.

The South Cow Creek canal is screened at the diversion dam to prevent fish from entering the canal; however, these screens do not meet current standards for anadromous salmonids. Sampling in the canal found three species in relatively low numbers. In order of decreasing abundance, these were California roach, rainbow trout, and lamprey. Roach comprised 50 and 65 percent of the fish caught during summer and fall, respectively. Rainbow trout represented 20 and 29 percent of the total catch, respectively.

The Cow Creek forebay primarily supported two introduced species, golden shiner and green sunfish. Additionally, two Sacramento sucker and two rainbow trout were captured. During summer the catch was equally divided between golden shiner and green sunfish. During fall, 68 percent of the catch was golden shiner, and 16 percent was green sunfish

Habitat was predominantly pool (65 to 70 percent) throughout the bypassed reach, with the remaining habitat divided equally between riffles and runs. The quantity of shallow and deep pools was similar. Cascade habitat was more abundant in Wagoner Canyon than above or below. Cover was generally abundant throughout the bypassed reach. Within Wagoner Canyon, cover ranged from 37 percent in runs to nearly 80 percent in riffles. Outside of Wagoner Canyon, it ranged from 50 to 70 percent, depending on habitat. Cover was provided predominantly by large substrate components (cobble and boulder), surface turbulence, and to a lesser degree by overhanging terrestrial vegetation. Undercut banks, woody debris, root wads, and bedrock were present, but typically not abundant.

Substrate throughout the bypassed reach was dominated by boulders, cobble, and gravel, in that order. Boulders comprised a higher proportion of the substrate within the canyon than above or below it. Most spawning substrate throughout the reach was composed of larger material, suitable primarily for Chinook salmon and steelhead. Within the canyon, about 1,000 ft² of spawning habitat was available for both species. Spawning gravel for resident trout was also available in lesser quantities (about 550 ft²). Outside of the canyon, about 1,550 and 1,500 ft² of spawning gravel was available for Chinook salmon and steelhead, respectively, with about 700 ft² available for resident trout (ENTRIX, 2007 as cited in PG&E, 2009a).

Between 52 and 80 percent of the available spawning habitat in the bypassed reach is rated as good to excellent quality for salmonids (ENTRIX, 2007 as cited in PG&E, 2009a). Pockets of good quality spawning gravel were located throughout Wagoner Canyon, though the largest patches of gravel were concentrated toward the top of Wagoner Canyon. Outside of the canyon, the largest amount of good quality spawning gravel was located near the South Cow Creek diversion dam. Spawning gravel was located primarily within pool habitat, especially in shallow pool habitat. Run habitat also provided a high proportion of good to excellent spawning gravel for each species.

Mean daily water temperatures in South Cow Creek ranged from about 50 to 75°F. Water temperatures in July and August frequently exceeded those considered optimal for steelhead and Chinook fry, even in the reach immediately downstream of the diversion dam. Temperatures also frequently exceeded the 68°F guideline for coldwater streams established by the California SWRCB. These elevated temperatures appear to be associated with conditions in the South Cow Creek watershed, not directly to existing project operations. Water temperatures increased about 3 to 4°F in the bypassed reach between the diversion dam and Hooten Gulch. Water discharged from the Cow Creek powerhouse through Hooten Gulch did not appear to significantly affect temperatures in

South Cow Creek below the confluence of Hooten Gulch compared to upstream of the confluence.

South Cow Creek, which contains 52 miles of potential anadromous fish habitat, is managed for anadromous and resident fish, with a focus on salmonids. Central Valley fall-run and late fall-run Chinook salmon and steelhead trout are currently found in South Cow Creek (SHN, 2001 as cited in PG&E, 2009a). Steelhead have been observed to use South Cow Creek both within the bypassed reach and upstream of the South Cow Creek diversion dam. Although the fish ladder at the South Cow Creek diversion dam does not meet current standards, steelhead have been observed utilizing the fish ladder to access upstream spawning habitat. Some of the best steelhead spawning habitat has been reported over an area 3 to 5 miles upstream of the South Cow Creek diversion (Healey, 1974; Thomas R. Payne & Associates [TRPA], 1986 as cited in PG&E, 2009a). Chinook salmon have been observed to use areas in the bypassed reach, but appear to be limited by natural barriers from potential habitat upstream of Wagoner Canyon. Resident rainbow trout and brown trout are found throughout South Cow Creek wherever habitat conditions are suitable (TRPA, 1985 as cited in PG&E, 2009a).

In addition, to the South Cow Creek diversion dam, nine potential barriers to fish migration have been identified within the bypassed reach. The remaining barriers are natural falls 3 to 6 ft high or cascades that could present difficulties for upstream migration under low flow conditions, but would be passable at higher flows. Most of these barriers are located near the upstream end of Wagoner Canyon where some of the largest areas of quality spawning substrate have been identified. These barriers generally have jump pools below and resting pools above that would facilitate upstream fish passage; however, passage may be difficult under some conditions because the jump pool depths were typically less than 1.25 times the jump height, which is considered optimal for passage (Powers and Orsborn, 1985 as cited in PG&E, 2009a). The resource agencies believe that flows of at least 20 to 25 cfs would likely allow passage at all of these barriers.

3.3.3.2 Environmental Effects of Proposed Action

Kilarc Development

Removal of the main development water structures (Kilarc diversion dam, Kilarc main canal, Kilarc forebay, Kilarc penstock, and Kilarc tailrace) would provide additional flow to improve aquatic habitat in the bypassed reach while eliminating artificially maintained aquatic habitat within the canal and forebay. Particularly during low flow periods (less than about 55 cfs), decommissioning the Kilarc Development would significantly increase flows through the bypassed reach of Old Cow Creek. The net increase in flows to the bypassed reach was estimated (section 3.3.2.1.2, *Environmental Effects of Proposed Action*) to be between 87-313 percent during the dry season (July - October) and 36-87 percent during the high flow season (December - May). Under existing licensed conditions, minimum flows of 2-4 cfs are provided to the bypassed reach by the Kilarc Development, and flows in excess of the diversion canal capacity (50

cfs) spill to the bypassed reach at the Kilarc diversion dam or canal spillways. However, under existing licensed conditions, flows through the main canal often have been below the capacity of the canal, therefore only allowing 2-4 cfs to flow to the bypassed reach. Under the Proposed Action, the increase in flows to the bypassed reach would increase water depth and velocity and channel cross-section, thus increasing the amount and quality of habitat available to resident and migratory fish, as well as aquatic invertebrates. The frequency, temporal distribution, and magnitude of spills at the Kilarc diversion dam are not documented. Therefore, a quantification of the increased aquatic habitat as a result of the Proposed Action cannot be determined to quantify the effects on aquatic habitat in the bypassed reach.

Removal of the Kilarc main canal diversion dam would re-establish more natural flows in the bypassed reach of Old Cow Creek. Because of the steep gradients, the transit time of water at full natural flow through the bypassed reach under the Proposed Action likely would be faster than through the main canal and powerhouse under the existing license. The bypassed reach is also well shaded with steep canyon walls, thus water temperatures would be expected to be cooler (although they are currently suitable for salmonids) throughout the bypassed reach. Restoration of full natural flows in the bypassed reach of Old Cow Creek would continue to maintain water temperatures in the bypassed reach below the 68°F guideline for trout waters.

Under current conditions, the return water from the tailrace of the Kilarc Powerhouse reduces the stream temperature in Old Cow Creek by up to 4°F relative to the water temperature immediately above the powerhouse. Davis Hydro expresses concern that removal of the Kilarc facilities will increase temperature in Old Cow Creek below the project, thereby possibly negatively affecting temperature-limited habitat for salmon. However, flows in the bypassed reach during operation of the Kilarc Powerhouse were often only 2-4 cfs, thereby providing a condition where warm summer air and slow flow increased water temperature in the bypassed reach above the temperature of the water flowing through the canal and powerhouse (section 3.3.2.2.1 Water Quality Affected Environment). Under the Proposed Action, flow in the bypassed reach will increase 87 to 313 percent during the dry warmer season, thus providing more and faster flowing water that is less susceptible to warming, and therefore would remain cooler than under current conditions.

Given the relatively small capacity of the Kilarc main canal to transport high flows, the affect of the existing development on the magnitude, duration, and frequency of high flows through the bypassed reach has been minimal under the current license. The Proposed Action would have no significant affect on high flow conditions in the bypassed reach.

On the other hand, during periods of low flow, decommissioning the Kilarc Development would result in significantly more water (87-313 percent) flowing through the bypassed reach. Although hydraulic channel data are not available to quantify changes in water depth, velocity and cross-section, it is reasonable to expect that

increases in flow and habitat area, and lower water temperatures, would enhance habitat conditions for resident fish throughout the bypassed reach and anadromous fish populations downstream of the natural fish passage barriers within the bypassed reach.

Although removal of the Kilarc diversion dam will enhance flows and aquatic habitat in the bypassed reach, this action would not improve access to habitat for migratory salmonids upstream of the Kilarc diversion dam because of the impassable barrier (unnamed falls OC-11) located within the Old Cow Creek bypassed reach. If salmon are able to pass above Whitmore Falls, the removal of project facilities would provide approximately 2.7 miles of additional habitat to anadromous species, up to the impassible barrier OC-11.

After removal of the Kilarc main canal diversion dam under the Proposed Action, the stored sediment would be mobilized and transported downstream by natural high flows over time (bank full at about a 1.5-year recurrence interval; 1,324 cfs or higher). Until this stored sediment is redistributed, it could continue to act as a barrier to upstream migration. This barrier would be temporary. The duration that it persists would depend on the magnitude, frequency, and duration of high flows subsequent to the dam removal, the size distribution of the stored sediment, and configuration of the new channel.

To minimize the persistence of this barrier, PG&E proposed measures to promote channel formation, support sediment redistribution, and provide passage immediately after decommissioning. The proposed PM&E (Measure GEOM-1) would include excavation of a temporary artificial channel through the stored sediment in conjunction with dam removal. The depth of the temporary channel through the sediment would be cut at the downstream end to the same elevation as the top of the natural rock barrier on which the dam was constructed. This temporary channel would be designed to provide an initial guide for natural flows which would eventually mobilize, transport, and redistribute substrate material and reconfigure the channel alignment and cross-section through this area. PG&E has proposed to monitor during development of the natural channel configuration and alignment and take action to prevent erosion or destabilization of adjacent banks (PM&E Measure GEOM-2). PG&E has also proposed to monitor downstream areas in the bypassed reach to ensure that accumulation of sediment transported downstream following removal of the diversion dam does not create temporary barriers to fish passage (PM&E Measure AQUA-5).

The amount of fine material released would be small relative to the sediment transport capacity of Old Cow Creek, particularly as the fine fraction accounts for less than 10 percent of the total volume of accumulated sediment. The release of fine sediment would occur during moderate to high flow events and is likely to move rapidly through the bypassed reach during such events. The quantity of fine sediment that would be released would be small compared to the amount of suspended sediment typically carried by the high flows from upstream sources. The investigation of sediment chemistry concluded that the sediments could be left in the channel to be naturally transported downstream after the Kilarc main canal diversion dam is removed without

exceeding water quality standards (section 3.3.2.2 *Water Quality, Affected Environment*). It is unlikely that the release of these sediments would degrade water quality to a level that would adversely affect fish.

It is anticipated that pools within several hundred feet downstream of the dam would experience the most initial deposition of material dispersed from behind the dams, but would return to pre-dam morphology as larger seasonal high flows continue to mobilize and distribute this sediment progressively farther downstream. The plunge pool directly downstream of the dam no longer would be maintained by the energy of water discharged over the dam and likely would be partially filled on a long-term basis. PG&E has proposed monitoring to ensure that downstream sediment accumulation would not create barriers to fish migration (PM&E Measure AQUA -5).

North and South Canyon Creeks have not been sampled, but rainbow trout, sculpin, and roach are species likely to be present. The effects of deconstructing the South Canyon Creek diversion dam, and the associated canal, are expected to be similar to those described for the Kilarc main canal diversion dam, although on a much smaller scale, and as proposed, no heavy equipment would need to operate in the stream to complete this work. North Canyon Creek is ephemeral, so decommissioning would be scheduled during the dry season and no effects are expected. South Canyon Creek canal has not operated in several years; however, if water is flowing through the canal at the time of decommissioning, fish could be stranded when flows to the canal are cut off. In the unlikely event that flows are present in the canal when decommissioning takes place, the potential effects would be minimized by implementation of the proposed PM&E measures. This would include closing of the upstream end of the canal to prevent access by fish and monitoring for and recovery of stranded fish.

The Kilarc tailrace would be filled during decommissioning. This activity is not anticipated to require in-water work with heavy equipment, but could release sediments into the stream. The potential effects of filling the Kilarc tailrace include the burial of fish by fill materials and sedimentation effects associated with placement of fill material. PM&E measures (Measures AQUA -1 and AQUA-2) in the Proposed Action would minimize the potential direct effects on fish within the tailrace area, and BMPs (PM&E Measures GEOL-1 and GEOL-2) would minimize water quality effects that could adversely affect fish.

Dewatering the Kilarc main canal and forebay could strand fish within these facilities; PM&E measures (Measures AQUA-2 and AQUA-7) would minimize this potential. Sections of the canal would be deconstructed, filled in, or breached and abandoned in place, and no longer would provide in-water or riparian habitat. Based on PG&E's studies, aquatic habitat that is available in the canal under existing conditions is not extensive and generally does not provide quality substrate for spawning and nursery habitat. The few trout collected in the canal during PG&E studies were relatively small (sub-adults) and may opportunistically enter the upper and lower end of the canal from Old Cow Creek at the diversion dam or from the Kilarc forebay. A large proportion of

the brown trout collected during the PG&E studies were of wild origin and it was speculated that they either spawn in the vicinity of springs in the forebay or move up the canal. Although unidentified, the location of any natural spawning habitat for brown trout in the canal would be lost under the Proposed Action.

The recreational fishery at the Kilarc forebay has been maintained primarily through frequent stocking of rainbow trout. PG&E has proposed PM&E measures to minimize potential effects to existing aquatic resources in the Kilarc forebay including discontinuation of the stocking program and coordination with Cal Fish and Game to modify fishing regulations and promote recreational harvest of the existing trout population (PM&E Measure AQUA-6). Under the Proposed Action, a program would be implemented as part of the PM&E measures to trap and relocate any remaining trout to an appropriate location specified by Cal Fish and Game and NMFS (PM&E Measure AQUA-7). Under the Proposed Action, the habitat provided by the forebay would be lost.

Tetrick Ranch and Evergreen Shasta comment that the existing reservoirs and conveyance channels have provided aquatic habitat over the past century, and dewatering would eliminate established habitat in these areas. They state that removing the diversion would increase flow in 4.2 miles of Old Cow Creek, but would result in the loss of open water at the Kilarc forebay (approximately 4 acres) and the loss of aquatic habitat within the Kilarc main canal (approximately 3.65 miles), representing a net loss of aquatic habitat. We disagree. The habitat provided by the canal is limited, artificial, and of poor quality when compared to habitat provided by the bypassed reach. The canal is: (1) maintained to be free of woody vegetation; (2) had less riparian vegetation and shade; (3) is lacking in suitable substrate; (4) lacks natural features such as meanders, pools, riffles and cascades, and; (5) is, in some sections, shotcrete-lined, made of concrete, or is a wooden flume structure or tunnel. The benefit of returning full natural flow to the bypassed reach far outweighs the loss of the limited poor-quality habitat in the canal.

Our Analysis

The Proposed Action includes removal of project facilities and the cessation of water diversions for hydropower production. The deconstruction activities would have minor short-term adverse effects on fish habitat, minor long-term adverse effects to fish habitat and major long-term beneficial effects to fish habitat. The long-term loss of habitat in the canals is thought to be minor since the habitat provided by the canals does not provide quality habitat. Loss of aquatic habitat in the Kilarc forebay would be a long-term adverse effect due to the loss of aquatic habitat for brown trout and other native species.

Short-term adverse effects include turbidity and sedimentation due to diversion dam removal and in-stream deconstruction work, which could affect fish present during the actual deconstruction actions. PG&E has proposed to perform this work primarily during July-September to avoid sensitive periods for steelhead and Chinook salmon (PM&E Measure AQUA-3). The release of the sediment stored behind the dam could

have minor short-term adverse effects on water quality and downstream substrate associated with the release of the fine material fraction of these sediments. Another short-term adverse effect would be the temporary filling of pools immediately downstream of the dams. Given the small volume of these fine sediments, and mobilization of this fine material during high flow events, sedimentation is not expected to have a long-term adverse effect on fish or downstream spawning habitat. PG&E proposes to monitor downstream areas to ensure that accumulated sediment does not create temporary barriers to fish passage.

Short- and long-term benefits would be associated with the release of native material stored behind the dam, the bulk of which is of a size range that would enhance downstream spawning habitat. The release of gravels behind the Kilarc main canal diversion dam would be beneficial in the long-term as a source of spawning gravel for resident salmonids. These gravels would move gradually downstream, maintaining existing spawning areas and potentially creating new spawning habitat.

The removal of project features and the cessation of diversions would return the bypassed reaches to more natural conditions of flow and sediment transport and deposition, which is expected to result in significant long-term benefits for aquatic species by providing cooler water temperatures, a greater amount of wetted habitat, and increased amounts of spawning gravel. We do acknowledge that the increase in flows, wetted habitat and the decrease in temperature would be limited to the bypassed reach between the location of the Kilarc main diversion dam and the powerhouse. Flows and habitat downstream of the site of the powerhouse would remain unchanged. It is important to note that these benefits would apply to both resident and anadromous species in the Old Cow Creek.

Fish passage at Whitmore Falls

Several commenters, including Save Kilarc Committee, Davis Hydro, Tetrick Ranch, the ADU, and several members of the public, point out a lack of anecdotal evidence or confirmed sightings of anadromous fish above Whitmore Falls. Several of the commenters also note that given the timing of migration and high flows necessary to facilitate fish passage above Whitmore Falls, relatively few, if any, anadromous fish are likely to reach the project area, and that only another 2.7 miles of Old Cow Creek would be opened to anadromous fish before the next upstream impassible natural barrier (OC-11).

In the winter of 2002, the Cal Fish and Game revisited Whitmore Falls (upper and lower falls) to assess whether the falls are a barrier to the upstream passage of steelhead salmon. During the visit to the upper falls, flow was low (approximately 50 cfs) and the height of the falls was measured at 9.5 feet. During a second visit to the upper falls, the flow was 2,900 cfs, thereby reducing the height of the falls (although a specific measurement was not given). The lower falls consisted of a fall on river-left that was approximately 7 to 8 feet in height, and a chute/fall on river-right that was approximately 6 feet in height. Based on observations of the water flow at this higher level, Cal Fish

and Game concluded that passage may be possible. Cal Fish and Game cited a study by Powers and Orsborn (1985), stating that the vertical leaping capability of steelhead is 11 to 14 feet. Cal Fish and Game stated that at high flows, the plunge pool elevation would increase and the fall height would decrease, thereby decreasing the effort needed for passage. Based on this information, Cal Fish and Game concluded that steelhead may be able to pass Whitmore Falls at high flows (Cal Fish and Game 2002).

On August 24, 2010, NMFS provided a preliminary hydraulic analysis of fish passage, depending on the condition of the fish from "good" to "bright" (fresh out of salt water), where they calculated a maximum jump height for steelhead from 9 feet to over 14.5 feet. NMFS states this is based on known swimming speeds, realistic estimates of fish length, exit water velocity, and fish condition. NMFS stated that Whitmore Falls is 10-14 feet high at low flow and less high at higher flows, with numerous side chutes. Therefore, they conclude that steelhead passage is possible during a typical flow event during steelhead migration season.

In contrast, Tetrick Ranch, Evergreen Shasta and members of the public comment that anadromous fish, live or post-spawning carcasses, have never been observed above Whitmore Falls. They assert that this is persuasive evidence that steelhead do not migrate above Whitmore Falls. Based on their review of the Powers and Orsborn study, they state that Cal Fish and Game's assessment of Whitmore Falls is flawed. The vertical leaping ability of steelhead in the Powers and Orsborn is based on an assigned coefficient of fish condition, and the coefficient is based on the amount of time the fish has been in freshwater. Tetrick and Evergreen Shasta state that as anadromous fish proceeded upstream their condition deteriorates because they stop feeding and spend large amounts of energy migrating. Whitmore Falls is over 250 miles upstream from the ocean, and therefore Tetrick and Evergreen Shasta contest that once fish reach Whitmore Falls their physical condition would be significantly reduced, similarly reducing their leaping ability to a point where passage over Whitmore Falls is not possible. Tetrick and Evergreen Shasta state, citing the Powers and Orsborn study, that based on a more realistic physical condition of "good" (in the river for a short amount of time) or "poor" (in the river for a long time), the leaping ability of steelhead is only approximately 6 feet or approximately 3 feet, respectively.

We acknowledge that there remains controversy over whether anadromous fish can pass above Whitmore Falls. However, whether or not fish can pass above the falls does not significantly change the overall environmental effects of the Proposed Action. If steelhead are able to pass above Whitmore Falls, this would only open up approximately 2.7 miles of habitat between the Kilarc Powerhouse and the impassible barrier OC-11. However, if Whitmore Falls is not passable, the overall impacts of the Proposed Action would still benefit resident species with cooler water temperatures and increased habitat in the bypassed reach via higher flows.

Cow Creek Development

Removal of the South Cow Creek main canal diversion dam would re-establish more natural flows in the bypassed reach of South Cow Creek. The net increase in flows to the bypassed reach was estimated (see section 3.3.2.1, *Water Quantity*) to be between 264-334 percent during the dry season (July - October) and 23-65 percent during the high flow season (December - May). During periods of low summer flows, decommissioning the Cow Creek Development would significantly increase flows through the bypassed reach of South Cow Creek. Conversely, given the relatively small capacity of the main canal to transport high flows, the affect of the existing development on the magnitude, duration, and frequency of high flows through the bypassed reach has been minimal. Decommissioning would have no significant effect on high flow conditions in the bypassed reach or downstream of Hooten Gulch.

Under existing licensed conditions, minimum flows of 3-5 cfs are provided to the bypassed reach by the Cow Creek Development, and flows in excess of the diversion canal capacity (50 cfs) spill to the bypassed reach at the Cow Creek diversion dam or canal spillways. However, under licensed conditions, flows through the main canal often have been below the capacity of the canal (see section 3.3.2.2, *Water Quality*). Under the Proposed Action, removal of the Cow Creek diversion dam would restore more natural flows in the bypassed reach of South Cow Creek and increase the water depth, velocity and channel cross-section, especially during summer dry periods. Hydraulic channel data are not available to quantify this increase; however, it is reasonable to expect that increases in flow would enhance conditions for resident and migratory fish throughout the bypassed reach.

Removal of development structures (South Cow Creek diversion dam, Cow Creek main canal, Cow Creek forebay, penstock, tailrace) as part of the Proposed Action could temporarily adversely affect aquatic habitat for migratory (steelhead trout, rainbow trout, fall-run Chinook salmon) and resident fish species (roach, dace, sculpin, pikeminnow, emerald shiner, and green sunfish) in the South Cow Creek bypassed reach, and permanently affect habitat in the canal, forebay, and Hooten Gulch. PG&E has proposed to perform this work primarily during July-September to avoid sensitive periods for steelhead and Chinook salmon (PM&E Measure AQUA-3).

Under the existing license, steelhead and fall-run Chinook salmon utilize aquatic habitat in the vicinity of the confluence of Hooten Gulch with South Cow Creek and upstream through the bypassed reach. The existing fish ladder at the diversion dam, although not meeting current standards, is known to provide access for steelhead to upstream aquatic habitat. The additional flows through the bypassed reach and removal of the diversion dam would enhance access to this habitat. Potential barriers to migration of anadromous fish in Wagoner Canyon are expected to be generally passable at flows greater than 20-25 cfs (PG&E, 2009a). Based on PG&E's unimpaired flow analysis, removal of the diversion dam and restoration of full natural flows under the Proposed Action generally would make these barriers passable even during low flow periods.

Maximum and mean daily water temperatures upstream of the Cow Creek diversion dam, within Hooten Gulch, and in South Cow Creek downstream of Hooten Gulch often exceed California SWRCB criteria under the current license from June through September. Under the Proposed Action, the water transit time through the South Cow Creek bypassed reach at full natural flow will be faster than current flows through the main canal, Cow Creek forebay, and Hooten Gulch. Much of the bypassed reach is well shaded with steep canyon walls, particularly in Wagoner Canyon. Thus, water temperatures would generally be expected to be cooler throughout the bypassed reach with full natural flows than under the existing license. However, peak water temperatures during natural low flow summer periods are still likely to be higher than optimal for salmonids and greater than the 68°F standard for cold water streams set by the Central Valley Regional Water Quality Control Board (CVRWCB), due to elevated temperatures in the South Cow Creek Watershed unassociated with the project.

After removal of the Cow Creek main canal diversion dam, stored sediment behind the dam would be mobilized and transported downstream by natural high flows (bank full at about a 1.5-year recurrence interval; 2,614 cfs or higher) over time. Until this stored sediment is redistributed, it could continue to act as a barrier to upstream migration. This barrier would be temporary, and, how long it persists would depend on the magnitude, frequency, and duration of high flows subsequent to the dam removal, the size distribution of the stored sediment, and channel configuration. To minimize the persistence of this barrier, PG&E proposed measures to promote channel formation, support sediment redistribution, and provide passage immediately after decommissioning. The proposed PM&E measures (Measure GEOM-1) would include: (1) excavation of a temporary artificial channel through the stored sediment in conjunction with dam removal; (2) the dam footing will be retained as a channel elevation control and; (3) the depth of the downstream end of the temporary channel through the sediment will be cut to the same elevation as the footing, decreasing upstream to the head of the impounded area. This temporary channel would be designed to provide an initial guide for natural flows which would eventually mobilize, transport, and redistribute substrate material and reconfigure the channel profile and alignment through this area. PG&E has proposed to monitor this channel during development of the natural channel configuration and alignment, and take action to prevent erosion or destabilization of adjacent banks (PM&E Measure GEOM-2).

Another potential short-term effect would be the temporary filling of pools downstream of the dams. It is anticipated that pools within several hundred feet downstream of the dam would experience the most initial deposition of material dispersed from behind the dams, but would return to pre-dam morphology as larger seasonal high flows continue to mobilize and distribute this sediment farther downstream. The plunge pools directly downstream of the dam would no longer be maintained by the energy of water discharged over the dam and likely would be partially filled on a long-term basis. PG&E has also proposed to monitor downstream areas in the bypassed reach to ensure that accumulation of sediment transported downstream following removal of

the diversion dam does not create temporary barriers to fish passage (PM&E Measures AQUA-4 and AQUA-5).

The release of the sediment stored behind the dam could have short-term effects on water quality and downstream substrate associated with the release of the fine material fraction of these sediments. The amount of fine material released would be small relative to the sediment transport capacity of South Cow Creek, particularly as the fine fraction (sand or finer) accounts for less than 10 percent of the total volume of sediment stored. The release of this fine sediment would occur during moderate to high flow events and is likely to move rapidly through the bypassed reach during such events. The additional fine sediment that would be released would be small compared to the amount of suspended sediment already carried by the high flows from upstream sources. Given the small volume of these fine materials and short duration of these events, transport of this fine material would not be expected to have an adverse effect on fish or downstream spawning habitat. The investigation of sediment chemistry concluded that the sediments could be left in the channel to be naturally transported downstream after the Cow Creek main canal diversion dam is removed without causing the water column to exceed water quality standard (Water Quality, Affected Environment 3.3.2.2.1). Therefore, the release of these sediments would not degrade water quality or adversely affect fish.

Short- and long-term benefits would be associated with the release of native material stored behind the dam, given that the bulk of this material is likely to enhance substrate in downstream spawning areas. The release of gravels accumulated behind the Cow Creek main canal diversion dam would be beneficial as a source of spawning gravel for resident salmonids. This material would move gradually downstream, maintaining existing spawning areas and potentially creating new spawning habitat.

The Cow Creek tailrace on Hooten Gulch would be filled during decommissioning. This activity is not anticipated to require in-water work with heavy equipment, but could release sediments into the stream. The potential effects of filling the Cow Creek tailrace include the burial of fish by fill materials and sedimentation effects associated with placement of fill material. Termination of powerhouse flows would occur during spring when natural flow is present upstream of the powerhouse (PM&E Measure AQUA-9). Gunite lined portions of Hooten Gulch would be removed during the summer when the gulch is dry to eliminate turbidity and contaminant impacts, and natural substrate conditions would be restored (PM&E Measure AQUA-10).

Dewatering the South Cow Creek main canal and forebay could strand fish within these facilities. Sections of the canal would be deconstructed, filled in, or breached and abandoned in place and would no longer provide aquatic habitat. Aquatic habitat that is available in the canal under the existing license is not extensive and does not provide quality substrate for spawning and nursery habitat. The few trout collected in the canal during PG&E studies were relatively small (sub-adults) and may opportunistically enter the canal from the Cow Creek forebay. The existing fish screen at the diversion dam, although not meeting current standards for anadromous species, is effective to some

extent in preventing access for fish to the canal. Fish remaining in the forebay and canal would be trapped and relocated (PM&E Measure AQUA -7) and the fish screen would be retained until flow to the canal is terminated and fish rescue activities are completed (PM&E Measure AQUA-8).

Similarly, the effects of decommissioning on Hooten Gulch would relate to cessation of flows from the Cow Creek powerhouse, which currently supports perennial flows in Hooten Gulch downstream of the powerhouse. In the short-term, cessation of generation flows could result in stranding of fish in isolated pools. The adverse effect of these actions on stranded fish would be mortality through predation, dehydration, or poor water quality conditions that develop as these pools dry up. The potential effects would be minimized by implementation of the proposed PM&E measures (AQUA-7) to monitor, trap, remove, and relocate stranded fish.

Mill Creek has not been sampled, but rainbow trout, sculpin, dace, and roach are fish species likely to be present. The effects of deconstructing the Mill Creek diversion dam and associated canal, are expected to be similar to those described for the South Cow Creek main canal diversion dam, although on a much smaller scale, and no heavy equipment would need to operate in the stream. If flows are present in the canal when decommissioning takes place, the potential effects would be minimized by implementation of the proposed PM&E measures including discontinuation of the diversion flows and trapping, recovery, and relocation of stranded fish (PM&E Measures AQUA-1, AQUA-2, and AQUA-7).

Over the past 100 years, generation flows from the Cow Creek powerhouse have artificially supported perennial aquatic habitat and a diverse aquatic community including the seasonal occurrence of adult steelhead trout. Under the Proposed Action, flows in Hooten Gulch below the powerhouse would revert to the natural ephemeral conditions similar to those in Hooten Gulch upstream of the powerhouse; these conditions would not support the aquatic resources existing under the current license conditions, and any habitat associated with generation flows would be lost.

Tetrick Ranch and Evergreen Shasta comment that the existing reservoirs and conveyance channels have provided aquatic habitat over the past century, and dewatering would eliminate established habitat in these areas. They state that removing the diversion would increase flow in 3.7 miles of South Cow Creek, but would result in the loss of open water at the Cow Creek forebay, and the loss of aquatic habitat within the Cow Creek main canal, Hooten Gulch and Abbott ditch, representing a net loss of aquatic habitat. We disagree. The habitat provided by the canal is limited, artificial, and of poor quality when compared to habitat provided by the bypassed reach. The canal is: (1) maintained to be free of woody vegetation; (2) has less riparian vegetation and shade; (3) is lacking in suitable substrate; (4) lacks natural features such as meanders, pools, riffles and cascades, and; (5) is, in some sections, shotcrete-lined, or is a metal flume structure or tunnel. The benefit of returning full natural flow to the bypassed reach far outweighs the loss of the limited poor-quality habitat in the canal.

Our Analysis

The Proposed Action includes removal of project facilities and the cessation of water diversions for hydropower production. This would return the bypassed reach to natural conditions, and thereby significantly increase flows and aquatic habitat for resident and anadromous fish. The additional flows would also make the potential barriers to anadromous migration in Wagoner Canyon passable even during low flows. The deconstruction activities would have minor short-term adverse effects on fish habitat and could affect fish present during the deconstruction actions. PG&E has proposed to perform this work primarily during July-September to avoid sensitive periods for steelhead and Chinook salmon (PM&E Measure AQUA-3).

The removal of project features and the cessation of diversions would return the bypassed reaches to more natural conditions of flow and sediment transport and deposition, which is expected to result in major long-term benefits for aquatic species, both resident and anadromous. Water temperatures would generally be expected to be cooler throughout the bypassed reach, which is also expected to result in major long-term benefits for aquatic species.

The release of the sediment stored behind the dam could have short-term adverse effects on water quality and downstream substrate associated with the release of the fine material fraction of these sediments. Another short-term adverse effect would be the temporary filling of pools immediately downstream of the dams. Given the small volume of these fine sediments, and mobilization of this fine material during high flow events, sedimentation is expected to be a minor adverse effect on fish or downstream spawning habitat. PG&E proposes to monitor downstream areas to ensure that accumulated sediment does not create temporary barriers to fish passage.

Short- and long-term benefits would be associated with the release of native material stored behind the dam. The gravels accumulated behind the South Cow Creek diversion dam would be beneficial over the long-term as a source of fish spawning gravel for resident salmonids. These gravels would move gradually downstream, maintaining existing spawning areas and potentially creating new spawning habitat.

Flows in Hooten Gulch below the powerhouse would revert to the natural ephemeral conditions similar to those in Hooten Gulch upstream of the powerhouse, resulting in a long-term minor adverse effect. The gulch would not support the aquatic resources existing under current license conditions, and any habitat associated with generation flows would be lost, however, higher quality habitat would be maintain in the bypassed reach.

3.3.3.3 Environmental Effects of Action Alternative 1

Kilarc Development

Under AA1, the diversion of flow from Old Cow Creek would continue at the Kilarc diversion dam in order to maintain flows and aquatic habitat at the Kilarc forebay, but at a reduced amount compared to the existing license. This alternative proposes to divide unimpaired flows at the diversion dam. Ultimately the proportion of flow delivered to the canal and the bypassed reach would need to be determined in consultation with the resource agencies and would likely require a period of monitoring and adaptive management to determine an optimum split to support resources in both areas. Studies of aquatic habitat and water quality conditions in the bypassed reach and Kilarc forebay would be needed to provide a scientific basis for determining the optimum split in flow at the diversion dam under various seasonal flow conditions.

Action Alternative 1 would increase flows in the bypassed reach above the current license requirement of 2-4 cfs. This would enhance habitat in the bypassed reach particularly during periods when flows in Old Cow Creek are less than the hydraulic capacity of the canal (about 50 cfs). It is clear that the resource agencies would, at a minimum, require a significant (although unspecified) increase in minimum flows through the bypassed reach to support restoration of aquatic habitat if diversions at the Kilarc main canal diversion dam were to continue. This increase in flows would increase inundation, water depth, and velocity in the bypassed channel, expanding available habitat. Also, a natural flow regime would be permanently re-established in North and South Canyon Creeks with removal of the diversion dams and canals enhancing habitat for resident fish.

These increased flows would not improve the opportunity for upstream fish passage at the natural barrier (unnamed falls OC-11) in the bypassed reach during periods of low to moderate flows; however, neither would full natural flows during these periods. If passage is possible under high flow conditions at any of the natural barriers downstream of the Kilarc diversion dam, then passage would be possible under the same flow conditions with AA1, because high flows the bypassed reach are unaffected by the diversion structures.

Higher flows under AA1 would decrease the transit time through the Old Cow Creek bypassed reach and sustain cooler water temperatures in the channel between the Kilarc diversion dam and Kilarc tailrace. Maximum daily and daily mean water temperatures above the Kilarc diversion dam and below the Kilarc tailrace are consistent with California SWRCB criteria under the existing license, and maximum temperatures exceed the criteria only occasionally during July. Increased minimum flows in the Old Cow Creek bypassed reach would provide cooler water temperatures, especially during the summer low flow period.

Sediment mobilization and transport in Old Cow Creek are not likely to change under AA1 because the frequency and magnitude of bank full or higher flows would not

be affected. Sediment accumulated behind the diversion dam would remain in place and would not contribute to fish spawning substrate downstream. The volume of sediment held behind the North and South Canyon diversion dams is relatively small, but would be distributed downstream by periodic, geomorphologic high flows associated with channel maintenance.

Action Alternative 1 would continue to support existing aquatic and riparian habitat along the Kilarc diversion canal. This alternative also would retain the Kilarc forebay and the associated recreational facilities and fishery.

Our Analysis

Overall, AA1 would improve flow conditions in the bypassed reach of Old Cow Creek compared to the current license. The increase in flows would benefit habitat in the long-term for aquatic resources relative to the current license conditions particularly during periods of low flow. Flows to the diversion canal would continue to sustain uses and resources of the Kilarc forebay, but would likely be lower during dry periods than under the current license. In the short-term, flows and associated habitat in the bypassed reach would be variable during an evaluation period to determine an optimum division of flow between the bypassed reach and the main diversion canal supporting the Kilarc forebay.

Cooler water temperatures in the bypassed reach would have a long-term beneficial effect on fish habitat. Sediment mobilization and transport in Old Cow Creek are not likely to change under AA1, and sediment accumulated behind the diversion dam would remain in place and would not contribute to spawning substrate downstream.

With the available information it is uncertain whether the quantity of water in Old Cow Creek can be adequately divided to balance the habitat requirements of resident and migratory fish in the Old Cow Creek bypassed reach while sustaining the recreational fishery in the Kilarc forebay. The primary issues that would need to be addressed by a prospective operator in consultation with the resource agencies during this evaluation include: (1) determination of an appropriate flow split to ensure adequate water temperatures to support cold water species in both the Kilarc forebay and the Old Cow Creek bypassed reach; and (2) possibly, the determination of flows in the bypassed reach that would be necessary to support upstream migration of anadromous species during the months of their respective spawning runs. This alternative would require installation and maintenance of new stream gages that comply with USGS standards to provide more accurate flow and temperature monitoring in the diversion canal and bypassed reach of Old Cow Creek. Since the resource agencies believe steelhead can pass above Whitmore Falls, this alternative may also require the design and installation of a fish ladder and fish screen at the diversion dam and canal, as well as a tailrace barrier at the Kilarc powerhouse. Also, under AA1, we recommend the installation of a fish screen at the entrance of the Kilarc main diversion to preclude fish in Old Cow Creek from entering the canal and moving downstream to the Kilarc forebay.

Action Alternative 1 does not include power generation. In the absence of economic support from power generation, the potential new owner of the remaining facilities would need to demonstrate the financial capacity for design and installation of the fish ladder, screens, and stream gages, as well as long-term operation and maintenance of these and all remaining project structures (see section 3.3.10 *Socioeconomics*).

Cow Creek Development

Our Analysis

Under AA1 the Cow Creek Development would be decommissioned as described in the Proposed Action. The environmental effects on aquatic resources at the Cow Creek Development and proposed PM&E measures under AA1 would be the same as described for the Proposed Action (see section 3.3.3.2, *Environmental Effects of Proposed Action*).

3.3.3.4 Environmental Effects of Action Alternative 2

Kilarc Development

Under AA2, the Kilarc Development would be decommissioned as described under the Proposed Action. The environmental effects on aquatic resources at the Kilarc Development and proposed PM&E measures under AA2 would be the same as described for the Proposed Action (see section 3.3.3.2, *Environmental Effects of Proposed Action*).

Cow Creek Development

Under AA2, flows in the Cow Creek main canal would be maintained to support the non-consumptive water rights of the conduit exemption, Tetrick Hydroelectric Project and the consumptive water rights of ADU, but at a reduced amount compared to the existing license. This alternative proposes a split of the unimpaired flows at the diversion dam to support aquatic resources in the South Cow Creek bypassed reach and the water rights of users that currently withdraw water from Hooton Gulch downstream of the Cow Creek powerhouse tailrace.

Action Alternative 2 would increase flows in the bypassed reach compared to flows under the existing license (2-4 cfs). This action likely would enhance aquatic habitat in the bypassed reach particularly during periods when natural flows at the South Cow Creek diversion dam are less than the hydraulic capacity of the canal. It is clear that the resource agencies would, at a minimum, require a significant (although unspecified) increase in minimum flows through the bypassed reach to support restoration and enhancement of anadromous salmonids if diversions at the South Cow Creek main canal diversion dam were to continue. This increase in flow would increase inundation, water depth, and velocity in the bypassed channel expanding available habitat for resident and migratory species. The largest differences and benefits are likely to be generated during periods of low flow depending on the relative split (specifics would have to be determined) in flow between the bypassed reach and the canal.

The increase in flows in the bypassed reach under AA2 would increase the opportunity for upstream fish passage through Wagoner Canyon during periods of low to moderate flows. Several potential barriers to migration identified in Wagoner Canyon are considered passable with minimum flows of 20-25 cfs. Under moderate to high flow conditions, if passage is possible at any natural barriers downstream of the South Cow Creek diversion dam under the Proposed Action, then passage also would be possible under AA2. A natural flow regime would be re-established in Mill Creek with removal of the diversion and canal.

Higher flows under AA2 would decrease the transit time through the South Cow Creek bypassed reach and promote cooler water temperatures in the channel between the South Cow Creek diversion dam and Hooton Gulch compared to the existing license conditions, although water temperatures would likely continue to exceed criteria due to natural conditions in the watershed. Daily maximum and average water temperatures above the Cow Creek diversion dam, within Hooten Gulch, and in South Cow Creek below Hooten Gulch often exceed California SWRCB criteria under the existing license during June through September. The increased minimum flows in the South Cow Creek bypassed reach proposed for AA2 would improve water temperatures in the bypassed reach, but it is not likely that maximum and average water temperatures would be consistently below 68°F.

Sediment mobilization and transport are not likely to change under AA2 because the frequency and magnitude of bank full or higher flows would not be affected. Sediment accumulated behind the South Cow Creek diversion dam would remain in place and would not contribute additional material to spawning habitat substrate downstream.

The capacity of the South Cow Creek main canal is about 50 cfs with a requirement for minimum instream flows to the South Cow Creek bypassed reach of 2-4 cfs under the current license requirement. Flows through the canal in recent years have more typically been between 30 and 40 cfs except during periods of high natural flow. Thus, flows in Hooten Gulch between the Cow Creek powerhouse tailrace and the Abbott Ditch diversion dam are typically 30-50 cfs under existing license conditions. Flows in Hooten Gulch below the Abbott Ditch diversion to South Cow Creek are typically between 17 and 37 cfs with about 13 cfs diverted to Abbott Ditch under existing conditions. Action Alternative 2 would generally provide flows in Hooten Gulch between the Cow Creek tailrace and the Abbott Ditch diversion adequate to meet the water rights of ADU. These continued flows to Hooten Gulch would support aquatic habitat year-round, however, the flows would be lower than under the existing license. It is unknown what the effect of the reduction in flows to Hooten Gulch would be to aquatic habitat in the reach between the powerhouse tailrace and South Cow Creek. The short reach of Hooten Gulch between the Abbott Ditch diversion and South Cow Creek would receive considerably lower flows than under the existing license.

Steelhead reportedly use Hooten Gulch as spawning habitat where perennial flows are maintained below the powerhouse tailrace. Action Alternative 2 would continue to

provide perennial flows to this reach that are less than under the existing license. Under AA2, it is uncertain that adult steelhead could negotiate the low flows in Hooten Gulch below the Abbott Ditch diversion dam without modification of the channel configuration. An unknown percentage of young steelhead hatched in Hooten Gulch would continue to be susceptible to entrainment into the Abbott Ditch diversion.

Our Analysis

Overall, AA2 could slightly increase flows in the bypassed reach compared to flows under the existing license. This would enhance aquatic habitat in the bypassed reach, thus providing a long-term benefit to aquatic species. Flows to the diversion canal would continue to sustain uses and resources of Hooten Gulch below the Cow Creek powerhouse, but likely would be lower during dry periods than under the current license. In the short-term, flows and associated habitat in the bypassed reach would be variable during an evaluation period to determine the diversion flow necessary to support the water right of ADU.

With the available information it is uncertain whether the quantity of water in South Cow Creek can be adequately divided to balance the habitat requirements for resident and migratory fish in the South Cow Creek bypassed reach and the Hooten Gulch users. This alternative would require installation and maintenance of new stream gages that comply with USGS standards to provide more accurate flow and temperature monitoring in the diversion canal and bypassed reach of South Cow Creek. It also would be necessary to design and install a new fish ladder and screen at the South Cow Creek diversion dam. In the absence of economic support from power generation, under AA2 the potential owner of the remaining Cow Creek Development facilities would need to demonstrate the financial capacity to design and install the fish ladder, screen, and stream gages, and for long-term operation and maintenance of these structures.

3.3.3.5 Environmental Effects of No Action

Kilarc Development

The No-Action Alternative provides a baseline for evaluation of the Proposed Action and the two alternative actions. For the Kilarc Development, the No-Action alternative would result in continued operation under existing annual license conditions. The existing conditions as described in section 3.3.3.1, *Affected Environment*, would not change.

Our Analysis

The quantity of flow in the bypassed reach would remain unchanged and no additional aquatic habitat or benefits to habitat would be provided. The ranges and seasonal trends of water temperatures in the bypassed reaches would be unchanged compared to the current license. Except for a few days during July, maximum daily water temperatures in Old Cow Creek would continue to be in compliance with the California Regional Water Quality Control Board (CRWQCB) cold water criteria of 68°F for coldwater fisheries and within the optimum range for spawning and growth of

anadromous and resident salmonids. Mean daily water temperatures would be several degrees below the 68°F criteria.

Cal Fish and Game and NMFS management objectives are for restoration of anadromous salmonids (steelhead and fall-run Chinook) in the Cow Creek watershed. Whitmore Falls below the Kilarc tailrace is considered by the resource agencies to be passable for anadromous salmonids (steelhead in particular) under winter high flow conditions in most years. Opportunities for Chinook salmon are more limited given the timing of their spawning run relative to the typical winter period of high flows. The frequency and magnitude of high flows in Old Cow Creek are not significantly affected by the operation of the Kilarc Development; thus, under the No-Action alternative, upstream migration by these species would not change compared to the existing license. Sediment and spawning substrate for resident and migratory salmonids would not change compared to the existing license.

Cow Creek Development

The No-Action Alternative provides a baseline for evaluation of the Proposed Action and the two alternative actions. For the Cow Creek Development, the No-Action Alternative would result in continued operation of the two developments under existing annual license conditions. The existing conditions as described in section 3.3.3.1, *Affected Environment*, would not change.

Our Analysis

Maximum daily water temperatures in South Cow Creek would continue to frequently exceed CRWQCB criteria for cold water streams and the optimum temperature range for anadromous and resident salmonids between May and September. Daily mean water temperatures would continue to exceed 68°F during July.

Several potential barriers to fish passage in the Wagoner Canyon reach of the South Cow Creek bypassed reach exist at low flow conditions under the existing license. The minimum existing instream flows of 2-4 cfs to the bypassed reaches would continue during periods of low flow under the No-Action Alternative; thus, these barriers, which require a minimum flow of 20-25 cfs for fish passage, would continue to be impassible during low flow periods. Sediment and spawning substrate for resident and migratory salmonids would not change compared to the existing license.

Under the Proposed Action, steelhead that are falsely attracted into the South Cow Creek powerhouse tailrace, including Hooten Gulch may be at risk for delay, injury or mortality. They also are at risk of being stranded in Hooten Gulch if the South Cow powerhouse flows are interrupted.

3.3.4 Botanical Resources

3.3.4.1 Affected Environment

Existing botanical resources in the project area are based primarily on vegetation mapping using available aerial photographs and field checks. Surveys were also conducted to describe and delineate: wetlands in general; wetlands associated with Hooten Gulch below the tailrace from the Cow Creek powerhouse; riparian vegetation; and the presence of elderberry shrubs, host plants for the valley longhorn elderberry beetle (VLEB), a special status beetle (see section 3.3.6, *Rare, Threatened and Endangered Species*). A literature review was conducted to determine special status plant species that could be present in the project boundaries. Field surveys were conducted to verify the presence of special status plant species. Unless otherwise noted, the information in this section originates in the Kilarc-Cow Creek Project botanical, and terrestrial and aquatic wildlife resources report (ENTRIX, Inc., 2007) contained within the LSA (PG&E, 2009a).

As described in previous sections (see section 3.3.1, *Geologic and Soil Resources*), the watershed in which the project area is located varies in topography, elevation, and soil, all of which contribute to diverse botanical resources. Plant communities identified and mapped within the project area include:

- Sierran mixed coniferous forest
- Ponderosa pine plantation
- Interior live oak woodland
- Blue oak-foothill pine woodland
- White alder riparian forest
- Northern mixed chaparral
- Annual grassland
- Wetlands (freshwater marsh and seeps)
- Developed/disturbed

In general, higher elevations support coniferous forests; middle elevations support blue oak-foothill pine woodland and interior live oak forests; and lower elevations support blue oak-foothill pine woodlands and non-native grassland.

Kilarc Development

Sierran mixed conifer forest is dominated by a mix of Ponderosa pine, incense cedar, Douglas fir, and white fir found primarily from 3,000 to 6,000 ft in elevation. Sierran mixed conifer forest is also the most common vegetation community within the Kilarc Development. Black oak also may be associated with Sierran mixed conifer forest. Once primarily associated with moist sites with well-drained soil, Sierran mixed

conifer forest has replaced much of the area once dominated by Ponderosa pine forest as a result of fire suppression. Ponderosa pine forest within the Kilarc Development now occur as pine plantations planted after forested areas were burned in 1988. Part of the Ponderosa pine plantation and surrounding area were again burned in 2002.

An area of blue oak-foothill pine woodland is located in the lower reaches of the development near the Kilarc powerhouse. Pasture, annual grassland-chaparral-forest, and non-native annual grassland vegetation communities are also located within the Kilarc Development but in limited areas. Non-native annual grasslands are characterized as open, tree-less areas in the vegetation study area and include all grazing lands. Species of introduced annual grasses such as wild oats, ripgut brome, barley, and fescue intermingle with native species of perennial forbs that commonly include California poppy, butter n'eggs, and Sierra foothill silverpuffs, which comprise the most common grassland species. Exotic species such as yellow starthistle, medusahead grass, Klamath weed, dalmation toadflax, and bull thistle are characteristic invasive species found within the grassland vegetation community.

Developed land in the vicinity of the Kilarc Development includes the area surrounding the Kilarc powerhouse and residence, side areas on steep slopes, and areas disturbed by human activities, particularly logging. Any vegetation present consists of species that pioneer the area from surrounding vegetation communities or weedy species typical of disturbed areas. Disturbed areas resulting from human activities that were large enough to map were found along Old Cow Creek and were primarily related to logging activities.

Cow Creek Development

Vegetation communities within the Cow Creek Development are more typical of lower elevations. Interior live oak woodland is the most extensive vegetation cover type in the Cow Creek Development and is associated with California bay, blue oak, buckeye, and poison oak. Blue oak-foothill woodlands occur within the Cow Creek Development on rocky or exposed shallow soils on foothill slopes from the valley floor to more than 3,500 ft in elevation. Species found as co-dominants with blue oak and foothill pine include: whiteleaf manzanita, interior live oak, and buckbrush. The understory may contain small specimens of interior live oak, and shrubs of California buckeye, whiteleaf manzanita, poison oak, and California redbud. Moist areas of blue oak-foothill pine woodland may have an understory that contains black oak and poison oak, while drier areas of blue oak foothill pine woodland may have an understory of non-native grasses and chaparral species.

Non-native annual grasslands characterized as open, tree-less areas are found in the vicinity of the Cow Creek powerhouse and along access roads. Species of introduced annual grasses intermingle with native species of perennial forbs to include California poppy, butter n'eggs, and Sierra foothill silverpuffs, which comprise the most common grassland species. Exotic/invasive species in the Cow Creek Development are the same as those mentioned above for Kilarc. Northern mixed chaparral is found in a small area

along the northern central boundary of the Cow Creek Development. Northern mixed chaparral is dominated by manzanitas and ceanothus shrubs that can form an impenetrable thicket.

Wetlands

Within the project area, wetland vegetation communities include freshwater marsh, seeps and swales that occur adjacent to Old Cow and South Cow Creeks. Freshwater marsh occurs along the edges of ponds and creeks at lower elevations within the project area. The extent of fringe wetlands varies with water level and periodic inundation/dry seasons and as a result fringe wetlands are not quantified in this discussion. Seeps or springs occur in wet areas within non-native grasslands or meadows and are often associated with geological fractures, faults, or materials.

Kilarc Development

Kilarc Development wetland delineations were limited to lands within the project boundary for the development. Freshwater marsh occurs along edges of ponds and creeks and along edges of the Kilarc forebay, and includes emergent vegetation species such as: broadleaf cattail, tules, rushes, and sedges. Open water areas include the 4.5 acre Kilarc forebay, the open water of Old Cow Creek and the Kilarc main canal. Three small seeps were mapped within the Kilarc Development: one small seep (0.002 acre) adjacent to the Kilarc main canal, another small seep (0.01 acres) adjacent to the Kilarc forebay, and a third seep/spring (0.04 acre) at the Kilarc powerhouse. The seep/spring at the powerhouse meets all the criteria for a jurisdictional wetland (hydrology, soils, and vegetation) under the federal CWA.

Cow Creek Development

The Cow Creek Development wetland delineation study included lands within the project boundary and lands outside the project boundary that may be encroached upon during the Proposed Action. Seeps observed during the vegetation surveys were mostly too small to map. Two small seeps (totaling 0.006 acre) were mapped adjacent to an access road at the Cow Creek Development. One seep was dominated by rushes. Other seeps exist and were dominated by perennial herbaceous grasses that are associated with moist or wet soils. Open water areas include the 1-acre Cow Creek forebay and the open water of South Cow Creek, Hooten Gulch, and the South Cow Creek Main Canal.

A single vernal swale (0.005 acre) was identified, located on a terrace along an access road to the Cow Creek Development. This vernal swale was connected to an intermittent stream that drains the terrace. Wetland species observed in the swale include: slender popcorn flower, woolly marbles, water star-wort, bicolor lupine, and Mediterranean barley.

Freshwater marsh occurs along edges of ponds and creeks at lower elevations and along edges of the Cow Creek forebay. Species of emergent vegetation in the freshwater marsh fringing the open water areas within the Cow Creek Development include similar species to those found in the Kilarc Development: cattails, tules, rushes and sedges.

Riparian Habitat

Vegetation studies were conducted in the Kilarc and Cow Creek Developments in addition to the bypassed and Hooten Gulch reaches to determine the type, extent, and condition of riparian vegetation. All of the riparian survey areas were located in steep narrow canyons. As a result of the existing topography, bedrock channels, and fast-flowing water, riparian vegetation communities tended to be narrow in extent in the upper limits of the project area, with the exception of Hooten Gulch and portions of Old Cow Creek.

Kilarc Development

Riparian vegetation in the Kilarc Development includes the bypassed reaches of Old Cow, North Canyon, and South Canyon creeks. Riparian vegetation along the Old Cow Creek bypassed consists of a narrow strip ranging from 15 to 100 ft wide (average total of both banks including mid-channel islands or bars when present). Dominant riparian species include: white alder, big leaf maple, and mountain dogwood in the canopy; Fremont cottonwood is present as individual trees or small pockets in several locations along the creek. Understory riparian species include: shrub specimens of canopy trees, willows, vine maple, Himalayan blackberry, and creek dogwood. The herbaceous layer was considered fairly sparse in the riparian strips along both banks and commonly includes: Indian rhubarb, brickellbush, arrow butterweed, sedges, and grasses. The exotic noxious species, Klamath weed, was also found in the herbaceous layer. Where conditions allowed, riparian vegetation was found on mid-channel islands and bars. In some reaches, upland plant species such as interior live oak, Ponderosa pine, incense cedar, white fir, Douglas fir, and Pacific yew intermingled with riparian species adjacent to the stream.

Riparian vegetation along North Canyon Creek was similar to that identified along Old Cow Creek. The riparian area along North Canyon Creek ranged from 5 to 10 ft in width and meets all the criteria (hydrology, soils, vegetation) for jurisdictional wetlands under the CWA.

Cow Creek Development

Areas of riparian vegetation within the Cow Creek Development include bypassed reaches of South Cow Creek, Mill Creek, and Hooten Gulch, which receives augmentation flow from the Cow Creek powerhouse.

The riparian area along South Cow Creek is comprised of white alder, bigleaf maple, Oregon ash, and California bay. Fremont cottonwoods are found as individual trees or in small clusters in several locations along South Cow Creek. Dominant understory riparian species include willows, Himalayan blackberry, poison oak, Indian rhubarb, California wild grape, sedges, and grasses. Upland species including Ponderosa pine, canyon live oak, interior live oak and black oak were occasionally found within the riparian zone adjacent to South Cow Creek. The riparian area along South Cow Creek ranged from 10 to 60 ft wide (average total of both banks including mid-channel bars

when present). The herbaceous layer was comprised of Indian rhubarb and sedges growing sparsely between boulders or on the edges of banks and bars within the channel. A few western sycamores were observed in the vicinity of the Cow Creek powerhouse. The riparian area along South Cow Creek meets all criteria (hydrology, soils, and vegetation) for a jurisdictional wetland under the federal CWA.

The riparian area associated with the Mill Creek bypassed reach is dominated by white alder, California bay and Oregon ash as co-dominant riparian species. Willows, Himalayan blackberry, California wild grape, Indian rhubarb, sedges, and grasses form a dense riparian understory. The riparian area along the Mill Creek bypassed reach varies from 20 to 30 ft wide.

The Hooten Gulch riparian area generally occurs as a narrow strip between 15 and 35 ft in width and is dominated almost entirely by canopy and understory species with only a very sparse herbaceous layer. Dominant riparian tree species found within Hooten Gulch include: white alder, Fremont cottonwood, valley oak, and California black walnut. The understory contained similar species to other riparian areas within the Cow Creek Development and a few scattered California buckeyes.

Invasive/Noxious Plants

Kilarc and Cow Creek Developments

During the botanical surveys, 45 species of exotic plants, including 12 species of invasive/noxious plants, were identified within the project area encompassing both the Kilarc and Cow Creek Developments. The 12 species of invasive/noxious weeds identified are: ripgut brome, soft chess, yellow star thistle, bullthistle, dogtail, red-stem filaree, Klamath weed, Himalayan blackberry, cut-leaved blackberry, Medusa-head, moth mullein, and hairy vetch.

Special Status Plant Species

Based on a literature review, a list of 29 special status plant species with the potential to occur in the Kilarc and Cow Creek Developments was developed. Botanical surveys were conducted throughout the project area where accessible. Surveys were initiated in May 2003 and included the Cow Creek Development and the lower elevations of the Kilarc Development (forebay, penstock, powerhouse, diversion, and portions of the canal areas). Late spring snows negated the opportunity to complete surveys at the higher elevations in the Kilarc Development during May. Botanical surveys were also conducted in the project area in June and August 2003 for summer and late summer bloom periods. Botanical surveys were conducted again in 2008. None of the species identified during the literature review as potentially occurring within the project area were observed during the botanical surveys; however, two additional special status species, mountain lady's slipper and big-scale balsam-root, were observed during the 2003 and 2008 surveys.

Plant surveys to determine the presence and extent of elderberry shrubs were included with the surveys for the 29 special status plants to determine the potential for

habitat to support the valley elderberry longhorn beetle (see section 3.3.6, *Rare, Threatened and Endangered Species*). Two elderberry shrubs were located in the vicinity of the South Cow Creek canal and trail.

Kilarc Development

Special status plant survey areas within the Kilarc Development included the: Kilarc forebay, penstock, powerhouse, main canal diversion dam, and parts of the Kilarc main canal.

Mountain Lady's Slipper—Mountain lady's slipper (Cypripedium montanum) is a native perennial herbaceous species that is defined by the California Native Plant Society (CNPS) as a List 4²⁷ species. Though widely distributed, most occurrences of this species are limited to small numbers of stems. It is found in broadleaf and coniferous woodlands from 600 to 7,300 ft in elevation. Most occurrences of this species are limited to small numbers of stems. Two stems of Mountain lady's slipper were observed at the base of an above-ground reach of the Kilarc main canal in 2003, at the top of a steep, bare slope failure. The surrounding vegetation community was Sierran mixed coniferous forest (CNPS, 2009b).

Butte County Fritillary—A commonly occurring fritillary, the scarlet fritillary (Fritillaria recurva), was observed along the Kilarc penstock, and at several locations along the South Cow Creek main channel and the slopes above South Fork Cow Creek in 2003 and 2008. Due to similarity of appearance, it was thought that some of the plants could be Butte County fritillary (Fritillaria eastwoodiae), a CNPS List 3²⁸ species (species requiring more data to determine rarity). The Butte County fritillary is a perennial herbaceous species found in chaparral, mountain side woodlands, and montane coniferous forest between 130 and 4,925 ft in elevation. The species uses habitats containing a variety of soils, including serpentine, clay, and sandy loam, and prefers dry slopes, but can be found in wet areas. Surveys were inconclusive as to the presence of Butte County fritillary because many plants during the surveys were not identifiable to species due to the existing plant conditions (undeveloped or lost flowers; lost fruit) or inaccessibility.

Cow Creek Development

Special status plant survey areas within the Cow Creek Development included: project access roads, Mill Creek diversion dam, South Cow Creek diversion dam, Mill Creek-South Cow Creek canal, South Cow Creek main canal, Cow Creek penstock, and Cow Creek powerhouse.

Big-Scale Balsam-Root—A population of big-scale balsam-root (Balsamorhiza macrolepis var. macrolepis) was found at a proposed temporary access road site for the

²⁷ CNPS List 4 plants are species that are limited in distribution and may become rarer.

²⁸ CNPS List 3 plants are species requiring more data to determine rarity.

Cow Creek Development. The area is surrounded by blue oak-foothill pine woodland. Big-scale balsam-root is a native, endemic, perennial herbaceous species that grows in mountainside woodlands and valley and foothill grasslands from 115 to 3,280 ft in elevation (CNPS, 2009a). This species is included on the CNPS List 1B²⁹ for species that are RTE in California and elsewhere.

3.3.4.2 Environmental Effects of Proposed Action

Botanical Resources

In general, upland vegetation would be affected by the temporary loss of vegetation as a result of the Proposed Action at the Kilarc and Cow Creek forebays, canals, and diversions. Disturbance to vegetation would be temporary and vegetation would re-establish in time after completion of the Proposed Action. Additional temporary loss of upland habitat would occur during removal of intake structures, spillways, flumes, tunnels, and siphons, although disturbance at tunnels and siphons is expected to be minimal because most of the activity would be in small areas at the ends of the structures. The penstocks of both developments would be left in place, under the Proposed Action, and closing the ends of the penstock would not result in measurable effects on vegetation. Additional adverse effects on vegetation would occur as a result of the construction of temporary access roads or the improvement of existing roads to facilitate project removal.

Seepage from existing facilities such as canals and flumes within the Kilarc and Cow Creek Developments create moist conditions that currently support wetlands, therefore, effects on vegetation associated with wetlands, swales, and seeps could be adversely affected by the Proposed Action. Where seeps and small wetland areas exist as a result of the presence of water due to operation of the two developments, these wetlands/seeps may be permanently lost when dewatering occurs. In addition, disturbance during facility removal may cause temporary vegetation loss within wetlands, seeps, or riparian areas adjacent to and within the footprint of proposed construction activities.

Kilarc Development

About 11.5 acres of vegetation (including 4.5 acres of the Kilarc forebay and the unvegetated canals) would be disturbed within the Kilarc Development under the Proposed Action. Removal of the Kilarc main canal diversion dam, including mechanisms and concrete, could disturb Sierran mixed conifer forest as a result of proposed activity and any required access improvements into the diversion components. The removal of the Kilarc forebay would include dismantling and removing intake and control equipment, filling the forebay, and demolishing and filling the overflow spillway. Picnic tables and bathrooms at the Kilarc forebay would be removed and ground cover

²⁹ CNPS List 1 plants are species that are rare, threatened, or endangered in California and elsewhere

would fill in. Upland vegetation surrounding the Kilarc forebay consists of Ponderosa pine plantation and would not be significantly affected by activity associated with the removal of the Kilarc forebay; however, limited areas of Ponderosa pine plantation would be affected by road construction to improve access to the forebay for deconstruction work. Short-term, minor, adverse impacts would occur to existing upland vegetation communities as a result of the Proposed Action. Over time, upland vegetation would be expected to re-establish from the existing seed bank and pioneering of surrounding vegetation species. Filling of the forebay would result in the creation of about 4.5 acres of new vegetation. Initially, the licensee would back-fill the forebay with excavated bank material and seed to stabilize the area and prevent erosion. Pioneering species would establish from the seed bank contained within the bank material and from natural pioneering of surrounding plant species.

The Kilarc penstocks would be left in place, but plugged at the head of the penstock at the forebay; short-term, minor adverse impacts would result from disturbance to existing herbaceous ground cover.

The Kilarc main canal would be dewatered over its 3.65-mile length as a result of the Proposed Action. Vegetation along the main canal would be disturbed as a result of proposed construction activity and access during canal removal. Sierran mixed conifer forest and less than 1 acre of Ponderosa pine plantation would be disturbed. Over time upland vegetation would re-establish from the existing seed bank, natural pioneering of surrounding vegetation species, and the proposed reseeding; eventually the areas would re-establish into natural native woodlands. Short-term, minor adverse impacts to existing upland vegetation resources would result from the Proposed Action at the Kilarc main canal.

Activities at the Kilarc powerhouse resulting from the Proposed Action would primarily disturb the developed area surrounding the structures, and as a result no adverse effects to natural vegetation in the vicinity are expected from the Proposed Action. The Kilarc penstock would be left in place but plugged at the head of the penstock at the forebay; temporary, minor adverse impacts would result from disturbance to existing herbaceous ground cover.

Most roads to be used for the Proposed Action are existing roads on private property. Several short, new road segments are being considered to facilitate work on the Kilarc Development canals. The proposed road segments would constitute about 0.5 mile (0.7 acre) of ground disturbance in areas previously logged, resulting in minor effects.

Reseeding the areas to be cleared, as proposed, would re-establish vegetation; however, the existing vegetation communities would be altered for the long-term. After the completion of activities associated with the Proposed Action, natural pioneering by adjacent species and establishment of plants from the existing seed bank would create a successional vegetative process for the cleared areas, eventually resulting in natural woodlands. No specific PM&E measures have been developed for impacts to upland vegetation; however, the implementation of BOTA-1 would result in the development of

a mitigation and monitoring plan (MMP) that would implement restoration of disturbed areas and abandoned or temporary roadbeds. Restoration would be conducted in consultation with private landowners where appropriate and may include reseeding with appropriate seed mixtures or planting. Native plant and seed mixtures would be used as available; sterile cereal seed mixtures may also be used for erosion control, if available.

Wetlands and Riparian Vegetation—At the Kilarc Development, an existing riparian wetland adjacent to the North Canyon Creek canal is not expected to be affected by the Proposed Action. The riparian wetland is located upslope of the North Canyon Creek canal and is associated with two intermittent streams that drain into the canal. The water supply to this wetland does not occur as a result of project operation; therefore, the wetland function would not be affected by the Proposed Action.

The small seep (0.002 acre) adjacent to the Kilarc main canal and the seep/spring wetland area (0.04 acre) at the Kilarc powerhouse would be adversely affected when water to the seep is eliminated as a result of dewatering. The small seep adjacent to the Kilarc main canal could be permanently lost as a result of dewatering; however, though unlikely, the seep/spring may continue to exist if a water source (a possible spring in the vicinity) remains.

Freshwater wetland fringing the shoreline of the Kilarc forebay, a small seep (0.01 acre) adjacent to the Kilarc forebay, and another would be adversely affected by the proposed dewatering and back-filling of the Kilarc forebay. The fringe emergent wetland surrounding the perimeter of the forebay, small stands of cattail, and a small seep (about 0.01 acre) would be lost as a result of dewatering the forebay. The Kilarc forebay would be back filled with excavated bank material and reseeded with an appropriate seed mix. Depending on the conditions that remain, the former Kilarc forebay area may re-establish as riparian habitat offsetting loss of existing riparian/wetland vegetation communities.

Vegetation is expected to re-establish where conditions remain appropriate and, although these areas cannot be expected to be restored to pre-project conditions, the riparian and wetland areas within the Kilarc Development would return to a riparian and possibly a wetland system, more natural to the seasonal and cyclic hydrologic conditions that prevailed prior to the existence of the project. Depending on remaining hydrologic conditions after the Kilarc forebay has been drained, filled, and reseeded, there is potential for the development of an additional riparian area within the former footprint (4.5 acres) of the reservoir. A riparian area that develops within the former Kilarc forebay area may gradually succeed to a species composition of upland vegetation consistent with surrounding vegetation communities.

Under the Proposed Action, mitigation and restoration of riparian and wetland areas would minimize effects through the implementation of PM&E measure BOTA-1, which requires the development and implementation of the MMP. The MMP includes goals, methodologies, and performance measurement criteria for mitigation and restoration that include a two-year monitoring program to ensure that riparian habitat is re-established in areas where construction activities result in clearing or disturbance.

These measures would help preserve wetland and riparian habitat during and after the Proposed Action by minimizing the loss of riparian and aquatic habitat and facilitating the long-term regeneration of disturbed areas. Reseeding with seed mixtures or planting species appropriate to the surrounding vegetation communities and use of sterile seed would allow areas disturbed and cleared to develop into natural plant communities consistent with the surrounding area over time. The implementation of BMPs (PM&E GEOL-1) that restore natural drainage paths and re-contour slopes to reduce erosion and sedimentation would improve soil conditions and stability and allow vegetation to reestablish. Bank erosion monitoring and erosion control measures implemented in consultation with Cal Fish and Game would also include vegetation plantings consistent with the MMP. Also included in the MMP would be the condition that any riparian and wetland vegetation monitoring may be implemented under the authority of permitting or resource agencies such as Corps or California SWRCB for a total of five years.

As a result of the Proposed Action, adverse effects to riparian and wetland vegetation within the Kilarc Development are expected to be minor and short-term depending on location and extent of disturbance.

Special Status Plant Species—Because of its location, the population of mountain lady's slipper growing at the base of an above-ground reach of the Kilarc main canal is expected to be unavoidably affected by removal activities. To the extent practical, the population would be avoided; PM&E BOTA-2 would implement pre-construction surveys in all areas that would be disturbed to determine locations of sensitive species and develop an avoidance approach. However, if not avoidable, with the implementation of PM&E BOTA-3, the licensee proposes to stockpile the top 10 in. of soil from the disturbed area, protect the soil from possible establishment of weeds, and potentially restore the seed bank containing seeds of the species when stockpiled soil is returned to the area of disturbance during restoration after proposed activities have ceased. Consultation with Cal Fish and Game or CNPS staff knowledgeable in the life requisites of mountain lady's slipper prior to disturbance and the restoration process would ensure that the seed bank would be distributed within the appropriate habitat and under necessary conditions to maximize the potential for success of plant restoration.

Our Analysis

Minor adverse impacts to about 11.5 acres of vegetated communities within the Kilarc Development would occur as a result of the Proposed Action. These impacts would be short-term, as vegetation is re-established through reseeding and restoration planting of native species. Implemented monitoring of restored areas would minimize impacts from erosion and ensure that vegetative cover is successfully established. Over the long-term, these areas would go through natural successional processes and return to natural vegetation communities represented within the existing Kilarc Development. PM&E measures proposed are consistent with recommendations by state and federal agencies to mitigate for adverse impacts that would occur.

Cow Creek

About 10 acres of vegetation would be disturbed, mostly along canals and the Cow Creek forebay, under the Proposed Action. A combination of removal and abandonment in-place is proposed at the Cow Creek diversion dam. Upland vegetation in the area of the diversion dam includes Sierran mixed conifer forest. Activities associated with the Proposed Action at the Cow Creek forebay would not significantly affect the interior live oak woodland that dominates the area, though access road improvements and construction work areas necessary for the draining and back-filling of the Cow Creek forebay would disturb limited areas of interior live oak woodland. Access to canals, flumes, tunnels, and siphons present within the Cow Creek Development would disturb Sierran mixed conifer forest and interior live oak woodland along the Cow Creek canal; less than 1 acre of interior live oak woodland would be disturbed. Activities at tunnels and siphons would temporarily disturb very small areas of vegetation at the ends of the structures and adverse effects would be minor. Vegetation surrounding the Cow Creek powerhouse is characterized as interior live oak woodland, blue oak-foothill pine woodland, and non-native annual grassland, with the area immediately surrounding the powerhouse primarily non-native grassland. Disturbance as a result of activities associated with the closing of the powerhouse would not significantly affect vegetation in the vicinity of the powerhouse. No new access roads are proposed for completion of the Proposed Action at the Cow Creek Development.

As discussed for the Kilarc Development, reseeding the areas that are cleared would re-establish vegetation; however, the existing vegetation communities would be altered for the long-term. After the completion of activities associated with the Proposed Action, natural pioneering by adjacent vegetation community species and establishment of plants from the existing seed bank would create a successional process for the cleared areas, and eventually the areas would re-establish into natural native woodlands. Mitigation and restoration of upland vegetation would minimize effects through the implementation of PM&E measure BOTA-1, which would require the development and implementation of an MMP. The MMP includes goals, methodologies, and performance measurement criteria for mitigation and restoration that include a two-year monitoring program to ensure that vegetation is re-established in areas where construction activities result in clearing or disturbance. These proposed measures would minimize the loss of vegetation and facilitate the regeneration of disturbed areas. BOTA-1 also would implement re-seeding of disturbed areas including temporary work areas, filled and graded areas, and areas associated with rehabilitated and temporarily constructed roads. The implementation of BMPs (PM&E GEOL-1) that restore natural drainage paths and re-contour slopes to reduce erosion and sedimentation would improve soil conditions and stability and allow vegetation to re-establish. Bank erosion monitoring and erosion control measures implemented in consultation with Cal Fish and Game would also include vegetation plantings consistent with the MMP. The proposed re-seeding would use native seed types or sterile cereal seed.

Wetlands and Riparian Vegetation—Up to 0.15 acre of riparian vegetation adjacent to the Cow Creek diversion dam would be disturbed during the Proposed Action. Two seeps and a vernal swale at the Cow Creek Development were mapped adjacent to access roads and would be adversely affected by proposed road construction/preparation activities. The freshwater emergent wetland fringe along the shoreline of the Cow Creek forebay would be adversely affected by the Proposed Action, under which the forebay would be dewatered, backfilled, and reseeded with an appropriate seed mixture. Depending on remaining hydrologic conditions after the Cow Creek forebay has been drained, filled, and reseeded, there is potential for the development of an additional riparian area within the former footprint (1.0 acre) of the reservoir. A riparian area that develops within the former Cow Creek forebay area may gradually succeed to a species composition of upland vegetation consistent with surrounding vegetation communities, offsetting the loss of riparian/wetland vegetation communities.

As a result of the Proposed Action, adverse effects to riparian and wetland vegetation within the Cow Creek Development would be minor and range from shortterm to long-term or permanent depending on location and extent of disturbance. Under the Proposed Action, mitigation and restoration of riparian and wetland areas would minimize effects through the implementation of PM&E measure BOTA-1, which would require the development and implementation of the MMP. The MMP includes goals, methodologies, and performance measurement criteria for mitigation and restoration that include a two-year monitoring program to ensure that riparian habitat is re-established in areas where construction activities result in clearing or disturbance. These measures would preserve wetland and riparian habitat by minimizing the loss of riparian and aquatic habitat, facilitating the regeneration of disturbed areas, and ensuring native soils within cleared and disturbed areas are not subject to erosion. Reseeding or planting species appropriate to surrounding vegetation and use of sterile seed would allow areas to develop into natural plant communities. Bank erosion monitoring and erosion control measures implemented in consultation with Cal Fish and Game would include vegetation plantings consistent with the MMP. The implementation of BMPs (PM&E GEOL-1) that restore natural drainage paths and re-contour slopes to reduce erosion and sedimentation would improve soil conditions and stability and allow vegetation to re-establish. Also included in the MMP would be the condition that any riparian and wetland monitoring may be implemented under the authority of permitting or resource agencies such as Corps or California SWRCB for a total of five years. Riparian and wetland areas within the Cow Creek Development would return to systems more naturally adapted to seasonal and cyclic hydrologic conditions that prevailed prior to the existence of the project.

Hooten Gulch—The existing riparian area within Hooten Gulch may be reduced in extent as augmentation of flows downstream of the Cow Creek powerhouse would end under the Proposed Action. Tetrick Ranch, Shasta County, and ADU commented that Hooten Gulch is a complete riparian habitat that would be dewatered, receiving only storm runoff with the removal of the Kilarc and Cow Creek Developments. The implementation of proposed botanical resource PM&E measures (BOTA-1, BOTA-2,

and BOTA-3) would minimize effects on riparian and wetland areas within Hooten Gulch. As presented in PM&E AQUA-9, and further recommended by Cal Fish and Game, DOI, and NMFS, ceasing Cow Creek powerhouse operations should occur in spring when natural seasonal flows are present. This measure would continue to provide water to riparian vegetation during the growing season and benefit natural riparian and wetland vegetation by returning Hooten Gulch to a more natural system; this measure is consistent with agency recommendations prepared by Cal Fish and Game and DOI.

Special Status Plant Species—Big-scale balsam-root growing adjacent to the access road in the Cow Creek Development may be adversely affected by road improvements to facilitate completion of the Proposed Action. Effects on big-scale balsam-root may be avoided by conducting pre-construction surveys for special status plant species, as proposed, in all areas that would be disturbed and avoiding any identified populations to the extent practical. If temporary disturbance occurs to a portion of the population, DOI and Cal Fish and Game recommend that the licensee "stockpile" the top 10 in. of soil from the area to be disturbed, protect the soil from exposure to weed seeds, and return the stockpiled soil when activities are complete. Commission staff concurs with the resource agencies. This action would safely protect the seed bank and allow the plants to re-establish in the area after deconstruction is completed.

Under the Proposed Action, BOTA-2 and BOTA-3 include avoidance and minimization of effects on vegetation communities to the fullest extent possible by implementing: (1) pre-construction surveys for special status plant species including surveys for elderberry shrubs (to avoid effects on the host plant for VELB); (2) the placement of an on-call biological monitor responsible for conducting worker environmental awareness training for construction personnel on special status species present in the area and avoidance and minimization measures to be implemented; and (3) the restoration of abandoned or temporary road beds and disturbed areas.

The MMP that would be developed in consultation with Corps, Cal Fish and Game, and California SWRCB would provide guidelines for the restoration of abandoned or temporary roadbeds discussed above for terrestrial vegetation. DOI and Cal Fish and Game have each provided recommendations for license surrender that are consistent with the licensee's PM&E measures.

Our Analysis

Minor adverse impacts to about 10 acres of vegetated communities within the Cow Creek Development would occur as a result of the Proposed Action. These impacts would be short-term, as vegetation is re-established through the proposed reseeding and restoration planting of native species. Implemented monitoring of restored areas would minimize additional impacts from erosion and ensure that vegetative cover is successfully established. Over the long-term these areas would go through natural successional processes and return to natural vegetation communities represented within the existing Kilarc Development.

Hooten Gulch would receive long-term, beneficial effects from the Proposed Action as it returns to a more natural system consistent with natural riparian and wetland systems. Over the long-term, Hooten Gulch would return to a system that is sustained by a natural, seasonal hydrologic cycle and the existing vegetation communities would return to native species of vegetation that are better adapted to the pre-project conditions.

PM&E measures proposed are consistent with recommendations by state and federal agencies to mitigate for adverse impacts that would occur.

Invasive/Noxious Plants

Kilarc and Cow Creek Developments

Activities that result in soil disturbance and vegetation removal associated with the Proposed Action and road construction/improvements and alterations in water levels may provide mechanisms for the establishment and spread of existing invasive/noxious plant species. Because of their aggressive nature, invasive and noxious plant species may compete with native vegetation species during the period when vegetation is recolonizing disturbed areas.

To minimize the potential for the spread of noxious weeds and non-native invasive plant species, the licensee has agreed in PM&E BOTA-1 to use native seed mixes or sterile cereal seed, and certified weed-free straw as available when re-seeding disturbed areas. NMFS recommended that an appropriate seed mixture be used in the restoration of cleared construction areas and temporary roads. DOI commented that their objective is to ensure that control of non-native/noxious species minimizes their effects on terrestrial habitats, and Cal Fish and Game commented that where possible, the spread of invasive plant species should be reduced or reversed. Recommendations in BOTA-1 under the Proposed Action, are consistent with NMFS, DOI, and Cal Fish and Game's comments.

Our Analysis

Invasive non-native and noxious plant species are well-established in the Kilarc and Cow Creek project area as noted by the identification of 12 species during the botanical surveys. Under the Proposed Action, it is likely that noxious species will spread, resulting in adverse impacts. Restoration of disturbed or cleared areas by reseeding will hasten growth of vegetation cover and minimize soil erosion. PM&E BOTA-1 and recommendations by resource agencies are consistent and in favor of using native seed in the restoration process, and the use of sterile cereal seed, or if not available, other sterile seed, be considered. Priority should be given to the use of native seed rather than cereal or other seed even if certified as sterile in all areas where reseeding would be conducted. Monitoring for pioneering by noxious species should be conducted in areas of reseeding to minimize opportunistic growth of noxious weed species.

3.3.4.3 Environmental Effects of Action Alternative 1

Action Alternative 1 proposes to remove the Cow Creek Development and partially remove structures within the Kilarc Development; specific activities would be undertaken as described under the Proposed Action. Implementation of AA1 would result in disturbing or removing vegetation at the Cow Creek Development and the North and South Canyon diversions, canals, and siphon at the Kilarc Development. Vegetation would be disturbed or removed during construction activities for the proposed upgrades and modifications to the Kilarc main canal structures, diversion dam, and canal intake. In general, the amount of vegetation adversely affected under AA1 would be less than under the Proposed Action since not all of the Kilarc Development would be decommissioned. Disturbance/removal of vegetation would be temporary in nature, and once activities are completed, vegetation would re-establish resulting in no permanent loss of vegetation. As discussed under section 3.3.4, *Botanical Resources*, PM&E measures BOTA-1, BOTA-2, and BOTA-3 would minimize the effects of the Proposed Action at the Cow Creek Development and those portions of the Kilarc Development that would be upgraded, modified, or decommissioned under AA1.

Kilarc Development

The removal of the North and South Canyon diversion canals, siphon and penstock, penstock intake, and switchyard at the Kilarc Development would result in disturbance or removal of vegetation. Riparian and wetland vegetation is limited within the Kilarc Development; however, with monitoring to ensure re-establishment where conditions remain appropriate, riparian and wetland areas within the Kilarc Development would return to riparian and wetland systems more naturally adapted to seasonal and cyclic hydrologic conditions that prevailed prior to the existence of the project. The existing riparian wetland upslope of the North Canyon Canal is hydrologically connected to two intermittent streams that drain into the canal; removal of the canal would not affect the function of that wetland. The Kilarc forebay would be left in place. Under AA1 the 4.5 acres of open water habitat at the forebay would not be converted to a plant community. No effects to plant communities surrounding the Kilarc forebay would occur; and fringe wetlands would remain as under current conditions. Additional disturbance or temporary removal of vegetation would occur during the installation of a fish passage facility at the Kilarc main canal diversion dam but would be minor and short-term. As part of the MMP, disturbed areas would be re-seeded with native species or sterile cereal seed as available. Activities associated with AA1 would be mitigated with the implementation of PG&E's proposed measures BOTA-1, BOTA-2, and BOTA-3 as described for the Proposed Action. As a result, minimal, short-term adverse impacts from limited disturbance and removal of upland, riparian, and wetland vegetation would occur for AA1. Over the long-term, vegetation would re-establish after any disturbance or clearing as mitigation and enhancement measures are implemented.

Because the Kilarc main canal would remain in place under AA1, the small population of mountain lady's slipper located at the Kilarc main canal should not be

affected. Pre-construction surveys (BOTA-2) and avoidance measures (BOTA-3) should be performed prior to any upgrading or other work surrounding the canal.

Our Analysis

Limited effects to vegetation within the Kilarc development are likely because AA1 proposes limited removal activities at the Kilarc Development. Minimal adverse impacts would occur to Sierran mixed conifer, Ponderosa pine, herbaceous ground cover, non-native annual grasslands, and developed areas (surrounding the Kilarc powerhouse and other facilities). Adverse impacts would be short-term because long-term restoration of disturbed areas would occur. No adverse effects would occur to fringe wetlands surrounding the Kilarc forebay under AA1. The small population of mountain lady's slipper adjacent to the Kilarc main canal should be unaffected by activities associated with AA1. Action Alternative 1 would therefore result in minor, limited effects to vegetation communities in the Kilarc Development.

Cow Creek Development

The effects of implementing AA1 at the Cow Creek Development would be the same as for the Proposed Action. Disturbance to and temporary removal of vegetation would occur resulting in minor adverse effects on riparian areas (0.15 acre) and seeps (0.006 acre). The narrow fringe of shoreline emergent freshwater wetland along the Cow Creek forebay would be adversely affected by the dewatering and backfilling of the forebay. The 1 acre forebay would go from open water to an area with established vegetation, after reseeding. This would be supplemented over the long-term by re-growth from the existing seed bank in the bank material used in backfilling and the natural pioneering of species from nearby vegetation communities. Over the long-term the forebay would undergo successional stages of plant re-growth that may include new riparian areas depending on the sustaining hydrology and soils. Hooten Gulch would return to a more natural seasonal hydrologic regime.

The special status species, big-scale balsam-root, possibly would be adversely affected during roadway improvements needed to implement the Proposed Action. However, the implementation of proposed pre-construction surveys and avoidance of identified populations would minimize the potential for adverse effects. PM&E measures BOTA-2 and BOTA-3 implement pre-construction surveys for special status plant species and also provide for the placement of an on-call biological monitor to conduct worker environmental awareness training for construction personnel on special status species present and avoidance and minimization measures to be implemented. In addition, if temporary disturbance occurs to a portion of a population, DOI and Cal Fish and Game recommend that the licensee "stockpile" the top 10 in. of soil from the area to be disturbed, protect the soil from exposure to weed seeds, and return the stockpiled soil when activities are complete. Commission staff concurs with this agency recommendation. This action should safely protect the seed bank and allow the special status plants to re-establish in the area after deconstruction is completed.

Proposed PM&E measures BOTA-1, BOTA-2 and BOTA-3 are consistent with the terms and conditions and recommendations made by Cal Fish and Game, DOI, and NMFS and would work to protect vegetation, wetlands, and riparian areas including special status species, resulting in minor adverse impacts to botanical resources within the Cow Creek Development.

Our Analysis

Action Alternative 1 would result in the same impacts to vegetation at the Cow Creek Development as those that would occur under the Proposed Action. Minor adverse impacts to vegetation communities within the Cow Creek Development would result from the Proposed Action. These impacts would be short-term as vegetation is reestablished through reseeding and restoration planting of native species; implemented monitoring of restored areas would minimize additional impacts from erosion and ensure that vegetative cover is successfully established. Over the long-term these areas would go through natural successional processes and return to natural vegetation communities represented within the existing area. Big-scale balsam-root populations within the Cow Creek Development would be avoided as practicable during activities, and proposed measures BOTA-2 and BOTA-3 would protect and mitigate this sensitive plant species.

Hooten Gulch would receive long-term, beneficial effects from the Proposed Action as it would return to a more natural system consistent with natural riparian and wetland systems.

PM&E measures proposed under the Proposed Action would be used to offset adverse effects at the Kilarc Development under AA1 and are consistent with recommendations from state and federal agencies to mitigate for the adverse impacts that would occur.

3.3.4.4 Environmental Effects of Action Alternative 2

Effects on riparian, wetland, and special status plant species as a result of the implementing AA2 would result in the disturbance or removal of vegetation as described for the Proposed Action, but would be specific to AA2 activities at the Kilarc Development and for the decommissioning of the Mill Creek diversion dam, canal, powerhouse, and switchyard at the Cow Creek Development. As discussed under the Proposed Action, PM&E measures BOTA-1, BOTA-2, and BOTA-3 would minimize the adverse effects of activities at the Kilarc Development and those portions of the Cow Creek Development that would be upgraded, modified, or decommissioned.

Kilarc Development

Vegetation would be disturbed or removed during construction activities associated with the proposed upgrades and modifications to the Kilarc main canal structures, diversion dam, and canal intake. Disturbance/removal of vegetation would be temporary and once activities are completed, that vegetation would re-establish. The 4.5 acre Kilarc forebay would go from open water to an area with established vegetation. This vegetation would be supplemented over the long-term by re-growth from the

existing seed bank in the bank material used in backfilling and the natural pioneering of species from nearby vegetation. Over the long-term the forebay would undergo successional stages of plant re-growth that may include riparian areas depending on the sustaining hydrology and soils.

The special status plant species, mountain lady's slipper, adjacent to the Kilarc main canal would be unavoidably adversely affected as described for the Proposed Action in section 3.3.4, *Botanical Resources*. PM&E measures BOTA-2 and BOTA-3 implement pre-construction surveys for special status plant species and also provide for the placement of an on-call biological monitor to conduct worker environmental awareness training for construction personnel on special status species present and avoidance and minimization measures to be implemented. In addition, if temporary disturbance occurs to a portion of a population, DOI and Cal Fish and Game recommend that PG&E "stockpile" the top 10 in. of soil from the area to be disturbed, protect the soil from exposure to weed seeds, and return the stockpiled soil when activities are complete. Commission staff concurs with this agency recommendation. This action should safely protect the seed bank and allow the plants to re-establish in the area after deconstruction is completed.

Proposed PM&E measures BOTA-1, BOTA-2, and BOTA-3 are consistent with recommendations made by Cal Fish and Game, DOI, and NMFS and would protect vegetation, wetlands, and riparian areas including special status species at the Cow Creek Development.

Our Analysis

Action Alternative 2 would result in the same impacts to vegetation at the Kilarc Development as those that would occur under the Proposed Action. Minor adverse impacts to vegetation communities within the Cow Creek Development would occur as a result of the Proposed Action. These impacts would be short-term as vegetation is reestablished through reseeding and restoration planting of native species; implemented monitoring of restored areas would minimize additional impacts from erosion and ensure that vegetative cover is successfully established. Over the long-term these areas would go through natural successional processes and return to vegetation communities represented within the existing Kilarc Development.

Unavoidable loss of the population of mountain lady's slipper is likely. PM&E BOTA-3 would potentially restore the seed bank containing seeds of the species when stockpiled soil is returned to the area of disturbance during restoration after activities have ceased. The recommended consultation with Cal Fish and Game or CNPS staff knowledgeable in the life requisites of mountain lady's slipper prior to disturbance and the restoration process would ensure that the seed bank was distributed within the appropriate habitat and under necessary conditions to maximize the potential for success of restoration.

PM&E measures proposed under the Proposed Action would offset adverse affects at the Kilarc Development under AA2 and are consistent with resource agency recommendations to mitigate for adverse impacts that would occur.

Cow Creek Development

The removal of the of the Mill Creek diversion dam, canal, powerhouse, and switchyard at the Cow Creek Development would result in disturbance/removal of vegetation. As described for the Proposed Action, once activities were suspended, regrowth of vegetation would occur in the long-term. Fringe freshwater wetlands along the shoreline of the 1-acre Cow Creek forebay would be adversely affected when the forebay is dewatered, filled, and graded. Water flow to Hooten Gulch would be maintained and existing vegetation resources within Hooten Gulch would continue under current conditions.

Big-scale balsam-root growing adjacent to an access road to Cow Creek potentially would be affected by construction activities if road improvements are required to complete the tasks associated with removal of the selected portions of the Cow Creek Development. BOTA-2 and BOTA-3 would require pre-construction surveys and avoidance of identified special status plant species, and would be implemented as applicable at Cow Creek Development in AA2.

Our Analysis

Action Alternative 2 proposes limited removal activities at the Cow Creek Development; therefore, limited effects to vegetation within the development are likely. Minor adverse impacts would occur to interior live oak, blue oak foothill pine woodland, non-native annual grasslands, and herbaceous ground cover, and developed areas surrounding the powerhouse and other facilities. Adverse impacts would be short-term as long-term restoration of disturbed areas would occur.

Hooten Gulch would continue to receive flow. Flow above that required in the main canal would be released to South Cow Creek. Continued long-term benefits to riparian and wetland habitats within Hooten Gulch and South Cow Creek would result.

Loss of the 1-acre Cow Creek forebay from dewatering and backfilling would result in the permanent loss of fringe wetland habitat; however, backfilling with existing bank material may result in a net increase of riparian habitat within the footprint of the forebay. Over the long-term it is uncertain if moisture conditions within the soil filling the forebay would remain to sustain riparian habitat; the area may succeed into a more upland vegetation community structure. The one acre gain in vegetation would result in a long-term terrestrial benefit to the project area by providing riparian habitat for wildlife.

By implementing PM&E measures BOTA-2 and BOTA-3, prior to any road improvements that might be necessary, populations of big-scale balsam-root should be unaffected by activities associated with AA2. Action Alternative 2, would therefore result in minor, limited effects to vegetation communities in the Cow Creek Development

and long-term benefits to riparian and wetland habitat within Hooten Gulch and along South Cow Creek.

3.3.4.5 Environmental Effects of No Action

Kilarc Development

Under the No-Action alternative, the botanical resources within the Kilarc Development would continue under the current license conditions. Upland vegetation dominated by Sierran mixed conifer forest and Ponderosa pine plantation would remain unchanged. Episodes of fire, disease, and insect infestation would continue to affect the condition, diversity, and extent of vegetation independent of project operations. In general, riparian areas, seeps, and wetlands within the Kilarc Development are limited as a result of topography and the presence of exposed bedrock. These systems have adapted to existing conditions within the project and the hydrologic regimes resulting from project operations. As a result, riparian habitat, seeps, and wetlands would continue to exist where hydrologic conditions are favorable. Fringe wetlands surrounding the Kilarc forebay would remain, though extent would continue to be subject to water levels and availability of adequate moisture as a result of continued operation of the project. Episodes of flooding and inundation would continue to occur within the watershed and on occasion result in scouring or inundation of riparian and wetland areas along Old Cow Creek. As in the past, after flooding, riparian areas and wetlands would be expected to recover.

The small population of mountain lady's slipper may remain but its location adjacent to the Kilarc main canal is precarious; conditions may continue that would provide the life requisites to maintain and perhaps enhance the population, but conditions may also change in the future as a result of fire, disease, or other natural disturbances and it may be extirpated over time.

Our Analysis

Continued operation of the Kilarc Development under current conditions and operational requirements would have no impact on upland vegetation resources within the project boundary. The existence and operation of the Kilarc Development for more than 100 years has resulted in a series of vegetation communities that are currently adapted to project operations and the resulting hydrologic regime. Natural phenomena, disease and fires would continue to affect vegetation independent of continued project operations. Riparian areas and wetlands are limited in extent at the Kilarc Development and would continue with no direct impacts resulting from continued project operations; periodic flooding and inundation would affect riparian areas along Old Cow Creek as a result of meteorological events.

The existing small population of mountain lady's slipper may or may not continue to exist at its present location in the future due to conditions independent of project operations.

Cow Creek Development

Under the No-Action alternative, the botanical resources within the Cow Creek Development would continue under current conditions of project operations. Upland vegetation dominated by interior live oak and blue oak-foothill woodlands would be subject only to natural disturbances such as periodic fires, disease, and insect infestations. The existing riparian areas, seeps, and wetlands within the Cow Creek Development have adapted to the project operations and resulting hydrologic regimes; as a result, riparian habitat, seeps, and wetlands would continue to exist where hydrologic conditions are conducive. Fringe wetlands surrounding the Cow Creek forebay would remain subject to water levels and moisture regimes as a result of continued operation of the project. Episodes of flooding will continue to occur within the watershed and on occasion result in scouring and inundation of riparian and wetland areas. As they have done in the past after flooding, riparian areas and wetlands would be expected to recover.

Hooten Gulch riparian and wetland plant communities would continue to exist as a result of continued augmented flows under the No-Action Alternative. Current conditions resulting from augmented flows would provide a relatively reliable source of water to Hooten Gulch that would continue to sustain the existing riparian and wetland vegetation as it has for the life of the Kilarc Development. The riparian system within Hooten Gulch has adapted to the reliability of a source of water, and the species characterizing the riparian and wetlands within Hooten Gulch would continue.

The populations of big-scale balsam-root would continue to exist subject only to disturbances such as fire, disease, insect infestation, meteorological events, or competition from non-native noxious weed species.

Our Analysis

Continued operation of the Cow Creek Development under the No-Action Alternative, would continue to provide a long-term benefit to the riparian habitat and wetlands of Hooten Gulch and the project area. Riparian areas and seeps that occur as a result of project operations (flows and leakage) would also continue to benefit by remaining undisturbed and subject only to periodic flooding/inundations as a result of meteorological events. Upland vegetation would remain undisturbed and subject only to periodic fires, insect infestations, or disease. The populations of big-scale balsam-root would remain undisturbed and may continue, decline, or be enhanced independent of existing project operations. No impacts to upland vegetation or big-scale balsam-root would occur during continued operation of the Cow Creek Development under the No-Action Alternative.

3.3.5 Wildlife

3.3.5.1 Affected Environment

Kilarc and Cow Creek Developments

Wildlife resources were assessed for the project area by conducting a literature review; through agency consultations; and through reconnaissance level field surveys. Field surveys for terrestrial wildlife habitats were conducted in April and June 2003. Wildlife habitats were identified, and all wildlife observed or detected through diagnostic sign (i.e., track, scat, feather, carcass, etc.) were identified to species. For sensitive species, surveys were conducted in representative habitat to determine the potential for the species in the vicinity of the Kilarc and Cow Creek Developments. RTE species are discussed in section 3.3.6, *Rare, Threatened, and Endangered Species*. Because wildlife in general are mobile and the project area contains large tracts of undeveloped habitat that can act as corridors for wildlife, species can occur within appropriate habitats anywhere within the project area. As a result, the discussion of wildlife resources for the Kilarc and Cow Creek Developments is presented by wildlife associated with habitat found within the project area rather than by each specific development. Sensitive species, where possible, are presented by development when they occur only in a single development.

Unless otherwise noted, the information in this section originates in the Kilarc-Cow Creek Project botanical, and terrestrial and aquatic wildlife resources report (ENTRIX, Inc. 2007) contained within the LSA (PG&E 2009a).

As a result of the diverse vegetation within the Kilarc and Cow Creek Developments (see section 3.3.4.1, *Affected Environment*), wildlife resources are also diverse and include common, resident and migratory species. A wide variety of game species occur within the Kilarc and Cow Creek Developments, including game birds such as chukar, California quail, and mourning dove, though mourning doves are occasional in the Kilarc and Cow Creek Developments and are far too limited in abundance to provide a significant hunting resource. Mammal species that are hunted include mule deer, western gray squirrel, black-tailed jack rabbit, brush rabbit, and desert cottontail rabbit. Mule deer require cover (dense brush or timber) and open areas of brush or timber stands where it forages on a wide variety of vegetation.

Forested areas within the Kilarc and Cow Creek Developments provide habitat for small mammals (badgers, chipmunks, western gray squirrel, deer mouse, and bats) and larger mammals (elk, deer, gray fox, black bear, and mule deer). Ponderosa pine plantation may function as a wildlife corridor during deer migration and can be extremely important for deer nutrition during migration. Dead trees (snags) and large trees provide nesting sites for predatory birds (raptors) such as bald eagles, red-tailed hawks and owls. Other species of birds typically found in forested habitat include: dark-eyed junco, mountain chickadee, Steller's jay, western wood-pewee, mountain quail, western scrub jay, and northern flicker. Western fence lizard may also occur on the forest floor. The interior live oak woodland vegetation community found along South Cow Creek within

the Cow Creek Development provides habitat for species that are reliant on acorns as food. Many species of birds such as western scrub jay and yellow-billed magpie utilize acorns as a primary food source; western gray squirrel, California ground squirrel, and chipmunks also rely on acorns. This vegetation community also provides habitat to reptiles represented by gopher snake, king snake, and racers.

Mixed chaparral occurs adjacent to the previously described oak woodlands primarily within the South Cow Creek area of the Cow Creek Development. Wildlife using chaparral habitat is varied and includes: mountain quail, calliope hummingbird, dusky flycatcher, alligator lizards, and Belding's ground squirrel.

Nonnative grassland occurs in both developments and extends into openings within oak woodlands and Sierran mixed conifer forest. Common wildlife species typical of grassland habitat include western fence lizard, western rattlesnake, and mammals such as California ground squirrel, Botta's pocket gopher, western harvest mouse, California vole, black-tailed jackrabbit, and coyote. Birds of open grasslands include soaring species such as turkey vulture and American kestrel.

White alder riparian forest is the primary riparian forest community in the project area and is found along sub-drainages, streams and creek edges. In general, riparian habitat within the developments is limited to narrow, linear strips due to steep slopes, bedrock channels, and fast-flowing water. Wildlife species using riparian habitat include amphibians such as Pacific tree frog and California newt; birds such as yellow warbler, American dipper, plumbeous vireo, and song sparrow. Mammals found in this habitat include gray fox, long-tailed weasel, long-tailed vole, and western harvest mouse. Freshwater emergent wetlands are used by aquatic and semi-aquatic species of wildlife including frogs and the western aquatic garter snake; and wading birds (egrets and herons) and waterfowl (ducks and geese). Mammals that may occur in the freshwater wetlands include muskrat and ornate shrew.

Other habitat used by wildlife within the project area includes the open water associated with the creeks and forebays of both developments. Generally, open water provides resting and foraging habitat for aquatic bird species (grebes, waterfowl, wading birds, shorebirds, gulls, and terns) and aerial insect foragers such as swifts, swallows, flycatchers, and bats. Fish-eating species such as osprey, bald eagle, and belted kingfisher are also found around open water. Many common mammals use open water as a source of drinking water and raccoons forage for prey along the shoreline.

The developed areas surrounding the facilities of both developments attract species that are tolerant of human activity and have adapted to maintained lawns and landscaped areas. Typical species include: rock pigeons, western scrub jay, northern mockingbird, house finch, house sparrow, opossum, raccoon, and striped skunk.

3.3.5.2 Special Status Species

RTE species protected under the ESA or candidates for listing under the ESA are discussed in section 3.3.6, *Rare, Threatened and Endangered Species*. Special status

wildlife species discussed in this section include species that may be protected by the state of California as endangered or threatened, California species of concern, California fully protected species, species identified as watchlist species or by other species identified as special animals by Cal Fish and Game. Species that have been removed from federal listing as recovered but are still protected by state or other legislation are also discussed in this section. Consideration of these species is consistent with DOI's comment that they remain concerned about federally delisted species, and those species not listed under the ESA but designated by another agency or entity.

Amphibians and Reptiles

A list of six species of amphibians and two species of reptiles potentially occur in the project area was developed from literature searches. The Shasta salamander, western tailed frog, western spadefoot toad, Cascades frog, and the California horned lizard were determined "unlikely to occur" within the project area as a result of no habitat availability or the project being outside of the normal range of the species. There were no recorded observations of those species within a 5-mile radius of the Kilarc and Cow Creek Developments. California red-legged frog, foothill yellow-legged frog, and northwestern pond turtle were all either documented within the project area or had suitable habitat within the developments. California red-legged frog is discussed in section 3.3.6, *Rare, Threatened and Endangered Species*.

Foothill Yellow-Legged Frog (Rana boylii) — California State Species of Concern (CAL SC)

The foothill yellow-legged frog is found in foothill and mountain streams within a variety of habitats and generally prefers faster water habitat than other foothill frog species. Most records documenting occurrence are from habitat below 3,500 ft in elevation. The home range of the foothill yellow-legged frog is small, but individuals may move several hundred meters to find suitable spawning sites. Spawning occurs when water temperatures reach 53.7 to 59°F, usually between mid-March and May. The breeding season lasts about two weeks, and eggs hatch in about five days. Tadpoles transform in three to four months, and in time disperse from spawning habitat to calm, shallow water. Juvenile and adult frogs bask on mid-stream boulders or in adjacent terrestrial habitat.

Within the project area, foothill yellow-legged frogs are found in the Cow Creek Development. Locations where individuals were observed include: South Cow Creek at the downstream end of the bypassed reach, in the downstream portion of Hooten Gulch where the Cow Creek powerhouse tailrace augments summer flow, and upstream of the Cow Creek powerhouse. Occurrences have been reported by Cal Fish and Game from South Cow Creek, downstream of the confluence with Hooten Gulch.

Northwestern Pond Turtle (Actinemys marmorata marmorata) – CAL SC

The northwestern pond turtle is uncommon to common throughout California, west of the Sierran crest from sea level to 6,000 ft in elevation where habitat provides

suitable basking sites (partially submerged logs, rocks, mats of floating vegetation, or open mud banks). Eggs are laid from March to August depending on local conditions, and incubation ranges from 75 to 80 days. One northwestern pond turtle was observed in Hooten Gulch during field surveys, and appropriate habitat is present within the Kilarc and Cow Creek forebays, upstream from the diversion on South Cow Creek, and in Old Cow Creek. In addition, four records were found in the Cal Fish and Game database for occurrences of northwestern pond turtle within 5 miles of both developments.

Birds

After literature review and based on field surveys and documented habitats within the Kilarc and Cow Creek Developments, 16 species of birds occur or potentially occur within the Kilarc and Cow Creek Developments based on available habitat and species' ranges. Another species not on the original list, Lewis' woodpecker, was observed during surveys in 2003.

Osprey – (Pandion haliaetus) Watch List (WL)

Primarily a fish-eating species, the osprey is found along seacoasts, lakes, and rivers. Large snags or open-topped trees usually within 1,000 ft of large, clear open waters are required for nesting. The breeding season occurs from March to September, after which individuals migrate to Central and South America for the winter months.

Suitable foraging habitat occurs at the Kilarc and Cow Creek forebays, and an osprey was observed foraging at the Kilarc forebay in June 2003. Although nesting has not been documented, suitable nesting habitat also occurs at the Kilarc forebay.

Bald Eagle (Haliaeetus leucocephalus) – Federal Delisted (FD), State Endangered (SE), California Fully Protected (CFP)

The bald eagle was removed from the endangered species list in 2007 by DOI; however, it continues federal protection under the Bald and Golden Eagle Protection Act, the federal Migratory Bird Treaty Act, and state protection as endangered under the California Endangered Species Act.

The bald eagle in California is a permanent resident and uncommon winter migrant with breeding populations in 28 counties. It is typically found in coniferous forest habitats with large, old growth or dominant trees near permanent water with abundant fish, adjacent snags, or other perches. Nests are found in large trees with open branches 50 to 200 ft above the ground. The nesting season occurs from February through July with the peak of activity occurring from March to June. No bald eagles or bald eagle nests were observed in the Kilarc and Cow Creek Developments during surveys, and there were no documented occurrences reported within a 5-mile radius of the Kilarc and Cow Creek Developments, although local residents voice concern that bald eagles are in the area and although there are at least 18 pairs documented as resident at Lake Shasta about 15 miles to the northwest of the project area.

Northern Goshawk (Accipiter gentilis) - CAL SC

Optimal habitat for the northern goshawk contains mature, dense coniferous trees with a closed canopy of greater than 50 percent and open spaces for maneuverability in middle to higher elevations. The northern goshawk feeds mostly on other birds and uses snags and dead treetops as observation perches. Most individuals move to lower elevations in winter but some individuals may remain year-round in their breeding territory. Breeding occurs from April to June and incubation lasts 36 to 41 days. Fledging occurs 45 days after hatching.

In the project area, the northern goshawk may forage in riparian, blue oak-foothill pine woodland, or mixed coniferous vegetation communities in the Kilarc and Cow Creek Developments, and there are two records documenting observations of northern goshawk about 5 miles east of the Kilarc and Cow Creek Developments. No northern goshawks were seen during project area surveys.

Swainson's Hawk (Buteo swainsoni) – State Threatened

Swainson's hawk is restricted to portions of the Central Valley and Great Basin where suitable nesting and foraging habitat (riparian systems near large, open grasslands or agricultural areas) is still available. Riparian woodlands in the Kilarc and Cow Creek Developments may provide nest sites, and foraging could occur in grasslands, particularly in the southern portion of South Cow Creek. No Swainson's hawks were observed during surveys and there are no reported occurrences within a 5-mile radius of the Kilarc and Cow Creek Developments.

Golden Eagle (Aquila chrysaetos) – WL, CFP

Golden eagles are protected under the same federal legislation as bald eagles and are also fully protected in California and considered a watch list species. Golden eagles use a wide variety of habitats for foraging including rolling foothills, mountain areas, sage-juniper flats, and desert. Nesting occurs on cliffs and in large trees in open canyons and escarpments from late January through August. Golden eagles feed primarily on rabbits and rodents, though other mammals, carrion, and birds and reptiles are eaten. Golden eagles were observed in flight over the Cow Creek forebay on two occasions in 2003 but were not documented during focused raptor surveys. No other reported occurrences within a 5-mile radius have been documented. Golden eagles may forage over grasslands in the Kilarc and Cow Creek Developments and could nest in oak woodlands or mixed coniferous woodlands.

American Peregrine Falcon (Falco peregrinus americana) – FD, SE, CFP

Breeding American peregrine falcons have been documented in the Cow Creek watershed, and the American peregrine falcon may use riparian areas and inland wetlands for foraging; however, no American peregrine falcons or their nests were observed in the Kilarc and Cow Creek Developments during focused raptor surveys. No other occurrences were documented within a 5-mile radius of the Kilarc and Cow Creek Developments.

Lewis' Woodpecker (Melanerpes lewis) – Special Animal

Lewis' woodpeckers are uncommon, local winter residents in open oak savannah, broken deciduous, and coniferous habitats where they nest in a cavity located in snags or dead branches of live trees. The breeding season occurs from May through July with peak activity occurring in late May and early June. Lewis' woodpecker was observed downstream from the Cow Creek Development along South Cow Creek and may use oak woodland and mixed coniferous habitats in the Kilarc and Cow Creek Developments. There were no previous documented observations of Lewis' Woodpecker within a 5-mile radius of the developments.

Little Willow Flycatcher (Empidonax traillii brewsteri) – SE (Nesting; all subspecies)

The little willow flycatcher is a subspecies of willow flycatcher that is a rare to locally uncommon summer resident in wet meadow and montane riparian habitats. It is most common where there is a lush growth of willows. The peak of nesting season occurs in June and young are hatched and fledged within about 30 days. Breeding habitat for the little willow flycatcher is marginal within the project area, and no little willow flycatchers were observed during surveys or have been reported within a 5-mile radius of the Kilarc and Cow Creek Developments. Occasional little willow flycatchers may forage in riparian habitats found within the Kilarc and Cow Creek Developments.

Mammals

A review of literature, state and federal species lists, and field surveys determined that 12 species of special status mammals potentially could occur in the Kilarc and Cow Creek Developments. Of the 12 species, eight are bats. Sierra Nevada red fox and California wolverine are not considered likely to occur in the Kilarc-Cow Creek Developments as the developments are not within the documented distribution of the species. Two other species, Pacific fisher and ringtail, may occur in the project area as appropriate habitat is available; however, no reported occurrences of either species has been documented within a 5-mile radius. Pacific fisher is discussed in section 3.3.6, *Rare, Threatened and Endangered Species*; ringtail and the eight species of bats are discussed below.

Bats

The silvered-haired bat (*Lasionycteris noctivagans*, SA) may occur anywhere in the Kilarc and Cow Creek Developments, although it is unlikely to be found using project buildings or tunnels. No individuals were observed during surveys and there is one recorded observation within a 5-mile radius of the Kilarc and Cow Creek Developments.

The Yuma myotis (*Myotis yumanensis*, SA) is tolerant of human activity and roosts by day in buildings, trees, mines, caves, bridges, and rock crevices; night roosts are in buildings, bridges, and other man-made structures. The long-eared myotis (*Myotis evotis*, SA) may use mines, caves, and buildings during the day where individuals occupy crevices and fissures; nocturnal roosts are in caves, mines, bridges, buildings, and rock

crevices. Fringed myotis (*Myotis thysanodes*, SA) may occupy valley foothill woodlands, mixed coniferous habitat, and project facilities including the powerhouses and tunnels of both developments. Long-legged myotis (*Myotis volans*, SA) may use bridges, caves, mines, or buildings for nocturnal roosts. Small-footed myotis (*Myotis ciliolabrum*, SA) may use uplands and project facilities (powerhouses and tunnels). The spotted bat (*Euderma maculatum*, CAL SC) roosts in rock crevices, on cliffs, and caves and buildings; within the project area, this species may use structures (powerhouses and tunnels) and mixed coniferous forest. Finally, the pale Townsend's big-eared bat (*Corynorhinus townsendii pallescens*, CAL SC) may occur in the Kilarc and Cow Creek Developments in moist habitats and within project facilities such as tunnels and powerhouses. These species may occur within the facilities of Kilarc and Cow Creek Developments, but no individuals were observed during surveys, and there are no reported observations within a 5-mile radius of the Kilarc and Cow Creek Developments.

Ringtail (Bassariscus astutus) – CFP

The ringtail is a common to uncommon, widely distributed permanent resident in riparian habitats and brushy areas of most forest and shrub habitats at low to middle elevations in California. It nests in rock recesses, hollow trees, logs, snags, abandoned burrows, or woodrat nests. The ringtail may occur in forested area in the Kilarc and Cow Creek Developments; however, no individuals were observed during surveys and there are no reported occurrences within a 5-mile radius of the Kilarc and Cow Creek Developments.

3.3.5.3 Environmental Effects of Proposed Action

General Wildlife Effects

Kilarc and Cow Creek Developments

Noise, lighting, and human activity during all aspects of the Proposed Action at both developments, including constructing and improving access roads would result in temporary disturbance to wildlife species. Species intolerant of disturbance that are mobile enough to flee or avoid the areas of activity, would leave until activity subsides. Activity associated with the Proposed Action may also result in the mortality of non- or minimally mobile wildlife species. Save Kilarc Committee commented that they are concerned about the effects of heavy machinery use during construction activities associated with the Proposed Action on wildlife species.

In general, the effects would be short-term and temporary and not severe enough to affect the survival of a species or population. PM&E measures WILD-2, WILD-3, and WILD-7 would minimize adverse effects resulting from the Proposed Action. According to PM&E measures WILD-1 and WILD-3, the licensee would conduct pre-construction surveys to determine the presence or absence of special status wildlife species, capture and relocate special status species as applicable; avoid or restrict activities as necessary and provide exclusion fencing around construction areas. PM&E measures WILD-1,

WILD-2, WILD-3, and WILD-7 are consistent with recommendations by Cal Fish and Game and DOI.

The licensee proposes to provide environmental training for personnel involved in activities associated with the Proposed Action (PM&E WILD-2). Training would provide personnel with information on special status species potentially present and avoidance or disturbance minimization actions to implement. Training would include descriptions of special status species and the distribution of a brochure or pamphlet containing instruction on careful driving and avoidance of amphibians, reptiles, or mammals in the path of construction vehicles. PM&E WILD-7 implements a speed limit on project roads and temporary access roads while activities are being conducted to minimize injury or mortality to wildlife in roadways. PM&E measures proposed also provide measures to restore and rehabilitate vegetation communities affected by activities associated with the Proposed Action so that wildlife habitat may return as quickly as possible after the cessation of activity.

DOI and Cal Fish and Game have each recommended conditions for license surrender that are consistent with the licensee's PM&E measures WILD-1 through WILD-7 as described in the LSA and more specifically below as they apply to specific species or groups of animals.

Amphibians and Reptiles

The removal of the Kilarc main canal diversion dam and the South Cow Creek diversion dam would result in short-term loss of turtle and frog habitat directly below the dams as a result of the release of sediments from behind the dam, though these immediate areas are not known to be used by foothill yellow-legged frogs. Reduced flows in Hooten Gulch resulting from the proposed removal of the South Cow Creek diversion dam may temporarily adversely affect northwestern pond turtles, foothill yellow-legged frogs, and the potential summer habitat for California red-legged frogs. The discontinuation of Cow Creek powerhouse operations during spring, as proposed, would return Hooten Gulch to a regime of natural ephemeral flow conditions during the season when natural flows are present that subside naturally. This would minimize potential effects on amphibians and turtles from rapid loss of aquatic habitat. Upon removal, the disappearance of backwater pools that have existed at the diversions would result in the loss of suitable pond habitat for other amphibian species and the northwestern pond turtle.

To offset potential adverse effects on amphibians and reptiles, PG&E has developed PM&E WILD-1 and PM&E WILD-2 which include conducting preconstruction surveys and the installation of exclusion fencing around construction areas. Should individuals of any special status species be found, the capture and safe relocation of these amphibians (foothill yellow-legged frog and California red-legged frog) and reptiles (northwestern pond turtles) in construction areas would be implemented. As discussed in the *General Wildlife Effects* section above, the licensee would provide for a biological monitor and construction personnel training to avoid and minimize any actions affecting wildlife including special status amphibians and reptiles. Over the long-term,

foothill yellow-legged frogs would benefit from the expected increase in summer flows to South Cow Creek which would result in increased breeding habitat for the species.

DOI and Cal Fish and Game recommend implementation of the proposed PM&E measures to minimize Proposed Action effects. The conditions recommended by DOI and Cal Fish and Game include pre-construction surveys for amphibians and pond turtles, and implement avoidance and protection actions for any located species. Proposed avoidance and protection actions include capture and relocation of any foothill yellow-legged frogs and pond turtles to appropriate habitat outside the area of disturbance. If California red-legged frogs are located at any time, DOI would be notified and any ongoing work stopped until DOI approves start-up.

Birds

As previously discussed under *General Wildlife Effects*, noise and human activity associated with the Proposed Action at the Kilarc and Cow Creek Developments could result in disturbance to birds including raptors and special status species. Some individuals may temporarily abandon the area.

Because 13 of the special status bird species (white-tailed kite, sharp-shinned hawk, northern goshawk, Swainson's hawk, golden eagle, American peregrine falcon, western burrowing owl, Vaux's swift, rufous hummingbird, loggerhead shrike, hermit warbler, Lawrence's goldfinch, and little willow flycatcher) have not been observed within the Kilarc and Cow Creek Developments, it is unlikely that the proposed activities at Kilarc and Cow Creek would adversely affect any of these special status species. Minor adverse effects on existing potential habitat for these species would occur from the Proposed Action, due to the removal of trees, saplings, shrubs, or other available nesting habitat, especially little willow flycatcher. For non-status bird species that may nest in vegetation communities at the Kilarc and Cow Creek Developments, unavoidable removal of vegetation during the nesting season would result in nest abandonment, direct loss of nests, and the loss of a breeding season for the affected species.

Lewis' woodpecker was observed downstream from the Cow Creek Development along South Cow Creek and may use oak woodland and mixed coniferous habitats in the Kilarc and Cow Creek Developments. As a cavity nesting species, removal of dead standing trees during activities within the nesting season would adversely affect nesting of this species within the Cow Creek Development. Foraging individuals would not be affected by activities as the species is highly mobile and would avoid areas of human or construction activity; foraging habitat would not be affected by activities.

Although not documented in the Kilarc-Cow Creek area, the little willow flycatcher uses riparian habitat, especially thickets of willows; marginal nesting habitat for little willow flycatcher does exist within the project area (South Cow Creek) and the species may forage in riparian habitats in the Kilarc-Cow Creek Developments. The implementation of PM&E BOTA-1 would provide for the preparation and implementation of an MMP for effects on riparian and wetland vegetation due to

disturbance/removal of riparian vegetation resulting from the Proposed Action, particularly riparian areas near the South Cow Creek diversion dam and Cow Creek forebays. The proposed MMP would be developed in consultation with Corps, Cal Fish and Game, and California SWRCB. The proposed MMP would include mitigation areas (e.g., the South Cow Creek diversion dam and Cow Creek forebays), goals, species to be assessed, methodologies, and performance measurement criteria, including a two-year monitoring program after completion of the Proposed Action for riparian and wetland vegetation requiring restoration or mitigation. These proposed measures would help preserve riparian habitat that provides potential habitat for the little willow flycatcher.

Some open-water wildlife habitat would be lost from the dewatering of forebays, intake structures, spillways, and Hooten Gulch. The loss of open water of the Kilarc and Cow Creek forebays would reduce the foraging habitat for wading birds, raptors such as osprey and bald eagles, and aerial foragers such as swallows and swifts that are associated with open water habitat. Save Kilarc Committee commented that the open water of Kilarc reservoir provides habitat for migrant and resident waterfowl, bald eagles, and osprey, and the loss of open water would affect these species. Additional comments of Save Kilarc Committee note that osprey and bald eagles are regularly observed. Although the loss of open water habitat within the project area would be permanent, most of these species are capable of foraging in other habitats, and adequate foraging over perennial creeks would be available for swifts and swallows. Ospreys and bald eagles are known to travel widely to find food and appear to be infrequent users of foraging habitat in the Kilarc and Cow Creek Developments; other sources of open water in the area may suffice as foraging habitat. Therefore, no long-term adverse effects are expected from the loss of open water foraging habitat for bird species including special status species.

To minimize effects of the Proposed Action on bird species including Lewis' woodpecker, little willow flycatcher, osprey, bald eagles, and other raptor species, the licensee has proposed PM&E WILD-3 for pre-construction surveys for raptors and nesting birds as conditions of the license surrender. Surveys for nesting birds would occur if vegetation is scheduled for removal during the breeding season (March 1 – September 1). If active nests of any raptors, special status species, or species protected under the Migratory Bird Treaty Act are observed, avoidance of the area would be implemented along with restricted distances for construction activities until nestlings have successfully fledged. DOI and Cal Fish and Game concur with the PM&E measures as part of the proposed license surrender. In addition, PM&E WILD-2 includes a provision for a biological monitor who would provide training and guidance to construction personnel to ensure that all personnel are educated and aware of the potential for special status species within the project area, species descriptions, and the actions to take upon identification of special status species (stop work, notification of the biological monitor, relocation, etc.).

Mammals

Ringtail is not documented in the Kilarc or Cow Creek Developments, and the Proposed Action would not have an effect on this species. Minor effects on potential habitat for ringtail may occur from disturbance such as noise, lighting, and human activities. PM&E WILD-2 would establish training of construction personnel in special status species and provide a biological monitor who would provide proactive education and awareness of the potential for this species to be in the construction area.

Although none of the special status bat species have been observed in the Kilarc and Cow Creek Developments, the closure and removal of structures or sealing of tunnels associated with the Kilarc and Cow Creek Developments could cause disturbance or direct mortality to bat species that may roost in structures undergoing closure activities.

PM&E-WILD-5 as proposed by PG&E would require pre-construction surveys for bats in the Kilarc and Cow Creek Development tunnels and powerhouses. Surveys would be conducted for deconstruction activities that would occur between March 1 and September 30 when bats are most likely to be present. (DOI recommends surveys between October 1 and February 28 only if known or potential hibernation roost sites would be disturbed.) Surveys would occur as internal and external surveys of tunnels and powerhouses and night surveys in or near facilities with roosting bats. If bats are found using project tunnels, the tunnels would be sealed at both ends to prevent wildlife, especially bats from entering, living, or roosting in the tunnels. PG&E's proposed PM&E WILD-6 would require the installation of one-way exclusion devices on active entry points and would be left in place until all bats are excluded. PM&E WILD-5 and WILD-6 are recommended by Cal Fish and Game and DOI. Commission staff concurs with these resource agency recommendations. As a result, negligible impacts to bat species that may occur within the project area are expected.

Our Analysis

The Proposed Action would result in short-term, minor adverse impacts to wildlife species inhabiting the Kilarc and Cow Creek Developments and vicinity due to disturbance from construction activities, traffic, and human activities associated with the proposed removal processes. Mobile wildlife species would leave areas of activity and could return upon cessation of activity. Mortality of less mobile species of invertebrates, reptiles, and amphibians may occur during removal activities and would result in short-term, minor adverse impacts. Loss of open-water habitat from the dewatering of the 4.5 acre Kilarc and 1-acre Cow Creek forebays would result in the relocation of some species and direct or indirect mortality of other less mobile species as a result of the construction activity or loss of riparian/wetland habitat associated with the forebays. Proposed measures that implement pre-project surveys avoid impacts to sensitive species and habitat to the extent practicable, and employee education and awareness, would minimize impacts to species removal activities associated with the Proposed Action.

Over the long-term, foothill yellow-legged frogs would benefit from the increase in summer flows to South Cow Creek that would result in increased breeding habitat. Over the long-term, populations of wildlife species would be able to sustain their populations despite the potential for some mortality resulting from the Proposed Action.

No significant impacts to any wildlife species are expected from the implementation of the Proposed Action and associated PM&E measures.

3.3.5.4 Environmental Effects of Action Alternative 1

Environmental effects to wildlife resulting from implementation of AA1 would be similar to effects discussed for the Proposed Action under section 3.3.5, *Wildlife*. PM&E measures applicable to wildlife and previously discussed for general wildlife environmental effects would minimize any adverse effects on wildlife. A discussion of specific potential environmental effects by development follows.

Kilarc Development

Effects on wildlife at Kilarc would primarily occur as a result of localized disturbance in the vicinity of the North and South Canyon diversions, canals, and siphons. The open water of the Kilarc forebay would remain and would continue to provide foraging habitat for amphibians, reptiles, mammals and birds. Maintenance of a minimum instream flow in the bypassed reach would provide a more consistent water source and would benefit wildlife, especially amphibians and foraging species. Over the long-term, wildlife in the project area would benefit from the maintenance of water flows and the continued presence of the Kilarc forebay. The forebay has been recognized as providing foraging habitat for species such as osprey and aerial foraging birds. PM&E measures previously discussed in *General Wildlife Effects* under section 3.3.5, *Wildlife*, would minimize any adverse effects on wildlife.

Our Analysis

The effects expected at the Kilarc Development as a result of implementing AA1 would not be different from those expected under the Proposed Action. Action Alternative 1 would minimize the extent of activity, limiting it to the North and South Canyon facilities, so the effects on any wildlife would also be limited. Disturbance from noise, human activity, and construction activity, and some direct mortality to less mobile wildlife species would occur as short-term, minor adverse impacts for areas where activity occurs. Because the Kilarc forebay would be left in place, wildlife species including sensitive species such as osprey and bald eagle would continue to have foraging habitat associated with the open water system and fringe wetlands along the shoreline. Maintaining the Kilarc forebay would provide long-term benefits to wildlife species that regularly use the open water habitat.

Cow Creek Development

Decommissioning the Cow Creek Development would result in disturbance to wildlife species in the vicinity of activities as under the Proposed Action. Foothill

yellow-legged frog and northwestern pond turtle that have been observed in the South Cow Creek bypassed reach and Hooten Gulch may be adversely affected by initial activity; however, over time the foothill yellow-legged frog and northwestern pond turtle would benefit from continuation of flow in the South Cow Creek bypassed reach as in AA1, which would provide long-term enhancements to riparian habitat used by both species.

In response to potential effects on amphibians and reptiles, PG&E proposes PM&E WILD-1 and PM&E WILD-2 that include conducting pre-construction surveys and installing exclusion fencing around construction areas. Should individuals of any special status species be found, the capture and safe relocation of any individuals of amphibians (foothill yellow-legged frog and California red-legged frog) and reptiles (northwestern pond turtles) in construction areas would be implemented. As discussed in *General Wildlife Effects*, under section 3.3.5, *Wildlife*, the licensee would also provide for a biological monitor and construction personnel training to avoid and minimize actions that result in effects on wildlife including special status amphibians and reptiles.

DOI and Cal Fish and Game recommend implementing PG&E's PM&E measures to minimize effects. The conditions recommended by DOI and Cal Fish and Game include pre-construction surveys for amphibians and pond turtles, and implement avoidance and protection actions for any located species. Avoidance and protection actions include capture and relocation of any foothill yellow-legged frog and pond turtles to appropriate habitat outside the area of disturbance. If California red-legged frogs are located at any time, DOI would be notified and any ongoing work stopped until DOI approves start up. No significant impacts to wildlife resources would be expected with the implementation of the proposed mitigation measures.

Our Analysis

No significant impacts are expected from implementation of AA1 at the Cow Creek Development. Environmental effects on wildlife resources resulting from AA1 at the Cow Creek Development would result in general short-term disturbance to species and habitat as previously discussed. Over the long-term, foothill yellow-legged frog and northwestern pond turtle could benefit from the restoration of flow within the bypassed reach of South Cow Creek as a result of riparian enhancement along the reach.

3.3.5.5 Environmental Effects of Action Alternative 2

Environmental effects to wildlife as a result of implementing AA2, which includes decommissioning the Kilarc Development and partial dismantling of Cow Creek Development, would be similar to effects discussed for the Proposed Action in section 3.3.5, *Wildlife*. PM&E measures applicable to wildlife would minimize adverse effects on wildlife. A discussion of specific potential environmental effects by development follows.

Kilarc Development

The loss of open-water habitat for amphibians and reptiles, mammals, aerial foraging birds, waterfowl, and piscivorous species such as osprey and bald eagle would occur with the dewatering and backfilling of the Kilarc forebay. The forebay has been recognized as foraging habitat for species such as osprey and aerial foraging birds. As mobile species, birds that have previously used the open waters of Kilarc forebay would relocate to another water source to forage; no long-term adverse effects to osprey, bald eagles, swallows, and other bird species would result from the dewatering of the Kilarc forebay. Similarly, other wildlife species that forage within or along the shoreline of the forebay or use the forebay would not be adversely affected by the dewatering of the forebay; other sources of open water habitat would be available including the restored Old Cow Creek.

Our Analysis

No significant impacts are expected from implementing AA2 at the Kilarc Development. Environmental effects to wildlife resources resulting from implementing AA2 at the Kilarc Development would result in general short-term, minor disturbance to species and habitat as previously discussed.

Cow Creek Development

As discussed for the Kilarc Development, the loss of 1-acre open water habitat for aerial foraging birds, waterfowl, and piscivorous species such as osprey and bald eagle would also occur with the dewatering and backfilling of the Cow Creek forebay. Similarly, other wildlife species that forage within or along the shoreline of the forebay or use the forebay as a source of water would no long have access to the Cow Creek forebay. However, no long-term adverse effects would result from the dewatering of the forebay, because other sources of open water habitat would be available, including South Cow Creek.

Our Analysis

No significant impacts are expected from implementing AA2 at the Cow Creek Development. Environmental effects to wildlife resources resulting from implementing AA2 at the Cow Creek Development would result in general short-term, minor disturbance to wildlife species and habitat as previously discussed. Over the long-term, foothill yellow-legged frogs and northwestern pond turtles would benefit by continuation of flows to Hooten Gulch.

3.3.5.6 Environmental Effects of No Action

Kilarc Development

Under the No-Action Alternative the wildlife resources, including special status species within the Kilarc Development, would continue under the existing conditions with continued operation of the project. Wildlife habitats would continue to exist and wildlife species would continue their existence with appropriate habitats subject only to

natural disturbances and natural mortality. Wildlife within the Kilarc Development would maintain their populations unaffected by project operations as they are adapted to the habitats currently existing within the project area and are not affected by daily operations of the project.

Our Analysis

Continued operation of the Kilarc-Cow Creek Project under existing conditions (No-Action Alternative) and operational requirements would have no impact on existing wildlife resources within the project boundary. The existence and operation of the Kilarc Development for more than 100 years has resulted in a series of wildlife habitats and wildlife species within those habitats that are adapted to project operations and the resulting current conditions. Natural phenomena, disease and fires would continue to affect wildlife and wildlife habitat independent of continued project operations.

Cow Creek Development

Under the No-Action Alternative, the wildlife resources within the Cow Creek Development would continue under the existing conditions of project operations. Hooten Gulch riparian and wetland plant communities would continue to exist as a result of continued augmented flow, and yellow-legged frog and northern pond turtle would benefit by continuation of flows to Hooten Gulch.

Our Analysis

Continued operation of the Cow Creek Development would not adversely affect the existing wildlife resources, including special status species within the Old Cow Creek and South Cow Creek watersheds. Wildlife species would persist into the future under the existing conditions and would be affected only by natural processes and cycles of disease, predation, and other external forces.

3.3.6 Rare, Threatened, and Endangered Species

3.3.6.1 Affected Environment

Fisheries and Aquatic RTE

Three runs of anadromous salmonids that could occur within the project area are either listed or have been considered for listing under the ESA: (1) the threatened Central Valley steelhead distinct population segment (DPS); (2) the threatened Central Valley spring-run Chinook salmon evolutionarily significant unit (ESU); and (3) Central Valley fall- and late fall-run Chinook salmon ESU, a federal species of concern.

The Central Valley steelhead DPS includes all naturally spawned populations of steelhead within the Sacramento and San Joaquin River Basins (71 *Federal Register* [FR] 834). Critical habitat for Central Valley steelhead was designated September 2, 2005, and includes portions of Cow Creek and its tributaries (70 FR 52488).

Central Valley steelhead is a winter-run species, returning to freshwater in autumn or winter, migrating upstream, and spawning in late winter or spring (Meehan and

Bjornn, 1991 as cited in PG&E, 2009a). Central Valley steelhead mature in the ocean, entering freshwater with well-developed gonads, and spawn shortly after reaching their natal stream. They typically enter freshwater from October through mid-April, although most fish return between November and January. Most spawning occurs from late January into April (McEwan and Jackson, 1996 as cited in PG&E, 2009a). Unlike other Pacific salmon, steelhead are capable of spawning in multiple years before they die. Depending on water temperature, eggs incubate for one and one-half to four weeks before hatching. Optimal temperatures for growth and survival of steelhead fry range from 59 to 64°F, although steelhead have been observed to grow at warmer temperatures in some parts of their range. Central Valley steelhead typically migrate to the ocean after spending their first two years in freshwater. They typically reside in the ocean for one or two years prior to returning to their natal stream to spawn as four or five year-olds (Moyle, 2002, as cited in PG&E, 2009a).

Steelhead have been observed using South Cow Creek both within the bypassed reach and upstream of the South Cow Creek diversion dam. Although the existing fish ladder and the South Cow Creek diversion dam does not meet current standards, steelhead have been observed utilizing this fish ladder to access upstream spawning habitat. Some of the best steelhead spawning habitat has been reported over an area three to five miles upstream of the South Cow Creek diversion (Healey, 1974; Thomas R. Payne & Associates, 1986 as cited in PG&E, 2009a).

The Central Valley fall-run and late fall-run Chinook salmon ESU is designated as a species of concern and includes all naturally spawned populations of fall-run and late fall-run Chinook salmon in the Sacramento and San Joaquin Rivers and their tributaries. Fall-run and late fall-run Chinook salmon have been reported primarily within the South Cow Creek (SHN, 2001, as cited in PG&E, 2009a) portion of the Cow Creek watershed. These runs are considered jointly under the listing, but the project area is believed to support only fall-run Chinook salmon populations.

Central Valley fall-run Chinook salmon historically spawned within the Central Valley floor and foothill reaches of the Sacramento-San Joaquin (Rutter, 1904 as cited in PG&E, 2009a). They currently spawn in low-gradient portions of most Central Valley streams (typically, to an upper limit of 1,000-ft elevation). Fall-run Chinook salmon do not appear to use Old Cow Creek particularly in the Kilarc Development-affected portion of the Old Cow Creek watershed. This is related to the timing of their run during the end of the dry season, which does not coincide with periods of high winter flows that would enable them to negotiate Whitmore Falls downstream of the Kilarc tailrace. Limited opportunities may be presented by earlier than usual storm events. Fall-run Chinook salmon occur in South Cow Creek through Wagoner Canyon (Yoshiyama et al., 2001 as cited in PG&E, 2009a) and have occasionally been observed above the Wagoner Canyon. The absence of Chinook salmon redds above the Canyon in Cal Fish and Game surveys indicates that only a few individual Chinook salmon make it past the canyon, thus spawning upstream of the canyon is probably minimal at this time. It is not known whether they utilize areas upstream of the South Cow Creek diversion dam; they have not

been observed using the fish ladder at the diversion dam. This existing fish ladder does not meet current standards for anadromous salmonids.

Central Valley fall-run Chinook salmon migrate to their spawning grounds in the low-gradient sections of the river after the first series of rains increase stream flow and reduce water temperatures (Vogel and Marine, 1991 as cited in PG&E, 2009a). Central Valley fall-run Chinook salmon spawn soon after they enter their natal streams (Yoshiyama et al., 2001 as cited in PG&E, 2009a) from early October through late December (Vogel and Marine, 1991 as cited in PG&E, 2009a). The preferred stream temperature for Chinook salmon spawning is generally 52°F, with a range from 42 to 56°F (Vogel and Marine, 1991 as cited in PG&E, 2009a). The eggs hatch following a three- to four-month incubation period, and the alevins (sac-fry) remain in the gravel for another two to three weeks (Cal Fish and Game, 1995 as cited in PG&E, 2009a). Once the yolk sac is absorbed, the fry emerge and begin feeding on a variety of terrestrial and aquatic insects (Moyle, 2002, as cited in PG&E, 2009a). All fall-run Chinook salmon fry emerge by early June (Cal Fish and Game, 1995 as cited in PG&E, 2009a) and begin to disperse downstream (Moyle, 2002, as cited in PG&E, 2009a). Suitable temperatures for fry growth and survival range from 55 to 64°F (Moyle, 2002, as cited in PG&E, 2009a). Fry prefer shallow, silty substrate along the stream edge, moving to deeper, swifter water as they mature (Moyle, 2002, as cited in PG&E, 2009a). Juveniles migrate downstream in the spring when flows begin to decline and water temperatures begin to increase. Fallrun Chinook salmon juveniles seldom spend more than three to four weeks in freshwater before migrating downstream toward the Sacramento-San Joaquin Delta (Moyle, 2002, as cited in PG&E, 2009a). In the ocean, these salmon typically remain off the California coast, feed mainly on fish, and grow rapidly (Myers et al., 1998, as cited in PG&E, 2009a).

The threatened Central Valley spring-run Chinook salmon ESU includes all naturally spawned populations of spring-run Chinook salmon in the Sacramento River and its tributaries (70 FR 37160). Critical habitat for Central Valley spring-run Chinook salmon was designated on September 2, 2005 (70 FR 52488), but does not include Cow Creek or its tributaries. The few individual potential spring-run Chinook salmon that have been observed in the project vicinity are believed to be strays from other tributary systems.

Terrestrial RTE

Federally-listed species that do occur or may potentially occur in appropriate habitats within the Kilarc and Cow Creek Developments include one invertebrate, one amphibian, one bird, and one mammal species. There are no known occurrences of federally listed plant species in the vicinity of the project. Unless otherwise noted, the information in this section originates in the Kilarc-Cow Creek Project botanical and terrestrial and aquatic wildlife resources report (ENTRIX, Inc., 2007) contained within the LSA (PG&E, 2009a).

Valley Elderberry Longhorn Beetle (Desmocerus californicus dimorphus) (VELB) – Federally Threatened (FT)

The VELB is associated with various species of elderberry throughout the California Central Valley and foothills (below 3,000 ft in elevation). Shasta County is within the VELB's range, although no critical habitat designated for this threatened species exists in the county. The VELB occurs within riparian vegetation communities where it feeds exclusively on elderberry in both adult and larval stages. Larvae feed internally on the pith of the trunk and larger branches and it appears that they require stems that are greater than 1-in. diameter at ground level. Prior to becoming adults, the VELB larvae chew an exit hole in the elderberry trunk as an exit for the emerging adult. Adult VELB appear to feed externally on the flowers and foliage of the elderberry shrubs.

In 2003, surveys in the Kilarc and Cow Creek Developments were conducted to locate elderberry shrubs considered to be habitat for VELB (with stems greater than 1 in.). The surveys found elderberry shrubs in two locations in the Cow Creek Development: (1) the south side of the South Cow Creek main canal, opposite the canal trail, and (2) near the trail on the steep, inaccessible slope between South Cow Creek main canal and South Cow Creek. At the first location, one elderberry bush was found that had three stems: one less than 1-in. diameter, one about 1-in. diameter, and a third that was about 1.5-in. diameter. One elderberry at the second location had one stem that was less than 1-in. diameter. Though no actual VELB or holes were observed on either plant, both elderberry bushes are considered appropriate habitat for VELB. No documented occurrences of VELB were found within a 5-mile radius of the Kilarc and Cow Creek Developments.

California Red-Legged Frog (Rana aurora draytonii) – FT

The California red-legged frog occurs primarily below 3,500 ft in elevation, although historical records document occurrences up to 5,200 ft in elevation. Critical habitat has been designated for the species about 30 miles southwest of the Kilarc and Cow Creek Developments where the nearest documented occurrence has been reported (in Tehama County).

As an amphibian, the California red-legged frog spends most of its time near water where breeding occurs. The California red-legged frog uses coastal lagoons, marshes, springs, permanent and semi-permanent ponds, ponded and backwater portions of streams, and artificial impoundments. Spawning sites are typically 2.3 to 3.3 ft deep for at least 6.6 ft from the wetted edge, with dense bordering wetland vegetation (cattails, tules, sedges, willows). This species may use ephemeral habitat for spawning. Springs and seeps may provide foraging habitat or refuge. Floating vegetation is used as basking habitat for adults and as foraging habitat for tadpoles. Tadpoles transform in three and one-half to seven months and juveniles are found in slow moving, shallow riffles.

In summer, larger adult individuals are found close to spawning habitat or along deep, quiet pools and creeks with vegetative cover, emergent vegetation, undercut banks, root masses, or burrows in or above banks as secure shelters.

In the Kilarc and Cow Creek Developments, there is no habitat capable of supporting California red-legged frogs, though potential summer habitat exists along Hooten Gulch within 38 ft of its confluence with South Cow Creek. This summer habitat would only be considered as appropriate habitat when or if confirmed spawning habitat was documented within 1 mile of the site on Hooten Gulch.

Northern Spotted Owl (Strix occidentalis caurina) – FT, CAL SC

The northern spotted owl occurs in dense, old growth, mixed conifer, redwood, Douglas fir, and oak woodland habitat with vegetation and tree layers of varying heights and a dense canopy cover of greater than 70 percent. Large trees with cavities or broken tops are preferred nesting sites. Nesting generally occurs from early March through June with a peak in April and May. One brood per year is raised out of a clutch size of one to four eggs (average two). Critical habitat for northern spotted owls has been designated but there is none in the project area.

Spotted owls in the vicinity of the Kilarc and Cow Creek Developments would be considered the California spotted owl, not the northern spotted owl, as the Cow Creek watershed is located south of the Pit River watershed. The Pit River is considered the boundary between these two sub-species. Mixed coniferous forest in the Kilarc and Cow Creek Developments is considered appropriate foraging and nesting habitat, though no spotted owls were observed in the Kilarc and Cow Creek Developments during surveys and there are no documented occurrences within a 5-mile radius of the Kilarc and Cow Creek Developments.

Pacific Fisher (Martes pennant pacifica) – Federal Candidate (FC), CAL SC

The Pacific fisher is an uncommon permanent resident of the Sierra Nevada, Cascade, and Klamath Mountains in California. The Pacific fisher requires large areas of mature, dense forest with snags, and a canopy closure of greater than 50 percent. One to four young develop in the womb over the winter and these mammals are born from February through May. No observations of Pacific fisher were documented during surveys in 2003, though individuals are potentially present in mature, dense forest habitat. It is likely that if present, the Pacific fisher would avoid project facilities and other areas where human activity occurs. There are no reported occurrences of Pacific fisher within a 5-mile radius of the Kilarc and Cow Creek Developments.

3.3.6.2 Environmental Effects of Proposed Action

Fisheries and Aquatic RTE

Kilarc Development

The Proposed Action will restore full natural flows and a seasonal hydrograph to Old Cow Creek between the Kilarc diversion dam and the Kilarc tailrace. The higher

flows restored to the Kilarc Development's bypassed reach under the Proposed Action would result in slightly cooler summer water temperatures and a potential enhancement of the extent and quality of spawning substrate. Water temperatures in the bypassed reach meet criteria for coldwater fisheries under the existing license and would continue to do so. Removal of the Kilarc diversion dam would allow for the release of native gravels stored behind the dam, thereby enhancing downstream spawning habitat.

Our Analysis

The Kilarc Development does not affect flows downstream of the tailrace through the area of Whitmore Falls; therefore, the Proposed Action would have no effect on the ability of steelhead or Chinook salmon to pass upstream of this feature. If steelhead or Chinook are able to pass above Whitmore Falls (see *Fisheries Resources*) approximately 2.7 miles of additional habitat would be available before the fish reach the impassable barrier OC-11. The Proposed Action is not likely to have a significant effect on the amount of available habitat for either steelhead or fall-run Chinook salmon in the Old Cow Creek watershed upstream of the two barriers. However, short and long-term benefits would be associated with the release of native material stored behind the dam, which would enhance downstream spawning habitat.

Cow Creek Development

The Proposed Action will restore full natural flows and a seasonal hydrograph to South Cow Creek between the Cow Creek diversion dam and where flows return to South Cow Creek at Hooten Gulch. Currently, water temperatures above the diversion dam and in the bypassed reach frequently fail to meet criteria for coldwater fisheries under the existing license. The higher flows restored to the Cow Creek Development's bypassed reach under the Proposed Action would result in slightly cooler summer water temperatures and an enhancement of the extent and quality of spawning substrate.

Our Analysis

Under the Proposed Action, water temperatures would be slightly cooler through the bypassed reach; however water temperature may continue to exceed 68°F during low flow summer periods. Several barriers to migration have been identified in the Wagoner Canyon portion of the South Cow Creek bypassed reach. It was estimated that these features are passable at minimum flows of 20-25 cfs. Significant long-term benefits would be associated with the restoration of full natural flows, allowing steelhead and fall-run Chinook salmon to migrate upstream through the bypassed reach during their respective spawning run. Under existing license conditions, steelhead use the fish ladder at the Cow Creek diversion dam to access aquatic habitat upstream of the Cow Creek Development. Removal of the diversion structures would enhance opportunities for both steelhead and Chinook salmon to access habitat in these upstream areas. Short and long-term benefits would occur with the release of native material stored behind the dam, which would enhance downstream spawning habitat.

Terrestrial RTE

The licensee has been involved in informal consultation with DOI since 2002 and was granted non-federal representative status for informal consultation under the ESA by the Commission in a letter dated June 16, 2008. On September 10, 2009, DOI sent a letter to PG&E concurring that the proposed activities were not likely to adversely affect California red-legged frog and the VELB. The letter concluded that no further consultation was necessary unless new information became available.

Whitmore Community Stakeholders submitted comments questioning disturbance to a 100-year old stable habitat that contains 31 special wildlife species, including the bald eagle. Although there are not likely to be direct adverse effects on any terrestrial RTE species under the Proposed Action, PM&E measures WILD-1 and WILD-2 would be implemented to minimize the potential for adverse effects on RTE species and general wildlife species found within the Kilarc and Cow Creek Developments. Pre-construction surveys would provide current information on the possible location of RTE species within the developments. If identified, appropriate measures to reduce potential effects would be implemented for specific species as discussed below. WILD-2 would provide an increased awareness of trained construction personnel, include the presence of a biological monitor to assist with identification of RTE species, implement stop work orders, and notify appropriate agency personnel as necessary. WILD-1 and WILD-2 are consistent with recommendations by Cal Fish and Game and DOI, and are consistent with the California Wildlife Action Plan (Cal Fish and Game, 2007 as cited in PG&E, 2009a).

Valley Elderberry Longhorn Beetle

Potential effects of proposed construction activities to the elderberry shrubs that are the host plant for VELB would be minimized by the implementation of PM&E WILD-4. WILD-4 provides pre-construction surveys for VELB host plants. Protection through avoidance of any elderberry shrubs would protect potential habitat for VELB.

California Red-Legged Frog

Although the California red-legged frog has not been found to occur within the Kilarc and Cow Creek Developments, PG&E proposed PM&E WILD-1 to minimize potential construction activity effects on the California red-legged frog. Pre-construction surveys for California red-legged frogs would provide current information on the presence of the frogs and minimize effects by implementing protection measures that may include relocation of individuals as necessary. In addition, PM&E WILD-2 would provide a biological monitor who would provide training to construction personnel on environmental awareness including identification of special status species including the red-legged frog, avoidance or minimization measures to be implemented including notification of the biological monitor and stop work orders.

Northern Spotted Owl

Although the northern spotted owl is not known to occur in the project area, PM&E WILD-3 proposed by the licensee would provide for pre-construction surveys in

appropriate habitat to determine possible presence of northern spotted owl within the Kilarc and Cow Creek Developments prior to initiation of any proposed activities. PM&E WILD-2 would provide a biological monitor to provide training to construction personnel on environmental awareness including identification of special status species, and avoidance or minimization measures including notification of the biological monitor and stop work orders. WILD-3 and WILD-2 are consistent with recommendations by Cal Fish and Game and DOI.

Pacific Fisher

PG&E proposed PM&E WILD-2 implements a biological monitor to provide training and guidance to construction personnel to ensure that all personnel are educated and aware of the potential for special status species to occur within the project area, their descriptions, and the actions to take upon identification of special status species. In addition, PM&E WILD-7 would implement a posted 15 mile-per-hour speed limit on access and construction roads within the Kilarc and Cow Creek Developments that would reduce the potential for Pacific fisher mortality from fast-moving construction traffic, and is consistent with the recommendations from DOI.

Our Analysis

No direct adverse effects to terrestrial RTE species are expected under the Proposed Action, though short-term adverse effects could occur to potential habitat. Potential summer habitat is available for the California red-legged frog in Hooten Gulch, and VELB habitat (elderberry shrubs) exists near the South Cow Creek main canal at the Cow Creek Development. However, no California red-legged frogs or VELB have been documented within the project area. If the Proposed Action and associated PM&Es WILD-1 through WILD-4 and WILD-7 are implemented, any impacts to the potential habitat or occurrence for RTE species in the project area would be minimized.

3.3.6.3 Environmental Effects of Action Alternative 1

Fisheries and Aquatic RTE

Kilarc Development

Under AA1, the Kilarc diversion dam, canal, and forebay would remain in place. Flows at the diversion dam would be split between the canal and the bypassed reach to support aquatic and recreational resources in the Kilarc forebay and aquatic habitat in the bypassed reach. This alternative would also require installation of a fish ladder and screen at the diversion dam and canal.

Our Analysis

The flow increase under AA1 would enhance nursery habitat available to migratory salmonid fry and juveniles in the bypassed reach of Old Cow Creek, although less so than the Proposed Action. AA1 would have a negligible effect on natural high flows from late fall through spring, similar to the Proposed Action and the No-Action Alternative. The frequency and duration of such flows would not be affected by AA1;

therefore, this alternative would not affect access of steelhead and Chinook salmon to upstream spawning habitat, compared to existing conditions.

Cow Creek Development

Under AA1, the Cow Creek Development would be decommissioned as described in the Proposed Action. The environmental effects on aquatic resources at the Cow Creek Development (particularly within the South Cow Creek bypassed reach) and proposed PM&E measures under AA1 would be the same as described for the Proposed Action (see sections 3.3.3.2, and 3.3.6.2, *Environmental Effects of Proposed Action*).

Terrestrial RTE

No direct adverse effects to RTE species are expected from implementation of AA1, as at the time of this analysis, there are no documented occurrences of any RTE species within the Kilarc or Cow Creek Developments.

Kilarc Development

Short-term minor adverse effects to potential habitat for northern (California) spotted owl and Pacific fisher may occur as potential habitat is present within the Kilarc Development. Implementation of PM&E measures as described for the Proposed Action would be consistent for the proposed activities in AA1.

Cow Creek Development

VELB habitat occurs with the presence of several elderberry shrubs along the South Cow Creek main canal. Loss of VELB habitat could result from activity associated with AA1 and result in unavoidable adverse impacts.

Degradation of or loss of potential summer habitat for the California red-legged frog could occur from the loss of augmented flow to Hooten Gulch due to the removal of the Cow Creek Development resulting in long-term minor adverse impacts to the potential habitat for the California red-legged frog.

Short-term minor adverse effects to potential habitat for northern (California) spotted owl and Pacific fisher could occur as potential habitat is present within the development. Implementation of PM&E measures WILD-1 through WILD-4 and WILD-7 would minimize impacts to RTE species or their habitat under AA1.

Our Analysis

No direct effects to terrestrial RTE species would result of implementing AA1, as there are no known occurrences of RTE species within the developments. Short-term minor adverse effects may occur to potential habitat for Pacific fisher and northern (California) spotted owl as a result of vegetation disturbance or removal necessary for implementing AA1 at both developments. Removal of the Cow Creek Development potentially results in the loss of VELB habitat and direct loss or degradation of potential summer habitat for the California red-legged frog as a result of AA1.

3.3.6.4 Environmental Effects of Action Alternative 2

Fisheries and Aquatic RTE

Kilarc Development

Under AA2, the Kilarc Development would be decommissioned as described in the Proposed Action. The environmental effects on aquatic resources, including steelhead and Chinook salmon, at the Kilarc Development and proposed PM&E measures under AA2 would be the same as described for the Proposed Action (see sections 3.3.3.2 and 3.3.6.2, *Environmental Effects of Proposed Action*).

Cow Creek Development

Under AA2, the Cow Creek diversion dam, canal, and forebay would remain in place and operational. Flows at the diversion dam would be split between the canal and the bypassed reach to support the water rights for ADU and the conduit exempt Tetrick Hydroelectric Project which draw their water rights from Hooten Gulch. Flows adequate to supply about 13 cfs to the Abbott Ditch would be diverted at the Cow Creek diversion dam and the remainder of flow would remain in the South Cow Creek bypassed reach. During summer, flows in the bypassed reach would be slightly higher than under the No-Action Alternative.

Our Analysis

The flow increase under AA2 would enhance nursery habitat available to migratory salmonid fry and juveniles. The relatively low flows under AA2 would not support passage of migratory salmonids past several natural barriers in the Wagoner Canyon portion of the bypassed reach; however, this period does not coincide with the spawning migration periods for steelhead or fall-run Chinook salmon. Natural high flows would be relatively unaffected by AA2 during late fall through early spring when steelhead and late fall-run Chinook salmon are present.

Adult steelhead have been observed in Hooten Gulch under existing license conditions. Under the Proposed Action, the artificial permanent flows through Hooten Gulch downstream of the Cow Creek powerhouse would be terminated. Action Alternative 2 would continue to provide permanent flows of at least 13 cfs through this reach of Hooten Gulch. Under AA2, it is uncertain that adult steelhead could negotiate the low flows in Hooten Gulch below the Abbott Ditch diversion dam without modification of the channel configuration and construction of a fish ladder. An unknown percentage of young steelhead hatched in Hooten Gulch would continue to be susceptible to entrainment into the Abbott Ditch diversion without construction of a fish screen at the entrance to the ditch.

Terrestrial RTE

No direct effects to RTE species would result from AA2 as there are no known occurrences of RTE species within the developments. Short-term minor adverse effects may occur to potential habitat for Pacific fisher and northern (California) spotted owl as a

result of vegetation disturbance or removal necessary for implementing AA2 at both developments.

Kilarc Development

Limited, short-term minor adverse effects to potential habitat for northern (California) spotted owl and Pacific fisher may occur as potential habitat is present within the development. Implementation of PM&E measures as described for the Proposed Action would be consistent for the proposed activities undertaken in AA2.

Cow Creek Development

Summer habitat for the California red-legged frog occurs in Hooten Gulch, and VELB habitat occurs with the presence of several elderberry shrubs along South Cow Creek.

Action Alternative 2 would provide augmented flow to Hooten Gulch from the penstock and tailrace at the Cow Creek Development. As a result, the potential summer habitat for California red-legged frog would be maintained. Maintenance of the potential summer habitat for the California red-legged frog would provide long-term benefit to the frog should the species colonize the area in the future.

No effects to VELB habitat along the South Cow Creek main canal are expected. Activity resulting from the construction of a new fish screen would be limited in area to the entrance of the canal and should not affect existing VELB habitat. Implementation of PM&E WILD-4 would require the initiation of pre-construction surveys for VELB habitat. Surveys would determine the location of any elderberry shrubs within 100 ft of the proposed construction activity at the canal entrance. Avoidance of any elderberry shrubs would be incorporated into construction plans to the extent practicable. The licensee would implement measures provided in the biological opinion³⁰ for VELB if elderberry shrubs were determined to be affected by activity associated with implementation of AA2.

Our Analysis

No direct adverse effects to terrestrial RTE species would result from AA2, though short-term adverse effects could occur to potential habitat for the northern spotted owl, VELB, or Pacific fisher if the Proposed Action is implemented.

³⁰ On May 6, 2010, Commission staff issued the biological assessment to FWS and NMFS. The resource agencies have until September 23, 2010, (135 days) to respond to the Commission with their biological opinion.

3.3.6.5 Environmental Effects of No Action

Fisheries and Aquatic RTE

Kilarc Development

The No-Action alternative would leave all Kilarc Development structures in place and would not alter the distribution of flows through the project-affected reach. Water temperatures would continue to be supportive of both steelhead and Chinook salmon. Significant quantities of good quality salmonid spawning substrate were identified in the bypassed reach below the impassable unnamed falls (OC-11), which would not be changed from existing license conditions.

Cow Creek Development

The No-Action Alternative would leave all Cow Creek Development structures in place and would not alter the distribution of flows through the project-affected reach. Due to natural conditions in the watershed, water temperatures would continue to regularly exceed criteria for coldwater fisheries during the summer in the bypassed reach of South Cow Creek, upstream of the diversion dam, and in Hooten Gulch. Potential barriers to fish passage in Wagoner Canyon typically would be impassable during low flow conditions from July through October; however, higher flows which exist under license conditions from November through late spring would support migration of steelhead and late-fall Chinook salmon through this reach to upstream habitat under the No-Action Alternative. Significant quantities of good quality spawning substrate were identified for both species in the bypassed reach which would continue to be available, particularly at the higher natural late fall and winter flows that would continue to exist under the No-Action Alternative.

Terrestrial RTE

No terrestrial RTE species are known to occur within either development; however, potential habitat exists for RTE species within the Old Cow Creek and South Cow Creek watersheds as previously discussed. Excepting external influences on habitat extent, diversity, and quality, potential habitat for RTE species would persist into the future under the No-Action Alternative. RTE species may colonize habitat within the project area over the long-term as long as habitat continues to exist. The continuation of the Kilarc-Cow Creek Project operations will have no adverse effect on RTE species.

Our Analysis

No direct or indirect adverse effects to fisheries and aquatic or terrestrial RTE species would result from implementing the No-Action Alternative. RTE species may benefit in the long-term from the continuation and protection of potential habitat within the project area.

3.3.7 Recreational Resources

3.3.7.1 Affected Environment

The Kilarc-Cow Creek Project is located in eastern Shasta County in northern California at the southern end of the Cascade Mountain Range about 30 miles east of Redding, California. Millions of acres of public lands in the vicinity of the project offer both developed and dispersed recreation opportunities. Regional recreational use is extremely high due to the large number of recreation resources, unique natural setting, and proximity to urban areas. However, recreational opportunities within the project boundary are limited due to limited access through privately owned lands. Most lands within the project boundary are private lands not open to the general public and PG&E lands that are not easily accessible (e.g., no road access, heavily forested, steep hillsides) which do not have recreation facilities or attributes that draw recreation users.

Kilarc Development

The Kilarc day use area at the Kilarc forebay is the only recreation area at the project where public recreational activity is formalized and facilities are provided. The Kilarc day use area is situated on a flat plateau at the western end of an unpaved access road. The Kilarc forebay has recreational facilities and attributes that recreational users seek. Access to the Kilarc day use area and Kilarc forebay is via access roads that cross private lands (see section 3.3.8, *Land Use*), and is allowed in conjunction with the existing project license.

Under the existing project license, PG&E developed the Kilarc day use area as a recreational facility to provide group picnic areas and fishing access to the Kilarc forebay. There are two picnic areas that can be used year-round on the northeastern side of the forebay. These areas include picnic tables, barbecue pedestals, garbage cans, and two parking areas. Two vault toilets adjacent to the picnic areas are accessed from the picnic areas and the forebay via a short trail. A footbridge is located across the entrance of the Kilarc main canal to provide the public with access around the forebay shoreline. Although some informal hiking likely occurs along the Kilarc main canal diversion dam that extends to the east of Kilarc forebay, this activity is not a PG&E-sanctioned public recreational opportunity and is not part of the Kilarc day use area. Shasta County Ordinance (SCO) bans camping and open fires (SCO section 12.32.120) and motor boating and swimming (SCO section 12.24.160) at the Kilarc forebay to maintain water quality and personal safety.

Fishing at the Kilarc forebay occurs from the shoreline. Cal Fish and Game stocks the Kilarc forebay with hatchery rainbow trout every spring and summer (Cal Fish and Game, 2008 as cited in PG&E, 2009a and PG&E, 2009c). The forebay also supports a brown trout fishery, and large brown trout have been caught in the forebay (see section 3.3.3, *Fisheries and Aquatic Resources*).

Situated on a terrace above the streambed of Old Cow Creek and located about one mile northwest of the Kilarc forebay, the Kilarc powerhouse has a grassy lawn that is occasionally used by the public for informal picnicking and fishing access (PG&E, 2008 as cited in PG&E, 2009a). The Kilarc powerhouse is of some historical and architectural interest to visitors traveling along Fern Road East; however, no interpretive signs are located at the site. PG&E does not provide any formal recreational facilities (i.e., picnic tables or restroom facilities) at the Kilarc powerhouse, but catch-and-release fishing is allowed along the shore of Old Cow Creek. Catchable rainbow trout have been stocked by Cal Fish and Game near the Kilarc powerhouse, and fingerling Chinook salmon and steelhead have been stocked further downstream (PG&E, 2009c).

Recreational Use

During the 2003 relicensing effort, PG&E commissioned a Recreational Resources Report that included a questionnaire study component and an existing use study component to determine the existing recreational use of the Kilarc forebay and Kilarc powerhouse. The 2003 visitor use questionnaire and existing use survey was conducted from Memorial Day through Labor Day in 2003 (including July 4th) within the project boundary and included observations from the Kilarc forebay shoreline and the Kilarc powerhouse.

Out of 135 questionnaires distributed, 45 responses were received (33.3 percent response rate). Out of the 45 visitors who responded, 38 visitors (84 percent) were from Shasta County, California. One visitor originated from Lassen County, California, which is adjacent to Shasta County. Two visitors were from Colusa County, California, and one visitor was from each of the following counties in California: Fresno, Riverside, and Alameda. Shasta County and several commenters note that most of the users of the Kilarc forebay are residents of the local community of Whitmore, California; however, a local nursery/garden comments that many visitors traveling to Shasta County to the gardens also visit the Kilarc recreation area.

The existing use study determined that the most popular recreation activities at the Kilarc forebay are bank fishing (62 percent of visitors), general recreation (20 percent), picnicking (12 percent), and sunning (6 percent). Most of the observed recreation activity occurred in the morning. Table use in the Kilarc day use area was evenly split between morning and afternoon, but group use was predominantly in the afternoon. The questionnaire confirmed that the most common recreation activities at the Kilarc day use area and forebay included fishing, sightseeing, picnicking, wildlife viewing, hiking, and "other activities." Other activities included nature photography, all-terrain-vehicle riding, scouting, and hunting.

About 78 percent of the total visitors at the Kilarc day use area and forebay were observed at the Kilarc forebay shoreline, and about 13 percent of the total visitors were observed at the Kilarc day use area. For the study season, the highest number of vehicles in the study area (130) was observed at the Kilarc day use area, followed by the Kilarc inlet canal area (the pathway to the forebay shoreline leads from the parking area) with 35 vehicles.

Over the course of the existing use study, the highest peak number of people-at-one-time (PAOT) of 25 was observed at the Kilarc forebay shoreline with an average of 5.4 PAOT. The overall peak number of persons observed in the study area was 25 on May 25, 2003 (Memorial Day weekend), with an average of 2.8 observed PAOT. The overall peak number of vehicles observed in the study area was nine on September 1, 2003 (Labor Day weekend), with an average of 3.2 observed vehicles-at-one-time (VAOT).

The Kilarc powerhouse had a peak of six PAOT and an average of 2.8 PAOT. The VAOT peak at the Kilarc powerhouse was four with an average of two VAOT. No specific recreational activities at the powerhouse were recorded during the study.

The Commission Form 80 prepared by PG&E (PG&E, 2009b) for the Kilarc Development for the year 2008 estimates 11,000 annual daytime visits to the Kilarc forebay. The Commission Form 80 also reports the peak weekend average visits to the Kilarc forebay as 300 visits.

Disabled Access

Disabled persons can use the Kilarc recreation facilities because there is fairly wide access across a level area to the forebay shoreline and the picnic areas and restrooms can be accessed from flat terrain and nearby parking (PG&E, 2009f). PG&E recreation facilities similar to those at the Kilarc forebay also exist at Lake Grace, Lake Nora, McCumber reservoir, and North Battle Creek reservoir (all under Project No. 1121). Each of these four PG&E-operated faculties are located at least 45 minutes away (estimated driving time) from the Kilarc forebay. Lake Grace and Lake Nora have fairly wide access across level areas to their shorelines. Much of Lake Nora is surrounded by a road making the shoreline accessible to the disabled. Lake Grace and McCumber and North Battle Creek reservoirs have berms surrounding the reservoirs that can be accessed only cross-country. All of these reservoirs have picnic areas and restrooms that can be accessed from flat terrain and nearby parking (PG&E, 2009f), and Cal Fish and Game currently stocks these four reservoirs with catchable-size trout (Cal Fish and Game, 2009). In addition to PG&E facilities, Shasta-Trinity National Forest and Lassen National Forest both offer a wide range of accessible recreation facilities that are between 20 and 60 miles of the Kilarc forebay. 31

Stewardship Council

On April 6, 2001, PG&E filed for chapter 11 bankruptcy protection that resulted in a Settlement Agreement that included a Land Conservation Commitment by which PG&E Watershed Lands would be subject to conservation easements or be donated in fee simple to public entities or non-profit organizations for the benefit of the public and the creation of the Pacific Forest and Watershed Land Stewardship Council (Stewardship

³¹ Using the Kilarc forebay as a centerpoint, a circle with a 40-mile radius was drawn around the area.

Council) to develop and implement the Land Conservation Program (LCP) (Stewardship Council, 2007). The Stewardship Council's objective for the Kilarc forebay, as stated in the LCP, is to enhance the recreation experience there in coordination with any decommissioning activities. Should the Proposed Action result in removal of the Kilarc day use area as proposed by PG&E, the Stewardship Council would re-evaluate its recommendations for this area. The Stewardship Council also administers a Youth Investment Program that serves to enhance urban parks and recreation areas and provide outdoor recreation opportunities for underserved youth. The Stewardship Council intends, where possible, to pursue opportunities to connect and integrate the land conservation and youth investment programs (Stewardship Council, 2007).

Cow Creek Development

There is no public recreation access at the Cow Creek Development and no public recreation facilities are currently provided at the development (PG&E, 2009a and 2009e). Access to the development is over existing private roads across private lands.

Regional Recreational Resources

Kilarc and Cow Creek Developments

The region surrounding the project provides a variety of recreation opportunities, many of which are located within 60 miles of the project, including fishing, sightseeing, picnicking, wildlife viewing, hiking, swimming, boating, camping, and hunting (PG&E, 2002). PG&E provides public recreational opportunities at its nearby Battle Creek Project (Project No. 1121) that includes McCumber Reservoir, North Battle Creek Reservoir, Lake Grace, and Lake Nora, which are described above. The regional recreational facilities are summarized in Table 19 and shown in Figure 6.

Recreation attractions in the region include Shasta Lake, Whiskeytown Lake, Mount Shasta, Whiskeytown-Shasta-Trinity National Recreation Area, Lassen National Forest, Castle Crags State Park, Pacific Crest Trail, McArthur-Burney Falls Memorial State Park, and streams and rivers (such as Hat Creek and the Sacramento River). Popular fishing lakes include Lake McCloud, Shasta Lake, Iron Canyon reservoir, Big Lake, Baum Lake, and Keswick Lake (PG&E, 2002). Nearby hiking areas include Trinity Divide Country, Pacific Crest Trail, Lassen Volcanic National Park, and the Thousand Lakes Wilderness Area. Shasta County operates several day use areas within driving distance of the project. Hat Creek Park, located about 75 miles east of Redding, California, provides public access to catch-and-release fly-fishing and a day use facility. French Gulch Park, located about 12 miles west of Redding, California, provides a day use area (Shasta County, 2010).

Cal Fish and Game currently stocks several reservoirs in the vicinity of the project with catchable-size trout (Cal Fish and Game, 2009). Stocked reservoirs include Lake Grace, Lake Nora, Iron Canyon reservoir, McCumber reservoir, North Battle Creek Reservoir, Baum Lake, and Shasta Lake (Table 19).

An estimated two to three million visitors each year visit Shasta County to enjoy these recreation resources (USDA-FS, 2003, 2002, and 2000a as cited in PG&E, 2009a). It is estimated that about 6,766,000 visitor recreation days occurred in Shasta County in 1998 (SHN, 2001 as cited in PG&E, 2002). The recreational activities and facilities at these areas that are located within 60 miles of the Kilarc-Cow Creek Project are summarized in Table 19.

Regional recreational use is high due to the large number of recreational resources, unique natural setting, and proximity to urban areas. The demand on recreational resources throughout northern California and within the vicinity of the project is expected to increase over the next 10 to 20 years (PG&E, 2007c as cited in PG&E, 2009a).

Table 19. Recreational facilities within 60 miles of the Kilarc-Cow Creek Project. (Source: PG&E, 2008 and 2009 and Stienstra, 2000 and 1999 as cited in PG&E, 2009a, as modified by Commission staff).

Name	Location	Facilities	Recreational Activities	Approximate Distance to Project
PG&E				
Lake Grace	East of Shingletown off Hwy 44	10 picnic sites	Fishing, picnicking, scenic viewing	20 miles
Lake Nora	East of Shingletown off Hwy 44	10 picnic sites	Fishing, picnicking, scenic viewing	20 miles
McCumber Reservoir	East of Redding off Hwy 44 (between Shingletown and Viola)	7 camping units, 5 walk-in campsites, nearby car-top boat launch	Boating, fishing, camping	31 miles
North Battle Creek	East of Redding, north of Viola	10 campsites, 5 walk-in camp units	Fishing, swimming, non-motorized boating	47 miles

Name	Location	Facilities	Recreational Activities	Approximate Distance to Project
Shasta -Trinit	ty National Forest	t		
Pit River	Northeast of Redding in national forest	Campsites	Camping, fishing, hot springs, swimming	30 miles
Rock Creek	Near Lake Britton in national forest	Primitive campground	Fishing, camping	50 miles
Keswick Lake	Near Redding in national forest	Boat ramp, day use picnic area	Boating, fishing, jet skiing, swimming, water skiing, picnicking	50 miles
Shasta Lake	Near Redding in national forest	14 boat ramps, 12 marinas, 12 campgrounds, lakeshore lodging, 400 houseboat rentals	Boating, water skiing, camping, fishing, jet skiing, swimming, windsurfing	50 miles
Whiskeytown Lake	Near Redding in national forest	Three boat ramps, three campgrounds, picnic areas	Boating, water skiing, jet skiing, fishing, camping, swimming, windsurfing, picnicking	50 miles
Clear Creek	West of Redding in national forest	Primitive campsite	Primitive camping, fishing, swimming	54 miles
Bear Creek	Near McArthur in national forest	None	Fishing	60 miles
Lassen Nation	nal Forest			
Digger Creek	East of Red Bluff in national forest	None	Fishing	40 miles

Name	Location	Facilities	Recreational Activities	Approximate Distance to Project
Manzanita Lake	In Lassen Volcanic National Park	Primitive boat ramp, campground, picnic area	Non-motorized boating, camping, fishing, swimming, picnicking	45 miles
Summit Lake	Near Manzanita Lake in Lassen Volcanic National Park	Campground	Non-motorized boating, camping, fishing, picnicking, swimming, windsurfing	50 miles
Thousand Lakes Wilderness	East of Redding in national forest	None	Fishing, hiking, backpacking	60 miles
Other Recrea	tional Facilities			
Hawkins Landing	West of Burney at Iron Canyon reservoir spillway	10 camping units and a boat ramp	Camping, fishing, swimming, boating	41 miles
Baum Lake	Northeast of Burney near Cassel	Car top boat launch	Waterfowl hunting, fishing, scenic and wildlife viewing	50 miles
Cassel Campground	East of Burney	27 camping units	Camping, fishing	51 miles
Dusty Campground	North shore of Lake Britton	7 camp units	Swimming, fishing	52 miles
Jamo Point	Lake Britton	Boat launch, fishing access area	Fishing, boating, water skiing, swimming	52 miles
Pines Picnic Area	North shore of Lake Britton	10 tables for day-use	Picnicking, nearby fishing and swimming opportunities	52 miles

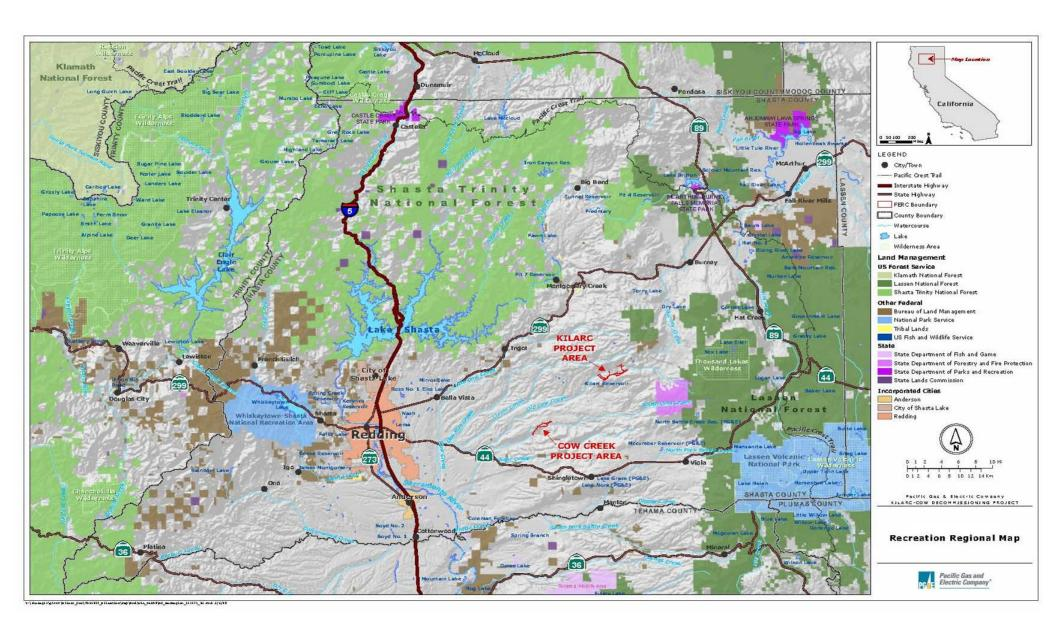


Figure 6. Map of regional recreation areas. (Source: PG&E, 2009a)

3.3.7.2 Environmental Effects of Proposed Action

Kilarc Development

Recreation Opportunities

Under the Proposed Action, the Kilarc forebay would be filled and the picnic tables, site furnishings, and restrooms would be removed. Prior to submitting the LSA, PG&E issued solicitations to interested parties to determine if there were parties potentially interested in operating the Kilarc forebay or Kilarc powerhouse for recreational or historical public use. No applications were received (PG&E, 2009d). PG&E also explored whether a local lake currently closed to public recreation could be made available for future public recreation use, but the private landowner indicated it would not be (PG&E, 2009d). Thus, PG&E has not proposed any PM&E measures for the loss of recreation access and facilities at the Kilarc forebay, which would no longer exist.

The principal effects of the Proposed Action on recreation would occur at the Kilarc forebay where the only developed formal recreation facilities exist at the project. Individuals who have traditionally used the forebay and day use area for recreational activities would not be able to access the forebay and the recreation facilities would no longer exist. Since most of the visitors to the Kilarc forebay and day use area are from Shasta County, California, the loss of the recreational facilities would mainly affect local (Shasta County) residents.

Other comparable recreation areas that provide similar recreational opportunities (Table 19) exist within driving distance of the project. PG&E's Lake Nora and Lake Grace are the closest to the project; however, several commenters note that the drive times to these lakes are about 45 minutes. Such distances would be inconvenient for local residents, especially from the community of Whitmore, and would likely be too far for many recreators to travel. In addition to being far away, many commenters state that the quality of these alternative recreation areas is not as high as the Kilarc forebay. Specifically several commenters state that, when compared to the Kilarc forebay, other sites are either not as accessible (e.g., require a boat), are not as productive of fishing areas, charge entrance fees, or are too muddy.

Under the Proposed Action, the Kilarc powerhouse would be secured and left in place and potential reuse of the structure would be preserved. The informal public use of the Kilarc powerhouse for fishing and other activities would not be restricted as a result of the Proposed Action. No changes to public access are proposed at the Kilarc powerhouse since the public still would be allowed informal access to the grassy lawn area at the Kilarc powerhouse and fishing access below the powerhouse. The Proposed Action resulting in the removal of the Kilarc forebay could affect the recreational use of the powerhouse area since some of the displaced recreationists who generally recreate at the forebay may use the powerhouse area for recreational purposes (i.e., picnicking or bank fishing). Since the powerhouse does not have any developed recreation facilities or

a forebay to attract anglers, the effects of the Proposed Action on the powerhouse area are expected to be minimal.

Many commenters express a desire to maintain the recreation access and facilities at the Kilarc forebay and note the importance and values of the recreation facilities to the community and beyond the local community. Additionally, a petition of 129 local residents was filed requesting the Commission allow someone to operate the project and save the recreational facilities.

Several commenters recommend that PG&E be required to have a recreation survey of the uses of the Kilarc recreation facility conducted by an independent company and designed with input from Shasta County staff, as well as Commission staff, and that an independent assessment be made as to whether there are adequate recreation facilities for existing and future use.

As a condition of the license surrender, several commenters recommend that PG&E provide the county with easements to be determined in coordination with the county, specifically to meet the recreation needs of local residents because of the loss of the Kilarc forebay, in addition to funding for other recreation facilities to assist the county in meeting these local recreation needs.

Our Analysis

The Proposed Action would result in major, long-term, unavoidable adverse impacts to recreation resources at the Kilarc Development since public access and the recreation facilities would no longer exist. The local community and disabled persons that regularly recreate at the Kilarc forebay would be adversely affected due to longer drive times to reach comparable recreation areas and lower quality of alternative sites.

Since the powerhouse does not have any developed recreation facilities or a forebay to attract anglers, displaced recreationists who generally recreate at the Kilarc forebay are not likely to use the powerhouse area for long-term recreational use. The Proposed Action could have negligible effects on the powerhouse area.

Regarding the suggested need for a new recreational use survey, we do not recommend that additional studies be performed because the recreation uses are well documented at the project. PG&E developed a recreational resources report in 2003 when it was beginning its relicensing process for the project and submitted its Commission Form 80 recreation report in 2009.

Regarding suggestions to require PG&E to provide easements and/or funding to other entities to ensure continued recreation opportunities into the future, we do not find this to be appropriate because the Commission's jurisdiction over project lands, and responsibility to seek the ultimate development of recreation resources at the project, would end once the license was surrendered.

Regional Recreation Use

Under the Proposed Action, the removal of the Kilarc forebay could result in increased recreational use of other nearby recreation areas or streams since some of the displaced recreationists who generally recreate at the forebay may seek other nearby recreational opportunities. With many other recreation areas in the vicinity of the project, it is likely that displaced recreation users would seek various alternate locations. Since PG&E's Lake Nora and Lake Grace offer similar recreational opportunities and are relatively close to the project, the recreation use of those facilities may increase.

One commenter notes that if the Kilarc forebay were removed, there would be increased fishing pressure on downstream fish, possibly migrating populations that are being enhanced, and that the displaced fishing pressure may be substantial. Another commenter suggests that recreational users may choose to drive to another recreation area in the vicinity of the project, fish in nearby streams, or find other recreation activities.

Our Analysis

The Proposed Action would have negligible effects on other recreation areas or streams because displaced recreation users, of which there are relatively few, would likely seek various alternate recreation areas, of which there are many.

Disabled Access

The Kilarc recreation facilities are not compatible with ADA guidelines, but some disabled persons are able to use the recreation facilities due to flat terrain and nearby parking. Similar recreational facilities providing access to the disabled do exist within driving distance, and fully ADA-compatible recreation facilities are located within driving distance of the Kilarc forebay. However, the increased drive times to comparable recreation areas that are accessible to the disabled would be inconvenient.

Many commenters express concerns about the effects of the removal of the Kilarc forebay and the recreation facilities at the forebay on disabled access, and state that the day use area is compatible with ADA guidelines and the Architectural Barriers Act. Based on comments from the public, disabled persons use the Kilarc day use area and the forebay for bank fishing and picnicking. Several commenters state that the Kilarc forebay is the only place in Shasta County that a disabled person could catch fish, and that, in addition to being of lower quality, other alternatives are too far away.

Our Analysis

The Proposed Action would result in moderate, long-term adverse impacts to disabled access at the Kilarc Development because, although other facilities providing access to the disabled exist within driving distance of the Kilarc forebay, those facilities would not likely be used by local disabled residents.

Stewardship Council

The Stewardship Council's objective for enhancing the recreation experience at the Kilarc forebay, in accordance with the LCP, would be re-evaluated if the Kilarc day use area were removed. A number of commenters note that the Stewardship Council was charted to achieve, for all PG&E land released to the state, conditions that enable families to teach their children and inner-city youth a relationship to nature and to fish as has occurred at the Kilarc forebay. If Kilarc is decommissioned, the commenters argue that this prime location is lost for the support of inner-city youth.

Our Analysis

The Proposed Action at the Kilarc Development would result in negligible impacts to the Youth Investment Program administered by the Stewardship Council. There are a number of comparable recreation areas located within driving distance of the project that could be used by the Youth Investment Program in its programs for underserved youth, some of which may be more accessible to the public. Additionally, the extent to which this program has used the Kilarc facilities is unknown, and is not expected to be significant.

Cow Creek Development

The Cow Creek Development is not currently accessible to the public and no public recreation facilities are currently provided at the development. Under the Proposed Action, no public access or recreational opportunities would be provided at the Cow Creek Development.

Our Analysis

The Proposed Action would have no effect on recreation resources at the Cow Creek Development because the Proposed Action would not change public access or recreational opportunities at the Cow Creek Development.

3.3.7.3 Environmental Effects of Action Alternative 1

Kilarc Development

Under AA1, the Cow Creek Development would be decommissioned as under the Proposed Action, and the Kilarc Development would be decommissioned with retention and operation of the Kilarc forebay with spillway modifications, Kilarc main canal diversion dam, and main canal. Under AA1, Cal Fish and Game would continue management and stocking of the forebay for a rainbow trout put-and-take recreational fishery. The access road and public facilities at the Kilarc forebay, including access for the disabled, would be maintained. Action Alternative 1 assumes that an interested entity with adequate financial resources would be identified to take over the operation and maintenance of the remaining facilities as well as any required monitoring.

Under AA1, there would be no changes from the current conditions for public access and recreational facilities and opportunities available to the public at Kilarc

forebay. Additional miles of Old Cow Creek above the new fish passage facility proposed under AA1 would be open to anadromous fish, which may result in additional fishing opportunities and/or restrictions by Cal Fish and Game.

Our Analysis

The types of effects on recreation resources expected at the Kilarc forebay as a result of the implementation of AA1 would be the same as current licensed conditions and the No-Action Alternative (see section 3.3.7.5, *Environmental Effects of No Action*) since the recreation facilities would still exist under AA1 and the public still would be able to access the Kilarc forebay. Action Alternative 1 would not result in any effects on public access at the Kilarc powerhouse for informal use. Public access to Old Cow Creek is limited, so any effects related to additional fishing restrictions that may be implemented by Cal Fish and Game as a result of opening additional miles of Old Cow Creek to anadromous fish would be expected to be minimal.

Cow Creek Development

Under AA1, the Cow Creek Development would be decommissioned as proposed under the Proposed Action and the Kilarc Development would be decommissioned with retention and operation of the Kilarc main canal diversion dam, and forebay with spillway modifications. The Cow Creek Development is not currently accessible to the public and no public recreation facilities are currently provided at the development, and AA1 would not change the lack of access or facilities at the Cow Creek Development.

Our Analysis

Action Alternative 1 would have no effect on recreation resources at the Cow Creek Development.

3.3.7.4 Environmental Effects of Action Alternative 2

Kilarc Development

Under AA2, the Kilarc Development would be decommissioned as proposed under the Proposed Action, and the Cow Creek Development would be decommissioned with retention and operation of the South Cow Creek diversion dam and the main canal with an extension through the former forebay area to the penstock intake. The recreation facilities and public access at the Kilarc forebay would cease to exist under AA2. No changes would occur at the Kilarc powerhouse where informal access would continue to be allowed.

Our Analysis

The effects of AA2 on recreation resources at the Kilarc Development would be identical to those described for the Proposed Action (see section 3.3.7.2, *Environmental Effects of Proposed Action*). Under AA2, the recreation facilities and public access at the Kilarc forebay would cease to exist as they do under the current license.

Cow Creek Development

Under AA2, the Kilarc Development would be decommissioned as proposed under the Proposed Action, and the Cow Creek Development would be decommissioned with retention and operation of the South Cow Creek diversion dam and the main canal with an extension through the former forebay area to the penstock intake. The Cow Creek Development is not currently accessible to the public and no public recreation facilities are currently provided at the development, and AA2 would not change the lack of access or facilities at the Cow Creek Development. Additional miles of South Cow Creek above the new fish passage facility proposed under AA2 would be open to anadromous fish, which may result in additional fishing restrictions by Cal Fish and Game.

Our Analysis

Implementing AA2 would have no effect on recreation resources at the Cow Creek Development. Public access to South Cow Creek is limited, so any effects related to additional fishing restrictions that may be implemented by Cal Fish and Game as a result of opening additional miles of South Cow Creek to anadromous fish would be expected to be minimal.

3.3.7.5 Environmental Effects of No Action

Kilarc Development

Under the No-Action Alternative, the Kilarc Development would continue to operate under the same conditions as the existing license. The Kilarc Development would continue to provide public access and recreation facilities at the Kilarc forebay. The project's recreation resources would not change from those described in section 3.3.7.1, *Affected Environment*.

Our Analysis

Implementing the No-Action Alternative would not affect recreation resources at the Kilarc Development. Continued operation of the Kilarc Development and the Kilarc forebay recreation facilities under the No-Action Alternative would continue to provide recreational opportunities for the public.

Cow Creek Development

The No-Action Alternative would result in no change compared to the existing license in public access or recreation facilities at the Cow Creek Development (see section 3.3.7.1, *Affected Environment*).

Our Analysis

Implementing the No-Action Alternative would not affect recreation resources at the Cow Creek Development, as no formal recreation resources exist there.

3.3.8 Land Use

3.3.8.1 Affected Environment

The Kilarc-Cow Creek Project is located in eastern Shasta County in northern California at the southern end of the Cascade Mountain Range, about 30 miles east of the city of Redding, near the rural communities of Whitmore and Millville. The project consists of two hydroelectric developments: the Kilarc Development and the Cow Creek Development. The two developments encompass the Old Cow Creek and South Cow Creek watersheds, respectively. The project occupies property owned by PG&E, or where PG&E has acquired the necessary land rights. Total land within the project boundary is about 184.33 acres, of which 109.70 acres are owned primarily by PG&E (Figure 7 and Figure 8). The total patented area, for the project is approximately 72.76 acres, for which PG&E has written easement deeds for 62.76 acres and prescriptive rights for the remaining about 10 acres. An additional 1.87 acres are held in trust by DOI under the jurisdiction of BIA. The primary land-use activities in the project area consist of cattle grazing on privately owned lands, and commercial timber production on private and state-owned lands. Several small ranches are located in the vicinity of the project (PG&E, 2009c).

Kilarc Development

The Kilarc Development is located in the Old Cow Creek watershed and encompasses about 125.02 acres of project lands. PG&E directly owns 95.50 acres encompassing the Kilarc powerhouse, canal diversion dam, penstock, forebay (reservoir), and main canal (Figure 7). The remaining 29.52 acres are privately-owned lands associated with the spillways, North Canyon Creek and South Canyon Creek canals and diversion dams, and access roads.

Lands in the immediate vicinity of the Kilarc powerhouse and associated facilities include primarily commercial timber harvesting on private and state lands, as well as cattle grazing on private lands (PG&E, 2009c). Sierra Pacific Industries (SPI) owns about 45,000 acres of timber lands adjoining the project in the Whitmore area, and would be impacted through the use of access roads to be used for surrender activities that cross its property. Existing access roads inside and outside of the project boundary connect project features (Figure 7). Wildlife habitat and recreation resources management occurs on state lands.

³² Acreage within the project boundary is derived from exhibit G-2 to G-10 general maps contained in the LSA (PG&E, 2009a).

³³ The patented area is land not owned by the federal government or PG&E, but is held in trust by DOI and under the jurisdiction of BIA.

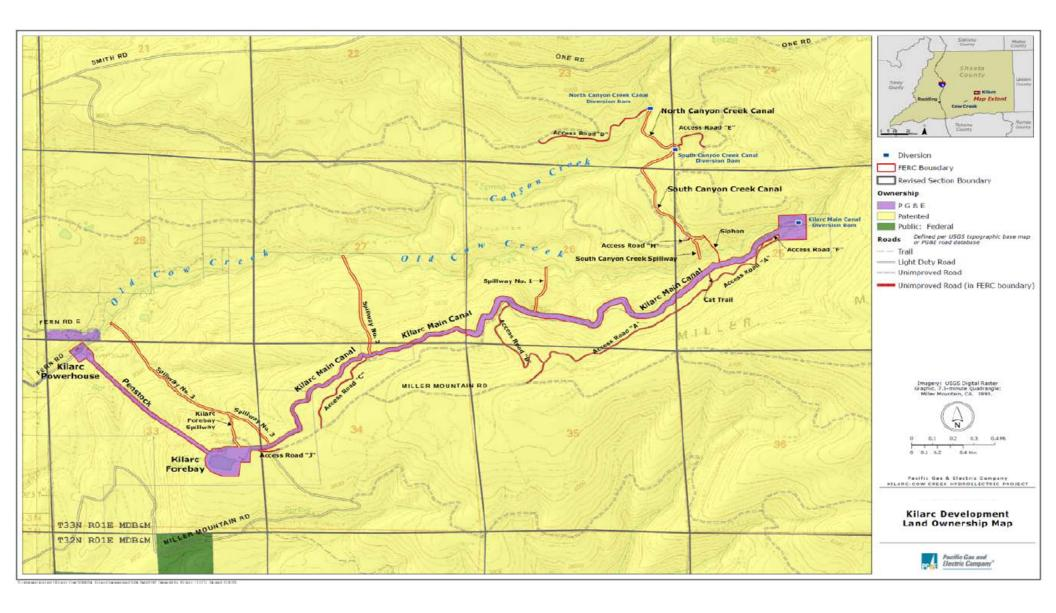


Figure 7. Map showing Kilarc Development land ownership. (Source: PG&E, 2009a)

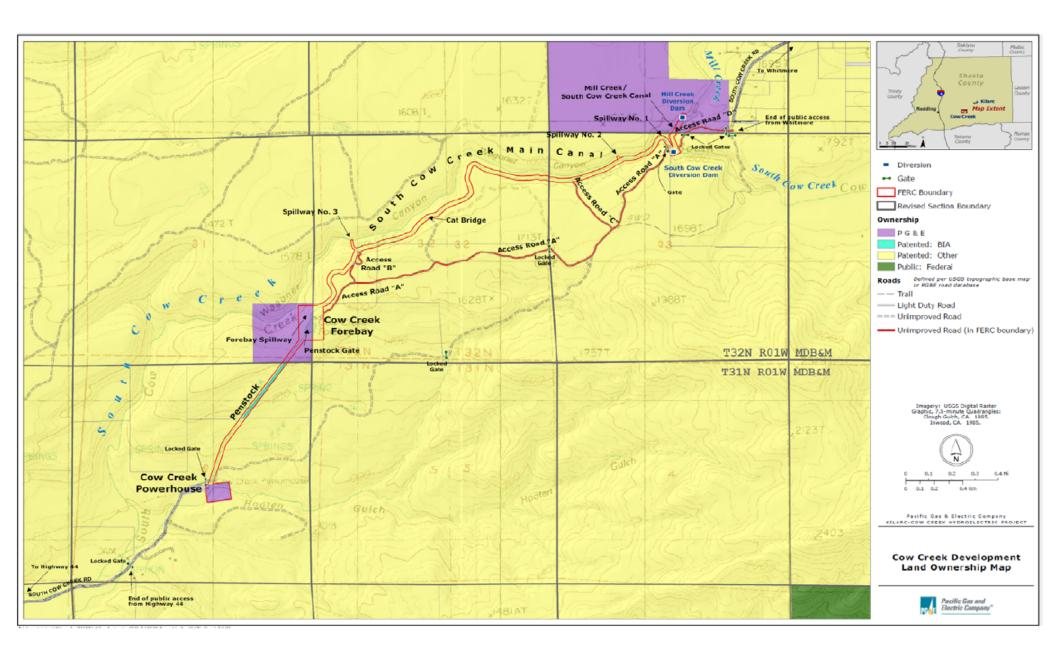


Figure 8. Map showing Cow Creek Development land ownership. (Source: PG&E, 2009a)

Cow Creek Development

The Cow Creek Development is located in the South Cow Creek watershed and encompasses about 59.31 acres of project lands. PG&E directly owns a total of 14.20 acres encompassing the Cow Creek powerhouse and forebay, uppermost end of Mill Creek/South Cow Creek canal, Mill Creek diversion dam, and access road "D" (Figure 8). The remaining 45.11 acres of project lands include: 43.24 acres of privately owned lands associated with the Cow Creek penstock and forebay, South Cow Creek main canal and diversion dam, spillways, and access roads. DOI, under the jurisdiction of BIA, owns 1.87 acres at the Cow Creek penstock. Land uses within the lower watershed are primarily cattle grazing and rural residential, with some private commercial-timber harvesting. Land in the upper watershed is primarily state-owned forest managed for commercial-timber harvesting. Rural residential development occurs along South Cow Creek Road, used for project access. Lands in the immediate vicinity of the Cow Creek Development are primarily used for cattle grazing, private timber production, rural residential development, and an agricultural water diversion.

Waters are diverted below the Cow Creek powerhouse tailrace into Hooten Gulch for non-project related uses. The 110 kilowatt-capacity Tetrick Hydroelectric Project (conduit exempt FERC Project No. 6594), uses water from Hooten Gulch for power generation. The Abbott Diversion (Abbott Ditch) redirects flows pursuant to an adjudication of the watershed throughout the year from Hooten Gulch, and is located a short distance upstream of the Hooten Gulch and South Cow Creek confluence.³⁴ The Abbott Ditch Users (ADU) are an informal association of seven property owners that operate the diversion to supply water for uses including domestic, livestock, irrigation and other agriculture (Figure 9) (PG&E, 2009c and 2009f).

Existing access roads inside and outside of the project boundary connect project features (Figure 8). These access roads are single-lane, gated, unpaved, and largely cross privately-owned land.

177

³⁴ ADU is entitled, as described pursuant to a state court adjudication of the watershed, to divert 13.13 cfs from the natural flow of South Cow Creek.

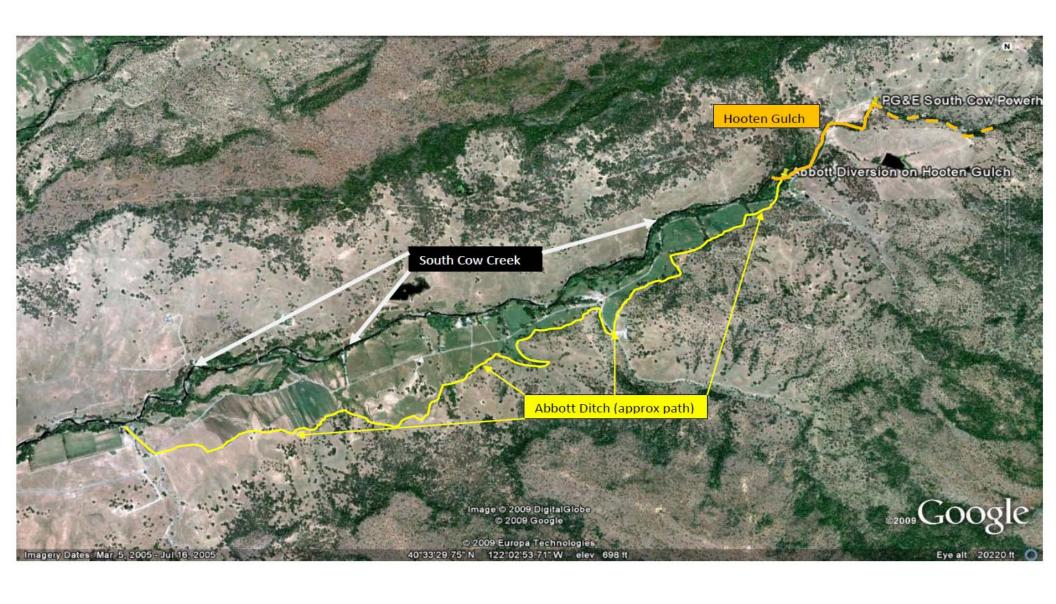


Figure 9. Location of Abbott Diversion on Hooten Gulch and Abbott Ditch. (Source: Tetrick Ranch and ADU, 2009)

Land Use or Land Management Plans, Policies, or Regulations

Shasta County General Plan and Zoning Plan

Relevant local land use plans for the project vicinity are described in the Shasta County General Plan (2004) and Shasta County Zoning Plan (2003). The project is located within the Sierra-North Regional Plan Area of the General Plan. The General Plan includes objectives for preserving agricultural lands and timberlands, as well as protection and provision for open space and recreational resources. The Zoning Plan designates the Kilarc Development as Unclassified³⁵ and Timber Production lands.³⁶ The Cow Creek Development is designated as Timber Production, Exclusive Agricultural, and Unclassified lands.³⁷

PG&E's Land Conservation Commitment

PG&E states that it has, in consistency with the Land Conservation Commitment (LCC)³⁸, promised to preserve and enhance 140,000 acres of licensee-owned lands in perpetuity, as well as the 655-acre Carrizo Plain in San Luis Obispo County, California³⁹ (Stewardship Council, 2007).⁴⁰ In order to achieve the goals set out in the LCC, the

³⁵ Unclassified lands are a holding district until a specific district has been adopted for the property. Permitted uses include agricultural and timber management, open space, and limited residential and mixed uses.

³⁶ Timber Production lands are to preserve lands used for the growing and harvesting of timber. Permitted uses include forest management, grazing, beekeeping, watershed management, and fish and wildlife habitat; hunting, fishing, camping, and recreational uses not involving any permanent improvement of the land or interfering materially with the primary use; and Christmas tree farms.

³⁷ Exclusive Agricultural lands are to preserve lands with agricultural value that have the combination of size and quality to be economically feasible. Agricultural preserves may be created. Permitted uses include agriculture, sale of products grown on the premises, wholesale nursery or greenhouse, forest management, and low-intensity recreation that requires only minor improvements.

³⁸ The LCC makes PG&E Watershed Lands subject to become conservation easements or be donated in fee simple to public entities or non-profit organizations for the benefit of the public and the creation of the Pacific Forest and Watershed Land Stewardship Council to develop and implement the Land Conservation Program (LCP).

³⁹ PG&E included the Stipulation as a supplementary document to its 2003 Proposed Settlement Agreement to clarify outstanding issues stakeholders had with the original LCC, also included as part of the Proposed Settlement Agreement.

⁴⁰ The properties are located in 22 counties and 11 watersheds, primarily in the Sierra Nevada and Cascade Mountain Range watersheds. About half of the lands are generally associated with PG&E hydroelectric facilities.

Stewardship Council was created in 2004 as an independent nonprofit organization and an advisory body to oversee development and implementation of a Land Conservation Program (LCP). The Stewardship Council Board adopted the LCP in 2007 to provide a framework for the specified lands are to be beneficially managed for the community as well as the environment, and also to be consistent with the following six values: protection of natural habitat for wildlife, fish, and plants; preservation of open space; sustainable forestry; agricultural uses; outdoor recreation by the public; and historical values. PG&E has stated that it intends to donate conservation easements or fee title for at least 11,000 acres of land, which includes land inside the project boundary, to public agencies or qualified non-profit conservation organizations for permanent preservation and enhancement (Stewardship Council, 2007).

Cal FIRE Fire and Resource Assessment Program

The California Department of Forestry and Fire Protection (Cal FIRE) has designated portions of Shasta County, including the project area, a State Responsibility Area, which designates Cal FIRE as fiscally responsible for fire response. As required by California Public Resources Code 4201-4204, Cal FIRE has identified and mapped Fire Hazard Severity Zones. The hazard level for the project area is categorized as "Very High" (Cal FIRE, 2007). PG&E's proposed surrender activities related to clearing and piling of vegetative materials on site, and the use of equipment with internal combustion engines, gasoline powered tools, and equipment or tools that produce a spark, fire, or flame in an area designated as being "Very High" fire hazard could pose a wildland fire risk in the project area.

Additionally, during wildfire emergencies in the project area, the Kilarc forebay provides a source of water to aid in the suppression of active wildfires. The Kilarc forebay is accessed by helicopter by Cal FIRE for such needs. The Kilarc forebay is also used by the Whitmore Volunteer Community Fire Company (WVCFC) as a water resource for fire suppression in the immediate area. There are several other water bodies within approximately 15 miles of the Kilarc forebay accessible via helicopter for fire suppression. However, these water bodies are less accessible for Cal FIRE and WVCFC for some areas in the project vicinity in comparison to the Kilarc forebay. Other water bodies include Buckhorn Lake, Silver Lake, Blue Lake, Woodbridge Lake, and Lake Shasta. Wide points along creeks in the area have been used in the past for water collection via helicopter.

3.3.8.2 Environmental Effects of Proposed Action

Kilarc Development

Effects of Proposed Action at Kilarc on Property Rights and Land Ownership inside the Project Boundary

PG&E would retain ownership of the 95.50 acres of project lands it owns at the Kilarc Development until the surrender becomes effective. For the remaining 29.52 acres where PG&E holds either deeded easements or prescriptive rights over private lands for

project facilities and access roads, PG&E would execute one of the following options: (1) for deeded easements, PG&E would provide a quitclaim deed to the private landowner, and (2) where PG&E holds prescriptive rights, those rights would be extinguished automatically by operation of law after PG&E abandons use of the property (PG&E, 2009d). No additional changes to land ownership are expected as a result of the Proposed Action.

PG&E proposes to develop detailed engineering and management plans for implementing the Proposed Action on lands at the Kilarc Development. The proposed disposition of facilities associated with the Proposed Action would include the following mitigation activities to ensure safe use of the project lands, incorporate private landowner concerns, and be consistent with relevant existing land use plans administered by state and local entities:

- North Canyon Creek, South Canyon Creek, and the Kilarc main canal diversion dams would be removed to stop water diversions and to allow for free passage of fish and sediment.
- Some diversion dam abutments and foundations would be left in place to protect stream banks and provide grade control.
- In consultation with affected landowners, the canal segments would be left in place, breached, or filled depending on accessibility to the canal section.
 Structures would be left in place at or below grade level if graded and filled, where feasible. Metal and wood flume structures and overflow spillways would be removed.
- The Kilarc forebay intake would be removed to grade, and the outlet structure to the penstock removed.
- The Kilarc forebay would be drained, filled with excavated bank material, graded for drainage with appropriate erosion control measures, and reseeded with native plants.
- The picnic tables, site furnishings, restroom buildings, and slabs at the Kilarc day use area would be removed. The toilet vaults would be pumped out, backfilled, and abandoned in place.
- The buried siphon, the Kilarc main canal tunnel, and the underground Kilarc penstock would be sealed and left in place as removing the facilities would cause significant environmental disturbance due to the manner in which they were buried. The penstock surge tower would be removed and its opening to the penstock sealed.

⁴¹ A quitclaim deed is a term used to describe a document by which an entity disclaims any interest it may have in a piece of real property and passes that claim to another person.

- The Kilarc powerhouse would be secured and left in place to address safety issues, and to preserve the option for future reuse of the structure.
- Electric generators, turbines, and other equipment would be removed for safety reasons and for possible reuse.

Short-term minor adverse effects are likely to occur from localized stream bank erosion as a result of any diversion dam and canal segment removal, and installation or removal of temporary cofferdams or diversion structures, associated with the Proposed Action. PG&E proposes PM&E measures to minimize any erosion, and would develop detailed design plans with specific provisions to: minimize the potential for on- or off-site landslides; implement bank erosion measures; and implement soil erosion and sedimentation control BMPs developed by the U.S. Department of Agriculture, Forest Service (Forest Service), and published in the *Water Quality Management for Forest System Lands in California, Best Management Practices* (Forest Service, 2000). 42

Access roads at the Kilarc Development transverse lands inside and outside of the project boundary and are held in a combination of PG&E, public, and private ownerships. Equipment needed for activities associated with the Proposed Action may require improvement of existing access roads. However, improvements would be limited to the existing road bed, and consist primarily of surface smoothing and pothole filling with a motor grader. Also, equipment would be relatively small as appropriate for the small size of the project features, and would have limited impacts on existing roads.

Construction equipment would be transported to locations along major project roads and travel under their own power to work sites in order to minimize extensive road improvements, and overall impacts to the associated area. PG&E proposes PM&E measures to minimize any potential erosion and sedimentation from road improvement activities, including the application of BMPs developed by the Forest Service (Forest Service, 2000). Further, PG&E proposes a speed limit of 15 miles per hour on access roads located in the project boundary during activities associated with the Proposed Action to ensure safe vehicle operation and road use. PG&E would leave existing access roads in place inside the project boundary where requested by landowners, scarify and seed the surfaces of any roads to be rehabilitated, and erect barriers or obstacles to limit future access if necessary.

SPI requests that in the event of surrender, the removal of project facilities be conducted promptly and performed in a manner ensuring protection of any project-related SPI resources. SPI requests that all access roads located within and leading to the project be maintained during use by PG&E to SPI's minimum specifications such that SPI can

⁴² The *Water Quality Management for Forest Service System Lands in California, Best Management Practices* (Forest Service, 2000) provides a set of standardized BMPs to protect water quality during the planning and construction of projects, and the decommissioning of roads.

meet obligations to comply with state standards in its forest management activities. SPI's minimum specifications are as follows:

"Roads, landings, and associated drainage structures used by the project proponent need to be maintained in a manner which minimizes concentration of runoff, soil erosion, and slope instability and which prevents degradation of the quality and beneficial uses of water during operations and throughout the access permit maintenance period. Waterbreaks, rolling dips, and drainage culverts need to be structured such that the outlets are kept open to the unrestricted passage of water. Road running surfaces on the permitted access roads need to be treated and maintained as necessary to prevent excessive loss of road surface materials by, but not limited to, rocking, watering, chemically treating, asphalting or oiling. Drainage ditches, drainage structures, and any appurtenant trash racks must be maintained to allow free flow of water while minimizing soil erosion, and action must be taken to prevent failures of cut, fill, or sidecast slopes from discharging materials into watercourses in quantities deleterious to the quality of beneficial uses of water. Where not present, new trash racks should be installed if there is evidence that woody debris is likely to significantly reduce flow through a drainage structure."

NMFS recommends land-use conditions for surrender of the project consistent with PG&E's proposed PM&E measures, and concurs with PG&E's proposed plan for decommissioning of the project works, including disposition of existing and any surrender-related new access roads.

DOI recommends requiring PG&E to prepare and implement a mitigation and monitoring plan (MMP) to include restoration of abandoned or temporary roadbeds, address compaction issues, and require seeding, mulching, and planting. The MMP would be developed in consultation with private landowners where appropriate. The MMP would address erosion of access roads and staging areas, the removal of temporary access roads both during and after the Proposed Action. PG&E would include the development of the MMP as a PM&E measure. Mitigation measures included in the MMP would enhance and work in conjunction with those proposed as part of the erosion and sedimentation control BMPs in the licensee-proposed PM&E measures described above. PG&E further proposes two years of erosion monitoring following removal of the Kilarc main canal diversion dam. Subsequently, it would consult with the resource agencies on the need for possible additional monitoring.

In the Proposed Action, 95.50 acres of project lands at the Kilarc Development would remain in fee ownership by PG&E, and it would have the right to use or sell off this property should it choose to do so. PG&E would relinquish its easement rights to use the remaining 29.52 acres of private and other lands for project purposes. The use of the following measures would effectively mitigate for impacts from activities associated with the Proposed Action on lands inside the project boundary: the development of an MMP, including proposed BMPs for erosion and sedimentation control; a speed limit on access

roads; two years of post-construction monitoring of long-term BMPs within the stream channel, and one year in all other upland construction areas; and restoration of project lands associated with project facilities removal.

Our Analysis

Impacts on local access and recreation land uses from removing the Kilarc forebay and day use area are discussed in section 3.3.7, *Recreational Resources*. All other effects of the Proposed Action on land use in relation to existing conditions within the project boundary would be minor, short-term, and limited to the disposition of facilities, including equipment operation and building of new access roads as previously described. Commission staff agrees that effects would be minimized by implementing the proposed BMPs for erosion and sedimentation control, conducting post-construction monitoring for two years within the stream channel and one year in all other upland construction areas, and the disposition and restoration of any new access roads and staging areas as proposed by PG&E and described above.

PG&E's commitment to develop the DOI-recommended MMP that would include the provisions for access roads, staging areas, and other disturbed areas inside the project boundary would contribute to the minimization of adverse effects. All activities that impact other property owners would be developed in consultation with those affected property owners. Commission staff recommends the inclusion of the MMP as described above. In addition, Commission staff recommends inclusion of SPI's recommended specifications described above for the Proposed Action.

Effects of Proposed Action at Kilarc Facilities on Land Use and Properties Adjacent to the Project

For the Proposed Action, PG&E proposes to build about 0.5 mile of new, temporary access road in 13 segments to gain access to eight canal locations that are otherwise rendered inaccessible by elevated flume structures. The road segments would enable the canal segments to be reached for activities associated with the Proposed Action. The proposed new road segments would be short, begin at an existing road near the canal, and be built only in areas that are already disturbed by logging activities. PG&E would work with relevant landowners to mutually agree on any decisions regarding proposed access across private property (PG&E, 2009a and 2009c). The disposition of any new access roads and staging areas that are created for the Proposed Action would be included in the MMP, as discussed above. SPI's requested minimum specifications, stated above, would be applicable.

Our Analysis

Effects of the Proposed Action at the Kilarc Development on land use adjacent to the project would be minor, short-term, and limited to the disposition of facilities associated with the Proposed Action, as described above for lands inside the project boundary. Commission staff agrees with and recommends those mitigation measures, also described as part of the recommendations for lands inside the project boundary, as proposed by PG&E. PG&E's commitment to develop the DOI-recommended MMP is included, and all activities that impact other property owners would be developed in consultation with those affected property owners. Commission staff recommends the inclusion of the MMP as described above. In addition, Commission staff recommends inclusion of SPI's recommended specifications as previously described.

Consistency of the Proposed Action at Kilarc With Land Use or Land Management Plans, Policies, or Regulations

The Proposed Action at the Kilarc Development would not conflict with the Shasta County General Plan or the Shasta County Zoning Plan. As discussed below, the Proposed Action at Kilarc would require PG&E's Land Conservation Commitment (LCC), as it relates to the Stewardship Council's recommendations for the Kilarc Reservoir Planning Unit, to be revisited and reassessed. The Proposed Action would conflict with Cal FIRE's Fire and Resource Assessment Program.

Pacific Gas and Electric Company's Land Conservation Commitment

Several comments express concern that the Land Conservation Plan (LCP) and the Stewardship Council were chartered to assist PG&E in their 2001 chapter 11 bankruptcy filing. 43 The LCP requires the Stewardship Council, along with PG&E and other interested stakeholders, to develop land conservation and conveyance plans (LCCPs) and use recommendations for PG&E watershed lands associated with the project (PG&E, 2009d). While the formation of the Stewardship Council and the LCP occurred at a similar time as PG&E's scoping for the surrender of the project, the LCP is a management tool that can contribute to the preservation of certain lands in the area. PG&E states in comments that the LCP is meant to articulate general baseline conditions on its watershed lands, and provides a summary-level description only of potential actions to be considered as part of long-term management objectives. The Stewardship Council is a private non-profit foundation established as a result of the Cal PUC's Settlement Agreement (Stewardship Council, 2007). Further, the Stewardship Council has identified a set of potential measures to preserve or enhance the beneficial public values for each objective that are intended to be illustrative in nature, not prescriptive, and that would be amended, deleted, or augmented over time in coordination with future landowners and managers to best meet the objective for the planning unit.

While PG&E's proposal to remove the Kilarc day use area and forebay is not currently part of the LCP's management provisions, implementation of the LCC would not interfere with the Proposed Action because the Stewardship Council would reevaluate the Kilarc Reservoir Planning Units and make recommendations for the LCCP

⁴³ On December 2003, California Public Utilities Commission (Cal PUC) issued its bankruptcy decision in a final order as a Settlement Agreement that required PG&E commit to preserving or enhancing the 140,000 acres of lands associated with its hydroelectric system, and 655-acre Carrizo Plain, as discussed above, in the LCC and specified in both the Settlement Agreement and Stipulation.

that reflect the status and outcome of the Proposed Action, and the terms of any Commission order, in coordination with stakeholders and all interested parties (Stewardship Council, 2007).

Section 3.3.7, *Recreational Resources*, addresses several comments regarding the Stewardship Council's charter for all PG&E land released to the state to achieve conditions where opportunities for children and inner-city youth would include fishing and nature education.

Our Analysis

The Proposed Action would require that the LCP be revisited and reassessed to reflect any changes associated with the Proposed Action's impacts to the Kilarc Reservoir Planning Unit. The Stewardship Council would re-evaluate the Kilarc Reservoir Planning Unit to make recommendations for the LCCP that would reflect any surrender terms. The re-evaluation would provide sufficient mitigation of any negligible impacts to public values for the Kilarc forebay and day use area, given the nature of the LCP, and as discussed in Section 3.3.7, *Recreational Resources*.

Fire and Resource Assessment Program (Cal FIRE)

PG&E acknowledges that the proposed use of construction equipment and temporary onsite storage of diesel fuel could pose a wildland fire risk and conflict with the Fire and Resource Management Program. The greatest fire risk is during the clearing phase, when people and machines are working among vegetative fuels that can be highly flammable. If piled onsite, the cleared vegetative materials also could be ignited by equipment with internal combustion engines, gasoline-powered tools, and equipment or tools that produce a spark, fire, or flame. PG&E proposes PM&E measures to reduce the risk of loss, injury, or death involving fires to people or structures as a result of the Proposed Action to include:

- Earthmoving and portable equipment with internal combustion engines would be equipped with a spark arrestor to reduce the potential for igniting a wildland fire.
- Appropriate fire suppression equipment would be maintained during the highest fire danger period from April 1 to December 1.
- On days when a burning permit is required, flammable materials would be removed to a safe distance of 10 ft from any equipment that could produce a spark, fire, or flame, and the appropriate fire suppression equipment would be maintained and readily available.
- On days when a burning permit is required, portable tools powered by gasoline-fueled internal combustion engines would not be used within 25 ft of any flammable materials.

As described above in section 3.3.8.1, *Affected Environment*, Cal FIRE has identified the hazard level for the project area as Very High. Shasta County, community

stakeholders, landowners, and members of the public comment that the Kilarc forebay is a valuable body of water for fire suppression that is readily accessible to Cal FIRE and to WVCFC. SPI comments that the loss of the forebay as a fire-suppression resource is of great concern to it due to the additional fire risk to its timberlands from implementation of the Proposed Action. Cal FIRE comments that there have been a number of large and small fires in the vicinity of the project, and that due to climate, terrain, forest fuel type, and the inclusion of homes in the wildland urban interface, fires in the area often pose immediate threat to life and property. Cal FIRE indicates that the forebay is a key component to fire suppression, both ground and helicopter, due to its size and location. Cal FIRE does not state indicate that alternative water sources for fire suppression would cause a large increase in response time.

Because decommissioning of the Kilarc forebay would result in the loss of the forebay for fire protection, Shasta County requests that PG&E's surrender be conditioned to provide the County with funds to acquire necessary land and water rights to provide an equivalent source of fire protection for its citizens and property within the County. Cal FIRE does not maintain any records of how often the forebay has been used for fire suppression activities (PG&E, 2009f). WVCFC did not provide any information as to how often it has used the forebay for fire suppression. The loss of the forebay for fire suppression would have some effect on Cal FIRE and WVCFC's ability to fight fires in relation to areas closest to the forebay. However, there are several lakes of similar size or larger within 15 miles of the Kilarc forebay, and wider points along Old Cow and other creeks, which could provide some alternatives water sources.

Our Analysis

Surrender activities would conflict with Cal FIRE's Fire and Resource Assessment Program in an area of Very High fire hazard. PG&E's proposed PM&E measures, as described above would provide sufficient mitigation of the moderate short-term adverse impacts to fire dangers in the project area that would be caused by work associated with the disposition of project facilities.

The distance between the Kilarc forebay and other nearby water resources, while not far in distance and could be accessed for fire suppression, may not be as easily accessible by Cal FIRE and WVCFC as the forebay for areas closest to the forebay. However, with other local substitute water sources available, the removal of the Kilarc forebay would not completely hinder Cal FIRE and WVCFC's firefighting efforts in the area. The availability of alternative water sources for fire suppression provides mitigation for the moderate adverse long-term effect associated with the removal of the Kilarc forebay.

Cow Creek Development

Effects of Proposed Action at Cow Creek on Property Rights, Land Ownership, and Existing Land Use of Properties in the Project Boundary

PG&E would retain ownership of the 14.20 acres of project land it owns at the Cow Creek Development throughout activities associated with the Proposed Action. For the 43.24 acres where PG&E holds deeded easements or prescriptive rights over private lands for project purposes, PG&E would execute a quitclaim deed or prescriptive rights would be automatically extinguished, as described for the Kilarc Development above.

By letters dated March 21, 2008, and July 10, 2009, DOI suggested two options for disposition of the 1.87 acres held in trust by DOI, under jurisdiction of the BIA, that PG&E holds in easement at a portion of the Cow Creek penstock: (1) PG&E would purchase the land in the easement, or (2) PG&E would remove the penstock and restore the land to pre-permit conditions. By letter dated September 4, 2009, PG&E responded that it is exploring the option of acquiring the land rights associated with these 1.87 acres in order to facilitate the disposition of a portion of the Cow Creek penstock as in the proposed surrender plan (PG&E, 2009f). No additional changes to land ownership are expected as a result of the Proposed Action at the Cow Creek Development.

PG&E proposes to develop and implement detailed engineering and management plans for the Proposed Action on lands in use at the Cow Creek Development project facilities. The proposed disposition of facilities associated with the Proposed Action would include the following mitigation measures to promote safety, accommodate private landowner concerns, and to be consistent with adjacent land uses and relevant existing land use plans administered by state and local entities:

- Where feasible and acceptable to the private landowner, structures would be left in place at or below grade level with sediment fill or fill from elsewhere.
- Mill Creek and South Cow Creek diversion dams and appurtenant structures would be removed to stop water diversions and to allow for free passage of fish and sediment.
- Some diversion dam abutments and foundations would be left in place to protect stream banks and provide grade control.
- In consultation with affected landowners, canal segments would be left in place, breached, or filled (or include a combination of these treatments) depending on accessibility to the canal section (see South Cow Creek canal below). Canal metal and wood flume structures and overflow spillways would be removed.
- The South Cow Creek canal would be abandoned in place, with strategic breaching, at the preference of the private landowner on whose property the canal is located. The cross-over flume over this canal would be removed. The

- cat bridge tied into the walls of the South Cow Creek canal would be abandoned in place to allow access across the dry canal.
- Spillways No. 2 and 3 would be modified such that spill height is the same as the canal bottom.
- The Cow Creek forebay would be removed to grade and the outlet structure to the penstock removed.
- The Cow Creek forebay would be dewatered, backfilled with adjacent berm material, graded, and reseeded.
- The South Cow Creek tunnel and the underground Cow Creek penstock would be sealed and left in place because removing these buried facilities would cause a significant environmental disturbance at a significant cost.
- The Cow Creek powerhouse would be secured and left in place to address safety issues, and to preserve the option for future reuse of the structure.
- Electric generators, turbines, and other equipment would be removed for safety reasons and for reuse.
- Hooten Gulch would have the shotcrete armor removed for burial in the tailrace to allow a more natural stream bed for fish passage. Replacement bank stabilization measures would be installed.

Minor short-term adverse effects of the Proposed Action resulting from localized stream bank erosion may be associated with the removal process for the diversion dams due to the installation and removal of any temporary cofferdams, or diversion structures required, and the removal of any canal segments. To minimize any erosion that should occur as a result of the Proposed Action, PG&E proposes PM&E measures that would include development of detailed design plans and specifications with provisions to minimize the potential for on- or off-site landslides, the implementation of bank erosion measures, and soil erosion and sedimentation control BMPs developed by the Forest Service (Forest Service, 2000).

No new access roads are anticipated to be needed for the Cow Creek Development. Current access roads at the Cow Creek Development transverse lands inside and outside of the project boundary that are in a combination of PG&E, public, and private ownerships. Equipment required for the disposition of project facilities associated with the Proposed Action may require improvement to existing roads. Proposed relatively small equipment, impacts to road areas, any improvements, transport of equipment, BMPs, and speed limits are the same as those described above for the Kilarc Development. PG&E would leave existing access roads located within the project boundary at the Cow Creek Development, in place where requested by landowners, perform any necessary road rehabilitation, and erect barriers or obstacles to limit future access.

SPI requests in comments that the removal of project facilities be conducted promptly and performed in a manner ensuring protection of its resources, as described above for the Kilarc Development. Comments from landowners, specifically comments dated October 14, 2009, September 17, 2010, and January 7, 2011express concern over the responsible treatment of private lands by PG&E during disposition of project facilities as described in the Proposed Action.

One landowner suggests that reasonable preventive or proactive measures are needed on his property at the South Cow Creek diversion dam when it is removed, specifically in relation to the re-establishment of a natural bank in front of the north-side retaining wall due to safety and erosion concerns. The landowner also expresses concern that geomorphic analyses should be performed, and improved objectives for infrastructure removal at sensitive sites such as the Cow Creek diversion dam should be executed prior to the development of any plans or specifications. Restoration of full flows and a natural hydrograph has the potential to affect erosion. PG&E proposes monitoring these areas for two years after removal of the diversion dam and implement erosion control measures as needed. This concern is further addressed in section 3.3.1.2 *Environmental Effects of Proposed Action*.

PG&E proposes to consult with each private landowner where structures would be removed to determine the extent of their removal (at or below grade level), and to work toward the development of detailed design plans and specifications for soil erosion and sedimentation control as part of the implementation of the Proposed Action. At that time, all landowner concerns and recommendations would be taken into consideration. Such plans would include PG&E's preparation of detailed plans for specific landowner property and would be developed in consultation with landowners to address any preventive or proactive measures required for South Cow Creek diversion dam decommissioning. Any plans would be developed at such a time after the exact nature of any decommissioning activities have been decided in order to allow for the consideration of any and all surrender requirements, and how such requirements would impact each relevant landowner.

Comments dated January 7, 2011 state that there is a need for an engineering study to be conducted on the portion South Cow Creek Road that is not officially maintained by Shasta County. The study is stated to need inspection of all bridges, analysis of traffic load during any surrender activities, and review and recommendations of any current repair needs. PG&E has stated that it would leave existing access roads located within the project boundary at the Cow Creek Development, in place where requested by landowners, perform any necessary road rehabilitation, and erect barriers or obstacles to limit future access. PG&E proposes to consult with each private landowner on issues regarding private property.

NMFS recommends land-use conditions for surrender of the project's license consistent with PG&E's proposed PM&E measures and expressed support for the Proposed Action. DOI recommends requiring PG&E to prepare and implement a

mitigation and monitoring plan (MMP), which includes measures identical to those stated for the Kilarc Development. The MMP would be developed in consultation with private landowners, where appropriate.

For the Proposed Action at Cow Creek, 14.2 acres of project land would remain in fee ownership by PG&E. PG&E would relinquish its easement rights to use the remaining 43.24 acres of lands for project purposes, returning it to full private ownership. The use of the following measures would effectively mitigate for impacts from activities associated with the Proposed Action on lands inside the project boundary: the development of an MMP, including proposed BMPs for erosion and sedimentation control; a speed limit on access roads; two years of post-construction monitoring of long-term BMPs within the stream channel, and one year in all other upland construction areas; and restoration of project lands associated with project facilities removal.

One individual states, in comments dated October 8, 2009 and October 13, 2009 that the proposed post-monitoring period of two years is too short and has no practical value, either to his lands at the South Cow Creek diversion dam or to the stream bed with respect to the objectives of the resource agencies. PG&E indicates that following two years of monitoring for potential erosion following removal of the South Cow Creek diversion dam, they would consult with the resource agencies on the need for any additional monitoring that may need to be conducted, in conjunction with other federal, state, and local permits. Commission staff concludes that the two years of monitoring, spanning two growing seasons as proposed by PG&E, with the commitment to consult with resource agencies after two years, is a reasonable and sufficient length of time to establish vegetation at the site and to evaluate erosion and sedimentation control measures.

Our Analysis

The minor adverse effects of the Proposed Action at Cow Creek on land use within the project boundary would be short-term in nature and limited to the disposition of facilities associated with the Proposed Action, including equipment operation and building of new access roads as previously described. Commission staff agrees that the effects would be minimized by implementing BMPs for erosion and sedimentation control, and by conducting two years of post-construction monitoring of long-term BMPs within the stream channel and for one year in all other upland construction areas. Additionally, the development of plans in consultation with affected landowners to any preventive or proactive physical measures required for sensitive areas, such as the South Cow Creek diversion dam, prior to activities associated with decommissioning, would provide additional mitigation. Commission staff also recommends inclusion of SPI's requirement to maintain their access roads to minimum specifications. Further, Commission staff recommends that PG&E specifically address any needs to maintain South Cow Creek Road during any surrender activities.

PG&E's commitment to develop the MMP for surrender activities associated with the Proposed Action at the Cow Creek Development that would apply to access roads,

staging areas, and other disturbed areas located within the project boundary, in consultation with all affected property owners, would provide sufficient mitigation to minimize adverse effects on lands impacted by of the Proposed Action.

Effects of Proposed Action at Cow Creek Facilities on Land Use and Properties Adjacent to the Project

No new access roads would be needed for the Proposed Action at the Cow Creek Development on properties adjacent to the project. PG&E proposes to locate one staging area at the main intersection of several access roads on the ridge above the South Cow Creek diversion dam and South Cow Creek main canal. This location is not near the stream and would help minimize potential water quality effects to stream habitat in South Cow Creek. This area is the central point proposed for off-loading and staging construction equipment to avoid heavy truck traffic on the small, less-improved connecting road segments (PG&E, 2009c). PG&E proposes PM&E measures for the Proposed Action identical to those for property located within the project boundary, including BMPs for soil erosion and sedimentation control, and the development of the MMP

SPI requests that all its access roads leading to the project be maintained during use by PG&E to SPI's minimum specifications, as stated above for the Kilarc Development, such that SPI can meet its obligations to comply with state standards in its forest management activities.

Tetrick Ranch and ADU stated in several comments that implementation of the Proposed Action would impede its ability to use flows currently augmented by project operations in Hooten Gulch for a hydroelectric exemption, agricultural land uses, and domestic water supply. In this analysis, Commission staff assumes that the existing points of diversion for ADU and Tetrick Ranch will remain in place and will utilize natural flows from Hooten Gulch when available.

The Proposed Action would end the augmentation of flows to Hooten Gulch downstream of the Cow Creek powerhouse. Under the Proposed Action, the Hooten Gulch would not have sufficient flows to fulfill the ADU water right at the current point of diversion (*See* section 3.3.2.1 Water Quantity). In addition, the Tetrick Hydroelectric Project would not be able to continue to generate if flows from the Cow Creek powerhouse are discontinued. Flows from the Abbot Diversion are used by area farming and ranching operations for flood irrigation on 312 acres of crop and pasture lands. The cessation of flows from the diversion would have a major long-term adverse effect on domestic uses and agricultural uses (crop, pasture, and livestock production). The concerns expressed in comments that removal would result in adverse economic effects to the farming and ranching community in the project area is described in section 3.3.10, *Socioeconomics* for the Cow Creek Development.

Our Analysis

Adverse effects of the Proposed Action at Cow Creek on land use and properties located adjacent to the project, as discussed above, would be minor and short-term in nature, limited to the surrender process for the project, and the result of equipment operation and new staging area locations. Effects would be minimized by implementing BMPs proposed by PG&E including erosion and sedimentation control, post-construction monitoring for two years within the stream channel and one year in all upland construction areas, and the location of the staging area. Development of the MMP, in consultation with all relevant affected property owners, in reference to activities associated with the Proposed Action would mitigate for impacts on access roads, staging, and other disturbed areas located on property adjacent to the project.

The permanent removal of the augmented flows at Hooten Gulch through the Abbott Diversion would have a major long-term adverse effect on adjacent landowners', including Tetrick Ranch and ADU, water availability for domestic and agricultural uses, including farm and ranch lands irrigated by the flows.

Consistency of the Proposed Action at Cow Creek with Land Use or Land Management Plans, Policies, or Regulations

The current use of project lands at the Cow Creek Development do not conflict with any other federal, state, or local use. The Proposed Action at the Cow Creek Development would not conflict with the Shasta County Zoning Plan. The Proposed Action at Cow Creek could conflict with the Shasta County General Plan, and with Cal FIRE's Fire and Resource Assessment Program. As discussed below, the Proposed Action at Kilarc would require PG&E's Land Conservation Commitment (LCC), as it relates to the Stewardship Council's recommendations for the Cow Creek Planning Unit, to be revisited and reassessed.

Shasta County General Plan

The Shasta County General Plan (2004) has no specific policies or guidelines regarding the project facilities and would not result in environmental or land use changes that would conflict with the General Plan. However, the Proposed Action at Cow Creek could conflict with the General Plan's objectives and policies for preserving agricultural land, indirectly, by removing the perennial water supply to the Abbott Diversion.⁴⁴

Our Analysis.

The permanent loss of irrigation water associated with the Proposed Action would have a long-term adverse impact on the Shasta County General Plan's objectives and policies for preserving agricultural land by having a major long-term adverse effect on the agricultural uses of farm and ranch lands irrigated by the Abbott Diversion.

⁴⁴ The objective in the Shasta County General Plan for Agricultural Lands is AG-6, "Protection of water resources and supply systems vital for continuation of agriculture."

Pacific Gas and Electric Company's Land Conservation Commitment

As discussed above for the Kilarc Reservoir Planning Unit, the Stewardship Council has identified a set of potential measures to preserve or enhance the beneficial public values for each objective that are intended to be illustrative in nature, not prescriptive, and that would be amended, deleted, or augmented over time in coordination with future landowners and managers to best meet the objective for the planning unit. The Proposed Action for the Cow Creek Development could conflict with the LCC's current objective to preserve and enhance agricultural uses by removing the flows at the Abbott Diversion. However, implementation of PG&E's LCC would not interfere with the Proposed Action. The Stewardship Council would re-evaluate the Cow Creek Planning Unit to make recommendations to reflect any decommissioning activities, in coordination with stakeholders and all interested parties (Stewardship Council, 2007).

Our Analysis

The permanent loss of this irrigation water would result in the Proposed Action presenting a conflict with the current agricultural use objective for the Cow Creek Planning Unit. The Stewardship Council's re-evaluation subsequent to any surrender process would make specific determinations to identify and manage practices in balance with other uses and values of the area.

Fire and Resource Assessment Program (Cal FIRE)

Activities associated with the Proposed Action at Cow Creek would conflict with Cal FIRE's Fire and Resource Assessment Program through the in the same manner as described above for the Kilarc Development. PG&E's proposed PM&E measures as described for Kilarc also would be employed at Cow Creek to address these conflicts for the Fire and Resource Assessment Program. The impacts caused by the loss of the Kilarc forebay on fire suppression are addressed above as part of the Kilarc Development discussion.

Our Analysis

The Proposed Action could conflict with Cal FIRE's Fire and Resource Assessment Program by piling cleared vegetative material onsite or using equipment with internal combustion engines, gasoline-powered tools, and equipment or tools that produce a spark, fire, or flame in an area of Very High fire hazard. This would cause a minor short-term adverse effect on the fire hazard in the area. PG&E's proposed PM&E measures, stated above for the Kilarc Development, would sufficiently mitigate for these conflicts.

3.3.8.3 Environmental Effects of Action Alternative 1

Kilarc Development

Under AA1, there would be no effect on land uses at the Kilarc forebay area as public access, recreation, and as a water source for fire suppression would be retained. There would be minor short-term adverse effects on land use due to land clearing and

equipment operation for possible construction of temporary access roads to reach some elevated flume structures. The implementation of PG&E's proposed erosion and sedimentation control measures would be appropriate to mitigate for impacts caused by the remaining surrender activities. Otherwise, the effects of this Action Alternative would be identical to those effects described under licensed conditions, or the No-Action Alternative.

Our Analysis

AA1 would maintain the public access and recreation at the Kilarc forebay and day use area, and would retain the existing source of water for fire suppression for Cal FIRE and WVCFC. AA1 would have no effect overall in comparison to the current licensed condition.

Cow Creek Development

Under AA1 the Cow Creek Development would be decommissioned as described in the Proposed Action. The effects of AA1 on land use at the Cow Creek Development, in comparison to the No-Action Alternative, include adverse effects on land use identical to those described for the Proposed Action. AA1 would not provide any measures in addition to those discussed as part of the Proposed Action.

Our Analysis

Under AA1, the effects on Cow-Creek-area land use, in comparison to the No-Action Alternative, would be the same as those described for the Proposed Action.

3.3.8.4 Environmental Effects of Action Alternative 2

Kilarc Development

Under AA2, the Kilarc Development would be decommissioned as described in the Proposed Action. The effects on current land use at the Kilarc Development as a result of implementing AA2, in comparison to the No-Action Alternative, include adverse effects on land use identical to those described for the Proposed Action. The AA2 would not provide any measures in addition to those discussed as part of the Proposed Action.

Our Analysis

Under AA2, the effects on Kilarc-area land use would be the same as those described for the Proposed Action.

Cow Creek Development

Under AA2, there would be no effect on land use at the Cow Creek Development, by continuing augmentation of water flows to Hooten Gulch from the Cow Creek powerhouse to provide artificial perennial flows to the Abbott Diversion. A new owner would upgrade and maintain the main canal structures and overflow spillways. Otherwise, the effects of this Action Alternative would be identical to licensed conditions and the No-Action Alternative.

AA2 would remain consistent with agricultural use, land use and land management plans, policies and regulations within the South Cow Creek watershed for the Cow Creek Development, as discussed for the Proposed Action. The retention of augmented flows to Hooten Gulch from the Cow Creek powerhouse would be in agreement with the goals of the Shasta County General Plan for preserving agricultural lands, and its objective for protection of agricultural water resources and supply systems. In addition, AA2 would not conflict with the Stewardship Council's recommendation to preserve and enhance agricultural uses at the Cow Creek Planning Unit.

Our Analysis

AA2 would result in no adverse impact on land use at the Cow Creek Development by continuing current land uses consistent with Shasta County General Plan objectives and policies for preserving agricultural lands, and the Stewardship Council's recommendation to preserve and enhance agricultural uses at the Cow Creek Planning Unit. Flows would continue to reach Hooten Gulch for domestic and agricultural uses by surrounding landowners. Agricultural irrigation of ranch lands would continue. The disposition of facilities not associated with flows would have a minor short-term adverse impact, in comparison to the No-Action Alternative.

3.3.8.5 Environmental Effects of No Action

Kilarc and Cow Creek Developments

Under the No-Action Alternative, the project facilities would continue to operate under the terms and conditions of the existing license. The existing land use resources within the Old Cow Creek and South Cow watersheds described in section 3.3.8.1, *Affected Environment*, for the Kilarc and Cow Creek Developments, respectively, would be identical to conditions under the project license, with no effect on current land management activities or land uses. The No-Action Alternative would remain consistent with land use or land management plans, policies, and regulations within the project boundary.

Our Analysis

The No-Action Alternative would maintain land use conditions identical to licensed conditions. There would be no disturbance of existing environmental conditions, and there would be no new environmental protection, mitigation, or enhancement measures. Existing project structures would remain in place and operational.

3.3.9 Aesthetics

3.3.9.1 Affected Environment

The project is located in the foothills at the southern end of the Cascade Mountain Range, and encompasses a range of scenery. The Shasta County General Plan (as amended in September 2004), in section 6.8 (*Scenic Highways*) and section 6.9 (*Open*

Space Inventory), states that the project facilities are not located within the viewshed of officially designated or planned scenic highways, and the project area does not appear in Shasta County's Open Space Inventory.

Kilarc Development

Steep, narrow river canyons and densely-vegetated river banks with conifer forests are characteristic of the upper Old Cow Creek watershed of the Kilarc Development. The Kilarc powerhouse is located at 2,580 feet msl elevation, below Miller Mountain on the western slope below Fern Road East. The area surrounding the powerhouse is heavily forested with a steeply-rising landscape. Vegetation density, landforms, and a curvilinear highway limit extended views. The aesthetic of the area shows evidence of human activity, including timber harvesting. Views are not substantially interrupted by the presence of project facilities.

The Old Cow Creek channel is lined with light-colored granite and located on moderately vegetated slopes. The Kilarc powerhouse is constructed of locally quarried stone. Fern Road East crosses over the penstock and passes within 50 ft of the powerhouse, placing the building in the immediate visual foreground. Viewer quality and visual sensitivity of the powerhouse is determined to be moderate from Fern Road East (Figure 10). The Kilarc powerhouse is a visible element in the landscape, but blends with its surroundings due to the local stone materials used in construction. The Kilarc penstock appears as a 50-ft cleared path that rises steeply in a southeasterly direction above Fern Road East, to a ridge, and terminates at the Kilarc forebay.

The forebay area is characterized by steeply undulating landscapes with Jeffrey pine, white fir, and lodgepole pine forests that are broken by outcrops of light-colored granite. From the access road, views are partially blocked due to the higher elevation of the forebay relative to the roadway surface, and the presence of trees along the roadway. The public is allowed access at the forebay, as required by the project's license, and is used as a day use area for picnicking, fishing, and sightseeing. Viewer quality and visual sensitivity of the Kilarc forebay is determined to be moderate from the day use area (Figure 11). The forebay, dam, and day use area do not detract from the area landscape. The forebay, main canal, and main canal diversion dam are relatively small in scale and blend with surroundings. Views of Lassen Peak and Lassen National Forest are possible to the south and east of the forebay area. To the north and west, distant views of the peaks in Shasta National Forest are possible, though partially obscured by vegetation in some places.

PG&E identified key observation points (KOPs) for the Kilarc Development project area from visually-sensitive locations. KOPs are defined as views of project facilities from public travel routes and project-related recreation areas. All project facility operations occur on existing creeks and canals, most of which are located away from major roadways and are not visible from the surrounding area due to steep terrain and dense vegetation. Therefore, only two KOPs were selected for further visual impact analysis. KOP 1 is a point directly north of the Kilarc powerhouse on Fern Road East, a

travel corridor to the project area (Figure 10). KOP 2 overlooks the Kilarc forebay to the northwest from the Kilarc day use area (Figure 11).

The visual impact analysis of each KOP is based on field observations conducted in April 2008. A review of ground level photographs of the project area from the KOPs, and from information contained in PG&E's proposed surrender implementation plan, was qualitative and used the Federal Highway Administration methodology for assessing visual impacts (1988). Each viewpoint was analyzed for its visual quality, defined as a measure of the overall impression or appeal. Viewer sensitivity is defined as the viewer's concern for scenic quality in response to change in the visual resources. PG&E's analysis included a value of high, moderate, or low where:

- "High" defines a landscape with great scenic value. People typically go out of their way to visit areas of high visual quality with high levels of vividness, unity, and intactness. Viewers have substantial concern for the scenic quality of these areas.
- "Moderate" defines landscapes that are common or typical and have average scenic value. They usually lack significant man-made or natural features. Levels of vividness, intactness, and unity are average. Viewers have some concern for scenic quality in response to changes in views.
- "Low" defines landscapes that are below average in scenic value. They often contain visually discordant man-made. Views are typically classified as indistinct, unharmonious, and disjunctive. Levels of vividness, intactness, and unity are low. Viewers have little to no concern for views in these areas.

Additionally, viewer exposure was assessed for each viewpoint by measuring the number of viewers exposed to the resource change, type of viewer activity, duration of their view, speed at which the viewer moves, and position of the viewer. The results of the visual impact analysis for KOP 1 and KOP 2 are described in section 3.3.9.2, *Environmental Effects of Proposed Action*.



Figure 10. KOP 1 is a point directly north of Kilarc powerhouse on Fern Road East, a travel corridor to the project area. (Source: PG&E, 2009a)



Figure 11. KOP 2 overlooks Kilarc forebay to the northwest from the Kilarc day use area. (Source: PG&E, 2009a)

Cow Creek Development

Gently rolling foothills consisting of grasses, oak, and pine trees, with a sparse and scattered overstory are typical of the Cow Creek Development in the lower South Cow Creek watershed. The Cow Creek powerhouse is located at 856 feet msl elevation on South Cow Creek Road. The area surrounding the powerhouse is dominated by rangeland and forested areas adjacent to South Cow Creek. Landscape visibility is limited from the roadway due to the presence of trees and a nonlinear road pattern. There is a limited view of the powerhouse from the private South Cow Creek Road. The powerhouse does not substantially contrast with its surroundings. The Cow Creek powerhouse and forebay are inaccessible to the public due to entrance gates along parts of South Cow Creek Road crossing private property. The visibility of the Cow Creek forebay is obscured from South Cow Creek Road due to an elevation difference. There is no view of the penstock from the paved terminus of South Cow Creek Road.

PG&E did not identify any KOPs for the Cow Creek Development due to topography, vegetation, and the lack of publically-accessible viewpoints for project features.

3.3.9.2 Environmental Effects of Proposed Action

Kilarc Development

PG&E states that several existing project features at the Kilarc Development are visible in the immediate foreground from two visually sensitive locations, KOP 1 (Fern Road East travel corridor) and KOP 2 (Kilarc day use area). It states that no other existing project features are visible from any major vantage points within the project area, and concludes that views of surrounding areas would not be altered by the Proposed Action. The results of the visual impact analysis for KOP 1 and KOP 2 are described below.

Visual Impact Analysis Results for KOP 1

The powerhouse and switchyard are clearly visible from KOP 1 (Figure 10). KOP 1 has moderate visual quality sensitivity because the landscape surrounding the Kilarc powerhouse is typical of the area. This KOP has average scenic value because it contains significant man-made features such as the powerhouse, electric transmission poles, accessory structures, and a paved two-way road. There are natural features, consisting mostly of dense forest to the southeast. The level of vividness, intactness, and unity at this location is average. From the survey information contained within the 2007 PG&E recreational resources report, viewers expressed some concern for scenic quality in response to changes in views.

The current view from KOP 1 (Figure 10) would not change as a result of the Proposed Action. The powerhouse would be left in place to preserve the option for future

reuse of the structure and secured from unwanted entry. The switchyard would be left in place as part of the PG&E transmission system.

Visual Impact Analysis Results for KOP 2

The Kilarc forebay is visible from KOP 2 (Figure 11). KOP 2 has moderate visual quality and viewer sensitivity because only sparse vegetation surrounds the man-made forebay. This KOP has average scenic value because it lacks high-quality landscape and topography that would define a higher quality scenic value. In addition, the level of vividness, intactness, and unity at this location is average. From the survey information contained within the 2007 recreational resources report, viewers expressed some concern for scenic quality in response to changes in views.

The Proposed Action would create a minor adverse impact on the existing visual character of the forebay site in short-term during implementation by altering current views from KOP 2. The Kilarc forebay would be drained and re-vegetated, the canals and diversions dewatered, and the picnic area and restroom facilities removed. However, the forebay area would return to a more natural setting, with revegetation consisting of native plants creating visual compatibility with surrounding forest and vegetation cover. Following implementation of the Proposed Action, the Kilarc forebay would no longer be accessible to the public as required by the project license.

Several comments state that scenic views for vistas are exceptional at the Kilarc day use area, and that similar ease of access for youth, seniors, and the handicapped are rare at other reservoirs in California. Further, comments state that type of views from other areas can not take the place of those currently available at the forebay. Termination of the project license would mean that public access to the site would no longer be available. Since the right of public access is only present as part of the existing license, any surrender would cease the forebay being a public visual resource.

Sightseeing and scenic views are possible from other recreational areas within proximity to the project area. Some of these areas and their distances from the project include:

- McMullin Mountain and LaTour Butte in LaTour Demonstration State Forest, located 6 miles east of the Kilarc forebay, offer 360 degree views of the surrounding area, including Mount Shasta.
- PG&E's Lake Grace day use area is 20 miles.
- PG&E's Lake Nora day use area is 20 miles.
- Baum Lake is 50 miles.
- Big Lake is 67 miles.

Our Analysis

There would be a minor long-term adverse effect on aesthetic resources at KOP 2 caused by removal of the Kilarc forebay under the Proposed Action. However, public

access rights required under the current license would cease with any surrender activity. The site has moderate visual quality, and moderate viewer sensitivity, but is currently used by the public. KOP 2 has average scenic value because it lacks high-quality landscape and topography that would define a higher quality scenic value. Alternative sightseeing and scenic views are possible from other recreational areas within proximity to the Kilarc project area.

Cow Creek Development

The aesthetic analysis of the Cow Creek Development indicated that no project features are observable from visually-sensitive locations or key observation points. Views are limited by topography, vegetation, and lack of public access to the development and powerhouse.

ADU states in several comments that individual landowners at the Cow Creek Development requested that effects on aesthetic aspects of riparian habitat supported by Abbott Ditch irrigation practices be addressed. Under current conditions, limited aesthetic features such as riparian habitat associated with the artificial flows are visible to landowners. The Proposed Action would end such flows, and limit views to periods of natural stream flow. The loss of these views would constitute a minor long-term adverse effect due to the seasonal nature of this loss and to the private nature of the views. The Proposed Action would cause a minor long-term adverse effect to private views of the riparian habitat aesthetic features at the Cow Creek Development.

Our Analysis

Under the Proposed Action, there would be a minor long-term adverse affect on aesthetic views of riparian habitat supported by the Abbott Ditch irrigation. While there would be an effect on aesthetic resources in the area, the effect would be limited to private landowner property that is not accessible by the public. The views would be possible, but limited to any supported by natural stream flows in the area.

3.3.9.3 Environmental Effects of Action Alternative 1

Kilarc Development

Under AA1, there would be no adverse effect on the Kilarc forebay and KOP area. The forebay would be retained along with public access. The existing visual and aesthetic resources would remain unchanged. Otherwise, the effects of this Action Alternative would be identical to licensed conditions and the No-Action Alternative.

Our Analysis

Action Alternative 1 would result in no adverse effects at the Kilarc Development on aesthetics. No change would occur at this site, and all existing views of the Kilarc forebay and other landscapes viewable from the site would be retained.

Cow Creek Development

Under AA1, the Cow Creek Development would be decommissioned as described in the Proposed Action. However, there are no current observation points identified as part of the Cow Creek Development. Most facilities associated with the Cow Creek Development are not accessible to the public, and any adverse effects on aesthetic resources would occur on private lands.

Our Analysis

Under AA1, there would be a minor long-term adverse effect to private views of the riparian habitat aesthetic features at the Cow Creek Development. The effects would be the same as those described for the Proposed Action. This would include the adverse impact to the riparian aesthetic associated with the Abbot Diversion.

3.3.9.4 Environmental Effects of Action Alternative 2

Kilarc Development

Under AA2, the Kilarc Development would be decommissioned as described in the Proposed Action. There would be effects on aesthetics as a result the cessation of public access rights at the Kilarc forebay and day use area. The Kilarc forebay would be removed and other sightseeing-opportunities would not be as accessible to the public.

Our Analysis

Under AA2, there would be a minor long-term adverse impact on aesthetic resources at the Kilarc Development. The effects on Kilarc area aesthetics would be the same as those described for the Proposed Action. There would no longer be licensemandated requirements for public access to this area, thus making aesthetic views less available.

Cow Creek Development

Under AA2, augmented flows would continue and the riparian aesthetic associated with flows in Abbott Ditch would be maintained at the Cow Creek Development. Otherwise, the effects of this Action Alternative would be identical to licensed conditions

Our Analysis

AA2 would have no adverse effect on the aesthetic views associated with the riparian habitat on private lands. The effects would be identical to current conditions under the project license.

3.3.9.5 Environmental Effects of No Action

Kilarc and Cow Creek Developments

Under the No-Action Alternative, the Kilarc-Cow Creek Project and project facilities would not be surrendered, and would continue to operate under the terms and conditions of the existing license. The existing aesthetic resources within the Old Cow

Creek and South Cow Creek watersheds described in section 3.3.9.1, *Affected Environment*, for the Kilarc and Cow Creek Developments, respectively, would remain. The existing physical features of Kilarc and Cow Creek facilities on the landscape would be maintained in their current licensed condition and project operations would not impact the aesthetic resources located within the Kilarc-Cow Creek Project boundary.

Our Analysis

The No-Action Alternative would have no adverse effects on aesthetic resources at the Kilarc-Cow Creek Project different from licensed conditions. There would be no disturbance of existing environmental conditions, and there would be no new environmental protection, mitigation, or enhancement measures. Existing project structures would remain in place and operational.

3.3.10 Socioeconomics

3.3.10.1 Affected Environment

Kilarc and Cow Creek Developments

Power Generation

In 2007, California's electrical energy generation, excluding net energy imports, was 210,330 million kWh. Of this total, hydroelectric generation accounted for about 12.8 percent of all generation. The remaining 87.2 percent of electrical energy generated in 2007 was derived from gas (56.3 percent), nuclear (17.0 percent), geothermal (6.2 percent), wind (2.7 percent), biomass (2.6 percent), coal (2.0 percent), solar (0.32 percent), and oil (0.05 percent) (California Department of Finance [DOF], 2009a).

Governmental and utility-owned in-state hydroelectric generation facilities produced 98.4 percent of all hydroelectric generation, and the remaining 1.6 percent was produced by commercial in-state hydroelectric facilities (California DOF, 2009a).

The Kilarc-Cow Creek Project had an estimated average annual energy production of 31.1 million kWh (19.1 million kWh by the Kilarc powerhouse and 12.0 million kWh by the Cow Creek powerhouse) over a 25-year period from 1977 to 2001.

Population and Housing

The Kilarc-Cow Creek Project is located in Shasta County, California, near the community of Whitmore and about 30 miles east of Redding. The Shasta County population in January 2009 was 183,023, and is projected to expand to 331,724 by the year 2050 (California DOF, 2009b). About 50 percent of Shasta County's population resides in the city of Redding (population 90,898).

Redding, bisected by the Sacramento River and a growing center of commerce and industry, has increased in population by about 11.5 percent since 2000 (U.S. Census

Bureau, 2008a). No U.S. Census data exist for the nearest community of Whitmore, but it is estimated that about 800 families live there.⁴⁵

Shasta County has 76,381 housing units (U.S. Census Bureau, 2008c), of which about 91 percent are occupied, with 64.6 percent owner occupied.

Employment and Income

The largest employment sectors in Shasta County are retail trade, state and local government, and health care and social assistance (U.S. Census Bureau, 2009). Employment is primarily comprised of wage and salary employment (75 percent in 2007), followed by nonfarm proprietors (24 percent) and farm proprietors (1 percent).

At the project, PG&E employees are onsite daily at the powerhouses during the work week and once a week (or more often if problems exist) at the waterways. About 15 PG&E employees operate and maintain the project, but between two and 50 PG&E employees are at the project on any given day. PG&E employees who work at the project are not based locally, but rather reside in the town of Manton in Tehama County, and farther away.

In addition to employment at the project, project area lands support other economic activity and employment related to timber production, agriculture, cattle ranching and grazing, recreation, conservation, transportation, and hydroelectric power generation.

The sectors with the largest contributions to income in 2007 for Shasta County are similar to those with the largest employment contributions, and include state and local government, health care and social assistance, retail trade, and construction (U.S. Bureau of Economic Analysis, 2009a and 2009b). Total personal income (TPI) increased 4.3 percent in Shasta County between 2006 and 2007, the latest year the data are available. Over the same period, California's TPI increased 5.2 percent, while across the United States the increase was six percent. Per capita personal income of \$32,543 in Shasta County was much lower in 2007 than in both California (\$41,405) and the United States (\$38,615). Shasta County's share of TPI from net earnings of economic activity in 2007 was 57 percent compared to 68 percent for both California and the United States. Most of the difference is due to a higher share of personal current transfer receipts in Shasta County compared to California that include such payments as unemployment compensation, social security, and retirement payments, as well as other similar types of income (U.S. Bureau of Economic Analysis, 2009c).

Agriculture, Forest Products, and Recreation Industries

Agriculture—Even though agriculture accounts for one percent of employment in Shasta County, agriculture continues to serve as a critical segment of the county economy (Shasta County General Plan, 2004). Agriculture in Shasta County was valued at

⁴⁵ Resident L. Carnley, employed by Children and Family Services, in Scoping Comments.

\$74 million in 2008. Field crop acreage is primarily in hay (including grass, alfalfa, Timothy, and other) and pasture (irrigated, improved, and rangeland). Wild rice and mint are also cultivated in the county (Shasta County, 2008). The Shasta County General Plan notes that the South Cow Creek valley contains lands classified as prime agricultural lands and may be suitable as irrigation cropland or pasture.

The ADU, an informal association of seven property owners, operates an agricultural diversion in Hooten Gulch known as the Abbott Diversion, providing water for domestic, livestock, and irrigation use on the South Cow Creek bottomlands. The diversion is located a short distance upstream of the confluence of Hooten Gulch with South Cow Creek. Water is conveyed about 4 miles down valley from the Abbott Diversion by gravity flow in an unlined ditch. The main canal laterals and turnouts irrigate about 312 acres by flood irrigation. ADU is entitled, as described pursuant to a state court adjudication of the watershed, to divert 13.13 cfs from the natural flow of the east channel of South Cow Creek.

Forest Products—Maintaining timber operations and preservation of valuable timberlands are important to the economic base and the natural resource values of Shasta County. Private timberland owners range from large corporations to operators of small woodlots and Christmas tree farms (Shasta County General Plan, 2004). Timber and other forest products contribute about the same to the Shasta County economy as field crops and livestock, with production in 2008 valued at \$56.85 million. This value is down from \$67.4 million in 2007, due to the fall in the price of timber (production actually increased in 2008) (Shasta County, 2008).

Recreation —Although recreation is not typically classified as a separate industry sector in economic statistics, recreation-related spending also contributes to the economy of Shasta County. There are extensive recreation opportunities in Shasta County at federal and state recreation areas such as Lassen National Park, Whiskeytown National Recreation Area, Shasta Lake, McArthur-Burney Falls Memorial State Park, and Shasta-Trinity National Forest. These sites as well as locally and privately managed sites include reservoir recreation areas that offer boating, fishing, swimming, camping, and picnicking, among other activities. Recreation opportunities contribute to the local economy by attracting visitors to Shasta County who spend money at local businesses such as hotels, restaurants, and retail stores.

Tax Base

Land uses in the project area are classified as Timber Production, Exclusive Agriculture, and Unclassified (Shasta County, 2003).

Shasta County expects to collect \$61.3 million in tax revenue in the 2008–2009 fiscal year (Shasta County Assessor's Office, 2009). This amount is lower than the tax revenues collected in the previous two years (\$62.2 million and \$63.5 million).

Property taxes on the project's utility assets have averaged \$76,492 between 2000 and 2009 (in nominal dollars, not adjusted for inflation between years). PG&E paid the

greatest property taxes in 2009 with \$86,267. The assessed value of project facilities and their property taxes are presented in Table 20.

Table 20. Project area utility facility property taxes, 2000 to 2009. (Source: PG&E, 2010a)

Year	Assessed Value	Property Taxes
2000	\$7,326,812	\$79,313
2001	\$5,941,154	\$64,545
2002	\$6,563,133	\$71,459
2003	\$6,407,882	\$71,948
2004	\$6,747,310	\$76,096
2005	\$6,897,550	\$78,060
2006	\$6,426,074	\$73,193
2007	\$7,199,790	\$80,638
2008	\$7,420,233	\$83,396
2009	\$7,556,633	\$86,267
Average		\$76,492

For the 2009-2010 tax year, PG&E paid to Shasta County property taxes of \$43,543 for the Kilarc Development and \$42,724 for the Cow Creek Development (PG&E, 2010b).

Property Values

The project boundary encompasses 184.33 acres of land owned by PG&E, BIA, and private landowners. Property around the Kilarc-Cow Creek Project includes forestland, irrigated fields and pastures (rangeland), and residences. The primary land use activities in the two watersheds that encompass the project are privately owned grazing lands (in the lowlands) and private and state owned timberlands (in the higher elevations). There is minimal cultivated crop production, based on 2006 aerial photographs (U.S. Department of Agriculture, 2006). Selected agricultural (North American Industry Classification System) statistics for farms in Shasta County are provided in Table 21.

Table 21. Farm statistics for Shasta County and California. (Source: California State Board of Education [SBOE], 2010 and U.S. Census Bureau, 2008b).

	Shasta County	California
No. of farms (2007)	1,473	81,033
No. of individual or family farms (2007)	1,380	64,001
Land in farms (2007)	390,812 acres	25,364,695 acres
Average size of farm (2007)	265 acres	313 acres
Total irrigated land (2007)	48,690 acres	8,016,159 acres
Assessed value of agricultural land for cattle grazing (varies depending on carrying capacity and season length) (2009-2010)	_	\$500 - \$700/acre

According to the 1997 Federal Census of Agriculture, as reported in the Shasta County General Plan, in 1997 there were 1,108 farms in Shasta County, 348,074 acres in farms, and the average size farm was 314 acres. Comparing these data with the U.S. Census Bureau data for 2007 provided in Table 20, since 1997 the number of farms has increased 32.9 percent; the total acres in farms has increased 12.3 percent, but the average size of farms has declined 15.6 percent in Shasta County.

For the period 2006-2008 the median value for owner-occupied homes was \$275,300 for Shasta County. By comparison, the median value of owner-occupied homes in California was \$510,200 while that of the U.S. was \$192,400 (U.S. Census Bureau, 2008c). As of October 2009, the median price was \$191,500 in Shasta County (California Employment Development Department, 2009). Home values peaked in March 2006 when the median sales price in Shasta County reached \$300,000. In March 2009, the median sales price of Shasta County homes plunged to \$177,000 (Benda, 2009).

3.3.10.2 Environmental Effects of Proposed Action

Kilarc Development

Power Generation

The Proposed Action would result in the loss of a 4.67 MW operating project that produces an average annual generation of about 31.1 million kWh per year. The gross amount of electric energy generated at the Kilarc-Cow Creek Project from October 2008 through September 2009 represents 0.2 percent of the total gross amount of generation from all PG&E's major projects with more than 1,500 kilowatts of capacity. This loss

⁴⁶ PG&E statement of generation for fiscal year 2009 in correspondence to the Commission, dated October 28, 2009.

of the project's hydroelectric generation would represent about 0.12 percent of all the hydroelectric energy generated by governmental and utility-owned in-state hydroelectric generators in 2007 (California DOF, 2009a). PG&E historically used project power to meet the needs of its electric customers.

Several commenters state the need to determine the cost of replacing the 4.67 MW of lost renewable, carbon-free generation from PG&E's and the state's energy portfolio. Other commenters state that the direct consequence of removing this renewable resource would be its replacement by fossil energy. The alternative sources of power currently available to PG&E include increased purchases of replacement power and new generation developments. Since the project powerhouses are considered "renewable" small hydroelectric facilities under California law, any reduced power production of the project would need to be replaced by another source of renewable electrical energy (California Public Utilities Code section 399.12(b)(1)(A)). Sources of energy that count toward the California RPS include biomass, solar thermal, photovoltaic, wind, geothermal, fuel cells using renewable fuels, small hydroelectric, digester gas, municipal solid waste conversion, landfill gas, ocean wave, ocean thermal, and tidal current (Pew Center, 2009). In fall 2009, California raised its goal for renewable energy as a percentage of overall generation from 20 percent by December 31, 2010, to 33 percent by 2020, with a near-term goal of 13 percent renewables by the end of 2010 (Pew Center, 2009 and Wagman, 2009).

Cal PUC periodically publishes "Market Price Referents" (MPRs), which are estimates of the long-term market price of electricity for baseload and peaking power products that will be used in evaluating bid products received during California RPS power solicitations. The MPRs represent "the levelized price at which the proxy power plant revenues exactly equal the expected proxy power plant costs on a net-present value basis" (D.04-06-015, p.6). The 2009 20-year MPR is \$0.11126 per kilowatt-hour (Cal PUC Resolution E-412, December 18, 2008).

PG&E states that, although the project is an emissions-free, California RPS-eligible renewable energy resource, it is no longer needed to meet the electricity needs of PG&E's electricity consumers. Lower-cost, emissions-free, California RPS-eligible renewable energy is forecast to be available to replace it.

Our Analysis

The Proposed Action would cause a loss of renewable hydroelectric generation capacity, which would be a long-term, minor, adverse effect on power generation. This loss is relatively minor in terms of the overall total hydroelectric generation produced in California by governmental and utility-owned hydro-power generators.

Population and Housing

PG&E anticipates that the estimated 12 contract workers hired to decommission the project would be Shasta County residents, although there may be a few individuals from outside Shasta County who would relocate temporarily to Redding (PG&E, 2009f).

Our Analysis

Since the surrender work would result in an insignificant increase of about 12 people, who could easily be accommodated in the vacant housing units in Shasta County, there would be no effect on housing during the Proposed Action.

Employment and Income

PG&E's preliminary plans for conducting the decommissioning work indicate that the process would require hiring approximately 12 contract workers at the project site rather than using PG&E employees (PG&E, 2009f). The Proposed Action would not directly affect the number of workers employed in the energy industry within the affected environment. The number of employees necessary to maintain the powerhouses following the Proposed Action has not been determined by PG&E. PG&E does not expect to reduce its workforce due to the Proposed Action; therefore, employees currently working in the project area would be absorbed into other groups or transferred to other projects within PG&E following the Proposed Action.

Our Analysis

Some temporary, short-term employment benefits would occur during the Proposed Action but these are expected to be insubstantial. With no foreseen layoffs in the project area, no direct effects to income or employment would occur.

Agriculture, Forest Products, and Recreation Industries

Agriculture—There are no agricultural uses that would be affected by the Proposed Action at the Kilarc Development.

Forest Products—As described in section 3.3.8, Land Use, the lands in the immediate vicinity of the Kilarc powerhouse and associated facilities are primarily managed for commercial timber harvesting by state and private landowners. To minimize adverse affects on this commercial forest land due to the Proposed Action, PG&E proposes PM&E measures to reduce the risk of wildland fire during decommissioning, in accordance with Cal FIRE's Fire and Resource Assessment Program, and the preparation of an MMP for restoration of access roads and staging area on project and non-project lands in consultation with landowners (see section 3.3.8, Land Use).

Our Analysis

In consideration of the PMEs and MMP proposed by PG&E, the Proposed Action would not have an adverse effect on forest products in the Kilarc project area.

Recreation

Shasta County states that, as economically challenged communities, Oak Run and Whitmore have few alternative amenities to draw people to their area. Anglers and families on day trips to Kilarc often stop off for food, gas, and bait, supporting a rather weak existing economy. Several commenters express concern that the removal of the

Kilarc forebay would likely cause serious financial losses and possibly force employee downsizing or business closure express at two local business establishments (an organic nursery and a general store) in Whitmore. Shasta County indicates the loss of Kilarc reservoir would have a disproportionate economic effect on these communities.

As described in section 3.3.7, *Recreational Resources*, removal of the Kilarc forebay and day use area would result in the loss of recreation opportunities provided at the site and some displacement of visitors to other recreation areas. The Proposed Action is expected to result in only minor changes in recreation enjoyment to local residents and little change in the number of visitors to Shasta County.

Our Analysis

The removal of visitations to the Kilarc forebay would have some minor, adverse effects to socioeconomics, including potential reductions in business at establishments in Whitmore for food, gas, bait, and at a local organic nursery. However, Commission staff expects that many of the potentially-affected visitors and anglers in the project area may continue to patronize local business regardless of where they visit, fish, or picnic, because the majority of recreationists are from Shasta County. Only 16 percent of the estimated 1,250 recreationists using the Kilarc forebay and day use area and the Kilarc powerhouse during the summer peak period are visitors from outside Shasta County. Thus, there are about 200 non-resident visitors using the recreation area during the summer, which represents the minority of annual visitors. Even though alternate recreation facilities are of lower quality to some user groups, non-resident visitors could use one of the many alternate recreation sites in Shasta County following the decommissioning of the project. Even if these visitors ceased coming to Shasta County because of the project closure, the change in visitor spending and associated effect on employment and income to local business establishments would be minor due to the relatively small number of nonresident visitors and recreationists.

Tax Base

Shasta County states that residents have seen a dramatic reduction in local services in the last several years as tax revenue for those services declines, and that the Proposed Action would exacerbate this problem with the loss of tax payments associated with project properties. As presented in Table 19, PG&E has paid about \$76,492 annually in property tax on project facilities, with the highest annual payment of \$86,267 in 2009. This accounts for about 0.14 percent of the \$61.4 million in expected 2009 Shasta County tax revenues. Several commenters note that the amount of annual tax collected by Shasta County for the project would be equivalent to a sheriff's annual salary or other beneficial public purposes.

If the Proposed Action were implemented, the estimated amount of property taxes PG&E would pay Shasta County for PG&E's facilities remaining at Kilarc is about \$1,996 annually compared to \$43,543 paid for the 2009-2010 tax year (California SBOE, 2010).

Our Analysis

The Proposed Action would result in removal of some project facilities, which has the potential to reduce the property tax currently paid by PG&E by about \$41,547 annually. This loss in property tax revenue would represent a long-term minor adverse effect to the county given the relatively low property tax currently being paid. Although any loss of tax revenues has the potential to adversely affect the county's operations, the specific loss of tax revenues from the project has not been linked by the county to any particular lost program or line-item. By nature, tax revenues would be expected to fluctuate as businesses and residents move in and out of the county.

Property Values

The Save Kilarc Committee and other local residents state the removal of the Kilarc Development would affect property values and the quality of life. Several commenters state that with the Kilarc forebay gone, groundwater recharge of wells could be reduced. This would cause homes to experience lost or reduced supplies of water, which would lead to lower property values. Commenters also state that removing the Kilarc forebay would lower property values and subsequent property taxes collected, which would indirectly cause adverse effects to the Whitmore school because it would receive less funding.

Our Analysis

Although activities during the decommissioning period may temporarily inconvenience local landowners (for example, through increased traffic on local roads or increased dust), these effects would be short-term and limited to the Proposed Action period, and would therefore not cause any long-term adverse effects on property value. Regarding the potential for reduced groundwater recharge of wells to indirectly reduce property values, we find that the loss of the Kilarc forebay would not adversely affect groundwater recharge of area wells (for a detailed discussion on groundwater recharge, see section 3.3.2, *Water Resources*). Thus, we do not expect that the Proposed Action at the Kilarc Development would result in any long-term changes in property values in the project area due to the loss of groundwater recharge.

Cow Creek Development

Power Generation

The effects of the Proposed Action at Cow Creek on power generation would be the same as those described above for Kilarc.

Population and Housing

The effects of the Proposed Action at Cow Creek on population and housing would be the same as those described above for Kilarc.

Employment and Income

The effects of the Proposed Action at Cow Creek on employment and income would be similar to those described above for Kilarc. In addition to those effects, the Proposed Action would affect the potential income to be derived from the Tetrick Hydroelectric Project by its owner, as several commenters point out. Tetrick Ranch states that it holds a consumptive water right of 1.1 cfs, part of which it withdraws from Hooten Gulch, which is watered by the tailrace of Cow Creek powerhouse. The Proposed Action would end the augmentation of flows to Hooten Gulch downstream of the Cow Creek powerhouse, which would likely force the Tetrick Hydroelectric Project to shut down due to insufficient water.

Although the loss of the Tetrick Hydroelectric Project generation would only represent about 0.13 percent of all the hydroelectric energy generated by commercial instate hydroelectric generators in 2007, it is a source of revenue for its current owner. PG&E disputes the legality of Tetrick Ranch's use of water for power generation, alleging that Tetrick Ranch does not have the proper water rights to operate the project.

Our Analysis

Permanent removal of the augmented water source provided to Hooten Gulch by the Cow Creek Development would have a major long-term adverse effect on Tetrick Ranch's potential to derive income from the production and sale of energy due to the shutdown of the Tetrick Hydroelectric Project. With regard to PG&E's allegations regarding Tetrick Ranch's water rights, we will leave such determinations for the State of California to decide, and will not address them in this FEIS.

Agriculture, Forest Products, and Recreation Industries

Agriculture—Tetrick Ranch, ADU, and Shasta County comment that the removal of the present water conveyance system, absent mitigation (i.e., the replacement of the current water conveyance system), would leave ADU and Tetrick Ranch without their long-established water supply. This would result in adverse economic circumstances for property owners, including loss of income, loss of livestock and crops, and personal distress from loss of water sources for domestic and business purposes. These stakeholders state that construction of a new diversion is a foreseeable effect of the proposed decommissioning, and that the NEPA documentation must evaluate the costs of relocating a new diversion point at a suitable location, as well as its environmental effects.

As discussed in section 3.3.2.1, *Water Quantity*, the Proposed Action would remove the artificial and perennial water flows from the Cow Creek powerhouse to Hooten Gulch and would deprive Tetrick Ranch and ADU of their source of irrigation water obtained from Hooten Gulch at the Abbott Diversion during some parts of the year, especially during summer months when irrigation would be most prevalent. The expected consequences of losing this irrigation water would be incremental adverse effects on associated crop and livestock production, farm and ranch income, and the

availability of water for domestic and business uses. The actual anticipated economic loss of agricultural revenues to stakeholders from the Proposed Action is not known and was not provided by Tetrick Ranch, ADU, or the county. Based on farm statistics for Shasta County in Table 20, the loss of 312 acres of irrigated farm and ranch land to the county's irrigated land base and total number of family farms would represent a relatively minor effect in the context of a total of 48,690 acres of irrigated land and 1,380 family farms, respectively.

A number of stakeholders comment that approval of PG&E's decommissioning proposal would result in the expenditure of perhaps two million dollars or more by local ranching and farm families to design, site, acquire easements and rights of way, obtain permit approvals, and construct an alternative water diversion feature to exercise their present water rights and make a living for themselves, if it is in fact possible to construct a new diversion at all. Cal Fish and Game expresses support for a new Abbott Ditch diversion, at a location about 3.5 miles downstream of PG&E's current diversion that it characterizes as the historic Abbott Diversion as documented in the 1969 Cow Creek Adjudication (California SWRCB, 1969). Having visited the approximate location, Cal Fish and Game indicates that it believes this is an appropriate and feasible site for a new diversion. Cal Fish and Game encourages evaluation of the Abbott Ditch diversion, at the historical point of diversion. Tetrick Ranch requests the Commission obtain from Cal Fish and Game the criteria for a new water diversion that would be sited, designed, permitted, and constructed to protect existing water rights.

Since PG&E assumes that ADU's diversion would be relocated to South Cow Creek consistent with its interpretation of the adjudication of the watershed, PG&E also assumed that ADU's livelihoods, and associated agricultural land uses supported by the flood irrigation from Abbott Ditch, would not be affected by the cessation of artificial flows in Hooten Gulch upon decommissioning (PG&E, 2009f).

Because the FPA reserves to the state's jurisdiction over matters pertaining to water rights, the selection and ultimate construction of an alternative diversion location, wherever it is, would be subject to a separate state authorization and permitting process with associated environmental review.⁴⁷

Our Analysis

The removal of the Cow Creek development, and thus the loss of augmented flows provided to Hooten Gulch and the Abbott Diversion would have a major long-term adverse effect on Tetrick Ranch and ADU's long-established farming and ranching operations and affect their quality of life. The loss of this irrigated agricultural land to Shasta County would be minor in terms of the total irrigated farm land in the county, but this loss could be in conflict with the Shasta County General Plan as it relates to agricultural lands as discussed in section 3.3.8.2, *Environmental Effects of Proposed Action* under section 3.3.8, *Land Use*. Replacement of these augmented flows to Hooten

⁴⁷ 16 U.S.C. Section 821.

Gulch or the construction of an alternative, new diversion, outside the scope of this proceeding, would allow Abbott Ditch to continue to receive irrigation water under natural stream flow conditions following the Proposed Action, but would represent a significant cost for those parties (i.e. Tetrick Ranch and ADU) responsible for constructing such a diversion.

Forest Products—Although there is limited commercial forest land in the Cow Creek area, the effects of the Proposed Action at Cow Creek on forest products would be the same as those described above for Kilarc.

Recreation—There are no recreation industries that would be affected by the Proposed Action at the Cow Creek Development.

Tax Base

The concern by several commenters for the loss of tax revenue associated with the Proposed Action is described above in the *Tax Base* section for the Kilarc Development along with a discussion of the annual tax payment information for the project as a whole provided in Table 20 by PG&E as it applies to Shasta County's expected 2009 tax revenues. The same concerns exist here with the Cow Creek Development.

If the Proposed Action were implemented, the estimated amount of property taxes PG&E would pay Shasta County for PG&E's facilities remaining at Cow Creek is about \$5,187 annually compared to \$42,724 paid for the 2009-2010 tax year (California SBOE, 2010).

Our Analysis

The Proposed Action would result in removal of some project facilities, which has the potential to reduce the property tax currently paid by PG&E by about \$37,537 annually. This change in property tax revenue would represent a long-term minor adverse effect to the county given the relatively low property tax currently being paid. Although any loss of tax revenues has the potential to adversely affect the county's operations, the specific loss of tax revenues from the project has not been linked by the county to any particular lost program or line-item. By nature, tax revenues would be expected to fluctuate as businesses and residents move in and out of the county.

Property Values

The effects of the Proposed Action at Cow Creek on property values resulting from activities during the Proposed Action period that may temporarily inconvenience local landowners would be the same as those described above for Kilarc.

Several commenters request the Commission evaluate the value of the loss of farmland property or all lands irrigated by Abbott Ditch. In consideration of these comments, and the potential that the Proposed Action could affect the property values of agricultural lands irrigated by Abbott Diversion, the affects of the Proposed Action are considered below.

As described above for *Agriculture*, the Proposed Action likely would adversely affect the productivity on the 312 acres of agricultural crop and pasture lands flood irrigated by Abbott Ditch. This would adversely affect the quality of life for Tetrick Ranch and ADU who are dependent on this irrigated land for their livelihoods. Based on farm statistics for Shasta County in Table 21, with an estimated assessed value of agricultural lands used for cattle grazing between \$500 and \$700 per acre, the total estimated value of the 312 acres of irrigated farm land that would be affected by the loss of Abbott Ditch irrigation water is estimated to be between \$156,000 and \$218,400. This estimate of property value indicates that the agricultural land irrigated by the Abbott Diversion and potentially affected by the Proposed Action has considerable worth as grazing land.

Our Analysis

The Proposed Action would adversely affect the productivity on the 312 acres of agricultural crop and pasture lands irrigated by Abbott Ditch, which could decrease the property values of this farm and irrigated land. At the present time, such land has an assessed value of about \$218,400 as grazing land. However, farmland that is not irrigated would still be useful for agricultural purposes, although it would be worth less than irrigated land. For this reason, we find that properties that rely on the Abbott Ditch for irrigation would experience moderate, adverse effects on property values. Property values for properties that rely on the Abbott Ditch for domestic water supply, of which there are reportedly several, would experience major adverse effects because their existing water supplies would be interrupted.

3.3.10.3 Environmental Effects of Action Alternative 1

Kilarc Development

Under AA1, Kilarc area socioeconomics would be affected as follows:

- (1) Recreation—The Kilarc forebay would remain accessible to the public for recreation enabling visitors and recreationists to use the facility, and retaining visitor and recreation user spending at local business.
- (2) Tax Base—Property tax revenues paid to Shasta County would be about \$37,862 annually with retention of some facilities and associated power equipment removed.

The effects of AA1 on socioeconomic issues would be the same as those for the No-Action Alternative.

Our Analysis

Action Alternative 1 would not affect socioeconomics at the Kilarc Development; rather, the effects would be similar to the No-Action Alternative.

Cow Creek Development

Under AA1, the Cow Creek Development would be decommissioned as described in the Proposed Action.

Our Analysis

Under AA1, the effects on Cow Creek area socioeconomic conditions would be the same as those described for the Proposed Action.

3.3.10.4 Environmental Effects of Action Alternative 2

Kilarc Development

Under AA2, the Kilarc Development would be decommissioned as described in the Proposed Action.

Our Analysis

Under AA2, effects on Kilarc area socioeconomic conditions would be the same as those described above for the Proposed Action.

Cow Creek Development

Under AA2. Cow Creek area socioeconomics would be affected as follows:

- (1) *Income*—The natural flows in Hooten Gulch would continue to be augmented by artificial flows from the Cow Creek powerhouse. The Tetrick Hydroelectric Project would continue to operate utilizing these augmented flows from Hooten Gulch, with no loss in income to its owner.
- (2) Agriculture—The Abbott Diversion would continue to obtain these artificial flows from Hooten Gulch and provide flood irrigation flows on 312 acres of agricultural farm and ranch land, retaining income, livestock, crops, and water for domestic and business uses for Tetrick Ranch and ADU.
- (3) Tax Base—Property tax revenues paid to Shasta County would be about \$27,822 annually with retention of some facilities and associated power equipment removed.
- (4) *Property Values*—Retention of Abbott Diversion and the use of artificial flows from Hooten Gulch would not diminish property values on the 312 acres of crop and pasture land irrigated by Abbott Ditch for Tetrick Ranch and ADU's farming and ranching operations.

Under AA2, socioeconomic issues be the same as those for the No-Action Alternative.

Our Analysis

Action Alternative 2 would not affect socioeconomics at the Cow Creek Development; rather, the effects would be similar to the No-Action Alternative.

3.3.10.5 Environmental Effects of No Action

Kilarc and Cow Creek Developments

Under the No-Action Alternative, the project facilities would continue to operate under the same conditions set forth in the existing license. The existing socioeconomic conditions (described in section 3.3.10, *Socioeconomics*) for each development would persist into the future, including minor recreation revenues paid to local businesses in the community of Whitmore, income to a private hydroelectric plant operator on Hooten Gulch, agricultural subsistence to Tetrick Ranch and ADU, farm and ranching operations on 312 acres of irrigated crop and pasture land, property tax revenues paid to Shasta County, and preservation of agricultural property values on the crop and pasture lands irrigated by Abbott Ditch.

Our Analysis

Under the No-Action Alternative, the socioeconomic affects associated with the Kilarc and Cow Creek Developments, described above in section 3.3.10, *Socioeconomics*, would not be impacted and would persist into the future.

3.3.11 Cultural Resources

3.3.11.1 Affected Environment

In this document, we use the term "cultural resources" to refer to archaeological sites, historic structures, Indian tribe properties, cultural landscapes, and other resources of the human past. The term "historic properties" is discussed in section 1.3.6.

Area of Potential Effect

Pursuant to section 106 of the National Historic Preservation Act (NHPA), the Commission must take into account whether any historic property could be affected by an undertaking within a project's area of potential effects (APE). The APE is defined as the geographic area or areas where an undertaking may directly or indirectly cause alterations in the character or use of any existing historic properties. The APE for the Kilarc-Cow Creek Project includes lands within the project boundary, as delineated in the current Commission license, plus lands outside the project boundary where project operations may affect the character or use of historic properties or Traditional Cultural Properties (TCPs).

The APE, as defined by PG&E in their proposed plan for surrender implementation, and clarified in comments dated August 25, 2010, consists of the area where any and all ground-disturbing activities are expected to occur in association with the activities described as part of the Proposed Action, and is commensurate with the project boundary.

Cultural Context

Based on archaeological evidence, prehistory of northeastern California dates as far back as 12,000 to 13,000 years ago. There are six patterns of cultural adaptation

generally recognized in the northeastern California prehistoric chronology (Siskin et. al., 2009; McGuire, 2007 as cited by Siskin et. al., 2009). The archaeological resources identified within the project APE consist of pre-historic, historic, and multi-component sites containing both pre-historic and historic elements. The following pre-historic chronology is presented as an overview of the types of pre-historic resources located within the APE.

- Early Holocene (5000+ B.C.)—Artifact assemblages from this pattern are characterized by numerous projectile points, including large lanceolate points, a range of stemmed points, and Clovis points. The use of varying obsidian sources among artifact assemblages suggests a highly mobile population (Siskin et. al., 2009; McGuire, 2007 as cited by Siskin et. al., 2009).
- Post-Mazama (5000-3000 B.C.)—Early artifacts from this pattern include side-notched projectile points, antler wedges, mortars with V-shaped bowls and pointed pestles, T-shaped drills, tanged blades, and flaked stone pendants. Although side-notched points are common throughout the Modoc Plateau and Western Great Basin Provinces, they are rare south of the plateau areas, where variants including Gatecliff, Fish Slough, and Martis-like points are typical. The geographical shift in projectile point types may correlate to the Middle Holocene warming and the movement of populations from desert areas to spring-fed areas as other water sources slowly disappeared. Later assemblages from this pattern are characterized by an increase in the presence of milling tools indicative of an increased dependence on plant resources (Siskin et. al., 2009; McGuire, 2007 as cited by Siskin et. al., 2009).
- Early Archaic (3000–150 B.C.)—Elko and Siskiyou side-notched projectile points, as well as Gatecliff and Martis-like series, are associated with the early Archaic in region. Artifacts, including milling stones, mortars and pestles, and basalt cores, along with village features such as clay-lined pit houses and what appear to have been rock line roasting ovens, all indicate a shift toward continued occupation of sites (Siskin et. al., 2009; McGuire, 2007 as cited by Siskin et. al., 2009).
- Middle Archaic (1500 B.C.–A.D. 700)—Archaeological components of this pattern resemble those of the Early Archaic, with a shift toward large settlement sites. Artifact assemblages are typical of increased house construction, obsidian production, ceremonial activities, trade and exchange, and big game hunting (Siskin et. al., 2009; McGuire, 2007 as cited by Siskin et. al., 2009).

219

⁴⁸ Due to the sensitive nature of archaeological sites, California state and federal mandates restrict the publication of site-specific information in order to preserve the integrity of the resources.

- Late Archaic (A.D. 700–1400)—The early part of the Late Archaic (A.D. 200 to 1000) closely resembles the Middle Archaic. The latter part, however, reflects substantial changes in settlement and site adaptation (hearths, caches, storage pits), assemblages (Rose Spring and Gunther projectile points, marking the advent of bow and arrow technology), and subsistence (the decline of large-game hunting, and a shift toward freshwater mussels, seeds and berries, and camas root processing) (Siskin et. al., 2009; McGuire, 2007 as cited by Siskin et. al., 2009).
- Terminal Prehistoric (A.D. 1400–Contact)—Elaborate ceremonial and social organization, along with the development of social organization, are reflective of this pattern. Exchange became more developed, with acorns increasing in value as a resource, indicated by the presence of shaped mortar and pestles and numerous hopper pestles in the archaeological record. Artifact assemblages (associated with the Augustinian Pattern) include flanged tubular smoking pipes and clamshell disc beads, as well as small projectile points indicating the use of bow and arrow technology (Siskin et. al., 2009; McGuire, 2007 as cited by Siskin et. al., 2009).

Russian explorers may have been the first Europeans to contact Indian tribe in the region, while moving through the Sacramento River Canyon in 1815 (Siskin et. al., 2009; Smith, 1991 as cited by Siskin et. al., 2009). Additional contacts followed after Mexico declared independence from Spain in 1821 and California became a Mexican Territory in 1822. The same year, Governor Solo sent an exploration party north under the command of Captain Luis Arguello. Arguello's expedition traveled north across the Carquinez Straight and up the Central Valley along the east bank of the Sacramento River and into the project area (Siskin et. al., 2009; Lewis Publishing Company, 1891 as cited by Siskin et. al., 2009).

Despite Spanish rule, northern California and the project area were not significantly influenced by Spanish culture. Historic records indicate that the areas surrounding the Kilarc and Cow Creek Developments were explored by American and French explorers, and that fur trappers were present in the Sacramento River Valley as early as 1820 (Siskin et. al., 2009; Lewis Publishing Company, 1891 as cited by Siskin et. al., 2009). Alexander McLeod traveled along Cow Creek from 1829 to 1830. In 1833, John Work's expedition traveled from the headwaters of Cow Creek, along the divide between Old and South Cow Creeks, and continued along Cow Creek (Siskin et. al., 2009; Miesse, 2008 as cited by Siskin et. al., 2009; Thielemann, 2000 as cited by Siskin et. al., 2009). This early American and European presence introduced foreign disease into the Indian tribe population, culminating in an epidemic that depleted the native population by 75 percent between 1831 and 1833. The Hudson Bay Company, along with other American and French trapping parties, continued operating in the region until the 1840s. By 1842 low fur yields and reduced profits caused the Hudson Bay Company to end its endeavors in California (Siskin et. al., 2009; Thompson, 1957 as cited by Siskin et. al., 2009).

After secularization of the Spanish missions in 1834, the Mexican government distributed individual land grants, and land use in the region expanded to include cattle ranching, primarily for the hide and tallow trade. In 1844, Major Pierson Reading was granted 26,000 acres of land, much of which comprised Shasta County. California was annexed to the United States in 1848. The same year, gold was discovered at Sutter's Mill in Coloma, and at Clear Creek, near Reading, in Shasta County. The Clear Creek strike eventually became known as Horsetown, and along with Shasta and Lower Springs, became a major mining area in Shasta County. The discovery of gold in the Sierra Nevada by European-American prospectors fueled a major population boom in northern California, specifically in the Sacramento River Valley, and mining camps were established throughout the area surrounding the Kilarc and Cow Creek Developments. Nearly half of the mining labor was made up of Native Americans, who were forced out of the mining industry by 1849. Chinese mine workers began arriving in California by the early 1850s, and were expelled from Shasta County after the Chinatown in Reading burning in 1886 (Siskin et. al., 2009; Shasta Historical Society, 2003 as cited by Siskin et. al., 2009).

In 1885, German settlers arrived in the Whitmore vicinity, near the project area, following the promise of established farmsteads. Upon arrival, the settlers found only virgin timberland. After surviving the winter, the settlers developed farms and ranches, along with irrigation ditches to provide water to their lands. German Ditch was constructed by the Cow Creek Irrigation Company, and was one of the largest irrigation ditches in the area. Later on, many of these irrigation ditches were adapted for hydroelectric use. Despite the proximity of both the Kilarc and the Cow Creek powerhouses, electricity was not available in much of the Whitmore area until 1937, and many farms did not connect until the 1950s (Siskin et. al., 2009; Thielemann, 2000 as cited by Siskin et. al., 2009).

Copper was discovered in Shasta County in the mid-1860s. Soon copper mining became the predominant industry in the area, as gold deposits were depleted. The first copper mines in Shasta County were built in Copper City in 1862. By 1906, a 30-milelong, 1- to 4-mile-wide crescent-shaped copper belt within the Sacramento Valley was supplying at least five copper smelters in Shasta County (Siskin et. al., 2009; Aubury, 1908 as cited by Siskin et. al., 2009; Fowler, 1923 as cited by Siskin et. al., 2009; Hart, 1979 as cited by Siskin et. al., 2009). Located in the Cow Creek watershed were the Afterthought and Donkey mines, and the Ingot smelter. By 1920, all smelters in the area were forced to shut down in part due to litigation pushed by the Forest Service and area farmers to combat the environmental damage caused by the smelting process, and to the lack of commercially viable copper ore (Siskin et. al., 2009).

Steam plants were producing electricity for several municipalities in California by the 1870s, but as the population of the state grew and more industries became mechanized, power shortages became common by the 1890s (Siskin et. al., 2009; JRP Historical Consulting Services and the California Department of Transportation [JRP], 2000, as cited by Siskin et. al., 2009). Hydroelectric power was introduced to meet the

demand for electricity, taking advantage of California's mountainous landscape and abundant watersheds, as well as existing irrigation and hydraulic mining canal systems (Siskin et. al., 2009; JRP, 2000 as cited by Siskin et. al., 2009). It is likely that the Cow Creek canal system, and perhaps the Kilarc canal system, were based on existing canals in the area.

The San Bernardino Electric Company constructed one of the first hydroelectric power facilities in California in 1887, using a riverside water irrigation canal to supply water for the generation of direct current (DC). DC, however, was limited in its application, leading to the development of alternating current (AC) by German engineers in the 1880s. AC replaced DC and was promoted by such companies as Westinghouse and General Electric. Eventually hydropower developed from single plants on single rivers into stepped systems incorporating several plants within a single watershed, utilizing high mountain reservoirs. By 1902, hydroelectric power was well established within California, requiring large-scale consolidation of resources as well as companies, mirroring the development of mining and agricultural industries in the state (Siskin et. al., 2009; JRP, 2000 as cited by Siskin et. al., 2009).

Hamden Holmes Noble of San Francisco and Lord Keswick of London established the Keswick Electric Power Company in the late 1890s to supply hydroelectric power to the copper mining industry in Shasta County. The Mountain Copper Company operated the Keswick copper mine and smelter (owned by Lord Keswick) and was the largest operation in Shasta County. It required more electrical power to operate than was available at the time (Siskin et. al., 2009; Aubury, 1908 as cited by Siskin et. al., 2009; Hart, 1979 as cited by Siskin et. al., 2009). Prior to the construction of the Kilarc powerhouse in 1903, Noble had negotiated contracts with Horsetown gold dredging operations as well as with the Balakalala Copper Company for a proposed smelter. Noble joined with Edward Coleman and Antoine Borrel in 1902, incorporating the Keswick electric company to form the Northern California Power Company (NCPC) (Siskin et. al., 2009).

Kilarc was NCPC's second power plant. The Volta plant, located about 25 miles southeast of the copper mining district, was the first, having begun operations in 1901. Located 20 miles north of the Volta plant, the Kilarc plant was named for the Kilarc high-voltage switch oil used in the plant, and acted as a back-up plant (Siskin et. al., 2009; Gudde, 2004 as cited by Siskin et. al., 2009). Kilarc went online in 1904, and in 1905 NCPC contracted with PG&E to access local business through PG&E's grid. Once Kilarc was in operation, however, the power demands of the area dropped significantly due to fires at the Mountain Copper Company mines, resulting in a cut in electricity usage, the closing of mines at Horsetown, and the scrapping of plans to construct a new smelter by the Balakalala Copper Company. By the 1910s, NCPC was wavering. In 1919 PG&E purchased the company (Siskin et. al., 2009).

The Cow Creek hydroelectric facility was constructed by the Northern Light & Power Company of Redding, which went into operation in 1907 (Siskin et. al., 2009;

PG&E, 1962 as cited by Siskin et. al., 2009). Shortly, the Cow Creek facilities were in direct competition with the Kilarc plant, and in 1912 NCPC purchased the Northern Light and Power Company, which had become part of the Sacramento Valley Power Company. When PG&E acquired NCPC in 1919, it also acquired the Cow Creek facility (Siskin et. al., 2009). During the Great Depression, hydroelectricity production was taken over by public agencies in order to continue service to an increasing population. Shasta dam, which was central to the New Deal Central Valley Project, was constructed in the 1930s, spawning several boomtowns that eventually incorporated into Shasta Lake City in 1993 (Siskin et. al., 2009; JRP, 2000 as cited by Siskin et. al., 2009).

Previous Investigations

As part of PG&E's application of license surrender, Garcia and Associates (GANDA), under subcontract to ENTRIX, Inc., conducted and prepared the *Cultural Resources Inventory and Evaluation for the Kilarc-Cow Creek Hydroelectric Decommissioning Project, FERC No. 606, Shasta County, California* (Siskin et. al., 2009). Along with providing an in depth pre-historic and historic cultural context, the GANDA report identifies 14 previous studies that have been conducted for cultural resources within a 0.05-mile radius of the APE. These studies include the following (Siskin et. al., 2009):

- Foster, Daniel 1984 California Department of Forestry and Fire Protection Archaeological Field Inspection for the Atkins VMP/VMP# 24-010/011-83.
- Salzman, Sally 1984 Archaeological Reconnaissance: Proposed Group Picnic Area, Kilarc Forebay (I.C. Report # 1343).
- Jensen and Associates 1986 Report on Historical and Archaeological Resources, Tucker Power Project near Whitmore (I.C. Report # SH-L-358).
- Foster, Daniel
 1989 Archaeological Field Inspection for THP# 2-89-97-Sha/Kilarc Reservoir Timber Sale.
- Hamusek, Blossom
 1989 Archaeological Reconnaissance for THP#2-89-97/ARP# 89-76 (I.C. Report # SH-L-356).
- Jenkins, Richard
 1990 California Department of Forestry and Fire Protection Archaeological
 Field Inspection for the Atkins VMP Project.
- Coyote & Fox Enterprises Vaughan, Trudy

1995 Archaeological Survey Report for the Proposed Replacement of Old Cow Creek Bridge on Fern Road East (Bridge # 6C-3) (I.C. Report # SH-L-694).

- Chapman, Bruce
 1996 Archaeological and Historical Resource Survey and Impact Assessment for the Big Cow THP/THP # K95-330/THP# 2-96-199-Sha(4).
- Dethero, Charles
 2001 Archaeological Addendum for the Cow Chips THP/I.C. File #'s K00-105
 and K0211/THP# 2-01-060-Sha(4).

Identified Cultural Resources within the APE

Eleven cultural resources were identified within the APE for the project. Five of these resources are located within the Kilarc Development (Table 21), while the other six are located within the Cow Creek Development (Table 22). Three of these resources, site CA-SHA-1764H, site P-45-003241, and site 482-12-11/H, were previously identified and recorded during earlier investigations. The remaining eight resources were identified in the GANDA study. Of the 11 resources identified within the APE, three are eligible for listing on the National Register, four are not eligible for listing, and four have not been evaluated for listing. The four resources that have not been evaluated for listing on the National Register would be treated as eligible resources until such time that a full evaluation is completed. In-depth descriptions and evaluations for each of these resources are available in the GANDA study (Siskin, et al., 2009).

PG&E states that it requested concurrence from the California SHPO on the evaluations and recommendations addressing historic properties and archeological resources associated with the Proposed Action, by letter dated September 17, 2008. Concurrence with the evaluations, recommendations, and intent to develop an MOA for mitigation purposes was received from the SHPO by letter dated November 4, 2008. Additionally, the Commission notified and solicited comments from the Advisory Council on Historic Preservation (ACHP), California SHPO, and interested Indian tribes on PG&E's proposed measures contained in its filed application for surrender of the project license and proposed MOA by letter dated March 22, 2010. No comments or recommendations were received.

In July 2011, the MOA was signed by the Commission and sent to the California SHPO for concurrence and signature.

Several comments have questioned the appropriateness, thoroughness, and conclusions of the GANDA cultural resources study, including sites surveyed and those recommended for inclusion as historic properties. As stated above, the Commission notified and solicited comments from the ACHP, California SHPO, and interested Indian tribes on PG&E's application for surrender and proposed mitigation measures by letter dated March 22, 2010. No comments or recommendations were received. Additionally, no responses have been received from the above agencies addressing public comments

and requests for a reevaluation of the determination of eligibility and finding of effect for historic properties.

Kilarc Development

Within the APE for the Kilarc Development, five cultural resources were identified (Table 22). Two of these resources, the Kilarc powerhouse (482-12-07H) and a multi-component archaeological site (482-23-08/H) are eligible for listing on the National Register. Two are not eligible for listing, and one has not been evaluated for listing.

Archaeological Resources

Of the two archaeological resources identified within the APE for the Kilarc Development, one is eligible for listing on the National Register under criterion D, while the other has not been evaluated and therefore would be treated as eligible until such time that it is fully evaluated as proposed by PG&E (Siskin et. al., 2009).

Site 482-12-08/H consists of a multi-component prehistoric and historic archaeological resource containing an obsidian flake and a refuse scatter. The historic component of the site is likely associated with an early 20th century work camp related to logging in the area, or the installation of the penstock and the construction of the Kilarc forebay. This resource is eligible under criterion D (Siskin et. al., 2009).

Site 484-12-11/H consists of a multi-component prehistoric and historic archaeological resource containing a lithic scatter, and a developed spring with a concrete damn, an excavated water caption, and a riveted penstock pipe, all enclosed by a contemporary t-post and chicken wire fence. The site was previously investigated in 1989; however, no formal site record was provided. This resource has not been evaluated (Siskin et. al., 2009).

Historic Resources

Three historic resources were identified within the APE for the Kilarc Development. Of these resources, one is eligible for listing on the National Register under criteria A and C, and two have been determined not eligible for listing (Siskin et. al., 2009).

Site 482-12-06H includes the Kilarc powerhouse and associated structures, which consist of three interconnected rectangular stone buildings with center-gable roofs, built in 1903-1904. This resource is eligible for listing on the National Register under criteria A and C (Siskin et. al., 2009).

Site 482-12-07H consists of the Kilarc canal system, which includes the Kilarc main diversion dam, about 3.65 miles of canals and flumes, and the 4-acre Kilarc forebay and penstock. A total of 44 features, located between Old Cow Creek and the Kilarc powerhouse, are encompassed by the Kilarc canal system. This resource has been determined not eligible for listing on the National Register (Siskin et. al., 2009).

Site 482-12-10H consists of the North and South Canyon Creek ditch, which include the North and South Canyon Creek diversion and canal system. The site encompasses a total of eight features, including the North Canyon Creek canal diversion dam and spillway, the South Canyon Creek diversion dam and spillway, the siphon that delivers water across the Old Crow Creek canyon to the Kilarc main canal, a wooden flume, a metal flume, and a corrugated steel culvert. This resource has been determined not eligible for listing on the National Register (Siskin et. al., 2009).

Although only the Kilarc powerhouse was determined to be eligible for listing on the National Register, several public comments filed with the Commission have indicated that the community feels that the entire Kilarc water system is an important historic and cultural resource for the area. In addition, public comments specified concern over effects on these historic resources under the Proposed Action. Comments have generally indicated a preference for the preservation of these resources through continued use and maintenance; these alternatives, however, have been eliminated from further analysis due to feasibility issues.

Ethnographic Resources

No previously recorded TCPs, Sacred Sites, or cemeteries were identified within the APE for the Kilarc Development. 49 Consultation with Indian tribes and individuals that are historically associated with the area has been initiated by PG&E and are identified in appendix B of the GANDA study (Siskin et. al., 2009).

Table 22. Cultural resources identified within the Kilarc Development APE. (Source: Siskin et. al., 2009)

Temporary Site Number	State Number	Site Type	Property Type	Name/Location	National Register Status
482-12-06H	None	Historic	water systems	Kilarc powerhouse	Eligible Criteria A, C
482-12-07H	None	Historic	water systems	Kilarc canal	Not Eligible
482-12- 08/H	None	Multi- component	obsidian flake, refuse deposit	not for public release	Eligible Criterion D

⁴⁹ TCPs are a type of historic property that is eligible for the National Register because of association with cultural practices or beliefs of a living community that: (1) are rooted in that community's history; or (2) are important in maintaining the continuing cultural identity of the community (Parker and King, 1998).

Temporary Site Number	State Number	Site Type	Property Type	Name/Location	National Register Status
482-12-10H	P-45-003241*	Historic	water systems	North and South Canyon Creek ditch	Not eligible
482-12- 11/H	no record; identified in Foster report THP#2-89-97- Sha*	Multi- component	lithic scatter, water systems	not for public release	Unevaluated

^{*}Indicates resource was identified previous to GANDA study.

Cow Creek Development

Within the APE for the Cow Creek Development, six cultural resources were identified (Table 23). One of these resources, the South Cow Creek powerhouse (482-12-01H), is eligible for listing on the National Register. Two are not eligible for listing, and three have not been evaluated for listing.

Archaeological Resources

Three archaeological resources were identified within the APE for the Cow Creek Development. Of these resources, none have been evaluated for listing on the National Register; therefore, these resources would be treated as eligible until such time that they are fully evaluated as proposed by PG&E (Siskin et. al., 2009).

Site 482-12-03H consists of the Cow Creek caretaker's cottage remnants, along with the workers' camp near the Cow Creek powerhouse. The site encompasses 17 different features, including the main cottage ruins, concrete slabs, walkways, landscape rocks, power poles, footbridge footings, a privy and bath, retaining walls, trash scatters, ruins of the foreman's cottage, and an additional refuse deposit that was individually identified. This resource has not been evaluated (Siskin et. al., 2009).

Site 482-12-04 consists of a pre-historic lithic scatter. The site is located in a road cut, is currently in poor condition, and continues to suffer from surface erosion due to grading and run-off. This resource has not been evaluated (Siskin et. al., 2009).

Site 482-12-05/H consists of a multi-component prehistoric and historic archaeological resource containing a lithic scatter and a refuse scatter. The historic component of this site may be related to a workers' camp associated with the gunniting of the South Cow Creek canal. The site is located on a road and is susceptible to surface erosion due to grading and run-off. This resource has not been evaluated (Siskin et. al., 2009).

Historic Resources

Three historic resources were identified within the APE for the Cow Creek Development. Of these resources, one is eligible for listing on the National Register under criteria A and C, and two have been determined not eligible for listing (Siskin et. al., 2009).

Site 482-12-01H consists of the South Cow Creek powerhouse, which is a rectangular stone building with a center-gable roof, built in 1907-1908. This resource is eligible for listing on the National Register under criteria A and C (Siskin et. al., 2009).

Site 482-12-02H (CA-SHA-1764H) consists of the South Cow Creek canal system, which includes the timber crib diversion dam. The entire system encompasses 15 different features, including gates and spillways, Venturi flow meters, metal and concrete cross flumes, bridges, retaining walls, drain pipes, tunnels, an automated trash collector and outlet structure, dam and forebay, penstock inlet, and penstock. This resource has been determined not eligible for listing on the National Register (Siskin et. al., 2009).

By comment filed with the Commission on September 17, 2010, the description of Site 482-12-02H is disputed by the landowner. The disputed description pertains to the timber crib diversion dam and asserts that the timber crib diversion structure, surveyed by Shoupe in 1989, was removed and replaced that same year with a concrete-capped crib dam that does not resemble the original timber crib structure.

Site 482-12-09H includes the Mill Creek ditch and diversion dam, which consist of a formed concrete dam situated atop the naturally occurring basalt bedrock of the creek bed. This resource has been determined not eligible for listing on the National Register (Siskin et. al., 2009).

Only the South Cow Creek powerhouse was determined to be eligible for listing on the National Register. Public comments filed with the Commission have indicated that the community feels that the entire Cow Creek water system is an important historic and cultural resource for the area. Similar to the Kilarc facilities, public comments specified concern over effects on these historic resources under the Proposed Action, and have generally indicated a preference for the preservation of these resources through continued use and maintenance; these alternatives, however, have been eliminated from further analysis due to feasibility issues.

Ethnographic Resources

Comments dated September 30, 2010, state that lands in the vicinity of the Cow Creek Development are the site of several Yana Indian allotments settled in the early 1900s. The comments further state that licensed early surveyors of the area declared it "Indian." No previously recorded TCPs, Sacred Sites, or cemeteries were identified within the APE for the Cow Creek Development during studies done is association with or referenced in the surrender application. Consultation with Indian tribes and

individuals that are historically associated with the area has been initiated by PG&E and are identified in appendix B of the GANDA study (Siskin et. al., 2009).

By letter dated July 10, 2009, BIA indicated that the penstock associated with the Cow Creek canal system crosses Indian trust land. BIA also indicated that the originally-proposed MOA lacked a sufficient definition of exterior structures associated with the Cow Creek powerhouse that would be secured and left in place. Further, BIA stated that PG&E should either purchase the Indian trust land in the easement surrounding the penstock crossing, or remove the penstock and return the land to pre-permit conditions. BIA also stated that clarification of the exterior structures to be abandoned in place, or disposition of the penstock, would be required before it would further consider becoming a party to the MOA. Comments from the BIA are summarized as part of the Kilarc Development description above. As the penstock was evaluated as part of the North and South Cow Creek canal system, which was determined to be ineligible for listing on the National Register and not part of the National Register eligible powerhouse resource, mitigation of the penstock as a cultural resource is not mandated under the section 106 process.

Table 23. Cultural resources identified within the Cow Creek Development APE. (Source: Siskin et. al., 2009).

Temporary Site Number	State Number	Site Type	Property Type	Name/Location	National Register Status
482-12-01H	N/A	Historic	water systems	South Cow Creek powerhouse	Eligible Criteria A, C
482-12-02H	CA-SHA- 1764H*	Historic	water systems	South Cow Creek canal	Not eligible
482-12-03H	None	Historic	settlement	Cow Creek caretaker's cottage	Unevaluated
482-12-04	None	Prehistoric	lithic scatter	not for public release	Unevaluated
482-12-05/H	None	Multi- component	lithic scatter, refuse deposit	not for public release	Unevaluated
482-12-09Н	None	Historic	water systems	Mill Creek ditch	Not Eligible

^{*}Indicates resource was identified previous to GANDA study.

3.3.11.2 Environmental Effects of Proposed Action

Kilarc Development

Archaeological Resources

PG&E proposes mitigation techniques as part of the signed MOA, including such measures as suggested in the GANDA study (Siskin et al., 2009), as follows:

- Avoidance of ground disturbing in areas where archaeological resources have been identified would be required.
- The presence of an archaeological monitor for all project activities that occur within 50 feet of identified sites.
- Where avoidance is not possible, as with sites located on or adjacent to roads, or if PG&E cannot avoid ground-disturbing activities in or near these locations, formal evaluation for National Register eligibility of these sites would be required.

• Unidentified archaeological sites discovered during project implementation would require all construction work in the vicinity to stop until a qualified archaeologist can evaluate the site and provide recommendations.

Our Analysis

The Proposed Action would create minor to moderate adverse long-term effects on archaeological resources. The eligible 482-12-08/H resource has been identified within the APE for the Kilarc Development. The MOA, however, would mitigate any effects on archaeological resources created by implementation of the surrender. Overall, with the implementation of mitigation techniques, there would be minor long-term adverse effects on archaeological resources.

Historic Resources

Surrender of the project would mean that the powerhouse would no longer be protected by federal jurisdiction under the NHPA, and would cause an unavoidable adverse effect. However, mitigation for effects in the MOA follow BMPs set by DOI and outlined in the publication, *Preservation Brief 31: Mothballing Historic Structures*, and includes documentation, stabilization, and mothballing.

Documentation as part of the mitigation process was initiated with the completion of the GANDA study. Further documentation would include completion of a Historic American Building Survey / Historic American Engineering Record report including large format photography and architectural drawings.

Our Analysis

The Proposed Action would create major adverse long-term effects on the Kilarc powerhouse. In preparation for surrender, the facility would be abandoned in place and all associated hydropower, mechanical, and electrical equipment removed. The MOA, as described above, would mitigate effects on historic resources created by implementation of the surrender.

As the building is in sound condition and has been well maintained, stabilization of the building would consist of a modified condition assessment prepared by an architect, structural engineer, or preservation specialist. The condition assessment would identify and prioritize any maintenance activities required for the short- and long-term protection of the resource, especially from moisture infiltration. The stabilization process also would address the removal of hydropower-related equipment from the buildings.

Mothballing of the building would consist of managing the long-term deterioration of the unoccupied resources, as well as securing the building from fire hazards and vandalism. In addition, a maintenance and monitoring plan would be implemented, protecting the building from permanent damage.

Although removal of hydropower-related mechanical and electrical equipment from the Kilarc powerhouse would diminish the historic integrity of this resource, the above-described measures would ensure that the unavoidable adverse effects to cultural

resources and historic properties, as part of the surrender process, are successfully mitigated for to the extent possible and should be included as part of surrender implementation.

Ethnographic Resources

In the event that human remains are encountered during any portion of project implementation, PG&E proposes that all potentially disruptive activities (i.e., construction) within the vicinity of the remains would cease and the County Coroner would be contacted. If an appointed archaeological monitor were not present, a qualified archaeologist would also be contacted to evaluate the site. The California Native American Heritage Council would be contacted within 24 hours if the remains were discovered to be Native American in origin. Additionally, the SHPO would be contacted in the event of any unanticipated discoveries.

Our Analysis

The Proposed Action would have no adverse effect on ethnographic resources. While there is the possibility that human remains associated with prehistoric occupation may be encountered, treatment of such remains is mandated under federal legislation such as the Native American Graves and Repatriation Act (Public Law 101-601; 25 U.S.C. 3001 et seq., and 43 CFR 10), as well as section 7050.5 of the California Health and Safety Code, and section 5097.99 of the Public Resources Code, making it a misdemeanor to knowingly disturb a human burial and making it a felony to obtain Native American grave goods. PG&E's proposed measures should be included as part of implementation of the surrender.

Cow Creek Development

Archaeological Resources

The MOA would mitigate any effects to archaeological resources created by surrender implementation. Implementation of mitigation mandated by the MOA would be identical to that discussed for the Kilarc Development.

Our Analysis

The Proposed Action would create minor to moderate adverse long-term effects for archaeological resources. Although no National Register eligible archaeological resources were identified within the APE for the Cow Creek Development, three unevaluated resources have been identified within the APE. These resources would be treated as National Register-eligible until such time that they are fully evaluated.

Although mitigation would be implemented to minimize adverse effects on archaeological resources, the remaining unevaluated sites are located on roads (482-12-04 and 482-12-05/H) and likely would continue to experience surface erosion, creating minor to moderate effects for those resources. Overall, with the implementation of mitigation techniques, there would be minor long-term adverse effects on archaeological resources.

Historic Resources

Surrender of the project would mean that the powerhouse would no longer be protected by federal jurisdiction under the NHPA, and would cause an unavoidable adverse effect. However, the MOA executed on DATE NEEDED would mitigate any effects on historic resources created by implementation of the surrender. Implementation of mitigation mandated by the MOA would be identical to that discussed for the Kilarc Development.

Our Analysis

The Proposed Action would create major effects on historic resources. The Cow Creek powerhouse was identified as a historic property within the APE for the Cow Creek Development. In preparation for surrender, the facility would be abandoned in place and all associated hydropower mechanical and electrical equipment removed.

Although removal of hydropower-related mechanical and electrical equipment from the Cow Creek powerhouse would diminish the historic integrity of this resource, creating adverse effects, the above-described measures would ensure that the unavoidable adverse effects to cultural resources and historic properties, as part of the surrender process, are successfully mitigated for to the extent possible and should be included as part of surrender implementation.

Ethnographic Resources

PG&E has indicated that it plans to obtain lands held in trust by the BIA for the purposes of implementing any surrender activities. Otherwise, the Proposed Action would have no effects on ethnographic resources. Mandated treatment of accidental discovery of human remains would be identical to that discussed for the Kilarc Development.

3.3.11.3 Environmental Effects of Action Alternative 1

Kilarc Development

Under AA1, the Kilarc forebay and related infrastructure would be maintained in order to provide recreational access. Features of the Kilarc Development that are not necessary to forebay maintenance would be removed as described in the Proposed Action. Features not needed to maintain the forebay would include the penstock and penstock intake, as well as the Kilarc powerhouse and switchyard. All unneeded features would be decommissioned as described in the Proposed Action.

Our Analysis

Anticipated adverse effects on archaeological, historic, and ethnographic resources within the Kilarc Development under AA1 would be the same as those under the Proposed Action, as discussed above. The MOA, also described above, would mitigate the major long-term adverse and other effects on historic resources created by implementation of the surrender.

Cow Creek Development

Under AA1, the Cow Creek Development would be decommissioned as described in the Proposed Action.

Our Analysis

Anticipated adverse effects on archaeological, historic, and ethnographic resources within the Cow Creek Development under AA1 would be identical to those under the Proposed Action, as discussed above. The MOA, also described above, would mitigate the major long-term adverse and other effects on historic resources created by implementation of the surrender.

3.3.11.4 Environmental Effects of Action Alternative 2

Kilarc Development

Under AA2, the Kilarc Development would be decommissioned as described in the Proposed Action.

Our Analysis

Anticipated adverse effects on archaeological, historic, and ethnographic resources within the Kilarc Development under AA2 would be the same as those under the Proposed Action, as discussed above The MOA, also described above, would mitigate the major long-term adverse and other effects on historic resources created by implementation of the surrender.

Cow Creek Development

Under AA2, the South Cow Creek main canal would be maintained; however, the Cow Creek powerhouse and switchyard would be decommissioned as described in the Proposed Action.

Our Analysis

Anticipated adverse effects on archaeological, historic, and ethnographic resources within the Cow Creek Development under AA2 would be the same as those under the Proposed Action, as discussed above. The MOA, as described above, would mitigate the major long-term adverse and other effects on historic resources created by implementation of the surrender.

3.3.11.5 Environmental Effects of No Action

Kilarc and Cow Creek Developments

Under the No-Action Alternative, the project would continue to operate in the same manner as the current license. All cultural resources and historic properties would continue to be managed as such at the Kilarc and Cow Creek Developments.

Our Analysis

The No-Action Alternative would create no adverse effects on archaeological, historic, or ethnographic resources at the Kilarc and Cow Creek developments. Operation of the project would continue as under current license conditions, with all requirements pertaining to cultural resources in place. The powerhouses would remain in-use and under federal jurisdiction with no alterations, therefore continuing to receive routine maintenance and up-keep.

3.4 CUMULATIVE EFFECTS ANALYSIS

Cumulative effects are defined above in section 3.2. Based on PG&E's pre-filing consultation and public scoping comments, staff have identified five potentially cumulatively affected resources for analysis relative to this action: geology and soil (sediment), water quantity (flow distribution), water quality (water temperature and sediment transport), aquatic resources (migratory fish species), land use (agricultural uses), and cultural resources. One commenter requests that socioeconomics be added to the cumulative effects analysis. Staff considered this request, but ultimately finds that no socioeconomic cumulative effects would occur as a result of the Proposed Action.

3.4.1 Past Actions

3.4.1.1 Geology and Soil

Accumulated sediments behind the diversion dams of the Kilarc-Cow Creek Project have reduced water storage capacity to negligible. Given the bed load and upstream sources of material, it appears that sediment quickly filled these impounded areas within a short time following their construction. Unlike large dams and reservoirs that accumulate sediment and starve downstream reaches of sediment, the project dams are small and it is likely that flow events capable of mobilizing and transporting sediment have overflowed the diversion dams and resulted in a relatively natural transport and distribution of sediment material downstream.

3.4.1.2 Water Quantity

The quantity of water available from runoff and groundwater discharge to stream channels of many Central Valley tributaries has been affected by diversions for hydroelectric power generation, agriculture, livestock, industrial, and residential use. In 1969, water rights in the Cow Creek watershed were adjudicated in Shasta County Superior Court. The Cow Creek Adjudication Decree (No. 38577, August 25, 1969) details, as appropriate, the priority class, location, timing, magnitude, diversion share, use, and acres irrigated for each existing water right in the watershed. The Adjudication Decree maps 16 non-project water rights upstream of the South Cow Creek main canal diversion dam, the project diversions on Mill Creek and South Cow Creek, and the non-project Wagoner Ditch and Abbott Ditch on South Cow Creek between Mill Creek and Hooten Gulch. The total water allocation excluding the project diversions within and upstream of the Cow Creek development is 64.79 cfs. In addition to the three project-

related diversions, one water right is mapped on Canyon Creek and one on Old Cow Creek between Canyon Creek and the Kilarc tailrace in proximity to the Kilarc Development. There is one water allocation (1.51 cfs) in addition to the project diversions within the affected reach of the Kilarc Development on Canyon Creek. Numerous other rights are mapped downstream of the project on South Cow and Old Cow Creeks and continuing down Cow Creek below their confluence totaling 118.57 cfs.

3.4.1.3 Water Quality

Water quality in the Central Valley watershed including Cow Creek and its tributaries is affected by natural geomorphologic conditions in portions of the watershed, e.g., mass wasting of steep unstable stream banks, as well as anthropogenic factors, e.g., hydraulic and hardrock mining, timber harvesting, livestock grazing. Tributaries such as Old Cow and South Cow Creeks that originate and drain the western slope of the Cascades have extensive reaches with steep channel gradients and steep banks. Unconsolidated material comprising the steep banks in some of these areas can be unstable and subject to mass wasting, particularly during rapid changes in flow and high flow periods, causing fluctuations in turbidity. These conditions can be exacerbated when disturbed by human activities in the riparian zone.

Many of these tributaries are managed for coldwater fisheries (e.g., trout and other migratory salmonids) and are dependent on runoff from snow melt and groundwater discharge to maintain cool water temperatures throughout the year and particularly during periods of low flow during the summer. In addition to the potential effects on water temperature of low flows in bypassed reaches associated with hydropower generation at projects like Kilarc-Cow Creek (see section 3.3.2, *Water Resources*), loss of shade from clearing in riparian areas and increased temperature of return water from diversions used for flood irrigation of pasturage and agricultural acreage can also lead to increases in water temperature.

Runoff from historic mining activities has transported contaminants, metals in particular, into stream channels where depositional areas (e.g., upstream of diversion dams for hydropower and other water users) can accumulate sediments with elevated metal concentrations. Leaching and resuspension during periods of high and scouring flows have the potential to result in elevated concentrations of dissolved and suspended contaminants in the water column.

Historic timber harvest practices (e.g., clearing and access construction and maintenance) have been a potential source of sediment and turbidity in streams. Existing permitting and requirements for implementation of BMPs have reduced these sources. Recently implemented regulations in California increased the size of riparian buffer zones and significantly restricted activities such as timber harvest adjacent to streams designated as habitat for listed species of anadromous salmonids, providing further protection to water and aquatic resources. Sierra Pacific Industries has specifically commented on the potential effects on their operations and land management associated

with removal of fish migration barriers at the Kilarc Development and restoration of anadromous populations to Old Cow Creek.

3.4.1.4 Fisheries

Migratory fish runs in the Sacramento River and its Central Valley tributaries have significantly declined as a result of many factors, including excessive commercial harvest of migratory fish stocks, freshwater habitat degradation associated with mining activities during the 1800s, and construction of the first dams and water projects on the Central Valley system in the 1880s. Population growth and demands for water resources and associated changes in land use, including agriculture and timber management, also affected aquatic habitat for these species. Replacement of riverine habitats with impoundments, together with blocked access to upstream spawning areas, severely reduced the numbers of steelhead trout, various runs of Chinook salmon, and other migratory species in the Central Valley area. Loss of migratory fish runs had an immediate effect on the public's ability to use the resource for commercial and recreational purposes. The historical reliance of Indian tribes on the river's large runs of fish for sustenance and cultural purposes also was curtailed. Loss of native fish stocks also had ecological impacts by interrupting the exchange of marine-derived nutrients between freshwater and marine ecosystems, and by reducing the forage provided by anadromous species to predatory fish and wildlife.

Various remedies have been tried over the years to restore fish populations in the Sacramento/San Joaquin system, typically involving construction of fish ladders and screens at dams and water diversions/intakes, and stocking of hatchery raised steelhead and salmon. Although such measures have helped maintain the existence of some migratory species, the robustness of stocks has been impaired due to reduced genetic diversity, fewer distinct populations, and far fewer adults returning to spawn. Many of these stocks have been federally listed or considered for listing with development of associated restoration and management plans and protection of critical habitat and essential fish habitat. The presence of multiple dams can result in significant cumulative losses as a result of delay in upstream movement, and injury or mortality to migratory fish during passage up or downstream at dams and unscreened diversions. In recent years, in addition to stocking and fish ladders, breaching or removal of dams have become serious considerations at selected sites as part of migratory fish species restoration strategies.

Consumptive water rights throughout the Central Valley, and specifically within the Cow Creek watershed, affect the volume of water within natural stream channels and thus aquatic habitat for migration and spawning by anadromous and resident fish. The need for these diversions is typically greatest during the dry season when natural flows in stream channels are at their annual low levels. Reduced natural flows due to diversion projects may have also adversely affected the ability of migratory species to negotiate upstream passage at some natural barriers that might otherwise be passable.

3.4.1.5 Land Use

Agricultural lands exist in the Old Cow Creek and South Cow Creek valleys that are supported by runoff and groundwater discharge to stream channels, and by diversions as described in section 3.3.2.1, *Water Quantity*. The Abbott Diversion diverts water pursuant to the Cow Creek Adjudication Decree (see section 3.3.2.1, *Water Quantity*) throughout the year from Hooten Gulch below the Cow Creek powerhouse. The water diverted is used for domestic and agricultural uses, including the irrigation of 312 acres of pasture and hay lands.

3.4.1.6 Cultural Resources

No cumulative effects are anticipated under past actions for historic or ethnographic resources within the Kilarc Development or the Cow Creek Development.

3.4.2 Proposed Action

3.4.2.1 Geology and Soil

The Proposed Action would result in partial removal of the diversion dams on Old Cow Creek and South Cow Creek. The volume of sediment retained behind these diversion structures is relatively small and PG&E has proposed to allow high flows (e.g., bank full or higher flow events) to mobilize and redistribute this material. Downstream movement of the sediment after dams are removed would not likely affect substrate quality or quantity beyond the bypassed reaches. As discussed in section 3.3.2.2, *Water Quality*, the capacity of these diversion structures to retain sediment material was probably exhausted early in the life of these structures, and sediment mobilization and transport at appropriate flows have been relatively natural for many years.

Removal of the diversion structures would not affect the frequency and magnitude of bed mobilizing flows and thus would not be likely to change the existing regimen of downstream sediment transport after the initial redistribution of trapped sediment. These reaches are sediment starved; specifically, the capacity of the natural flows to mobilize and transport sediment is greater than the available material. This would not change under the Proposed Action; thus, the Proposed Action will not contribute to cumulative effects on geology and soil resources in the Cow Creek watershed.

3.4.2.2 Water Quantity

The Proposed Action would restore full natural flows and a seasonal hydrograph to the project-related bypassed reaches of North Canyon Creek, South Canyon Creek, Old Cow Creek, Mill Creek, and South Cow Creek. Flows in Old Cow Creek, South Cow Creek, and Cow Creek still would be affected by withdrawal at other adjudicated water diversions, many of which are consumptive in nature. PG&E's share (1.44 cfs) of the German Ditch diversion from South Cow Creek to Mill Creek for rediversion back to South Cow Creek would be surrendered and remain in South Cow Creek.

Perennial flows in Hooten Gulch downstream of the Cow Creek powerhouse would be reduced to seasonal ephemeral conditions similar to Hooten Gulch upstream of the powerhouse. This reduction in flows in Hooten Gulch would significantly reduce the ability of the ADU and Tetrick Hydroelectric Project to access their full water rights at the current points of diversion. In addition, The Kilarc and Cow Creek forebays would be drained, graded, and filled, resulting in a permanent loss of these water resources.

Over-all the Proposed Action would have a positive net benefit on water quantity resources in the bypassed reaches of Old Cow and South Cow Creeks and an adverse impact on water quantities available for ADU and the Tetrick Ranch. However, because the watershed is fully adjudicated and the Proposed Action will not change the adjudication, neither the benefits nor impacts of the Proposed Action would contribute significantly to cumulative effects on water quantity in the Cow Creek watershed.

3.4.2.3 Water Quality

The return of a natural flow regime to the Old Cow and South Cow Creek bypassed reaches would likely result in slightly lower summer water temperatures in these reaches benefiting cold water aquatic resources. Construction activities associated with the Proposed Action would likely have short term, minor adverse impacts to water quality. Over-all, the Proposed Action would not contribute significantly to cumulative effects on water quality in the Cow Creek watershed.

3.4.2.4 Fisheries

The anticipated benefit to fisheries from the Proposed Action would be expansion of available habitat to benefit restoration of populations of RTE anadromous species, specifically Central Valley Steelhead DPS and Central Valley fall and late-fall Chinook salmon ESU, as well as resident species. Removing the Kilarc Development diversion structure would increase water quantity during low flow periods and improve access to spawning substrates in the lower portion of the Old Cow Creek bypassed reach. The seasonal flow regime at Whitmore Falls would not change; therefore, access for steelhead to the Old Cow Creek bypassed reach upstream of this location would continue to be restricted. If steelhead is able to pass above Whitmore Falls during periods of high flow, as proposed by the resource agencies, this would open up approximately 2.7 miles of anadromous habitat in Old Cow Creek. It is not likely that fall and late-fall run Chinook would gain access to habitat upstream of Whitmore Falls. Access above barrier OC-11 in the middle of the Old Cow Creek bypassed reach would not be provided by the Proposed Action.

Steelhead are able to pass through the South Cow Creek bypassed reach and use the existing fish ladder at the diversion dam to access upstream portions of the watershed. The existing fish ladder is considered by the resource agencies to not meet current state-of-the-art standards; therefore, removal of the diversion dam could improve access to habitat in the upstream watershed. Higher flows and associated water depths also could improve spawning substrate availability within the bypassed reach. Additional habitat for

spawning and juvenile growth of Chinook salmon could become more accessible after removing the Cow Creek Development diversion structure; however, based on information related to the historic use of these reaches, it is uncertain that useable habitat in the Cow Creek watershed for Chinook salmon would expand as a result.

3.4.2.5 Land Use

As described in 3.4.2.2, *Water Quantity*, above, the Proposed Action would restore full natural flows to the project-related bypassed reaches. Under the Proposed Action, PG&E's share of the flows would be surrendered and remain in South Cow Creek. Augmented flows to Hooten Gulch downstream of the Cow Creek powerhouse would cease.

The loss of existing flows in the lower reach of Hooten Gulch would interrupt irrigation water flowing from Hooten Gulch at the Abbott Diversion. There would be a major long-term adverse effect on domestic and agricultural uses for crop, pasture, and livestock production. The Proposed Action at Cow Creek could conflict with the preservation of agricultural land and land uses as contained in Shasta County's General Plan, indirectly, by removing the flows to Abbott Diversion.

The Proposed Action at the Kilarc Development would not have any cumulative effects on existing land use.

3.4.2.6 Cultural Resources

The Proposed Action would create minor to moderate adverse effects for the two archaeological sites (482-12-04 and 482-12-05/H) located within the Kilarc Development. However, the nature of the location of the resources makes them susceptible to surface erosion from vehicular traffic. No cumulative effects are anticipated under the Proposed Action for ethnographic resources within the Kilarc Development or the Cow Creek Development. The Proposed Action would create cumulative impacts to the historic powerhouses at both developments because Federal protections would no longer be in place into the future due to taking them out of Federal jurisdiction.

3.4.3 Action Alternative 1

3.4.3.1 Geology and Soil

Under AA1, effects on geology and soil resources would be similar to those under the Proposed Action. Most of the sediment trapped behind the existing Kilarc diversion dam would remain in place, although some material in the immediate vicinity of the dam may be released in order to construct the new fish ladder and screen and modify the spillway to increase minimum flows. As with the Proposed Action, we do not expect this alternative to contribute to cumulative effects on geology and soil resources in the Cow Creek watershed.

3.4.3.2 Water Quantity

Action Alternative 1 would have cumulative water quantity effects similar to those under the Proposed Action. The main difference would be the maintenance of the Kilarc forebay and the continued restriction of flows in the Old Cow Creek bypassed reach, although flows in this reach would be greater than those under the No-Action Alternative and would still provide a long-term benefit to water quality and aquatic resources. Overall AA1 would have a positive net benefit on water quantity resources in the bypassed reach of Old Cow Creek but this would not contribute significantly to cumulative effects on water quantity in the Cow Creek watershed.

3.4.3.3 Water Quality

Under AA1, the increase in flows in the Old Cow and South Cow Creek bypassed reaches would likely result in slightly lower summer water temperatures in these reaches benefiting cold water aquatic resources. Construction activities associated with this alternative would likely have short term, minor adverse impacts to water quality. Overall, AA1 would not contribute significantly to cumulative effects on water quality in the Cow Creek watershed.

3.4.3.4 Fisheries

The cumulative effects on fisheries under AA1 would be similar to those under the Proposed Action. In the long-term, the re-establishment of a natural flow regime in North and South Canyon Creeks, Mill Creek, and South Cow Creek, with removal of the diversion dams and canals, would benefit fish through improvements to aquatic habitat and water quality. The continued diversion of flows from Old Cow Creek at the Kilarc diversion dam, although less than those in the Proposed Alternative, would potentially benefit fish habitat in the bypassed reach when natural flows are low. Higher flows would decrease the transit time through the Old Cow Creek bypassed reach and sustain cooler water temperatures in the channel between the Kilarc diversion dam and the Kilarc tailrace. Under this alternative, a fish screen installed at the entrance to the Kilarc main canal would benefit fish by preventing entrainment of fish from Old Cow Creek into the canal.

3.4.3.5 Land Use

The cumulative effects on land use at the Cow Creek Development under AA1 would be identical to those under the Proposed Action. The effects of AA1 at Kilarc would be identical to those under the No-Action Alternative. There would be no cumulative effects on existing land uses under AA1 at the Kilarc Development.

3.4.3.6 Cultural Resources

The cumulative effects on cultural resources under AA1 would be the same as those under the Proposed Action.

3.4.4 Action Alternative 2

3.4.4.1 Geology and Soil

Under AA2, effects on geology and soil resources would be similar to those under the Proposed Action. Most of the sediment that has accumulated upstream of the South Cow Creek diversion dam would remain in place, although a portion of the bed material in the immediate vicinity of the dam could be removed to facilitate modifications to the spillway, fish ladder, and fish screen. As with the Proposed Action, we do not expect AA2 to contribute to cumulative effects on geology and soil resources in the Cow Creek watershed.

3.4.4.2 Water Quantity

Action Alternative 2 would have cumulative water quantity effects similar to those under the Proposed Action. The main difference would be the maintenance of the Cow Creek forebay and flows in the Hooten Gulch, and the continued restriction of flows in the South Cow Creek bypassed reach, although flows in this reach would be greater than those under the No-Action Alternative and would still provide a long-term benefit to water quality and aquatic resources. Over all, AA2 would have a positive net benefit on water quantity resources in the project area but this would not contribute significantly to cumulative effects on water quantity in the Cow Creek watershed.

3.4.4.3 Water Quality

Under AA2, the increase in flows in the Old Cow and South Cow Creek bypassed reaches would likely result in slightly lower summer water temperatures in these reaches benefiting cold water aquatic resources. Construction activities associated with this alternative would likely have short term, minor adverse impacts to water quality. Overall, Action Alternative 2 would not contribute significantly to cumulative effects on water quality in the Cow Creek watershed.

3.4.4.4 Fisheries

The cumulative effects on fisheries under AA2 would be similar to those under the Proposed Action. In the long-term, the re-establishment of a natural flow regime in the Kilarc Development's bypassed reaches could result in benefits to fish through improvements to spawning substrate, increased water quantity and cooler water temperature in the bypassed reach. Natural high flows would be relatively unaffected by AA2 during late fall through early spring when steelhead and late fall-run Chinook salmon are present. Continued flows through Hooten Gulch, downstream of the Cow Creek powerhouse, could potentially sustain aquatic habitat for adult steelhead, although the extent to which steelhead would utilize this habitat and the effects of reducing flows in this reach as compared to the No-Action Alternative are unknown. An unknown percentage of young steelhead hatched in Hooten Gulch would continue to be susceptible to entrainment into Abbott Ditch without construction of a fish screen at the entrance to the ditch.

3.4.4.5 Land Use

Under AA2, there would no effect on land use at the Cow Creek Development. Flows to the Abbott Diversion for irrigation and agricultural crop and pasture lands would continue. The effects of AA2 at Kilarc would be identical to those under the Proposed Action. There would be no cumulative effects on existing land use under AA2 at the Kilarc Development.

3.4.4.6 Cultural Resources

The cumulative effects on cultural resources under AA2 would be the same as those under the Proposed Action.

This page intentionally left blank.

4.0 CONCLUSIONS AND RECOMMENDATIONS

4.1 COMPARISON OF ALTERNATIVES

4.1.1 Geologic and Soil Resources

Under the Proposed Action, AA1, and AA2, the full, natural, geomorphically significant peak flows along South Cow Creek and Old Cow Creek would be nearly the same as under existing licensed conditions. The removal of the diversion dams under the Proposed Action (for Old Cow and South Cow Creeks), AA1 (for South Cow Creek), and AA2 (for Old Cow Creek) would restore the annual peak runoff magnitude, and the associated sediment transport capacity of these channels. Following removal of the Kilarc main canal diversion dam under the Proposed Action and AA2, about 580 cubic yards of total stored sediment would be redistributed downstream by natural flow conditions, although about 230 to 290 cubic yards of this material would be readily mobilized only at very high flows. Under the Proposed Action and AA1, the entire 1,400 cubic yards of sediment eventually would be transported downstream.

Under AA1, the long-term environmental effects at the Kilarc Development would be similar to those effects described under the No-Action Alternative. There would be potential short-term effects due to disturbance and erosion during construction of the fish ladder and fish screen. Additional short-term effects could occur at the Kilarc forebay during construction to reconfigure the relative location of the spillway and main canal discharge. Environmental effects at the Cow Creek Development would be the same as for the Proposed Action.

Under AA2, the long-term environmental effects at the Cow Creek Development would be similar to those effects under the No-Action Alternative. There would be potential short-term effects due to disturbance and erosion during removal and reconstruction of the fish ladder and fish screen, and any necessary modification of the spillway and gates at the South Cow Creek main canal diversion dam, and during deconstruction of the Mill Creek structures. Additional short-term effects could occur at the Cow Creek forebay during filling, grading, and construction to extend the main canal to the penstock intake. Environmental effects at the Kilarc Development would be the same as for the Proposed Action.

Under the No-Action Alternative, Kilarc-Cow Creek Project infrastructure and adjacent areas would continue to be well vegetated, armored, or generally protected from erosion. Sediment accumulated upstream of the Kilarc and South Cow Creek main canal diversion dam would remain in place and would not be available to bypassed stream channels.

In summary, because project operations have not significantly altered geology and soil resources or sediment transport in the Old Cow and South Cow Creeks,

implementation of the Proposed Action, AA1, or AA2 would not have significant impacts on these resources. The Proposed Action, AA1, and AA2 would all have similar construction-related, minor, adverse impacts.

4.1.2 Water Resources

Under the Proposed Action, and Action Alternatives 1 and 2, there would be an increase in average monthly flows in the reaches of Old Cow and South Cow Creeks that are currently bypassed for hydropower operations. Tables 24 and 25 present a comparison of estimated average monthly flows in the bypassed reaches of Old Cow Creek and South Cow Creek, respectively, under the existing license, Proposed Action, and alternatives, as they were calculated in the methods described in section 3.3.2.1, *Water Quantity*.

Table 24. Comparison of estimated average monthly flow conditions in the bypassed reach of Old Cow Creek at the Kilarc main diversion dam under the existing license, Proposed Action, and Alternatives. (Source: Staff).

Month	Licensed Condition (cfs)	Proposed Action (cfs)	AA1 (cfs)	AA2 (cfs)	No-Action Alternative (cfs)
January	103	140	120	140	103
February	95	137	117	137	95
March	88	131	111	131	88
April	52	97	77	97	52
May	59	105	85	105	59
June	38	75	55	75	38
July	31	62	42	62	31
August	30	56	36	56	30
September	14	39	20	39	14
October	8	33	20	33	8
November	25	55	35	55	25
December	57	94	74	94	57

Table 25. Comparison of estimated average monthly flow conditions in the bypassed reach of South Cow Creek at the Cow Creek Diversion Dam under the existing license, Proposed Action, and Alternatives. (Source: Staff).

Month	Licensed Condition (cfs)	Proposed Action (cfs)	AA1 (cfs)	AA2 (cfs)	No-Action Alternative (cfs)
January	204	252	252	239	204
February	185	236	236	222	185
March	196	249	249	236	196
April	126	179	179	166	126
May	74	122	122	109	74
June	30	68	68	54	30
July	10	35	35	22	10
August	6	26	26	13	6
September	6	27	27	14	6
October	9	38	38	25	9
November	55	93	93	80	55
December	123	174	174	160	123

Under the Proposed Action, average monthly flows in the Old Cow Creek bypassed reach would likely range from 33 to 140 cfs, compared to flows under the existing licensed condition which range from about 8 to 103 cfs (Table 24). In the South Cow Creek bypassed reach, average monthly flows under the Proposed Action would likely range from 26 to 252 cfs, compared to flows under the existing licensed condition which range from 6 to 204 cfs (Table 25). Under AA1, flows in Old Cow Creek would also increase above existing licensed conditions but average monthly flows would be less under AA1 than under the Proposed Action, while flows in the bypassed reach of South Cow Creek would be the same as under the Proposed Action. Similarly, under AA2, flows in South Cow Creek would increase above existing licensed conditions but average monthly flows would be less under AA2 than under the Proposed Action, while flows in the Old Cow Creek bypassed reach would be the same as under the Proposed Action. The greatest increase in flows in the bypassed reaches under the Proposed Action, and Action Alternatives 1 and 2, would be realized under low flow conditions. There would be no adverse effects in the bypassed reaches associated with the negligible changes in

the annual peak flow regime from the Proposed Action. Flows in the bypassed reaches are the same under the No-Action Alternative and licensed conditions.

The Proposed Action and AA2 would result in a permanent loss of the 4.5 acre Kilarc forebay because flows would no longer be diverted for power generation. Action Alternative 1 and the No-Action Alternative would preserve the Kilarc forebay at its current volume, surface area, and elevation, although flows to the forebay would be less than under existing licensed conditions.

The Proposed Action and AA1 would result in less flow in Hooten Gulch below the powerhouse. This reach of Hooten Gulch would return to natural seasonal ephemeral conditions similar to those upstream of the powerhouse. The loss of flows to this stretch of Hooten Gulch would permanently and significantly reduce flows available to the Tetrick Hydroelectric Project and for ADU at the existing points of diversion. Action Alternative 2 and the No-Action Alternative would maintain sufficient flow in Hooten Gulch so that ADU could maintain access to their water right at the existing diversion and Tetrick Hydroelectric Project could continue to operate, although at a lower rate than under current conditions.

The increase in flows in the bypassed reaches of Old Cow and South Cow Creek under the Proposed Action and Action Alternatives 1 and 2 would likely decrease average stream temperatures slightly. There would likely be minor adverse impacts to water quality as a result of the construction activities associated with the Proposed Action and Action Alternatives 1 and 2. However, these impacts are expected to be temporary and would be minimized by PG&E's proposed mitigation measures.

4.1.3 Fisheries and Aquatic Resources

Under the Proposed Action, fisheries and aquatic resources would significantly benefit over the long-term, when compared to the existing conditions. Restoration of the natural full seasonal variability of flows, associated restoration of a more natural sediment transport regime, redistribution of entrapped coarse sediment upstream of the diversion dams, and cooler water temperatures (see section 3.3.1, *Geology and* Soils; section 3.3.2, *Water Resources*) could improve and expand fish spawning substrate and habitat for resident species in the bypassed reaches of both Old Cow Creek and South Cow Creek. These improvements would also benefit migratory salmonids in the bypassed reach of South Cow Creek. Higher flows in South Cow Creek would facilitate the passage of steelhead through Wagoner Canyon and above the location of the South Cow Creek diversion dam to where additional spawning habitat is available. Generally higher flows year-round through the bypassed reaches would improve accessibility opportunities for resident fish passage at marginal barriers in the Old Cow Creek bypassed reach and resident and migratory species through Wagoner Canyon in the South Cow Creek bypassed reach.

Also under the Proposed Action, water temperatures in the Old Cow Creek bypassed reach would be expected to be cooler, when compared to existing conditions.

While the improved flow regime would also result in lower water temperatures in the South Cow Creek bypassed reach, it is still unlikely that summer temperatures would improve enough to meet coldwater fisheries criteria. During deconstruction actions, there may be short-term adverse effects on resident fish due to possible stranding during impoundment drawdowns and on fish habitat, but PG&E's proposed mitigation measures would reduce these impacts. Under the Proposed Action there would be some loss of aquatic habitat within the canals and project forebays; however, the habitat improvements in the bypassed reaches is thought to outweigh the poor quality habitat loss in the canals.

Action Alternative 1 would expand and improve available habitat by increasing flows in the Old Cow Creek bypassed reach above the No-Action Alternative, as described in section 3.3.2, *Water Resources*, with potential enhancement of habitat in the bypassed reach during periods when flows in Old Cow Creek are less than 50-70 cfs. However, flows in the bypassed reach would be less than flows under the Proposed Action. Action Alternative 1 also would require installation of a fish screen at the entrance to the Kilarc main diversion canal to exclude juvenile and adult fish in Old Cow Creek from entering the canal and moving downstream to the Kilarc forebay. Action Alternative 1 would continue to support existing aquatic and riparian habitat along the Kilarc diversion canal. Action Alternative 1 also would retain the Kilarc forebay and the associated recreational facilities and fishery. Effects on fisheries and aquatic resources at the Cow Creek Development, under Action Alternative 1 would be the same as those effects described under the Proposed Action.

Action Alternative 2 would expand and improve available habitat by increasing flows in the South Cow Creek bypassed reach above the No-Action Alternative, as described in section 3.3.2, *Water Resources*, with potential enhancement of habitat in the bypassed reach during periods when natural flows at the South Cow Creek diversion dam are less than 50-60 cfs. However, flows in the bypassed reach would be less than flows under the Proposed Action. Continued flows to Hooten Gulch under AA2 would maintain aquatic habitat and cool water temperatures year-round similar to the No-Action Alternative, although it is uncertain whether adult steelhead could negotiate the low flows in Hooten Gulch below the Abbott Ditch diversion dam without modification of the channel configuration and construction of a fish ladder. Providing access for steelhead to Hooten Gulch would leave an unknown percentage of young steelhead hatched in Hooten Gulch susceptible to entrainment into Abbott Ditch unless a fish screen was constructed at this diversion. The environmental effects on aquatic resources at the Kilarc Development, under Action Alternative 2 would be the same as described for the Proposed Action.

Under the No-Action Alternative, there would be no disturbance of existing environmental conditions at the site, and there would be no new environmental protection, mitigation, or enhancement measures implemented.

In conclusion, the Proposed Action and action alternatives would all increase aquatic habitat in the bypassed reaches; however, the Proposed Action would provide the

greatest increase in flow and habitat, for both resident and migratory aquatic species. Removal of the diversion dams under the Proposed Action, which would not occur under the other alternatives, would release gravels stored behind the diversion dam and enhance downstream fish spawning habitat.

4.1.4 Botanical Resources

Under the Proposed Action, disturbance of upland, riparian, and wetland vegetation within the Kilarc and Cow Creek Developments generally would be temporary. A riparian and wetland system more natural to the seasonal and cyclic hydrologic conditions that prevailed prior to existence of the project would be established throughout the project area over the long-term. Elimination of seepage from project facilities could adversely affect vegetation associated with wetlands, swales, and seeps that have become established adjacent to existing project facilities based on existing licensed conditions. Freshwater wetlands fringing forebay shorelines would be adversely affected by dewatering and back-filling of the two forebays. Existing riparian areas within Hooten Gulch may be reduced in extent as augmentation of flows downstream of the Cow Creek powerhouse would end after the license surrender is complete. Activities that result in soil disturbance and alterations in water levels may adversely spread invasive plant species. Special status species mountain lady's slipper and big-scale balsam-root are expected to be unavoidably adversely affected by the Proposed Action. Additional short-term adverse effects on vegetation would occur from the construction of temporary access roads or the improvement of existing roads for the proposed deconstruction work. However, implementation of PG&E's proposed PM&E measures, including pre-construction surveys, maintaining the existing seed bank, and mitigation and monitoring to restore riparian and wetland areas, would minimize adverse effects of the Proposed Action.

Under AA1, the amount of vegetation adversely affected would be less than under the Proposed Action since not all of the Kilarc Development would be decommissioned. Disturbance/removal of vegetation would be temporary, and once activities are completed, it is expected that vegetation would become re-established. Decommissioning of the North and South Canyon diversions, canals, siphon and penstock, penstock intake, powerhouse, and switchyard at the Kilarc Development would result in some disturbance or temporary removal of vegetation. Additional disturbance or temporary removal of vegetation would occur during installation of a fish passage facility at the Kilarc main canal diversion dam but would be minor and short-term. The effects of implementing AA1 at the Cow Creek Development would be the same as for the Proposed Action.

Effects on vegetation including riparian, wetland, and special status plant species as a result of implementing AA2 would result in the disturbance or removal of vegetation as described for the Proposed Action, but would be specific to the activities of the Proposed Action at the Kilarc Development and for the decommissioning of the Mill Creek diversion dam, canal, powerhouse, and switchyard at the Cow Creek Development.

The special status plant species mountain lady's slipper and big-scale balsam-root would be unavoidably adversely affected as described for the Proposed Action. Implementation of PG&E's proposed PM&E measures would help mitigate effects to populations of big-scale balsam-root. Fringe freshwater wetlands along the shoreline of the Cow Creek forebay would be adversely affected as the forebay is dewatered, filled, and graded. Action Alternative 2 would therefore result in minor, limited adverse effects to vegetation communities in the Cow Creek Development and continued long-term benefits to riparian and wetland habitat within Hooten Gulch and along South Cow Creek.

Under the No-Action Alternative, continued operation of the Kilarc Development under current license conditions would have no effect on upland vegetation resources within the project boundary. Continued operation of the Cow Creek Development would continue to provide a long-term benefit to the riparian habitat and wetlands of Hooten Gulch and the project area. Riparian areas and seeps that occur as a result of project operations (flows and leakage) would also continue to benefit by remaining undisturbed and subject only to periodic flooding/inundations as a result of meteorological events. No impacts to upland vegetation or big-scale balsam-root would occur during continued operation of the Cow Creek Development under the No-Action Alternative.

In comparison, the Proposed Action results in slightly more adverse impacts than AA1 or AA2 because the action alternatives would continue to provide undisturbed riparian and wetland habitat around one of the two forebays. Additionally, under AA2, the continuation of flows at the Cow Creek development would continue to support riparian and wetland vegetation around Hooten Gulch.

4.1.5 Wildlife

The Proposed Action may result in temporary effects on wildlife species sensitive to noise, lighting, and human activity. Species intolerant of disturbance that are mobile enough to flee or avoid the areas of activity would leave until activity subsides. Activity associated with the Proposed Action may also result in the mortality of non- or minimally mobile wildlife species. The foothill yellow-legged frog and northwestern pond turtle that have been observed in the South Cow Creek bypassed reach and Hooten Gulch may be adversely affected by sediment releases and disappearance of backwater pools at the diversions associated with diversion removal. However, discontinuation of diversions to the Cow Creek powerhouse during spring would minimize potential effects on amphibians and turtles from rapid loss of aquatic habitat, and the expected increase in summer flows to South Cow Creek would provide long-term habitat benefits to the foothill yellow-legged frog. The Proposed Action may have minor adverse effects on existing potential habitat for special status bird species. For non-status bird species that may nest in vegetation communities at the Kilarc and Cow Creek Developments, unavoidable removal of vegetation during the nesting season could result in nest abandonment, direct loss of nests, and the loss of a breeding season for the affected avian species. The removal of structures or sealing of tunnels could cause disturbance or direct mortality to bat species that may roost in affected structures. The proposed preconstruction surveys and subsequent measures, if needed; personnel training; wildlife exclusion; and post-decommissioning monitoring proposed by PG&E would help mitigate any potential adverse effects to wildlife.

Action Alternative 1 would initially affect the foothill yellow-legged frog and northwestern pond turtle in the South Cow Creek bypassed reach and Hooten Gulch as a result of ground disturbance, but would provide long-term benefits to these species by enhancing riparian habitat through improved flow in the bypassed reach. Effects on wildlife at the Kilarc Development would primarily occur as a result of localized disturbance in the vicinity of the North and South Canyon diversions, canals, and siphons. The open water of the Kilarc forebay would remain under AA1 and would continue to provide beneficial foraging and resting habitat for amphibians, mammals and birds. Maintenance of a minimum instream flow in the bypassed reach would provide a more consistent water source and would benefit wildlife, especially amphibians and foraging species.

Under the Proposed Action, AA1 and AA2, the loss of open water habitat for aerial foraging birds, waterfowl, and piscivorous species such as osprey and bald eagle would occur with the dewatering and backfilling of the Kilarc and/or Cow Creek forebays. Birds that have previously used the open waters of the forebays would relocate to another water source to forage; therefore, significant long-term adverse effects to birds would not result from the dewatering of the forebays. Mammals that use the forebays as a water source could have long-term adverse effects from the dewatering of the forebays but will likely travel to find a nearby water source. Over the long-term, foothill yellow-legged frogs and northwestern pond turtles would benefit by continuation of flows to Hooten Gulch.

Under the No-Action Alternative, the current environmental conditions are a combination of natural processes and cycles that are influenced by hydroelectric power production at the existing Kilarc-Cow Creek Project, and the existing wildlife would continue to persist into the future.

In comparison, the Proposed Action results in slightly more adverse impacts than AA1 or AA2 because the action alternatives would continue to provide undisturbed open water habitat around one of the forebays. Retention of the forebays would continue to provide beneficial foraging and resting habitat for amphibians, mammals and birds. Additionally, under AA2, the continuation of flows at the Cow Creek development would continue to support foothill yellow-legged frogs and northwestern pond turtles around Hooten Gulch.

4.1.6 Rare, Threatened, and Endangered Species

Under the Proposed Action, AA1 or AA2, it is not expected that any federally-listed species will experience any long-term adverse impacts. Proposed protection through avoidance of any elderberry shrubs would protect potential habitat for the VELB. Additionally, the proposed pre-construction surveys and subsequent measures, if needed;

personnel training; and biological monitoring would help prevent adverse effects on RTE species to include: the California red-legged frog, northern spotted owl, and Pacific fisher.

The Proposed Action is not likely to have a significant effect on available habitat for either steelhead or fall-run Chinook salmon in the Old Cow Creek watershed upstream of barriers in the bypassed reach. However, short and long-term benefits would be associated with the release of native sediment stored behind the dam, which would enhance downstream fish spawning habitat. Under AA1, with the diversion dam remaining in place, the release of sediment and enhancement of downstream fish spawning habitat would not occur.

The Proposed Action likely would lower water temperatures in the South Cow Creek bypassed reach; however, temperatures likely would continue to exceed criteria for coldwater fisheries. Restoration of full natural flows would allow steelhead and fall-run Chinook salmon to migrate upstream through the bypassed reach during their respective spawning run. Removal of the diversion structures would enhance opportunities for both steelhead and Chinook salmon to access habitat in these upstream areas. Short and long-term benefits would occur with the release of native material stored behind the dam, enhancing downstream spawning habitat. Under AA2, with the diversion dam remaining in place, the release of sediment and enhancement of downstream fish spawning habitat would not occur.

Relative to the No-Action Alternative, the Proposed Action, AA1 and AA2 would benefit ESA-listed fish species over the long-term by providing greater, unrestricted access to valuable spawning, feeding, nursery, and overwintering habitats. The Proposed Action would provide the greatest quantity of flow increase, and would restore the Old Cow Creek and South Cow Creek to more natural conditions. The Proposed Action is also supported by the resource agencies.

4.1.7 Recreation

Under the Proposed Action, there would be unavoidable adverse effects on recreational opportunities and public access to the Kilarc Development. Individuals who have traditionally used the Kilarc forebay and the day use area for recreational activities, such as bank fishing, sightseeing, picnicking, and general recreation, would be adversely affected over the long-term as access to the forebay and the recreation facilities would no longer exist. There are other comparable recreation areas within driving distance of the project that provide similar recreational opportunities, including those that are accessible to the disabled, although the drive times to these areas would be inconvenient for the local community that regularly recreates at the Kilarc forebay. Although it is possible that the recreational use of other nearby recreation areas may increase, we expect this effect would be minimal. There would be no effect of the Proposed Action on recreation resources at the Cow Creek Development, because it is not currently accessible to the public and no public recreation facilities are currently provided.

The effects under AA1 and AA2 at the Cow Creek Development and under AA1 at the Kilarc Development would be the same as the No-Action Alternative, causing no impacts to recreation. Under AA1, there would be no changes from the current conditions for public access and recreational facilities and opportunities available to the public at Kilarc forebay. Under AA2, there would be adverse changes from the current conditions for public access and recreational facilities and opportunities available to the public at the Kilarc forebay since the recreation facilities and forebay would be removed, as compared to the No-Action Alternative under which the facilities would remain in place.

4.1.8 Land Use

Under the Proposed Action, PG&E would relinquish its easement rights to use private lands for hydroelectric purposes. The Proposed Action at the Kilarc Development would require the construction of about 0.5 mile of new, temporary access road on project land and adjacent private land. These access roads would be sited and restored using BMPs in consultation with private landowners, as appropriate, to minimize any long-term adverse effects on uses of adjacent lands. PG&E proposes to acquire land rights on 1.87 acres held in trust by DOI for the BIA located on the Cow Creek penstock route. Removal of the Kilarc forebay under the Proposed Action, would require Cal FIRE and WVCFC to obtain other sources of water for fire suppression. This effect would be moderate since other local sources of water are available in the area. The removal of augmented water flows to Hooten Gulch and resulting loss of flows to Abbott Diversion would have major long-term adverse effects on hydroelectric, domestic, and agricultural uses of these flows.

Under AA1, there would be no effect at the Kilarc Development on land use. The Kilarc forebay would remain a source of water for fire suppression for Cal FIRE and WVCFC. The Kilarc forebay would remain with no change to the Land Conservation Program. The effects of AA1 would be the same as those effects described under the No-Action Alternative. The effects of implementing AA1 at the Cow Creek Development on land use would be the same as for the Proposed Action.

Under AA2, there would be no effect at the Cow Creek Development on land use. Augmentation of water flows to Hooten Gulch from the Cow Creek powerhouse would continue, providing artificial perennial flows to Abbott Diversion for all current uses. There would be no impact on the Shasta County General Plan or the LCP.

In comparison, the effects of AA1 for the Kilarc Development, and AA2 for the Cow Creek Development, would be the same as those under the No-Action Alternative (existing licensed conditions). The effects of implementing AA1 at the Cow Creek Development, and AA2 at the Kilarc Development, would be the same as under the Proposed Action. Under the Proposed Action, there would be moderate adverse impacts at the Kilarc Development not present in AA1. There would be major adverse impacts at the Cow Creek Development not present in AA2.

4.1.9 Aesthetics

The Proposed Action would return the Kilarc forebay area to a more natural setting without a man-made pond and, by terminating public access to this area, would cease public access to scenic views from this location. The loss of Kilarc forebay area as a visual resource would represent a minor long-term effect on project area aesthetics. The loss of water flows to Abbott Diversion would have a minor long-term adverse effect on aesthetic features associated with the flows in Abbott Ditch and associated riparian habitat only viewable by private landowners. Under AA1, the Kilarc forebay would remain with no change to existing visual and aesthetic resources. Action Alternative 2 would result in no effect at Cow Creek on aesthetics. The aesthetic features associated with flows in Abbott Ditch and associated riparian habitat would remain unaffected.

In comparison, the effects of AA1 at the Kilarc Development, and AA2 at the Cow Creek Development, would be the same as those effects described for the No-Action Alternative (existing license). The effects of implementing AA2 at the Kilarc Development, and AA1 at the Cow Creek Development would be the same as the Proposed Action. Under the Proposed Action, there would be minor long-term adverse effects not present in AA1 at the Kilarc Development, and in AA2 at the Cow Creek Development.

4.1.10 Socioeconomics

Under the Proposed Action, minor, adverse effects would occur to socioeconomic resources at the Kilarc Development, including recreation and tax base. Removal of the Kilarc forebay would have some minor, localized effects on reduced spending at local businesses in Whitmore by recreation users. The Proposed Action would reduce annual property taxes paid by PG&E to Shasta County for the Kilarc Development from \$43,543 to \$1,996 annually compared to the No-Action Alternative. This revenue loss to Shasta County would be minor in terms of the expected 2009 Shasta County revenues and the relatively low property taxes currently being paid by PG&E for the Kilarc Development.

Under the Proposed Action, the following socioeconomic resources would be adversely affected at the Cow Creek Development: income, agriculture, tax base, and property values. The Tetrick Hydroelectric Project would likely shut down due to the seasonal and cyclic hydrological conditions that prevail under natural flows in Hooten Gulch, which would have a major long-term adverse effect on income to Tetrick Ranch from the loss in the production and sale of energy. Subjecting the Abbott Diversion to the seasonal and cyclic hydrological conditions that prevail under natural flows in Hooten Gulch, as a result of the Proposed Action, would result in the loss of irrigation water flows from Abbott Diversion during periods of the year when irrigation is most needed, and cause major long-term adverse effects on Tetrick Ranch and ADU's farming and ranching operations. Although the loss of irrigation flow to 312 acres of agricultural crop and pasture land could result in the potential loss of income, crops, livestock, and domestic water for Tetrick Ranch and ADU, the effects relative to Shasta County would

be minor. The Proposed Action would reduce annual property taxes paid by PG&E to Shasta County for the Cow Creek Development from \$42,724 to \$5,187 annually compared to the No-Action Alternative. This revenue loss to the county would be minor in terms of the expected 2009 Shasta County revenues and the relatively low property taxes currently being paid by PG&E for the Cow Creek Development. The Proposed Action would adversely affect the productivity on the 312 acres of agricultural crop and pasture lands irrigated by Abbott Diversion which could decrease the property values of this land used for agricultural purposes as well as adversely affect the quality of life for Tetrick Ranch and ADU. Currently, the assessed value by the state of California for these agricultural lands for grazing is estimated to be between \$156,000 and \$218,400.

Action Alternative 1 would cause no adverse impacts to socioeconomics at the Kilarc Development, which would be beneficial when compared to the Proposed Action. Kilarc forebay would remain accessible to the public for recreation enabling visitors and recreationists to use the facility, and retain visitor and recreation user spending at local businesses. Tax revenues paid to Shasta County would be considerably greater than under the Proposed Action due to the retention of some facilities (\$37,862 vs. \$1,996 annually for the Proposed Action). Otherwise, the effects of AA1 at the Kilarc Development would be the same as those effects described above for the No-Action Alternative. The effects of implementing AA1 at the Cow Creek Development on socioeconomics would be the same as for the Proposed Action.

Action Alternative 2 would cause no adverse impacts to socioeconomics at the Cow Creek Development, which would be beneficial when compared to the Proposed Action. The Tetrick Hydroelectric Project would continue to utilize artificial flows from Hooten Gulch and remain in operation with income to its owner. The Abbott Diversion would continue to utilize the artificial flows from Hooten Gulch and provide flood irrigation flows to 312 acres of agricultural farm land, retaining income, livestock, and crops for Tetrick Ranch and ADU. Tax revenues paid to Shasta County would be considerably greater than under the Proposed Action due to the retention of some facilities (\$27,822 vs. \$5,187 annually for the Proposed Action). Retention of Abbott Diversion and the availability of augmented flows from Hooten Gulch would not diminish property values for the 312 acres of agricultural crop and pasture land property irrigated by the diversion for Tetrick Ranch and ADU's farming and ranching operations. Otherwise, the effects of AA2 at the Cow Creek Development would be the same as those effects described above for the No-Action Alternative. The effects of implementing AA2 at the Kilarc Development on socioeconomics would be the same as for the Proposed Action.

Under the No-Action Alternative, the existing socioeconomic conditions associated with the Kilarc and Cow Creek Developments described in section 3.3.10.1, *Affected Environment*, would continue to persist into the future. The major socioeconomic effects that would occur under the Proposed Action and AA1 would not occur under the No-Action Alternative.

4.1.11 Cultural Resources

The Proposed Action, AA1, and AA2 would create major long-term adverse effects on the Kilarc (482-12-06H) and the Cow Creek powerhouses, due to their identification as historic properties within the defined APE. One National Register eligible archaeological resource (482-12-08/H) has been identified within the APE for the Kilarc Development. One unevaluated archaeological resource (482-12-11/H) was identified at the Kilarc Development. For the Cow Creek Development, three unevaluated archaeological resources (482-12-03H, 482-12-04, 482-12-05/H), have been identified within the APE. These unevaluated resources would be treated as National Register eligible until such time that they are fully evaluated. There would be minor to moderate effects on other identified cultural resources.

Erosion and ground disturbing activities associated with the Proposed Action have the potential to affect archaeological resources. Under the MOA, however, overall effects on archaeological resources are anticipated to be minor. Although removal of hydropower-related mechanical and electrical equipment from the Kilarc and Cow Creek powerhouses would diminish the historic integrity of these resources, creating adverse effects, these effects would also be mitigated by the MOA.

The No-Action Alternative would create minor to moderate adverse effects on archaeological resources in the Cow Creek Development. The two archaeological sites that are located on roads (482-12-04 and 482-12-05/H) would likely continue to suffer from surface erosion, creating minor to moderate effects on those resources. There would be no effect on historic resources under the No-Action Alternative as the National Register eligible Kilarc and Cow Creek powerhouses would remain in use, and therefore continue to receive routine maintenance and up-keep.

4.1.12 Summary of Comparison of Alternatives

Table 26, below, was developed to provide a comparison of the key environmental issues (improving aquatic habitat; protection of historic properties; and maintaining the Kilarc forebay and/or maintaining current water diversions for ADU and Tetrick Ranch) at each development under the various alternatives considered and indicates the following results:

Improved Aquatic Habitat

At the Kilarc Development, the Proposed Action, AA1, AA2, and the Leave-In-Place alternative would all improve aquatic habitat for resident and anadromous fish in the bypassed reach. However, under AA1 this benefit would be minor in comparison to the Proposed Action, AA2 and the Leave-In-Place alternative, due to relatively less flow that would be returned to the Old Cow Creek bypassed reach. Aquatic habitat for resident and anadromous fish would not benefit from the Davis Hydro Alternative or from the Community Proposal because of the lack of water proposed to be returned to the bypassed reach.

At the Cow Creek Development, the Proposed Action, AA1, AA2, and the Leave-In-Place alternative would all improve aquatic habitat for resident and anadromous fish in the bypassed reach. However, under AA2 this benefit would be minor in comparison to the Proposed Action, AA1 and the Leave-In-Place alternative, due to relatively less flow returned to the South Cow Creek bypassed reach. Aquatic habitat for resident and anadromous fish would not benefit from the Davis Hydro Alternative because the Cow Creek development was not addressed as part of that proposal. There would be some beneficial impact to resident and anadromous fish under the Community Proposal; however, this benefit would be minor due to relatively less flow returned to the bypassed reach when compared to the Proposed Action, AA1 and the Leave-In-Place alternative.

Protection of Historic Properties

The Proposed Action, AA1, and AA2 for both developments would result in the two historic powerhouses being removed from Federal jurisdiction, thus creating a major adverse impact. The No-Action Alternative would continue to afford protection for historic properties that currently exists under the current license. At the Kilarc development, both the Community Proposal and the Davis-Hydro Alternative would protect historic properties, assuming a license is attained immediately to provide continuous federal protection. Under the Community Proposal, historic properties at the Cow Creek development would also be protected, assuming a license is attained immediately. The Davis-Hydro Alternative does not address historic properties (or any environmental resources) at the Cow Creek development.

Retain Kilarc Forebay benefits to recreation, fire-protection, and aesthetics

At the Kilarc development, the AA1, No-Action Alternative, Davis Hydro, and Community Proposal would all retain the existing Kilarc forebay. In turn, the current

benefits to recreation, fire suppression, and aesthetics would continue. These benefits to recreation, fire suppression, and aesthetics would be lost under the Proposed Action or AA2 because the forebay would be drained and filled. Under the Leave-In-Place alternative, the forebay would no longer receive diverted water and thus would eventually suffer a large decrease in water levels, which would constitute a loss of benefits over time.

Maintain Water Diversion for ADU and Tetrick

At the Cow Creek Development, three options to include AA2, the No-Action Alternative, and the Community Proposal would all continue water diversions that benefit the ADU and Tetrick Ranch, with AA2 providing less benefit than the later two options. The benefits to ADU and Tetrick Ranch would be lost under the Proposed Action, AA1 and the Leave-In-Place Alternative, resulting in adverse impacts to ADU and Tetrick Ranch.

Table 26. Comparison of key environmental issues at each development under the various alternatives. (Source: Staff).

Kilarc Development														
Issue		Proposed Action A.		AA1	A1 AA2			No-Action Alternative		Leave-Facilities-In- Place Alternative		Davis-Hydro Alternative		Community Proposal
Improve aquatic and fis habitat in bypassed reac anadromous and resider	h for	Yes (major)		Yes (min	es Yes (major)			No		Yes (major)		No		No
Protection of Historic P	roperties	No		No		No		Yes		No		Yes*		Yes*
Retain Forebay benefits recreation, fire-protection aesthetics		No		Yes		No		Yes		No		Yes		Yes
Cow Creek Developme	ent		1					•		•				1
Issue	Propose	ed Action	ion AA1 AA				No-Act Alterna				Davis-Hydro Alternative		Community Proposal	
Improve aquatic and fisheries habitat in bypassed reach for anadromous and resident species	Yes (major)		Yes (major)		Yes (minor)		No Yes (major)			Not address		ed	Yes	(minor)
Protection of Historic Properties	No		No	No		Yes			No		Not addressed		Yes	*
Maintain Current Water Diversion benefits to ADU and Tetrick	No	No		Yes Yes (majo		Yes (major)		No		Not addressed		Yes	(major)	

^{(*} Assumes a new license would be immediately issued at the facility affording protection.)

4.2 ECONOMIC ANALYSIS

Under its approach to evaluating the economics of hydropower projects, the Commission employs an analysis that uses current costs to compare the costs of the Proposed Action and alternatives with no consideration for potential future inflation, escalation, or deflation beyond the date on which the Commission makes known its decision. Additionally, the Commission's economic analysis is not a determination that any action is reasonable and prudent; it is ultimately the applicant's responsibility to determine the disposition of its project.

Proposed Action

Prior to filing its license surrender application, PG&E determined that the cost of the Proposed Action would be less than the cost of upgrading existing facilities to meet environmental requirements and for maintaining project facilities over the lifetime of a new license. In addition, PG&E states that there would be a long-term benefit to rate payers from the decommissioning of a facility that would no longer be economically viable. PG&E estimates the cost of decommissioning the project as proposed at \$14.5 million dollars (PG&E, 2009a). PG&E's estimate includes costs associated with the preparation and filing of the license surrender application, actual removal costs, and post-decommissioning monitoring costs.

Commission staff estimates the cost of the Proposed Action to be about \$9,000,000 (in 2009 dollars), which differs from PG&E's proposed cost. Staff's estimate does not include PG&E's costs associated with the Commission license surrender process (\$4,500,000) or with post-decommissioning monitoring (\$1,000,000). These two costs would make up the balance between the estimates of Commission staff and PG&E.

For the period between 1977 and 2010, excluding 2005 for which data was unavailable, the project produced an average of 29,588 MWh per year. In the Proposed Action, PG&E intends to decommission the project and the 29,588 MWh produced by the project would be replaced by other sources. As discussed in Section 3.3.10.2 *Socioeconomics*, the State of California would require the project's energy capacity to be replaced by alternate renewable energy sources. The cost of replacing the energy from this project is expected to be about 111 mills/kWh or \$3,284,268.

Action Alternative 1 and Action Alternative 2

As part of our analysis, we estimate the most critical decommissioning costs of AA1 and AA2. Like the Proposed Action, neither AA1 nor AA2 involve power

⁵⁰ See *Mead Corporation, Publishing Paper Division, 72* FERC ¶ 61,027 (1995).

generation. We estimate that AA2 (\$9,240,000),⁵¹ while not demolishing some facilities in the Cow Creek Development, would be more expensive than the Proposed Action due to the cost of upgraded fish passage facilities at the South Cow Creek diversion dam. We estimate that AA1 (\$7,200,000) could potentially be less expensive than the Proposed Action but still comparable in cost considering the large uncertainty in estimating costs at this point in the planning process.⁵²

Additionally, the following actions would have associated implementation costs under the Proposed Action, AA1, and AA2:

- recordation of the removed portion of the historic diversions and preservation of the powerhouses and other identified cultural resources;
- archaeological monitoring;
- erosion and sediment control and revegetation measures;
- vegetation and wildlife surveys and monitoring;
- fish recovery efforts during removal of diversions, canals, and forebays;
- follow-up fish passage monitoring after removal of each diversion dam; and
- modification of any diversion dam cutoff walls that may obstruct anadromous fish passage.

Based on the best available information at the time of this analysis, staff finds the following would be associated with the Action Alternatives:

Cost of Operation and Maintenance of the Forebays

Staff estimates the annual operation and maintenance costs associated with AA1 to be \$35,829 and with AA2 to be \$33,482. The assumptions for AA1 and AA2 do not include salary wages because these alternatives do not include power generation. The estimates include: dredging each of the forebays every 30 years; dam maintenance and repair at the forebays every 10 years; and annual canal maintenance.

Cost of Fishery Enhancement Measures

Under AA1 and AA2 we examine the cost of: installing a new fish ladder at each of the diversion dams (\$520,000 for Kilarc and \$1,040,000 for Cow Creek); installing a fish screen at each development (\$320,000 each); and additional regulatory and permit costs (includes California Environmental Quality Act and NEPA) that would accrue (\$50,000 to \$500,000). Estimates for the cost of the fish ladders is based on information

Total costs for AA1 and AA2 do not include PG&E costs associated with the Commission license surrender process or with post-decommissioning monitoring, which are assumed to be similar costs under all alternatives examined.

⁵² Costs for AA1 and AA2 are based on 2009 dollars.

from the Battle Creek Hydroelectric Project (FERC No. 1121) (Battle Creek Working Group, 1999) and PG&E's response to our request for additional information (PG&E, 2009d).

To give a uniform comparison of the costs included in the two alternatives, we included the capital cost for these fishery enhancement measures, and then converted all costs to equal (levelized) values over a 30-year period of analysis, assuming an interest rate of eight percent. Table 27 shows these levelized annual costs.

Table 27. Summary of levelized annual costs for measures required under Action Alternative 1 and Action Alternative 2 in 2009 dollars. (Source: Staff).

	Action Alternative 1	Action Alternative 2
Fish Ladder	\$45,790	\$91,570
Fish Screen	\$28,180	\$28,180
Permit and Regulatory Costs	\$22,000	\$22,000
Forebay Maintenance	\$35,830	\$33,480
Total (Incl. Demolition Costs)	\$633,970	\$813,600

No-Action Alternative

As stated throughout this FEIS, under the No-Action Alternative, we assume the project would continue to operate as it exists today, under its existing annual license. However, over the long-term it is not practical that the licensee could continue to operate under its annual license. An annual license is not intended to allow a licensee to continue project operation indefinitely. Nevertheless, NEPA procedures require staff to analyze the No-Action Alternative as all project works and operations currently exist and not analyze any possible ramifications of failing to adopt other alternatives. Therefore, our economic analysis of the No-Action Alternative includes no additional costs for environmental enhancement measures, such as increased minimum flows or new fish passage facilities likely required under a new license, nor does the No-Action Alternative take into account rising operation and maintenance costs as the project equipment ages and requires replacement or repair.

Under the No-Action Alternative, staff examined the operation and maintenance costs for the operating project. Assumptions for this calculation are: salary wages for five staff workers operating the developments 24 hours per day, seven days per week; dredging each of the forebays every 30 years; dam maintenance and repair at the forebays every 10 years; annual canal maintenance; and annual charges paid to the Commission. We estimate annual operation and maintenance costs at \$756,000.

The project has a total installed capacity of 4.67 MW, including 3.23 MW at the Kilarc Development and 1.44 MW at the Cow Creek Development, and generates an average 29,588 MWh of electricity annually. We calculate the annual power value of the

project under the No-Action Alternative to be \$2,367,040 (80 mills/kWh) based upon the estimated short run avoided costs for energy prices for PG&E in 2008 (PG&E, 2010c). We calculate the average annual cost of producing this power to be about \$1,624,490 (54.9 mills/kWh) which takes into account operation and maintenance costs and taxes paid. This results in an average annual net power benefit of \$742,550 (25.1 mills/kWh).

Leave Facilities in Place Alternative

The costs to the licensee for leaving the project's facilities in place would be negligible when compared to all other surrender alternatives. Although no power would be produced by the project, providing no economic benefit to the owner, major cost savings would be realized by not demolishing any structures or installing fish passage and other environmental enhancements. Our analysis indicates the only cost to PG&E under this alternative would be the development of the surrender application, already expended by the licensee. Under today's scenario the leave facilities in-place is the least costly option. However, over time, costly maintenance expenses would be needed, but for the reasons stated above under the No-Action Alternative, we have not included long-term maintenance costs in this analysis.

Cost of Other Measures Considered

Here we estimate the costs of other measures that could potentially be needed as a result of the Proposed Action, AA1 and AA2. The Commission staff makes recommendations pertinent to the following issues in section 4.4, *Staff Recommendations*.

Cost of Wells

In the DEIS, we presented cost estimates for replacing wells that could be affected by the dewatering of the Kilarc Forebay. According to the University of California Cooperative Extension, a domestic well in Shasta County can cost between \$5,000 and \$10,000 (Fulton et al., 2004). We received many comments on the DEIS regarding groundwater impacts of the Proposed Action and many statements that our cost estimates were low. In section 3.3.2.1.2, *Environmental Effects of Proposed Action* above, Commission staff concludes that water wells located down-gradient of the Kilarc Forebay will not be adversely impacted by the dewatering of the forebay. Furthermore, if wells were to be incidentally adversely impacted, we defer to state law to determine appropriate remedies

Cost of ADU Diversion

Under the Proposed Action and AA1, the ADUs would no longer be able to access their water right from Hooten Gulch for certain portions of the year. See Section 2.3.5 for the new *Discussion on Water Rights*. In order to access the full volume of its water right, the ADU would need to develop an alternate point of diversion. Commission staff acknowledges that to develop a new diversion could cost up to two million dollars or more, but depending on the type of diversion, the costs could be much less. For instance, a screened pipe intake could cost from \$2,200 to \$6,400 to construct per each cfs the

intake diverts (i.e., \$44,000 to \$128,000 for 20 cfs for construction costs alone) (Brink, McClain, and Rothert, 2004).

In comments filed August 24, 2010, NMFS estimates the costs for a new water diversion and fish screen facilities are between \$10,000 and \$50,000 per cfs of water diverted. For the 13.13 cfs water right of ADU, the estimate would be between \$131,300 and \$656,500. NMFS states that these cost estimates are based on NMFS' experience with approximately 10 diversion structures built in California over the last decade and do not represent the actual costs for this case.

For the purposes of our analysis, we estimate that the cost of an alternate diversion structure would be one million dollars (including associated planning, siting, designing, and regulatory costs).

Our Analysis

In the LSA PG&E states that after conducting relicensing studies and consulting with resource agencies, it concluded that providing the necessary level of protection, mitigation, and enhancement measures for the resources affected by the project would outweigh the economic benefit of power generation over the life of a new license. PG&E determined that relicensing would result in the project no longer being an economical source of power for PG&E's electric consumers.

Our analysis shows that the project in its current form produces an annual profit of \$742,550. By reviewing the aggregate costs of the enhancement measures required in AA1 and AA2, as well as considering the reduced energy production as a result of increased minimum flows and aging equipment, we determine the project's economic feasibility, during a new license, would be questionable and we agree with PG&E in that regard.

Of the four surrender alternatives, our analysis shows, except for the leave-facilities-in-place alternative, the estimated costs are generally similar. We estimated AA1 (\$7,200,000) to be the least costly of the remaining three alternatives. We estimated AA2 to be the most costly alternative. However, the costs for the alternatives are speculative as, unlike the Proposed Action, they include costs continuing into the future which the Commission does not attempt to predict. Considering the greater or lesser approximations of all costs involved, we can conclude overall that the costs of the Proposed Action, AA1, and AA2 are comparable.

4.3 UNAVOIDABLE ADVERSE IMPACTS

There would be no unavoidable adverse effects on: geologic and soil resources, RTE, or aesthetics as a result of the Proposed Action. Unavoidable adverse impacts are discussed below.

4.3.1 Water Resources

During in-water dam removal activities, there may be unavoidable short-term effects on water quality, including sedimentation and increased turbidity, but these would be minimized through implementation of proposed PM&E measures. Due to the limited amount of fine, mobile sediment in the construction area, these effects are expected to be minor and transitory. PG&E would implement the proposed PM&E measures, including bypassing flows around the construction area and erosion and sediment control measures, to limit the extent and duration of any effects.

Hooten Gulch is naturally an ephemeral stream with negligible flow during dry periods. Discharge from the Cow Creek powerhouse maintains year-round flows in Hooten Gulch downstream of the powerhouse. The Proposed Action would cause unavoidable long-term adverse effects on water quantity, resulting from the termination of generation flows, and Hooten Gulch would unavoidably revert to intermittent seasonal dry conditions. This will adversely impact the ability of Tetrick Hydroelectric Project and ADU to access their full water right at the existing points of diversion.

Various parties recommend mitigation of the adverse impacts to ADU and Tetrick Ranch as a result of the cessation of powerhouse flows in Hooten Gulch. PG&E did not propose any mitigation based on their assertion that the Proposed Action will not affect ADU's or Tetrick Ranch's legal water rights.

Several parties recommend that a new ADU diversion be constructed on South Cow Creek. In comments filed December 22, 2009, Cal Fish and Game state that it supports a new Abbott Ditch diversion at the historic location as documented in the 1969 adjudication. Cal Fish and Game state that it visited the approximate historic diversion location and believe it is an appropriate and feasible site for a new diversion. As mentioned above, the location and existence of the historic ADU diversion is disputed.

Commission staff recognizes that a new diversion would ensure water delivery to ADU and avoid the adverse impacts to ADU as a result of the Proposed Action. The construction of a new diversion would require, at a minimum, the interpretation of the adjudicated water rights and environmental review and permitting. However, the interpretation of the adjudicated water rights (or granting of a new water right) is outside the jurisdiction and authority of the Commission.

In addition, the principle information necessary to analyze the impacts of a new diversion (including where the new diversion would be located, how it would be constructed, and the cost of a new diversion) is not available at this time. Also, at the October 22, 2010 agency meeting in Redding, California, one ADU user stated that, "...if we do need to talk about adjusting a diversion point for an adjudicated water right we should probably defer to the California State Courts or the other agencies that have specific jurisdiction over that." For all of these reasons, Commission staff does not recommend construction of a new diversion for mitigation.

Several people have recommended that the decommissioning schedule be modified to accommodate the construction of an alternative diversion(s) so that water delivery to the ADU and Tetrick Hydropower Project is not disrupted. At this time, there is no reason to believe that an alternate diversion will be constructed nor is there any suggested timeline for construction. Therefore, Commission staff cannot reasonably recommend modifying the decommissioning schedule to accommodate construction of a new diversion. However, if plans to construct a new diversion move imminently forward during this proceeding, the Commission would consider any filed application to adjust the decommissioning schedule so as to avoid a disruption in water delivery to ADU and the Tetrick Hydroelectric Project.

Many commenters request mitigation in the form of allowing another entity to take over operation of the project and continue powerhouse discharges to the Hooten Gulch, thereby eliminating the adverse impacts to ADU and Tetrick Ranch. Commission staff considered two alternatives which would allow other entities to operate the project. These alternatives are discussed above under section 2.6, *Alternatives Considered but Eliminated from Further Analysis*.

4.3.2 Fisheries and Aquatic Resources

Short-term barriers for fish passage could be created during mobilization, transport, and redistribution of accumulated sediments downstream of the two main canal diversions. The duration of these temporary barriers would depend on the magnitude, frequency, and duration of high flows subsequent to the dam removal; the size distribution of the stored sediment; and channel configuration. To minimize the persistence of this barrier, PG&E proposes to promote channel formation, support sediment redistribution, monitor for formation of potential short-term barriers, and reestablish passage immediately after dam removal until the channel and natural sediment transport dynamics stabilize.

The Proposed Action would result in permanent, unavoidable adverse effects on aquatic habitat in the two project forebays, and on aquatic and riparian habitat along the diversion canals, and in Hooten Gulch below the Cow Creek powerhouse. Dewatering the main canals and forebays could strand fish within these facilities. Sections of the canal would be deconstructed, filled in, or breached and abandoned in place and no longer would provide aquatic habitat. Fish remaining in the forebays and canals would be trapped and relocated under the Proposed Action. Additionally, the Proposed Action would result in the cessation of flows from the Cow Creek powerhouse downstream to Hooten Gulch, which could result in stranding or trapping of fish in isolated pools. PG&E proposes to minimize these potential effects by monitoring, trapping, and removing stranded fish. As a result of the Proposed Action, flows in Hooten Gulch below the powerhouse would revert to the natural ephemeral conditions similar to those in Hooten Gulch upstream of the powerhouse, which would not support the aquatic resources existing under the current license and the No-Action Alternative.

4.3.3 Botanical Resources

Some vegetation in riparian and wetland areas would be adversely affected due to dewatering and construction related to the Proposed Action. PG&E's proposed implementation of a mitigation and monitoring plan to mitigate and restore riparian and wetland areas would minimize the effects caused by the Proposed Action. Additionally, activities that result in soil disturbance may provide mechanisms for the establishment and spread of invasive plant species. The use of native seed mixes or sterile cereal seed and certified weed-free straw during re-seeding measures would minimize the potential for the spread of noxious weeds and non-native invasive plant species after construction is completed.

There likely would be unavoidable adverse effects to the special status plant species mountain lady's slipper, and possible unavoidable adverse effects to the big-scale balsam-root, as a result of the Proposed Action. The following proposed measures should minimize adverse effects and allow the plants to re-establish after deconstruction is complete: performing pre-construction surveys to identify sensitive areas; placing an on-call biological monitor and conducting construction personnel environmental awareness training; protecting the soil from exposure to weed seeds; and protecting and then re-establishing the seed bank by stockpiling the top 10 in. of soil from the area to be disturbed and returning the stockpiled soil at the end of construction.

4.3.4 Wildlife

As a result of the Proposed Action, northwestern pond turtles, foothill yellow-legged frogs, and the potential summer habitat for California red-legged frogs may be adversely affected by reduced flows and the disappearance of backwater pools at diversions. Mitigation measures proposed by PG&E to include pre-construction surveys, installation of exclusion fencing around construction areas, and the safe relocation of any individuals of amphibians and reptiles would offset potential adverse effects on these species.

For non-status bird species that may nest in vegetation communities, unavoidable removal of vegetation during the nesting season may result in nest abandonment, direct loss of nests, and the loss of a breeding season for the affected individuals. Removal of dead standing trees during construction within the nesting season would have the potential to adversely affect nesting of Lewis' woodpecker, a cavity nesting species. If active nests of any raptors, special status species, or species protected under the Migratory Bird Treaty Act are observed during the proposed pre-construction surveys, avoidance of the affected area would be implemented along with restricted distances for construction activities until nestlings have successfully fledged; thereby minimizing an adverse effects.

4.3.5 Recreation

There would be long-term unavoidable adverse effects on recreational opportunities and public access, including access for the disabled, at Kilarc forebay as a result of the Proposed Action. The recreation facilities at the Kilarc-Cow Creek Project would no longer exist as they did before the Proposed Action. Additionally, the Commission's jurisdiction over project lands, and responsibility to seek the ultimate development of recreation resources at the project, would end once the license is surrendered.

4.3.6 Land Use

Under the Proposed Action, the removal of project facilities, the result of equipment operation, location of new, temporary access roads affecting about 0.5 acres, and the creation of a number of temporary staging areas may result in unavoidable long-term effects on land use. Proposed BMPs, including the preparation of an MMP and use of erosion and sedimentation control measures, would be employed to limit the extent and duration of any effects.

Removal of the Kilarc forebay and Kilarc day use area is in conflict with the Stewardship Council LCP for land and land uses at the Kilarc Reservoir Planning Unit. However, the Stewardship Council would re-evaluate the Kilarc Planning Unit to make recommendations for the LCCP to reflect the status and outcome of the Proposed Action and terms of a Commission Order surrendering, if applicable, in close coordination with the community stakeholders and all interested parties.

Removal of augmented water flows to Hooten Gulch and resulting loss of water flows to Abbott Diversion during certain periods of the year, following decommissioning of the Cow Creek powerhouse, would have major long-term adverse effects on landowners in the area.

The Proposed Action at the Cow Creek Development could have a potential conflict with the Shasta County General Plan as it relates to the preservation of agricultural farmlands by adversely affecting the existing water irrigation source for 312 acres of agricultural lands irrigated by the Abbott Diversion.

The Proposed Action at the Cow Creek Development could conflict with the Stewardship Council's Recommended Concept objective to preserve and enhance agricultural uses at the Cow Creek Planning Unit. However, the Stewardship Council would re-evaluate the Cow Creek Planning Unit to make recommendations for the LCCP to reflect the status and outcome of the Proposed Action and terms of a Commission Order surrendering, if applicable, in close coordination with the community stakeholders and all interested parties.

4.3.7 Socioeconomics

The Tetrick Hydroelectric Project No. 6594 would likely have to shut down during some periods of the year, following the Proposed Action at the Cow Creek powerhouse, with the potential loss of income to its owner.

Removal of augmented water flows to Hooten Gulch and resulting loss of water flows to the Abbott Diversion during certain periods of the year, under the Proposed Action at the Cow Creek powerhouse, would have a major long-term adverse effect on Tetrick Ranch and ADU's farming and ranching operations with the potential for loss of income, crops, livestock, and domestic water. In addition, these losses would adversely affect Tetrick Ranch and ADU's quality of life, and could decrease the property value of the farm and ranch land properties irrigated by Abbott Diversion.

The Proposed Action would result in reduced property tax revenues paid to Shasta County.

4.3.8 Cultural Resources

There is a potential for minor adverse effects, such as those due to surface erosion near National Register eligible sites, as a result of the Proposed Action. Archaeological sites and historical resources most susceptible to these effects would be documented before any action, and the following actions would further mitigate potential adverse effects: stabilization and mothballing of historic properties; avoidance of ground-disturbing activities in areas where archaeological resources have been identified; archaeological monitoring for all project activities that occur within 50 ft of identified sites; and where avoidance is not possible, formal evaluation for National Register eligibility of sites. Additionally, in the event that any previously unidentified archaeological site is discovered during project implementation, the California SHPO and relevant Tribes would be contacted and all construction work in the vicinity would stop until a qualified archaeologist could evaluate the site and provide recommendations. The MOA between the California SHPO and the Commission would provide for mitigation for unavoidable adverse effects on National Register-eligible sites at the project and would provide for measures in the event of any unanticipated discoveries.

4.3.9 Summary of Impacts

In summary, Table 28 provides an overview of the impacts to the various resource areas under the Proposed Action, AA1, AA2, and the No-Action Alternative. In Table 28, staff has also included a comparison of the Davis Hydro Alternative, the Community Proposal and the Leave Facilities In-Place Alternative to the No-Action Alternative (see Section 2.6 for a description of these alternatives). The No-Action Alternative represents baseline or existing conditions today under the current annual license as a point of comparison.

This FEIS has identified some significant adverse impacts. Table 28 indicates major adverse impacts to five different resource areas:

(1) recreation at the Kilarc Development under the Proposed Action (with staff modifications), AA2 and under the leave-in-place alternative (see section 3.3.7); (2) aesthetics at the Kilarc Development under the leave-in-place alternative (see section 3.3.9); (3) land use at the Cow Creek Development under the Proposed Action, AA1 and leave-in-place alternative (see section 3.3.8); (4) cultural resources at both the Kilarc and Cow Creek Developments under the Proposed Action, AA1, AA2 and leave-in-place alternative (see section 3.3.11); and (5) socioeconomics at the Cow Creek Development under the Proposed Action, AA1 and the leave-in-place alternative (see section 3.3.10). See each resource area for additional details on these impacts.

Table 28 indicates the following major beneficial impacts:

(1) to water quantity (flows) in the bypassed reach of Old Cow Creek (Kilarc Development) under the Proposed Action, AA2, and the leave-facilities-in-place alternative; and to water quantity in the bypassed reach of South Cow Creek (Cow Creek Development) under the Proposed Action, AA1, and the leave-facilities-in-place alternative (see section 3.3.2 *Water Resources*); (2) to fisheries at both developments under the Proposed-Action and under the leave-facilities-in-place alternative, and to the Cow Creek Development under AA1 and to the Kilarc Development under AA2 (see section 3.3.3 *Fisheries and Aquatic Resources*); and (3) to threatened and endangered fish species at the Cow Creek Development under the Proposed Action, AA1, and under the leave-facilities-in-place alternative.

A summary of the impacts to selected environmental resources, as discussed throughout this FEIS and as indicated in Table 28 follows below:

Geology and Soils

Construction activities associated with the Proposed Action, AA1, AA2, Davis Hydro Alternative, and Community Proposal would have minor, short-term, adverse impacts to geology and soil resources. Neither the Proposed Action nor any of the alternatives would have long-term impacts on these resources. Likewise, there are no unavoidable adverse impacts on geology and soils.

Water Quantity

The Proposed Action and Leave-In-Place Alternative would have major long-term benefits to water quantity in the bypassed reaches of Old Cow and South Cow Creeks. Under AA1 there would be major long-term benefits to water quantity in the bypassed reach of South Cow Creek and moderate long-term benefits to water quantity in the bypassed reach of Old Cow Creek. Under AA2 there would be major long-term benefits to water quantity in the bypassed reach of Old Cow Creek and minor benefits to water quantity in the bypassed reach of South Cow Creek. The Davis Hydro Alternative and Community Proposal would not significantly change flow allocations, and therefore would have no impact on water quantity compared to current licensed conditions.

Water Quality

Construction activities associated with the Proposed Action, AA1, AA2, and Community Proposal would result in minor, short-term, adverse impacts to water quality by increasing turbidity. The Proposed Action, AA1, AA2, and Leave-in-Place Alternative would have minor long-term benefits to water quality by decreasing water temperatures in Old Cow and South Cow Creeks.

Fisheries

The Proposed Action and Leave-In-Place Alternative would have a major long-term benefit to aquatic resources. There would be some short-term adverse impacts; however, which are expected to be minor. Under AA1 and AA2, the increase in water quantity and quality to the South Cow Creek and Old Cow Creek, respectively, would benefit fisheries resources in the long-term, but at a moderate amount when compared to the Proposed Action. This is due to the relatively less amount of flow in the bypassed reaches under AA1 and AA2 when compared to the Proposed Action. For the Davis Hydro Alternative and the Community Proposal, there are too many uncertainties with these proposals to fully determine the impacts. Under the Davis Hydro Alternative, the Cow Creek Development was not addressed. Under the Community Proposal, flows at the Kilarc Development would remain similar to the existing conditions and therefore would cause no impact to aquatic habitat.

RTE fish species

The Proposed Action, AA1, AA2 and the Leave-In-Place Alternative would all have long-term beneficial impacts to RTE fish species, due to the increase in flows to the bypassed reaches. Under the Proposed Action and AA1, the impact is considered moderate at the Kilarc Development due to the relatively limited amount of habitat in the Old Cow Creek that these alternatives would improve (approximately 2.7 miles) when compared to full flows in the South Cow Creek. As stated above, under the Davis Hydro Alternative and the Community Proposal, there are too many uncertainties with theses proposals to fully determine the impacts. Under the Davis Hydro Alternative, the Cow Creek Development was not addressed. Under the Community Proposal, flows at the Kilarc Development would remain similar to the existing conditions and therefore would cause no impact to aquatic habitat.

RTE terrestrial species

The Proposed Action, AA1, and AA2 would all involve some ground disturbing activity which would cause short-term adverse impacts to species. The Davis Hydro Alternative, Community Proposal, and the Leave-In-Place Alternative would not result in changes to the terrestrial communities compared to existing licensed conditions.

Land Use

The Proposed Action and AA2 would lead to long-term moderate adverse impacts due to the loss of the Kilarc forebay as a fire suppression resource. There would be no impact on fire suppression at the Kilarc development under AA1, the Davis Hydro Alternative, Community Proposal, and the Leave-In-Place Alternative.

The Proposed Action, AA1, and the Leave-In-Place Alternatives would lead to long-term major adverse impacts to land use at the Cow Creek Development due to the loss of flows diverted to Hooten Gulch and subsequently used for hydroelectric, domestic, and agricultural functions. Action Alternative 2 and the Community Proposal would have no impact on the water diversion. The Davis Hydro Alternative does not address this resource for the Cow Creek Development.

Aesthetics

The Proposed Action and AA2 would result in minor long-term adverse impacts to aesthetics due to the loss of views at the Kilarc forebay. There would be no impact under AA1, the Community Proposal, and Davis Hydro Alternative. There would be a long-term adverse impact under the Leave-In-Place Alternative due to a loss of water flowing into the forebay and possible lowering of water levels and increased stagnation. In addition, public access rights would be lost if no subsequent license is issued.

The Proposed Action, AA1, and the Leave-In-Place Alternative would result in minor long-term adverse impacts at the Cow Creek Development due to loss of flows diverted into Hooten Gulch, thus creating a loss of aesthetically-pleasing riparian habitat on private lands. The Community Proposal would have no impact on aesthetics at the Cow Creek Development. The Davis Hydro Alternative does not address this resource in the Cow Creek Development.

Cultural Resources

The Proposed Action, AA1, and AA2 would all involve the loss of Federal jurisdiction over the historic powerhouses at both developments, thus leading to a long-term major adverse impact. The ground disturbing activity associated with these alternatives would also cause short-term minor adverse impacts to other cultural resources located inside the project boundary. The Davis Hydro Alternative and Community Proposal would have no impact in comparison to existing licensed conditions at the Kilarc Development. The Community Proposal would also have no impact at the Cow Creek Development. The Davis Hydro Alternative does not address this resource at the Cow Creek Development. The Leave-In-Place Alternative would result in a long-term major adverse impact to historic properties unless a new license was issued in time to continue Federal jurisdiction.

Table 28. Summary and Comparison of Impacts under the Proposed Action, Action Alternative 1, Action Alternative 2, Davis Hydro Alternative, Community Proposal, Leave-In-Place Alternative, and No-Action Alternative. (Source: Staff)

RESOURCE ISSUE	IMPACT RATING													
	Proposed Action w/ Staff Modifications		Action Alternative 1		Action Alternative 2		Davis Hydro Alternative		Community Proposal		Leave-In-Place Alternative		No-Action Alternative (Baseline)	
	Kilarc	Cow Creek	Kilarc	Cow Creek	Kilarc	Cow Creek	Kilarc	Cow Creek	Kilarc	Cow Creek	Kilarc	Cow Creek	Kilarc	Cow Creek
Geology and Soils	1,A,S	1,A,S	1,A,S	1,A,S	1,A,S	1,A,S	1,A,S	NA	NI	1,A,S	NI	NI	NI	NI
Water Quantity (Flows)	3,B,L	3,B,L	2,B,L	3,B,L	3,B,L	1,B,L	NI	NA	NI	NI	3,B,L	3,B,L	NI	NI
Water Quality	1,A,S 1,B,L	1,A,S 1,B,L	1,A,S 1,B,L	1,A,S 1,B,L	1,A,S 1,B,L	1,A,S 1,B,L	NI	NA	NI	1,A,S	1,B,L	1,B,L	NI	NI
Fisheries	1,A,S 3,B,L	1,A,S 3,B,L	2,B,L	1,A,S 3,B,L	1,A,S 3,B,L	2,B,L	NEI	NA	NI	NEI	1,A,S 3,B,L	1,A,S 3,B,L	NI	NI
Botanical Resources	1,A,S	1,A,S 1,B,L	1,A,S	1,A,S 1,B,L	1,A,S	1,A,S 1,B,L	NI	NA	NI	NI	NI	NI	NI	NI
Wildlife Resources	1,A,S 1,A,L	1,A,S 1,B,L	1,A,S 1,B,L	1,A,S 1,B,L	1,A,S 1,A,L	1,A,S 1,B,L	NI	NA	NI	NI	NI	NI	NI	NI
RTE Species - Terrestrial	1,A,S	1,A,S	1,A,S	2,A,S 1,A,L	1,A,A	1,A,S 1,B,L	NI	NA	NI	NI	NI	NI	NI	NI
RTE Species - Fish	2,B,L	3,B,L	2,B,L	3,B,L	2,B,L	2,B,L	NEI	NA	NI	NEI	2,B,L	3,B,L	NI	NI
Recreation	3,A,L	NI	NI	NI	3,A,L	NI	NI	NA	NI	NI	3,A,L	NI	NI	NI
Aesthetics	1,A,L	1,A,L	NI	1,A,L	1,A,L	NI	NI	NA	NI	NI	3,A,L	1, A, L	NI	NI
Land Use	2,A,L	3,A,L	NI	3,A,L	2,A,L	NI	NI	NA	NI	NI	NI	3,A,L	NI	NI
Cultural Resources	3,A,L	3,A,L	3,A,L	3,A,L	3,A,L	3,A,L	NI	NA	NI	NI	3,A,L	3,A,L	NI	NI
Socioeconomics	1,A,L	3,A,L	NI	3,A,L	1,A,L	NI	NI	NA	NI	NI	1,A,L	3,A,L	NI	NI

Staff's Impact Rating Key:

1-Minor; 2-Moderate; 3-Major. A-Adverse; B-Beneficial; NI-No Impact. S-Short-term; L-Long-term; NA-Not addressed; and NEI – Not Enough Information provided for determination.

4.4 COMMISSION STAFF RECOMMENDATIONS

On March 12, 2009, PG&E filed an application pursuant to 18 CFR Part 6 for surrender of its license for the Kilarc-Cow Creek Project. Prior to filing its application and after consultation with the resource agencies and other interested parties, PG&E concluded that the cost of providing the necessary level of protection, mitigation, and enhancement measures for the environmental resources under a new license would be greater than the economic benefit of project generation over the life of a new license; therefore, making the project uneconomical.

Based on our independent review and evaluation of the environmental and economic effects of the Proposed Action, AA1, AA2, and the No-Action Alternative with the best available information at the time of this analysis, we recommend the Proposed Action, with staff additional recommendations and mandatory conditions, as the preferred action. We recommend this because: (1) the environmental protection, mitigation and enhancement measures proposed by PG&E in its LSA, along with staff's additional recommendations, would adequately protect most environmental resources affected by the Proposed Action and should restore projects lands to a good condition; (2) there are no proponents currently in place to ensure the long-term maintenance or needed upgrades to facilities left in place or under AA1 or AA2; and (3) section 6 of the Commission's regulations allow licensees to surrender existing project licenses and cease project operation.

Commission staff's independent analysis indicates that while some significant adverse effects would occur from decommissioning as proposed, PG&E's proposed PM&Es actually provide significant protection for various environmental resources. In addition to the findings of Commission staff, the resource agencies also concurred that the proposed PM&E measures would provide adequate protection by signing the March 2005 agreement and by supporting the proposed decommissioning.

The overall benefits of the Proposed Action, with staff additional recommendations, would be worth the cost of the proposed and staff recommended environmental measures and on balance would outweigh the consequences of the other alternatives analyzed in this FEIS. Under the Proposed Action, restoring natural instream flows would enhance aquatic habitat for the federally-listed Chinook salmon and steelhead. Under the Proposed Action, with staff additional recommendations, the Commission would authorize the decommissioning of the Kilarc and Cow Creek Developments. However, the surrender of license would become effective only after all required plans have been approved by the Commission and after all decommissioning activities at both developments and all mitigation measures are adequately completed. In addition, the water quality certificate conditions remain outstanding, but would be made part of any order issued.

Effects on Energy

The Proposed Action would result in the loss of an existing 4.67 MW operating hydroelectric project that produces an average annual generation of about 31,100 MWh of electricity. With expected additions of generation in the region, this loss of generation would have a negligible overall effect on the region.

The Commission is well aware of the myriad advantages of hydropower over other sources of electricity in the United States. While hydropower is a renewable, domestic source of electricity which displaces the use of fossil fuels and related pollution, hydropower also provides indirect operational benefits. These include the ability to maintain a reliable electric grid through black start capability, power factor correction, and almost instantaneous load following. As well as the operational benefits, hydropower projects such as the Kilarc-Cow Creek Project can provide recreational benefits to the public, terrestrial and aquatic habitat, and cultural resource enhancement. Despite these benefits the Commission is bound by the regulations of the FPA and must act, while following the legislated procedure, on a surrender application if the rightful owner of any hydropower project determines it is in a licensee's best interest to dispose of that project.

Furthermore, in response to a request from Cal Fish and Game, in a letter filed January 6, 2005, the California Energy Commission (CEC) filed comments regarding PG&E's plans to decommission the project. The CEC stated that because of its small size, and because its energy potential above 1.5 MW cannot be stored or counted upon for use during peak summer demand periods, the project's energy resource values are low. The CEC letter also stated that the loss of the project's power would have limited effect on electricity resource adequacy. Additionally, the CEC stated that the diversity, flexibility and increasing size of California's electricity supply system enables it to readily accommodate the relatively minor electricity production losses associated with other, larger projects (including the Battle Creek, Trinity River and Klamath hydropower projects).

The CEC concurred with Cal Fish and Game, and other state and federal resource and water quality agencies' view that PG&E's decommissioning proposal is an important restoration opportunity for salmonid habitat in the Cow Creek watershed and northern Sacramento River valley. The CEC concluded that, "[W]hile the powerhouses provided important contributions to electricity supplies when built nearly 100 years ago, in the current era, the environmental benefits of removing this small facility outweigh its electricity generation benefits."

Staff's analysis finds that the Proposed Action would result in short-term and long-term environmental effects, both beneficial and adverse, as well as some unavoidable impacts. The Proposed Action also results in some significant long-term environmental benefits as outlined in section 4.1, *Comparison of Alternatives*.

Adverse Effects

The Proposed Action would result in deconstruction impacts. The extent of deconstruction will not be known with certainty until specific deconstruction plans are filed after consultation with the affected private landowners, as proposed by PG&E in the LSA. However, PG&E proposes that removal of the project facilities will take at least three years, followed by years of maintenance and monitoring activities. Our analysis finds that the most significant adverse effects from the Proposed Action would be: the permanent, unavoidable adverse socioeconomic effects on ADU; the unavoidable adverse effects on aquatic habitat in the project forebays; aquatic and riparian habitat along the diversion canals and in Hooten Gulch below the Cow Creek powerhouse; and the unavoidable adverse effects of special status plant species mountain lady's slipper and big-scale balsam-root. However, PG&E has developed PM&E measures to minimize many of these adverse effects, and staff concurs with and recommends implementation of PG&E's proposed measures. Staff previously commented on the outstanding issue of the ADU water right in section 2.3.5.

The community surrounding the project has filed numerous comments and protests making staff aware that the removal of this project will adversely affect their way of life. Our analysis clearly verifies that some existing benefits due to the presence of the project will cease under any surrender granted by the Commission. Staff recognizes in this FEIS that adverse impacts will undoubtedly occur to the Whitmore community and local areas.

The Proposed Action would result in long-term adverse effects on recreation resources and aesthetics due to the loss of the 4.5 acre Kilarc forebay and day use area, which are used for recreational activities such as bank fishing, sightseeing, picnicking, and general recreation, thereby adversely affecting the public. Additionally, the Proposed Action would result in limitations to the aesthetic features associated with Abbott Ditch irrigation and its riparian habitat.

Removing the project would also create adverse effects for archaeological sites and historic resources. PG&E has proposed PM&E measures for archaeological and historic resources that appropriately mitigate these effects, and staff concurs with and recommends inclusion of PG&E's proposed measures, along with the signed MOA.

Beneficial Effects

The long-term environmental benefits include restoring natural flows and improving water quality in the Old Cow and South Cow creeks and tributaries. The restoration of flows would enhance aquatic habitat in the current bypassed reaches for resident and anadromous species and would be consistent with the recovery plans for the federally-listed species. The Proposed Action would also remove any project-related barriers to resident and anadromous fish passage in the bypassed reaches. Upon examining all of the beneficial enhancement and adverse impacts, on balance, the FEIS supports the Proposed Action (with staff modifications). Furthermore, the surrender of

license as proposed by PG&E is consistent with the 2005 Agreement reached with the resource agencies.

Staff Recommendations

Based on this independent analysis and issues previously discussed in Sections 3 and 4 of this FEIS, we recommend the following additional environmental measures (above those measures already proposed by PG&E) to be included in any order the Commission issues for the proposed surrender of the Kilarc-Cow Creek Project:

- PG&E should file with the Commission documentation of providing the wellowners located downgradient of the Kilarc forebay ample notice before commencement of draining the Kilarc forebay in order to give them time to implement necessary measures to meet their water supply needs.
- PG&E should include SPI's requirement to maintain its access roads to minimum specifications when used during the Proposed Action within the project boundary.
- PG&E should file with the Commission documentation of its cooperation with Tetrick Ranch and ADU regarding the date at which water delivery to the Hooten Gulch will cease.
- Any order issued should include the terms and conditions found in the Biological Opinion from NMFS filed with the Commission on March 1, 2011.

In conclusion, the Commission staff believes that any short-term and long-term environmental impacts and loss of generation produced by the Proposed Action would be outweighed by the significant long-term environmental benefits gained from the project removal, as stated above in this FEIS. The environmental and public benefits of the Proposed Action, with additional staff recommendations, would exceed those of the No-Action Alternative (status quo). Therefore, Commission staff recommends that PG&E's application for surrender of license be approved, as proposed, with the above stated additional staff recommendations and conditions from the forthcoming water quality certification from the California SWRCB.

4.5 CONSISTENCY WITH COMPREHENSIVE PLANS

Section 10(a)(2) of the FPA, 16 U.S.C. § 803 (a)(2)(A), requires the Commission to consider the extent to which a project is consistent with federal or state comprehensive plans for improving, developing, or conserving a waterway or waterways affected by the project. We reviewed 27 qualifying comprehensive plans that are applicable to the Kilarc-Cow Creek Project No. 606, located in California. The Proposed Action is consistent with these comprehensive plans.

California

California Advisory Committee on Salmon and Steelhead Trout. 1988. *Restoring the balance: 1988 annual report.* Sausalito, California. 84 pp.

- California Department of Fish and Wildlife. 2004. Lower McCloud River wild trout area fishery management plan, 2004-2009. Redding, California.
- California Department of Fish and Game. U.S. Fish and Wildlife Service. National Marine Fisheries Service. Bureau of Reclamation. 1988. *Cooperative agreement to implement actions to benefit winter-run Chinook salmon in the Sacramento River Basin*. Sacramento, California. May 20, 1988. 10 pp.
- California Department of Fish and Game. 1990. *Central Valley salmon and steelhead restoration and enhancement plan.* Sacramento, California. April, 1990. 115 pp.
- California Department of Fish and Game. 1993. *Restoring Central Valley streams: A plan for action*. Sacramento, California. November, 1993. 129 pp.
- California Department of Fish and Game. 1996. *Steelhead restoration and management plan for California*. February, 1996. 234 pp.
- California Department of Parks and Recreation. 1998. *Public opinions and attitudes on outdoor recreation in California*. Sacramento, California. March, 1998.
- California Department of Parks and Recreation. 1980. *Recreation outlook in Planning District 2*. Sacramento, California. April, 1980. 88 pp.
- California Department of Parks and Recreation. 1980. *Recreation outlook in Planning District 3. Sacramento, California*. June, 1980. 82 pp.
- California Department of Parks and Recreation. 1994. *California Outdoor Recreation Plan (SCORP)*. Sacramento, California. April, 1994.
- California Department of Water Resources. 1983. *The California water plan: projected use and available water supplies to 2010*. Bulletin 160-83. Sacramento, California. December, 1983. 268 pp.
- California Department of Water Resources. 1994. *California water plan update*. Bulletin 160-93. Sacramento, California. October, 1994. Two volumes and executive summary.
- California Department of Water Resources. 2000. Final programmatic environmental impact statement/environmental impact report for the CALFED Bay-Delta Program. Sacramento, California. July, 2000. CD Rom, including associated plans.
- California State Water Resources Control Board. 1995. *Water quality control plan report*. Sacramento, California. Nine volumes.
- California The Resources Agency. Department of Parks and Recreation. 1983. *Recreation needs in California*. Sacramento, California. March, 1983. 39 pp.
- California The Resources Agency. 1989. *Upper Sacramento River fisheries and riparian habitat management plan*. Sacramento, California. January, 1989.

- Pacific Fishery Management Council. 1988. Eighth amendment to the fishery management plan for commercial and recreational salmon fisheries off the coasts of Washington, Oregon, and California commencing in 1978. Portland, Oregon. January, 1988.
- State Water Resources Control Board. 1999. Water quality control plans and policies adopted as part of the State comprehensive plan. April, 1999.

United States

- Bureau of Land Management. June, 1993. *Redding resource management plan*. Department of the Interior, Redding, California.
- Bureau of Land Management. Forest Service. 1994. Standards and guidelines for management of habitat for late-successional and old-growth forest related species within the range of the northern spotted owl. Washington, D.C. April 13, 1994.
- Forest Service. 1995. Shasta-Trinity National Forests land and resource management plan. Department of Agriculture, Redding, California. April, 1995.
- National Marine Fisheries Service, Seattle, Washington. Pacific Fishery Management Council, Portland, Oregon. 1978. Fishery management plan for commercial and recreational salmon fisheries off the coasts of Washington, Oregon, and California commencing in 1978. Department of Commerce. March, 1978. 157 pp.
- National Park Service. 1982. *The Nationwide Rivers Inventory*. U.S. Department of the Interior, Washington, D.C. January, 1982.
- U.S. Fish and Wildlife Service. 1990. Central Valley habitat joint venture implementation plan: a component of the North American waterfowl management plan. February, 1990.
- U.S. Fish and Wildlife Service. 2001. Final restoration plan for the anadromous fish restoration program. Department of the Interior, Sacramento, California. January 9, 2001.
- U.S. Fish and Wildlife Service. Canadian Wildlife Service. 1986. *North American waterfowl management plan*. Department of the Interior. Environment Canada. May, 1986.
- U.S. Fish and Wildlife Service. 1989. Fisheries USA: The Recreational Fisheries Policy of the U.S. Fish and Wildlife Service. Washington, D.C. 13 pp.

This page intentionally left blank

5.0 LITERATURE CITED

- Battle Creek Working Group. 1999. Battle Creek Salmon and Steelhead Restoration Plan. Kier Associates. January 1999.
- Benda, David. 2009. *Shasta County home prices may have bottomed out*. The Record Searchlight redding.com, Redding, California. Published September 24, 2009 online at http://www.redding.com/news/2009/sep/24/shasta-county-home-prices-may-have-bottomed-out/
- Brink, E., S. McClain, and S. Rothert. 2004. *Beyond Dams: options and alternatives,* Chapter on water supply, water diversion and irrigation methods. International Rivers Network and American Rivers. Published online at: http://www.internationalrivers.org/files/BeyondDams.Water.pdf
- Buchman, M.F. 2004. National Oceanic and Atmospheric Administration (NOAA) screening quick reference tables, NOAA HAZMAY Report 99-1, Seattle, WA. Coastal Protection and Restoration Division, NOAA. Originally published 1999; updated in February, 2004.
- Cal FIRE (California Department of Forestry and Fire Protection). 2007. Draft fire hazard severity zoning: Shasta County. Accessed November 2009. http://frap.cdf.ca.gov/webdata/maps/shasta/fhsz_map.45.pdf.
- Cal Fish and Game (California Department of Fish and Game). 2002. Memorandum from Curt Babcock. Re: Old Cow Creek, Shasta County. February 27, 2002.
- Cal Fish and Game. 2009. Cal Fish and Game News Releases Fish Stocking webpage. Accessed November 2009. http://www.dfg.ca.gov/news/stocking
- California DOF (California Department of Finance). 2009a. 2008 California Statistical Abstract. Published online at http://www.dof.ca.gov.HTML/FS_DATA/STAT-ABS/documents/CaliforniaStatistical/Abstract2008.pdf
- ———. 2009b. E-1 Population estimates for cities, counties and the state with annual percent change –January 1, 2008 and 2009. Sacramento, California, May 2009.
- California DOW (Division of Water Resources). 2004. Bulletin 118, http://www.water.ca.gov/pubs/groundwater/bulletin_118/basindescriptions/5-6.05.pdf (accessed November 8, 2010).
- California Employment Development Department. 2009. Labor Market Info Overview, The Economy, Local Area Profile, Shasta County Profile. Published online at http://www.labormarketinfo.edd;ca.gov/
- California SBOE (California State Board of Education). 2010. Response to December 22, 2009, Additional Information Request. FERC Project No. 606.

- California SWRCB (California State Water Resources Control Board). 1969. Cow Creek Adjudication: decree of the superior court for Shasta County, California in the matter of the determination of the rights of various claimants to the water of Cow Creek stream system excepting Clover Creek, Oak Run Creek and North Cow Creek in Shasta County, California. No. 38577. August 1969.
- Canadian Council of Ministers of the Environment. 2000. Canadian sediment quality guidelines for the protection of aquatic life. Accessed March 12, 2008. http://www.ec.gc.ca/CEQG-RCQE/English/Ceqg/Sediment/default.cfm
- Central Valley Regional Water Quality Control Board. 2007. *The Water Quality Control Plan (basin plan) for the California Regional Water Quality Control Board Central Valley Region*. Fourth edition. Revised October, 2007 (with approved amendments). The Sacramento River Basin and San Joaquin River Basin.
- CNPS (California Native Plant Society). 2009a. Inventory of rare and endangered plants: *Balsamorhiza macrolepis* var. *macrolepis* (big-scale balsamroot). Accessed October 12, 2009. <a href="http://cnps.site.aplus.net/cgi-bin/inv/inventory.cgi/Go?_id=balsamorhiza_macrolepis_var._macrolepis&sort=DEFAULT&search=Balsamorhiza%20macrolepis%20var.%20macrolepis
- ———. 2009b. Inventory of Rare and Endangered Plants: *Cypripedium montanum* (mountain lady's-slipper). Accessed October 12, 2009. http://cnps.site.aplus.net/cgi-bin/inv/inventory.cgi/Go?id=cypripedium_montanum&sort=DEFAULT&search=mountain%20lady%27s%20slipper
- ENTRIX, Inc. 2007. *Kilarc-Cow Creek Project (FERC No. 606) Aquatic Habitat and Fisheries Resources Report*. Prepared for PG&E, appendix J-2 to the LSA. November, 2007.
- Forest Service (U.S. Forest Service). 2000. Water quality management for forest system lands in California, best management practices. USDA-FS PSW Region. Accessed November 2009. http://www.fs.fed.us/r5/publications/water_resources/waterquality/water-best-mgmt.pdf
- FWS (U.S. Fish and Wildlife Service). 2009. Response to November 18, 2009 Additional Information Request. FERC Project No. 606. Filed with FERC on December 15, 2009.
- Fulton, Allan, Toccoy Dudley, Dan McManus, and Kelly Staton. 2004. *Water well design, construction, and development: Important considerations before making the investment*. Published online at http://cetehama.ucdavis.edu/files/37334.pdf. Last accessed June 1, 2010.
- Harvey, C. 1997. Memorandum to files: Adult Chinook in Old Cow Creek. August 1, 1997.

- Healey, T. 1974. South Cow Creek stream survey, 11 and 26 July 1974, California Department of Fish and Game Stream Survey Report, September 10, 1974.
- North State Resources, Inc. 2008. Technical memorandum: Kilarc diversion dam geomorphic assessment. Prepared for Pacific Gas & Electric under contract to CH2M Hill. May, 2008.
- Parker, P., and T.F. King. 1998. *National Register Bulletin 38, Guidelines for evaluating and documenting traditional cultural properties*. U.S. Department of the Interior, National Park Service, Washington, D.C.
- Pew Center. 2009. Renewable & Alternative Energy Portfolio Standards, California Renewable Portfolio Standard. Published online at http://www.pewclimate.org/
- PG&E (Pacific Gas and Electric). 2002. Kilarc-Cow Creek Project FERC No. 606 Application for new license first stage consultation package. June 2002.
- ———. 2009a. Kilarc-Cow Creek Hydroelectric Project License Surrender Application. FERC Project No. 606. March, 2009.
- ——. 2009b. Kilarc-Cow Creek Hydroelectric Project FERC Project No. 606 licensed hydropower development recreation report (FERC Form 80). April 24, 2009.
- ——. 2009c. *Biological Evaluation. Kilarc-Cow Creek Hydroelectric Project, FERC No. 606.* San Francisco, California. August 2009.
- ———. 2009d. Response to September 4, 2009 Additional Information Request. FERC Project No. 606. October 2, 2009.
- ———. 2009e. Kilarc-Cow Creek Hydroelectric Project FERC Project No. 606 revised licensed hydropower development recreation report (FERC Form 80). October 5, 2009.
- ———. 2009f. Response to November 16, 2009 Additional Information Request. FERC Project No. 606. Filed with FERC on December 23, 2009.
- ———. 2009g. Errata notice with corrected assessed value and property tax revenue information. Response to November 16, 2009 additional information request. FERC Project No. 606. Filed with FERC on January 28, 2010.
- ——. 2010a. *Response to Additional Information Requested, Attachment P Errata notice*. Filed with FERC on January 28, 2010.
- ———. 2010b. Response to March 13, 2009 Additional Information Request. FERC Project No. 606.
- ——. 2010c. Prices for Qualifying Facilities. Accessed June 14, 2010. http://www.pge.com/b2b/energysupply/qualifyingfacilities/prices/

- Powers, P.D. and J. F. Orsborne. 1985. Analysis of barriers to upstream fish migration; an investigation of the physical and biological conditions affecting fish passage success at culverts and waterfalls. Albrook Hydraulics Laboratory, Washington State University, Pullman Washington.
- Shasta County. 2003. Shasta County Code Title 17 (Zoning Plan). As amended through July 2003. Accessed November 2009. http://www.co.shasta.ca.us/Departments/Resourcemgmt/drm/zoning%20toc.htm
 - —. 2004. Shasta County General Plan. As amended through 2004. Accessed
 - http://www.co.shasta.ca.us/Departments/Resourcemgmt/drm/general_plan.htm#top
- ______. 2008. *Crop and Livestock Report*. Published online at http://www.co.shasta.ca.us/html/Agriculture/docs/crop_reports/shasta20081.pdf.
- . 2010. Shasta County Facilities Management webpage. Accessed March 12, 2010. http://www.co.shasta.ca.us/html/Public_Works/Fac_Mgmt/Fac_Mgmt.htm
- Shasta County Assessor's Office. 2009. 2008-2009 Final budget. Published online at http://www.co.shasta.ca.us/html/CAO/2008-09%20Final%20CAO.htm.
- Siskin, Barbra, M.A., RPA, Jenefer Lang, M.S., Bruno Texier, B.A., Cassidy DeBaker, B.A., and Amy McCarthy Reid, B.A. 2009. *Cultural resources inventory and evaluation for the Kilarc-Cow Creek Hydroelectric Decommissioning Project, FERC No. 606, Shasta County, California*. Prepared for Pacific Gas and Electric Company. Garcia and Associates, San Anselmo, California.
- Stewardship Council. 2007. Land Conservation Plan, volume 1: the land conservation framework and volume II: planning unit recommended concepts. November 2007. Accessed September 2009. http://lcp.stewardshipcouncil.org/index.htm
- Tetrick Ranch and ADU (Abbott Ditch Users). 2009. Scoping comments and information submission of Tetrick Ranch and the Abbott Ditch Users, attachment B. Filed with FERC on October 16, 2009.
- U.S. Bureau of Economic Analysis. 2009a. Table CA05N. Published online at http://www.bea.gov/regional/reis/.
- ______. 2009b. Table CA25N. Published online at http://www.bea.gov/regional/reis/.

November 2009.

- ———. 2009c. Table CA30. Published online at http://www.bea.gov/regional/reis/.
- U.S. Census Bureau. 2008a. Population Estimates, Incorporated Places and Minor Civil Divisions-California. Pop Census 2000 web page published online at http://www.census.gov/popest/cities/SUB-EST2008-states.htm.l
- ——. 2008b. USA Counties General Profile and Agriculture-NAICS, Shasta, California. Published online at http://censtats.census.gov/cgi-bin/usac/usatable.pl

- ———. 2008c. 2006-2008 American Community Survey 3-Year Estimates, Shasta County, California. Published online at http://factfinder.census.gov/servlet/ACSSAFFFacts?_event=Search&_lang=en&_sse=on&geo_id=05000US06089&county=Shasta+County
- 2009. State and County Quick Facts, Shasta County, California. Published online at http://quickfacts.census.gov/qfd/states/06/06089.html.
- U.S. Department of Agriculture. 2006. Aerial photography. Published online at http://datagateway.nrcs.usda.gov/NextPage.aspx?Progress=1&AValue=1&QuickCounty=Shasta&QuickState=California&ExtentMinX=125.5&ExtentMinY=16.35 &ExtentMaxX=65.0&ExtentMaxY=59.0&HitTab=2.
- Wagman, David. 2009. Market Directions 2010. Renewable Energy World Magazine North America, November/December 2009, Volume 1:2.

This page intentionally left blank

6.0 LIST OF PREPARERS

Federal Energy Regulatory Commission

- Jade Alvey—Land Use; Aesthetics; Cultural Resources (Environmental Biologist. Master of Natural Resources, B.S., Environmental Science and Policy; B.S., Geography)
- Robert Bell—Project Manager. Economic Analysis (Civil Engineer. B.S., Civil Engineering)
- Mark Carter— Recreation Resources; Socioeconomics (Environmental Biologist. M.S., Natural Resources and Environmental Sciences; B.S. Fisheries Science)
- Andrea Claros—Fisheries and Aquatic Resources (Aquatic Ecologist. M.S., Marine Biology; B.S., Biology)
- Robert Grieve- Technical Editor (Senior Fishery Biologist. B.S., Fishery Biology)
- CarLisa Linton-Peters—Environmental Coordinator. Botanical Resources; Wildlife Resources; Rare, Threatened and Endangered Species (Ecologist. M.S., Marine Estuarine Biology and Environmental Science; B.S., Biology)
- John Novak Technical Editor (Senior Fishery Biologist., M.S. Zoology)
- Rachel Price—Water Quantity and Quality; Geology and Soils (Aquatic Ecologist. M.S., Environmental Science; Master of Public Affairs; B.S., Environmental Policy and Planning)
- Steven Sachs- Economics Analysis (Civil Engineer. B.S., Environmental Systems Engineering)

EA Engineering, Science, and Technology

- Thomas C. Cook—Engineering (Senior Engineer. B.S., Civil Engineering)
- Janet L. Earickson—Editorial Review (Technical Writer/Editor. M.S., Professional Writing; B.A., Geography and English; Certificate in Environmental Studies)
- H. Jeffrey Elseroad—Project Manager (Senior Environmental Scientist. M.S.E., Environmental Engineering; B.A., Chemistry)
- Mary Alice Koeneke—Terrestrial Resources (Senior Environmental Scientist. M.S., Biology/Environmental Science; B.S., Biology)
- Paul H. Muessig—Aquatic Resources; Water Quantity and Quality; Geology and Soils (Senior Environmental Scientist. M.S., Biological Oceanography; B.A., Biology)

Long View Associates

Joyce Brooks—Recreation Resources; Land Use and Aesthetics (Consultant. B.S., Biology – Environmental Science Emphasis)

Gary Boyle— Land Use and Aesthetics; Socioeconomics (Senior Consultant. B.S., Forestry)

New South Associates

- Christina Olson—Cultural Resources (Historian and Architectural Historian. B.S., Historic Preservation; M.A., Historic Preservation)
- Mary Beth Reed—Cultural Resources (Historian and Architectural Historian. B.A., Anthropology; M.A., American Civilization)

7.0 LIST OF RECIPIENTS

Honorable Congressman Wally Herger Dave Meurer, District Representative 410 Hemsted Drive, Suite 115 Redding, CA 96002

Senator Dianne Feinstein One Post Street, Suite 2450 San Francisco, CA 94104

Amy Fesnock U.S. Fish and Wildlife Service 2800 Cottage Way, Room W-2605 Sacramento, CA 95825-1846

Angela Richardson Office of County Administrator 1450 Court Street, Suite 308 Redding, CA 96001-1661

Brenda Olson U.S. Fish and Wildlife Service 10950 Tyler Road Red Bluff, CA 96080

Brian Cluer NOAA Fisheries Service 1315 East West Highway Silver Spring, MD 20910

Catherine Hibbard U.S. Fish and Wildlife Service 2800 Cottage Way, Room W-2605 Sacramento, CA 95825

Dan Hytrek NOAA General Counsel Southwest 501 W. Ocean Blvd Ste. 4470 Long Beach, CA 90802

David White National Oceanographic and Atmospheric Administration 777 Sonoma Avenue, #325 Santa Rosa, CA 95404

Deborah Giglio U.S. Fish and Wildlife Service 2800 Cottage Way, Rm W-2605 Sacramento, CA 95825 Duane Marti Bureau of Land Management 2800 Cottage Way, Suite W-1834 Sacramento, CA 95825

Virgil Akins, Superintendent Bureau of Indian Affairs 1900 Churn Creek Road, Suite 300 Redding, CA 96002

Heidi Horvitz California State Parks P.O. Box 2430 Shasta, CA 96087

Jack Williamson U.S Fish and Wildlife Service 10950 Tyler Road Red Bluff, CA 96080-7762

Jeff Parks Cal Water Resources Control Board 1001 I Street, 14th Floor Sacramento, CA 95814-2828

Jeremiah Karuzas U.S Fish and Wildlife Service 2800 Cottage Way, Room W-2605 Sacramento, CA 95825-1846

Jerry McLean CA Dept. of Forestry & Fire Protection 11787 Ponderosa Way Whitmore, CA 96096

Kathy Brown U.S. Fish and Wildlife Service 2800 Cottage Way, Room W-2605 Sacramento, CA 95825

Keith White CA Department of Forestry and Fire Protection 875 Cypress Avenue Redding, CA 96001

Maria Rea National Marine Fisheries Service 650 Capitol Mall, Suite 8-300 Sacramento, CA 95814-4708 Russ Kanz Water Resources Control Board 1001 I Street, 14th Floor Sacramento, CA 95814-2828

Samantha Olson Water Resources Control Board 1001 I Street, 14th Floor Sacramento, CA 95814-2828

Matthew P. Kelly, Chief Redding Office US Army Corps of Engineers 152 Hartnell Avenue Redding, CA 96002

Michael Fehling, Sector Superintendent Cascades Sector California State Parks P.O. Box 2430 Shasta, CA 96087

Milford Wayne Donaldson Office of Historic Preservation California Department of Parks and Recreation 1416 9th Street, Room 1442-7 Sacramento, CA 95814

Naseem Alston National Marine Fisheries Service 650 Capitol Mall, Suite 8-300 Sacramento, CA 95814-4708

Randy Beckwith CA Department of Water Resources 901 P Street Sacramento, CA 5814

Richard L. Wantuck NOAA Fisheries 777 Sonoma Avenue Santa Rosa, CA 95404

Jessica Jim Pit River Tribe 37014 Main Street Burney, CA 96013

Steve Edmondson NOAA Fisheries 777 Sonoma Avenue, Room 325 Santa Rosa, CA 95404-6528 Mr. John Fowler Advisory Council on Historic Preservation Old Post Office Building 1100 Pennsylvania Avenue, NW, Suite 809 Washington, DC 20004

Redding Rancheria Attn: Tracy Edwards, Chief Executive Officer; and Barbara Murphy, Chair 2000 Redding Rancheria Road Redding, CA 96001

Roaring Creek Rancheria P.O. Box 52 Montgomery, CA 96065

Wintu Tribe of Northern California Attn: Kelli Hayward 3576 Oasis Road Redding, CA 96003

Madesi Band, Pit River Indians Attn: Carol Cantrell, Cultural Resource Representative P.O. Box 203 Montgomery, CA 96065

United Tribe of Northern California, Inc Attn: Gloria Gomes, Chairperson 20059 Parocast Redding, CA 96003

Milford Wayne Donaldson, SHPO c/o Susan Stratton Office of Historic Preservation 1416 9th Street, Room 1442-7 Sacramento, CA 95814

Pit River Tribe Environmental Office Attn: Sharon Elmore, Cultural Information Officer 37118 State Highway 299 E Burney, CA 96013

Winnemem Wintu Tribe Attn: Caleen Sisk-Franco, Tribal Chair 14840 Bear Mountain Road Redding, CA 96003 Atsugewi Band, Pit River Indians Attn: Bill George P.O. Box 114 Hat Creek, CA 96040

Itsatawi Band, Pit River Indians Attn: Reitha Amen 18342 Rory Lane Cottonwood, CA 96002

Ernest Hahn Sr. Resource Specialist Metropolitan Water District of Southern California 700 N. Alameda St. Box 54153 Los Angeles, CA 90054-0153

Wallace Duncan, Pres. Duncan, Weinberg, Genzer & Pembroke PC 1615 M Street NW, Suite 800 Washington, DC 20036

Diana Mahmud Deputy General Counsel Metropolitan Water District of Southern California 700 North Alameda Street Los Angeles, CA 90012

Gregory Pohl Modesto Irrigation District PO Box 4060 Modesto, CA 95352-4060

Ronald S Nelson General Manager Nevada Irrigation District PO Box 1019 Grass Valley, CA 95945-1019

Jeffrey Meith, Partner Meith, Soares & Sexton, LLP 1681 Bird Street Oroville, CA 95965

Les Nicholson Hydro Manager Nevada Irrigation District 28311 Secret Town Rd Colfax, CA 95713-9473 Jim M Abercrombie General Manager Amador Water Agency 12800 Ridge Road Sutter Creek, CA 95685

Dan Smith Director of Regulatory Affairs Association of California Water Agencies 910 K St., Suite 100 Sacramento, CA 95814

Stephen Puccini Senior Staff Counsel Office of the General Counsel 1416 Ninth Street, 12th Floor Sacramento, CA 95814

Sidney Mannheim Senior Staff Counsel California Electricity Oversight Board 770 L Street Suite 1250 Sacramento, CA 95814

Orlando Foote, Attorney Horton, Knox, Carter & Foote 895 Broadway El Centro, CA 92243

Richard Roos-Collins Director, Legal Services Natural Heritage Institute 100 Pine St. Suite 1550 San Francisco, CA 94111

Charlton Bonham Trout Unlimited 1808B 5th Street Berkeley, CA 94710

Traci Bone Cal PUC California Public Utilities Commission 505 Van Ness Avenue, 5th Floor San Francisco, CA 94102 Catherine Cross Office of the Secretary California Resources Agency 1416 9th St; Ste 1311 Sacramento, CA 95814

Eric R Klinkner Assistant General Manager City of Pasadena Dept. of Water & Power 150 S. Los Robles, Suite 200 Pasadena, CA 91101

Frances Francis Spiegel & McDiarmid LLP 1333 New Hampshire Avenue, NW Second Floor Washington, DC 20036

James R Ross Asst County Counsel County of Shasta (CA) 1450 Court St; Rm 332 Redding, CA 96001

Erik Poole 26526 S. Cow Creek Road Millville, CA 96062

Richard Ely Davis Hydro, LLC 27264 Meadowbrook Dr Davis, California

Mark Perlis Partner Dickstein Shapiro LLP 1825 Eye Street NW Washington, DC 20006-5403

Steven Tetrick Evergreen Shasta Power, LLC Tetrick Ranch 27500 S Cow Creek Rd Millville, CA 96062

Kelly Catlett Policy Advocate Friends of the River 915 20th Street Sacramento, CA 95814 Steven G Lins Assistant City Attorney Glendale, City of 613 E Broadway Ste 220 Glendale, CA 91206-4308

Tamara C Falor, Esquire Humboldt, County of 825 5th St Eureka, CA 955011153

John Steffan Imperial Irrigation District PO Box 937 Imperial, CA 92251-0937

Kelly Sackheim, Principal KC Hydro, LLC 5096 Cocoa Palm Way Fair Oaks, CA 95628-5159

John Whittaker Winston & Strawn LLP 1700 K St. N.W. Washington, DC 20006-3817

Norman Pedersen Attorney Hanna and Morton LLP 444 South Flower Street, Suite 1500 Los Angeles, CA 90071-2916

Robert Pettinato Los Angeles Department of Water & Power PO Box 51111 Los Angeles, CA 90051-5700

Ernest Hahn Sr. Resource Specialist Metropolitan Water District of Southern California P.O. Box 54153 Los Angeles, CA 90054-0153

Wallace Duncan, Pres Duncan, Weinberg, Genzer & Pembroke PC 1615 M Street NW, Suite 800 Washington, DC 20036 Gregory Pohl Modesto Irrigation District PO Box 4060 Modesto, CA 95352-4060

Ronald S Nelson General Manager Nevada Irrigation District PO Box 1019 Grass Valley, 95945-1019

Jeffrey Meith Partner Meith, Soares & Sexton, LLP 1681 Bird Street Oroville, CA 95965

David W Albrecht 198 Sprucemont Pl San Jose, CA 95139-1310

Kevin Richard Colburn National Stewardship Director American Whitewater 1035 Van Buren St Missoula, MT 59802

Director California. Sportfishing Protection Alliance PO Box 1790 Graeagle, CA 96103-1790

Randy Brown U.S. Fish and Wildlife Service 1655 Heindon Road Arcata, CA 95404

Lisa Jackson Environmental Protection Agency Ariel Rios Building, Mail Code 1101A 1200 Pennsylvania Avenue Washington, DC 20460

John K. Thompson, Chief State Assessed Properties Division California State Board of Equalization 450 N Street Sacramento, CA 94279 Earl and Joan Wetmore 15132 Anthony Road Oak Run, CA 96069

Arthur M.Tilles P.O. Box 97 9571 Whitmore Road Whitmore, CA 96096

Les Nicholson Hydro Manager Nevada Irrigation District 28311 Secret Town Rd Colfax, CA 95713-9473

Eric Theiss Fisheries Biologist NOAA, General Counsel Southwest 1655 Heindon Road Arcata, CA 95521

Karl W Meyer Northern California Power Agency 180 Cirby Way Roseville, CA 95678-6420

Michael Glaze General Manager Oroville-Wyandotte Irrigation District 2310 Oro-Quincy Highway Oroville, CA 95966

John Sandhofner Superintendent. Pacific Gas and Electric Company

Shasta Hydro 20818 Black Ranch Rd Burney, CA 96013-9639

Liv Imset Pacific Gas and Electric Company 245 Market St San Francisco, CA 94105

Randal S Livingston Lead Director Pacific Gas and Electric Company PO Box 770000 San Francisco, CA 94177-0001 William V Manheim Pacific Gas and Electric Company PO Box 7442 San Francisco, CA 94120-7442

PG&E Law Dept FERC Cases Pacific Gas and Electric Company 77 Beale Street, Room 3120 B30A San Francisco, CA 94120-7442

Matthew A Fogelson Pacific Gas and Electric Company 77 Beale St San Francisco, CA 94120

David Arthur Redding Electric Utility PO Box 496071 Redding, CA 96049-6071

Lon W House Regional Council of Rural Counties 4901 Flying C Rd Cameron Park, CA 95682

Kirby Bosley, Manager Reliant Energy Wholesale Group PO Box 148 Houston, TX 77001-0148

Thomas Dye SAVE KILARC COMMITTEE 30655 Whitmore Rd Whitmore, CA 96096

Sandi Winters Shasta Historical Society 1449 Market St Redding, CA 96001-1026

Michael Pretto Silicon Valley Power 1500 Warburton Ave Santa Clara, CA 95050-3713

Raymond C Camacho Assistant Director of Electric Silicon Valley Power 1500 Warburton Ave. Santa Clara, CA 95050 Robert Isaac Gen. Manager Solano Irrigation District 508 Elmira Rd Vacaville, CA 95687-4931

William Huang Spiegel & McDiarmid LLP 1333 New Hampshire Ave, NW Washington, DC 20036

Steve Felte General Manager Tri-Dam Project PO Box 1158 Pinecrest, CA 95364-0158

Brian Johnson, Attorney Trout Unlimited 1808B 5th Street Berkeley, CA 94710

Michael T Brommer Turlock Irrigation District 333 E Canal Dr Turlock, CA 95380-3946

U.S. Fish and Wildlife Service, Field Supervisor 2800 Cottage Way Room W-2605 Sacramento, CA 95825

Kerry O'Hara U.S. Department of Interior Office of the Regional Solicitor 2800 Cottage Way Ste E1712 Sacramento, CA 95825-1863

Patricia Port REO U.S. Department of Interior 1111 Jackson Street, suite 520 Oakland, CA 94607

Joshua Horowitz Attorney Bartkiewicz, Kronick & Shanahan 1011 22nd Street Sacramento, CA 95816-4907 Curt Aikens General Manager Yuba County Water Agency 1220 F Street Marysville, CA 95901

Laura and Randy Carnley 10471 Blue Mountain Ranch Road Whitmore, CA 96096

Peter Hifford Hufford Ranch P.O. Box 38 Whitmore, CA 96096

James and Sita Sherman Rough Diamond Ranch P.O. Box 25 Whitmore, CA 96096

Richard and Lynette Gooch Tuscan Heights Lavender Gardens, LLC The Vineyards at Tuscan Heights P.O. Box 206 12757 Fern Road East Whitmore, CA 96096

Mark Stopher California Department of Fish and Game Northern Region 601 Locust Street Redding, CA 96001

Jerry W. and Mary E. Richmond P.O. Box 223 Whitmore, CA 96096

Maggie Trevelyan 13618 E. Fern Road Whitmore, CA 96096

Mark Emerson Sierra Pacific Industries P.O. Box 496028 Redding, CA 96049 Michael A. Ralston Interim County Counsel 1450 Court Street Redding, CA 96001-1675

Russ Mull
Director of Resource Management
Shasta County Department of Resource
Management
1855 Placer Street
Redding, CA 96001

Richard and Dana Jones 26966 South Cow Creek Road Millville, CA 96062

Bob and Debbie Stanton 26948 South Cow Creek Road Millville, CA 96096

Rich and Karen Sabanovich P.O. Box 939 Palo Cedro, CA

Sandra Farrell Bullock Virgil & Henrietta Farrell 1989 Living Trust P.O. Box 188 Millville, CA 96062

Art Abbott 27206 South Cow Creek Road Millville, CA 96062

Donna Abbott c/o Ken and Lori Newson P.O. Box 851 Palo Cedro, CA 96073

Erick and Kristien Poole 26526 South Cow Creek Road Millville, CA 96062

James W. Fletter 4209 Los Coches Way Sacramento, CA 95864

Robert Roth P.O. Box 116 Whitmore, CA 96096 Frank Galusha Editor/Publisher MyOutdoorbuddy.com 35088 Lenwood Way Shingletown, CA

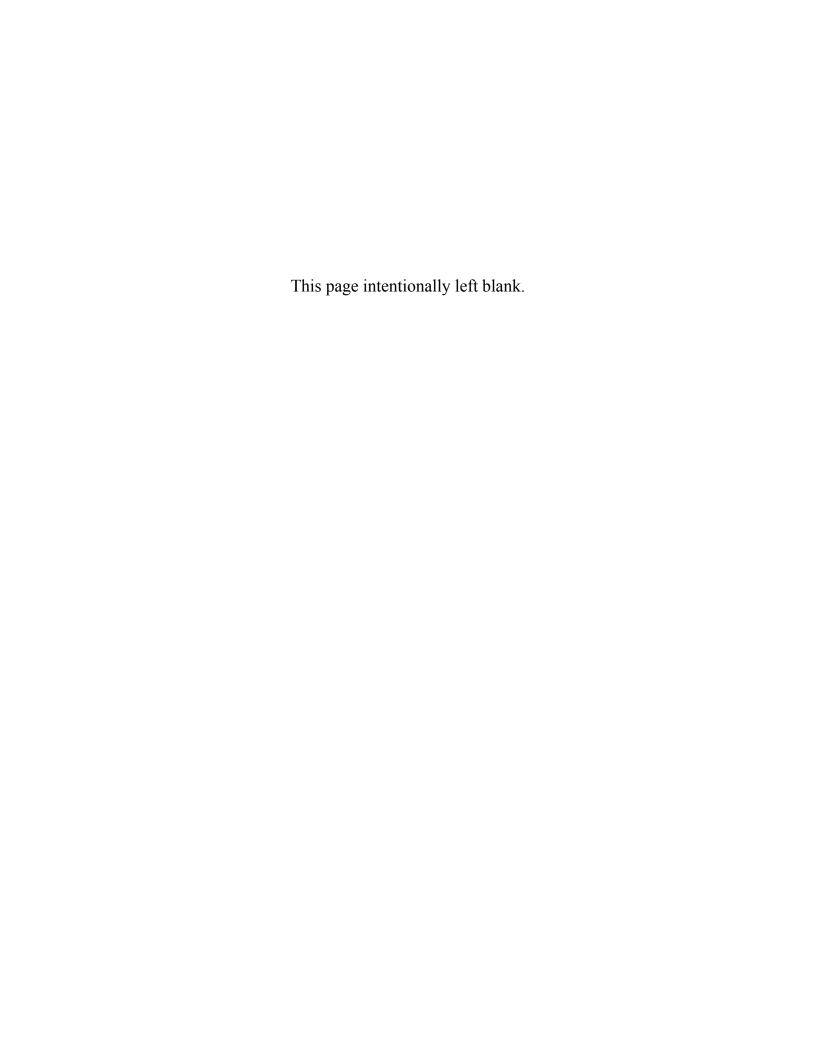
Steve Nevares
Project Manager
Pacific Gas and Electric Company
Mail Code N11D
P.O. Box 770000
San Francisco, CA 95117

Scott A. Morris Kronick, Moskovitz, Tiederman & Girard 409 Capitol Mall, 27th Floor Sacramento, CA 95814-44156

Geary McCart 24024 Highway 44 Millville, CA 96062

Randal S. Livingston Pacific Generation, Mail Code N11E P.O. Box 770000 San Francisco, CA 94177-0001

Pearl Young U.S. EPA 1200 Pennsylvania Avenue Ariel Rios Bldg Washington, DC 20460



8.0 COMMENTS ON DRAFT EIS

Table A. Staff Response to Public Comments on the Draft EIS issued June 22, 2010.

DATE FILED	NAME of COMMENTING ENTITY	COMMENTS	STAFF'S RESPONSE to COMMENTS
April 7, 2011	Davis Hydro, LLC	Requests that the BE by PG&E and the BO by NMFS be withdrawn based on biases. Repeats its study request regarding flow and water temperature. Requests Commission remove all signers to the 2005 agreement from participating in a new NEPA process. Requests the Commission re-start the NEPA process (recast the DEIS as an initial draft EIS) to help Davis Hydro save the fish and save the Community. Requests FERC investigate its administrative procedures under NEPA to comply with its own Information Quality Guidelines Implementing Section 515 of the Treasury and General Government Appropriations Act for Fiscal Year 2001. Requests FERC expand the project impact boundaries to encompass the integral of all possible effects both direct and indirect.	In the FEIS, Commission staff recommends including, in any surrender order issued, the terms and conditions in NMFS' BO filed with the Commission on March 1, 2011. Commission staff concluded after the scoping process that no additional scientific studies were needed in order for staff to move forward on this pending proceeding. No party to the agreement signed in 2005 and included in PG&E's LSA has informed the Commission that it wishes to withdraw its signature or no longer supports the agreement. Commission staff proceeds to act on the application before us as indicated with the issuance of this FEIS. Staff will not re-start the NEPA process. The geographic boundaries of the impact area were determined in 2009 during the project's public scoping process.
March 29, 2011	PG&E	Provides its response to the March 23, 2011 request from Davis Hydro, LLC for flow and water temperature data.	Comment noted. No response needed.

DATE FILED	NAME of COMMENTING ENTITY	COMMENTS	STAFF'S RESPONSE to COMMENTS
March 23, 2011	Davis Hydro, LLC	Says flow and water temperature are important factors and therefore, requests flow and water temperature data from PG&E.	Flows and water temperature have been identified as relevant issues based on staffs analysis in the FEIS. Staff completed its analysis based on the best available information at that time and needs no further studies to act on this proceeding. See section 3.3.2, Water Resources.
March 22, 2011	Davis Hydro, LLC	Provides comments saying NOAA-Fisheries BO filed with the Commission on February 24, 2011 is inadequate. Says destruction of facilities from removing the Kilarc forebay is ignored in the BO and argues that the Davis Hydro Alternative will help the fish.	NOAA-Fisheries is the federal resource agency charged with principal responsibility for administering the Endangered Species Act for anadromous fish.
February 24, 2011	NOAA Fisheries	Provides BO for formal Section 7 consultation	Staff has reviewed the BO and has updated the FEIS accordingly.
January 14, 2011	Davis Hydro, LLC	Provides Updated Summary of Kilarc Proposal for the Old Cow Creek	Staff has reviewed the proposal and has updated section 2.6 of the FEIS accordingly.

DATE FILED	NAME of COMMENTING ENTITY	COMMENTS	STAFF'S RESPONSE to COMMENTS
January 7, 2011	Robert Keech	Demands an engineering study of the South Cow Creek Road and recommended actions for PG&E to repair and protect South Cow Creek Road west of the Cow Creek powerhouse to its original condition.	PG&E proposes to consult with each private landowner on issues regarding private property and staff concurs with PG&E's proposal.
October 5, 2010	Robert Keech	Wants an inventory and analysis of impacts of invasive species. Cultural and historical sections need to include interactions w/ Yana Indians. Wants the protection of South Cow Creek Road.	Section 3.3.4 identifies which exotic species currently exist at the project, and the environmental effects of the various proposals on these species. Section 3.3.11 states that no Traditional Cultural Properties have been identified. South Cow Creek Road is
			located outside the project boundary, and thus falls outside the Commission's jurisdiction.
September 27, 2010	Frank Galusha	Says August 17, 2010 transcripts are incomplete. DEIS fails to consider not removing the project facilities instead of authorizing the destruction of valuable recreational resources.	The transcripts are a complete and independent record of the events of the public meeting prepared by a contractor. The FEIS has been modified to examine the alternative of leaving the existing facilities in place.
September 17, 2010	David W. Albrecht	Staff assumed & did not verify accuracy of info in LSA. Geomorphic analysis is incomplete. Staff did not consider a reasonable alternative to the project. Historical surveys are substandard and inaccurate.	Staff has no information to indicate that information in the LSA or Geomorphic Analysis is inaccurate or incomplete. Section 2.0 of the FEIS considers a range of alternatives to the licensee's proposed action. Section 3.3.11 notes that staff notified and solicited comments from the appropriate agencies and Tribes on the surrender application and proposed measures. No responses from agencies and Tribes were

DATE FILED	NAME of COMMENTING ENTITY	COMMENTS	STAFF'S RESPONSE to COMMENTS
			received addressing public comments and requests for reevaluation on determination on eligibility and finding of effects for historic properties.
September 15, 2010	Robert Keech	Requests more time to complete review and prepare comments on DEIS.	All comments filed after the August 25, 2010 deadline were still reviewed prior to issuance of this FEIS.
September 14, 2010	Congressman Wally Herger	Wants explanation of FERC's authorities under the FPA. Supports the Freedom of Information Act request submitted by Shasta County Dept of Resources Mgmt.	By letter dated September 29, 2010, Commission staff responded to Congressman Herger's letter.
September 2, 2010	Jerry W. & Mary E. Richmond	Supports alternative by Evergreen Shasta to operate the project. Says there are 2 natural barriers in Old Cow Creek to salmon and steelhead.	Section 3.3.3 of the FEIS does recognize that there are two natural barriers in Old Cow Creek.
August 30, 2010	Whitmore Union Elementary School	Says removing Kilarc reservoir will devalue property values and effect the School's financing.	Section 3.3.10.2 of the FEIS examines the effects of the proposed action on property values, including indirect effects to the school.
August 27, 2010	Don and Sandy Winters	Says Cultural Report is inadequate. Says DEIS fails to address impact to wildlife and fire suppression.	See above response to David Albrecht. Section 3.3.5, Wildlife, addresses impacts to wildlife and Section 3.3.8, Land Use, addresses impacts from losing the Kilarc reservoir for potential fire suppression.
August 26, 2010	Congressman Wally Herger	Wants full analysis of impacts of decommissioning on the community. Wants to know if FERC can convene a settlement conference for Evergreen Shasta. Wants FERC to be open and transparent in addressing matters raised.	By letter dated September 29, 2010, Commission staff responded to Congressman Herger's letter.
August 26, 2010	Charles and Debbie Nicora	Says decommissioning would destroy a working green hydro plant; destroy outdoor space for handicap, elderly and small	The FEIS acknowledges that decommissioning the project would have adverse impacts on numerous resources (see

DATE FILED	NAME of COMMENTING ENTITY	COMMENTS	STAFF'S RESPONSE to COMMENTS
		children; effect homeowner wells and ranches; and effect local economy.	Section 4). The socioeconomic impacts of the proposed action are addressed in Section 3.3.10.2.
		Supports Evergreen Shasta Proposal.	
August 25, 2010	Tracy Edwards	The Redding Rancheria Indian Tribe requests an extension to file comments stating they never received the DEIS.	The deadline for filing comments on the FEIS was extended to August 25, 2010. In addition, comments filed late were still reviewed prior to issuance of this FEIS.
August 25, 2010	Friends of the River and Trout Unlimited	Concurs with and supports staff's recommendations.	Comment noted. No response is required.
August 25, 2010 (Motion to Intervene)	Sierra Pacific Industries	Supports Evergreen Shasta Proposal.	These concerns were analyzed in the FEIS. See Geology and Soils Section 3.3.1 and the Land
		Concerned about soil resources and roads and potential impact on its timber.	Use Section 3.3.8. Adverse effects to recreation and tax base are addressed in Section 3.3.10.2.
		Concerned about fire suppression in its timberlands.	
		Concerned about loss of recreation and taxes.	
August 25, 2010	Save Kilarc Committee	Says DEIS conclusions are inaccurate assumptions. Says DEIS concludes community can fish elsewhere; can recreate elsewhere; disabled are not adversely affected; fire suppression can be obtained elsewhere; and decommissioning will not adversely affect Whitmore community.	The FEIS acknowledges that there will be adverse impacts to various environmental resources and to the community. Commission staff also changed elements of its analysis in response to this submitted information. Staff recognizes the inconvenience of having to use resources elsewhere. Adverse effects to project resources are acknowledged and addressed in Sections 3.3.7.2 (Recreation) and 3.3.10.2 (Socioeconomics). Staff finds that the FEIS
August 25, 2010	Frank Galusna	Says DEIS does not meet NEPA's obligations.	conforms to NEPA.
		Says decommissioning will destroy the economy of the community. Says there will be a loss of recreational facilities.	Adverse effects to project resources are acknowledged and addressed in Sections 3.3.7.2 (Recreation) and 3.3.10.2 (Socioeconomics)
		Wants us to reconsider alternatives.	The FEIS considers several

DATE FILED	NAME of COMMENTING ENTITY	COMMENTS	STAFF'S RESPONSE to COMMENTS
			alternatives to the proposed action.
August 25, 2010	U.S. Department of the Interior	Supports decommissioning under the 2005 agreement. Need to better define Best Management Practices.	Staff recommends in the FEIS that the original PM&E's as proposed by PG&E will be incorporated into any order issued.
		Wants to know timing and distribution of monitoring reports. States that ESA consultation with FWS is concluded.	The timing and distribution of monitoring reports is still premature. Such plans and reports have not been required by the Commission yet. Requirements of any filings will be made in any order issued.
		North Canyon Creek and South Canyon Creek diversions no longer occur; does not consider Whitmore Falls a barrier to upstream migration; and proposed action is not likely to adversely affect the California red-legged frog.	The FEIS has been modified to state that ESA consultation with the FWS is concluded. See Water Quantity; Fisheries; Wildlife; and T&E Resource sections of the EIS.
August 25, 2010	Erik Poole	The EIS should make consistent assumptions on water rights of ADU, there is no alternative to replace water to the area, and water rights needs to be addressed more comprehensively.	The FEIS has been modified to include Section 2.3.5, a new discussion of water rights.
		The proposed action could adversely affect agricultural lands at Cow Creek, socioeconomics impacts are not adequately addressed, erroneous information about the location of the Abbott Ditch diversion is put forth, and the EIS provides inadequate mitigation for the 300 acres of affected irrigated lands.	Commission staff changed elements of its analysis in response to this submitted information. Adverse effects to various project resources are acknowledged and addressed in Section 3.3.10.2 (Socioeconomics).
		Says economic viability of the project is still under question. Says continued hydro-generation should be an alternative.	PG&E determined on its own that its project is uneconomical and that it wanted to surrender its project. License surrender is allowed under the FPA.
		Says he questions staff's examination of 2-25 cfs under Water Quantity Section.	Continued hydro-generation is examined under the No-Action Alternative, continuation of the annual license. A new license

DATE FILED	NAME of COMMENTING ENTITY	COMMENTS	STAFF'S RESPONSE to COMMENTS
		Says bald eagles are in the South Cow Creek area. Concerned with loss of fire suppressant reservoir.	application has not been filed with the Commission, therefore, can not be examined in this proceeding.
		Need to address the cumulative socioeconomic impacts to the community. The Land Use section omits the	FEIS has been modified where appropriate to reflect your concerns. Adverse impacts are identified throughout the FEIS.
		domestic water use served by Abbott Ditch. Disagrees with staff recommendation that the costs and benefits of Proposed Action can be weighed against one another.	Fire concerns are addressed under the Land Use Section 3.3.8 of the FEIS Staff considered this request, but finds that no Socioeconomic cumulative effects would occur (Section 3.4). See Section 3.3.8, Land Use. The FEIS has been modified to include domestic water use served by Abbott Ditch. Adverse impacts are acknowledged throughout the FEIS.
			Staff recognizes and understands your disagreements with our analysis. However,our analysis is based upon project specifics and best available information obtained by staff at the time of analysis.
August 25, 2010	Thomas Glenn Dye	The Proposed Action would cause a loss of recreation and fishing opportunities for the disabled, associated impacts to community businesses and property values, and Whitmore would be adversely affected.	Adverse effects to project resources are acknowledged and addressed in Sections 3.3.7.2 (Recreation) and 3.3.10.2 (Socioeconomics)
		Says DEIS contained errors and did not evaluate impact to the local citizens.	FEIS recognizes the loss and the impacts to local citizens.
		The estimated cost of drilling wells is too low.	The cost estimates in the FEIS are based on best available information at the time of analysis.

DATE FILED	NAME of COMMENTING ENTITY	COMMENTS	STAFF'S RESPONSE to COMMENTS
		Kilarc reservoir is important for fire suppression. Reduction of water quality would	Fire concerns are identified and addressed under the Land Use Section 3.3.8 of the FEIS Staff recognizes and addresses
		result	impacts to fire suppression in Section 3.3.8, Land Use. Water Quality is addressed in Section 3.3.2 of the FEIS.
		At least 2 entities are interested in taking over the project to operate it which would result in 100% resolution of issues.	Section 2.6 of the FEIS addresses the Community Proposal and the Davis-Hydro Alternative. Commission staff must first act on the pending surrender application that has been filed.
August 25, 2010 (Motion to Intervene)	Evergreen Shasta Power, LLC.	Want to purchase, take over, maintain and operate the project.	The project is owned and operated by PG&E and PG&E would have to be willing to sell the project. PG&E has not filed information with the Commission indicating its desire to sell its project.
August 25, 2010	George DeFillipo	Says single school district is funded by yearly property taxes under Basic Aid. Says School will be negatively impacted by the devaluing of property values from facility removal.	The effects of decommissioning on property values, businesses, and the Whitmore school are addressed in Section 3.3.10.2 (Socioeconomics).
August 25, 2010	California State Water Resources Control Board	Says application for water quality certification was resubmitted making the new action deadline July 30, 2011.	We appreciate your comment.
		Remains in support of 2005 agreement signed.	
August 25, 2010	Pacific Gas and Electric Company	Concurs with the conclusions and recommendations in the June 2010 DEIS.	
		Recommends exact wording of the PM&E's be used in the Final EIS and Order.	Staff recommends in the FEIS that any order issued will include language from the original PM&E's.
		Says there is no conflict between PG&E's proposal and the Stewardship Council's Land Conservation Plan.	Section 3.3.8, Land Use addresses changes that may occur within the Land Conservation Plan due to land
		Recommends that FERC define project lands in the FEIS.	use impacts from decommissioning.

DATE FILED	NAME of COMMENTING ENTITY	COMMENTS	STAFF'S RESPONSE to COMMENTS
		PG&E would like to review Sierra Pacific Industries' road specifications and compare them to the Forest Services' proposed specifications and reserve the right to comment.	The FIS addresses impacts to lands within the geographical scope of the project boundary as well as lands immediately adjacent to them.
		Says it is PG&E's understanding that their project can not operate indefinitely under annual licenses, but must cease operation (which is the no-action alternative).	PG&E will have the opportunity to comment on road specification in any future required plans. The project can not operate indefinitely under annual licenses. The No-Action Alternative is based on existing operating conditions today, at the time of staff's analysis and is used as our environmental
			baseline.
August 25, 2010	KC Hydro	Says the FEIS has an inadequate scientific basis for choosing the Proposed Action.	Section 2.6 of the FEIS discusses the issues with the Davis-Hydro Alternative.
		Says Davis Hydro has proposed research, fish spawning and rearing, and adaptive management in lieu of decommissioning facilities.	The LSA filed by PG&E in 2009, was filed after meeting with the parties, met all regulations and requirements, and was found ready for
		Says FERC should work w/ parties to reach compromise.	environmental analysis by notice issued May 12, 2009.
		Says AA1 is the environmentally superior alternative.	
		Recommends preparing a second Draft EIS.	Staff will not prepare a second Draft EIS.
		Says no analysis was done to determine if anadromous fish exist above Whitmore Falls.	The FEIS contains all of the analysis staff needs to provide an environmental recommendation on the pending
		Says DEIS makes no comparison to what AA1 would be with staff modifications.	LSA application.
		Believes Kilarc water system should be considered an important cultural and historic	See above comment to David Albrecht.

DATE FILED	NAME of COMMENTING ENTITY	COMMENTS	STAFF'S RESPONSE to COMMENTS
		resource.	
August 25, 2010	People of Whitmore and Shasta County	The proposal is detrimental to people and businesses of Whitmore and Shasta County. Supports community proposal.	The effects of the Proposed Action on local people and businesses are acknowledged and addressed in section 3.3.10.2 (Socioeconomics).
August 25, 2010	Tetrick Ranch and Evergreen Shasta Power LLC.	Says DEIS fails to adequately and accurately address impacts to fisheries of various alternatives. Says decommissioning will not result in significant benefits for anadromous fish. Says decommission destroys rather than enhances habitat for resident fish.	Impacts to fisheries have been examined under various alternatives to include the proposed action, action alternative 1, action alternative 2, and no-action alternative. Also see Sections 2.6 (Alternatives considered but eliminated) and 3.3.3 (Fishery Resources).
		Says DEIS relies on the resources agencies' unsupported position statements as to the fishery benefits. Says DEIS fails to adequately consider adverse impacts of	DEIS takes resource agencies' comments into consideration, among others, and Commission staff presents comments in the discussion on fishery resources, but does not solely rely on these comments for analysis.
		habitat loss on amphibians. The DEIS fails to give adequate weight to adverse socioeconomic impacts, and fails to adequately address impacts on recreation. Says DEIS conclusions regarding project economics is inadequate.	Effects to amphibians can be found under Wildlife Resources, Section 3.3.5. Adverse effects to project resources are acknowledged and addressed in Sections 3.3.7.2 (Recreation) and 3.3.10.2
		Says DEIS fails to adequately consider detrimental impacts on groundwater and must adequately address impacts on consumptive water rights users.	(Socioeconomics) Project economics and groundwater impacts are addressed in the FEIS. Adverse impacts were acknowledged to water users. Issues of water rights must be handled in the
		Says DEIS is incomplete because its treatment of alternatives to the proposed action is fundamentally flawed. DEIS fails to meet legal requirements of NEPA and FPA.	rights must be handled in the California state courts and is outside the Commission's jurisdiction.
		DEIS should recommend additional conditions if it retains its recommendation for	FEIS has been modified as needed. FEIS addresses impacts of habitat loss,

DATE FILED	NAME of COMMENTING ENTITY	COMMENTS	STAFF'S RESPONSE to COMMENTS
		surrender.	socioeconomics, recreation, project economics, and groundwater. Section 4 of FEIS provides additional recommendations that are critical for any surrender issued.
August 25, 2010	Davis Hydro, LLC.	Says significant use of waters above Whitmore Falls by rainbow trout for anadromous fish is nearly impossible. Loss of the Kilarc project will increase water temperature and destroy steelhead habitat.	Impacts to Water Quality and Fisheries have been addressed in Sections 3.3.2 and 3.3.3 of the FEIS.
		Decommissioning will reduce regions ability to fight wildfires. Proposed Action will result in loss of valuable fishing and recreation.	Adverse effects to project resources are acknowledged and addressed in section 3.3.7.2 (Recreation) and in 3.3.8 Land Use Section.
		Proposal will increase acid rain and result in a take of many fish and amphibians.	All reasonable impacts to water quality and fisheries are addressed in sections 3.3.2 and 3.3.3 of the FEIS.
		Removal of Kilarc facility and construction of replacement facility will affect economy.	Adverse effects to socioeconomic resources are acknowledged and addressed in section 3.3.10.2 (Socioeconomics). Whether or
		DEIS fails to adequately consider Davis Hydro alternative.	not the facilities would be replaced, and the associated effects on the economy, are outside the scope of this proceeding. The Davis-Hydro Alternative was considered in Section 2.6.
August 24, 2010	Lyle Todd and Kimberly Wroe	Protests shutting down this project because their spring and well are dependent on flows.	See revised Section 3.3.2 in FEIS on groundwater. Upon staff recommendations, well owners will be notified before
		Returning full flow to Old Cow Creek could cause major erosion impacts to private property, erode away their house, and is not adequately addressed or mitigated for in the DEIS.	decommissioning. See Geology and Soils Section 3.3.1
		Says public are being ignored in	The public has been allowed to

DATE FILED	NAME of COMMENTING ENTITY	COMMENTS	STAFF'S RESPONSE to COMMENTS
		this process. Fails to consider alternative to take over the project and continue to operate. Fails to consider leaving facilities in place and not generating. Underestimates impacts of the loss of irrigation water.	voice their concerns to Commission staff in public meetings before the application was filed, at public scoping meetings and site visits, and at two public meetings on the DEIS. The EIS was revised to consider the leave-facilities-in-place alternative. Also see Table 28. Adverse effects from loss of irrigation are considered under Socioeconomic resources and are acknowledged in Section 3.3.10.2.
August 24, 2010	National Marine Fisheries Service	Concurs w/FERC conclusions & recommendations. Other alternatives would have to include fish passage and higher	Comment noted. No response needed.
August 24, 2010	Betsy Bivin	bypass flows. Does not address the increased flooding impacts to homes. Increased potential for flooding can affect coliform bacteria (and possibly E. coli) which is not addressed. Does not address impact on domestic water wells and impacts to groundwater. Says salmonids aren't seen above Whitmore Falls. Has observed bald eagles and osprey around Kilarc reservoir. Says the area is also a migration area for local deer and a small herd of elk. Other animals include badgers, ringtail cat, and one lynx.	These comments have been addressed under the appropriate Sections of the EIS, especially in Water Resources – Section 3.3.2; Fisheries – Section 3.3.3; and Wildlife – Section 3.3.5.
		Loss of a recreational and fishing area accessible to the disabled.	Adverse effects to recreation access, including access for the disabled, is acknowledged and addressed in Section 3.3.7.2 (Recreation).
August 22, 2010	John R. Higley	States that the Kilarc reservoir is an inexpensive and valuable	Adverse effects to recreation access, including access for the

DATE FILED	NAME of COMMENTING ENTITY	COMMENTS	STAFF'S RESPONSE to COMMENTS
		recreational and fishing area that is easily accessible to the disabled.	disabled, is acknowledged and addressed in Section 3.3.7.2 (Recreation).
August 20, 2010	California Department of Fish and Game	Concurs w/FERC's conclusions in the DEIS. Reiterates its position that Whitmore Falls is not a barrier to anadromous fish. Says steelhead can get above Whitmore Falls during high flow events in winter and spring during most years.	Comment noted. No response needed.
August 17, 2010	Heidi Silva	Commission has violated the community's right under the Environmental Justice Mandate.	Executive Order 12898 requires that specified federal agencies make achieving environmental justice part of their missions by identifying and addressing, as appropriate, disproportionately high and adverse human or environmental health effects of their programs, policies, and activities on minorities and low income populations. However, Executive Order 12898 applies to the agencies specified in section 1-102 of that Order and the Commission is not identified as one of the specified agencies. Consequently, the provisions of Executive Order 12898 are not binding on the Commission. However, Commission staff did analyze impacts on the community in the recreation (section 3.3.7), land use (section 3.3.8) and socioeconomic (section 5.3.10) sections of the FEIS.
August 17, 2010	Charles and Debbie Nicora	States Commission will destroy a working green hydroelectric plant; viable outdoor recreational space; put a community in fire danger; affect elderly homeowners with water wells; and affect the local economy and local fisherman.	All of these issues have been reviewed in the FEIS.
August 17, 2010	Save Kilarc Committee	States there is no easily accessible recreational facilities for disabled. Kilarc reservoir is valuable for	Adverse effects to recreation access, including access for the disabled, is acknowledged, understood and addressed in Section 3.3.7.2 (Recreation).

DATE FILED	NAME of COMMENTING ENTITY	COMMENTS	STAFF's RESPONSE to COMMENTS
		fire suppression. Residents will be severely impacted by loss of water supply and business w/ loss of the recreation and fishing.	Fire suppression is also evaluated under the Land Use Section of the EIS. Adverse effects to project resources are acknowledged and addressed in Sections 3.3.7.2 (Recreation), 3.3.8 (Land Use) and 3.3.10.2 (Socioeconomics).
August 16, 2010	Margaret Trevelyan	Concerned w/loss of groundwater and community impacts. Filed a paper entitled "Locals Learn about Groundwater in Fractured Rock Systems" by Kelly Miller, Bear Creek Watershed Coordinator.	The FEIS was modified to include more information on impacts to groundwater – see Section 3.3.2.
August 11, 2010	California Department of Forestry and Fire Protection – Shasta-Trinity Unit	Filed some history on small and large fires in the area, and states that Kilarc reservoir is important for firefighting.	The FEIS documents that an adverse impact would occur due to the loss of the Kilarc Reservoir. See Section 3.3.8.2.
August 10, 2010	KC Hydro	Says FERC should release a second Draft EIS. FERC should disclose the alternatives to be analyzed in the second Draft EIS before the draft is released. All staff recommendations should be based on the environmental analysis only.	Staff is addressing comments on the DEIS in this FEIS; therefore, a second draft is not needed.
August 5, 2010	Pacific Gas and Electric Company	Withdraws and resubmits WQC request.	Filing received.
July 26, 2010	James E. Hawley	Protest the removal of the Kilarc reservoir as valuable for recreation and fishing for families.	Adverse effects to recreation access is acknowledged and addressed in Section 3.3.7.2.
July 26, 2010	Davis Hydro, LLC.	Says a complete set of alternatives has not been agreed to; the scoping of the study parameters has not been agreed to; all data presented do not support anadromous fish or demolition; and the studies to refute presented data have not started.	Alternatives are developed and determined by Commission staff. Best available data is presented in the FEIS. Additional studies were not deemed necessary in order to act on the pending surrender of license application.
July 26, 2010	Jeanie Theobald	Loss of valuable inexpensive local recreational and fishing facility. Loss of important fire suppressant resource in area prone to wildfires.	Adverse effects to recreation access is acknowledged and addressed in Section 3.3.7.2 (Recreation) and fire suppression is addressed in Section 3.3.8 (Land Use).

DATE FILED	NAME of COMMENTING ENTITY	COMMENTS	STAFF'S RESPONSE to COMMENTS
July 22, 2010	Margaret Wagner	Makes appeal to let Kilarc remain in operation to produce green energy and save PG&E customers the millions of dollars for the cost of facility removal.	The No-Action Alternative in the FEIS analyzes continued project operation.
July 22, 2010	John Higley	Says Kilarc reservoir is worth keeping for the benefit of the general public. Says Whitmore Falls is a barrier to anadromous fish. Kilarc reservoir is valuable recreation and fishing resource accessible to disabled. Going elsewhere will result in overcrowding at other similar locations and result in a less desirable experience for all. Disagrees with dismantling the project which rate payers will have to pay for and says will lose their best place for outdoor	Effects on losing the reservoir were addressed under every resource area in the FEIS. Discussion on Whitmore Falls can be found in the Fisheries Section of the FEIS, Section 3.3.3. Adverse effects to recreation access, including access for the disabled, is acknowledged and addressed in Section 3.3.7.2 (Recreation).
July 22, 2010	Residents of Whitmore and Shasta County	family-related activity. Petition protest to decommissioning of the project.	Petition noted.
July 13, 2010	National Marine Fisheries Service	Will not attend July 14, 2010 meeting, but will submit written comments.	Comment noted. No response needed.
July 9, 2010	California Department of Fish and Game	Will not be attend July 14, 2010 meeting, but will submit written comments.	Comment noted. No response needed.
July 12, 2010	Congressman Wally Herger	Requests on behalf of the Shasta County Board of Commissioners that public meeting be delayed to allow more time to review DEIS.	A second public meeting was held at your request.
July 7, 2010	Maggie Trevelyan	Dismayed that FERC refuses to consider the community proposals to take over the running of the two facilities.	The community proposal is addressed in Section 2.6 of the FEIS and in Tables 26 and 28.
July 6, 2010	Shasta County Board of Supervisors	Request the public meeting be delayed until August due to employee vacation schedules.	A second public meeting was held at your request.
July 6, 2010	Robert Baiocchi of California Fisheries and Water Unlimited	Recommends FEIS include Sportfishing Management Plan at the Kilarc reservoir for able and disabled California licensed anglers without the reservoir being removed.	Adverse effects to recreation access, including access for the disabled, is acknowledged and addressed in Section 3.3.7.2 (Recreation). Further, Action Alternative 1 contemplates retaining the Kilarc forebay for

DATE FILED	NAME of COMMENTING ENTITY	COMMENTS	STAFF'S RESPONSE to COMMENTS
			recreation.
June 23, 2010	Davis Hydro, LLC.	States removal of the project facilities will increase water temperature and destroy fish habitat.	See Water Quality Section 3.3.2 of FEIS for discussion of water temperature.