

THE LAND CONSERVANCY OF SAN LUIS OBISPO COUNTY

WWW.LCSLO.ORG




CONSERVE. CARE. CONNECT.

Land protection and planning.

Restoration and stewardship.

Outreach, education, and community involvement.



2013-2018 STRATEGIC PLAN

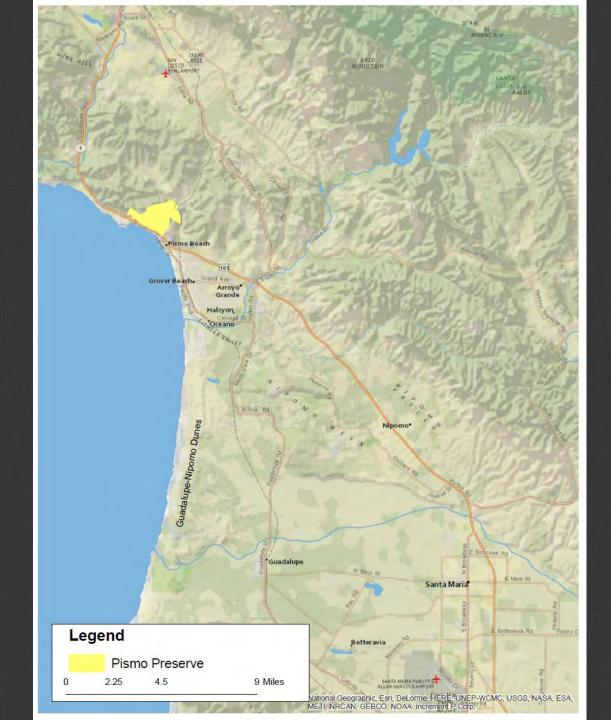
Set Aside 15,000 acres in the next five years Safeguard our land holdings & implement three major restoration projects Create two new public parks & increase nature education opportunities

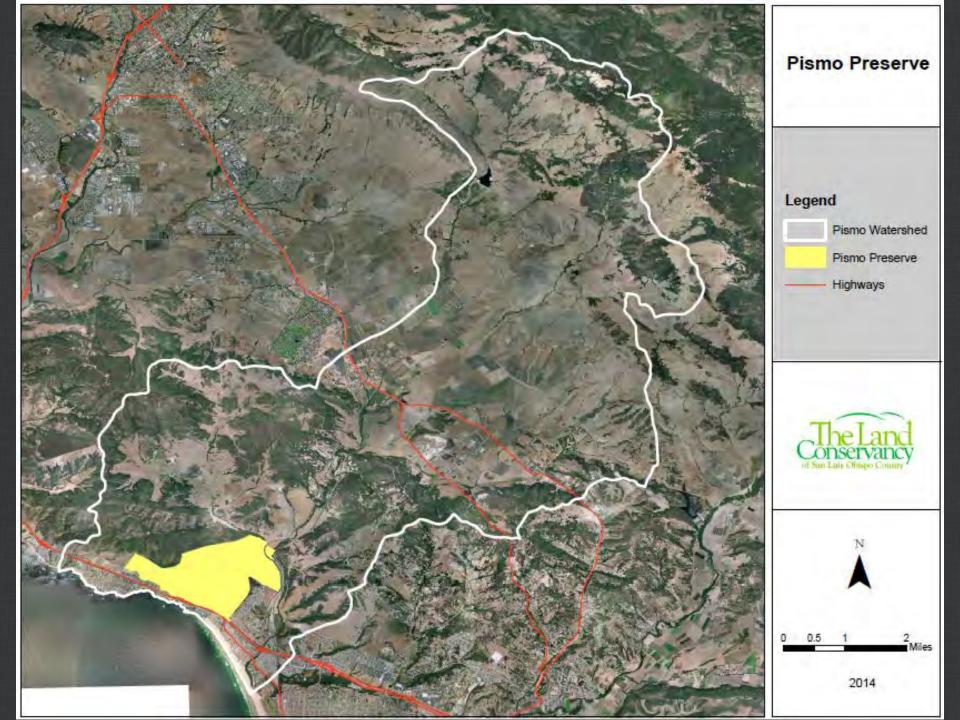
THE PISMO PRESERVE

PISMO PRESERVE DETAILS

- \$12,000,000 TOTAL
- 890 acres
- Purchase in fee by The Land Conservancy
- Must Raise Funds by August 25, 2014









MANAGEMENT

- Public Park: Dawn to Dusk
 Passive Recreation.
- Open to hikers, horseback riders, and mountain bikers.
- Preserve Manager and Ranger
- Parking and infrastructure.
- Wildfire risk management and emergency evacuation routes.



MANAGEMENT



- Stewardship Plan
- Sustainable Trail Design
- LID Practices

- Managed Grazing
- Grassland Restoration
- Riparian Restoration



WHY CONSERVE THIS LAND?

- Essential to the people, wildlife, and communities for long-term health and prosperity.
- We have the opportunity now to safeguard our County's unique character, air and water quality, and open space access, forever.
- This landscape allows us to see and experience nature close to home.




Protects the natural and scenic beauty of a one-of-a-kind landscape for relaxation and rejuvenation.



Provides outdoor recreation opportunities to promote physical activities and healthier lifestyles.




Creates opportunities for kids to get outside, play, and learn about the natural world.



Attracts visitors from all around the world which increases tourism and brings money into our communities.



Saves limited natural resources that provide healthy air and clean water.



Preserves habitat for wildlife and plants.



Protects Pismo Creek, a critical resource in our region.



Protects the quality of water that flows onto local beaches.



Safeguards existing wells that could support 60 homes.



Reduces the need for public services, saving money in the long run.



Provides opportunities for environmental education, scientific research, servicelearning projects, and demonstration of LID and BMPs.



Permanent conservation and responsible stewardship of existing healthy landscapes is the most effective tool to protect our watersheds.

SETTLEMENT CRITERIA

Nexus
 Waste Type
 Beneficial Uses
 Institutional Stability

HEALTHY WATERSHEDS: 2025 Measurable Goals

- 1. Healthy Aquatic Habitat
- 2. Proper Land Management
- 3. Clean Groundwater



PISMO PRESERVE FUNDING STRATEGY

\$12 million – Total Needed

\$8 million goal: State Agencies

\$4 million – California State Coastal Conservancy COMPLETED
\$4 million – Wildlife Conservation Board PLEDGED/PENDING
\$4 million goal: Regional Government & Community Donations
\$2,045,000 – SLO County, Cities of Pismo, AG, Grover COMPLETED
\$1,005,000 – Community and business donations COMPLETED


\$950,000 – Current Funding Gap



Funding Request

\$800,000 from Guadalupe Oil Spill Settlement Funds

- Leverages RWQCB funding \$14-to-\$1
- Successful project track record between LCSLO and RWQCB
- Precedent for allocating Guadalupe Settlement Funds and other RWQCB funds to conserve lands with public access
 - Wild Cherry Canyon, Paradise Beach, Johnson Ranch
- \$950,000 is currently unallocated
- August deadline for once-in-a-lifetime opportunity



Central Coast RWQCB can act as a visionary leader by fully funding this high-impact project.



Local people and wildlife will forever be impacted by the action you take today.



Be part of something great. Help create the **Pismo Preserve**.