Historical Ecology of Wetlands in Vicinity of Elkhorn Slough

Andrea Woolfolk

Elkhorn Slough National Estuarine Research Reserve



med annuly ton Beren Ein Hall . al Hillim Goats of the Sity and bern wing. State of baliforma farlies of the Gauge to Oursens of bathwitte County State of vessel the fact of the second - that the earth failes of the first far annihil money of the United States to low fait the except where of in Greek in the except where of in Greek in the except where our is and out the except where our is - and confirmed, and by the safe







Objectives

Share a work-in-progress – map of historical wetlands of north Monterey County
Share historical data used to create map
Provide web access to historical maps

Historical Ecology. What is it?

Historical ecology. What is it good for?

 Using reliable, firsthand accounts can help us understand past and current conditions

Provides insight into forgotten habitat types

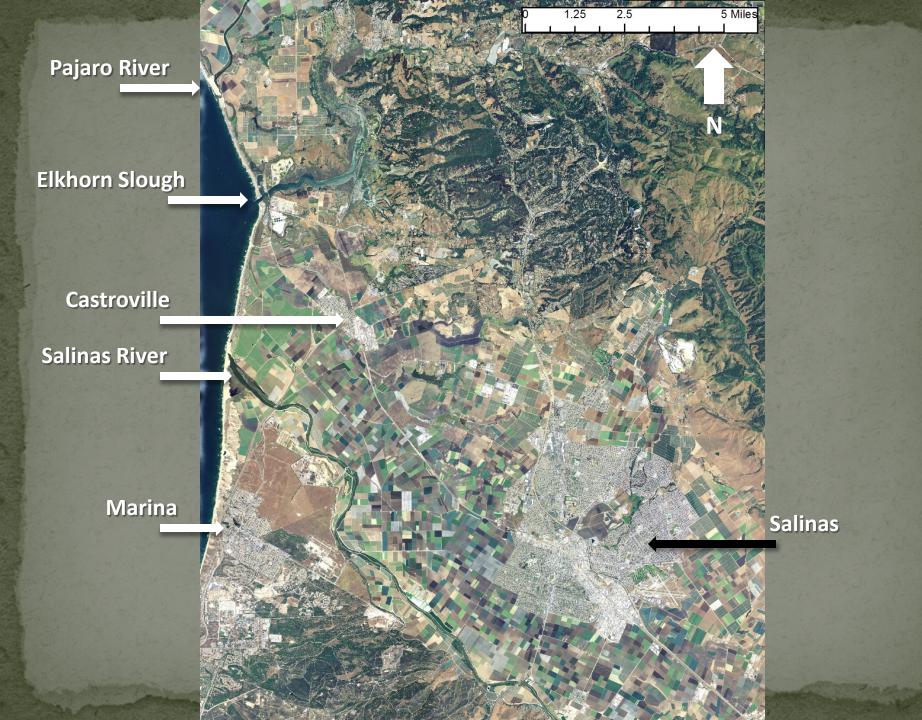
Identifies landscape-level linkages and functions

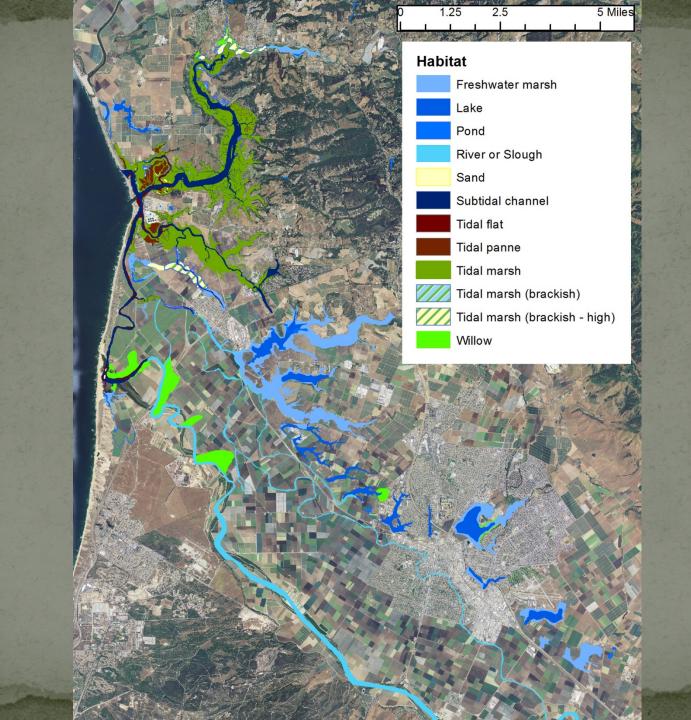
 Can help us understand the potential to protect and/or restore land and water we manage

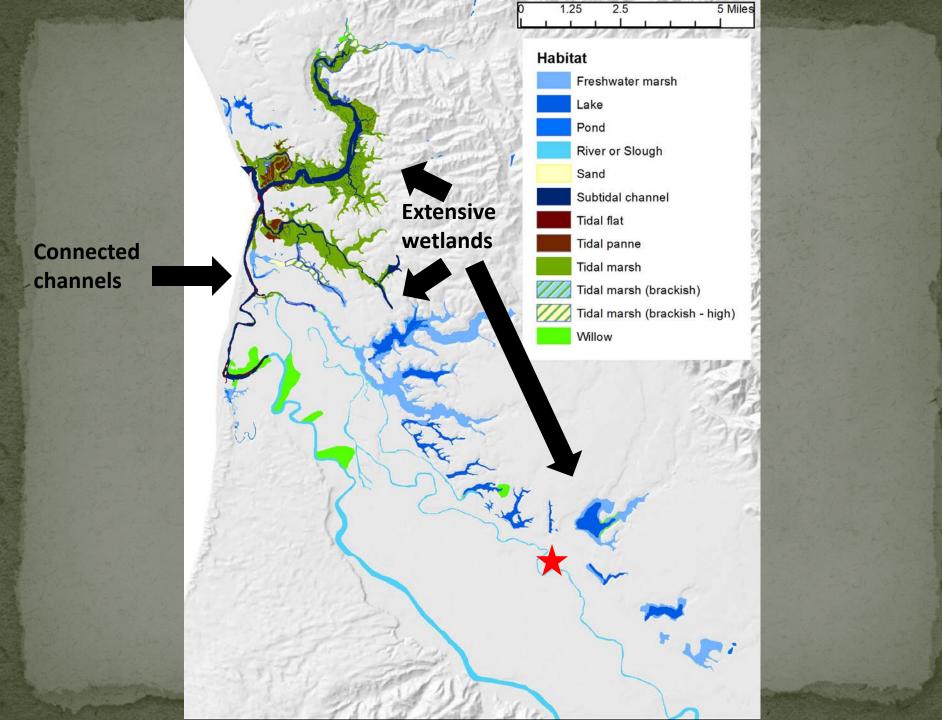
NOT a template from which to re-create the past

Historical wetlands, North Monterey County

A draft map



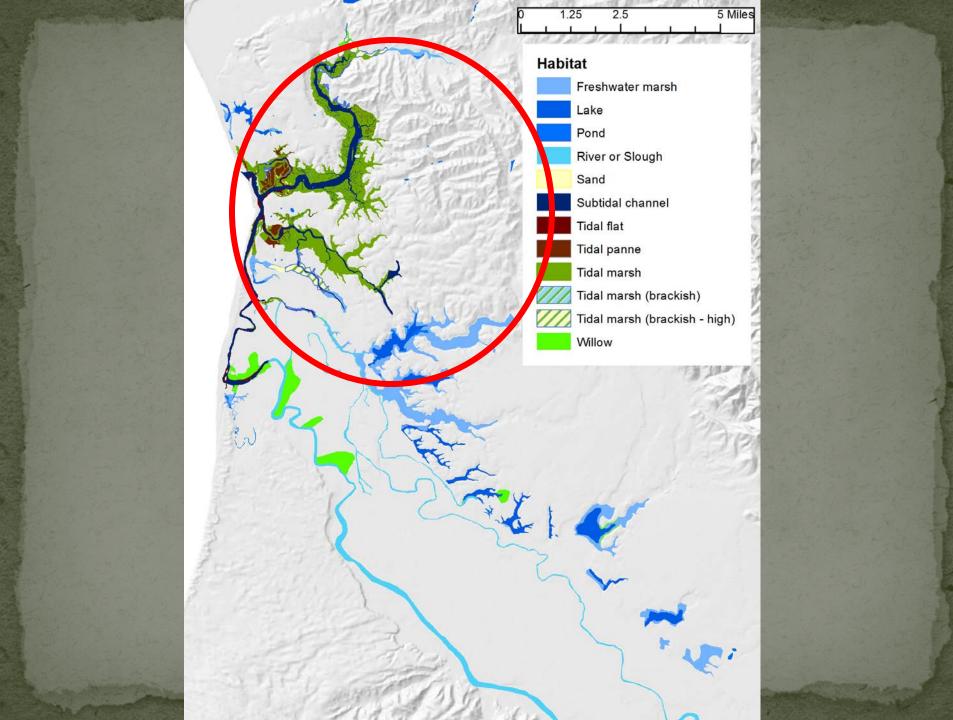


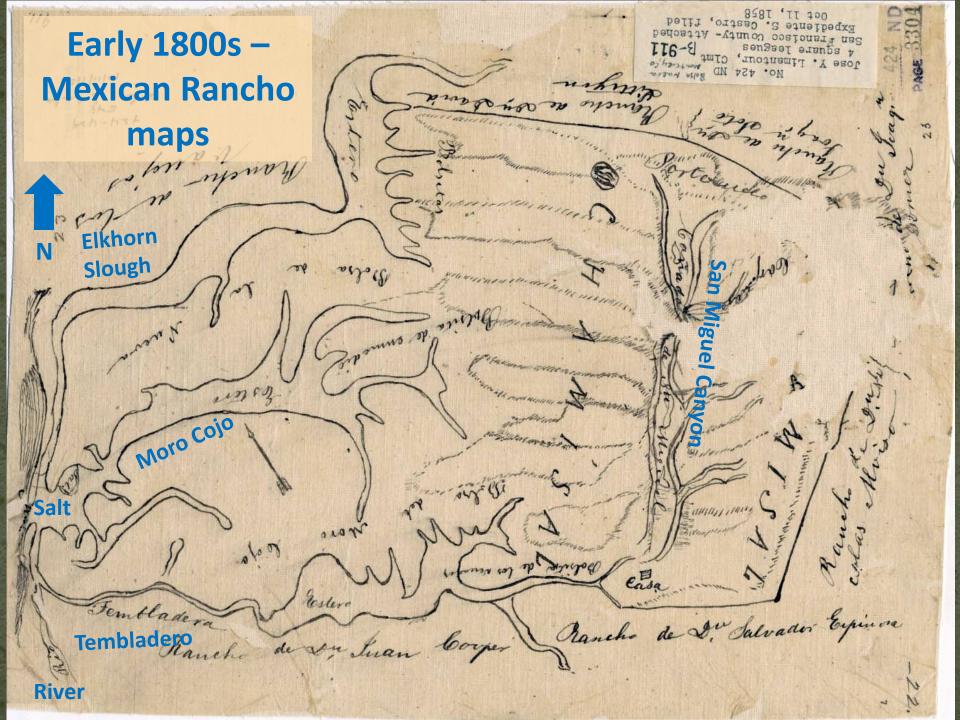


Primary data

A sampler of some of the sources for the map

Interconnected channels





Mid 1800s – American Surveys

Elkhorn Slough



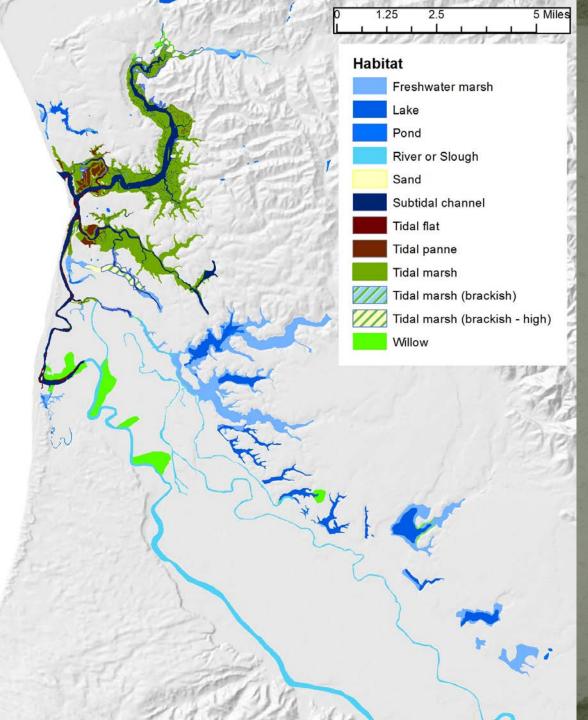


A A6 0 + 0 İNİTİATORY SURVEY. 1 Del Potre Bolsa y Моко Сојо. N LA SAGRADA FAM Confirmed by the Board of Land Commils John BR Coope Containing 6.5.2 (95 . Surveyed by Nicholas / Dep: Sur June 18 m Mo





A Boat Trip: Tembladero, Moro Cojo, and Castroville Sloughs 1870



The Castroville Argus, January 15, 1870

"The Tembladera has its rise in, and is chiefly fed by two large and deep lakes, one lying about two miles east of Castroville, and the other about the same distance southeast. About a month ago. . .we in company with Mr. Juan B. Castro, Mr. Antonio Pomber and Mr. Anderson, made the voyage down one channel and up the other. About 1 o'clock pm we got into a skiff on the Tembladera, near Hick's Mill, and proceeded leisurely down the stream, three miles to the Salinas. . ."

Salinas River, 250-350' wide, low tide, sand bars



Moro Cojo Slough, 250-350' wide, 6-9' deep, alive with waterfowl

> Castroville Slough, 75-100' wide, 8-9' deep

> > End 150' ft from town Marsh, tide range 3-4'

> > > 183

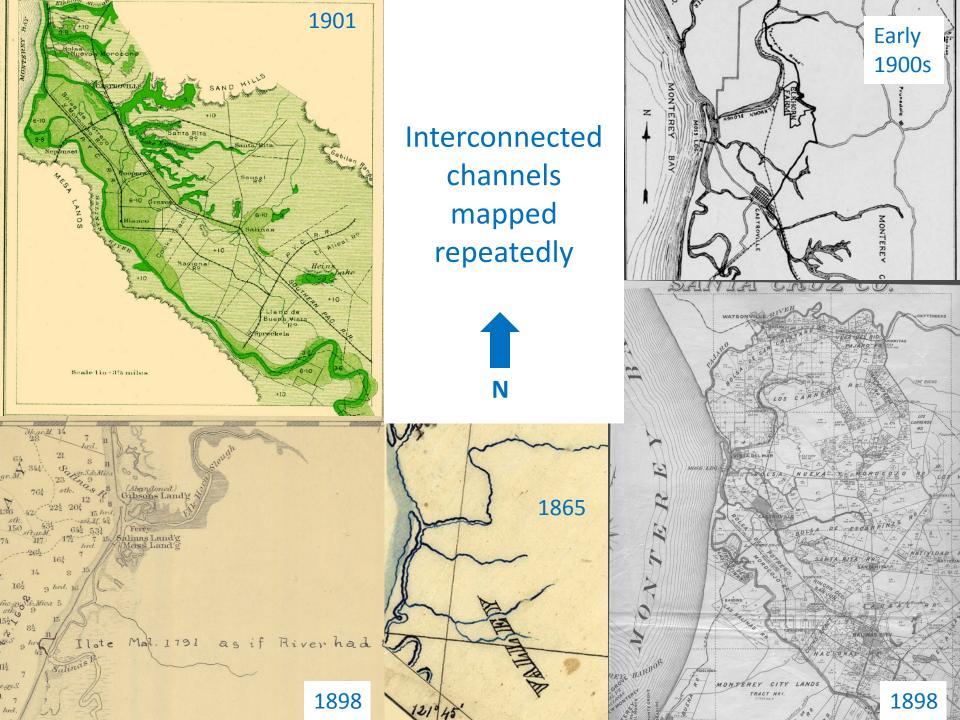
ogle earth

Tembladero Slough, 40-50' wide, 3-7' deep, clear of tules

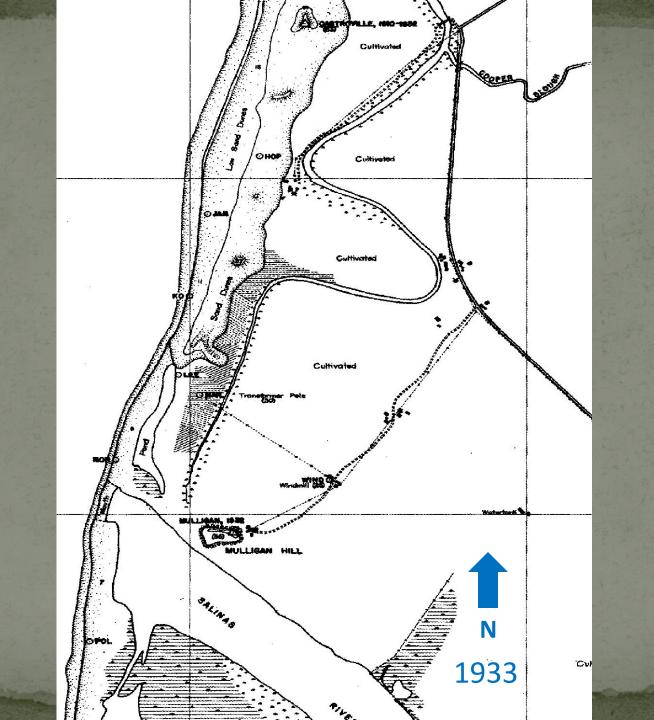
> Data CSUMB SFML, CA OPC © 2013 Google

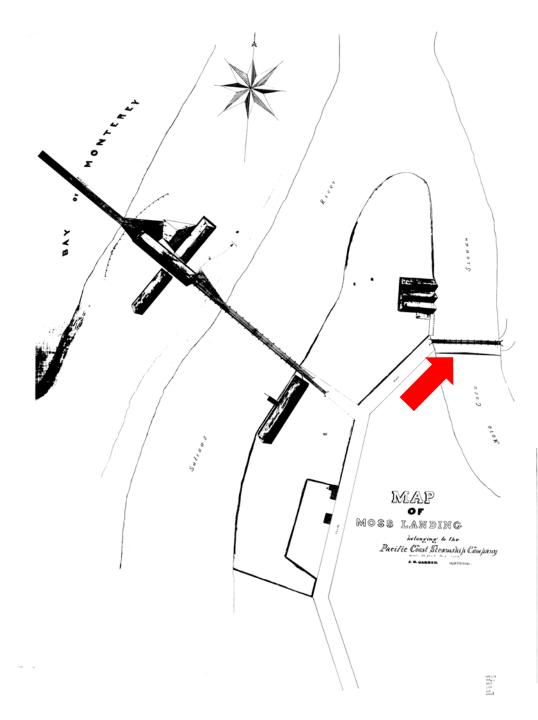
20' wide, 3-4' deep, tules on side

Castroville Channel today – 5-20 feet wide for most of its length



What changed? Water control structures

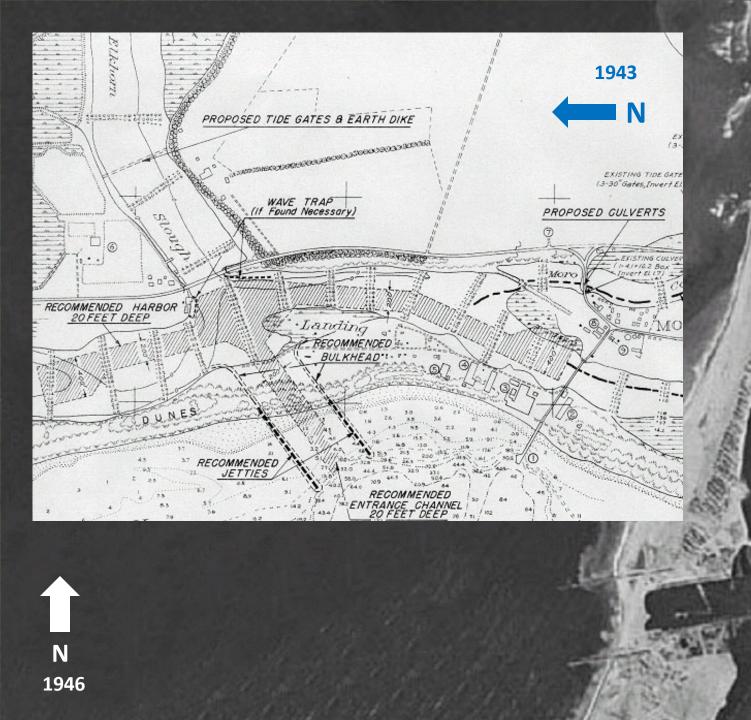




Bulkhead installed to prevent tides in Moro Cojo Slough (erroneously called "Elkhorn" below)

Santa Cruz Sentinel, May 11, 1886

-The bulkhead at Moss Landing is finished. The structure is eighty feet at the base, and fifty feet at the top, and about six hundred feet in length. The flood gates are arranged so that at low tide the fresh water will open the gates, letting the water into the ocean, but the tide water will close them, permitting no water to pass up Elk Horn slough.



Extensive wetlands – estuarine marshes and freshwater lakes, sloughs, wetlands

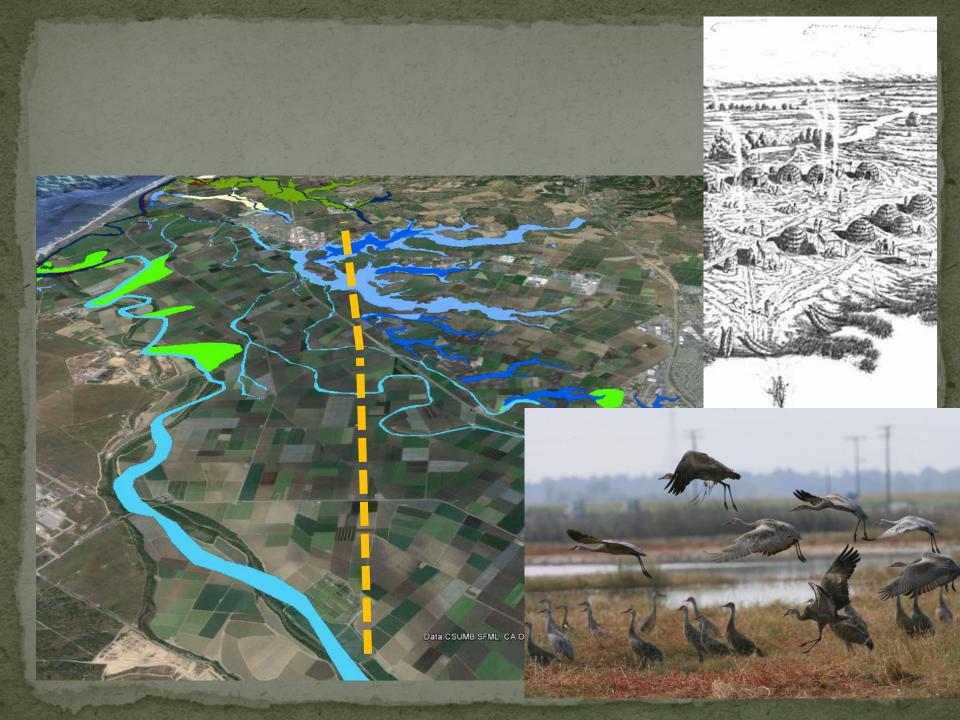
October 7, 1769. Portola Expedition heads north from Salinas River

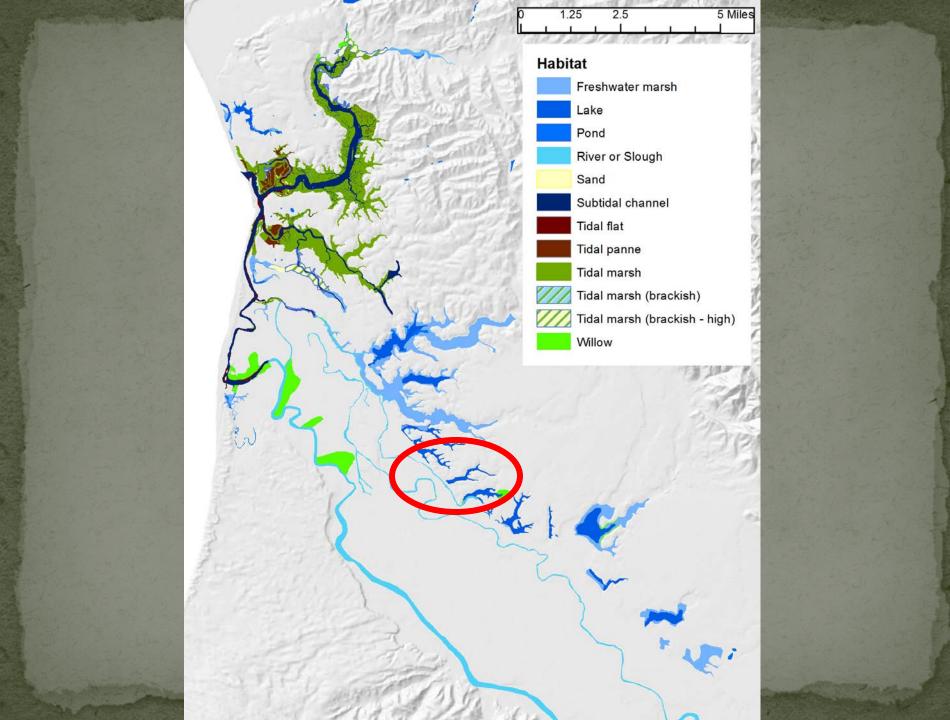
Castroville

Salinas City

Data CSUMB SFML, CA OPC







B-1280 Mourerey County Para los años de mil ELLO CUARTY "nolned feb sbanoonia" - 332-2 mil ochocientos Eusebio Børonda, Clmt No. 244 S.D. 13 14 14 15 15 30%4 13 as its o ralado 2000 Parce 66 Serrona Renam del Son fine de latetus deis mil queminter no cas sellioning and and and UNA yes largeter pane fors ochocientos cuarenta y uno. mit OUL childayon grande -B. a chuco punto de lacasa & ficusal de pasgates y ARTIB 2. Medad. CREAL CREAT Carning del purho in real Ν Basas legameta Mo. 1. Line ore di Francia 69

American accounts

Daily Evening Bulletin, San Francisco. Feb 25, 1880

ranches. The chief peculiarity in the location of Salinas City is that it is in the midst of natural lakes, some of thom of considerable depth, and fed by springs. Entering Salinas on the Santa Rita road the traveler passes between two of these lakes, one of great depth. Entering by way of the Castroville road, we pass several other lakes. On the south of the town, and some miles distant, there are several similar lakes. In fact, there is a chain of lakes of varying sizes, reaching from Salinas City to Castroville. Some of these lakes are deep and permanent. Others are shallow, and surrounded with wide belts of marsh and tule.

Now, the future of these lakes is a question of much importance. Can they be drained, so as to utilize the marvelously rich soil and ageold deposits of vegetable matter, now worso than idle? The natural outlet is the Tembladera Slough, a deep and wide channel, which could easily be made navigable for small vessels, and doubtiess the work of deepening the short chapnels between the lakes would not be anything enormous. But the fundamental question, so




Soil Survey of the Salinas Area, CA 1925


> During extremely high tide the soil is occasionally overflowed. Saline deposits are present. . Salt grasses, pickleweed and other water loving saltresistant grasses or sedges.

What changed? Wetland reclamation

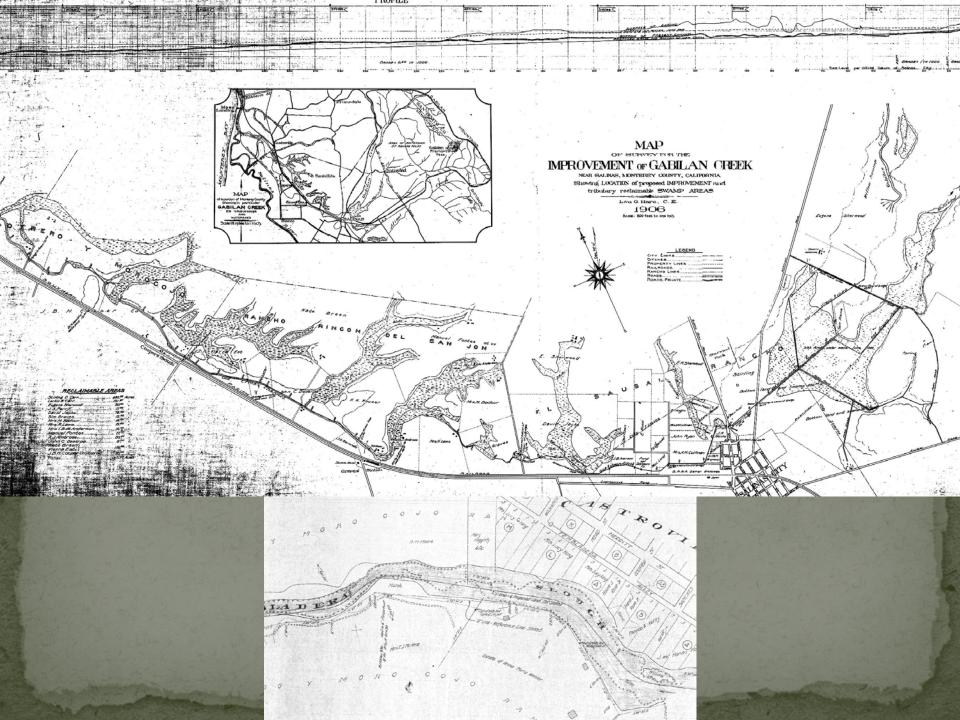
FIG. 2.-RECLAMATION OF TIDAL FLATS BY RIDGE CULTIVATION AND SHALLOW-SURFACE DRAINAGE .



"The land in proximity to the sea is often rendered unfit for cultivation by the effects of brackish tide water. In a few cases existing slough channels afford an outlet for drainage of limited areas of this land. Much of the land of the Monterey County farm and vicinity has been drained into such sloughs. "-1901 Soil Survey of the Lower Salinas Valley, California.



Twentieth Century maps – created for reclamation ditch



Maps and aerials you can use at home

• USGS maps from 1914 and 1917

Lou Hare's lake maps from early 1900s

Aerial photos from 1930s - 1980

• Files available at

elkhornslough.org/habitat-restoration/historical-ecology-tools.htm

h Restoration: Historical Ec... +

t-restoration/historical-ecology-tools.htm

ElkhornSlough.org

The official website of the Elkhorn Slough Foundation and Elkhorn Slough National Estuarine Research Reserve



Home > Habitat Restoration > Stewardship Methods > Restoration Science > Historical Ecology Tools

Elkhorn Slough Restoration: Historical Ecology Tools

| Habitat Restoration |
|-----------------------|
| Restoration Projects |
| Stewardship Methods |
| From the field |
| Elkhorn Slough Plants |
| Volunteer |
| |

Digging into the Past -Historical Ecology Tools You Can Use at Home

On January 25, 2014 we talked about the history of our local area and ways we can try to apply that knowledge to land we own and manage. Here are some resources you can use at home.

For more information about using these KMZ files below download this ReadMe file.

Historical Maps

- 1. United State Geological Survey topographical maps, early 1900s.
 - Just want to view or print these maps as pdf files? Visit http://nationalmap.gov /historical/.



🟫 🔻 C 🛛 🞖 🗝 Google

Historical USGS topographic map of Elkhorn Slough as viewed in Google Earth.

💰 🔜 🏊 🗞 🚺 🛞

- Click on "Historical Topographic Map Collection search" and search for the map you want.
- To see maps for the Elkhorn Slough area, search for "Capitola" and "San Juan Bautista."
- Want to view historical USGS topos for the Elkhorn Slough region in Google Earth? Elkhorn Slough staff have converted portions of the 1914 and 1917 images into kmz files. Download the files below, and then open in Google Earth.
 - 1914usgsWest.kmz (6.5 MB)
 - 1917usgsEast.kmz (13 MB)
- Interpreting the maps. Some of the historical USGS maps include legends, others do not.

h Restoration: Historical Ec... +

t-restoration/historical-ecology-tools.htm

ElkhornSlough.org

The official website of the Elkhorn Slough Foundation and Elkhorn Slough National Estuarine Research Reserve



Home > Habitat Restoration > Stewardship Methods > Restoration Science > Historical Ecology Tools

Elkhorn Slough Restoration: Historical Ecology Tools

| Habitat Restoration |
|-----------------------|
| Restoration Projects |
| Stewardship Methods |
| From the field |
| Elkhorn Slough Plants |
| Volunteer |
| |

Digging into the Past -Historical Ecology Tools You Can Use at Home

On January 25, 2014 we talked about the history of our local area and ways we can try to apply that knowledge to land we own and manage. Here are some resources you can use at home.

For more information about using these KMZ files below download this ReadMe file.

Historical Maps

WE

- 1. United State Geologic maps, early 1900s. Just want to vi pdf files? Visit /historical/.
 - Click on
 - To see r · Want to view h converted port
 - Google Earth. 1914us
 - 1917usgsEast.kmz (13 MB)

Open Link in New Tab

Bookmark This Link

Copy Link Location

Inspect Element (Q)

Save Link As...

Open Link in New Window

Open Link in New Private Window

Convert Link Target to Adobe PDF

Append Link Target to Existing PDF

Interpreting the maps. Some of the historical USGS maps include legends, others do not.



GS topographic map of Elkhorn Slough as viewed in Google Earth.

💰 🔜 🏊 💥 🕅 🛞

👚 🔻 C 🛛 🞖 🗝 Google

arch" and search for the map you want. for "Capitola" and "San Juan Bautista." gh region in Google Earth? Elkhorn Slough staff have mz files. Download the files below, and then open in

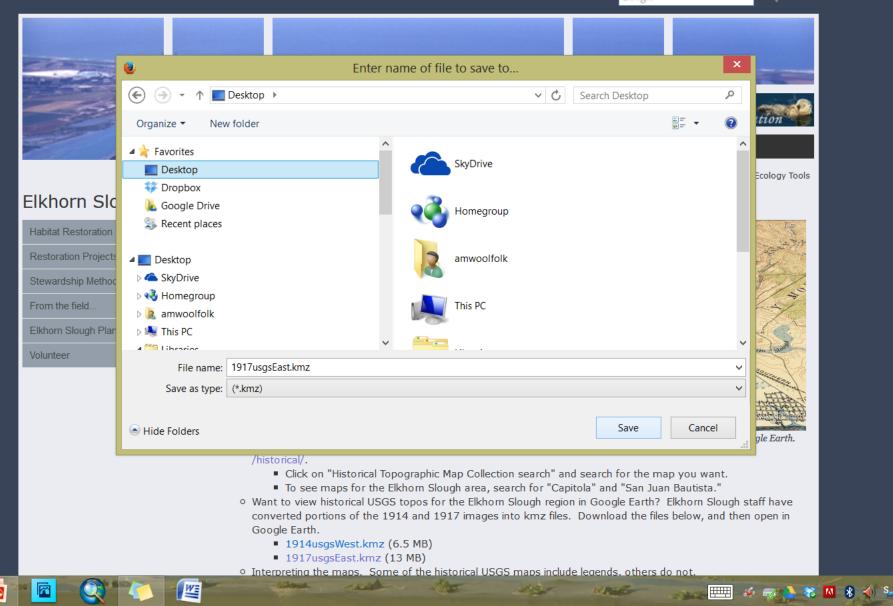
h Restoration: Historical Ec... +

t-restoration/historical-ecology-tools.htm

ElkhornSlough.org

The official website of the Elkhorn Slough Foundation and Elkhorn Slough National Estuarine Research Reserve

Google[™] Custom Search







Oct 2013 work pl... Recovery

Open 8 Bitcasa 8 Move to Dropbox Open with... Share with . . Send to Cut Сору Create shortcut Delete Rename


Properties




1917usgsEast kmz



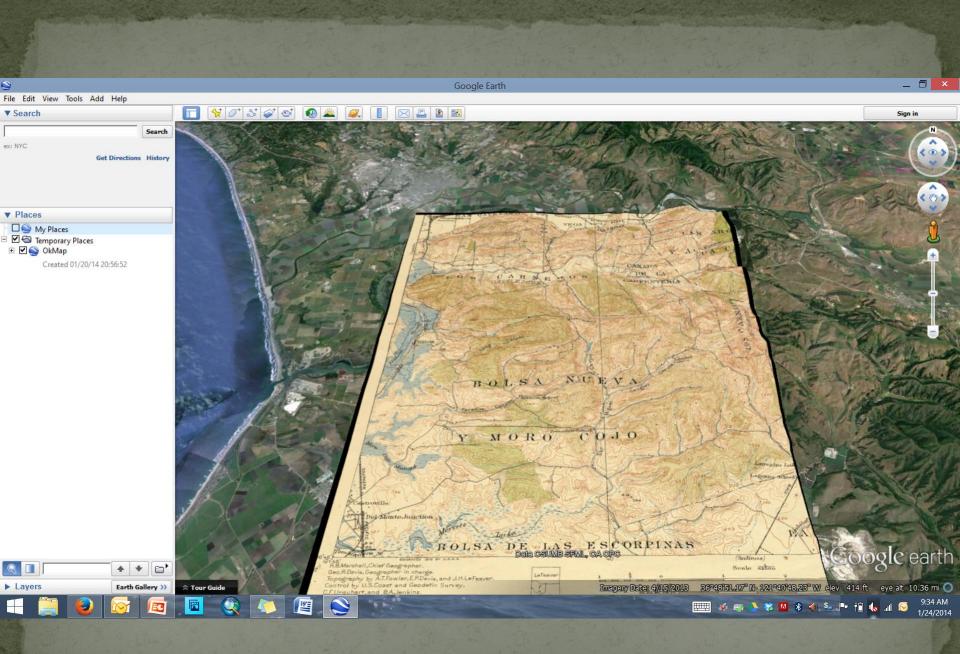
For Digging Control Panel in the Past...

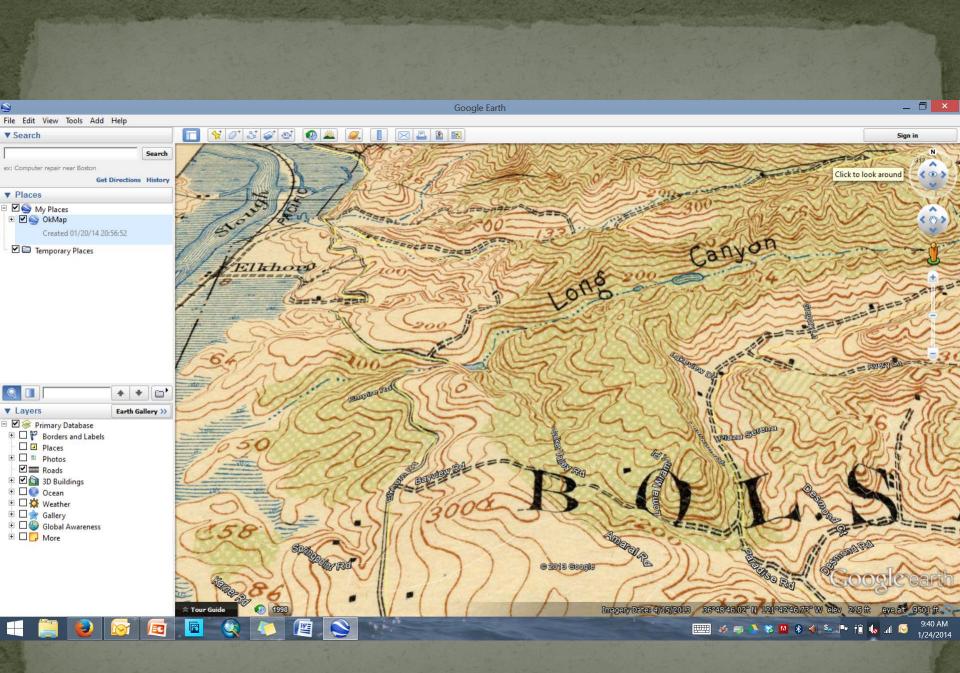


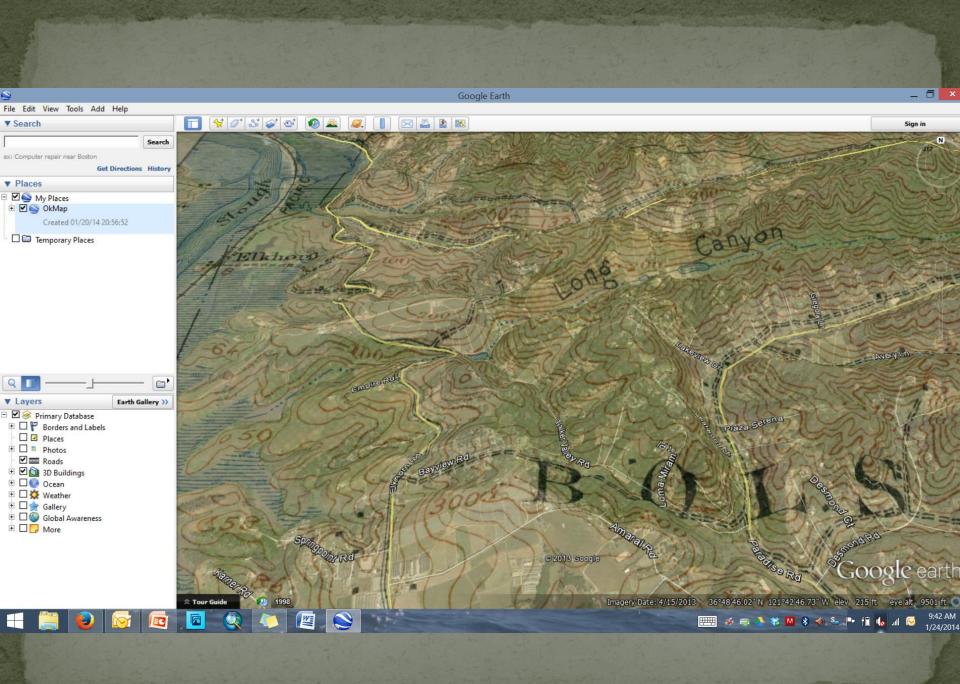


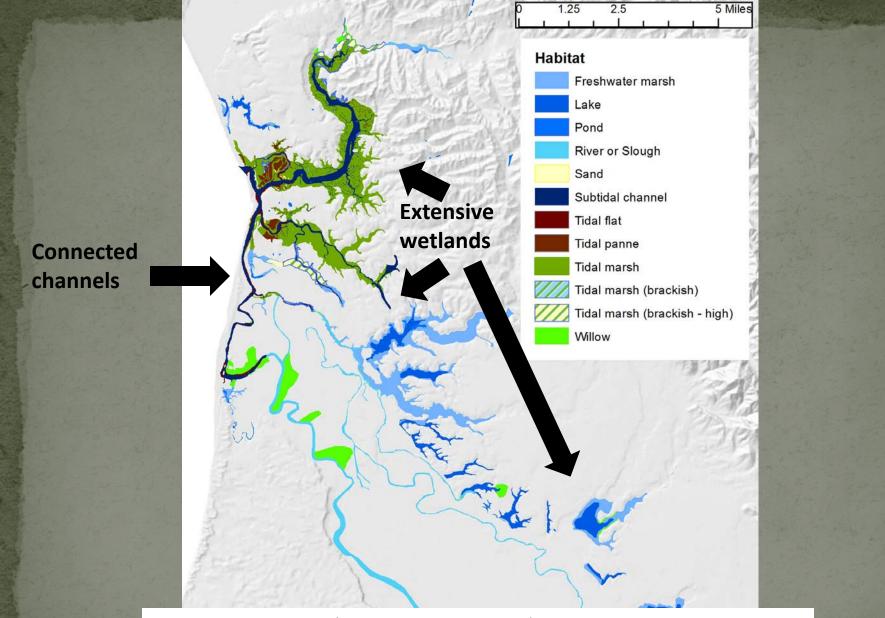












elkhornslough.org/habitat-restoration/historical-ecology-tools.htm

Andrea Woolfolk: amwoolfolk@gmail.com