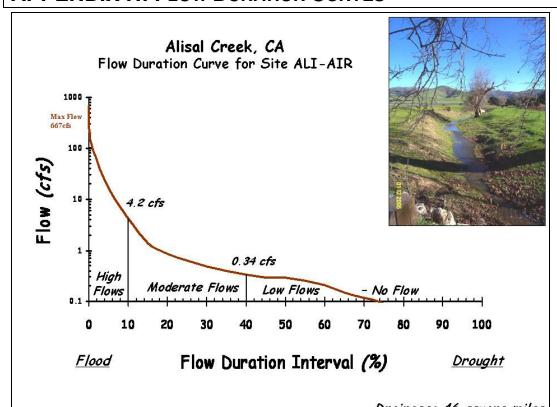
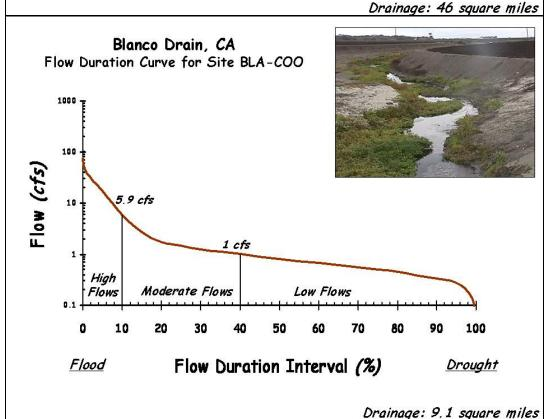
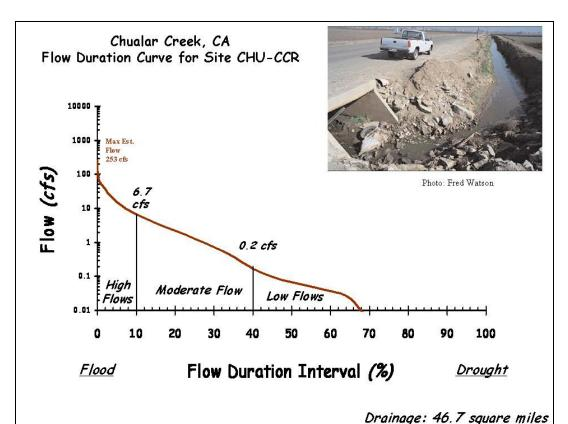
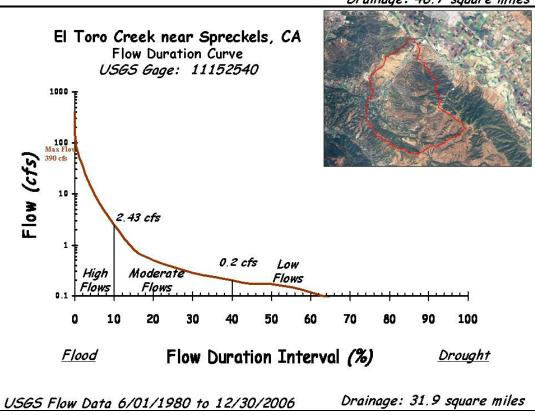
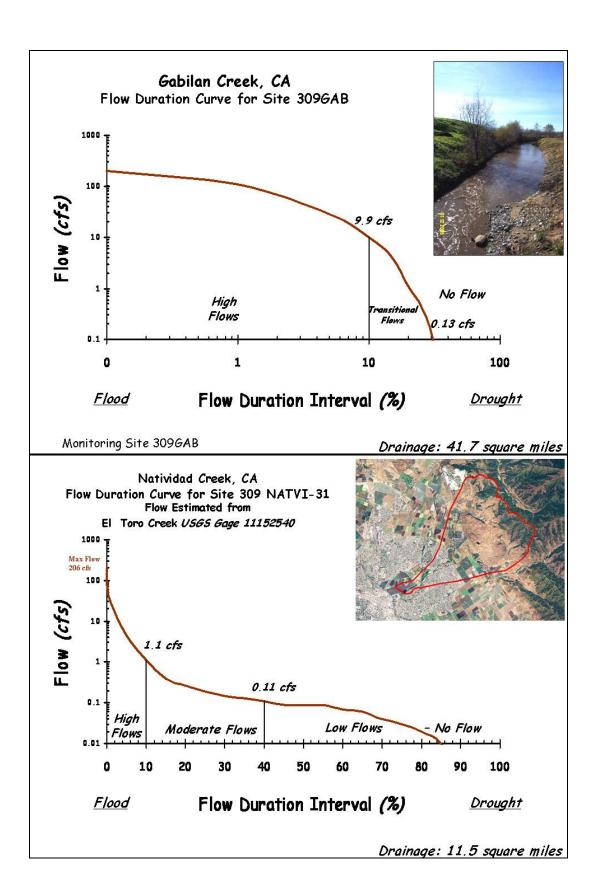
APPENDIX H: FLOW DURATION CURVES

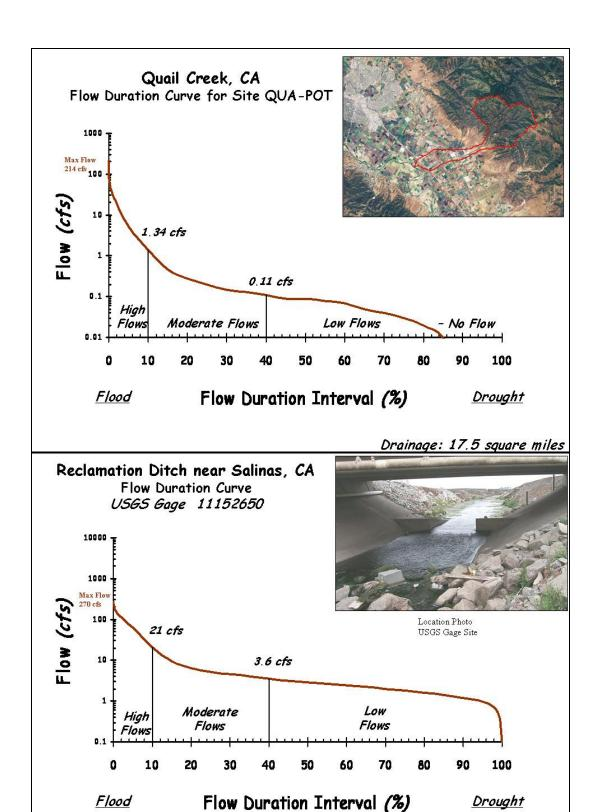






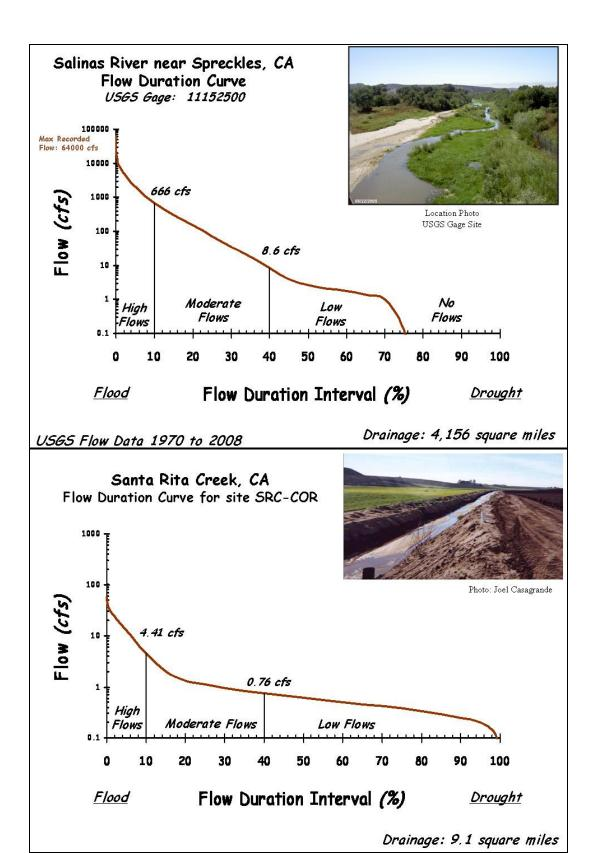


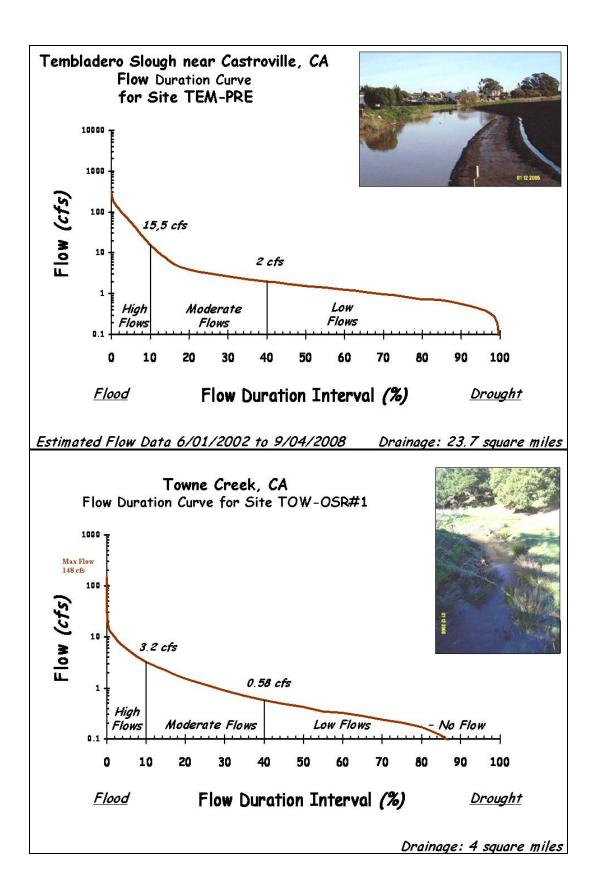




Drainage: 53.2 square miles

USGS Flow Data 6/01/2002 to 9/04/2008





Mean Monthly Water Budget Analysis for Coastal Confluence Waterbodies:

