



# Central Valley Regional Water Quality Control Board

28 August 2020

Mark D'Arcy Universal Health Services, Inc. 367 S. Gulph Road King of Prussia, PA 19406

#### CLEAN WATER ACT SECTION 401 TECHNICALLY CONDITIONED WATER QUALITY CERTIFICATION, UNIVERSAL HEALTH SERVICES, INC., UNIVERSAL HEALTH SERVICES MADERA PROJECT (WDID#5B20CR00110), MADERA COUNTY

This Order responds to the 14 May 2020 application submitted by Universal Health Services, Inc. (Applicant) for the Water Quality Certification of the Universal Health Services Madera Project (Project), permanently impacting 0.14 acre of waters of the United States.

This Order serves as certification of the Project permitted by United States Army Corps of Engineers' Nationwide Permit #39 under Section 401 of the Clean Water Act, and a Waste Discharge Requirement under the Porter-Cologne Water Quality Control Act and State Water Board Order 2003-0017-DWQ.

## WATER QUALITY CERTIFICATION STANDARD CONDITIONS:

- This Water Quality Certification (Certification) is not valid until coverage under Section 404 of the Clean Water Act is obtained. If the Project, including the area of impact (as described) is modified through this process, this Certification will not be valid until amended by the Central Valley Regional Water Quality Control Board (Central Valley Water Board).
- 2. This Order serves as an action that is subject to modification or revocation upon administrative or judicial review, including review and amendment pursuant to Section 13330 of the California Water Code and Section 3867 of the California Code of Regulations.
- 3. This Certification action is not intended and shall not be construed to apply to any discharge from any activity involving a hydroelectric facility requiring a Federal Energy Regulatory Commission (FERC) license or an amendment to a FERC license unless the pertinent Certification application was filed pursuant to Section

KARL E. LONGLEY SCD, P.E., CHAIR | PATRICK PULUPA, ESQ., EXECUTIVE OFFICER

3855(b) of the California Code of Regulations, and the application specifically identified that a FERC license or amendment to a FERC license for a hydroelectric facility was being sought.

- 4. The validity of any non-denial Certification action shall be conditioned upon total payment of the full fee required under Section 3860(c) of the California Code of Regulations.
- 5. This Certification is no longer valid if the Project (as described) is modified, or coverage under Section 404 of the Clean Water Act has expired.
- 6. All reports, notices, or other documents required by this Certification or requested by the Central Valley Water Board shall be signed by a person described below or by a duly authorized representative of that person.
  - a) For a corporation: by a responsible corporate officer such as: 1) a president, secretary, treasurer, or vice president of the corporation in charge of a principal business function; 2) any other person who performs similar policy or decision-making functions for the corporation; or 3) the manager of one or more manufacturing, production, or operating facilities if authority to sign documents has been assigned or delegated to the manager in accordance with corporate procedures.
  - b) For a partnership or sole proprietorship: by a general partner or the proprietor.
  - c) For a municipality, state, federal, or other public agency: by either a principal executive officer or ranking elected official.
- 7. Any person signing a document under Standard Condition number 6 shall make the following certification:

"I certify under penalty of law that this document and all attachments were prepared under my direction or supervision in accordance with a system designed to assure that qualified personnel properly gathered and evaluated the information submitted. Based on my inquiry of the person or persons who manage the system, or those persons directly responsible for gathering the information, the information submitted is, to the best of my knowledge and belief, true, accurate, and complete. I am aware there are significant penalties for submitting false information, including the possibility of fine and imprisonment for knowing violations."

## **TECHNICAL CERTIFICATION CONDITIONS:**

In addition to the above standard conditions, the Applicant shall satisfy the following:

1. The Applicant shall notify the Central Valley Water Board in writing seven (7) days in advance of the start of any work within waters of the United States and/or waters of the state.

- 2. Except for activities permitted by the United States Army Corps of Engineers under Section 404 of the Clean Water Act, soil, silt, or other organic materials shall not be placed where such materials could pass into surface water or surface water drainage courses.
- The Applicant shall maintain a copy of this Certification and supporting documentation (Project Information Sheet) at the Project site during construction for review by site personnel and agencies. All personnel (employees, contractors, and subcontractors) performing work on the proposed Project shall be adequately informed and trained regarding the conditions of this Certification.
- 4. The Applicant shall perform surface water sampling:
  - a) when performing any in-water work;
  - b) in the event that Project activities result in any materials reaching surface waters; or
  - c) when any activities result in the creation of a visible plume in surface waters.

The sampling requirements in Table 1 shall be conducted upstream out of the influence of the Project, and approximately 300 feet downstream of the work area. The sampling frequency may be modified for certain projects with written approval from Central Valley Water Board staff. Sampling is not required in wetlands, where the entire wetland is being permanently filled; provided there is no outflow connecting the wetland to surface waters.

Parameter	Unit	Type of Sample	Minimum Sampling Frequency	Required Analytical Test Method
Turbidity	NTU	Grab (see 1 below)	Every 4 hours during in-water work	(see 2, 3 below)
Visible construction related pollutants (see 4 below)	Observations	Visual Inspections	Continuous throughout the construction period	Not Applicable
pH (see 5 below)	Standard Units	Grab (see 1 below)	Every 4 hours during in-water work	(see 2, 3 below)

### Table 1: Sample Type and Frequency Requirements

Surface water sampling shall occur at mid-depth. A surface water monitoring report shall be submitted within two weeks of initiation of in-water construction, and every two weeks thereafter. In reporting the sampling data, the Applicant shall arrange the data in tabular form so that the sampling locations, date, constituents, and concentrations are readily discernible. The data shall be summarized in such a manner to illustrate clearly whether the Project complies with Certification requirements. The report shall include surface water sampling results, visual observations, and identification of the turbidity increase in the receiving water applicable to the natural turbidity conditions specified in the turbidity criteria below.

If no sampling is required, the Applicant shall submit a written statement stating, "No sampling was required" within two weeks of initiation of in-water construction, and every two weeks thereafter.

- 2. Pollutants shall be analyzed using the analytical methods described in 40 Code of Federal Regulations Part 136, where no methods are specified for a given pollutant, the method shall be approved by Central Valley Water Board staff.
- 3. A hand-held field meter may be used, provided the meter utilizes a USEPA-approved algorithm/method and is calibrated and maintained in accordance with the manufacturer's instructions. A calibration and maintenance log for each meter used for monitoring shall be maintained onsite.
- 4. Visible construction-related pollutants include oil, grease, foam, fuel, petroleum products, and construction-related, excavated, organic or earthen materials.
- 5. Sampling to be conducted if wet concrete comes into contact with surface water.

<sup>1.</sup> Grab samples shall not be collected at the same time each day to get a complete representation of variations in the receiving water.

- 5. The Central Valley Water Board adopted a Water Quality Control Plan for the Sacramento River and San Joaquin River Basins, Fifth Edition, revised May 2018 (Basin Plan) that designates beneficial uses, establishes water quality objectives, and contains implementation programs and policies to achieve those objectives for all waters addressed through the plan. Turbidity and pH limits are based on water quality objectives contained in the Basin Plan and are part of this Certification as follows:
  - a) Waters shall not contain oils, greases, waxes, or other materials in concentrations that cause nuisance, result in a visible film or coating on the surface of the water or on objects in the water, or otherwise adversely affect beneficial uses.
  - b) Activities shall not cause turbidity increases in surface water to exceed:
    - i) where natural turbidity is less than 1 Nephelometric Turbidity Units (NTUs), controllable factors shall not cause downstream turbidity to exceed 2 NTUs;
    - ii) where natural turbidity is between 1 and 5 NTUs, increases shall not exceed 1 NTU;
    - iii) where natural turbidity is between 5 and 50 NTUs, increases shall not exceed 20 percent;
    - iv) where natural turbidity is between 50 and 100 NTUs, increases shall not exceed 10 NTUs; and
    - v) where natural turbidity is greater than 100 NTUs, increases shall not exceed 10 percent.

In determining compliance with the above limits, appropriate averaging periods may be applied provided that beneficial uses will be fully protected. Averaging periods may only be used with prior permission of the Central Valley Water Board Executive Officer.

- c) Activities shall not cause pH to be depressed below 6.5 nor raised above 8.5 in surface water.
- 6. The Applicant shall notify the Central Valley Water Board immediately if the above criteria for turbidity, pH, or other water quality objectives are exceeded.
- 7. The Applicant shall perform surface water sampling in accordance with Technical Certification Condition No. 4, if any of the following conditions occur: 1) in-water work is conducted; 2) Project activities result in any materials reaching surface waters; or 3) Project activities result in the creation of a visible plume in surface waters.

- 8. Activities shall not cause visible oil, grease, or foam in the receiving water.
- 9. Refueling of equipment within the floodplain or within 300 feet of the waterway is prohibited. If critical equipment must be refueled within 300 feet of the waterway, spill prevention and countermeasures must be implemented to avoid spills. Refueling areas shall be provided with secondary containment including drip pans and/or placement of absorbent material. No hazardous materials, pesticides, fuels, lubricants, oils, hydraulic fluids, or other construction-related potentially hazardous substances should be stored within a floodplain or within 300 feet of a waterway. The Applicant must perform frequent inspections of construction equipment prior to utilizing it near surface waters to ensure leaks from the equipment are not occurring and are not a threat to water quality.
- 10. The Applicant shall develop and maintain onsite a project-specific Spill Prevention, Containment and Cleanup Plan outlining the practices to prevent, minimize, and/or clean up potential spills during construction of the Project. The Plan must detail the Project elements, construction equipment types and location, access and staging, and construction sequence.
- 11. Raw cement, concrete (or washing thereof), asphalt, drilling fluids, lubricants, paints, coating material, oil, petroleum products, or any other substances which could be hazardous to fish and wildlife resulting from or disturbed by project-related activities, shall be prevented from contaminating the soil and/or entering waters of the United States and/or waters of the state.
- 12. The discharge of petroleum products, any construction materials, hazardous materials, pesticides, fuels, lubricants, oils, hydraulic fluids, raw cement, concrete, asphalt, paint, coating material, drilling fluids, or other construction-related potentially hazardous substances to surface water and/or soil is prohibited. In the event of a prohibited discharge, the Applicant shall notify the Central Valley Water Board Contact within 24-hours of the discharge.
- 13. Discharge of uncured cement, concrete, grout, damaged concrete spoils; or water that has contacted uncured concrete or cement; or related washout to surface waters, ground waters, or land is prohibited. If concrete washout is necessary at a site, washout containment to prevent any discharge shall be used. Wastewater may only be disposed of by delivery to a sanitary wastewater collection system/facility (with authorization from the facility's owner or operator) or a properly licensed disposal or reuse facility.
- 14. Silt fencing, straw wattles, or other effective management practices must be used along the construction zone to minimize soil or sediment along the embankments from migrating into the waters of the United States and/or waters of the state through the entire duration of the Project.

- 15. The use of netting material (e.g., monofilament-based erosion blankets, plastic-net wrapped straw wattles) that could trap aquatic dependent wildlife is prohibited within the Project area.
- 16. All areas disturbed by Project activities shall be protected from washout and erosion.
- 17. All waste materials resulting from the Project shall be removed from the site and disposed of properly.
- 18. The Applicant shall apply for a name change or amendment to this Certification should any of the following occur: a) a change in the ownership of all or any portion of the Project; b) any change in the Project description; c) any change involving discharge amounts, temporary impacts, or permanent impacts; or d) amendments, modifications, revisions, extensions, or changes to the United States Army Corps of Engineers' Nationwide Permit #39.
- 19. If the Project will involve land disturbance activities of one or more acres, or where the Project disturbs less than one acre but is part of a larger common plan of development that in total disturbs one or more acres, the Applicant shall obtain coverage under the National Pollutant Discharge Elimination System (NPDES) General Permit for Storm Water Discharges Associated with Construction and Land Disturbance Activities Order No. 2009-0009-DWQ for discharges to surface waters comprised of storm water associated with construction activity.
- 20. The Conditions in this Certification are based on the information in the attached "Project Information Sheet" and the application package. If the actual project, as described in the attached Project Information Sheet and application package, is modified or changed, this Certification is no longer valid until amended by the Central Valley Water Board.
- 21. The Applicant shall implement each of the mitigation measures specified in the certified Environmental Impact Report for the Project, as they pertain to biology, hydrology and water quality impacts as required by Section 21081.6 of the Public Resource Code and Section 15097 of the California Code of Regulations.
- 22. In the event of any violation or threatened violation of the conditions of this Certification, the violation or threatened violation shall be subject to any remedies, penalties, process, or sanctions as provided for under state and federal law. The applicability of any state law authorizing remedies, penalties, process, or sanctions for the violation or threatened violation constitutes a limitation necessary to ensure compliance with this Certification.
  - a) If the Applicant or a duly authorized representative of the Project fails or refuses to furnish technical or monitoring reports, as required under this Certification, or falsifies any information provided in the monitoring reports, the applicant is subject to civil liability, for each day of violation, and/or criminal liability.

Universal Health Services, Inc. - 8 -Universal Health Services Madera Project

- b) In response to a suspected violation of any condition of this Certification, the Central Valley Water Board may require the Applicant to furnish, under penalty of perjury, any technical or monitoring reports the Central Valley Water Board deems appropriate, provided that the burden, including cost of the reports, shall be in reasonable relationship to the need for the reports and the benefits to be obtained from the reports.
- c) The Applicant shall allow the staff of the Central Valley Water Board, or an authorized representative(s), upon the presentation of credentials and other documents, as may be required by law, to enter the Project premises for inspection, including taking photographs and securing copies of project-related records, for the purpose of assuring compliance with this Certification and determining the ecological success of the Project.
- 23. To mitigate for the loss of 0.14 acre(s) of seasonal wetlands, the Applicant shall purchase a minimum of 0.14 seasonal wetland creation or restoration mitigation credits from a United States Army Corps of Engineers approved mitigation bank or as required by the United States Army Corps of Engineers for the impacted watershed prior to commencing construction. The Applicant shall provide evidence of compensatory mitigation to the Central Valley Water Board prior to commencing construction. At a minimum, compensatory mitigation must achieve a ratio of 1:1 for permanent impacts.

Compensatory mitigation must comply with the effective policy, which ensures no overall net loss of wetlands for impacts to waters of the state, at the time of Certification.

#### **NOTIFICATIONS AND REPORTS:**

- 24. The Applicant shall provide a Notice of Completion (NOC) no later than 30 days after the Project completion. The NOC shall demonstrate that the Project has been carried out in accordance with the Project description in the Certification and in any approved amendments. The NOC shall include a map of the Project location(s), including final boundaries of any on-site restoration area(s), if appropriate, and representative pre and post construction photographs. Each photograph shall include a descriptive title, date taken, photographic site, and photographic orientation.
- 25. The Applicant shall submit all notifications, submissions, materials, data, correspondence, and reports in a searchable Portable Document Format (PDF). Documents less than 50 MB must be emailed to: centralvalleyfresno@waterboards.ca.gov. In the subject line of the email, include the Central Valley Water Board Contact, Project name, and WDID number as shown in the subject line above. Documents that are 50 MB or larger must be transferred to a disk and mailed to the Central Valley Water Board Contact.

#### **CENTRAL VALLEY WATER BOARD CONTACT:**

Debra Mahnke Central Valley Regional Water Quality Control Board 1685 E Street Fresno, CA 93706 debra.mahnke@waterboards.ca.gov 559-445-6281

### CALIFORNIA ENVIRONMENTAL QUALITY ACT:

Madera County is the Lead Agency responsible for compliance with the California Environmental Quality Act for the Gunner Ranch West Project which includes the Universal Health Services Madera Project pursuant to Section 21000 et seq. of the Public Resources Code. Madera County certified the Environmental Impact Report and Statement of Overriding Considerations on 21 July 2014. Madera County filed a Notice of Determination with the State Clearinghouse on 21 July 2014 (SCH No. 2008051084).

The Central Valley Water Board has reviewed and evaluated the impacts to water quality identified in the Environmental Impact Report. The proposed mitigation measures discussed in the Environmental Impact Report were adopted to avoid and minimize project impacts to State waters and are required by this Certification.

### WATER QUALITY CERTIFICATION:

I hereby issue an Order certifying that any discharge from the Universal Health Services, Inc., Universal Health Services Madera Project (WDID#5B20CR00110) will comply with the applicable provisions of Section 301 ("Effluent Limitations"), Section 302 ("Water Quality Related Effluent Limitations"), Section 303 ("Water Quality Standards and Implementation Plans"), Section 306 ("National Standards of Performance"), and Section 307 ("Toxic and Pretreatment Effluent Standards") of the Clean Water Act. Through this Order, this discharge is also regulated under State Water Resources Control Board Water Quality Order No. 2003-0017 DWQ "Statewide General Waste Discharge Requirements For Dredged Or Fill Discharges That Have Received State Water Quality Certification (General WDRs)."

Except insofar as may be modified by any preceding conditions, all Certification actions are contingent on: a) the discharge being limited and all proposed mitigation being completed in compliance with the conditions of this Certification, Universal Health Services, Inc.'s application package, and the attached Project Information Sheet; and b) compliance with all applicable requirements of the *Water Quality Control Plan for the Sacramento River and San Joaquin River Basins*, Fifth Edition, revised May 2018.

Any person aggrieved by this action may petition the State Water Resources Control Board to review the action in accordance with California Water Code Section 13320 and California Code of Regulations, Title 23, Section 2050 and following. The State Water Resources Control Board must receive the petition by 5:00 p.m., 30 days after the date of this action, except that if the thirtieth day following the date of this action falls on a Saturday, Sunday, or state holiday, the petition must be received by the State Water Resources Control Board by 5:00 p.m. on the next business day. Copies of the law and regulations applicable to filing petitions may be found on the State Water Resources Control Board's Water Quality Petitions webpage

(http://www.waterboards.ca.gov/public\_notices/petitions/water\_quality) or will be provided upon request.

*Original Signed by Clay L. Rodgers for:* Patrick Pulupa Executive Officer

Attachments: Project Information Sheet Project Figures

cc: Distribution List, page 11

### **DISTRIBUTION LIST**

United States Army Corps of Engineers (Electronic Copy Only) Sacramento District Headquarters Regulatory Division SPKRegulatoryMailbox@usace.army.mil

Sam Ziegler (Electronic Copy Only) United States Environmental Protection Agency Ziegler.Sam@epa.gov

Department of Fish and Wildlife, Region 4 (Electronic Copy Only) R4LSA@wildlife.ca.gov

CWA Section 401 WQC Program (Electronic Copy Only) Division of Water Quality State Water Resources Control Board Stateboard401@waterboards.ca.gov

Jeff Gurule (Electronic Copy Only) Live Oak Associates, Inc. jgurule@loainc.com

#### **PROJECT INFORMATION SHEET**

Application Date: 14 May 2020

Applicant: Mark D'Arcy Universal Health Services, Inc. 367 S. Gulph Road King of Prussia, PA 19406 mark.darcy@uhsinc.com

Applicant Representative: Jeff Gurule Live Oak Associates, Inc. P.O. Box 2697 Oakhurst, CA jgurule@loainc.com

Project Name: Universal Health Services Madera Project

Application Number: WDID#5B20CR00110

Date on Public Notice: 5 June 2020

Date Application Deemed Complete: 18 June 2020

Date All Information Received: 19 August 2020

Type of Project: Commercial

**Project Location:** Section 17, Township 12 South, Range 20 East, MDB&M. Latitude: 36.883493° and Longitude: -119.804622°

County: Madera

**Receiving Water(s) (hydrologic unit):** San Joaquin Hydrologic Basin, San Joaquin Valley Floor #545.30, Berenda Creek HAS

Water Body Type: Seasonal Wetland

**Designated Beneficial Uses:** The *Water Quality Control Plan for the Sacramento River and San Joaquin River Basins*, Fifth Edition, revised May 2018 (Basin Plan) has designated beneficial uses for surface and ground waters within the region. Beneficial uses that could be impacted by the project include, but are not limited to: Municipal and Domestic Water Supply (MUN); Agricultural Supply (AGR); Industrial Supply (IND); Hydropower Generation (POW); Groundwater Recharge (GWR); Water Contact Recreation (REC-1); Non-Contact Water Recreation (REC-2); Warm Freshwater Habitat (WARM); Cold Freshwater Habitat (COLD); Preservation of Biological Habitats of Special Significance (BIOL); Rare, Threatened, or Endangered Species (RARE); Migration of Aquatic Organisms (MIGR); Spawning, Reproduction, and/or Early Development (SPWN); and Wildlife Habitat (WILD). A comprehensive and specific list of the beneficial uses applicable for the project area can be found on the Central Valley Water Board's <u>Basin Planning webpage</u>

(http://www.waterboards.ca.gov/centralvalley/water\_issues/basin\_plans/index.shtml).

#### 303(d) List of Water Quality Limited Segments: Not applicable

**Project Description:** The proposed project scope includes a new 128 bed hospital, hospital parking lot, landscape, and the underground utilities. The project site is approximately six acres and is currently a vacant field at the south corner of Goodwin Way and Randall Road in Madera. The project will construct frontage improvements along Goodwin Way that include curb, gutter, street lights, and either a sidewalk or trail. The site grading will balance cuts and fills. Onsite stormwater runoff from the parking lot and roof drains will collect into a storm drain pipe system connecting to the existing drain pipe in Randall Road.

**Preliminary Water Quality Concerns:** Construction activities may impact surface waters with increased turbidity and pH.

**Proposed Mitigation to Address Concerns:** The Applicant will implement best management practices to control sedimentation and erosion.

This Certification requires all work to be conducted during periods of no flow. In the event that project activities result in any materials reaching surface waters or unanticipated in-water work occurs, the Applicant is required to conduct turbidity and pH monitoring. During this testing, the Applicant is required to stop work if Basin Plan criteria are exceeded or observations indicate an exceedance of a water quality objective.

**Excavation/Fill Area:** Approximately 454 cubic yards of clean soil will be placed into 0.14 acre of waters of the United States.

#### California Integrated Water Quality System Impact Data:

 Table 1: Total Project Fill/Excavation Permanent Physical Loss of Area Impact

 Quantity

Aquatic Resource Type	Acres	Cubic Yards
Wetland	0.14	454

**United States Army Corps of Engineers Permit Type:** Nationwide Permit #39

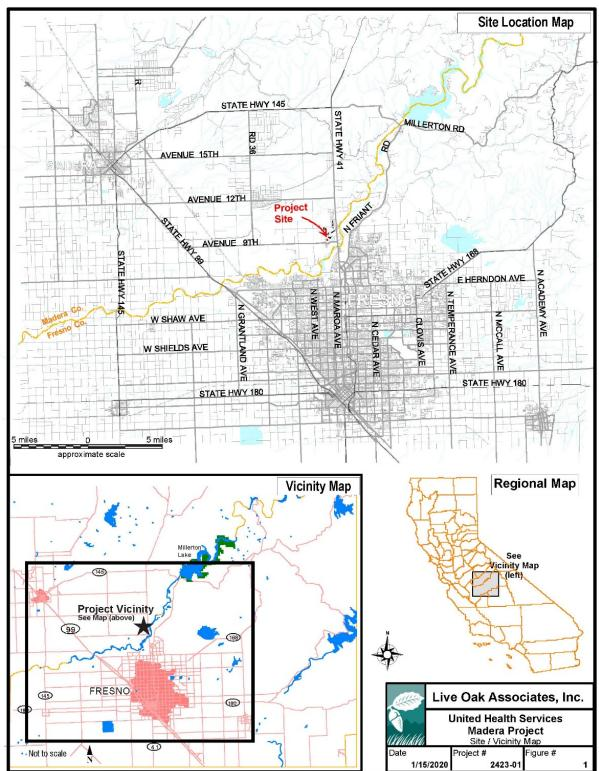
California Department of Fish and Wildlife Lake or Streambed Alteration Agreement: Not applicable, wetland impacts only.

Possible Listed Species: Vernal pool fairy shrimp

**Compensatory Mitigation:** To mitigate for the loss of 0.14 acre(s) of seasonal wetlands, the Applicant shall purchase a minimum of 0.14 mitigation credits from a United States Army Corps of Engineers approved mitigation bank or in lieu fee program or as required by the United States Army Corps of Engineers for the impacted watershed prior to commencing construction. At a minimum, compensatory mitigation must achieve a ratio of 1:1 for permanent impacts.

**Application Fee Provided:** \$2,240 was received on 13 May 2020. The remaining application fee balance of \$192 based on total Project impacts was received on 19 August 2020.

The fee amount was determined as required by California Code of Regulations, title 23, sections 3833(b)(3) and 2200(a)(3), and was calculated as category A - Fill & Excavation Discharges (fee code 84) with the dredge and fill fee calculator.



## Figure 1 – Project Location Map

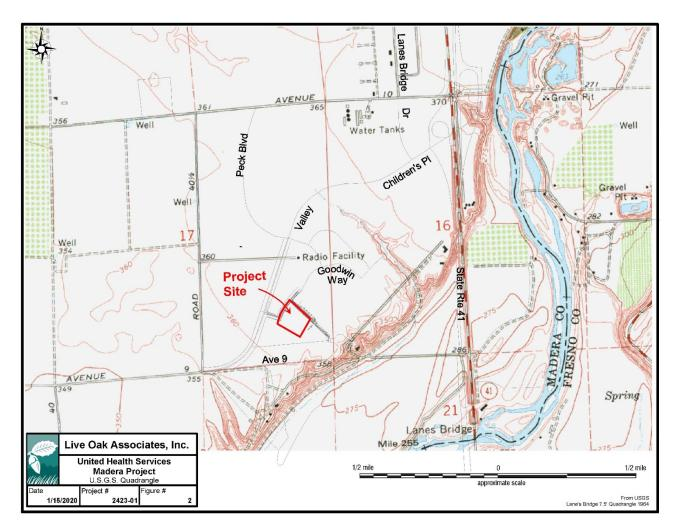
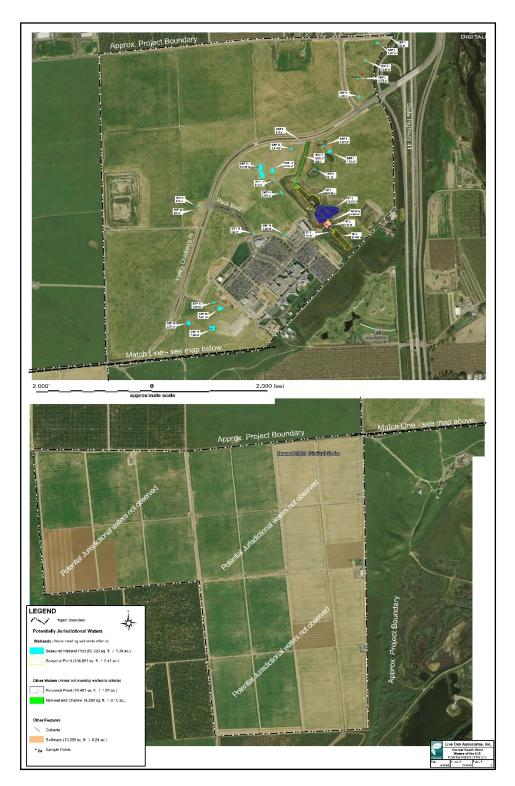


Figure 2 – Project Site Map

# Figure 3 – Jurisdictional Waters



RM:438347 PID:867124

# Figure 4 – Project Impact Map

