CALIFORNIA REGIONAL WATER QUALITY CONTROL BOARD CENTRAL VALLEY REGION

ORDER R5-2016-0032

WASTE DISCHARGE REQUIREMENTS
FOR
COUNTY OF KERN
LOST HILLS SANITARY LANDFILL
CLASS III LANDFILL
POST-CLOSURE MAINTENANCE
KERN COUNTY

The California Regional Water Quality Control Board, Central Valley Region, (hereafter Central Valley Water Board) finds that:

- 1. The County of Kern (hereinafter Discharger) owns and maintains the Lost Hills Sanitary Landfill (facility) located about five miles northwest of the town of Lost Hills, in Section 30, T26S, R21E, MDB&M, as shown in Attachment A, which is incorporated herein and made part of this Order by reference. The facility is a municipal solid waste (MSW) landfill regulated under authority given in Water Code section 13000 et seq.; California Code of Regulations, title 27 ("Title 27"), section 20005 et seq.; and 40 Code of Federal Regulations section 258 (a.k.a, "Subtitle D") in accordance with State Water Resources Control Board (State Water Board) Resolution 93-62.
- The total property boundary encompasses 547.15 acres which contains one unlined waste management unit (WMU) covering 6.7 acres, as shown in Attachment B, which is incorporated herein and made part of this Order by reference. The facility is comprised of Assessor's Parcel Numbers (APN) 058-180-28, 058-180-29, 058-180-43, 058-240-46, 057-240-46, and 057-240-47.
- 3. The WMU started operating under solid waste facility permit in 1972. In 2001, waste disposal at the site ceased and a transfer station was constructed. Waste collected at the transfer station was transported to the Shafter-Wasco Recycling and Sanitary Landfill for disposal until the transfer station was closed in 2003. Construction of final cover system was completed in 2011.
- 4. This Order updates the waste discharge requirements for continued post-closure maintenance of the facility. These updated waste discharge requirements were developed in accordance with an administrative policy of periodic review designed to incorporate revisions to Title 27 and policies adopted thereunder. The last revision of this Order was in 2006, 10 years ago.
- 5. On 14 June 2001, the Central Valley Water Board adopted Order No. 5-01-161 in which the landfill WMU was classified as a Class III landfill for the discharge of non-hazardous

municipal solid waste. This Order continues to classify the landfill unit as Class III units in accordance with Title 27.

- 6. On 5 May 2006, the Central Valley Water Board adopted Order No. R5-2006-0046, revising Order No. 5-01-161 and implementing Closure and Post-Closure Maintenance requirements for the facility.
- 7. The existing landfill unit authorized by this Order is described as follows:

<u>Unit</u>	<u>Area</u>	Liner/LCRS Components	Unit Classification & Status
WMU	6.7 acres	Unlined	Class III, closed

- 8. On 9 October 1991, the United States Environmental Protection Agency (USEPA) promulgated federal MSW regulations under the Resource Conservation and Recovery Act (RCRA), Subtitle D. These regulations are under 40 Code of Federal Regulations section 258, and are hereafter referred to as either "Subtitle D" in reference to the RCRA federal law that required the regulations or "40 C.F.R. section 258.XX". These regulations apply to all California Class II and Class III landfills that accept MSW. State Water Board Resolution 93-62 requires the Central Valley Water Board to implement in WDRs for MSW landfills the applicable provisions of the federal MSW regulations that are necessary to protect water quality, and in particular the containment provisions and the provisions that are either more stringent or that do not exist in Title 27.
- 9. This Order implements the applicable regulations for discharges of solid waste to land through Prohibitions, Specifications, Provisions, and monitoring and reporting requirements. Prohibitions, Specifications, and Provisions are listed in Sections A through G of these WDRs below, and in the Standard Provisions and Reporting Requirements for Waste Discharge Requirements For Nonhazardous Solid Waste Discharges Regulated by Subtitle D and/or Title 27 (40 C.F.R. section 258 and Title 27, § 20005 et seq.) (SPRRs) dated January 2012 all of which are hereby incorporated into of this Order by this reference. Monitoring and reporting requirements are included in the Monitoring and Reporting Program R5-2016-0032 (MRP) and in the SPRRs. In general, requirements that are either in regulation or otherwise apply to all MSW landfills are considered to be "standard" and are therefore in the SPRRs. Any site-specific changes to a requirement in the SPRRs are included in the applicable section (A through G) of these WDRs, and the requirement in the WDRs supersedes the requirement in the SPRRs.
- 10. Title 27 contains regulatory standards for discharges of solid waste promulgated by the State Water Board and the California Department of Resources Recovery and Recycling (Cal Recycle). In certain instances, this Order cites Cal Recycle regulatory sections. Title 27, section 20012 allows the Central Valley Water Board to cite Cal Recycle regulations from Title 27 where necessary to protect water quality provided it does not duplicate or conflict with actions taken by the Local Enforcement Agency in charge of implementing Cal Recycle's regulations.

WASTE CLASSIFICATION AND UNIT CLASSIFICATION

11. The Discharger historically discharged nonhazardous solid waste, including municipal solid waste, to an unlined Class III WMU at the facility. These classified wastes were allowed to be discharged only in accordance with Title 27, Resolution 93-62, and Subtitle D as required by previous Board orders.

SITE DESCRIPTION

- 12. Ground surface elevations within the property range from approximately 435 feet mean sea level (MSL) at the surface of the WMU to approximately 390 feet MSL within a basin area located west of the WMU at the property.
- 13. Land uses within one mile of the facility include the Class III, H.M. Holloway Surface Mine and Landfill Project to the north and Lost Hills Oil Field to the east. The remaining surrounding areas to the west and south consist of undeveloped property that is used for grazing.
- 14. There are no municipal, domestic, industrial, or agricultural groundwater supply wells within one mile of the site. Groundwater monitoring wells are located within one mile of the facility to the north at the H.M. Holloway Surface Mine and Landfill Project. Petroleum production wells exist approximately one half mile east of the facility. No surface springs or other sources of groundwater supply have been observed.
- 15. The WMU is underlain by a thick sequence of unconsolidated to poorly consolidated soils dominated by silts, clayey sand, gypsum, and low-to-medium plasticity clays.
- 16. The measured hydraulic conductivity of the native soils underlying the Unit ranges between 1x10⁻⁶ and 1x10⁻⁵ centimeters per second (cm/s).
- 17. The San Andreas Fault Zone is located approximately 22 miles west of the landfill. The magnitude of the maximum probable earthquake is 8.25. The peak horizontal ground acceleration at the site would be 0.234g.
- 18. The facility receives an average of 5.95 inches of precipitation per year as reported by the Kern County Water Agency at Lost Hills. The mean pan evaporation is 57.06 inches per year as measured at the California Irrigation Management Information System Lost Hills Station.
- 19. Based on the National Oceanic and Atmospheric Administration Volume 6, version 2, 2011 Atlas, the 100-year, 24-hour precipitation event for the facility is estimated to be 3.01inches.

- 20. The waste management facility is not within a 100-year flood plain based on the Federal Emergency Management Agency's (FEMA) Flood Insurance Rate Map, Community-Panel Number 060075 0375 B, dated 29 September 1986.
- 21. Storm water sedimentation basins are located west of the landfill as shown on Attachment B. The basins detain storm water for sedimentation control during the rainy season and are normally dry during the summer months.

SURFACE WATER AND GROUNDWATER CONDITIONS

- 22. The Water Quality Control Plan for the Tulare Lake Basin, Second Edition, revised January 2015 (hereafter Basin Plan), designates beneficial uses, establishes water quality objectives, and contains implementation plans and policies for all waters of the Basin.
- 23. Surface drainage is toward an unnamed creek in the Lost Hills in the Antelope Plain Hydrologic Area (558.60) of the Tulare Lake Basin. Surface waters in the Antelope Plain Hydrologic Area are designated as Valley Floor Waters in the Basin Plan.
- 24. The designated beneficial uses of the Valley Floor Waters, as specified in the Basin Plan, are agricultural, industrial service, and process supply; water contact and non-contact water recreation; warm fresh water habitat; preservation of rare, threatened and endangered species; and groundwater recharge.
- 25. The first encountered groundwater ranges from about 100 feet to 105 feet below the native ground surface based on the 2nd Semi-Annual 2015 Monitoring Report. Groundwater elevations range from 314 feet to 315 feet MSL. The groundwater is unconfined. The depth to groundwater does not fluctuate significantly on a seasonal basis.
- 26. Monitoring data indicates background groundwater quality has an electrical conductivity (EC) ranging between 4,500 and 6,000 micromhos/cm. Based on the 2nd Semi-Annual 2015 Monitoring Report, the total dissolved solids (TDS) ranged between 3,600 and 4,700 milligrams per liter (mg/L). Therefore, the first encountered groundwater exceeds the recommended secondary maximum contaminant level (MCL) of TDS for drinking water which is 500 mg/l.
- 27. The direction of groundwater flow varies seasonally and periodically flows southwest and south. Based on the 2nd Semi-Annual 2015 Monitoring Report, the estimated average groundwater gradient is approximately 0.0025 feet per foot. The estimated average groundwater velocity is 20 feet per year.
- 28. The designated beneficial uses of the groundwater, as specified in the Basin Plan, are domestic and municipal water supply, agricultural supply, industrial service supply, and industrial process supply.

GROUNDWATER AND UNSATURATED ZONE MONITORING

- 29. The groundwater detection monitoring system consists of three monitoring wells.

 Monitoring well LH1-03 is used to collect background water quality data and monitoring wells LH1-04 and LH1-06 are used to collect water quality data at the point of compliance.
- 30. At the time this Order was adopted, the Discharger's detection monitoring program for groundwater at the landfill satisfied the requirements contained in Title 27.
- 31. The detection monitoring program does not include an unsaturated zone monitoring system in accordance with Title 27. The Unit was constructed prior to the adoption of requirements for unsaturated zone monitoring and the Discharger demonstrated that it is infeasible to retrofit the Unit with an unsaturated monitoring zone system.
- 32. Volatile organic compounds (VOCs) are often detected in a release from a MSW landfill and are often associated with releases of landfill gas rather than leachate. Since volatile organic compounds are not naturally occurring and thus have no background value, they are not amenable to the statistical analysis procedures contained in Title 27 for the determination of a release of wastes from a landfill unit. Title 27, sections 20415(e)(8) and (9) allow the use of a non-statistical evaluation of monitoring data that will provide the best assurance of the earliest possible detection of a release from a landfill unit in accordance with Title 27, sections 20415(b)(1)(B)2-4. However, Title 27 does not specify a specific method for non-statistical evaluation of monitoring data.
- 33. The Central Valley Water Board may specify a non-statistical data analysis method pursuant to Title 27, section 20080(a)(1). Water Code section 13360(a)(1) allows the Central Valley Water Board to specify requirements to protect groundwater or surface waters from leakage from a solid waste site, which includes a method to provide the best assurance of determining the earliest possible detection of a release.
- 34. In order to provide the best assurance of the earliest possible detection of a release of non-naturally occurring waste constituents from a landfill unit, the SPRRs specify a nonstatistical method for the evaluation of monitoring data for non-naturally occurring compounds. The specified non-statistical method for evaluation of monitoring data provides two criteria (or triggers) for making the determination that there has been a release of non-naturally occurring waste constituents from a landfill unit. The presence of two non-naturally occurring waste constituents above their respective method detection limit (MDL), or one non-naturally occurring waste constituent detected above its practical quantitation limit (PQL) [a.k.a, laboratory reporting limit (RL)], indicates that a release of waste from a Unit has occurred. Following an indication of a release, verification testing must be conducted to determine whether there has been a release from the landfill unit or the detection was a false detection. The detection of two non-naturally occurring waste constituents above the MDL as a trigger is appropriate due to the higher risk of false-positive analytical results and the corresponding increase in sampling and analytical expenses from the use of one non-naturally occurring waste constituent above its MDL as a trigger.

- 35. For a naturally occurring constituent of concern, Title 27 requires concentration limits for each constituent of concern be determined as follows:
 - a. By calculation in accordance with a statistical method pursuant to Title 27, section 20415(e)(8); or
 - b. By an alternate statistical method meeting the requirements of Title 27, section 20415(e)(8)(E).
- 36. A Water Quality Protection Standard has been established for the WMU. The concentration limits for the constituents of concern are listed on Table V of Monitoring and Reporting Program R5-2016-0032.
- 37. The Discharger submitted a November 1999 Water Quality Protection Standard (WQPS) report proposing statistical data analysis methods to calculate concentration limits for each monitored constituent in accordance with Title 27. The WQPS report proposed to use intra-well data analysis to calculate prediction limits for the monitored constituents. The WQPS and approved data evaluation methods are included in MRP R5-2016-0032.
- 38. The Water Quality Protection Standard for organic compounds which are not naturally occurring shall be taken as the detection limit of the analytical method used (i.e., US-EPA methods 8260 and 8270). The presence of non-naturally occurring organic compounds in samples from detection monitoring wells is evidence of a release from the Unit unless the Discharger can demonstrate that the Unit is not the cause pursuant to §20420(k)(7) of Title 27.

GROUNDWATER CONDITIONS

- 39. The non-statistical analysis of VOCs indicated no VOCs detections in groundwater samples.
- 40. No current WQPS concentration limits were exceeded in compliance wells during the 2nd semi-annual 2015 monitoring event for the routine groundwater monitoring constituents and parameters, though the concentration of chloride has exhibited a long-term increasing trend in samples from background groundwater monitoring well LH1-03.

LANDFILL CLOSURE

- 41. Title 27, section 21090 provides the minimum prescriptive final cover components for landfills consisting of, in ascending order, the following layers:
 - a. Two-foot soil foundation layer.
 - b. One-foot soil low flow-hydraulic conductivity layer, less than 1x10⁻⁶ cm/s or equal to the hydraulic conductivity of any bottom liner system.
 - c. Geomembrane layer (this layer is required for composite-lined landfills for equivalency to bottom liner).
 - d. One-foot soil erosion resistant/vegetative layer.

- 42. Title 27 allows engineered alternative final covers provided the alternative design will provide a correspondingly low flow-through rate throughout the post-closure maintenance period.
- 43. The Discharger submitted a design plan for the proposed closure of the landfill in a Final Closure Plan dated February 2003. The Final Closure and Post-Closure Maintenance Plans were determined to be adequate in a letter from the Central Valley Water Board dated 9 April 2004. The plan proposed the construction of an engineered alternative in lieu of the prescriptive cover design specified in section 21090(a) of Title 27. The proposed engineered alternative is an evapotranspirative design consisting of a vegetated soil layer.
- 44. The Discharger adequately demonstrated that construction of a Title 27 prescriptive standard cover would be unreasonable and unnecessarily burdensome when compared to the proposed engineered alternative design. There is no clay source on-site or nearby and the cost of importing clay from off-site or mixing on-site soils with bentonite would cost substantially more than the alternative design.
- 45. The performance of an evapo-transpirative cover design can be adequately predicted by using a computer model that utilizes the Richards Equation and laboratory-derived parameters from samples of soil that will be used in the construction of the cover.
- 46. An engineered alternative final cover system for the WMU, which was demonstrated to be consistent with the performance goals of Title 27 and affords equivalent protection against water quality impairment, was completed in 2011 and consists of a minimum of two-foot thick evapotranspirative vegetative layer. A pan lysimeter was constructed in the northwest area of the top deck to monitor potential percolation through the evapotranspirative cover. The pan lysimeter included the following components (from top to bottom): a 2-foot thick evapotranspirative cover, a geocomposite drainage layer, a 60-mil double-textured geomembrane layer lining the sides and bottom of the sump, a sump at the downslope end of the pan lysimeter, and a 1.5-inch diameter PVC outlet pipe.
- 47. The Discharger has demonstrated that the engineered alternative final cover meets the performance goals of Title 27 and that it is equivalent to the prescriptive standard.
- 48. Side slopes for the closed landfill are sloped at 3H:1V. The Discharger performed a slope stability analysis for the proposed final cover. The Discharger's static and dynamic stability analysis demonstrates that the side slopes of the final cover will be stable in accordance with the requirements of Title 27.
- 49. Pursuant to Title 27, section 21090(e)(1), a survey of the final cover was conducted for later comparison with iso-settlement surveys and required to be conducted every five years.

LANDFILL POST-CLOSURE MAINTENANCE

- 50. The Discharger submitted the *Final Closure and Postclosure Maintenance Plan*, dated 3 February 2003 for post-closure maintenance of the facility. The plan includes inspection, maintenance, and monitoring of the landfill during the post-closure maintenance period, and includes a post-closure maintenance cost estimate for the entire facility. Inspection and maintenance will include the condition of the final cover, drainage features, groundwater monitoring wells, access roads, and site security. The plan will be implemented for a minimum period of 30 years or until the waste no longer poses a threat to environmental quality, whichever is greater.
- 51. Once every five years during the post-closure maintenance period for the closed landfill area, iso-settlement maps will be made to identify and evaluate landfill settlement. Iso-settlement maps will be prepared to determine the amount of differential settlement occurring over the previous five years. Pursuant to Title 27, Section 21090(e)(2), this Order requires iso-settlement maps to be prepared and submitted every five years. The maps may be completed using aerial photography or another appropriate method.
- 52. The completed final cover will be periodically inspected for damage or defects and defects will be repaired and tested for adequacy based on the closure CQA Plan.
- 53. Monitoring of the final cover will include inspecting and recording the volume of moisture collected by the pan lysimeter. In the event the pan lysimeter detects significant moisture infiltration, then, within 120 days, the Discharger will submit a plan and time schedule, for Executive Officer review and approval, to evaluate the problem, and recommend and implement corrective measures.

FINANCIAL ASSURANCES

- 54. Title 27, sections 21840 and 22211 requires a cost estimate for landfill post-closure maintenance. The amount of the cost estimate for post-closure maintenance in February 2003 dollars was \$857,490. This Order requires that the Discharger maintain financial assurance with Cal Recycle in at least the amount of the post-closure maintenance cost estimate adjusted annually for inflation. As of 2015, the balance of the post-closure maintenance fund was \$1,081,965.
- 55. Title 27, section 22221 requires a cost estimate for corrective action of all known or reasonably foreseeable releases. The Discharger submitted a 2003 cost estimate of \$265,745 for corrective action of all known or reasonably foreseeable releases. This Order requires that the Discharger maintain financial assurance with the Cal Recycle in at least the amount of the cost estimate adjusted annually for inflation. As of 2015, the balance of the corrective action fund was \$335,312.
- 56. Title 27 section 22100(b) requires owners and operators of disposal facilities that are required to be permitted as solid waste landfills to provide cost estimates for initiating and completing corrective action for known or reasonably foreseeable releases of

waste. Title 27 section 22101 requires submittal of a *Water Release Corrective Action Estimate* and a *Non-Water Release Corrective Action Cost Estimate*. The *Water Release Corrective Action Estimate* is for scenarios where there is statistically significant evidence of a release of waste to ground or surface water when comparing point-of-compliance analyte concentrations to background concentrations. The *Non-Water Release Corrective Action Cost Estimate* is for complete replacement of the landfill final cover system, however a site-specific corrective action plan pursuant to Title 27, section 22101(b)(2) may be provided in lieu of the final cover replacement cost estimate. Title 27 section 22221 requires establishment of financial assurances in the amount of an approved *Water Release Corrective Action Estimate* or an approved *Non-Water Release Corrective Action Cost Estimate*, whichever is greater.

CEQA AND OTHER CONSIDERATIONS

57. The action to revise waste discharge requirements for this existing facility is exempt from the provisions of the California Environmental Quality Act (CEQA), Public Resource Code section 21000, et seq., and the CEQA guidelines, in accordance with Title 14, section 15301.

58. This order implements:

- a. The Water Quality Control Plan for the Tulare Lake Basin, Second Edition;
- b. The prescriptive standards and performance goals of Title 27, section 20005 et seq., effective 18 July 1997, and subsequent revisions;
- c. State Water Board Resolution 93-62, *Policy for Regulation of Discharges of Municipal Solid Waste*, adopted 17 June 1993, and revised on 21 July 2005.
- d. The applicable provisions of 40 C.F.R. section 258 "Subtitle D" federal regulations as required by State Water Board Resolution 93-62.
- 59. Based on the threat and complexity of the discharge, the facility is determined to be classified 3-B as defined below:
 - a. Category 3 threat to water quality, defined as, "Those discharges of waste that could degrade water quality without violating water quality objectives, or could cause a minor impairment of designated beneficial uses as compared with Category 1 and Category 2."
 - b. Category B complexity, defined as, "Any discharger not included in Category A that has physical, chemical, or biological treatment systems (except for septic systems with subsurface disposal), or any Class 2 or Class 3 waste management units."
- 60. State Water Board Resolution 68-16, the *Statement of Policy with Respect to Maintaining High Quality of Waters in California* (Anti-Degradation Policy) generally prohibits the

Central Valley Water Board from authorizing activities that will result in the degradation of high-quality waters unless it has been shown that:

- a. The degradation will not result in water quality less than that prescribed in state and regional policies, including violation of one or more water quality objectives;
- b. The degradation will not unreasonably affect present and anticipated future beneficial uses;
- c. The discharger will employ Best Practicable Treatment or Control (BPTC) to minimize degradation; and
- d. The degradation is consistent with the maximum benefit to the people of the state.

Due to the controls installed by the Discharger, including a landfill cap and drainage controls, no detectable discharge to surface water or groundwater is expected. Furthermore, the Monitoring and Reporting Program adopted to ensure compliance with this Order will be sufficient to verify that such discharges do not occur. Therefore, the Anti-Degradation Policy does not apply to these WDRs. The requirements of this Order represent "best efforts" to control the discharge of waste to waters of the State.

- 61. Water Code section 13267(b) provides that: "In conducting an investigation specified in subdivision (a), the Regional Board may require that any person who has discharged, discharges, or is suspected of having discharge or discharging, or who proposes to discharge waste within its region, or any citizen or domiciliary, or political agency or entity of this state who has discharged, discharges, or is suspected of having discharged or discharging, or who proposes to discharge waste outside of its region that could affect the quality of the waters of the state within its region shall furnish, under penalty of perjury, technical or monitoring program reports which the board requires. The burden, including costs of these reports, shall bear a reasonable relationship to the need for the reports and the benefits to be obtained from the reports."
- 62. The technical reports required by this Order and the attached "Monitoring and Reporting Program R5-2016-0032" are necessary to assure compliance with these waste discharge requirements. The Discharger owns and operates the facility that discharged the waste subject to this Order.

PROCEDURAL REQUIREMENTS

- 63. All local agencies with jurisdiction to regulate land use, solid waste disposal, air pollution, and to protect public health have approved the use of this site for the discharges of waste to land stated herein.
- 64. The Central Valley Water Board notified the Discharger and interested agencies and persons of its intent to prescribe waste discharge requirements for this discharge, and has provided them with an opportunity for a public hearing and an opportunity to submit their written views and recommendations.

65. The Central Valley Water Board, in a public meeting, heard and considered all comments pertaining to the discharge.

IT IS HEREBY ORDERED, pursuant to California Water Code sections 13263 and 13267, that Order No. R5-2006-0046 is rescinded except for purposes of enforcement of violations occurring prior to the Effective Date of this Order, and that the County of Kern, its agents, successors, and assigns, in order to meet the provisions of Division 7 of the California Water Code and the regulations adopted thereunder, shall comply with the following:

A. PROHIBITIONS

- 1. The discharge of any waste is prohibited.
- 2. The Discharger shall comply with all Standard Prohibitions listed in Section C of the Standard Provisions and Reporting Requirements for Waste Discharge Requirements for Nonhazardous Solid Waste Discharges Regulated by Subtitle D and/or Title 27 (40 C.F.R. section 258 and Title 27, § 20005 et seq.) (SPRRs), dated January 2012, which are attached hereto and made part of this Order by this reference.

B. DISCHARGE SPECIFICATIONS

- 1. The Discharger shall, in a timely manner, remove and relocate any wastes discharged at this facility in violation of this Order. If the Discharger is unable to remove and relocate the waste, the Discharger shall submit a report to the Central Valley Water Board explaining how the discharge occurred and why the waste cannot be removed. If the waste is a hazardous waste, the Discharger shall immediately notify the Department of Toxic Substances Control.
- 2. The Discharger shall comply with all Standard Discharge Specifications listed in Section D of the SPRRs.

C. FACILITY SPECIFICATIONS

 The Discharger shall comply with all Standard Facility Specifications listed in Section E of the SPRRs.

D. CLOSURE AND POST-CLOSURE MAINTENANCE SPECIFICATIONS

1. Every five years, the Discharger shall submit, pursuant to Title 27, section 21090(e)(2), an iso-settlement map accurately depicting the estimated total change in elevation of each portion of the final cover. This map shall show the total lowering of the surface elevation of the final cover relative to the baseline topographic map and shall indicate all areas where visually noticeable differential settlement may have been obscured by grading operations. The map shall be drawn to the same scale and contour interval as the baseline topographic map.

2. The Discharger shall comply with all Standard Closure and post-closure Specifications listed in Section G of the SPRRs.

E. FINANCIAL ASSURANCE SPECIFICATIONS

- 1. The Discharger shall obtain and maintain assurances of financial responsibility with Cal Recycle for post-closure maintenance for the landfill in at least the amounts described in Finding 54, adjusted for inflation annually. A report regarding financial assurances for post-closure maintenance shall be submitted to the Central Valley Water Board by 1 June of each year. This may be the same report that is submitted to Cal Recycle for this purpose. If Cal Recycle determines that either the amount of coverage or the mechanism is inadequate, then within 90 days of notification, the Discharger shall submit an acceptable mechanism to Cal Recycle and the Central Valley Water Board for at least the amount of the approved cost estimate.
- 2. The Discharger shall update the post-closure maintenance plan (PCMP) any time there is a change that will increase the amount of the post-closure maintenance cost estimate. The updated PCMP shall be submitted to the Central Valley Water Board, the Local Enforcement Agency, and Cal Recycle. The PCMP shall meet the requirements of Title 27, section 21769(c), and include a lump sum estimate of the cost of carrying out all actions necessary to carry out the first thirty years of post-closure maintenance. Reports regarding financial assurance required in E.1 above shall reflect the updated cost estimate.
- 3. The Discharger shall obtain and maintain assurances of financial responsibility with Cal Recycle for initiating and completing corrective action for all known or reasonably foreseeable releases from the landfill in at least the amount of the annual inflation-adjusted cost estimate described in Finding 55. A report regarding financial assurances for corrective action shall be submitted to the Central Valley Water Board by 1 June of each year. This may be the same report that is submitted to Cal Recycle for this purpose. If Cal Recycle determines that either the amount of coverage or the mechanism is inadequate, then within 90 days of notification, the Discharger shall submit an acceptable mechanism to Cal Recycle and the Central Valley Water Board for at least the amount of the approved cost estimate.
- 4. The Discharger shall comply with all Standard Financial Assurance Specifications listed in Section H of the SPRRs.

F. MONITORING SPECIFICATIONS

- The Discharger shall comply with the detection monitoring program provisions of Title 27 for groundwater, surface water, and the unsaturated zone, and in accordance with Monitoring and Reporting Program R5-2016-0032 (MRP), and the Standard Monitoring Specifications listed in Section I of the SPRRs.
- 2. The Discharger shall comply with the Water Quality Protection Standard as specified in this Order, MRP R5-2016-0032, and the SPRRs.
- 3. The concentrations of the constituents of concern in waters passing the Point of Compliance (defined pursuant to Title 27, section 20164 as a vertical surface located at the hydraulically downgradient limit of the landfill unit that extends through the uppermost aquifer underlying the unit) shall not exceed the concentration limits established pursuant to MRP R5-2016-0032. Though, concentration limits are prepared for the facility inorganic constituents, particularly the major ions, may not be reliable indicators of a release. Therefore, VOC data is used as the primary basis for evaluating a potential release.
- 4. For each monitoring event, the Discharger shall determine whether the landfill is in compliance with the Water Quality Protection Standard using procedures specified in MRP R5-2016-0032 and the Standard Monitoring Specifications in Section I of the SPRRs.
- 5. As specified in MRP R5-2016-0032, the Discharger shall enter all monitoring data and monitoring reports into the online Geotracker database as required by Division 3 of Title 27 and Chapter 30, Division 3 of Title 23.
- 6. The Discharger shall comply with all Standard Monitoring Specifications and Response to a Release specifications listed in Sections I and J of the SPRRs.

G. PROVISIONS

- 1. The Discharger shall maintain a copy of this Order at the offices of the Kern County Public Works Department, including the MRP R5-2016-0032 and the SPRRs dated January 2012, and make it available at all times to facility maintenance personnel, who shall be familiar with its contents, and to regulatory agency personnel.
- 2. The Discharger shall comply with all applicable provisions of Title 27 and Subtitle D that are not specifically referred to in this Order.
- 3. The Discharger shall comply with MRP R5-2016-0032, which is incorporated into and made part of this Order by reference.
- 4. The Discharger shall comply with the applicable portions of the SPRRs.

- 5. If there is any conflicting or contradictory language between the WDRs, the MRP, or the SPRRs, then language in the WDRs shall supersede either the MRP or the SPRRs, and language in the MRP shall supersede the SPRRs.
- 6. All reports required by this Order shall be submitted pursuant to Water Code section 13267.
- 7. The Discharger shall complete the tasks contained in these waste discharge requirements in accordance with the following time schedule:

Task

Compliance Date

A. Financial Assurance Review

- Annual Review of Financial Assurance for Post-closure maintenance. (see Financial Assurance Specification E.1).
- Annual Review of Financial Assurance for Initiating and completing corrective action. (see Financial Assurance Specification E.3).
- 8. The Discharger shall comply with all General Provisions listed in Section K of the SPRRs.

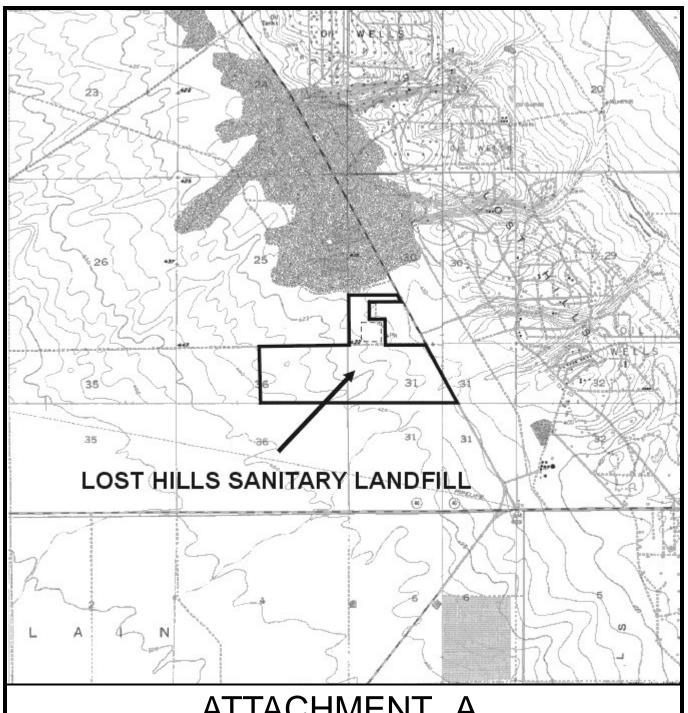
If, in the opinion of the Executive Officer, the Discharger fails to comply with the provisions of this Order, the Executive Officer may refer this matter to the Attorney General for judicial enforcement, may issue a complaint for administrative civil liability, or may take other enforcement actions. Failure to comply with this Order may result in the assessment of Administrative Civil Liability of up to \$10,000 per violation, per day, depending on the violation, pursuant to the Water Code, including sections 13268, 13350 and 13385. The Central Valley Water Board reserves its right to take any enforcement actions authorized by law.

Any person aggrieved by this action of the Central Valley Water Board may petition the State Water Board to review the action in accordance with Water Code section 13320 and California Code of Regulations, title 23, sections 2050 and following. The State Water Board must receive the petition by 5:00 p.m., 30 days after the date that this Order becomes final, except that if the thirtieth day following the date that this Order becomes final falls on a Saturday, Sunday, or state holiday, the petition must be received by the State Water Board by 5:00 p.m. on the next business day. Copies of the law and regulations applicable to filing petitions may be found on the Internet at:

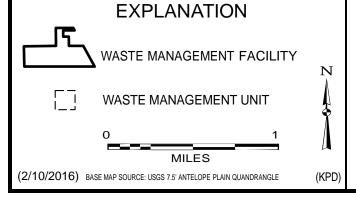
http://www.waterboards.ca.gov/public_notices/petitions/water_quality or will be provided upon request.

I, PAMELA C. CREEDON, Executive Officer, do hereby certify that the foregoing is a full, true, and correct copy of an Order adopted by the California Regional Water Quality Control Board, Central Valley Region, on 21 April 2016.

Original Signed By:
PAMELA C. CREEDON, Executive Officer



ATTACHMENT A

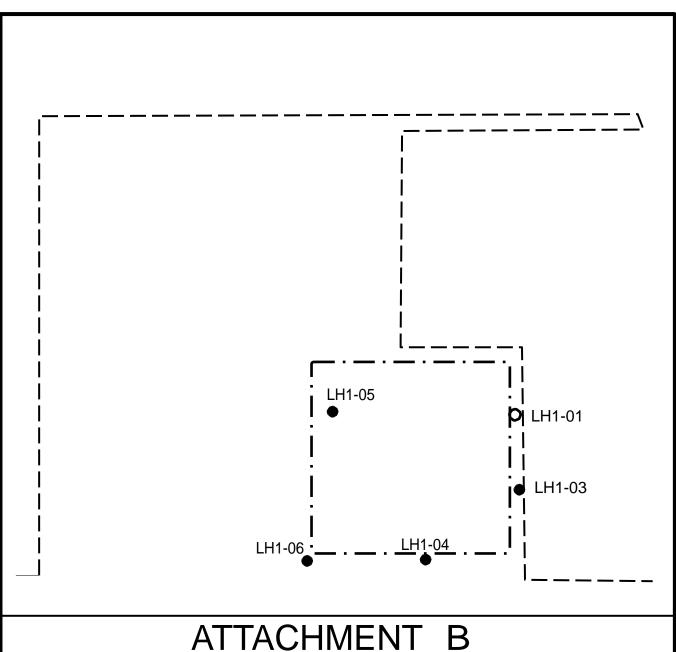


LOCATION MAP ORDER R5-2016-0032

WASTE DISCHARGE REQUIREMENTS FOR COUNTY OF KERN

FOR POST-CLOSURE MAINTENANCE

LOST HILLS SANITARY LANDFILL **KERN COUNTY**



EXPLANATION GROUNDWATER MONITORING WELL ABANDONED WELL WASTE MANAGEMENT UNIT PROPERTY BOUNDARY 400 FEET (2/10/2016) (KPD)

SITE MAP

ORDER R5-2016-0032

WASTE DISCHARGE REQUIREMENTS FOR COUNTY OF KERN

FOR POST-CLOSURE MAINTENANCE

LOST HILLS SANITARY LANDFILL KERN COUNTY

CALIFORNIA REGIONAL WATER QUALITY CONTROL BOARD CENTRAL VALLEY REGION

MONITORING AND REPORTING PROGRAM R5-2016-0032
FOR
COUNTY OF KERN
LOST HILLS SANITARY LANDFILL
CLASS III LANDFILL
POST-CLOSURE MAINTENANCE
KERN COUNTY

This monitoring and reporting program (MRP) is issued pursuant to California Water Code section 13267 and incorporates requirements for groundwater and surface water; facility monitoring, maintenance, and reporting; and financial assurances reporting contained in California Code of Regulations, title 27, section 20005, et seq. (hereafter Title 27), Waste Discharge Requirements (WDRs) Order R5-2016-0032, and the Standard Provisions and Reporting Requirements for Waste Discharge Requirements For Nonhazardous Solid Waste Discharges Regulated by Subtitle D and/or Title 27 (40 C.F.R. section 258 and Title 27, § 20005 et seq.) (SPRRs) dated January 2012. Compliance with this MRP is ordered by the WDRs and the Discharger shall not implement any changes to this MRP unless a revised MRP is issued by the Central Valley Water Board or the Executive Officer.

A. MONITORING

The Discharger shall comply with the detection monitoring program provisions of Title 27 for groundwater and surface water in accordance with Standard Monitoring Specifications in Section I of the SPRRs and the Monitoring Specifications in Section F of the WDRs. All monitoring shall be conducted in accordance with the approved *Sample Collection and Analysis Plan*, which includes quality assurance/quality control standards.

All compliance monitoring wells established for the detection monitoring program shall constitute the monitoring points for the groundwater Water Quality Protection Standard. All detection monitoring program groundwater monitoring wells, leachate, and surface water monitoring points shall be sampled and analyzed for monitoring parameters and constituents of concern (COCs) as indicated and listed in Tables I through V.

The Discharger may use alternative analytical test methods, including new USEPA approved methods, provided the methods have method detection limits equal to or lower than the analytical methods specified in this Monitoring and Reporting Program, and are identified in the approved Sample Collection and Analysis Plan.

The monitoring program of this MRP includes:

<u>Section</u>	Monitoring Program
A.1	Groundwater Monitoring
A.2	Leachate Seep Monitoring
A.3	Final cover Monitoring
A.4	Facility Monitoring

1. Groundwater Monitoring

The Discharger shall operate and maintain a groundwater detection monitoring system that complies with the applicable provisions of Title 27, sections 20415 and 20420. The detection monitoring system shall be certified by a California-licensed professional civil engineer or geologist as meeting the requirements of Title 27. The current groundwater detection monitoring system meets the applicable requirements of Title 27. The Discharger shall revise the groundwater detection monitoring system (after review and approval by Central Valley Water Board staff) as needed.

The current groundwater monitoring network shall consist of the following:

<u>Well</u>	<u>Status</u>
LH1-03	Background
LH1-04	Detection
LH1-06	Detection

Groundwater samples shall be collected from the background wells, detection monitoring wells, and any additional wells added as part of the approved groundwater monitoring system. The collected samples shall be analyzed for the parameters and constituents listed in Table I in accordance with the specified methods and frequencies. The Discharger shall collect, preserve, and transport groundwater samples in accordance with the approved Sample Collection and Analysis Plan.

Once per quarter, the Discharger shall measure the groundwater elevation in each well, determine groundwater flow direction, and estimate groundwater flow rates in the uppermost aquifer and in any zones of perched water and in any additional portions of the zone of saturation monitored. The results shall be reported annually, including the times of expected highest and lowest elevations of the water levels in the wells, pursuant to Title 27, section 20415(e)(15).

Samples collected for the COC monitoring specified in Table I shall be collected and analyzed in accordance with the methods listed in Table IV every five years. Five-year COCs were last monitored in 2013 and shall be monitored again in 2018. The results shall be reported in the Annual Monitoring Report for the year in which the samples were collected.

2. Leachate Seep Monitoring

Seep Monitoring: Leachate that seeps to the surface from a landfill unit shall be sampled and analyzed for the Field and Monitoring Parameters listed in Table II upon detection. The quantity of leachate shall be estimated and reported as Leachate Flow Rate (in gallons/day). Reporting for leachate seeps shall be conducted as required in Section B.3 of this MRP, below.

3. Final Cover Monitoring

The Discharger shall monitor the final cover in accordance with the provisions in the Final Closure Plan and the Post-Closure Maintenance Plan. The pan lysimeter(s) shall be checked for the presence of water on a quarterly basis. The volume of water discovered in the lysimeter(s) shall be reported in the Annual Monitoring Summary Report.

4. Facility Monitoring

a. **Annual Facility Inspection**

Annually, prior to the anticipated rainy season, but no later than **30 September**, the Discharger shall conduct an inspection of the facility. The inspection shall assess repair and maintenance needed for drainage control systems, cover systems, and groundwater monitoring wells; and shall assess preparedness for winter conditions (including but not limited to erosion and sedimentation control). The Discharger shall take photos of any problems areas before and after repairs. Any necessary construction, maintenance, or repairs shall be completed by **31 October**. Annual facility inspection reporting shall be submitted as required in Section B.4 of this MRP.

b. **Major Storm Events**

The Discharger shall inspect all precipitation, diversion, and drainage facilities and all landfill side slopes for damage **within 7 days** following major storm events capable of causing damage or significant erosion. The Discharger shall take photos of any problems areas before and after repairs. Necessary repairs shall be completed **within 30 days** of the inspection. Notification and reporting requirements for major storm events shall be conducted as required in Section B.5 of this MRP.

c. Five-Year Iso-Settlement Survey for Closed Units

For closed landfill units, the Discharger shall conduct a five-year iso-settlement survey and produce an iso-settlement map accurately depicting the estimated total change in elevation of each portion of the

final cover. For each portion of the landfill, this map shall show the total lowering of the surface elevation of the final cover, relative to the baseline topographic map [Title 27, section 21090(e)(1 & 2)]. Reporting shall be in accordance with Section B.6 of this MRP. The next isosettlement survey shall be conducted in 2016.

d. Standard Observations

The Discharger shall conduct Standard Observations at the landfill in accordance with this section of the MRP. Standard observations shall be conducted in accordance with the following schedule:

Frequency Season

Monthly Wet: 1 October to 30 April

Quarterly Dry: 1 May to 30 September

The Standard Observations shall include:

- 1) For the landfill units:
 - a) Evidence of ponded water at any point on the landfill outside of any contact storm water/leachate diversions structures on the active face (show affected area on map); and
 - b) Evidence of erosion and/or of day-lighted refuse.
- 2) Along the perimeter of the landfill units:
 - a) Evidence of leachate seeps, estimated size of affected area, and flow rate (show affected area on map); and
 - b) Evidence of erosion and/or of day-lighted refuse.
- 3) For receiving waters:
 - a) Floating and suspended materials of waste origin presence or absence, source, and size of affected area; and
 - b) Discoloration and turbidity description of color, source, and size of affected area.

Results of Standard Observations shall be submitted in the annual monitoring report required in Section B.1 of this MRP.

B. REPORTING

The Discharger shall submit the following reports in accordance with the required schedule:

Reporting Schedule

<u>Section</u>	Report	End of Reporting Period	<u>Due Date</u>
B.1	Annual Monitoring Report	31 December	30 April
B.2 B.3	Seep Reporting Annual Facility	Continuous	Immediately & 7 Days
	Inspection Report	31 October	15 November
B.4	Major Storm Event Reporting	Continuous	7 days from damage discovery
B.5	Survey and Iso- settlement Map for Closed Landfills	Every Five Years	2016 and Every Five Years
B.6	Financial Assurances Report	31 December	1 June

Reporting Requirements

The Discharger shall submit the monitoring reports with the data and information as required in this Monitoring and Reporting Program and as required in WDRs Order R5-2016-0032 and the Standard Provisions and Reporting Requirements (particularly Section I: "Standard Monitoring Specifications" and Section J: "Response to a Release"). In reporting the monitoring data required by this program, the Discharger shall arrange the data in tabular form so that the date, the constituents, the concentrations, and the units are readily discernible. The data shall be summarized in such a manner so as to illustrate clearly the compliance with waste discharge requirements or the lack thereof. Data shall also be submitted in a digital format, such as a computer disk.

Field and laboratory tests shall be reported in each monitoring report. Annual monitoring report shall be submitted to the Central Valley Water Board in accordance with the above schedule for the calendar period in which samples were taken or observations made. In addition, the Discharger shall enter all monitoring data and monitoring reports into the online Geotracker database as required by Division 3 of Title 27 and Chapter 30, Division 3 of Title 23.

The results of **all monitoring** conducted at the site shall be reported to the Central Valley Water Board in accordance with the reporting schedule above for the calendar period in which samples were taken or observations made.

The Discharger shall retain records of all monitoring information, including all calibration and maintenance records, all original strip chart recordings of continuous monitoring instrumentation, copies of all reports required by this Order, and records of all data used to complete the application for this Order. Records shall be maintained throughout the life of the facility including the post-closure period. Such records shall be legible and shall show the following for each sample:

- Sample identification and the monitoring point or background monitoring point from which it was taken, along with the identity of the individual who obtained the sample;
- b) Date, time, and manner of sampling;
- c) Date and time that analyses were started and completed, and the name of the personnel and laboratory performing each analysis;
- d) Complete procedure used, including method of preserving the sample, and the identity and volumes of reagents used;
- e) Calculation of results; and
- f) Results of analyses, and the MDL and PQL for each analysis. All peaks shall be reported.

Required Reports

- 1. **Annual Monitoring Report** shall contain at least the following:
 - a) For each groundwater monitoring point addressed by the report, a description of:
 - 1) The time of water level measurement;
 - 2) The type of pump or other device used for purging and the elevation of the pump intake relative to the elevation of the screened interval;
 - 3) The method of purging used to stabilize water in the well bore before the sample is taken including the pumping rate; the equipment and methods used to monitor field pH, temperature, and conductivity during purging; results of pH, temperature, conductivity, and turbidity testing; and the method of disposing of the purge water;
 - 4) The type of pump or other device used for sampling, if different than the pump or device used for purging; and
 - 5) A statement that the sampling procedure was conducted in accordance with the approved Sample Collection and Analysis Plan.
 - b) A map or aerial photograph showing the locations of observation stations, monitoring points, and background monitoring points.

- c) The estimated quarterly groundwater flow rate and direction in the uppermost aquifer, in any zones of perched water, and in any additional zone of saturation monitored based upon water level elevations taken prior to the collection of the water quality data submitted in the report [Title 27, section 20415(e)(15)].
- d) Cumulative tabulated monitoring data for all monitoring points and constituents for groundwater, unsaturated zone, leachate, and surface water. Concentrations below the laboratory reporting limit shall not be reported as "ND" unless the reporting limit is also given in the table. Otherwise they shall be reported "<" the reporting limit (e.g., <0.10). Units shall be as required in Tables I, II, and V unless specific justification is given to report in other units. Refer to the SPRRs Section I "Standard Monitoring Specifications" for requirements regarding MDLs and PQLs.
- e) Laboratory statements of results of all analyses evaluating compliance with requirements.
- f) An evaluation of the concentration of each monitoring parameter (or 5-year COC when five year COC sampling is conducted) as compared to the current concentration limits, and the results of any required verification testing for constituents exceeding a concentration limit. Report any actions taken under Section J: Response to a Release for verified exceedances of a concentration limit for wells/constituents not already in corrective action monitoring.
- g) An evaluation of the effectiveness of the run-off/run-on control facilities.
- h) A summary of all Standard Observations for the reporting period required in Section A.4.d of this MRP.
- i) A summary of inspection, leak search, and repair of final covers on any closed landfill units in accordance with an approved final post-closure maintenance plan as required by Standard Closure and Post-Closure Maintenance Specifications G.26 through G.29 of the SPRRs.
- 2. **Annual Monitoring Report:** The Discharger shall submit an Annual Monitoring Report to the Central Valley Water Board by **30 April** covering the reporting period of the previous monitoring year. Each Annual Monitoring Report shall contain the following information:
 - a) All monitoring parameters shall be graphed to show historical trends at each monitoring point and background monitoring point, for all samples taken within at least the previous five calendar years. If a 5-year COC event was performed, than these parameters shall also be graphically presented. Each such graph shall plot the concentration of one or more constituents for the period of record for a given monitoring point or background monitoring point, at a scale appropriate to show trends or variations in water quality. The graphs shall plot each datum, rather than plotting mean values. Graphical analysis of monitoring data may be used to provide significant evidence of a release.

- b) An evaluation of the monitoring parameters with regards to the cation/anion balance, and a graphical presentation using a Stiff diagram, a Piper graph, or a Schoeller plot.
- c) All historical monitoring data for which there are detectable results, including data for the previous year, shall be submitted in tabular form in a digital file format such as a computer disk. The Central Valley Water Board regards the submittal of data in hard copy and in digital format as "...the form necessary for..." statistical analysis [Title 27, section 20420(h)], that facilitates periodic review by the Central Valley Water Board.
- d) Hydrographs of each well showing the elevation of groundwater with respect to the elevations of the top and bottom of the screened interval and the elevation of the pump intake. Hydrographs of each well shall be prepared quarterly and submitted annually.
- e) A comprehensive discussion of the compliance record, and the result of any corrective actions taken or planned which may be needed to bring the Discharger into full compliance with the waste discharge requirements.
- f) A written summary of the monitoring results, indicating any changes made or observed since the previous Annual Monitoring Report.
- g) Every five years, updated concentration limits for each monitoring parameter at each monitoring well based on the new data set.
- 3. Seep Reporting: The Discharger shall report by telephone any seepage from the disposal area immediately after it is discovered. A written report shall be filed with the Central Valley Water Board within seven days, containing at least the following information:
 - a) A map showing the location(s) of seepage;
 - b) An estimate of the flow rate:
 - A description of the nature of the discharge (e.g., all pertinent observations and analyses);
 - d) Verification that samples have been submitted for analyses of the Field Parameters and Monitoring Parameters listed in Table II of this MRP, and an estimated date that the results will be submitted to the Central Valley Water Board; and
 - e) Corrective measures underway or proposed, and corresponding time schedule.
- 4. **Annual Facility Inspection Reporting:** By **15 November** of each year, the Discharger shall submit a report describing the results of the inspection and the repair measures implemented, preparations for winter, and include photographs of any problem areas and the repairs. Refer to Section A.4.a of this MRP, above.

- 5. Major Storm Event Reporting: Following major storm events capable of causing damage or significant erosion, the Discharger immediately shall notify Central Valley Water Board staff of any damage or significant erosion upon discovery and report subsequent repairs within 14 days of completion of the repairs, including photographs of the problem and the repairs. Refer to Section A.4.b of this MRP, above.
- 6. **Survey and Iso-Settlement Map for Closed Landfills:** The Discharger shall conduct a survey and submit an iso-settlement map for each closed area of the landfill every five years pursuant to Title 27, section 21090(e). Refer to Section A.4.c of this MRP, above.
- 7. **Financial Assurances Report:** By **1 June** of each year, the Discharger shall submit a copy of the annual financial assurances report due to CalRecycle that updates the financial assurances for closure, post-closure maintenance, and corrective action. Refer to Financial Assurances Specifications E.1 through E.4 of the WDRs.

C. WATER QUALITY PROTECTION STANDARD AND COMPLIANCE PERIOD

1. Water Quality Protection Standard Report

For each waste management unit, the Water Quality Protection Standard shall consist of all COCs, the concentration limit for each constituent of concern, the verification retesting procedure to confirm measurably significant evidence of a release, the point of compliance, and all water quality monitoring points for each monitored medium.

The Water Quality Protection Standard for naturally occurring waste constituents consists of the COCs, the concentration limits, and the point of compliance and all monitoring points. The Water Quality Protection Standard shall be reviewed every five years and submitted for concurrence of the Regional Water Board staff.

The report shall:

- a. Identify all distinct bodies of surface and ground water that could be affected in the event of a release from a waste management unit or portion of a unit. This list shall include at least the uppermost aquifer and any permanent or ephemeral zones of perched groundwater underlying the facility.
- b. Include a map showing the monitoring points and background monitoring points for the surface water monitoring program, groundwater monitoring program, and the unsaturated zone

monitoring program. The map shall include the point of compliance in accordance with Title 27, section 20405.

- c. Evaluate the perennial direction(s) of groundwater movement within the uppermost groundwater zone(s).
- d. Include a proposed statistical method for calculating concentration limits for monitoring parameters and constituents of concern that are detected in 10% or greater of the background data (naturally-occurring constituents) using a statistical procedure from Title 27, section 20415(e)(8)(A-D)] or section 20415(e)(8)(E).
- e. Include a retesting procedure to confirm or deny measurably significant evidence of a release pursuant to Title 27, section 20415(e)(8)(E) and section 20420(j)(1-3).

The Water Quality Protection Standard shall be certified by a Californiaregistered civil engineer or geologist as meeting the requirements of Title 27. If subsequent sampling of the background monitoring point(s) indicates significant water quality changes due to either seasonal fluctuations or other reasons unrelated to waste management activities at the site, the Discharger may request modification of the Water Quality Protection Standard.

The Discharger proposed the methods for calculating concentration limits in the 1999 Water Quality Protection Standard Report. Intra-well comparison methods shall be used at all compliance wells for all monitoring parameters that are subject to data analysis under this order.

The Water Quality Protection Standard shall be reviewed every five years for each monitoring well using new and historical monitoring data, beginning with the 2018 Annual Report due 30 April 2019.

2. Monitoring Parameters

Monitoring parameters are a select group of constituents that are monitored during each monitoring event that are the waste constituents, reaction products, hazardous constituents, and physical parameters that provide a reliable indication of a release from a waste management unit. The monitoring parameters for all waste management units are those listed in Tables I through V for the specified monitored medium.

3. Constituents of Concern (COCs)

The COCs include a larger group of waste constituents, their reaction products, and hazardous constituents that are reasonably expected to be in or derived from waste contained in the waste management unit, and are required to be monitored every five years [Title 27, sections 20395 and 20420(g)]. The COCs for all waste management units at the facility are those listed in Tables I and II for the specified monitored medium, and Table IV. The Discharger shall monitor all COCs every five years, or more frequently as required in accordance with a Corrective Action Program. The last 5-year COC report was submitted to the Central Valley Water Board in the 2013 *Annual Monitoring Report*, and 5-year COCs are due to be monitored again in 2018.

4. Concentration Limits

For a naturally occurring constituent of concern, the concentration limit for each constituent of concern shall be determined as follows:

- a. By calculation in accordance with a statistical method pursuant to Title 27, section 20415(e)(8); or
- b. By an alternate statistical method meeting the requirements of Title 27, section 20415(e)(8)(E).

The Discharger proposed the methods for calculating concentration limits in the 1999 *Water Quality Protection Standard Report*. Intra-well comparison methods shall be used at all compliance wells for all monitoring parameters that are subject to data analysis under this order.

Initially, for each given monitoring parameter at a given monitoring well, the proposed background data set shall consist of all validated data from that compliance well for the previous sixteen monitoring events. Every five years, following the adoption of this Monitoring and Reporting Program, as part of the annual monitoring summary report [see 27CCR §20415(e)(14)], the Discharger shall add the newer data to the background data set for each well after validating (via a method approved by the Executive Officer) that the new data does not contain data indicating a statistically significant increase over the existing background data. The Discharger shall validate the proposed intra-well background data set as follows for each well (initially) or, subsequently, at a new well. The Discharger shall report the validated or updated background data set, for each well in the next scheduled monitoring report.

Any proposed increase or decrease in concentration limits for a constituent of concern or monitoring parameter shall be submitted in an updated Water Quality Protection Standard Report for approval by the Executive Officer. The initial background concentrations established for the Unit are contained in Table V.

5. Retesting Procedures for Confirming Evidence of a Release

If monitoring results indicate measurably significant evidence of a release, as described in Standard Monitoring Specification I.45 of the SPRRs, then:

- a. For analytes that are detected in less than 10% of the background samples (such as non-naturally occurring constituents), the Discharger shall use the non-statistical retesting procedure required in Standard Monitoring Specification I.46 of the SPRRs.
- b. For analytes that are detected in 10% or greater of the background samples (naturally occurring constituents), the Discharger shall use one of the statistical retesting procedure as required in Standard Monitoring Specification I.47 of the SPRRs.

6. Point of Compliance

The point of compliance for the water standard at each waste management unit is a vertical surface located at the hydraulically downgradient limit of the Unit that extends through the uppermost aquifer underlying the unit. The following are monitoring locations at the point of compliance:

Point of Compliance Monitoring Wells
LH1-04
LH1-06

7. Compliance Period

The compliance period for each waste management unit shall be the number of years equal to the active life of the unit plus the closure period. The compliance period is the minimum period during which the Discharger shall conduct a water quality monitoring program subsequent to a release from the waste management unit. The compliance period shall begin anew each time the Discharger initiates an evaluation monitoring program [Title 27, section 20410].

8. Monitoring Points

A monitoring point is a well, device, or location specified in the waste discharge requirements, which monitoring is conducted and at which the water quality protection standard applies. The monitoring points for each monitored medium are listed in Section A of this MRP.

MONITORING AND REPORTING PROGRAM R5-2016-0032 COUNTY OF KERN LOST HILLS SANITARY LANDFILL KERN COUNTY

D. TRANSMITTAL LETTER FOR ALL REPORTS

A transmittal letter explaining the essential points shall accompany each report. At a minimum, the transmittal letter shall identify any violations found since the last report was submitted, and if the violations were corrected. If no violations have occurred since the last submittal, this shall be stated in the transmittal letter. The transmittal letter shall also state that a discussion of any violations found since the last report was submitted, and a description of the actions taken or planned for correcting those violations, including any references to previously submitted time schedules, is contained in the accompanying report. The transmittal letter shall contain a statement by the discharger, or the discharger's authorized agent, under penalty of perjury, that to the best of the signer's knowledge the report is true, accurate, and complete.

The Discharger shall implement the above monitoring program on the effective date of this Program.

Ordered by:	Original Signed By:	
,	PAMELA C. CREEDON, Executive Officer	_
_	21 April 2016	
	(Date)	

TABLE I

GROUNDWATER DETECTION MONITORING PROGRAM

<u>Parameter</u>	<u>Units</u>	Sampling <u>Frequency</u>	Reporting Frequency
Field Parameters			
Groundwater Elevation Temperature Electrical Conductivity pH Turbidity	Ft. & 100ths, M.S.L. oF umhos/cm pH units Turbidity units	Quarterly Semiannual Semiannual Semiannual Semiannual	Annually Annually Annually Annually Annually
Monitoring Parameters			
Total Dissolved Solids (TDS) Chloride Carbonate Bicarbonate Nitrate - Nitrogen Sulfate Calcium Magnesium Potassium Sodium Volatile Organic Compounds (USEPA Method 8260B, short list, s	mg/L ¹ mg/L mg/L mg/L mg/L mg/L mg/L mg/L mg/L	Semiannual Semiannual Semiannual Semiannual Semiannual Semiannual Semiannual Semiannual Semiannual	Annually

5-Year Constituents of Concern (see Table IV)

Total Organic Carbon Inorganics (dissolved) Volatile Organic Compounds	mg/L ug/L ug/L	5 years 5 years 5 years	2018 and ev	ery 5 years
(USEPA Method 8260B, extended		- ,		
Semi-Volatile Organic Compounds	úg/L	5 years	63	()
(USEPA Method 8270C or D)	-			
Chlorophenoxy Herbicides	ug/L	5 years	43	69
(USEPA Method 8151A)				
Organophosphorus Compounds	ug/L	5 years	69	63
(USEPA Method 8141B)				

Milligrams per liter Micrograms per liter

TABLE II

LEACHATE SEEP MONITORING 1

Parameter	<u>Units</u>	Sampling <u>Frequency</u>	Reporting Frequency
Field Parameters			
Total Flow Flow Rate Electrical Conductivity pH	Gallons Gallons/Day umhos/cm pH units	Monthly Monthly Quarterly Quarterly	Annually Annually Annually Annually
Monitoring Parameters			
Total Dissolved Solids (TDS) mg/L Annually Chloride mg/L Annually Carbonate mg/L Annually Bicarbonate mg/L Annually Nitrate - Nitrogen mg/L Annually Sulfate mg/L Annually Calcium mg/L Annually Calcium mg/L Annually Magnesium mg/L Annually Potassium mg/L Annually Potassium mg/L Annually Sodium mg/L Annually Sodium mg/L Annually Volatile Organic Compounds ug/L Annually (USEPA Method 8260B, short list, see Table V)			Annually

Leachate seeps shall be sampled and analyzed for the Field and Monitoring Parameters in this table upon detection. The quantity of leachate shall be estimated and reported in gallons/day. Also, refer to Section B.3

TABLE III

MONITORING PARAMETERS FOR DETECTION MONITORING

Surrogates for Metallic Constituents:

pH
Total Dissolved Solids
Electrical Conductivity
Chloride
Sulfate
Nitrate nitrogen

Volatile Organic Compounds, short list:

USEPA Method 8260B

Acetone

Acrylonitrile

Benzene

Bromochloromethane

Bromodichloromethane

Bromoform (Tribromomethane)

Carbon disulfide

Carbon tetrachloride

Chlorobenzene

Chloroethane (Ethyl chloride)

Chloroform (Trichloromethane)

Dibromochloromethane (Chlorodibromomethane)

1,2-Dibromo-3-chloropropane (DBCP)

1,2-Dibromoethane (Ethylene dibromide; EDB)

o-Dichlorobenzene (1,2-Dichlorobenzene)

m-Dichlorobenzene (1,3-Dichlorobenzene)

p-Dichlorobenzene (1,4-Dichlorobenzene)

trans- I ,4-Dichloro-2-butene

Dichlorodifluoromethane (CFC-12)

1,1-Dichloroethane (Ethylidene chloride)

1,2-Dichloroethane (Ethylene dichloride)

1,1 -Dichloroethylene (1,1 -Dichloroethene; Vinylidene chloride)

cis- 1,2-Dichloroethylene (cis- 1,2-Dichloroethene)

trans-1,2-Dichloroethylene (trans-1,2-Dichloroethene)

1,2-Dichloropropane (Propylene dichloride)

cis- 1,3-Dichloropropene

trans- 1.3-Dichloropropene

Di-isopropylether (DIPE)

Ethanol

Ethyltertiary butyl ether

Ethylbenzene

2-Hexanone (Methyl butyl ketone)

Hexachlorobutadiene

Methyl bromide (Bromomethene)

Methyl chloride (Chloromethane)

MONITORING AND REPORTING PROGRAM R5-2016-0032 COUNTY OF KERN LOST HILLS SANITARY LANDFILL KERN COUNTY

TABLE III

MONITORING PARAMETERS FOR DETECTION MONITORING

Continued

Methylene bromide (Dibromomethane)

Methylene chloride (Dichloromethane)

Methyl ethyl ketone (MEK: 2-Butanone)

Methyl iodide (Iodomethane)

Methyl t-butyl ether

4-Methyl-2-pentanone (Methyl isobutylketone)

Naphthalene

Styrene

Tertiary amyl methyl ether

Tertiary butyl alcohol

1,1,1,2-Tetrachloroethane

1,1.2,2-Tetrachloroethane

Tetrachloroethylene (Tetrachloroethene; Perchloroethylene)

Toluene

1,2,4-Trichlorobenzene

1,1,1-Trichloroethane (Methylchloroform)

1,1,2-Trichloroethane

Trichloroethylene (Trichloroethene)

Trichlorofluoromethane (CFC- 11)

1,2,3-Trichloropropane

Vinyl acetate

Vinyl chloride

Xylenes

TABLE IV

5-YEAR COCs & APPROVED USEPA ANALYTICAL METHODS

Inorganics (dissolved):	USEPA Method
Aluminum	6010
Antimony	7041
Barium	6010
Beryllium	6010
Cadmium	7131A
Chromium	6010
Cobalt	6010
Copper	6010
Silver	6010
Tin	6010
Vanadium	6010
Zinc	6010
Iron	6010
Manganese	6010
Arsenic	7062
Lead	7421
Mercury	7470A
Nickel	7521
Selenium	7742
Thallium	7841
Cyanide	9010C
Sulfide	9030B

Volatile Organic Compounds, extended list:

USEPA Method 8260B

Acetone

Acetonitrile (Methyl cyanide)

Acrolein

Acrylonitrile

Allyl chloride (3-Chloropropene)

Benzene

Bromochloromethane (Chlorobromomethane)

Bromodichloromethane (Dibromochloromethane)

Bromoform (Tribromomethane)

Carbon disulfide

Carbon tetrachloride

Chlorobenzene

Chloroethane (Ethyl chloride)

Chloroform (Trichloromethane)

Chloroprene

Dibromochloromethane (Chlorodibromomethane)

1,2-Dibromo-3-chloropropane (DBCP)

1,2-Dibromoethane (Ethylene dibromide; EDB)

o-Dichlorobenzene (1,2-Dichlorobenzene)

TABLE IV

5-YEAR COCs & APPROVED USEPA ANALYTICAL METHODS Continued

m-Dichlorobenzene (1,3-Dichlorobenzene)

p-Dichlorobenzene (1,4-Dichlorobenzene)

trans- 1,4-Dichloro-2-butene

Dichlorodifluoromethane (CFC 12)

1,1 -Dichloroethane (Ethylidene chloride)

1,2-Dichloroethane (Ethylene dichloride)

1,1 -Dichloroethylene (1, I-Dichloroethene; Vinylidene chloride)

cis- I ,2-Dichloroethylene (cis- 1,2-Dichloroethene)

trans- I ,2-Dichloroethylene (trans- 1,2-Dichloroethene)

1,2-Dichloropropane (Propylene dichloride)

1,3-Dichloropropane (Trimethylene dichloride)

2,2-Dichloropropane (Isopropylidene chloride)

1,1 -Dichloropropene

cis- 1,3-Dichloropropene

trans- I ,3-Dichloropropene

Di-isopropylether (DIPE)

Ethanol

Ethyltertiary butyl ether

Ethylbenzene

Ethyl methacrylate

Hexachlorobutadiene

2-Hexanone (Methyl butyl ketone)

Isobutyl alcohol

Methacrylonitrile

Methyl bromide (Bromomethane)

Methyl chloride (Chloromethane)

Methyl ethyl ketone (MEK; 2-Butanone)

Methyl iodide (Iodomethane)

Methyl t-butyl ether

Methyl methacrylate

4-Methyl-2-pentanone (Methyl isobutyl ketone)

Methylene bromide (Dibromomethane)

Methylene chloride (Dichloromethane)

Naphthalene

Propionitrile (Ethyl cyanide)

Styrene

Tertiary amyl methyl ether

Tertiary butyl alcohol

1,1,1,2-Tetrachloroethane

1,1,2,2-Tetrachloroethane

Tetrachloroethylene (Tetrachloroethene; Perchloroethylene; PCE)

Toluene

1,2,4-Trichlorobenzene

1,1,1 -Trichloroethane (Methylchloroform)

1,1,2-Trichloroethane

Trichloroethylene (Trichloroethene; TCE)

Trichlorofluoromethane (CFC- 11)

TABLE IV

5-YEAR COCs & APPROVED USEPA ANALYTICAL METHODS

Continued

1,2,3-Trichloropropane

Vinyl acetate

Vinyl chloride (Chloroethene)

Xylene (total)

Semi-Volatile Organic Compounds:

USEPA Method 8270C or D - base, neutral, & acid extractables

Acenaphthene

Acenaphthylene

Acetophenone

2-Acetylaminofluorene (2-AAF)

Aldrin

4-Aminobiphenyl

Anthracene

Benzo[a]anthracene (Benzanthracene)

Benzo[b]fluoranthene

Benzo[k]fluoranthene

Benzo[g,h,i]perylene

Benzo[a]pyrene

Benzyl alcohol

Bis(2-ethylhexyl) phthalate

alpha-BHC

beta-BHC

delta-BHC

gamma-BHC (Lindane)

Bis(2-chloroethoxy)methane

Bis(2-chloroethyl) ether (Dichloroethyl ether)

Bis(2-chloro-1-methyethyl) ether (Bis(2-chloroisopropyl) ether; DCIP)

4-Bromophenyl phenyl ether

Butyl benzyl phthalate (Benzyl butyl phthalate)

Chlordane

p-Chloroaniline

Chlorobenzilate

p-Chloro-m-cresol (4-Chloro-3-methylphenol)

2-Chloronaphthalene

2-Chlorophenol

4-Chlorophenyl phenyl ether

Chrysene

o-Cresol (2-methylphenol)

m-Cresol (3-methylphenol)

p-Cresol (4-methylphenol)

4,4'-DDD

4,4'-DDE

4,4'-DDT

Diallate

TABLE IV

5-YEAR COCs & APPROVED USEPA ANALYTICAL METHODS

Continued

Dibenz[a,h]anthracene

Dibenzofuran

Di-n-butyl phthalate

3,3'-Dichlorobenzidine

2,4-Dichlorophenol

2,6-Dichlorophenol

Dieldrin

Diethyl phthalate

p-(Dimethylamino)azobenzene

7,12-Dimethylbenz[a]anthracene

3,3'-Dimethylbenzidine

2,4-Dimehtylphenol (m-Xylenol)

Dimethyl phthalate

m-Dinitrobenzene

4,6-Dinitro-o-cresol (4,6-Dinitro-2-methylphenol)

2,4-Dinitrophenol

2,4-Dinitrotoluene

2,6-Dinitrotoluene

Di-n-octyl phthalate

Diphenylamine

Endosulfan I

Endosulfan II

Endosulfan sulfate

Endrin

Endrin aldehyde

Ethyl methanesulfonate

Famphur

Fluoranthene

Fluorene

Heptachlor

Heptachlor epoxide

Hexachlorobenzene

Hexachlorocyclopentadiene

Hexachloroethane

Hexachloropropene

Indeno(1,2,3-c,d)pyrene

Isodrin

Isophorone

Isosafrole

Kepone

Methapyrilene

Methoxychlor

3-Methylcholanthrene

Methyl methanesulfonate

2-Methylnaphthalene

1,4-Naphthoguinone

1-Naphthylamine

TABLE IV

5-YEAR COCs & APPROVED USEPA ANALYTICAL METHODS

Continued

2-Naphthylamine

o-Nitroaniline (2-Nitroaniline)

m-Nitroaniline (3-Nitroaniline)

p-Nitroaniline (4-Nitroaniline)

Nitrobenzene

o-Nitrophenol (2-Nitrophenol)

p-Nitrophenol (4-Nitrophenol)

N-Nitrosodi-n-butylamine (Di-n-butylnitrosamine)

N-Nitrosodiethylamine (Diethylnitrosamine)

N-Nitrosodimethylamine (Dimethylnitrosamine)

N-Nitrosodiphenylamine (Diphenylnitrosamine)

N-Nitrosodipropylamine (N-Nitroso-N-dipropylamine; Di-n-propylnitrosamine)

N-Nitrosomethylethylamine (Methylethylnitrosamine)

N-Nitrosopiperidine

N-Nitrosospyrrolidine

5-Nitro-o-toluidine

Pentachlorobenzene

Pentachloronitrobenzene (PCNB)

Pentachlorophenol

Phenacetin

Phenanthrene

Phenol

p-Phenylenediamine

Polychlorinated biphenyls (PCBs; Aroclors)

Pronamide

Pyrene

Safrole

1,2,4,5-Tetrachlorobenzene

2,3,4,6-Tetrachlorophenol

o-Toluidine

Toxaphene

2,4,5-Trichlorophenol

0,0,0-Triethyl phosphorothioate

sym-Trinitrobenzene

MONITORING AND REPORTING PROGRAM R5-2016-0032 COUNTY OF KERN LOST HILLS SANITARY LANDFILL KERN COUNTY

TABLE IV

5-YEAR COCs & APPROVED USEPA ANALYTICAL METHODS

Continued

Chlorophenoxy Herbicides:

<u>USEPA Method 8151A</u> 2,4-D (2,4-Dichlorophenoxyacetic acid) Dinoseb (DNBP; 2-sec-Butyl-4,6-dinitrophenol) Silvex (2,4,5-Trichlorophenoxypropionic acid; 2,4,5-TP) 2,4,5-T (2,4,5-Trichlorophenoxyacetic acid)

Organophosphorus Compounds:

USEPA Method 8141B

Atrazine

Chlorpyrifos

0,0-Diethyl 0-2-pyrazinyl phosphorothioate (Thionazin)

Diazinon

Dimethoate

Disulfoton

Methyl parathion (Parathion methyl)

Parathion

Phorate

Simazine

TABLE V
WATER QUALITY PROTECTION STANDARD INITIAL CONCENTRATION LIMITS

Parameter	Units	Concentration Limits LH1-04 LH1-06	
Chloride	mg/L	795	795
Nitrate - Nitrogen	mg/L	0.1	0.1
Sulfate	mg/L	1553	1553
Total Dissolved Solids	mg/L	3730	3730
Aluminum	μg/L	250	250
Antimony	μg/L	100	100
Arsenic	μg/L	8.3	11
Barium	μg/L	27	27
Beryllium	μg/L	20	20
Cadmium	μg/L	10	10
Chromium	μg/L	71	71
Cobalt	μg/L	74	74
Copper	μg/L	20	20
Hexavalent Chromium	μg/L	2	2
Iron	μg/L	50	211
Lead	μg/L	19	19
Manganese	μg/L	183	620
Mercury	μg/L	0.2	0.2
Nickel	μg/L	50	50
Selenium	μg/L	3	3.2
Silver	μg/L	10	10
Thallium	μg/L	1	1
Tin	μg/L	15	15
Vanadium	μg/L	75	75
Zinc	μg/L	50	50
Carbonate	mg/L	2.6	2.6
Cyanide	μg/L	0.02	0.02
Sulfide	μg/L	0.1	0.1
Volatile Organic Constituents Semivolatile Organic	μg/L	MDL	MDL
Constituents	μg/L	MDL	MDL
Organophosphorous Constituents	μg/L	MDL	MDL
Chlorinated Herbicides	μg/L	MDL	MDL

CALIFORNIA REGIONAL WATER QUALITY CONTROL BOARD CENTRAL VALLEY REGION

STANDARD PROVISIONS AND REPORTING REQUIREMENTS FOR WASTE DISCHARGE REQUIREMENTS FOR

NONHAZARDOUS SOLID WASTE DISCHARGES REGULATED BY SUBTITLE D AND/OR TITLE 27 (40 C.F.R. section 258 and Title 27, § 20005 et seq.)

JANUARY 2012

TABLE OF CONTENTS

Section	on Pa	age
A.	APPLICABILITY	2
B.	TERMS AND CONDITIONS	2
C.	STANDARD PROHIBITIONS	4
D.	STANDARD DISCHARGE SPECIFICATIONS	5
E.	STANDARD FACILITY SPECIFICATIONS	6
F.	STANDARD CONSTRUCTION SPECIFICATIONS	8
G.	STANDARD CLOSURE AND POST-CLOSURE SPECIFICATIONS	11
H.	STANDARD FINANCIAL ASSURANCE PROVISIONS	15
l.	STANDARD MONITORING SPECIFICATIONS	15
J.	RESPONSE TO A RELEASE	25
K.	GENERAL PROVISIONS	27
L.	STORM WATER PROVISIONS	29

A. APPLICABILITY

- 1. These Standard Provisions and Reporting Requirements (SPRRs) are applicable to nonhazardous solid waste disposal sites that are regulated by the Central Valley Regional Water Quality Control Board (hereafter, Central Valley Water Board) pursuant to the provisions of California Code of Regulations, title 27 ("Title 27"), section 20005 et seq., and municipal solid waste (MSW) landfills that are subject to the Federal Subtitle D regulations contained in 40 Code of Federal Regulations section 258 (hereafter, "Subtitle D" or "40 C.F.R. § 258.XX") in accordance with State Water Resources Control Board (State Water Board) Resolution 93-62. The Subtitle D regulations are only applicable to MSW landfills and therefore any requirements in these SPRRs that are referenced as coming from Subtitle D are not applicable to non-MSW waste management units such as Class II surface impoundments, Class II waste piles, and non-MSW landfill units. All Subtitle D requirements in these SPRRs are referenced with "[40 C.F.R. § 258.XX]" after the requirement.
- 2. "Order," as used throughout this document, means the Waste Discharge Requirements (WDRs) to which these SPRRs are incorporated.
- 3. The requirements prescribed herein do not authorize the commission of any act causing injury to the property of another, and do not protect the Discharger from liabilities under federal, state, or local laws. This Order does not convey any property rights or exclusive privileges.
- 4. The provisions of this Order are severable. If any provision of this Order is held invalid, the remainder of this Order shall not be affected.
- 5. If there is any conflicting or contradictory language between the WDRs, the Monitoring and Reporting Program (MRP), or the SPRRs, then language in the WDRs shall govern over either the MRP or the SPRRs, and language in the MRP shall govern over the SPRRs.
- 6. If there is a site-specific need to change a requirement in these SPRRs for a particular landfill facility, the altered requirement shall be placed in the appropriate section of the WDRs and will supersede the corresponding SPRRs requirement. These SPRRs are standard and cannot be changed as part of the permit writing process or in response to comments, but they will be periodically updated on an as-needed basis.
- 7. Unless otherwise stated, all terms are as defined in Water Code section 13050 and in Title 27, section 20164.

B. TERMS AND CONDITIONS

1. Failure to comply with any waste discharge requirement, monitoring and reporting requirement, or Standard Provisions and Reporting Requirement, or

other order or prohibition issued, reissued, or amended by the Central Valley Water Board or the State Water Board, or intentionally or negligently discharging waste, or causing or permitting waste to be deposited where it is discharged into the waters of the state and creates a condition of pollution or nuisance, is a violation of this Order and the Water Code, which can result in the imposition of civil monetary liability [Wat. Code, § 13350(a)]

- 2. After notice and opportunity for a hearing, this Order may be terminated or modified for cause, including, but not limited to [Wat. Code, § 13381]:
 - a. Violation of any term or condition contained in this Order;
 - b. Obtaining this Order by misrepresentation, or failure to disclose fully all relevant facts;
 - c. A change in any condition that results in either a temporary or permanent need to reduce or eliminate the authorized discharge; or
 - d. A material change in the character, location, or volume of discharge.
- 3. Before initiating a new discharge or making a material change in the character, location, or volume of an existing discharge, the Discharger shall file a new report of waste discharge (ROWD), or other appropriate joint technical document (JTD), with the Central Valley Water Board [Wat. Code, § 13260(c) and § 13264(a)]. A material change includes, but is not limited to, the following:
 - a. An increase in area or depth to be used for solid waste disposal beyond that specified in waste discharge requirements;
 - b. A significant change in disposal method, location, or volume (e.g., change from land disposal to land treatment);
 - c. A change in the type of waste being accepted for disposal; or
 - d. A change to previously-approved liner systems or final cover systems that would eliminate components or reduce the engineering properties of components.
- 4. Representatives of the Central Valley Water Board may inspect the facilities to ascertain compliance with the waste discharge requirements. The inspection shall be made with the consent of the owner or possessor of the facilities or, if the consent is refused, with a duly issued warrant. However, in the event of an emergency affecting the public health or safety, an inspection may be made without consent or the issuance of a warrant [Wat. Code, §13267(c)].

- 5. The Central Valley Water Board will review this Order periodically and will revise these waste discharge requirements when necessary [Wat. Code, § 13263(e) and Title 27, § 21720(b)].
- 6. Except for material determined to be confidential in accordance with California law and regulations, all reports prepared in accordance with terms of this Order shall be available for public inspection at the offices of the Central Valley Water Board [Wat. Code, § 13267(b)]. Data on waste discharges, water quality, geology, and hydrogeology shall not be considered confidential.
- 7. A discharge of waste into the waters of the state is a privilege, not a right. No discharge of waste into waters of the state, whether or not the discharge is made pursuant to waste discharge requirements, shall create a vested right to continue the discharge [Wat. Code, § 13263(g)].
- 8. Technical and monitoring reports specified in this Order are requested pursuant to the Water Code [§13267(b)]. Failure to furnish the reports by the specified deadlines or falsifying information in the reports, are misdemeanors that may be liable civilly in accordance with §13268(b) of the Water Code [Wat. Code, §13268(a)].

C. STANDARD PROHIBITIONS

- The discharge of liquid or semi-solid waste (waste containing less than 50 percent solids) is prohibited, except for the following when proposed in the ROWD/JTD and approved by this Order:
 - a. Dewatered sewage or water treatment sludge as described in Title 27, section 20220(c) provided it is discharged above a composite liner with a leachate collection and removal system (LCRS) [Title 27, § 20200(d)(3)].
 - b. Leachate and/or landfill gas condensate that is returned to the composite-lined waste management unit (with an LCRS) from which it came [Title 27, § 20340(g) and 40 C.F.R. § 258.28].
- 2. The discharge of wastes which have the potential to reduce or impair the integrity of containment structures or which, if commingled with other wastes in the waste management unit, could produce violent reaction, heat or pressure, fire or explosion, toxic by-products, or reaction products, which, in turn:
 - a. require a higher level of containment than provided by the unit; or
 - b. are 'restricted wastes'; or
 - c. impair the integrity of containment structures;

is prohibited [Title 27, § 20200(b)].

- 3. The discharge of wastes outside of a waste management unit or portions of a unit specifically designed for their containment is prohibited.
- 4. The discharge of solid waste containing free liquid or which may contain liquid in excess of the moisture holding capacity as a result of waste management operations, compaction or settlement is prohibited.
- 5. The discharge of waste to a closed landfill unit is prohibited.
- 6. The discharge of waste constituents to the unsaturated zone or to groundwater is prohibited.
- 7. The discharge of solid or liquid waste or leachate to surface waters, surface water drainage courses, or groundwater is prohibited.

D. STANDARD DISCHARGE SPECIFICATIONS

- The Discharger is responsible for accurate characterization of wastes, including a determination of whether or not wastes will be compatible with containment features and other wastes at the waste management unit and whether or not the wastes are required to be managed as a hazardous waste [Title 27, § 20200(c)] or designated waste [Title 27, § 20210].
- Leachate and landfill gas condensate collected from a waste management unit shall be discharged to the unit from which it came, or discharged to an appropriate waste management unit in accordance with Title 27 and in a manner consistent with the waste classification of the liquid [Title 27, § 20200(d) and § 20340(g)].
- 3. The discharge of leachate or landfill gas condensate is restricted to those portions of a waste management unit that has a composite liner system and LCRS meeting the Federal Subtitle D requirements [40 C.F.R. § 258.28].
- 4. Leachate and condensate returned to a composite-lined landfill unit (when approved by this Order) shall be discharged and managed such that it does not cause instability of the waste, does not cause leachate seeps, does not generate additional landfill gas that is not extracted from the landfill by an active landfill gas extraction system, does not cause contaminants to enter surface water runoff, and does not cause leachate volumes to exceed the maximum capacity of the LCRS.
- 5. Any discharge of waste outside the portion of the landfill that was already covered with waste as of the landfill unit's respective Federal Deadline constitutes a "lateral expansion" and requires the installation of an approved composite liner system and LCRS [40 C.F.R. § 258.40(b)].

- Wastes shall be discharged only into waste management units specifically designed for their containment and/or treatment, as described in this Order.
- 7. The discharge shall remain within the designated disposal area at all times.
- 8. The discharge of waste shall not cause a nuisance condition [Wat. Code, § 13050(m)].

E. STANDARD FACILITY SPECIFICATIONS

- All waste management units shall be designed, constructed, and operated to ensure that wastes, including leachate, will be a minimum of 5 feet above the highest anticipated elevation of underlying groundwater [Title 27, § 20240(c)], including the capillary fringe.
- 2. Surface and subsurface drainage from outside of a waste management unit shall be diverted from the unit [Title 27, § 20365(e)].
- 3. Interim cover is daily and intermediate cover [Title 27, § 20750(a)]. Interim cover over wastes discharged to a landfill shall be designed and constructed to minimize percolation of liquids through the wastes [Title 27, § 20705(b)].
- 4. Intermediate cover consisting of compacted earthen material of at least twelve (12) inches shall be placed on all surfaces of the fill where no additional solid waste will be deposited within **180 days** [Title 27, § 20700(a)].
- 5. During wet weather conditions, the facility shall be operated and graded to minimize leachate generation.
- 6. The Discharger shall **immediately** notify the Central Valley Water Board staff of any slope failure occurring at a waste management unit. Any failure which threatens the integrity of containment features or the waste management unit shall be promptly corrected in accordance with an approved method [Title 27, § 21710(c)(2)].
- 7. The Discharger shall **immediately** notify Central Valley Water Board staff of any flooding, unpermitted discharge of waste off-site or outside of waste management units, equipment failure, or other change in site conditions which could impair the integrity of waste or leachate containment facilities or precipitation and drainage control structures.
- 8. The Discharger shall limit water used for facility maintenance within landfill areas to the minimum amount necessary for dust control and construction.
- The Discharger shall maintain in good working order any facility, control system, or monitoring device installed to achieve compliance with the waste discharge requirements.

- 10. The Discharger shall lock all groundwater monitoring wells with a lock on the well cap or monitoring well box. All monitoring devices shall be clearly labeled with their designation including all monitoring wells, LCRS risers, and lysimeter risers and shall be easily accessible for required monitoring by authorized personnel. Each monitoring device shall be clearly visible and be protected from damage by equipment or vehicles.
- 11. The Discharger shall ensure that methane and other landfill gases are adequately vented, removed from landfill units, or otherwise controlled to prevent the danger of adverse health effects, nuisance conditions, degradation, or the impairment of the beneficial uses of surface water or groundwater due to migration through the unsaturated zone.
- 12. The Discharger shall maintain the depth of the fluid in the sump of each landfill unit at the minimum needed for efficient pump operation (the depth at which the pump turns on given the pump intake height and maximum pump cycle frequency).
- 13. The depth of fluid on the landfill liner shall not exceed **30 centimeters** (cm) [40 C.F.R. § 258.40(a)(2)]. This regulation is interpreted by the Central Valley Water Board to exclude the leachate sump. The Discharger shall **immediately** notify the Central Valley Water Board staff by telephone, and follow up in writing within **seven** days if monitoring reveals that the depth of fluid on any portion of the liner (excluding the sump) exceeds 30 cm (approximately 12 inches). The written notification shall include a timetable for remedial or corrective action necessary to achieve compliance with the leachate depth limitation.
- 14. Each LCRS shall be tested at least annually to demonstrate proper operation. The results of the tests shall be compared with earlier tests made under comparable conditions [Title 27, § 20340(d)].
- 15. The Discharger shall maintain a *Storm Water Pollution Prevention Plan* and *Monitoring Program and Reporting Requirements* in accordance with State Water Board Order No. 97-03-DWQ (or most recent general industrial storm water permit), or retain all storm water on-site.
- Internal site drainage from surface or subsurface sources shall not contact or percolate through wastes.
- 17. New MSW landfill units or lateral expansions of existing units shall not be sited in a "wetland" [as defined in 40 C.F.R. § 232.29(r)] unless there is no practical alternative; steps have been taken to assure no net loss of wetland; the landfill unit will not degrade the wetland; the unit will not jeopardize threatened or endangered species or produce adverse modification of a critical habitat or violate any requirement of the Marine Protection, Research, and Sanctuaries Act of 1972 [40 C.F.R. § 258.12].

F. STANDARD CONSTRUCTION SPECIFICATIONS

- The Discharger shall submit for review and approval at least 90 days prior to proposed construction, design plans and specifications for new landfill modules that include the following:
 - a. Detailed construction drawings showing all required liner system components, the LCRS, leachate sump, unsaturated zone monitoring system, any proposed landfill gas monitoring and extraction points, and access to the LCRS for required annual testing.
 - b. A Construction Quality Assurance (CQA) Plan prepared by a California-registered civil engineer or certified engineering geologist, and that meets the requirements of Title 27, section 20324.
 - c. A geotechnical evaluation of the area soils, evaluating their use as the base layer or reference to the location of this information in the ROWD/JTD [Title 27, § 21750(f)(4)].
 - d. Information about the seismic design of the proposed new module (or reference to the location of this information in the ROWD/JTD) in accordance with Title 27, section 20370.
 - e. A revised water quality monitoring plan for groundwater detection monitoring (or information showing the existing plan is adequate) in accordance with Title 27, section 20415.
 - f. An Operation Plan (or reference to the location of this information in the ROWD/JTD) meeting the requirements of Title 27, section 21760(b).
- 2. All containment structures shall be designed by, and construction shall be supervised by, a California registered civil engineer or a certified engineering geologist, and shall be certified by that individual as meeting the prescriptive standards, or approved engineered alternative design, in accordance with this Order prior to waste discharge.
- 3. The Discharger shall not proceed with construction until the construction plans, specifications, and all applicable construction quality assurance plans have been approved. Waste management units shall receive a final inspection and approval of the construction by Central Valley Water Board staff before use of the unit commences [Title 27, § 20310(e)].
- 4. Any report, or any amendment or revision of a report, that proposes a design or design change that might affect a waste management unit's containment features or monitoring systems shall be approved by a California registered civil engineer or a certified engineering geologist [Title 27, § 21710(d)].

- 5. Materials used in containment structures shall have appropriate chemical and physical properties to ensure that such structures do not fail to contain waste because of pressure gradients, physical contact with waste or leachate, chemical reactions with soil or rock, climatic conditions, the stress of installation, or because of the stress of daily operations [Title 27, § 20320(a)].
- 6. Waste management units and their respective containment structures shall be designed and constructed to limit, to the greatest extent possible, ponding, infiltration, inundation, erosion, slope failure, washout, and overtopping [Title 27, § 20365(a)].
- 7. The Discharger shall design storm water conveyance systems for Class III units for a 100-year, 24-hour storm event, and shall design storm water conveyance systems for Class II units for a 1,000-year, 24-hour storm event [Title 27, § 21750(e)(3)].
- 8. All Class III landfill units shall be designed to withstand the maximum probable earthquake and Class II waste management units shall be designed to withstand maximum credible earthquake without damage to the foundation or to the structures that control leachate, or surface drainage, or erosion, or gas [Title 27, § 20370(a)].
- The Discharger shall perform stability analyses that include components to demonstrate the integrity of the landfill foundation, final slopes, and containment systems under both static and dynamic conditions throughout the landfill's life including the closure period and post-closure maintenance period [Title 27, § 21750(f)(5)].
- 10. New waste management units and expansions of existing units shall not be located on a known Holocene fault [Title 27, § 20260(d)].
- 11. Liners shall be designed and constructed to contain the fluid, including landfill gas, waste, and leachate [Title 27, § 20330(a)].
- 12. Hydraulic conductivities shall be determined primarily by appropriate field test methods in accordance with accepted civil engineering practice. The results of laboratory tests with both water and leachate, and field tests with water, shall be compared to evaluate how the field permeabilities will be affected by leachate. It is acceptable for the Discharger to use appropriate compaction tests in conjunction with laboratory hydraulic conductivity tests to determine field permeabilities as long as a reasonable number of field hydraulic conductivity tests are also conducted [Title 27, § 20320(c)].
- 13. Hydraulic conductivities specified for containment structures other than the final cover shall be relative to the fluids (leachate) to be contained. Hydraulic conductivities for the final cover shall be relative to water [Title 27, § 20320(b)].

- 14. A test pad for each barrier layer and final cover shall be constructed in a manner duplicating the field construction. Test pad construction methods, with the designated equipment, shall be used to determine if the specified density/moisture-content/hydraulic conductivity relationships determined in the laboratory can be achieved in the field with the compaction equipment to be used and at the specified lift thickness [Title 27, § 20324(g)(1)(A)].
- 15. Performance requirements for geosynthetic membranes shall include, but are not limited to, a need to limit infiltration of water, to the greatest extent possible; a need to control landfill gas emissions; mechanical compatibility with stresses caused by equipment traffic, and for final covers the result of differential settlement over time and durability throughout the post-closure maintenance period [Title 27, § 20324(i)(1)].
- 16. The Discharger shall ensure proper preparation of the subgrade for any liner system that includes a GCL so as to provide a smooth surface that is free from rocks, sticks, or other debris that could damage or otherwise limit the performance of the GCL.
- 17. The Discharger shall propose an electronic leak location survey of the top liner for any new landfill module in the construction quality assurance plan unless the Discharger demonstrates that a leak location survey is not needed.
- 18. Leachate collection and removal systems are required for Class II landfills and surface impoundments, MSW landfills, and for Class III landfills which have a liner or which accept sewage or water treatment sludge [Title 27, § 20340(a)].
- 19. All new landfill units or lateral expansions of existing units that require a LCRS shall have a blanket-type LCRS that covers the bottom of the unit and extends as far up the sides as possible. The LCRS shall be of sufficient strength and thickness to prevent collapse under the pressures exerted by overlying wastes, waste cover materials, and by any equipment used at the unit [Title 27, § 20340(e)].
- 20. The LCRS shall be designed, constructed, maintained, and operated to collect and remove twice the maximum anticipated daily volume of leachate from the waste management unit [Title 27, § 20340(b)].
- 21. Leachate collection and removal systems shall be designed and operated to function without clogging through the scheduled closure of the landfill unit and during the post-closure maintenance period.
- 22. The LCRS shall be designed to maintain the depth of fluid over any portion of the LCRS of no greater than 30 cm [40 C.F.R. § 258.40(a)(2)], excluding the leachate sump. The leachate sump, leachate removal pump, and pump controls shall be designed and set to maintain a fluid depth no greater than the minimum needed for efficient pump operation [Title 27, § 20340(c)].

- 23. All construction of liner systems and final cover systems shall be performed in accordance with a Construction Quality Assurance Plan certified by a registered civil engineer or a certified engineering geologist [Title 27, § 20323].
- 24. The Construction Quality Assurance program shall be supervised by a registered civil engineer or a certified engineering geologist who shall be designated the CQA officer [Title 27, § 20324(b)(2)].
- 25. The Discharger shall ensure that a third party independent of both the Discharger and the construction contractor performs all of the construction quality assurance monitoring and testing during the construction of a liner system.
- 26. The Discharger shall notify Central Valley Water Board staff at least **14 days** prior to commencing field construction activities including construction of a new lined cell or module, construction of a final cover, or any other construction that requires Central Valley Water Board staff approval under this Order.
- 27. The Discharger shall submit for review and approval at least **60 days** prior to proposed discharge, final documentation required in Title 27 Section 20324(d)(1)(C) following the completion of construction of a new lined landfill module. The report shall be certified by a registered civil engineer or a certified engineering geologist and include a statement that the liner system was constructed in accordance with the approved design plans and specifications, the CQA Plan, the requirements of the WDRs, and that it meets the performance goals of Title 27. The report shall contain sufficient information and test results to verify that construction was in accordance with the design plans and specifications, the construction quality assurance plan, and the performance goals of Title 27.
- 28. The Discharger shall not discharge waste onto a newly constructed liner system until the final documentation report has been reviewed and an acceptance letter has been received.
- 29. Prior to placement of waste in a new landfill unit, the Discharger shall monitor any pan lysimeter for the unit that has received enough rainfall to flood the LCRS sump. If liquid is detected in the pan lysimeter, the Discharger shall verify that the liquid is not from a leak in the primary liner system before waste can be accepted to the new module.

G. STANDARD CLOSURE AND POST-CLOSURE SPECIFICATIONS

 The Discharger shall submit a final or partial final closure and post-closure maintenance plan at least two years prior to the anticipated date of closure [Title 27, § 21780(d)(1)].

- 2. The Discharger shall notify the Central Valley Water Board in writing that a landfill unit or portion of a unit is to be closed either at the same time that the California Department of Resources Recycling and Recovery (CalRecycle) is notified or **180 days** prior to beginning any final closure activities, whichever is sooner [Title 27, § 21710(c)(5)(A)]. The notice shall include a statement that all closure activities will conform to the most recently approved final or partial final closure plan and that the plan provides for site closure in compliance with all applicable federal and state regulations [Title 27, § 21710(c)(5)(C)].
- Initiation of closure activities shall begin within 30 days of final waste receipt, or within one year of receipt of most recent waste if additional capacity remains [40 C.F.R. § 258.60(f)].
- 4. Closure activities shall be completed within **180 days** of the beginning of closure activities unless an extension is granted by the Executive Officer [40 C.F.R. § 258.60(g)].
- 5. The Discharger shall carry out both mandatory closure and normal closure of a waste management unit or a portion of a unit in accordance with a closure and post-closure maintenance plan approved by the Central Valley Water Board [Title 27, § 20950(a)(1)] through the issuance of closure waste discharge requirements.
- 6. The Discharger shall notify the Central Valley Water Board that a preliminary closure and post-closure maintenance plan has been prepared and placed in the operating record by the date of initial receipt of waste at any new MSW landfill unit or lateral expansion of any existing unit [40 C.F.R. § 258.60(d)]. This notification shall be included in the cover letter transmitting the preliminary closure and post-closure maintenance plan.
- 7. In addition to the applicable provisions of Title 27, the preliminary closure and/or the post-closure maintenance plans for MSW landfill units shall include the following:
 - a. A description of the steps necessary to close all MSW landfill units at any point during their active life in accordance with the cover design requirements [40 C.F.R. § 258.60(c)];
 - An estimate of the largest area of the landfill unit(s) ever requiring a final cover at any time during the active life of the unit(s)
 [40 C.F.R. § 258.60(c)(2)];
 - c. An estimate of the maximum inventory of wastes ever on-site over the active life of the waste management facility [40 C.F.R. § 258.60(c)(3)]; and
 - d. A schedule for completing all activities necessary to satisfy the closure criteria in 40 C.F.R. section 258.60 [40 C.F.R. § 258.60(c)(4)].

- 8. The final closure and post-closure maintenance plan for the waste management unit shall include at least the following: an itemized cost analysis, closure schedule, any proposed final treatment procedures, map, changes to the unit description presented in the most recent ROWD, federal requirements for a MSW facility, land use of the closed unit, and a construction quality assurance plan [Title 27, § 21769(c) & (d)].
- Closure of each waste management unit shall be under the direct supervision of a registered civil engineer or certified engineering geologist [Title 27, § 20950(b)].
- 10. The final cover of closed landfills shall be designed, graded, and maintained to prevent ponding and soil erosion due to high run-off velocities [Title 27, § 21090(b)(1)(A)].
- 11. The final grading design shall be designed and approved by a registered civil engineer or certified engineering geologist [Title 27, § 21090(b)(1)(C)].
- 12. All final cover designs shall include a minimum 1-foot thick erosion resistant layer [Title 27, § 21090(a)(3)(A)].
- 13. The Discharger shall close the landfill with minimum 15-foot wide benches every 50 vertical feet [Title 27, § 21090(a)].
- 14. Final cover slopes shall not be steeper than a horizontal to vertical ratio of one and three quarters to one and designs having any slopes steeper than a horizontal to vertical ratio of three to one, or having a geosynthetic component, shall have these aspects of their design specifically supported in the slope stability report required in Title 27, section 21750(f)(5) [Title 27, § 21090(a)].
- 15. For any portions of the final cover installed after July 18, 1997, for which the Central Valley Water Board has not approved a slope and foundation stability report on or before that date, the Discharger shall meet the requirements of Title 27, section 21750(f)(5) [Title 27, § 21090(a)(6)].
- 16. Areas with slopes greater than ten percent, surface drainage courses, and areas subject to erosion by wind or water shall be designed and constructed to prevent such erosion [Title 27, § 21090(b)(2)].
- 17. The Discharger shall design storm water conveyance systems for closed Class III units for a 100-year, 24-hour storm event, and shall design storm water conveyance systems for closed Class II units for a 1,000-year, 24-hour storm event [Title 27, § 21750(e)(3)].
- 18. Closed landfill units shall be provided with at least two permanent surveying monuments, installed by a licensed land surveyor or by a registered civil engineer, from which the location and elevation of all wastes, containment

- structures, and monitoring facilities can be determined throughout the post-closure maintenance period [Title 27, § 20950(d)].
- 19. Following closure of any MSW landfill units, the Discharger shall notify the Executive Officer that the deed to the landfill facility property, or some other instrument that is normally examined during a title search, has been recorded and a copy placed in the operating record. The notation on the deed shall in perpetuity notify any potential purchaser of the property that the land has been used as a landfill facility and that use of the land is restricted to the planned use described in the post-closure maintenance plan [Title 27, § 20515(a)(4) and §21170, and 40 C.F.R. § 258.60(i)].
- 20. Construction or repair of the final cover system's low-hydraulic conductivity layer is to be carried out in accordance with an approved construction quality assurance plan [Title 27, § 21090(b)(1)(E)].
- 21. The Discharger shall incorporate into the closure and post-closure maintenance plan a cover-integrity monitoring and maintenance program which includes at least the following: a periodic leak search, periodic identification of other problem areas, prompt cover repair, and vegetation maintenance [Title 27, § 21090(a)(4)].
- 22. The Discharger shall complete a final cover survey upon completion of closure activities for that portion of the landfill. The final cover surveys shall include an initial survey and map [Title 27, § 21090(e)(1). Every **five years**, the Discharger shall conduct a survey of the closed landfill cover and submit an iso-settlement map accurately depicting the estimated total change in elevation of each portion of the final cover's low-hydraulic-conductivity layer [Title 27, § 21090(e)(2)].
- 23. Within **30 days** of completion of <u>all</u> closure activities, the Discharger shall certify that all closure activities were performed in accordance with the most recently approved final closure plan and CQA Plan, and in accordance with all applicable regulations. The Discharger shall also certify that closed landfill units shall be maintained in accordance with and approved post-closure maintenance plan [Title 27, § 21710(c)(6)].
- 24. Within **180 days** of completion of closure construction activities, the Discharger shall submit final documentation of closure, including the Certification of Closure. The closure documents shall include a final construction quality assurance report and any other documents necessary to support the certification [Title 27, § 21880].
- 25. The post-closure maintenance period shall continue until the Central Valley Water Board determines that wastes remaining in the landfill unit(s) no longer pose a threat to water quality [Title 27, § 20950(a)(1)].

- 26. The Discharger shall conduct a periodic leak search to monitor of the integrity of the final cover in accordance with the schedule in the approved final post-closure maintenance plan [Title 27, § 21090(a)(4)(A)].
- 27. The Discharger shall periodically inspect and identify problems with the final cover including areas that require replanting, erosion, areas lacking free drainage, areas damaged by equipment operations, and localized areas identified in the required five-year iso-settlement survey [Title 27, § 21090(a)(4)(B)].
- 28. The Discharger shall repair the cover promptly in accordance with a cover repair plan to be included in the final post-closure maintenance plan [Title 27, § 21090(a)(4)(C)].
- 29. Throughout the post-closure maintenance period, the Discharger shall maintain the structural integrity and effectiveness of all containment structures, maintain the final cover as necessary to correct the effects of settlement and other adverse factors, continue to operate the LCRS as long as leachate is generated and detected, maintain the monitoring systems, prevent erosion and related damage of the final cover due to drainage, and protect and maintain surveyed monuments [Title 27, § 21090(c)].
- 30. Post-closure maintenance shall be conducted for a minimum period of **30 years** or until the waste no longer poses a threat to environmental quality, whichever is greater [Title 27, § 21180(a) and Title 27, § 21900(a)].

H. STANDARD FINANCIAL ASSURANCE PROVISIONS

- 1. The Discharger shall establish an irrevocable fund for closure and postclosure maintenance to ensure closure and post-closure maintenance of each classified unit in accordance with an approved closure and post-closure maintenance plan [Title 27, § 20950(f) and § 22207(a)].
- 2. The Discharger shall obtain and maintain assurances of financial responsibility for initiating and completing corrective action for all known and reasonably foreseeable releases from the waste management unit [Title 27, §20380(b), § 22221, and § 22222].

I. STANDARD MONITORING SPECIFICATIONS

 The water quality monitoring program shall include appropriate and consistent sampling and analytical procedures and methods designed to ensure that monitoring results provide a reliable indication of water quality at all monitoring points and background monitoring points [Title 27, § 20415(e)(4) and 40 C.F.R. § 258.53(b)].

- 2. All monitoring systems shall be designed and certified by a registered geologist or a registered civil engineer [Title 27, § 20415(e)(1)].
- 3. All monitoring wells shall be cased and constructed in a manner that maintains the integrity of the monitoring well bore hole and prevents the bore hole from acting as a conduit for contaminant transport [Title 27, § 20415(b)(4)(A)].
- 4. All sample chemical analyses of any material shall be performed by a laboratory certified by the California Department of Health Services [Wat. Code, § 13176(a)].
- 5. A Detection Monitoring Program for a new landfill facility shall be installed, operational, and one year of monitoring data collected from background monitoring points prior to the discharge of wastes [Title 27, § 20415(e)(6)].
- Background for water samples or soil-pore gas samples shall be represented by the data from all samples taken from applicable background monitoring points during that reporting period (at least one sample from each background monitoring point).
- 7. The Discharger shall submit for approval, establish, and maintain an approved Sample Collection and Analysis Plan. The Sample Collection and Analysis Plan shall at a minimum include:
 - a. Sample collection procedures describing purging techniques, sampling equipment, and decontamination of sampling equipment;
 - b. Sample preservation information and shipment procedures;
 - c. Sample analytical methods and procedures;
 - d. Sample quality assurance/quality control (QA/QC) procedures;
 - e. Chain of Custody control; and
 - f. Sample analysis information including sample preparation techniques to avoid matrix interferences, method detection limits (MDLs), practical quantitation limits (PQLs) and reporting limits (RLs), and procedures for reporting trace results between the MDL and PQL.

If required by the Executive Officer, the Discharger shall modify the Sample Collection and Analysis Plan to conform with this Order.

8. For any given monitored medium, the samples taken from all monitoring points and background monitoring points to satisfy the data analysis requirements for a given reporting period shall all be taken **within a span not to exceed 30 days**, unless a longer time period is approved, and shall be taken in a manner that

ensures sample independence to the greatest extent feasible. Specific methods of collection and analysis must be identified. Sample collection, storage, and analysis shall be performed according to the most recent version of USEPA Methods, such as the latest editions, as applicable, of: (1) Methods for the Analysis of Organics in Water and Wastewater (USEPA 600 Series), (2) Test Methods for Evaluating Solid Waste (SW-846, latest edition), and (3) Methods for Chemical Analysis of Water and Wastes (USEPA 600/4-79-020), and in accordance with the approved Sample Collection and Analysis Plan. Appropriate sample preparation techniques shall be used to minimize matrix interferences.

- 9. If methods other than USEPA-approved methods or Standard Methods are used, or there is a proposed alternant USEPA method than the one listed in the MRP, the proposed methodology shall be submitted for review and approval prior to use, including information showing its equivalence to the required method.
- 10. The methods of analysis and the detection limits used must be appropriate for the expected concentrations. For the monitoring of any constituent or parameter that is found in concentrations which produce more than 90% non-numerical determinations (i.e., "trace" or "ND") in data from background monitoring points for that medium, the analytical method having the lowest MDL shall be selected from among those methods which would provide valid results in light of any matrix effects or interferences.
- 11. The laboratory reporting limit (RL) for all reported monitoring data shall be set no greater than the practical quantitation limit (PQL).
- 12. "Trace" results results falling between the MDL and the PQL shall be reported as such, and shall be accompanied both by the estimated MDL and PQL values for that analytical run.
- 13. Laboratory data shall not be altered or revised by the Discharger. If the Discharger observes potential lab errors, it shall identify the issue in the monitoring report and shall describe steps that will be taken to prevent similar errors in the future.
- 14. MDLs and PQLs shall be derived by the laboratory for each analytical procedure, according to State of California laboratory accreditation procedures. These MDLs and PQLs shall reflect the detection and quantitation capabilities of the specific analytical procedure and equipment used by the lab, rather than simply being quoted from USEPA analytical method manuals. In relatively interference-free water, laboratory-derived MDLs and PQLs are expected to closely agree with published USEPA MDLs and PQLs. MDLs and PQLs shall be reported.

- 15. If the laboratory suspects that, due to a change in matrix or other effects, the true detection limit or quantitation limit for a particular analytical run differs significantly from the laboratory-derived MDL/PQL values, the results shall be flagged in the laboratory report accordingly, along with estimates of the detection limit and quantitation limit actually achieved. The MDL shall always be calculated such that it represents the lowest achievable concentration associated with a 99% reliability of a nonzero result. The PQL shall always be calculated such that it represents the lowest constituent concentration at which a numerical value can be assigned with reasonable certainty that it represents the constituent's actual concentration in the sample. Normally, PQLs should be set equal to the concentration of the lowest standard used to calibrate the analytical procedure.
- 16. All QA/QC data shall be reported, along with the sample results to which they apply, including the method, equipment, analytical detection and quantitation limits, the percent recovery, an explanation for any recovery that falls outside the QC limits, the results of equipment and method blanks, the results of spiked and surrogate samples, the frequency of quality control analysis, and the name and signature of a responsible person from the laboratory. Sample results shall be reported unadjusted for blank results or spike recoveries. In cases where contaminants are detected in QA/QC samples (i.e., field, trip, or lab blanks), the accompanying sample results shall be appropriately flagged, but the analytical results shall not be adjusted.
- 17. Unknown chromatographic peaks shall be reported, flagged, and tracked for potential comparison to subsequent unknown peaks that may be observed in future sampling events. Identification of unknown chromatographic peaks that recur in subsequent sampling events may be required.
- 18. The sampling interval of each monitoring well shall be appropriately screened and fitted with an appropriate filter pack to enable collection of representative groundwater samples [Title 27, § 20415(b)(4)(B)]. Groundwater samples shall not be field-filtered prior to laboratory analysis [40 C.F.R. § 258.53(b)]. Groundwater samples needing filtering (e.g., samples to be analyzed for dissolved metals) shall be filtered by the laboratory prior to analysis.
- 19. Groundwater elevations shall be measured in each well immediately prior to purging, each time groundwater is sampled. The owner or operator shall determine the rate and direction of groundwater flow each time groundwater is sampled. Groundwater elevations in wells which monitor the same waste management area shall be measured within a period of time short enough to avoid temporal variations in groundwater flow which could preclude accurate determination of groundwater flow rate and direction [40 C.F.R. § 258.53(d)].
- 20. Monitoring wells, piezometers, and other measurement, sampling, and analytical devices must be operated and maintained so that they perform to design

specifications throughout the life of the monitoring program [40 C.F.R. § 258.51(c)(2)]. Monitoring devices that cannot be operated and maintained to perform to design specifications shall be replaced after review and approval of a report (i.e., work plan) for the proposed replacement devices.

- 21. All borings are to be logged during drilling under the direct supervision of a registered geologist or registered civil engineer with expertise in stratigraphic well logging [Title 27, § 20415(e)(2)].
- 22. Soils are to be described according to the Unified Soil Classification System [Title 27, § 20415(e)(2)(A)]. Rock is to be described in a manner appropriate for the purpose of the investigation [Title 27, § 20415(e)(2)(B)].
- 23. The Discharger shall submit a work plan for review and approval at least **60 days** prior to installation or abandonment of groundwater monitoring wells.
- 24. The Discharger shall provide Central Valley Water Board staff a minimum of **one week** notification prior to commencing any field activities related to the installation or abandonment of monitoring devices.
- 25. The water quality protection standard shall consist of the constituents of concern (COC), concentration limits, and the point of compliance. The water quality protection standard shall apply during the active life of the waste management unit, closure period, post-closure maintenance period, and any compliance period under Title 27, section 20410 [Title 27, § 20390].
- 26. The point of compliance at which the water quality protection standard applies is a vertical surface located at the hydraulically downgradient limit of the waste management unit that extends through the uppermost aquifer underlying the unit [Title 27, § 20405).
- 27. The compliance period is the minimum period of time during which the Discharger shall conduct a water quality monitoring program and is the number of years equal to the active life of the waste management unit plus the closure period [Title 27, § 20410(a)].
- 28. The groundwater monitoring system shall include a sufficient number of monitoring points, installed at appropriate locations, to yield groundwater samples from the uppermost aquifer that represent the quality of groundwater that has not been affected by a release from the waste management unit [Title 27, § 20415(b)(1)(A)].
- 29. The Detection Monitoring Program shall include a sufficient number of monitoring points, installed at appropriate locations and depths to yield groundwater samples from the uppermost aquifer that represent the quality of

- groundwater passing the point of compliance to allow the detection of a release from the waste management unit [Title 27, § 20415(b)(1)(B)1.].
- 30. Additional monitoring points shall be added as necessary to provide the best assurance of the **earliest possible detection** of a release from the waste management unit [Title 27, § 20415(b)(1)(B)2.].
- 31. The Detection Monitoring Program shall also include a sufficient number of monitoring points installed at appropriate depths and locations to yield groundwater samples from other aquifers or perched zones not already monitored to provide the **earliest possible detection** of a release from the waste management unit [Title 27, § 20415(b)(1)(B)3. and 4., and §20420(b)].
- 32. A surface water monitoring system shall be established to monitor each surface water body that could be affected by a release from the waste management unit [Title 27, § 20415(c)].
- 33. An unsaturated zone monitoring system shall be established for each waste management unit [Title 27, § 20415(d)].
- 34. The Discharger shall notify Central Valley Water Board staff within **seven days** if fluid is detected in a previously dry LCRS, unsaturated zone monitoring system, or if a progressive increase is detected in the volume of fluid in a LCRS [Title 27, § 21710(c)(3)].
- 35. Driller's logs for all monitoring wells shall to be submitted to the Central Valley Water Board and the Department of Water Resources [Wat. Code, § 13751 and Title 27, § 20415(b)(3)].
- 36. Groundwater elevation, temperature, electrical conductivity, turbidity, and pH are to be accurately measured at each well each time groundwater is sampled [Title 27, § 21415(e)(13)].
- 37. The groundwater flow rate and direction in the uppermost aquifer and in any zones of perched water and in any additional portions of the zone of saturation being monitored shall be determined at least quarterly [Title 27, § 20415(e)(15)].
- 38. The Discharger shall graph all analytical data from each monitoring point and background monitoring point and shall submit the graphs to the Central Valley Water Board annually [Title 27, § 20415(e)(14)].
- 39. For each waste management unit, the Discharger shall collect all data necessary for selecting appropriate data analysis methods for establishing background values for each constituent of concern and for each monitoring parameter [Title 27, § 20420(c)]. The Discharger shall propose a data analysis method that includes a detailed description of the criteria to be used for

- determining "measurably significant" (as defined in Title 27, section 20164) evidence of a release from the waste management unit and determining compliance with the water quality protection standard [Title 27, § 20415(e)(6) and (7)].
- 40. For statistical analysis of data, the Discharger shall use one of the methods described in Title 27, section 20415(e)(8)(A)-(E). A non-statistical data analysis method can be used if the method can achieve the goal of the particular monitoring program at least as well as the most appropriate statistical method [Title 27, § 20415(e)(8)]. The Discharger shall use a statistical or nonstatistical data analysis method that complies with Title 27, section 20415(e)(7, 8, 9, and 10), to compare the concentration of each constituent of concern or monitoring parameter with its respective background concentration to determine whether there has been a measurably significant evidence of a release from the waste management unit. For any given monitoring point at which a given constituent has already exhibited a measurably significant indication of a release at that monitoring point, the Discharger may propose to monitor the constituent, at that well, using a concentration-versus-time plot.
- 41. The Discharger may propose an alternate statistical method [to the methods listed under Title 27, section 20415(e)(8)(A-D)] in accordance with Title 27, section 20415(e)(8)(E), for review and approval.
- 42. The statistical method shall account for data below the practical quantitation limit (PQL) with one or more statistical procedures that are protective of human health and the environment. Any PQL validated pursuant to Title 27, section 20415(e)(7) that is used in the statistical method shall be the lowest concentration (or value) that can be reliably achieved within limits of precision and accuracy specified in the WDRs or an approved Sample Collection and Analysis Plan for routine laboratory operating conditions that are available to the facility. The Discharger's technical report (Sample Collection and Analysis Plan and/or Water Quality Protection Standard Report), pursuant to Title 27, section 20415(e)(7), shall consider the PQLs listed in Appendix IX to Chapter 14 of Division 4.5 of Title 22, CCR, for guidance when specifying limits of precision and accuracy. For any given constituent monitored at a background or downgradient monitoring point, an indication that falls between the MDL and the PQL for that constituent (hereinafter called a "trace" detection) shall be identified and used in appropriate statistical or non-statistical tests. Nevertheless, for a statistical method that is compatible with the proportion of censored data (trace and ND indications) in the data set, the Discharger can use the laboratory's concentration estimates in the trace range (if available) for statistical analysis, in order to increase the statistical power by decreasing the number of "ties".
- 43. The water quality protection standard for organic compounds which are not naturally occurring and not detected in background groundwater samples shall

- be taken as the detection limit of the analytical method used (e.g., USEPA methods 8260 and 8270).
- 44. Alternate statistical procedures may be used for determining the significance of analytical results for common laboratory contaminants (i.e., methylene chloride, acetone, diethylhexyl phthalate, and di-n-octyl phthalate) if part of an approved water quality protection standard. Nevertheless, analytical results involving detection of these analytes in any background or downgradient sample shall be reported and flagged for easy reference by Central Valley Water Board staff.
- 45. Confirmation of Measurably Significant Evidence of a Release. Whenever a constituent is detected at a detection monitoring point at a concentration that exceeds the concentration limit from the water quality protection standard, the Discharger shall conduct verification sampling to confirm if the exceedance is due to a release or if it is a false-positive (unless previous monitoring has already confirmed a release for that constituent at that monitoring point). An exceedance of the concentration limit from the water quality protection standard is considered measurably significant evidence of a release that must be either confirmed or denied. There are two separate verification testing procedures:
 - Standard Monitoring Specification I.46 provides the procedure for analytes that are detected in less than 10% of the background samples such as nonnaturally occurring constituents like volatile organic compounds; and
 - b. Standard Monitoring Specification I.47 provides the procedure for analytes that are detected in 10% or greater of the background samples such as naturally occurring constituents like chloride.
- 46. Verification Procedure for Analytes Detected in Less than 10% of Background Samples. The Discharger shall use the following non-statistical method for all analytes that are detected in less than 10% of the background samples. The non-statistical method shall be implemented as follows:
 - a. Initial Determination of Measurably Significant Evidence of a Release. Identify each analyte in the current detection monitoring point sample that exceeds either its respective MDL or PQL, and for which a release has not been previously confirmed. The Discharger shall conclude that the exceedance provides a preliminary indication of a release or a change in the nature or extent of the release, at that monitoring point, if either:
 - The data contains two or more analytes that equal or exceed their respective MDLs; or
 - 2) The data contains one or more analyte that equals or exceeds its PQL.

- b. **Discrete Retest** [Title 27, § 20415(e)(8)(E) and § 20420(j)(1-3)]:
 - 1) In the event that the Discharger or Central Valley Water Board staff concludes (pursuant to paragraph I.46.a., above) that there is a preliminary indication of a release, then the Discharger shall **immediately** notify Central Valley Water Board staff by phone or e-mail and, within 30 days of such indication, shall collect two new (retest) samples from the monitoring point where the release is preliminarily indicated and analyze them for the constituents that caused the need for the retest.
 - 2) Confirmation of a Release. As soon as the retest data are available, the Discharger shall conclude that measurably significant evidence of a release is confirmed if (not including the original sample) two or more analytes equal or exceed their respective MDLs or if one or more analyte equals or exceeds its PQL. The Discharger shall then:
 - a) Immediately verbally notify the Central Valley Water Board whether or not the retest confirmed measurably significant evidence of a release for the analyte at the monitoring point, and follow up with written notification submitted by certified mail within seven days of the verbal notification; and
 - b) Carry out the requirements of Section J, **RESPONSE TO A RELEASE** if a release has been confirmed.
 - c) Add any five-year analyte that is confirmed per this method to the monitoring parameter list such that it is monitored during each regular monitoring event.
- 47. Verification Procedure for Analytes Detected in 10% or Greater of the Background Samples. The Discharger shall use either a statistical or non-statistical method pursuant to Title 27, section 20415(e)(8)(E) for all analytes that are detected in 10% or greater of the background samples. The Discharger shall use one of the statistical methods required in Title 27, section 20415(e)(8)(E) unless another method has been proposed by the Discharger in a Water Quality Protection Standard Report (or equivalent report) and approved by the Central Valley Water Board in a Monitoring and Reporting Program pursuant to Title 27, section 20415(e)(8)(A-D)] or section 20415(e)(8)(E). The method shall be implemented as follows:
 - a. Initial Determination of Measurably Significant Evidence of a Release. The Discharger shall compare the value reported by the laboratory for each analyte to the statistically-derived concentration limit from the most recent report (Annual Monitoring Report or Water Quality Protection Standard Report) that uses the approved statistical procedure. If the value exceeds the concentration limit for that constituent, the Discharger shall conclude that there in measurably significant evidence of a release [Title 27, § 20420(i)].

- b. **Retest Method** [Title 27, § 20415(e)(8)(E) and § 20420(j)(1-3)].
 - 1) In the event that the Discharger or Central Valley Water Board staff concludes (pursuant to paragraph I.47.a., above) that there is a preliminary indication of a release, then the Discharger shall immediately notify Central Valley Water Board staff by phone or e-mail and, within 30 days [Title 27, § 20415(e)(3)] of such indication, the Discharger shall implement a verification procedure/retest option, in accordance with Title 27, sections 20415(e)(8)(E) and 20420(j)(2). The verification procedure shall include either a single "composite" retest (i.e., a statistical analysis that augments and reanalyzes the data from the monitoring point that indicated a release) or shall consist of at least two "discrete" retests (i.e., statistical analyses each of which analyzes only newly-acquired data from the monitoring point that indicated a release) [Title 27. § 20415(e)(8)(E)]. The Discharger may use an alternate method previously approved by the Central Valley Water Board and included in the Monitoring and Reporting Program. The verification procedure shall comply with the requirements of Title 27, section 20415(e)(8)(E) in addition to the performance standards of Title 27, section 20415(e)(9). The retest samples shall be collected from the monitoring point where the release is preliminarily indicated and shall be analyzed for the constituents that caused the need for the retest. For any indicated monitoring parameter or constituent of concern, if the retest results of one or more of the retest data suites confirm the original indication, the Discharger shall conclude that measurably significant evidence of a release has been confirmed.
 - 2) Confirmation of a Release. As soon as the retest data are available, the Discharger shall evaluate the results pursuant to paragraph I.47.b.1, above and shall:
 - a) Immediately verbally notify the Central Valley Water Board whether
 or not the retest confirmed measurably significant evidence of a
 release for the analyte at the monitoring point, and follow up with
 written notification submitted by certified mail within seven days of
 the verbal notification; and
 - b) Carry out the requirements of Section J, **RESPONSE TO A RELEASE** if a release has been confirmed.
 - c) Add any five-year analyte that is confirmed per this method to the monitoring parameter list such that it is monitored during each regular monitoring event.
- 48. **Physical Evidence of a Release**. If the Discharger determines that there is a significant **physical** evidence of a release, the Discharger shall immediately

verbally notify Central Valley Water Board staff and provide written notification **by certified mail within 7 days** of such determination, and within **90 days** shall submit an amended report of waste discharge to establish an Evaluation Monitoring Program [Title 27, § 20385(a)(3) and § 20420(l)(1) & (2)].

J. RESPONSE TO A RELEASE

- Measurably Significant Evidence of a Release Has Been Confirmed. If the Discharger has confirmed that there is measurably significant evidence of a release from a waste management unit pursuant to Standard Monitoring Specification I.46 or I.47, then the Discharger shall:
 - a. **Immediately** sample all monitoring points in the affected medium at that waste management unit and determine the concentration of all monitoring parameters and constituents of concern for comparison with established concentration limits. Because this constituent of concern scan does not involve statistical testing, the Discharger will need to collect and analyze only a single water sample from each monitoring point in the affected medium [Title 27, § 20420(k)(1)].
 - b. **Within 14 days** of confirming measurably significant evidence of a release, the Discharger shall (for releases from MSW landfill units) notify all persons who own the land or reside on the land that directly overlies any portion of the plume of contamination if contaminants have migrated off-site if indicated by sampling of detection monitoring wells [40 C.F.R. § 258.55(g)(1)(iii)].
 - c. Within 90 days of confirming measurably significant evidence of a release, the Discharger shall submit an amended report of waste discharge to establish an Evaluation Monitoring Program meeting the requirements of Title 27, sections 20420(k)(5)(A-D), including but not limited to the results of sampling pursuant to paragraph J.1.a, above. The Evaluation Monitoring Program shall be designed for the collection and analysis of all data necessary to assess the nature and extent of the release and to determine the spatial distribution and concentration of each constituent throughout the zone affected by the release [Title 27, § 20420(k)(5) and § 20425(b)]. For releases from MSW landfill units, the Evaluation Monitoring Program shall also include any additional proposals necessary to comply with 40 C.F.R. § 258.55, particularly the additional monitoring well required by 40 C.F.R. § 258.55(g)(1)(ii).
 - d. Within 180 days of confirming measurably significant evidence of a release, the Discharger shall submit to the Central Valley Water Board an initial engineering feasibility study for a Corrective Action Program necessary to meet the requirements of Title 27, section 20430. At a minimum, the initial engineering feasibility study shall contain a detailed

description of the corrective action measures that could be taken to achieve background concentrations for all constituents of concern [Title 27, § 20420(k)(6)].

- If the Discharger confirms that there is measurably significant evidence of a release from the waste management unit at any monitoring point, the Discharger may attempt to demonstrate that a source other than the waste management unit caused the evidence of a release or that the evidence is an artifact caused by an error in sampling, analysis, or statistical evaluation or by natural variation in groundwater, surface water, or the unsaturated zone. The Discharger may make a demonstration pursuant to Title 27, section 20420(k)(7) in addition to or in lieu of submitting both an amended report of waste discharge or an engineering feasibility study; however, the Discharger is not relieved of the requirements and due dates of Title 27, sections 20420(k)(6) & (7) unless Central Valley Water Board staff agree that the demonstration successfully shows that a source other than the waste management unit caused the evidence of a release or that the evidence resulted from error in sampling, analysis, or statistical evaluation or from natural variation in groundwater, surface water, or the unsaturated zone. In order to make this demonstration, the Discharger shall notify the Central Valley Water Board by certified mail of the intent to make the demonstration within seven days of determining measurably significant evidence of a release, and shall submit a report within 90 days of determining measurably significant evidence of a release [Title 27, § 20420(k)(7)].
- f. **Within 90 days** of the date that the Evaluation Monitoring Program from paragraph J.1.c is approved (the date is it established), the Discharger shall complete and submit the following:
 - i) Results and Assessment for the Evaluation Monitoring Program. A report with the results and assessment based on the approved Evaluation Monitoring Program [Title 27, § 20425(b)].
 - ii) **Updated Engineering Feasibility Study.** An <u>updated</u> engineering feasibility study for corrective action based on the data collected to delineate the release and data from the ongoing monitoring program required under Title 27, section 20425(e) [Title 27, § 20425(c)].
 - iii) Amended ROWD for a Corrective Action Program. An amended report of waste discharge to establish a Corrective Action Program meeting the requirements of Title 27, section 20430 based on the data collected to delineate the release and based on the updated engineering feasibility study [Title 27, § 20425(d)].

g. The Discharger shall (for releases from MSW landfill units) discuss the results of the updated engineering feasibility study, prior to the final selection of a remedy, in a public meeting with interested and affected parties [40 C.F.R. § 258.56(d)].

K. GENERAL PROVISIONS

- 1. In the event the Discharger does not comply or will be unable to comply with any prohibition or limitation of this Order for any reason, the Discharger shall notify the appropriate Central Valley Water Board office by telephone as soon as it or its agents have knowledge of such noncompliance or potential for noncompliance, and shall confirm this notification in writing within two weeks. The written notification shall state the nature, time, and cause of noncompliance, and shall describe the measures being taken to prevent recurrences and shall include a timetable for corrective actions.
- 2. All reports and transmittal letters shall be signed by persons identified below:
 - a. For a corporation: by a principal executive officer of at least the level of senior vice-president.
 - b. For a partnership or sole proprietorship: by a general partner or the proprietor.
 - c. For a municipality, state, federal or other public agency: by either a principal executive officer or ranking elected or appointed official.
 - d. A duly authorized representative of a person designated in a, b or c above if:
 - 1) The authorization is made in writing by a person described in a, b, or c of this provision;
 - 2) The authorization specifies either an individual or a position having responsibility for the overall operation of the regulated facility or activity, such as the position of plant manager, operator of a Unit, superintendent, or position of equivalent responsibility (a duly authorized representative may thus be either a named individual or any individual occupying a named position); and
 - The written authorization is submitted to the Central Valley Water Board.

- e. Any person signing a document under this Section shall make the following certification:
 - "I certify under penalty of law that I have personally examined and am familiar with the information submitted in this document and all attachments and that, based on my inquiry of those individuals immediately responsible for obtaining the information, I believe that the information is true, accurate, and complete. I am aware that there are significant penalties for submitting false information, including the possibility of fine and imprisonment."
- 3. The Discharger shall take all reasonable steps to minimize any adverse impact to the waters of the State resulting from noncompliance with this Order. Such steps shall include accelerated or additional monitoring as necessary to determine the nature, extent, and impact of the noncompliance.
- 4. The owner of the waste management facility shall have the continuing responsibility to assure protection of waters of the state from discharged wastes and from gases and leachate generated by discharged waste during the active life, closure, and post-closure maintenance period of the waste management units and during subsequent use of the property for other purposes.
- 5. The fact that it would have been necessary to halt or reduce the permitted activity in order to maintain compliance with this Order shall not be regarded as a defense for the Discharger's violations of this Order.
- 6. The Discharger shall notify the Central Valley Water Board of a material change in; the types, quantity, or concentrations of wastes discharged; site operations and features; or proposed closure procedures, including changes in cost estimates. This notification shall be given a reasonable time before the changes are made or become effective. No changes shall be made without Central Valley Water Board approval following authorization for closure pursuant to the site Notification of Closure [Title 27, § 21710(a)(4)].
- 7. The Discharger shall maintain legible records of the volume and type of each waste discharged at each waste management unit or portion of a unit, and the manner and location of discharge. Such records shall be maintained by the Discharger until the beginning of the post-closure maintenance period. These records shall be on forms approved by the State Water Board or Central Valley Water Board and shall be maintained at the waste management facility until the beginning of the post-closure maintenance period. These records shall be available for review by representatives of the State Water Board or Central Valley Water Board at any time during normal business hours. At the beginning of the post-closure maintenance period, copies of these records shall be sent to the Central Valley Water Board [Title 27, § 21720(f)].
- 8. In the event of any change in landowner or the operator of the waste management facility, the Discharger shall notify the succeeding owner or

- operator in writing of the existence of this Order. A copy of that notification shall be sent to the Central Valley Water Board.
- 9. In the event of any change of ownership or responsibility for construction, operation, closure, or post-closure maintenance of the waste discharge facilities described in this Order, the Discharger shall notify the Central Valley Water Board prior to the effective date of the change and shall include a statement by the new Discharger that construction, operation, closure, or post-closure maintenance will be in compliance with this Order and any revisions thereof [Title 27, § 21710(c)(1)].
- 10. To assume ownership or operation under this Order, the succeeding owner or operator must apply in writing to the Central Valley Water Board requesting transfer of the Order within 14 days of assuming ownership or operation of this facility. The request must contain the requesting entity's full legal name, the State of incorporation if a corporation, the name and address and telephone number of the persons responsible for contact with the Central Valley Water Board, and a statement. The statement shall comply with the signatory requirements contained in General Provision K.2 and state that the new owner or operator assumes full responsibility for compliance with this Order. Failure to submit the request shall be considered a discharge without requirements, a violation of the Water Code. Transfer of this Order shall be approved or disapproved by the Central Valley Water Board.

L. STORM WATER PROVISIONS

- 1. New and existing Class III landfills shall be designed, constructed, operated, and maintained to prevent inundation or washout due to floods with a 100-year return period [Title 27, § 20260(c)].
- 2. New and existing Class II landfills shall be designed, constructed, operated, and maintained to prevent inundation or washout due to floods with a 100-year return period [Title 27, § 20250(c)].
- The Discharger shall design storm water conveyance systems for Class III units for a 100-year, 24-hour storm event, and shall design storm water conveyance systems for Class II units for a 1,000-year, 24-hour storm event [Title 27, § 21750(e)(3)].
- 4. MSW landfills located in a 100-year floodplain shall demonstrate that the landfill unit will not restrict the flow of the 100-year flood, reduce the temporary water storage capacity of the floodplain, or result in washout of solid waste so as to pose a hazard to human health or the environment [40 C.F.R. § 258.11(a)].
- 5. Waste management units and their respective containment structures shall be designed and constructed to limit, to the greatest extent possible, ponding,

- infiltration, inundation, erosion, slope failure, washout, and overtopping under the precipitation conditions for the unit [Title 27, § 20365(a)].
- Precipitation on landfills or waste piles which is not diverted by covers or drainage control systems shall be collected and managed through the LCRS, which shall be designed and constructed to accommodate the precipitation conditions for each class unit [Title 27, § 20365(b)].
- 7. Diversion and drainage facilities shall be designed, constructed, and maintained to [Title 27, § 20365(c)]:
 - a. accommodate the anticipated volume of precipitation and peak flows from surface runoff and under the precipitation conditions for the waste management unit:
 - b. effectively divert sheet flow runoff laterally, via the shortest distance, into the drainage and collection facilities;
 - c. prevent surface erosion;
 - d. control and intercept run-on, in order to isolate uncontaminated surface waters from water that might have come into contact with waste;
 - e. take into account:
 - for closed waste management units and for closed portions of units, the expected final contours of the closed unit, including its planned drainage pattern;
 - ii) for operating portions of waste management units other than surface impoundments, the unit's drainage pattern at any given time;
 - iii) the possible effects of the waste management unit's drainage pattern on and by the regional watershed;
 - iv) the design capacity of drainage systems of downstream and adjacent properties by providing for the gradual release of retained water downstream in a manner which does not exceed the expected peak flow rate at the point of discharge if there were no waste management facility; and
 - f. preserve the system's function. The Discharger shall periodically remove accumulated sediment from the sedimentation or detention basins as needed to preserve the design capacity of the system.
- 8. Collection and holding facilities associated with precipitation and drainage control systems shall be emptied immediately following each storm or otherwise managed to maintain the design capacity of the system [Title 27, § 20365(d)].

- 9. Surface and subsurface drainage from outside of a waste management unit shall be diverted from the unit [Title 27, § 20365(e)].
- 10. Cover materials shall be graded to divert precipitation from the waste management unit, to prevent ponding of surface water over wastes, and to resist erosion as a result of precipitation [Title 27, § 20365(f)].
- 11. Any drainage layer in the final cover shall be designed and constructed to intersect with the final drainage system for the waste management unit in a manner promoting free drainage from all portions of the drainage layer [Title 27, §20365(f)].

INFORMATION SHEET

WASTE DISCHARGE ORDER R5-2016-0032 COUNTY OF KERN POST-CLOSURE MAINTENANCE LOST HILLS SANITARY LANDFILL KERN COUNTY

The County of Kern owns and maintains the Lost Hills Sanitary Landfill, located approximately five miles northwest of Lost Hills. The 547-acre facility contains one unlined waste management unit (WMU) covering 6.7 acres. The WMU started operating under solid waste facility permit in 1972. In 2001, waste disposal at the site ceased and a transfer station operated until it was closed in 2003. Construction of final cover system was completed in 2011.

On 14 June 2001, the Central Valley Water Board adopted Order No. 5-01-161 in which the landfill WMU was classified as a Class III landfill for the discharge of non-hazardous waste, municipal solid waste. This Order continues to classify the landfill unit as Class III units in accordance with Title 27, California Code of Regulations, section 20005 et seq. (Title 27). On 5 May 2006, the Central Valley Water Board adopted Waste Discharge Requirements WDRs) Order No. R5-2006-0046, revising WDRs Order No. 5-01-161 and implementing Closure and Post-Closure Maintenance requirements for the facility. These WDRs update the waste discharge requirements for continued post-closure maintenance of the facility and were developed in accordance with an administrative policy of periodic review designed to incorporate revisions to Title 27 and policies adopted thereunder. The last revision of this Order was in 2006, 10 years ago.

The site is near the western edge of the San Joaquin Valley. The climate is semi-arid, with hot, dry summers and cool winters. The average annual precipitation is 5.95 inches per year and the mean pan evaporation is 57.06 inches per year. The site is not within a 100-year floodplain according to FEMA maps.

Land uses within one mile of the facility include the Class III, H.M. Holloway Surface Mine and Landfill Project to the north and Lost Hills Oil Field to the east. The remaining surrounding areas to the west and south consist of undeveloped property that is used for grazing. There are no municipal, domestic, industrial, or agricultural groundwater supply wells within one mile of the site. Groundwater monitoring wells are located within one mile of the facility to the north at the H.M. Holloway Surface Mine and Landfill Project. Petroleum production wells exist approximately one-half mile east of the facility. No surface springs or other sources of groundwater supply have been observed.

The WMU is underlain by a thick sequence of unconsolidated to poorly consolidated soils dominated by silts, clayey sand, gypsum, and low-to-medium plasticity clays. The measured hydraulic conductivity of the native soils underlying the WMU ranges between $1x10^{-6}$ and $1x10^{-5}$ centimeters per second (cm/s).

KERN COUNTY

The San Andreas Fault Zone is located approximately 22 miles west of the landfill. The magnitude of the maximum probable earthquake is 8.25. The peak horizontal ground acceleration at the site would be 0.234g.

Surface drainage is toward an unnamed ephemeral creek in the Lost Hills in the Antelope Plain Hydrologic Area (558.60) of the Tulare Lake Basin. The first encountered groundwater is about 100 to 105 feet below the native ground surface. Groundwater elevations range from 314 feet to 315 feet MSL. The groundwater is unconfined. The depth to groundwater does not fluctuate significantly on a seasonal basis. Monitoring data indicates background groundwater quality has an electrical conductivity ranging between 4,500 and 6,000 micromhos/cm. Based on 2nd Semi-Annual 2015 Monitoring Report, the total dissolved solids ranged between 3,600 and 4,700 mg/l. The groundwater detection monitoring system consists of three monitoring wells. Monitoring well LH1-03 is used to collect background water quality data and monitoring wells LH1-04 and LH1-06 are used to collect water quality data at the point of compliance. The direction of groundwater flow varies seasonally and periodically flows southwest and south. Based on 2nd Semi-Annual 2015 Monitoring Report, the estimated average groundwater gradient is approximately 0.0025 feet per foot.

The Discharger proposed the methods for calculating concentration limits in the 1999 *Water Quality Protection Standard Report*. Intra-well comparison methods shall be used at all compliance wells for all monitoring parameters that are subject to data analysis under this order. The non-statistical analysis of VOCs indicated no VOCs detections in groundwater samples. No current WQPS concentration limits were exceeded in compliance wells during the 2nd semi-annual 2015 monitoring event for the routine groundwater monitoring constituents and parameters, though the concentration of chloride has exhibited a long-term increasing trend in samples from background groundwater monitoring well LH1-03.

The Discharger demonstrated that an evapo-transpirative (ET) cover utilizing soil from a nearby borrow source would be an appropriate engineered alternative to the prescriptive design. An engineered alternative final cover system for the WMU was completed in 2011 and consists of a minimum of two-foot thick ET vegetative layer. The Discharger demonstrated that the ET cover to be consistent with the performance goals of Title 27 and affords equivalent protection against water quality impairment. A pan lysimeter was constructed in the northwest area of the top deck to monitor potential percolation through the ET cover.

Pursuant to Title 27, section 21090(e)(1), a survey of the final cover was conducted for later comparison with iso-settlement surveys and required to be conducted every five years. The Discharger shall produce an iso-settlement map accurately depicting the estimated total change in elevation of each portion of the final ET cover.

The action to revise waste discharge requirements for this existing facility is exempt from the provisions of the California Environmental Quality Act (CEQA), Public Resource Code §21000, et seq., and the CEQA guidelines, in accordance with Title 14, CCR, §15301.