FINDING OF EMERGENCY

Executive Summary

The Sacramento-San Joaquin Delta (Bay-Delta) watershed, California, and the entire western United States are facing a significant drought in the wake of one of the driest periods on record, driven by climate change and extreme hydrologic conditions over the past two years. Water supply in many parts of California, including the Mill Creek and Deer Creek watersheds, is insufficient to meet a significant portion of water demands, including ecological needs. Addressing the severe water shortage in the Mill Creek and Deer Creek watersheds requires urgent action to ensure water supplies are and will remain available to meet minimum instream flows for fish and to prevent the inefficient irrigation of domestic lawns.

The Mill Creek and Deer Creek watersheds are tributaries to the Sacramento River located in Tehama County, and the watersheds support multiple self-sustaining natural populations of anadromous salmonids. These watersheds have been identified as high-priority tributaries for the protection and recovery of wild populations of Central Valley spring-run Chinook salmon (CV SR salmon) which are listed as threatened under the federal Endangered Species Act (ESA) and the California ESA, and California Central Valley steelhead (CCV steelhead) which are listed as threatened under the federal ESA. NMFS and CDFW have recognized that protecting and restoring these populations as significant to the recovery of these threatened species. As a result of low winter precipitation for the second straight year, hydrologic conditions are very dry in the Sacramento Valley and immediate action is needed to protect threatened fish species in Mill and Deer Creeks.

The State Water Resources Control Board (State Water Board) finds that an emergency exists due to severe drought conditions. Immediate action is needed to prevent the unreasonable use of water diverted from priority water bodies that provide habitat for threatened and endangered species in light of limited water availability during the drought. The State Water Board will need to curtail water diversions in order of water right priority, except to the extent water is needed for minimum human health and safety needs, when natural flows decrease so that water is available to provide minimum flows for migration of state and federally listed fish in the two Sacramento River tributaries, Mill Creek and Deer Creek. Local cooperative solutions or voluntary agreements that provide equivalent protections for sensitive fisheries may be implemented as an alternative to the proposed emergency regulation. Additionally, it is necessary to prohibit an existing practice of excessive water application for lawn irrigation, in light of the need for water for other economic and ecological uses in this severe drought.

This document makes findings and provides evidence of the emergency drought conditions in Mill Creek and Deer Creek watersheds, the State Water Board's response to the drought conditions in these watersheds (including outreach on voluntary efforts and on the proposed regulation), and status of CV SR salmon and CCV steelhead. It further makes findings and provides evidence regarding the need for the emergency regulation, which includes an overview of the water rights framework, the need for emergency protective minimum fishery flows, descriptions of the watersheds, and need to limit inefficient water uses during current drought conditions. The document's informative digest section summarizes existing laws and regulations and provides a policy overview and discussion of the effect of the proposed regulation. The document concludes with a list of information relied upon, statements on CEQA exemption, and a summary of fiscal costs. The Fiscal Impact Statement is included as Attachment 1.

As such, the document meets the requirements for a digest described in Government Code section 11346.5, subdivision (a)(3).

Governor Newsom's Drought Emergency Proclamations

On April 21, 2021, Governor Gavin Newsom declared a drought state of emergency under the provisions of the California Emergency Services Act (Gov. Code, section 8550 et. seq.), in Mendocino and Sonoma counties due to drought conditions in the Russian River watershed (<u>April 2021 Proclamation</u>). The April 21, 2021 proclamation directs state agencies to take immediate actions to bolster drought resilience across the state.

On May 10, 2021, Governor Newsom expanded the drought proclamation to include counties within the Klamath River, Sacramento-San Joaquin Delta (Delta watershed), and Tulare Lake watersheds (May 2021 Proclamation). To ensure critical instream flows for species protection in the Klamath River and Sacramento-San Joaquin Delta Watersheds, the May 2021 Proclamation directs the State Water Board and the California Department of Fish and Wildlife (CDFW) to evaluate the minimum instream flows and other actions needed to protect salmon, steelhead, and other native fishes in critical streams systems in the State and to work with water users and other parties on voluntary measures to implement those actions. To the extent voluntary actions are not sufficient, the Proclamation directs the State Water Board, in coordination with CDFW, to consider emergency regulations to establish minimum drought instream flows. The May 2021 Proclamation also directs the State Water Board to consider emergency regulations to curtail water diversions when water is not available at water right holders' priority of right or to protect releases of stored water in the Delta watershed. For purposes of approving these emergency regulations, the May 2021 Proclamation suspends the California Environmental Quality Act (Pub. Resources Code, § 21000 et seq.) (CEQA).

On July 8, 2021, Governor Newsom further expanded the emergency proclamation to include nine additional counties (Inyo, Marin, Mono, Monterey, San Luis Obispo, San Mateo, Santa Barbara, Santa Clara, and Santa Cruz) (July 2021 Proclamation). Currently, a total of 50 of the state's 58 counties are under a drought state of emergency. Governor Newsom also signed Executive Order N-08-21 on July 8, 2021, urging all Californians to voluntarily reduce their water use by 15 percent compared to 2020 levels (July 2021 Executive Order). The July 2021 Executive Order encourages Californians to take actions to conserve water, such as irrigating landscapes more efficiently, fixing leaks, and installing water-efficient showerheads. The July 2021 Executive Order also directs the State Water Board to monitor progress on voluntary conservation in the coming months.

Emergency Defined

Water Code section 1058.5 grants the State Water Board the authority to adopt emergency regulations in certain drought years in order to: "prevent the waste, unreasonable use, unreasonable method of use, or unreasonable method of diversion, of water, to promote water recycling or water conservation, to require curtailment of diversions when water is not available under the diverter's priority of right, or in furtherance of any of the foregoing, to require reporting of diversion or use or the preparation of monitoring reports." Section 1058.5 applies to regulations "adopted in response to conditions which exist, or are threatened, in a critically dry year immediately preceded by two or more consecutive below normal, dry, or critically dry years or during a period for which the Governor has issued a proclamation of a state of emergency under the California Emergency Services Act (Chapter 7 (commencing with Section 8550) of Division 1 of Title 2 of the Government Code) based on drought conditions." As described above, the May 2021 Proclamation declared a state of emergency covering the Sacramento-San Joaquin Delta watershed based on drought conditions.

Emergency regulations adopted under Water Code section 1058.5 remain in effect for up to one year and may be renewed if the Board finds that drought conditions as defined remain in effect. Section 1058.5, subdivision (b) provides that, notwithstanding Government Code sections 11346.1 and 11349.6, the Board's finding of emergency in connection with an emergency regulation promulgated under section 1058.5 is not subject to review by the Office of Administrative Law (OAL).

Government Code section 11346.1, subdivision (a)(2), requires that, at least five working days prior to submission of the proposed emergency action to OAL, the adopting agency provide a notice of the proposed emergency action to every person who has filed a request for notice of regulatory action with the agency. After submission of the proposed emergency to OAL, OAL must allow interested persons five calendar days to submit comments on the proposed emergency regulations as set forth in Government Code section 11349.6.

The information contained within this finding of emergency provides information to support the State Water Board's emergency rulemaking under Water Code section 1058.5 and also meets the applicable requirements of Government Code sections 11346.1 and 11346.5.

Evidence of Emergency

As of the beginning of September 2021, after two years of low precipitation, the United States Drought Monitor now reports that 100 percent of California is experiencing moderate to exceptional drought, with 88 percent of California experiencing extreme to exceptional drought (USDM, 2021). Within the Sacramento-San Joaquin Delta watershed, conditions have been extraordinarily dry; together water years (WY) 2020 and 2021 are expected to be the second driest two-year period on record, behind only WY 1976-1977 (DWR & Reclamation, 2021). As of the end of August 2021, cumulative precipitation for Water Year 2021 was approximately 45 percent of average across the Northern Sierra watershed, with precipitation in the watershed being 23.2 inches (DWR, 2021a). Furthermore, very little rain has fallen since about mid-March; total precipitation from April through June was only 15 percent of average in the Northern Sierra Nevada mountains.

In most years, California receives about half of its precipitation in the months of December, January, and February, with much of that precipitation falling as snow in the Sierra Nevada mountains. A handful of large winter storms can make the difference between a wet year and a dry one. In normal years, the snowpack stores water during the winter months and releases it through melting in the spring and summer to replenish rivers and reservoirs. However, dry conditions this year resulted in low snowpack in California's mountains. As of April 1, 2021, the statewide snowpack water content was at about 62 percent of the historical average for that date. One month later, the snowpack water content had fallen to about 24 percent of the historical average for May 1 (DWR, 2021b).

Exacerbating the impact of reduced precipitation and snowpack has been a low runoff efficiency throughout the Sierra Nevada mountains in 2021. Runoff efficiency is the relative amount of runoff that occurs in response to a given quantity of precipitation; a low efficiency means that much of the rainfall runoff or snowmelt that was in the system was either lost to evaporation or infiltration. In several mountain watersheds, total runoff for 2021 has been similar to conditions in 2014 and 2015 even though more snowpack was present this year than occurred in 2014 and 2015 (DWR, 2021c).

The proclamations Governor Newsom has issued declaring a drought emergency accelerated the state's drought response. The May 2021 Proclamation recognizes, among other things, that changes to water supplies and diversions might be necessary to protect salmon and steelhead, to maintain water supplies, and protect water quality. Additionally, the May 2021 Proclamation directs the State Water Board to adopt and

implement emergency regulations as appropriate to curtail diversions when water is not available in the Sacramento-San Joaquin Delta Watershed, which includes the Mill Creek and Deer Creek Watersheds.

The extremely low precipitation and the low runoff efficiency in the watershed combined with diversions in Mill Creek and Deer Creek have resulted in adverse instream habitat conditions for threatened salmonid species during the spring of 2021. For example, during May 2021 in Deer Creek and during June 2021 in Mill Creek, instream flow dropped below the critical minimum flow levels that the National Marine Fisheries Service (NMFS) and CDFW recommended to be necessary for salmonid migration during the 2014 and 2015 drought.

Recognizing the impact of the current critical drought to sensitive fisheries, NMFS and CDFW recommended that State Water Board develop and adopt an emergency regulation in 2021 to provide minimum instream flows for CV SR salmon and California CCV steelhead (NMFS, 2021a; CDFW, 2021a). The agencies recommended that, at a minimum, the State Water Board adopt minimum flow requirements similar to those adopted by the State Water Board during the 2014-2015 drought. The agencies indicated that these minimum flow requirements represent bare minimum instream flow levels to allow for salmon migration, and not instream flow levels for other purposes or flows that would be protective for the long-term management of the species.

As recognized in Water Code section 106.3, access to water for human consumption, cooking and sanitation is a basic human right. Cities, counties and water districts across the state have enacted drought emergency measures to conserve supplies. Fire risk is also greatly increased throughout the state due to the drought. Preliminary data from the California Department of Forestry and Fire Protection show that over 9,900 fires burned in California in 2020, which is roughly 40 percent more fires than the five-year average (CAL FIRE, 2021). The 2021 fire season has also been severe to date. Over 2,200,00 acres have burned thus far in 2021, which are 140 percent more than the 5-year average.

Need for the Regulation

Immediate action is needed to prevent the unreasonable use of water in light of limited water availability during the drought. The State Water Board will need to curtail water diversions when natural flows decrease so that water is available for: (1) minimum flows for migration of state and federally listed fish in priority water bodies; (2) minimum health and safety needs; and (3) senior water right users. Protection of these critical needs also necessitates action to prevent unreasonable excessive lawn irrigation practices during the current water shortage emergency.

Water Rights Framework

In order to best understand the need for the regulation and how it will be applied, a very generalized overview of water rights is provided below. Two main types of water rights constitute the vast majority of diversions in California: riparian rights and appropriative rights. A riparian water right generally provides a right to use the natural flow of a water body to which the land is riparian. Broadly speaking, riparian land is land that touches a lake, river, stream, or creek. Water can only be diverted under a riparian right when that water is used on the riparian parcel on land that drains back to the lake, river, stream, or creek from which the water was taken. Riparian rights remain with the property when it changes hands, although parcels severed from the adjacent water source generally lose their right to the water. Only the natural flow of water can be diverted under a riparian right. Water that is imported into a watershed from another river, stream, or creek cannot be used under a riparian right. Water cannot be stored during a wet time for use during a drier time under a riparian right. Neither can water released from an upstream storage reservoir be used by a downstream user under a riparian right. Riparian rights generally have a senior (higher relative priority) right to natural flows as against appropriative rights, and water generally must be available to fulfill the needs of all riparians before an appropriator may divert. This is not always the case, however. An appropriative right predating the patent date of riparian lands has seniority relative to the riparian right. The priorities of riparian right holders are correlative vis-à-vis each other; during a drought all share the shortage proportionally. Because a riparian right only allows the use of natural flow, it is possible to have water available under a riparian right during wetter years or months and not during drier years or months when natural flows are no longer available, including cases where stream flow is being supported by releases of previously stored water. This is particularly the case in dry years such as the current drought.

On the other hand, an appropriative water right is generally needed for water that is diverted for use on non-riparian land or to store water for use when it would not be available under natural conditions. An appropriative right holder can use natural flows, and non-natural flows like imported water from other watersheds, or irrigation return flows. Prior to 1914, appropriative water rights were acquired by putting water to beneficial use. The exact priority date of a pre-1914 appropriation can vary depending on the circumstances, but depends on either posting notice under the then applicable procedures of the Civil Code or otherwise clearly initiating the means necessary to divert or actually diverting. An appropriative water right that was acquired before 1914 is called a pre-1914 appropriative water right and is not subject to the permitting authority of the State Water Board. Appropriative water rights obtained after 1914 require a water right permit and subsequently a license issued by the State Water Board or its predecessors. Similar to pre-1914 water rights, the seniority of post-1914 appropriative water rights are based on a first-in-time concept with the date of seniority typically

established by the date of the application for the permit. A water right permit confers the State Water Board's (or its predecessor's) authorization to develop a water diversion and use project. The right to use water is obtained through actual beneficial use of water within the limits described in the permit. A water right license is issued once full beneficial use of water has been made and other conditions of a water right permit are met and constitutes the confirmation by the State Water Board (or its predecessor) of the water right. As between appropriators, junior water right holders may only divert where there is sufficient water to completely fulfill the needs of more senior appropriators.

When the amount of water available in a surface water source is not sufficient to support the needs of existing water right holders, junior appropriators must cease diversion in favor of more senior rights. However, it is not always clear to a junior diverter whether there is sufficient flow in the system to support their diversion and senior water uses downstream. It can also be difficult to determine whether releases of stored water are abandoned flows that may be diverted or whether those flows are not available for diversion because they are being released for downstream purposes. Similarly, it can be difficult for a riparian to know if water is natural flow or stored or imported water and whether, when and to what extent correlative reductions in water use are needed due to the need to share limited supplies amongst riparians. As part of administrating water rights, the State Water Board may curtail water diversions based on California's water rights priority system.

The State Water Board has continuing authority under Water Code sections 100 and 275 to enforce the requirements of the California Constitution, Article X, § 2, which directs that the water resources of the state be put to beneficial use to the fullest extent, and that water not be wasted or unreasonably used. It further provides that rights to the use of water are limited to such water as is reasonably required for the beneficial use served, and does not extend to the waste, unreasonable use, unreasonable method of use, or unreasonable method of diversion of the water.

The reasonable use doctrine expressed in California Constitution Article X, section 2 applies to the diversion and use of both surface water and groundwater, and it applies irrespective of the type of water right held by the diverter or user. (*Peabody v. Vallejo* (1935) 2 Cal.2d 351, 366-367.) What constitutes an unreasonable use, method of use, or method of diversion depends on the facts and circumstances of each case. (*People ex rel. State Water Resources Control Board v. Forni* (1976) 54 Cal.App.3d 743, 750.) Under the reasonable use doctrine, water right holders may be required to endure some inconvenience or to incur reasonable expenses. (*Id.* at pp. 751-752.) In applying the reasonable use doctrine, the Board must consider the demands of both instream uses (such as fisheries habitat, navigation, and recreation) and off-stream uses (such as irrigation, domestic use, and commercial use). (*National Audubon Society v. Superior*

Court (1983), 22. Cal.3d 419, 443-444.) The State Water Board may determine particular uses are not reasonable by regulation, including by exercising the emergency authority under Water Code section 1058.5 to adopt minimum drought emergency flows to protect critical fisheries or for meeting minimum human health and safety needs, and to establish that diversions for other uses that interfere with meeting such flows or needs are unreasonable. (Stanford Vina Ranch Irrigation. Co v. State of California (2020) 50 Cal.App.5th 976)

Diverting water when it is unavailable under a right holder's priority of right constitutes an unauthorized diversion and a trespass against the state. Violations could be subject to an Administrative Civil Liability (ACL) under the Water Code, or referred to the Attorney General. Administrative cease and desist orders and court injunctions may also be issued to require that diversions stop. An ACL for an unauthorized diversion may impose liability up to \$1,000 a day plus \$2,500 per acre foot of water that is illegally diverted for violations during the current drought. The State Water Board may also issue administrative cease and desist orders and request court injunctions to require that diversions stop.

Need for Emergency Protective Flows in Mill Creek and Deer Creek

In August 2021, the State Water Board adopted emergency regulations amending title 23, division 3, chapter 2, article 24 of the California Code of Regulations for the Delta watershed to 1) protect senior diverters, 2) protect releases of previously stored water, 3) ensure continued access to water supplies for minimum human health and safety, and 4) obtain information from water users to implement the regulation. While the Mill Creek and Deer Creek watersheds are within the Delta watershed, the amendments to article 24 do not address the specific fishery needs in Mill Creek and Deer Creek. The Superior Court of Tehama County has adjudicated water rights on both Mill Creek and Deer Creek; however, the adjudications of water rights for both creeks similarly do not account for the protection of fish and wildlife public trust beneficial uses in times of water shortage. As a result, neither the emergency regulations adopted by the Board that apply generally to the Delta watershed nor the adjudications prevent senior water right and riparian claimants from diverting all available water from Mill Creek and Deer Creek, regardless of instream flow needs.

In this particular case, application of the reasonable use doctrine requires consideration of the benefits of diverting water for current uses from the identified water bodies and the potential for harm to the protected species from such diversions under the current drought conditions. The purpose of the proposed regulation is to protect ESA and CESA -listed species in this extremely dry year in high-priority streams by maintaining minimum streamflow for adult salmonid passage at critical migration periods, providing pulses of flow at times to ensure successful migration, and maintaining minimum

streamflow for out-migrating juvenile fish. Without protection of these flows, there are no guarantees that they will be allowed to remain instream, which could have catastrophic consequences for the listed species.

In 2014 and 2015, the State Water Board adopted emergency regulations for curtailment of diversions due to insufficient flow for specific fisheries for Mill, Deer, and Antelope Creeks. The emergency regulations established drought emergency minimum flow requirements for the protection of CCV steelhead and CV SR salmon (OAL, 2014; State Water Board, 2015a). NMFS, in consultation with CDFW, has identified Mill, Deer, and Antelope Creeks as priority watersheds for sustaining CV SR salmon and CCV steelhead. NMFS also identified minimum flows in Mill, Deer, and Antelope Creeks below which significant harm to the species would occur. These flows establish a minimum flow needed for passage of migrating fish to and from spawning and rearing grounds in the watersheds above major diversions in the lower watersheds. Drought emergency minimum flow requirements in the 2015 drought-related emergency regulation for curtailment of diversions due to insufficient flow for specific fisheries were similar to those adopted in 2014, with clarifications and edits made by the Board to the regulation and minor adjustments to the minimum flows and flow periods based on an assessment of the 2014 implementation of the emergency regulation (State Water Board, 2015a).

In 2014, drought emergency minimum instream flow requirements were provided for CV SR salmon and CCV steelhead through voluntary agreements in Mill and Antelope Creeks during May and June 2014 and from October 15 through December 31, 2014. Drought emergency minimum instream flow requirements were required for Deer Creek under the emergency regulation. A curtailment order was issued to Deer Creek diverters on June 5 through June 24, 2014, to provide for the drought emergency minimum instream flow requirements (State Water Board, 2014a). A subsequent curtailment order was issued to Deer Creek diverters on October 14, 2014, which required water right holders and claimants to provide for the required instream flows for CV SR salmon and CCV steelhead from October 15, 2014 through February 28, 2015 (State Water Board, 2014b).

In 2015, drought emergency minimum instream flow requirements were provided for CV SR salmon and CCV steelhead under voluntary agreements in Mill Creek. Drought emergency minimum instream flow requirements were required for Antelope and Deer Creeks under the emergency regulation. A curtailment order was issued to Antelope Creek diverters on April 3, 2015, which required water right holders and claimants to provide for the required instream flows from April 3, 2015 through May 29, 2015 (State Water Board, 2015b, 2015c). A subsequent curtailment order was issued to Antelope Creek diverters on October 31, 2015, which required water right holders and claimants to provide for the required instream flows from November 1, 2015 through December

29, 2015 (State Water Board, 2015d). A curtailment order was likewise issued to Deer Creek diverters, on April 17, 2015, which required water right holders and claimants to provide for the required instream flows from April 17 through June 3, 2015 (State Water Board, 2015e, 2015f). A subsequent curtailment order was issued to Deer Creek diverters on October 23, 2015, which required water right holders and claimants to provide for the required instream flows from October 23 through December 29, 2015 (State Water Board, 2015g).

Fish passage data provided by the CDFW (2021c) suggests the instream flows provided during the drought emergency in 2014 and 2015 resulted in successful fish passage. The effects of drought emergency flows implemented during 2014 and 2015 on the CV SR salmon and CCV steelhead passage are discussed in the **Description and Effect of Proposed Regulation**.

In 2021, the State Water Board, in coordination with CDFW and NMFS, held Mill and Deer Creek watershed meetings with stakeholders to discuss possible measures to protect CCV steelhead and CV SR salmon during the 2021 drought year. The Mill Creek watershed meeting occurred on April 23, 2021, and the Deer Creek watershed meeting occurred on May 6, 2021. During the watershed meetings, State Water Board staff requested that Mill and Deer Creek diverters document proposed voluntary actions that could be implemented this year to protect threatened fish species. In response to this request, Stanford Vina Ranch Irrigation Company (SVRIC) provided an *Outline of Key Terms for Drought Year 2021 Actions on Deer Creek* to State Water Board, CDFW, and NMFS staff on May 12, 2021 (SVRIC, 2021). Los Molinos Mutual Water Company (LMMWC) provided an *Outline of Key Terms for Drought Year 2021 Actions on Mill Creek* to State Water Board, CDFW, and NMFS staff on May 14, 2021 (LMMWC, 2021). Both Outlines propose flow measures, temperature dependent actions, channel restoration projects, environmental permits, and requested funding from the State of California.

The State Water Board provided written responses on June 28, 2021 to SVRIC and LMMWC identifying that revisions to the Outlines are necessary to adequately protect threatened fish species, which was consistent to CDFW and NMFS responses (CDFW, 2021b; NMFS, 2021b, 2021c; State Water Board, 2021a, 2021b). The written responses also identify that in the absence of sufficient voluntary measures, the State Water Board may consider drought emergency regulations to establish minimum drought instream flows that provide short-term fisheries protection on Mill and Deer Creeks. The State Water Board has not received any revised Outlines from SVRIC or LMMWC.

The proposed drought emergency regulations for 2021 impose similar minimum flow requirements to the emergency regulations adopted in 2015 on Mill and Deer Creeks, in response to similarly dire drought emergency conditions. On July 30, 2021, and August

9, 2021 NMFS and CDFW, respectively, submitted memoranda to the State Water Board regarding 2021 drought emergency minimum instream flows to protect threatened fish species in Mill and Deer Creeks (NMFS 2021a; CDFW 2021a). The memoranda request drought emergency minimum flows for Mill and Deer Creeks that are consistent with the baseflows identified in the 2015 emergency regulations.

NMFS and CDFW memoranda do not request drought emergency minimum instream flows for Antelope Creek. Emergency protective flows are not needed on Antelope Creek at this time. In 2020, CDFW issued a Lake and Streambed Alteration Agreement (LSAA) pursuant to Fish and Game Code section 1602 for the operation and maintenance of the Edwards Dam diversions on Antelope Creek (CDFW, 2020). The LSAA provides for minimum instream flows for the protection of fish passage consistent with the minimum base flows required by the 2015 emergency regulation. In addition, the LSAA provides for additional flows during the summer months, thus providing for year-round instream flows. The LSAA provides for the long-term protection of fish passage in Antelope Creek, so the State Water Board has concluded that emergency regulations are not necessary for Antelope Creek in 2021.

Status of Species

Since settlement of the Central Valley in the mid-1800s, populations of native Chinook salmon (*Oncorhychus tshawytscha*) and steelhead (*O. mykiss*) have declined dramatically (Moyle, 2002). California's salmon resources began to decline in the late 1800s, and continued to decline in the early 1900s, as reflected in the decline of commercial harvest. The total commercial catch of Chinook salmon in 1880 was 11 million pounds, by 1922 it had dropped to 7 million pounds, and reached a low of less than 3 million pounds in 1939 (Lufkin 1996, as cited in NMFS, 2014). Twenty- eight evolutionarily significant units (ESUs) and distinct population segments (DPSs) of salmonids have been listed under the ESA by NMFS on the West Coast of the United States since 1989 (NMFS, 2014).

The Central Valley is made up of four distinct geological zones which create different watershed systems, which in turn are the basis for diverse fisheries (NMFS, 2014). These varying habitats supported different life history strategies leading to genetically distinct populations of salmon and steelhead. Central Valley salmon and steelhead developed different life history strategies by evolving with habitat factors that reflected differences in these watersheds such as: the availability of cold water, adequate substrate, cover, and flow. Fish ecologists believe that this variability in life history traits was caused by the limitations on or availability of habitat features between watersheds, and geographic isolation of populations, which led to genetic separation and to independent salmonid populations within the Central Valley.

Although CV SR salmon were probably the most abundant salmonid in the Central Valley under historical conditions, large dams eliminated access to almost all historical habitat, and CV SR salmon populations have suffered the most severe declines of any of the four Chinook salmon runs in the Sacramento River Basin (Fisher, 1994 as cited in NMFS, 2014). The Central Valley, as a whole, is estimated to have supported CV SR salmon runs up to 600,000 fish between the late 1880s and 1940s. However, from 1970 through 2012, CV SR salmon run size estimate have fluctuated from highs near 30,000 to lows near 3,000 (NMFS, 2014). During 2011-2020, average annual CV SR salmon escapement was 10,641 fish, ranging from 1,591 fish in 2017 to 23,810 fish in 2013 (Azat, 2021; Figure 1).

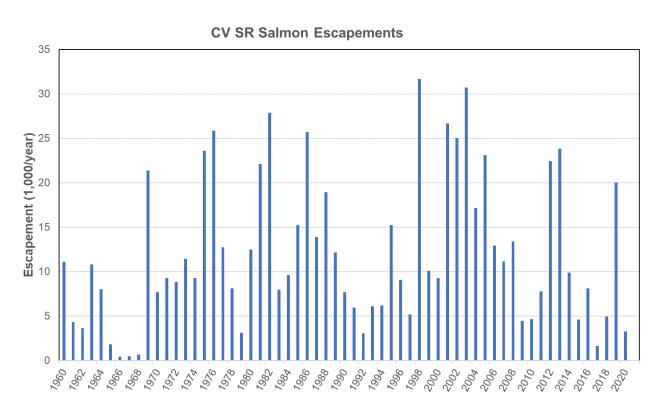


Figure 1. Annual escapement of CV SR salmon (1960-2020).

CV SR salmon, were proposed as endangered by NMFS on March 9, 1998. However, in the final determination made by NMFS on September 16, 1999, NMFS determined that new information indicated that CV SR salmon should be listed as threatened (64 FR 50394). NMFS concluded that the CV SR salmon ESU was in danger of extinction because native CV SR salmon have been extirpated from all tributaries in the San Joaquin River Basin, which represented a large portion of the historic range and abundance of the ESU as a whole (NMFS, 1998). Moreover, the only streams considered to support self-sustaining independent CV SR salmon populations at that time were Mill Creek, Deer Creek, and Butte Creek (tributaries to the Sacramento River) (NMFS, 2014). These populations were considered relatively small with sharply

declining trends. Hence, demographic and genetic risks due to small population sizes were considered to be high. NMFS also determined that habitat problems were the most important source of ongoing risk to this ESU (NMFS, 1998). CV SR salmon is listed as threatened under the California Endangered Species Act (CESA) in February 1999 by the California Fish and Game Commission.

On August 9, 1996, NMFS proposed to list CCV steelhead as endangered (61 C.F.R. 41541) (OFR, 1996). NMFS concluded that the CCV steelhead ESU was in danger of extinction because of habitat degradation and destruction, blockage of freshwater habitats, water allocation problems, the pervasive opportunity for genetic introgression resulting from widespread production of hatchery steelhead and the potential ecological interaction between introduced stocks and native stocks. NMFS listed the CCV steelhead as threatened on March 19, 1998 (63 FR 13347); it was reaffirmed on January 5, 2006 (71 FR 833).

Historic CV steelhead run sizes are difficult to estimate due to the lack of data, but abundance may have approached one to two million adults annually; however, by the early 1960s, it was estimated to have declined to about 40,000 fish, and fewer than 10,000 fish in 1996 (NMFS, 2014).

Extensive extirpation of historical populations has placed the Chinook salmon ESUs in threat of extinction. The proximate problem afflicting these ESUs and the CCV steelhead DPS is that their historical spawning and rearing areas are largely inaccessible (NMFS, 2014). Threats to CCV steelhead are similar to those for Chinook salmon and fall into three broad categories: loss of historical spawning habitat; degradation of remaining habitat; and threats to the genetic integrity of the wild spawning populations from hatchery steelhead production programs in the Central Valley. Key stressors identified for CV SR salmon and CCV steelhead include: elevated water temperatures, which affect adult migration and holding, and low flows, which affect adult attraction and migratory cues (CDFW 2017a; 2017b).

The Deer Creek and Mill Creek Watersheds have been identified as high-priority tributaries for the protection and recovery of wild populations of CV SR salmon and CCV steelhead (NMFS, 2014). The watersheds have been rated as having high "biotic integrity" defined as "the ability to support and maintain a balanced, integrated, adaptive community of organisms having a species composition, diversity, and functional organization comparable to that of the natural habitat of the region." (Moyle and Randall, 1996, as cited in Armentrout et al., 1998).

Adult CV SR salmon enter Mill Creek and Deer Creek as sexually immature fish from late February through early-August, quickly migrate through the lower creeks, move into the deep pools of the upper watersheds, and hold over the summer (Figure 2). Spawning occurs between mid-August and early October in the upper watersheds

(CDFW 2017a, 2017b). CV SR salmon fry may emerge over a six-month period, from November through March. After emergence, the majority of juvenile emigration occurs from November through March, and there appears to be a second emigration period for juveniles that over-summer and out-migrate in the fall during high flow events (NMFS, 2016). Juvenile salmon monitoring data using rotary screw traps indicate two juvenile migration periods from mid-October to mid-January and from mid-March to mid-June (CDFW, 2021c).

Adult CCV steelhead enter Mill Creek and Deer Creek from late-September through June, with peak runs in the fall (October-November) and late winter/early spring (January-March) (CDFW 2017a, 2017b). Spawning has been observed late winter through spring in both creeks. Juvenile steelhead emigrate down the creeks to the Sacramento River from late fall to early June (NMFS 2016).

Species/ Life Stage	Jan	Feb	Mar	Apr	May	Jun	Jul	Aug	Sep	Oct	Nov	Dec
Spring-run	Spring-run Chinook Salmon											
Adult												
Juvenile												
Fall-run Chinook Salmon												
Adult												
Juvenile												
Late Fall-run Chinook Salmon												
Adult												
Juvenile												
Steelhead												
Adult												
Juvenile												

Figure 2. Adult migration and juvenile presence timing for salmonids in Mill Creek and Deer Creek. Shading indicates timing span, with darker shading indicating months of peak movement. Adopted from CDFW (2017a, 2017b).

The Mill Creek and Deer Creek Watersheds support adult and juvenile life-stages of fall-run and late-fall run Chinook salmon (CDFW, 2017a; CDFW, 2017b). In the past decade, average escapement of fall-run Chinook salmon has been about 3-fold higher than CV SR salmon in Mill Creek and about 1.3-fold higher in Deer Creek. Furthermore, a recent scientific study suggests that the lower reaches of Mill Creek and Deer Creek are important juvenile rearing habitats for the federally-endangered Sacramento River winter-run Chinook salmon (Phillis et al. 2018). The research demonstrated 44-65% of returning winter-run adults reared as juveniles in habitats other than the mainstem Sacramento River, including Mill Creek and Deer Creek. This recent study

demonstrates that maintaining adequate aquatic habitat conditions in Mill Creek and Deer Creek are important for the conservation and protection of winter-run Chinook salmon, as well as that the creeks are important to support many evolutionary significant units of Central Valley Chinook salmon.

Mill Creek - Adult Escapement

The Mill Creek CV SR salmon adult escapement averaged 882 fish from 1960 to 2003, with a low population estimate of 61 fish in 1993 and a high population estimate of 3,500 fish in 1975 (CDFW, 2017a; Azat, 2021). However, the population size declined during the recent decade, for example, the average population estimate during 2011-2020 was 343 fish ranging from 80 fish in 2020 to 768 fish in 2012 (Figure 3). It is especially concerning that the average CV SR salmon adult escapement in the Mill Creek during 2015-2020, post the 2012-2016 drought period, was 162 fish with a very low fish count (80) in 2020. Initial estimates of escapement in 2021 have improved (Figure 3); however, the overall population trends suggest that the population are still at risk.

Adult escapement of CCV steelhead observed in Mill Creek averaged about 1,100 fish in both 1953 and 1965 surveys; however, present numbers have since dropped dramatically, only reaching the low hundreds (CDFW 2017a). Average adult CCV steelhead count from 2014-2015 season to 2019-2020 season was 231 fish ranging from 68 fish in 2016-2017 to 431 fish in 2018-2019 (Table 1).

Deer Creek - Adult Escapement

The Deer Creek adult CV SR salmon escapement averaged 1,311 fish during the 1963 to 2000 period, with a low population estimate of 84 fish in 1989 and a high population estimate of 8,500 fish in 1975 (Azat, 2021). However, the population size declined during the recent decade; the average population estimate during 2011-2020 was 420 fish ranging from 90 fish in 2020 to 830 fish in 2014 (Figure 3). It is especially concerning that the average CV SR salmon adult escapement in Deer Creek during 2015-2020, post the 2012-2016 drought period, was 275 fish with a very low fish count (90) in 2020. Similar to Mill Creek, initial estimates of escapement in 2021 have improved (Figure 3); however, the overall population trends suggest that the population are still at risk.

Historically CCV steelhead have not well been studied in Deer Creek (CDFW 2017b). Average adult escapement of CCV steelhead in Deer Creek from 2014-2015 season to 2019-2020 season was 206 fish ranging from 50 fish in 2016-2017 to 437 fish in 2018-2019 (Table 1).

CV SR Salmon Escapements

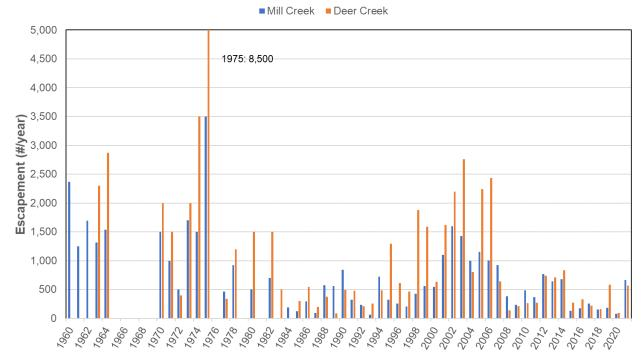


Figure 3. Adult CV SR salmon escapements in the Mill Creek and Deer Creek.

Table 1. CCV Steelhead adult population estimates in Mill Creek and Deer Creek

Year	Deer Creek	Mill Creek		
1953 and 1965*		1100		
2010-2011*		118		
2011-2012*		113		
2012-2013*		122		
2013-2014*		303		
2014-2015	281	247		
2015-2016	56	190		
2016-2017	50	68		
2017-2018	143	213		
2018-2019	437	431		
2019-2020	267	238		

Data provided by CDFW (2021c); *Data obtained from CDFW (2017a).

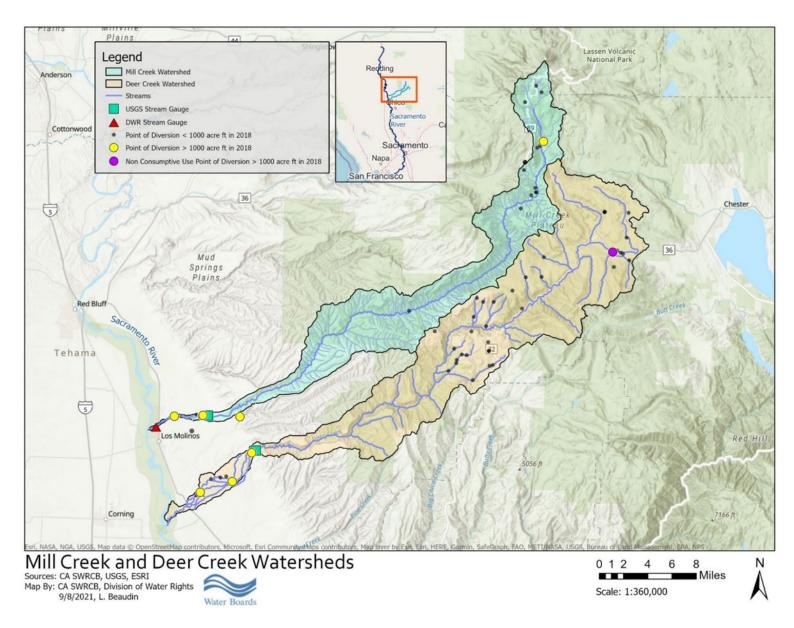


Figure 4: Mill and Deer Creek Watersheds

Watershed Descriptions

Figure 4 provides a map of the Mill and Deer Creek watersheds. Watershed descriptions for Mill and Deer Creeks are also provided below.

Mill Creek - Watershed Description

The Mill Creek watershed is approximately 134 square miles, contains nearly 60 river miles, and ranges in elevation from 8,000 feet in Lassen National Park to 200 feet at the confluence with the Sacramento River. Mill Creek is one of three Sacramento River tributaries to support a self-sustaining wild population of CV SR salmon; Mill Creek also supports populations of fall-run Chinook salmon, and all life history stages of steelhead. Mill Creek contains the highest elevation of CV SR salmon spawning activity in California at approximately 5,300 feet, and the creek is one of the few undammed streams in California where fish still have access to the upper stream reaches. Current anadromous fish populations in the watershed are not influenced by the presence of Federal, state, or private fish hatcheries. CV SR salmon and CCV steelhead critical habitat was designated in 2005, which included habitat in Mill Creek (OFR, 2005).

Mill Creek is vulnerable to inadequate instream flows, particularly during drought years. Adequate streamflow during salmonid migration periods will support the survival of adult CV SR salmon and CCV steelhead by increasing critical passage riffle depth and reducing water temperatures in Mill Creek.

Mill Creek is characterized as having a high potential to support a viable independent population of CV SR salmon and CCV steelhead because of the extensive or suitable spawning and rearing habitats (NMFS, 2014). Mill Creek is recognized as supporting one of three remaining self-sustaining independent CV SR salmon populations. Habitat used for holding and spawning is located at high elevations and is considered to be high quality (CDFG, 1998). Mill Creek is considered a conservation stronghold for the CV SR salmon and has a high potential for sustaining a population at a low risk of extinction with implementation of key recovery actions (NMFS 2014). Mill Creek contains holding and spawning habitat to support a CV SR salmon population greater than 2,500, and hatchery influence is low in Mill Creek (NMFS 2014). Lindley et al. (2007) classified the Mill Creek CV SR salmon population as having a moderate risk of extinction; however, in recent years, the abundance of the Mill Creek population has been in steep decline, and the extinction risk may be trending toward moderate to high (NMFS 2014).

There are two major water diversion dams on Mill Creek, Upper Diversion Dam (river mile (RM) 5.4) and Ward Diversion Dam (RM 2.8), both operated by LMMWC (Figure 4). There are two gauging stations collecting flow and water temperature data in lower Mill Creek discussed in this digest. The U.S. Geological Survey (USGS) operates the upstream gauge (USGS 11381500; CDEC Station ID: MLM for Mill Creek near Los

Molinos), which is located above both the major diversions at RM 5.8. The downstream gauge (CDEC Station ID: MCH for Mill Creek below HWY 99) is operated by DWR and is located below both major diversions at RM 0.8.

Upper Mill Creek, upstream of the Upper Diversion Dam, provides ideal cold water holding pools and spawning habitat for CV SR salmon and CCV steelhead. However, agricultural stream diversion in lower Mill Creek can result in insufficient stream flows and elevated stream temperature which can limit the ability of adult salmon and steelhead to migrate into the upper watershed. Inadequate flows also impede adult fall-run and late fall-run Chinook salmon migration and impact outmigration of juvenile Chinook salmon and steelhead (CDFW 2017a).

Based on an Electronic Water Rights Information Management System (eWRIMS) database query, there are 22 active water right records within the Mill Creek watershed. These water rights and claims reported a total annual diversion amount of approximately 40,000 acre-feet in 2018. The Superior Court of Tehama County adjudicated the water rights in Mill Creek in 1920. This decree apportions all flows in Mill Creek up to 203 cfs and appoints LMMWC (Tehama County Superior Court Decree #3811, 1920). Flow records show that diversions in lower Mill Creek have the potential to entirely eliminate streamflow in June-September of a normal water year, and also at other times of year in drought conditions.

Deer Creek – Watershed Description

Deer Creek also supports one of three remaining self-sustaining populations of threatened CV SR salmon (Lindley et al., 2007), and is considered essential to the recovery and perpetuation of wild stocks of CCV steelhead in the Central Valley (Reynolds et al., 1993; McEwan and Jackson, 1996). Deer Creek originates near the summit of Butt Mountain (7,320 feet elevation), flows in a southwesterly direction for approximately 60 miles to the Sacramento River (180 feet elevation), and drains 229 square miles (NFMS, 2014; see Figure 1). Deer Creek contains approximately 42 miles of anadromous fish habitat with approximately 25 miles of adult spawning and holding habitat, most of which is located on public lands managed by Lassen National Forest. While no major water storage facilities exist on Deer Creek, three diversion dams along the lower 10 miles of the creek, as well as two natural falls, can be passage barriers to migrating fish depending on flows. The Upper Deer Creek Falls constitutes the limit of anadromy for CV SR salmon; however, Upper Deer Creek Falls fish ladder is operational during the time steelhead would be migrating upstream in normal years (NMFS, 2014; Amentrout et al., 1998). CV SR salmon and CCV steelhead critical habitat was designated in 2005, which included habitat in Deer Creek (OFR, 2005).

There are three diversion dams in lower Deer Creek between the canyon mouth and the Sacramento River confluence (NMFS 2014): Deer Creek Irrigation District (DCID) Diversion Dam near the canyon mouth (RM 11.8); SVRIC Diversion Dam at RM 5.0,

and the Cone-Kimball Diversion located on a side channel adjacent to RM 8.2 (Figure 4). Two gauging stations collect streamflow and water temperature data in Deer Creek. The USGS operates the upstream gauging station (<u>USGS 11383500</u>; CDEC station ID: <u>DCV</u> for Deer Creek near Vina), which is located at the mouth of the canyon at RM 12.3, above all major diversions and represents unimpaired flow for Deer Creek. DWR operates the downstream gauging station (CDEC station ID: <u>DVD</u> for Deer Creek below Stanford Vina Dam), which is located below all the diversions just below the SVRIC Diversion Dam at RM 5.0.

Upper Deer Creek, upstream of the DCID diversion and the canyon mouth, provides ideal cold water holding pools and spawning habitat for CV SR salmon and CCV steelhead. However, agricultural stream diversions in lower Deer Creek can result in insufficient stream flows and elevated stream temperature which can limit the ability of adult salmon and steelhead to migrate into the upper watershed. Inadequate flows also impede adult fall-run and late fall-run Chinook salmon migration and impact the outmigration of juvenile Chinook salmon and steelhead (CDFW 2017b).

Based on an eWRIMS database query, there are 43 active water right records within the Deer Creek watershed. These water rights and claims reported a total annual diversion amount of approximately 32,000 acre-feet in 2018. The Tehama County Superior Court adjudicated water rights on lower Deer Creek in 1923 by dividing 100% of Deer Creek's natural flows, with approximately 66% allocated to SVRIC, approximately 33% allocated to DCID, and 1% to a third holder (Tehama County Superior Court Decree No. 4189, 1923). One study has assessed diversions as follows: during the irrigation period, typically from May through October, DCID diverts an average of 29 cfs at the DCID Dam, and the remaining flow can be diverted by SVRIC at Cone-Kimball Dam (5 cfs average) and Stanford Vina Dam (70 cfs average), reducing flow in the lower five miles of Deer Creek to less than 5 cfs at times of intensive irrigation (Tompkins and Kondolf, 2007). In critically dry years, these diversions and resulting low flows may occur earlier in the year, especially if the irrigation season starts earlier.

Similarity of Watersheds

Deer Creek and Mill Creek are eastside tributaries to the Sacramento River (NMFS, 2014) (Figure 4). The watersheds are contiguously located within the southernmost extension of the Cascade Range (Armentrout, 1998) and southwest of Lassen Peak. The Tuscan formation, comprised primarily of mudflows with andesitic plugs, dominates the geology of the watersheds (Guffanti et al., 1989). The Tuscan Formation is overlain by voluminous flows of rhyolite which form Mill Creek and Lost Creek Plateaus in the Mill Creek and Deer Creek watersheds. Marine sedimentary rocks have minor exposures in the watersheds, and at lower elevations the creeks cut through quaternary sediments from the Sacramento Valley. Soils generated in the watersheds are andesitic soils and rhyolitic soils.

While the Mill Creek watershed has higher elevations than the Deer Creek watershed (8,200 feet and 7,320 feet, respectively) both watersheds contain relatively undisturbed habitat in their upper reaches. Both watersheds receive a portion of precipitation as snow, with Mill Creek generally receiving the greatest amount of precipitation as snow due to its higher elevations. Glacial processes have shaped some of the landforms at the higher elevations of the watersheds. The upper portion of Mill Creek is a glacial valley, and glacial deposits have been mapped at the headwaters of Deer Creek on Butt Mountain (Lydon, 1968, as cited in Armentrout, 1998). Both watersheds are relatively narrow and initially flow through meadows and dense forests before descending through steep rock canyons into the Sacramento Valley (NMFS, 2009; Armentrout, 1998). The geology and geomorphology of the Deer and Mill Creeks upper watersheds produce exceptional fish habitat.

The lower reaches of both watersheds are made up of alluvial fan deposits with evidence of stream meandering and multiple distributaries (TCRCD, 2010; Kondolf, 2001; CALFED, 2000). The lower watersheds contain alternating pools and riffles of gravel sized sediment (TCRCD, 2010; Berens, 2002; Kondolf, 2001). Deer Creek's and Mill Creek's upper alluvial reaches are able to meander but are bound by wide bluffs of older cemented river gravels, typically 800 feet for Mill Creek and 1,000-2,000 feet for Deer Creek. Downstream of the bluffs evidence of the multiple channels characteristic of alluvial fans can be observed (Kondolf et al., 2001; CALFED, 2000). The 25,000 feet alluvial reach of Mill Creek compares in sediment size and downstream change in sediment size with the upper 25,000 feet of Deer Creek, measured from where it leaves confined upper basin (Kondolf et al., 2001).

Mill Creek still has active distributaries; however, the North Fork Mill Creek distributary is only active during high flows. Historical aerial photographs, taken in 1939, show the lower portion of Deer Creek was sinuous, with small-scale bends, point bars, and alternating pools and riffles (CALFED 2000). However, 16 kilometers of levees were built along lower Deer Creek resulting in the straightening of channels, the abandoning of natural distributaries and increased gravel flushing (Berens, 2002; MacWilliams et al., 2004). The similar sedimentary and geomorphic characteristics of the lower watersheds of Deer Creek and Mill Creek create comparable fish passage environments.

Runoff patterns for both watersheds are similar (NMFS, 2014; Armentrout, 1998). The two watersheds have peak flows that are dominated by rain on snow events (December- February) with later snowmelt peaks (mid-March-May) and low flows during the summer. Mean June flows upstream of major diversions in the drought years of 1977, 2014, and 2015 in Deer and Mill Creeks ranged from 66-75 cfs and 98-106 cfs, respectively. Deer Creek and Mill Creek watersheds typically produce over 200,000 acre-feet of water per year (Armentrout, 1998; CDEC, 2021).

Upper reaches of both streams, upstream of major agricultural diversions, provide excellent cold water holding pools and spawning habitat for salmonids (CDFW, 2017a, 2017b). However, agricultural stream diversions in lower reaches can result in insufficient stream flows and elevated stream temperature which can limit the ability of adult salmon and steelhead to migrate into the upper watershed. Inadequate flows also impede adult fall-run and late fall-run Chinook salmon migration and impact outmigration of juvenile Chinook salmon and steelhead (CDFW 2017a, 2017b).

Mill Creek and Deer Creek support multiple self-sustaining natural populations of anadromous salmonids, including ESA-listed CV SR salmon and CCV steelhead. In these tributary systems, adult CV SR salmon migration typically occurs from March through July with a peak in migration during April through June, and CV SR salmon juveniles are typically present from October through June, with a peak in out-migration in January and February (NMFS, 2009). Adult CCV steelhead are typically present in these tributary systems during February through June and October through December, and juveniles can be present year-round (NMFS, 2009).

Mill Creek and Deer Creek share much of the same geology and geomorphology in their upper watersheds, in addition to similar runoff patterns. The typical nature of the region leads the State Water Board to conclude that studies and findings of flows and fish habitat characteristics in one of the watersheds may be applied to the others.

Informative Digest

Summary of Existing Laws and Regulations

A general description of the following is set forth above: existing law governing water rights; the water right priority system; and the constitutional prohibition against the waste, unreasonable diversion, unreasonable method or diversion, or unreasonable use of water.

Under existing law, the State Water Board may take enforcement action to prevent unauthorized diversions of water or violations of the terms and conditions of water rights permits and licenses. Diverting water when it is unavailable under a water right holder's priority of right constitutes an unauthorized diversion and a trespass against the state. Violations are subject to an Administrative Civil Liability (ACL) under the Water Code. (Wat. Code, § 1052.) Administrative cease and desist orders and court injunctions may also be issued to require that diversions stop. (Wat. Code, § 1831.) An ACL order for an unauthorized diversion may impose liability up to \$1,000 a day plus \$2,500 per acre foot of water that is illegally diverted for violations during the current drought. The same enforcement mechanisms exist for violations of permit and license terms and conditions such as standard permit Term 91. For the State Water Board to take an enforcement action, each illegal diversion may be investigated and charged separately, and water

right holders may request a full evidentiary hearing on issues that include availability of water under the water right holder's priority, and the administrative decision is then subject to review in the courts.

Under existing law, the State Water Board also may initiate administrative proceedings to prevent the unreasonable use of water. (Wat. Code, § 275.) The State Water Board lacks authority, however, to take direct enforcement action against the unreasonable use of water. The State Water Board must first determine whether a given diversion or use is unreasonable, either in a State Water Board order or decision or in a regulation, and direct the diverter or user to cease the unreasonable diversion or use. In the event that the State Water Board has issued an order or decision, the State Water Board may issue a cease and desist order to enforce the order or decision. (Wat. Code, § 1831, subd. (d)(3)). If the cease and desist order is violated, the State Water Board may impose administrative civil liability. (Wat. Code, § 1845, subd. (b)(1).) In the event that the State Water Board has adopted a regulation, the State Water Board may issue a cease and desist order and simultaneously impose administrative civil liability in response to violations of the regulation. (Wat. Code, §§ 1058.5, subd. (d), 1846, subd. (a)(2).)

<u>Description and Effect of Proposed Regulation</u>

The proposed emergency regulation will set drought emergency minimum flows necessary to maintain fish passage in two priority tributaries to the Sacramento River for protection of threatened CV SR salmon and CCV steelhead. Under the proposed regulation, the State Water Board would curtail diverters in these watersheds in the order of priority as necessary to maintain a reasonable assurance of meeting the minimally protective flows, and the needs of senior users. The requirement to curtail when water in excess of drought emergency minimum flows is unavailable would constitute both a regulatory requirement and a condition of all permits and licenses in the affected watersheds. The proposed regulation also establishes procedures for important exceptions to priority-based curtailments in order to protect public health and safety.

Proposed Emergency Regulation Section 876.5

Proposed section 876.5 would establish drought emergency minimum flow levels in Deer Creek and Mill Creek to allow for migratory passage of adult and juvenile CV SR salmon and CCV steelhead. The description and rationale for the flows is detailed below.

The State Water Board recognizes that the drought emergency minimum flows described below do not represent optimal passage conditions for Chinook salmon and steelhead under these drought conditions and these minimum passage flows will result in stressful passage conditions for salmonids. The State Water Board has identified the

need for these drought emergency minimum flows during this drought period due to the lack of developed alternative water supplies to meet the emergency water supply conditions that exist during this drought period. All water users should take measures this year and in future years to develop alternative water supplies, since it is likely more protective and appropriate minimum flows for similar water shortage conditions will be established in the future.

Emergency Minimum Instream Base Flows and Pulse Flows if Adult CV SR Salmon and Adult CCV Steelhead are Present October 15 through June 15 on Mill Creek and Deer Creek

Adult Base Flows: The State Water Board has determined that the drought emergency minimum base flows recommended by NMFS and CDFW of 50 cfs or full inflow without diversions in Mill Creek and Deer Creek are necessary to provide adequate protection of adult CV SR salmon and CCV steelhead under the existing drought conditions from October 15 through June 15. This determination is based on a review of the best available science and information discussed below.

Justification for Mill Creek Adult CV SR Salmon and Adult CCV Steelhead Base Flow In the summer of 2021, NMFS and CDFW recommended that the State Water Board adopt, at a minimum, flow regulations similar to those adopted in 2015 considering the immediate need for action to protect Mill Creek and Deer Creek CV SR salmon and CCV steelhead (CDFW, 2021a; NMFS, 2021a). In 2014 and 2015 the State Water Board adopted emergency regulations establishing base flow of 50 cfs in Mill Creek during the drought emergency for the protection of adult salmonids during the October 15 through June 15 time period, based on recommendations by NMFS and CDFW. Both agencies acknowledged that newer information (CDFW, 2018) suggests that higher flows are necessary for the long-term protection of juvenile and adult salmonids; however, the emergency regulation flow requirements should provide emergency minimum flow protections during the current drought emergency.

The 2014 and 2015 emergency regulations' 50 cfs base flows supported adult CV SR salmon passage through the lower Mill Creek. Fish passage data collected at the video monitoring station at Ward Diversion Dam showed that 679 and 127 CV SR adult salmon passed the station in 2014 and 2015, respectively (Figure 5). Overall, passage dates were similar for the two critically dry years, e.g., from February 28 to June 20 in 2014 and from March 6 to June 6 in 2015. The majority of CV SR adult salmon, 95% in 2014 and 87% in 2015, migrated upstream during the emergency regulation base flow period of April 1 to June 15. Limited CV SR salmon migration was observed once instream flows dropped below 50 cfs and after June 15. Similar CV SR salmon migration patterns, showing increased migration in response to base and pulse flows were observed in 2020 and 2021 (Figures 6).

D.W. Alley & Associates' (1996) Instream Flow Incremental Methodology (IFIM) instream flow study concluded that a minimum flow of 74 cfs for adult spring-run and fall-run Chinook salmon passage was necessary during critically dry years, and that these drought emergency minimum flows are representative of stressful passage conditions for adult Chinook salmon. Additionally, they recommend higher minimum instream flows when additional flows are available, recognizing that higher instream flows will provide more favorable passage conditions for adult Chinook salmon.

In 2017, CDFW performed an instream flow study and produced a draft instream flow criteria to provide for the long-term protection, maintenance, and continued viability of stream-related fish and wildlife (CDFW, 2017a; CDFW, 2018). During the October-November migration period for all water year types, the instream flow recommendation is full unimpaired flow or 80% unimpaired flow if the USGS MLM gauge measurement is lower than 140 cfs. The recommended minimum instream flow criteria for December through February is 190 cfs for all water year types. The recommended flow to support CV SR salmon passage during critical water years is 180 cfs from March through May and 140 cfs in June. The minimum recommended instream flow for any water year type and month is 30 cfs.

During the fall 2014 and 2015, adult CCV steelhead passage occurred immediately following the implementation of the emergency regulation base flows (50 cfs for adult CCV steelhead) (Figure 7). Flows higher than 50 cfs were observed at the DWR MCH gauge beginning October 15 in 2014 and October 26 in 2015. Similar patterns of adult CCV steelhead passage in response to increased stream flows in the lower Mill Creek were observed during the fall of 2019 and 2020 (Figure 8).

2014 Mill Creek Flows and SV SR Salmon Passage Spring Run Count — MLM Flow — MCH Flow --- 50 cfs Spring-run Passage (#/day) Flow (cfs) 1/1/2014 2/1/2014 3/1/2014 4/1/2014 6/1/2014 2015 Mill Creek Flows and CV SR Salmon Passage Spring Run Count ——MLM Flow Spring-run Passage (#/day) Flow (cfs) 1/1/2015 2/1/2015 3/1/2015 5/1/2015

Figure 5. Daily stream flows at USGS (MLM) and DWR gauges (MCH) and adult CV SR salmon passage observed at the video station in the Mill Creek in 2014 and 2015.

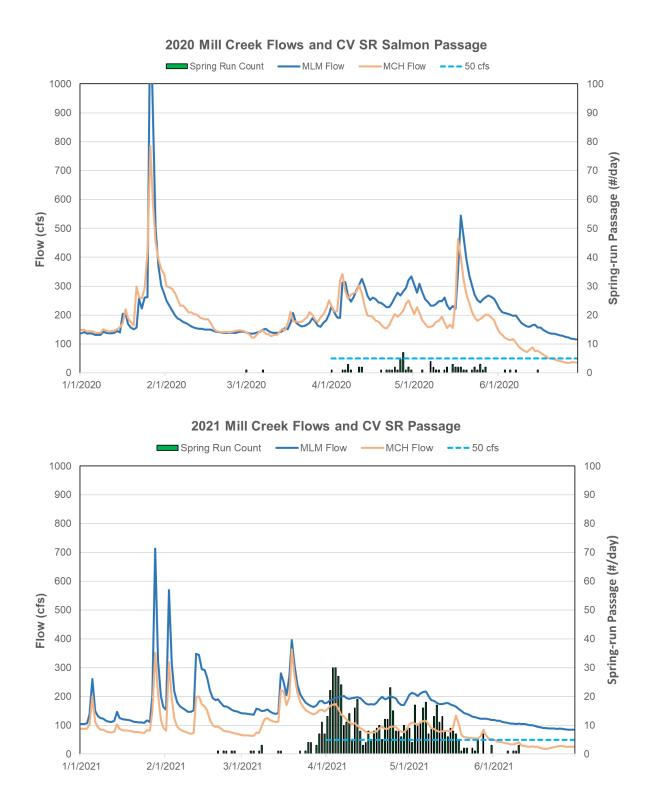


Figure 6. Daily stream flows at USGS (MLM) and DWR gauges (MCH) and adult CV SR salmon passage observed at the video station in the Mill Creek in 2020 and 2021.

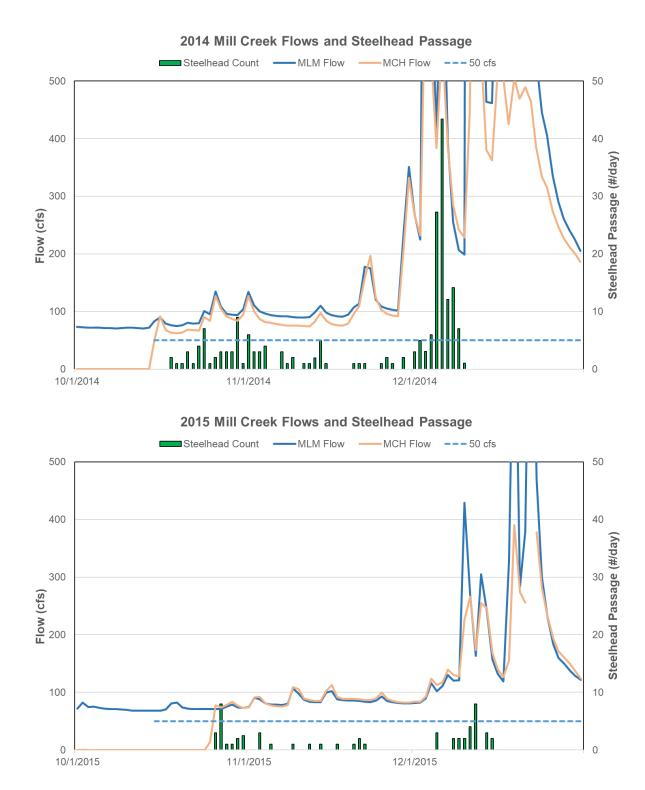


Figure 7. Daily stream flows at USGS (MLM) and DWR gauges (MCH) and adult CCV steelhead passage observed at the video station in the Mill Creek in 2014 and 2015.

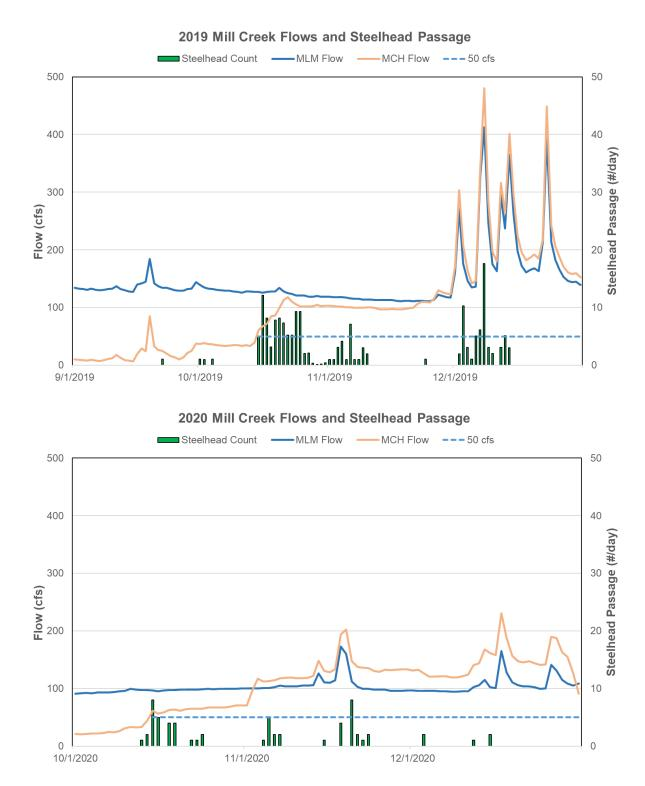


Figure 8. Daily stream flows at USGS (MLM) and DWR gauges (MCH) and adult CCV steelhead passage observed at the video station in the Mill Creek in 2019 and 2020.

Daily stream flow data collected at both MLM and MCH stations in Mill Creek from January 1999 to June 2021 were analyzed to assess whether the proposed drought emergency regulations would be needed to provide instream flows that would result in the successful, yet minimal, passage of CV SR salmon and CCV steelhead in Mill Creek. This time period represents the period of available quality flow data at both gauging stations and also reflects the hydrological conditions in recent decades. During the January 1999 to June 2021 time period, daily stream flows at the USGS 11381500 gauging station (MLM), located just upstream of significant water diversions, were greater than 50 cfs 100 percent of the time from October 15 to June 15 (Figure 9). However, daily flows at the DWR gauging station (MCH), located further downstream below major diversions, were frequently lower than 50 cfs, especially during October and June (Figure 10). Average monthly flows at MCH during November 1 through May 31 were mostly (>99%) greater than 50 cfs; therefore, there is a high probability that the 50 cfs minimum flow requirement can be met during this time period without reductions of diversions, even with historical diversion patterns. However, mean daily flows have been below 50 cfs for 27% and 62% of the time during June and October, respectively, indicating that meeting the 50 cfs drought emergency base flow during this drought period is unlikely without reduced diversions. Such depletion of stream flows in lower Mill Creek occurred during previous severe drought years. For example, while June average monthly flows at the USGS MLM upstream gauge were above 100 cfs during 2014 (107 cfs) and 2015 (101 cfs), average flows were mostly depleted (34 cfs in 2014 and 21 cfs in 2015) at the downstream DWR MCH gauging location.

During the months of June and October, the flow requirement of 50 cfs will be relaxed if adult salmonids are not present and in need of higher flows. However, if adult salmonids are present, indicating a need for higher flows, then this requirement will be implemented.

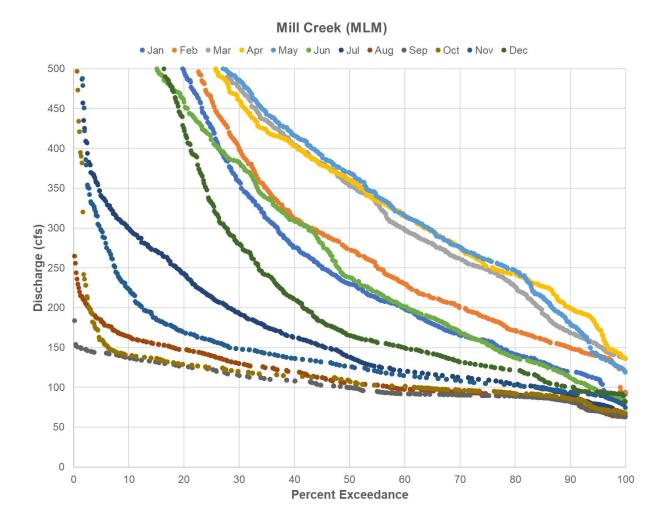


Figure 9. Daily flow exceedance plots at the USGS 11381500 gauging station (MLM) in Mill Creek. Data period: January 1999 – June 2021.

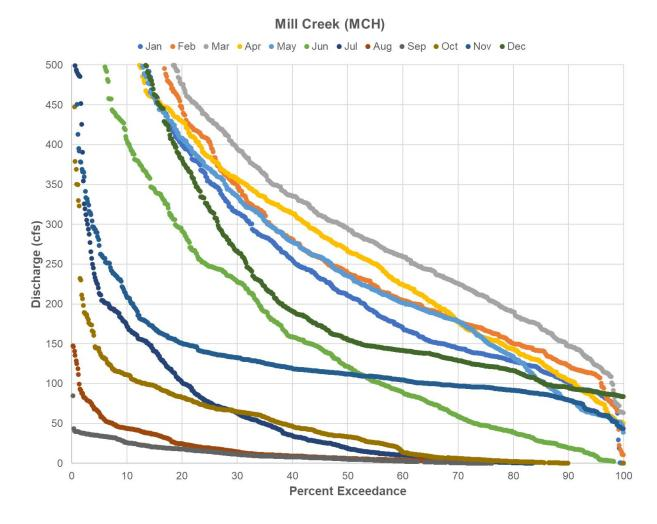


Figure 10. Daily flow exceedance plots at the DWR gauging station (MCH) in Mill Creek. Data period: January 1999 – June 2021.

Justification for Deer Creek Adult CV SR Salmon and Adult CCV Steelhead Base flow As noted, NMFS and CDFW recommended that the State Water Board adopt, at a minimum, flow regulations similar to those adopted in 2015 considering the immediate need for action to protect Mill Creek and Deer Creek CV SR salmon and CCV steelhead (CDFW, 2021a; NMFS, 2021a). Like for Mill Creek in 2014 and 2015, the State Water Board adopted emergency regulations establishing base flow of 50 cfs in Deer Creek during that drought emergency for the protection of adult salmonids during the October 15 through June 15 time period.

The 2014 and 2015 emergency regulations' 50 cfs base flows supported adult CV SR salmon passage through the lower Deer Creek. Fish passage data collected at the video monitoring station at the SVRIC Diversion Dam showed that 830 and 268 CV SR adult salmon passed the station in 2014 and 2015, respectively (Figures 11). Overall, passage dates were similar for the two critically dry years, e.g., from February 27 to June 4 in 2014 and from February 21 to June 4 in 2015. The majority of CV SR adult salmon, 76% in 2014 and 64% in 2015, migrated upstream during the emergency regulation base flow period of April 1 to June 15. Limited CV SR salmon migration was observed once instream flows dropped below 50 cfs and after June 15. CV SR salmon migration patterns observed in 2020 and 2021 were similar to those in 2014 and 2015 (Figure 12).

In 2007, as part of the Deer Creek Flow Enhancement Program, CDFW developed an adult upstream fish transportation flow objective of 50 cfs in Deer Creek. This minimum preliminary flow objective was derived from the comparable east-side streams in the Northern Sacramento Valley, such as Mill Creek (DCID, 2007). Due to the similarities in the geology, geomorphology and hydrology of Deer Creek and Mill Creek, the State Water Board has concluded that comparison between these two watersheds is justified.

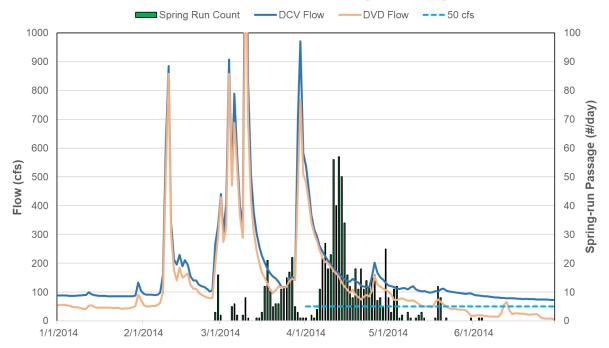
As part of a field and aerial photography review of passage and stream conditions in the lower Deer Creek, researchers identified multiple locations with 0.5 feet or less water depth at 49 cfs (Kopp and Demko, 2014). Overall, the assessment identified 6 locations in the creek that would have water depths 1 foot or less at 49 cfs; however, it appeared that all but one location would be passable for adult and juvenile salmonids at flows less than 50 cfs.

In 2017, CDFW performed an instream flow study for Deer Creek (CDFW, 2017b); however, CDFW has not yet produced an instream flow criteria recommendation. Nevertheless, the empirical analyses suggest similarities in the instream flow needs between Deer Creek and Mill Creek. For example, the instream flow study conducted by CDFW for the Deer Creek concluded that a flow of 145 cfs is required to achieve the smallest increment of two feet of stream width meeting the 0.9 feet depth criteria for Chinook salmon passage, which is similar to what was found for Mill Creek (140 cfs,

CDFW, 2017a). Likewise, a flow of 75 cfs was required to generate the smallest increment of two feet stream width meeting the 0.7 feet depth criteria for adult CCV steelhead migration, which is similar to the 90 cfs needed in Mill Creek. Implementation of the 50 cfs base flow requirement in Deer Creek should support adult CV SR salmon migration during critical drought periods; however, this base flow will likely not be supportive for the long-term management of the species.

During the fall 2014 and 2015, adult CCV steelhead passage occurred immediately following the implementation of the emergency regulation base flows (50 cfs for adult CCV steelhead) at Deer Creek (Figure 13). Flows higher than 50 cfs were observed at the DWR DVD gauge beginning October 16 in 2014 and October 23 in 2015. Similar patterns of adult CCV steelhead passage in response to increased stream flows during fall were observed at Deer Creek in 2019 and 2020 (Figure 14).

2014 Deer Creek Flows and Spring-run Passage



2015 Deer Creek Flows and Spring-run Passage

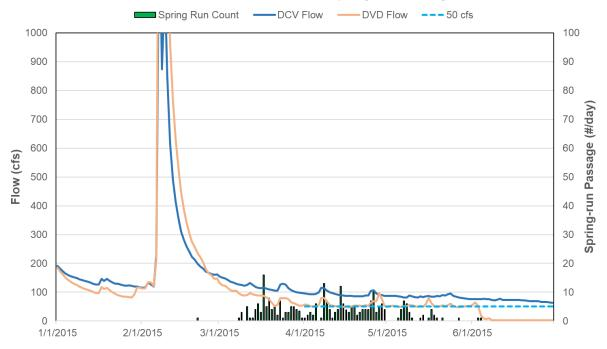


Figure 11. Daily stream flows at USGS (DCV) and DWR gauges (DVD) and adult CV SR salmon passage observed at the video station in the Deer Creek in 2014 and 2015.

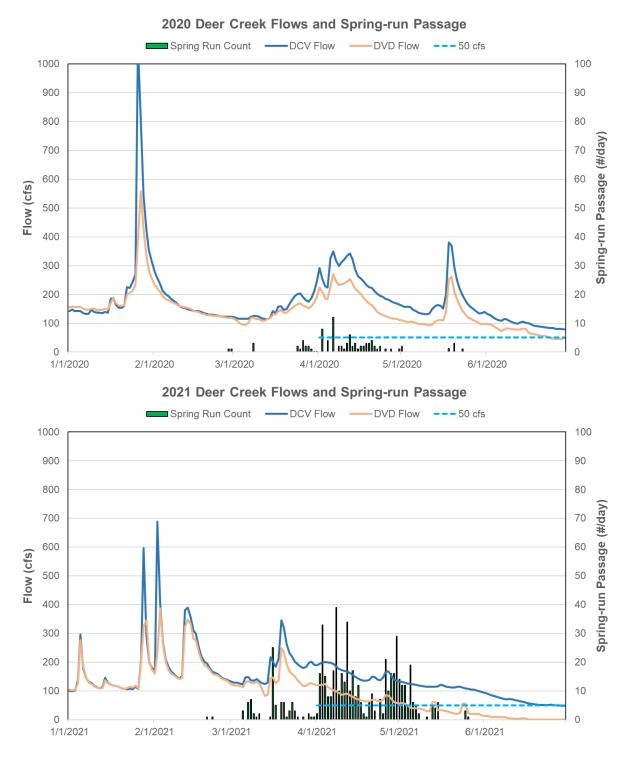


Figure 12. Daily stream flows at USGS (DCV) and DWR gauges (DVD) and adult CV SR salmon passage observed at the video station in the Deer Creek in 2020 and 2021.

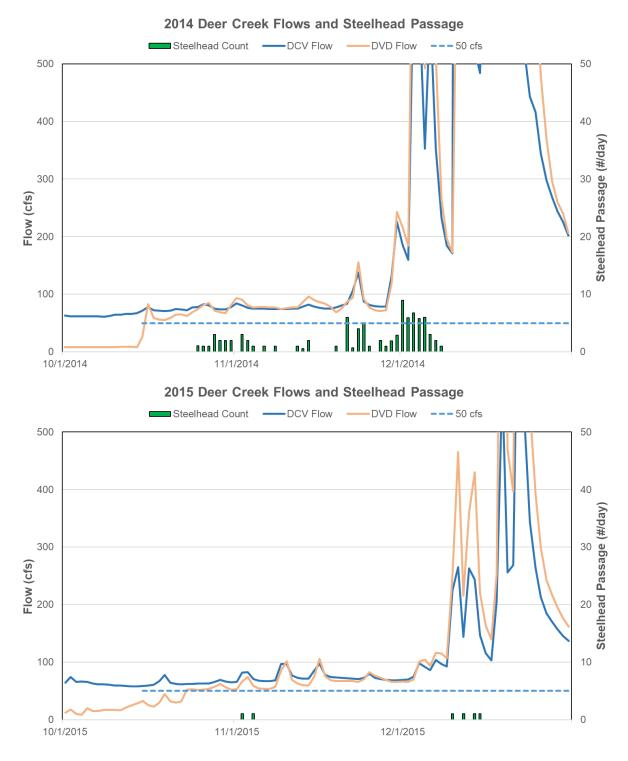


Figure 13. Daily stream flows at USGS (DCV) and DWR gauges (DVD) and adult CCV steelhead passage observed at the video station in the Deer Creek in 2014 and 2015.

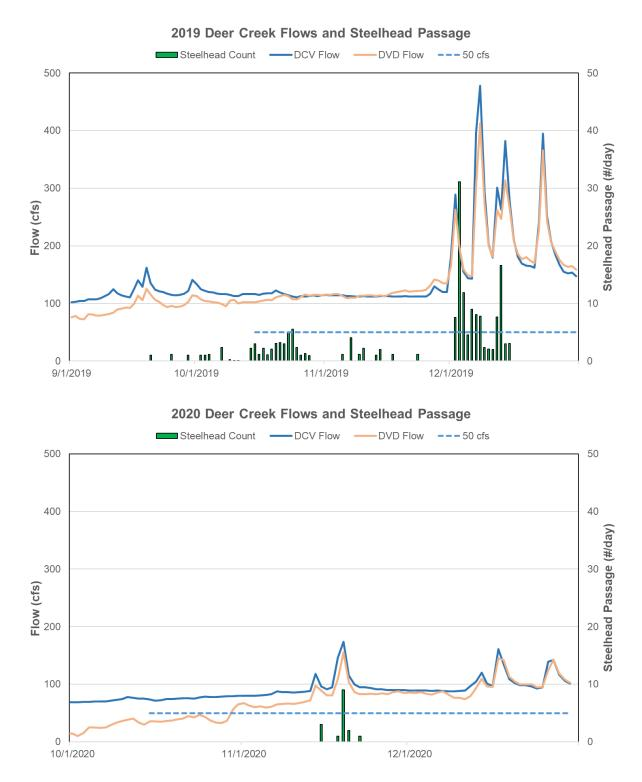


Figure 14. Daily stream flows at USGS (DCV) and DWR gauges (DVD) and adult CCV steelhead passage observed at the video station in the Deer Creek in 2019 and 2020.

Daily stream flow data collected at DCV and DVD gauging stations from October 1998 to June 2021 were analyzed to assess whether the proposed drought emergency regulations would be needed for adequate instream flows that would result in the successful, yet minimal, passage of CV SR salmon and CCV steelhead in Deer Creek. This time period represents the period of available quality flow data at both gauging stations and also reflects the hydrological conditions in recent decades.

During the October 1998 to June 2021 time period, daily stream flows at the USGS 11383500 gauging station (DCV), located upstream of significant water diversions, were greater than 50 cfs 100 percent of the time from October 15 to June 15 (Figure 15). However, daily flows at the DWR gauging station (DVD), located further downstream below major diversions, were frequently lower than 50 cfs, especially during October and June (Figure 16). Average monthly flows at DVD during December 1 through May 31 were mostly greater than 50 cfs 100% of time; therefore, there is a high probability that the 50 cfs minimum flow requirement can be met during this time period without reductions of diversions, even with historical diversion patterns. Daily flows during November were greater than 50 cfs more than 97% of time. However, mean daily flows have been below 50 cfs for 53% and 52% of the time during June and October, respectively, indicating that meeting the 50 cfs drought emergency base flow during this drought period is unlikely without reduced diversions. Such depletion of stream flows in Deer Creek occurred during previous severe drought years. For example, while June average monthly flows at the upstream USGS DCV gauge were above 50 cfs during 2014 (79 cfs) and 2015 (72 cfs), average flows were mostly depleted (22 cfs in 2014 and 9 cfs in 2015) at the downstream DWR DVD gauging location.

If adult salmonids are present indicating a need for higher flows, then this requirement will be implemented.

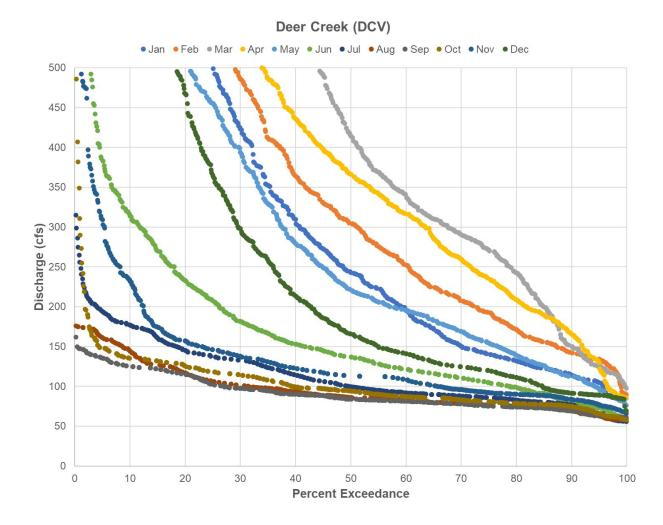


Figure 15. Daily flow exceedance plots at the USGS 11383500 gauge (DCV) in Deer Creek. Data period: October 1998 – June 2021.

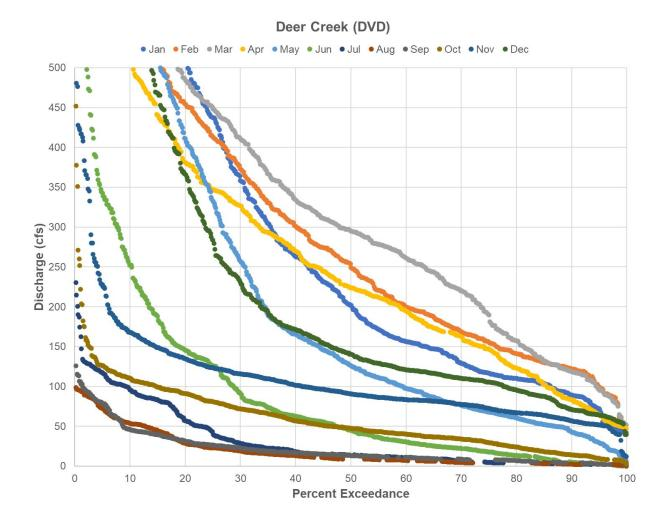


Figure 16. Daily flow exceedance plots at the DWR gauge (DVD) in Deer Creek. Data period: October 1998 – June 2021.

Adult Pulse Flows: A pulse flow is a substantial increase in river discharge over a period of days or weeks, which, among other benefits, provides fishes with an opportunity and often the necessary cues to move to seasonal habitats. Pulse flows can help juvenile fish to swim towards the ocean, or help adult fish to swim towards spawning habitats. Additionally, pulse flows can result in water temperature reductions or provide fish access to floodplain habitats, both of which can benefit native fishes. Furthermore, a ramping down period for pulse flows is common practice and aids in the prevention of stranding of fish (Nagrodski et al., 2012). Historically in the Central Valley, relatively low-magnitude natural pulse flows occurred from late autumn until early spring in response to rainfall, followed by snow melt-driven pulses from spring through early summer (Zeug et al., 2014).

The State Water Board has determined that the pulse flows recommended by CDFW, in consultation with NMFS, of full inflow without diversions in Mill Creek and Deer Creek exceeds the pulse flow volume necessary to provide adequate protection of Adult CV SR salmon under the existing drought conditions during April 1 to June 15 in Mill Creek and Deer Creek. The State Water Board has determined that pulse flows of 100 cfs or full natural flow without diversions, whichever is less, in Mill Creek and Deer Creek (April 1-June 15) are necessary to balance beneficial uses existing under these drought conditions. These pulse flows provided positive responses to salmon migration in 2014 and 2015.

A flow ramping down period at the end of a pulse flow may be required by the Deputy Director if requested by CDFW or NMFS. Pulse flows may be required when Adult CV SR salmon are observed in the lower reaches of Deer Creek or Mill Creek. This requirement applies to each pulse flow event indicated above. The flow ramp down period is part of the pulse flow period. When required, pulse flows are in lieu of and not in addition to base flow requirements for the duration of the pulse flow. The pulse flow duration will last a minimum of 24 hours to a maximum of 72 hours determined by the presence of fish observed and desired migration movements upstream. The duration will be determined by the Deputy Director in consultation with CDFW and NMFS. This determination is based on a review of the best available science and information discussed below.

Justification for Mill Creek and Deer Creek Adult CV SR Salmon Pulse Flow CDFW, in consultation with NMFS, recommended providing three pulse flows on each creek between April 1, 2022 and June 15, 2022 as an additional flow action necessary to protect listed salmonids during drought conditions (CDFW, 2021). CDFW recommends pulse flows because salmonids have evolved to take advantage of natural pulse flow events to successfully complete freshwater migrations and managed pulse flows are a critical tool to utilize in impaired stream reaches during drought periods.

CDFW has documented the association between pulse flow events and increased numbers of adult CV SR salmon migrating in Mill Creek during periods of drought. For example, in May 2013 CDFW coordinated a cessation of diversions at Ward Dam with the LMMWC to temporarily increase the lower Mill Creek flow from 55 cfs to 94 cfs (CDFW, 2014a). During the three-day pulse flow event, thirty-two adult CV SR salmon were observed passing through a video monitoring station. Coordinated and natural pulse flow events during the 2014 and 2015 drought period were associated with increased upstream migration of adult CV SR salmon (CDFW, 2017a) (Figure 5). In 2014, 13 percent of the CV SR salmon run in Mill Creek (88 fish) passed during pulse flows (CDFW, 2014b). Two small flow pulses were provided in Mill Creek on May 18 and 28, 2021, with average daily flows of 134 cfs and 85 cfs, respectively, and they resulted in increased CV SR salmon passage (Figure 6).

Similar to Mill Creek, pulse flow events on Deer Creek are associated with increased CV SR salmon migration. For example, during 2014 and 2015, CDFW coordinated pulse flow events to facilitate adult salmonid passage, and it was evident that upstream fish movement was a response to the pulse flow events (CDFW 2017b; Figures 5 and 11). In addition, two small flow pulses were provided in Deer Creek during the spring 2021 with average daily flows of 62 cfs and 56 cfs in May 13 and May 25, respectively, and they resulted in increased CV SR salmon passage (Figure 12).

Based on this information, the State Water Board has determined that a spring pulse flow of 100 cfs following a base flow period of 50 cfs should be expected to facilitate adult CV SR salmon migration on Mill and Deer Creeks, while minimizing impacts to other beneficial uses of water. The State Water Board has determined that the number and timing of pulse flow events should be determined through an evaluation of the relevant environmental and biological factors to allow for more flexibility and to maximize the beneficial use of water.

Emergency Minimum Instream Base Flows and Pulse Flows if Juvenile CV SR Salmon or Juvenile CCV Steelhead are Present and Adult CV SR Salmon and/or Adult CCV Steelhead are not Present from October 15 through June 30 on Mill Creek and Deer Creek

<u>Juvenile Base Flows:</u> The State Water Board has determined that the emergency minimum base flow recommended by NMFS in consultation with CDFW of 20 cfs or full inflow without diversions in Mill Creek and Deer Creek (October 15-June 30) are necessary to provide adequate protection of juvenile CV SR salmon and CCV steelhead under the existing drought conditions. This determination is based on a review of the best available science and information discussed below.

Justification for Mill Creek Juvenile CV SR Salmon and Juvenile CCV Steelhead Base Flow

NMFS and CDFW have recommended a base flow of 20 cfs during this drought emergency for the protection of juvenile salmonids in Mill Creek during the October 15 through June 30 time period.

A critical riffle assessment conducted in 1995 (D.W. Alley & Associates, 1996) concluded that 27 cfs is expected to provide good juvenile passage conditions in the lower 5.25 miles of Mill Creek. Additionally, D.W. Alley & Associates (1996) assumed that CCV steelhead and CV SR salmon juveniles would out-migrate at comparable sizes, and that 27 cfs is appropriate for both species.

Juvenile salmonid monitoring data using rotary screw traps at the Mill Creek (CDFW, 2021c) indicate that there are two CV SR salmon juvenile migration periods, from mid-October to mid-January and from early-March to mid-June. CCV steelhead also have the similar migration periods. CV SR salmon originating from the tributary systems such as Mill Creek could slow growth rates and delayed outmigration timing resulting from low water temperatures in high elevation rearing habitats. Inadequate flows might impact outmigration of juvenile Chinook salmon and steelhead (CDFW 2017a). The delayed growth and outmigration timing often results in exposure to low flows and elevated water temperatures in the lower reaches. Low streamflow in lower Mill Creek was identified as a major limiting factor affecting successful passage to the mainstem Sacramento River and ultimate survival of CV SR salmon juveniles (Notch et al., 2020). While emergency drought base flows of 50 cfs were provided, CV SR salmon juvenile outmigration during 2014 and 2015 had the lowest survival rates among the 5-year study period from 2013 to 2017 (Notch et al., 2020).

CDFW (2012) collected daily rotary screw trap data on Mill Creek juvenile spring-run and fall-run Chinook out-migrants over the period of 1996-2009, and found that mean daily flows above 20 cfs were typical during juvenile outmigration.

Based on the flows data analyzed (January 1999 – June 2021), average daily stream flows at the USGS gauge 11381500 (MLM) were greater than 20 cfs in 100 percent of the time during October-June (Figure 9). However, at the DWR gauge (MCH) which is located below major water diversions, monthly average flows were below 20 cfs in 10 percent of the time during June and 40 percent of the time during October; daily average flows were higher than 20 cfs during November-May (Figure 10). Therefore a 20 cfs flow requirement for juvenile salmonids migration from November 1 through May 31 has a high probability of being met under historical diversion patterns, but during June and October it is more likely that diversion reductions will be necessary under severe drought conditions.

Justification for Deer Creek Juvenile CV SR Salmon and Juvenile CCV Steelhead Base Flow

NMFS and CDFW have recommended a base flow of 20 cfs during this drought emergency for the protection of juvenile salmonids in Deer Creek during the October 15 through June 30 time period.

Juvenile salmonid monitoring data using rotary screw traps in Deer Creek (CDFW, 2021c) indicate that there are two CV SR salmon juvenile migration periods, from mid-October to mid-January and from early-March to mid-June. CCV steelhead also have the similar migration periods. It is presumed that the base flow requirements for lower Deer Creek to sustain adequate passage and survival for outmigrating juveniles could be similar to those for Mill Creek, given the similarities in stream hydrology and distribution of salmonid spawning and rearing habitats. During October 1998 – June 2021, average daily stream flows at the USGS gauge 11383500 (DCV) were greater than 20 cfs in 100 percent of the time during October-June (Figure 15). However, at DWR gauge (DVD), which is below significant valley diversions, average monthly flows were below 20 cfs in 3 percent of the time during May, 27 percent during June, and 16 percent during October; flows were greater than 20 cfs in other months (Figure 16). Therefore a 20 cfs flow requirement from November 1 through May 31 has a high probability of being met under historical diversion patterns, but during June and October it is more likely that diversion reductions will be necessary under severe drought conditions.

Juvenile Pulse Flows: The State Water Board has determined that pulse flows of 100 cfs or full flow without diversions, whichever is less, in Mill Creek and Deer Creek (June 1-June 15) are necessary to provide adequate protection of juvenile CV SR salmon and juvenile CCV steelhead under the existing drought conditions. Pulse flows may be required when juvenile CV SR salmon or CCV steelhead are observed in the lower reaches of Deer Creek or Mill Creek. When required, pulse flows are in lieu of and not in addition to base flow requirements for the duration of the pulse flow. A flow ramp down period at the end of a pulse flow may be included if requested by CDFW or NMFS. The flow ramp down period is part of the pulse flow period. The pulse flow duration will last a minimum of 24 hours to a maximum of 48 hours determined by the presence of fish observed and desired migration movements downstream into the Sacramento River. This pulse flow is designed to push juvenile salmonids out of each tributary and into the Sacramento River before curtailments are ceased and low streamflow conditions occur and instream habitat connectivity with the Sacramento River is lost. The duration will be determined by the Deputy Director in consultation with CDFW and NMFS. This determination is based on a review of the best available science and information discussed below.

Justification for Mill Creek and Deer Creek Juvenile CV SR Salmon and Juvenile CCV Steelhead Pulse Flows

NMFS and CDFW have recommended that the State Water Board adopt pulse flow requirements in Mill Creek and Deer Creek for juvenile CV SR salmon and CCV steelhead, at a minimum, similar to those adopted in 2015. Pulse flow events provide short-term benefits to juvenile Chinook out-migrants and are hypothesized to synchronize downstream movement of juveniles (Jager and Rose 2003). Mill Creek and Deer Creek are often completely or nearly dewatered during the late spring and summer. The pulse flow events are necessary to cue the juveniles to migrate out of the creeks prior to losing connectivity to the Sacramento River. A ramping down period for pulse flows is common practice and aids in the prevention of stranding of fish (Nagrodski, et al., 2012). Juvenile outmigration data from several other Bay-Delta tributary watersheds indicates that pulse flow events tend to prompt juvenile Chinook outmigration (Demko and Cramer, 1995; CDFW, 2004; Montgomery et al., 2009).

Flow pulses would help to sustain the adequate passage conditions for and survival of outmigrating juvenile salmonids during the drought emergency conditions. Despite the emergency drought base flows of 50 cfs provided during 2014 and 2015, outmigrating CV SR salmon juvenile suffered the highest mortality rates in lower Mill Creek among the 5-year study period (2013-2017) (Notch et al., 2020). The low juvenile outmigration survival was attributed to the low stream flows and elevated water temperature in the lower Mill Creek reach. Flows much higher than the 50 cfs base flows would be needed to ensure successful passage and to maintain high survival rates during juvenile salmonid outmigration period, which would lead to the sustainable spawning adult populations (Notch, 2017; Notch et al., 2020). Higher flows provided as flow pulses could improve the juvenile outmigration conditions.

Proposed Emergency Regulation Section 876.7

Proposed section 876.7 would prohibit, for the duration of the emergency regulation, inefficient domestic lawn watering irrigation practices in the Mill Creek and Deer Creek watersheds. There are several alternatives to the flood irrigation of domestic lawns that could be employed in the Mill Creek and Deer Creek watersheds. Cessation of inefficient flood irrigation of domestic lawns will help to maximize the beneficial use of water during this period of extreme drought. For purposes of this regulation, inefficient surface water use for domestic lawn watering means the application of more than 18.5 gallons per day per 100 square feet, which is the quantity identified in California Code of Regulations, title 23, section 697 as reasonably necessary to support a new water right application.

Proposed Emergency Regulation Section 878.1

Existing section 878.1 describes the procedure for a water user subject to a curtailment order to continue diversion of a limited amount of water under an authorized exception for serving minimum human health and safety needs. Diversions serving such needs at a rate of 55 gallons per capita per day or less may proceed without further approval from the Deputy Director and require submittal of a certification providing specified information to demonstrate necessity as well as diligence in reducing water demands and seeking out alternative water supplies.

Diversions needed to serve minimum human health and safety needs at a rate greater than 55 gallons per capita per day, or which cannot be quantified on a per capita per day basis, cannot proceed in an amount exceeding 55 gallons per capita per day unless and until the diverter submits a petition containing the information specified in this section and receives approval from the Deputy Director. Diversions not exceeding 55 gallons per capita per day that are necessary to resolve immediate human health or safety threats may proceed while a petition is being prepared or pending. Proposed amendments to this section make it applicable to recipients of curtailment orders in the Mill Creek and Deer Creek watersheds in addition to the Russian River and Delta watersheds.

Proposed Emergency Regulation Section 878.4

Proposed section 878.4 provides that water right holders and claimants in Mill Creek and Deer Creek watersheds subject to a curtailment order may propose local cooperative solutions or voluntary agreements with NMFS or CDFW that achieve the purposes of the curtailment process described under section 876.5 as an alternative to curtailment. Proposals must demonstrate that the cooperative solutions or voluntary agreements will not injure non-party legal users of water or result in an unreasonable impact on fish and wildlife. The Deputy Director may approve a proposal subject to conditions, including record keeping and reporting requirements. Diversions made under such proposals are subject to the terms of Article 24, including reporting, compliance, and enforcement.

Proposed Emergency Regulation Section 879

Existing section 879 sets forth the reporting requirements for water right holders in the Delta and Russian River watersheds that are subject to a curtailment order, including requirements applicable to diversions under an authorized exception to curtailment.

The proposed addition to this section imposes reporting requirements for water right holders and claimants in Mill Creek and Deer Creek watersheds to inform the curtailment process described under section 876.5. This would require recipients of orders to submit certifications regarding their diversion and use. In addition, it would

allow the Deputy Director to require water right holders and claimants to provide additional information reasonably necessary to assess their compliance with this article.

<u>Information Relied Upon</u>

Armentrout, S., H. Brown, S. Chappell, M. Everett-Brown, J. Fites, J. Forbes, M. McFarland, J. Riley, K. Roby, A. Villalovos, R. Walden, D. Watts, and M. R. Williams. 1998. Watershed Analysis for Mill, Deer and Antelope Creeks. Almanor Ranger District. Lassen National Forest.

Azat, J. 2021. GrandTab 2021. California Central Valley Chinook population database report. California Department of Fish and Wildlife, Fisheries Branch. Accessed at: https://nrm.dfg.ca.gov/FileHandler.ashx?DocumentID=84381 on August 27, 2021.

Berens. 2002. Lower Deer Creek Restoration and Flood Management: Feasibility Study and Conceptual Design. Accessed at: https://nrm.dfg.ca.gov/FileHandler.ashx?DocumentVersionID=10210.

CALFED Bay-Delta Program. 2000. *Ecosystem Restoration Program Plan. Volume 3:* Strategic Plan for Ecosystem Restoration. July. Sacramento, CA. Accessed at: http://calwater.ca.gov/content/Documents/ERPP Vol 3.pdf on May, 8, 2014.

California Department of Forestry and Fire Protection (CAL FIRE). 2021. California Department of Forestry and Fire Protection website, Stats and Events. Accessed at: https://www.fire.ca.gov/stats-events/ on September 10, 2021.

California Department of Fish and Wildlife (CDFW). 2014a. 2013 Mill Creek Pulse Flow write-up. Unpublished data/memo. Red Bluff Fisheries Office Files.

California Department of Fish and Wildlife (CDFW). 2014b. 2014 MCVS Spring Chrisal Summary. Unpublished data/memo. Red Bluff Fisheries Office Files.

California Department of Fish and Wildlife (CDFW). 2017a. Instream flow evaluation: temperature and passage assessment for salmonids in Mill Creek, Tehama County. Stream Evaluation Report 17-1. California Department of Fish and Wildlife Instream Flow Program, Sacramento, CA. January 2017.

California Department of Fish and Wildlife (CDFW). 2017b. Instream flow evaluation: temperature and passage assessment for salmonids in Deer Creek, Tehama County. Stream Evaluation Report 17-2. California Department of Fish and Wildlife Instream Flow Program, Sacramento, CA. October 2017.

California Department of Fish and Wildlife (CDFW). 2018. Draft Instream Flow Criteria Mill Creek, Tehama County. California Department of Fish and Wildlife Instream Flow Program, Sacramento, CA. January 2018.

California Department of Fish and Wildlife (CDFW). 2020. Operation of Antelope Creek Diversions (Lake or Streambed Alteration Agreement No. 1600-2018-0693-R1. Northern Region, Redding, CA. August 28, 2020.

California Department of Fish and Wildlife (CDFW). 2021a. Letter to Eileen Sobeck, State Water Resources Control Board regarding 2021 Drought Emergency Minimum Flow Recommendations for Mill and Deer Creeks, Tehama County. August 9, 2021. Available:

https://www.waterboards.ca.gov/waterrights/water_issues/programs/drought/mill_deer_creeks/docs/20210809_letter_from_cdfw_to_the_swrcb_exec_dir.pdf

California Department of Fish and Wildlife (CDFW). 2021b. Letter to Bill Hardwick, Los Molinos Mutual Water Company regarding Response Outline of Key Terms for Drought Year 2021 Actions on Mill Creek, Tehama County. June 9, 2021. Available: https://www.waterboards.ca.gov/drought/mill-deer-creeks/docs/20210609 letter from cdfw.docs/20210609 letter from cdfw.docs/20210609

California Department of Fish and Wildlife (CDFW). 2021c. Mill and Deer Monitoring Data. Unpublished data, email correspondences dated, August 6, 12, and 13.

California Department of Water Resources (DWR). 2021a. Northern Sierra 8-Station Precipitation (inches) Water Year 2021 Thursday, August 26, 2021. https://cdec.water.ca.gov/reportapp/javareports?name=TAB ESI.pdf.\

California Department of Water Resources (DWR). 2021b. California Data Exchange Center – Snow Course Measurements.

https://cdec.water.ca.gov/reportapp/javareports?name=COURSES.

California Department of Water Resources (DWR). 2021c. Drought + Heat = Increased Impacts. Published: June 17, 2021. https://water.ca.gov/News/Blog/2021/June/Drought-Heat-Increased-Impacts.

California Department of Water Resources and U.S. Bureau of Reclamation (DWR & Reclamation). 2021. State Water Project and Central Valley Project Drought Contingency Plan: May 1, 2021 – September 30, 2021. https://water.ca.gov/-/media/DWR-Website/Web-Pages/Programs/State-Water-Project/Files/ITP/CVP-and-SWP-Drought-Plan-20210514-DRAFT--V6-a11y.pdf.

California Office of Administrative Law (OAL). 2014. Notice of Approval of Emergency Regulatory Action, Government Code Sections 11346.1 and 11349.6. OAL File No. 2014-0523-05 E. Accessed at:

https://www.waterboards.ca.gov/waterrights/water_issues/programs/drought/docs/mill_deer_antelope_creeks/2014_0523_05e.pdf.

Demko, D.B. and S.P. Cramer, 1995. "Effects of pulse flows on juvenile Chinook migration in the Stanislaus River," Annual Report for 1995. Prepared by S.P. Cramer & Associates, Inc. for the Oakdale Irrigation District, Oakdale, CA, and South San Joaquin Irrigation District, Manteca, CA.

D.W. Alley & Associates. 1996. IFIM Modeling of Critical Passage Riffles, with Recommended Passage Flows for Chinook Salmon in Lower Mill Creek, Tehama County, California, 1995. DWA Project #132-01.

Guffanti, M., Clynne, M.A., Muffler, L. J. P. and J.G. Smith, 1989. "Spatial Temporal and Compositional Trends of Volcanism in the Lassen Region of Northeastern California," In: Proceedings of workshop XLIV; geological, geophysical, and tectonic setting of the Cascade.

Jager, H.I., and K.A. Rose, 2003. Designing Optimal Flow Patterns for Fall Chinook Salmon in a Central Valley, California, River, North American Journal of Fisheries Management 23:1-21.

Kondolf, G.M, Smeltzer, M., Williams, J.G., and N. Lassettre. 2001. Fluvial Geomorphic Study of Mill Creek Tehama County, California. Prepared for US Fish and Wildlife Service. Stockton CA. 130p.

Kopp, G. and D. Demko. 2014. "Review of Passage and Stream Conditions in the lower Deer Creek." Prepared by Fishbio, Oakdale, CA, for Paul Minasian. July 28, 2014.

Lindley S.T., R.S. Schick, E. Mora, P.B. Adams, J.J. Anderson, S. Greene, C. Hanson, B.P. May, D.R. McEwan, R.B. MacFarlane, C. Swanson, and J.G. Williams. 2007. Framework for Assessing Viability of Threatened and Endangered Salmon and Steelhead in the Sacramento-San Joaquin Basin. San Francisco Estuary and Watershed Science Volume 5, Issue 1 (February 2007), Article 4.

Los Molinos Mutual Water Company (LMMWC). 2021. Outline of Key Terms for Drought Year 2021 Actions on Mill Creek.

https://www.waterboards.ca.gov/drought/mill_deer_creeks/docs/20210513_lmmwc_outline of key terms for mill creek.pdf.

MacWilliams, M. L., R. L. Street, and P. K. Kitanidis, 2004. Modeling Floodplain Flow on Lower Deer Creek, CA., River Flow 2004: Proceedings of the Second International Conference on Fluvial Hydraulics. Greco, Carravetta, & Della Morte (eds.), Vol. 2, 1429-1439, Balkema.

McEwan, D. and T.A. Jackson. 1996. Steelhead Restoration and Management Plan for California. State of California, Resources Agency, Department of Fish and Game, Inland Fisheries Division. 234 p.

Montgomery, J., Watry, C.B., Gray, A., and J.E. Merz. 2009. Juvenile Salmonid Outmigration Monitoring at Hatfield State Park in the Lower Merced River, California. 2009 Annual Report. Prepared for U.S. Fish and Wildlife Service, Anadromous Fish Restoration Program. Grant No. 813326G009.

Moyle, P. B. 2002. Inland Fishes of California, 2nd edition, Berkeley, CA: University of California Press.

Nagrodski, A., Ruby, G.R., Hesler, C.T, Taylor, M.K., and S.J. Cooke. 2012. Fish Stranding in freshwater systems: sources, consequences and mitigation. *J. Env. Mgmt.*, Vol 103. pp.133-141.

National Marine Fisheries Service (NMFS). 1998. Factors Contributing to the Decline of Chinook Salmon: An Addendum to the 1996 West Coast Steelhead Factors for Decline Report. Portland, Oregon: Protected Resources Division, National Marine Fisheries Service.

National Marine Fisheries Service (NMFS). 2014. Final Recovery Plan for the Evolutionarily Significant Units of Sacramento River Winter-run Chinook Salmon and Central Valley Spring-run Chinook Salmon and the Distinct Population Segment of California Central Valley Steelhead. Pages 427 *in*. NMFS, Sacramento, California. Accessed at: https://www.fisheries.noaa.gov/resource/document/recovery-plan-evolutionarily-significant-units-sacramento-river-winter-run on July 12, 2021.

National Marine Fisheries Service (NMFS). 2015. "Re: Minimum Protection Flows for Listed Salmonids during the 2015 California Drought for Mill, Deer and Antelopes creeks in the California Central Valley, Received February 2, 2015

National Marine Fisheries Service (NMFS). 2016. Programmatic Endangered Species Act Section 7(a)(2) Biological Opinion, and Magnuson-Stevenson Conservation and Management Act Essential Fish Habitat Response, for Fish Passage Improvement Projects on Mill and Deer creeks to improve upstream and downstream fish passage at Upper Dam on Mill Creek, Lower Deer Creek Falls, the Deer Creek Irrigation District's Diversion Dam, and Stanford Vina Irrigation Company's Diversion Dams on Deer Creek. Accessed at:

https://www.fws.gov/redbluff/PDF/AFRP/Deer/Final%20201604%20BO%20Fish%20Passage%20Improvement%20Projects%20for%20Mill%20&%20Deer%20Creeks%20-%20Tehama%20County.pdf on August 27, 2021.

National Marine Fisheries Service (NMFS). 2021a. Letter to Eileen Sobeck, State Water Resources Control Board regarding Emergency Drought Regulations for Listed Salmonids during the 2021 California Drought for Mill and Deer creeks in the California Central Valley. Available:

https://www.waterboards.ca.gov/waterrights/water_issues/programs/drought/mill_deer_creeks/docs/20210730 letter from nmfs to the swrcb exec dir.pdf

National Marine Fisheries Service (NMFS). 2021b. Letter to Bill Hardwick, Los Molinos Mutual Water Company regarding Mill Creek, Drought Year 2021. June 11, 2021. Available:

https://www.waterboards.ca.gov/drought/mill deer creeks/docs/20210611 letter from nmfs to lmmwc.pdf.

National Marine Fisheries Service (NMFS). 2021c. Letter to Mike Wallace, Stanford Vina Ranch Irrigation Company regarding Deer Creek, Drought Year 2021. June 11, 2021. Available:

https://www.waterboards.ca.gov/drought/mill_deer_creeks/docs/20210611_letter_from_nmfs_to_svric.pdf

Notch, J. 2017. Out-migration survival of wild Chinook salmon (*Oncorhynchus tshawytscha*) smolts from Mill Creek through the Sacramento River during historic drought conditions. MS Thesis. UC Santa Cruz.

Notch, J.J., A.S. McHuron, C.J. Michel, F. Cordoleani, M. Johnson, M.J. Henderson, and A.J. Ammann. 2020. Outmigration survival of wild Chinook salmon smolts through the Sacramento River during historic drought and high water conditions. Environmental Biology of Fish 103:561-576. https://doi.org/10.1007/s10641-020-00952-1.

Office of the Federal Register, National Archives and Records Administration (OFR) 2005. 50 CFR Part 226, Endangered and Threatened Species; Designation of Critical Habitat for Seven Evolutionarily Significant Units of Pacific Salmon and Steelhead in California; Final Rule. Federal Register 70.170:52488-52627. Accessed at: http://www.westcoast.fisheries.noaa.gov/publications/frn/2005/70fr52488.pdf.

Office of the Federal Register, National Archives and Records Administration (OFR). 1996. 50 CFR Parts 222 and 227: Endangered and Threatened Species: Proposed Endangered Status for Five ESUs of Steelhead and Proposed Threatened Status for Five ESUs of Steelhead in Washington, Oregon, Idaho, and California. Federal Register 61.115:41541-41561. Accessed at: http://www.gpo.gov/fdsys/pkg/FR-1996-08-09/pdf/96-20030.pdf

Phillis, C.C., A. M. Sturrock, R.C. Johnson, and P.K. Weber., 2018. Endangered winterrun Chinook salmon rely on diverse rearing habitats in a highly altered landscape. Biological Conservation 217:358-362. https://doi.org/10.1016/j.biocon.2017.10.023.

Reynolds, F. L., Mills, T. J., Benthin, R., and A. Low. 1993. Restoring Central Valley streams: a plan for action. Inland Fisheries Div., Calif. Dept. of Fish and Game. Sacramento CA. 184 p.

Stanford Vina Ranch Irrigation Company (SVRIC). 2021. Outline of Key Terms for Drought Year 2021 Actions on Deer Creek.

https://www.waterboards.ca.gov/drought/mill_deer_creeks/docs/20210511_svric_outline _of_key_terms_for_deer_creek.pdf

State of California, State Water Resources Control Board Electronic Water Rights Information Management System [EWRIMS] database,

http://www.waterboards.ca.gov/waterrights/water_issues/programs/ewrims/.

State Water Resources Control Board (State Water Board). 2014a. Order WR 2014-0022-DWR: Curtailment Order in the Matter of Diversion of Water from Deer Creek Tributary to the Sacramento River in Tehama County. Order Signed June 5, 2014.

State Water Resources Control Board (State Water Board). 2014b. Order WR 2014-0031-DWR: Curtailment Order in the Matter of Diversion of Water from Deer Creek Tributary to the Sacramento River in Tehama County. Order Signed October 14, 2014.

State Water Resources Control Board (State Water Board). 2015a. Resolution No. 2015-0014: To Update and Readopt a Drought-Related Emergency Regulation for Curtailment of Diversions Due to Insufficient Flow for Specific Fisheries. Order signed March 17, 2015.

https://www.waterboards.ca.gov/board_decisions/adopted_orders/resolutions/2015/rs20 15 0014.pdf.

State Water Resources Control Board (State Water Board). 2015b. Order WR 2015-0017-DWR: Curtailment Order in the Matter of Diversion of Water from Antelope Creek Tributary to the Sacramento River in Tehama County. Order signed April 3, 2015. https://www.waterboards.ca.gov/waterrights/water_issues/programs/drought/docs/orderwr-2015-0017 wr.pdf

State Water Resources Control Board (State Water Board). 2015c. Notice of Immediate Suspension of Order WR 2015-0017-DWR: Curtailment Order in the Matter of Diversion of Water from Antelope Creek Tributary to the Sacramento River in Tehama County. https://www.waterboards.ca.gov/waterrights/water_issues/programs/drought/docs/mill_deer_antelope_creeks/notice_suspend_wr_2015_0017_dwr.pdf

State Water Resources Control Board (State Water Board). 2015d. Order WR 2015-0039-DWR: Curtailment Order in the Matter of Diversion of Water From Antelope Creek Tributary to the Sacramento River in Tehama County.

https://www.waterboards.ca.gov/waterrights/water_issues/programs/drought/docs/mill_deer_antelope_creeks/order_2015_0039_dwr.pdf

State Water Resources Control Board (State Water Board). 2015e. Order WR 2015-0019-DWR: Curtailment Order in the Matter of Diversion of Water from Deer Creek

tributary to the Sacramento River in Tehama County. https://www.waterboards.ca.gov/waterrights/board_decisions/adopted_orders/orders/20 15/wro2015 0019 dwr.pdf

State Water Resources Control Board (State Water Board). 2015f. Notice of Deer Creek Juvenile Salmonid Pulse Flow Scheduled to Begin Immediately, Followed by Suspension of Order WR 2015-0019-DWR: Curtailment Order in the Matter of Diversion of Water from Deer Creek tributary to the Sacramento River in Tehama County. https://www.waterboards.ca.gov/waterrights/water_issues/programs/drought/docs/mill_deer_antelope_creeks/20150602_deer_creek_pulse_flow_suspension_of_order.pdf

State Water Resources Control Board (State Water Board). 2015g. Order WR 2015-0036-DWR: Curtailment Order in the Matter of Diversion of Water from Deer Creek tributary to the Sacramento River in Tehama County.

https://www.waterboards.ca.gov/waterrights/board_decisions/adopted_orders/20 15/wro2015_0036_dwr.pdf

State Water Resources Control Board (State Water Board). 2021a. Letter to Bill Hardwick, Los Molinos Mutual Water Company regarding Response to Proposed Outline of Key Terms for Drought Year 2021 Actions on Mill Creek, Tehama County. June 28, 2021. Available:

https://www.waterboards.ca.gov/drought/mill deer creeks/docs/20210628 letter from the swrcb execution of the swrcb

State Water Resources Control Board (State Water Board). 2021b. Letter to Mike Wallace, Stanford Vina Ranch Irrigation Company regarding Response to Proposed Outline of Key Terms for Drought Year 2021 Actions on Deer Creek, Tehama County. June 28, 2021. Available:

https://www.waterboards.ca.gov/drought/mill_deer_creeks/docs/20210628_letter_from_t he swrcb exec dir to svric.pdf

Tehama County Resource Conservation District (TCRCD). 2010. Tehama East Watershed Assessment, April 2010. Accessed at: http://www.tehamacountyrcd.org/library/publications/tewa/tehEastAssmt.pdf. on May 8,

2014.

Tompkins, M.R. and G.M. Kondolf. 2007. Systematic post-project appraisals to maximize lessons learned from river restoration projects: Case study of compound channel construction projects in Northern California. Restoration Ecology 15.3:524-537.

United States Drought Monitor (USDM). 2021. U.S. Drought Monitor California. Accessed at: https://droughtmonitor.unl.edu/CurrentMap/StateDroughtMonitor.aspx?CA. on September 7, 2021.

Zeug, S.C., Sellheim, S., and C. Watry, 2014. Response of juvenile Chinook salmon to managed flow: lessons learned from a population at the southern extent of their range in North America. *Fisheries Management and Ecology* 21:155-168.

Mandate on Local Agencies or School Districts

The proposed emergency regulation does not impose a new mandate on local agencies or school districts because it does not mandate a new program or a higher level of service of an existing program. The regulation is generally applicable to public and private entities and is not unique to local government. No state reimbursement is required by part 7 (commencing with section 17500) of Division 4 of the Government Code.

Suspension of California Environmental Quality Act

As stated above, Governor Gavin Newsom issued a Proclamation on May 10, 2021, addressing the drought state of emergency in all counties in the Sacramento-San Joaquin Delta watershed. Among other things, the Proclamation suspended the California Environmental Quality Act (CEQA) as applied to the State Water Board's adoption of an emergency regulation to curtail diversions in the Delta watershed when water is not available under the diverter's priority of right, to ensure the protection of water needed for health, safety, and the environment, and to ensure critical instream flows for species protections. CEQA is therefore suspended as to adoption of this regulation.

Cost Estimate

The fiscal effects resulting from the proposed emergency regulation are the costs that would be incurred by state and local government agencies to respond to any requirements therein, pursuant to Government Code section 11346 et seq. This Fiscal Impact Statement has been prepared in accordance with State Administrative Manual 6600-6616.

The fiscal effect on local and state government agencies as a result of the proposed emergency regulation includes: (1) the costs to complete and submit certification forms; (2) revenue losses and other costs for public water supply agencies; and (3) state and local tax revenue losses.

The State Water Board estimates the total cost to all state and local agencies due to the proposed emergency regulation will be \$319,443. The total reporting costs for all state and local agencies to complete and submit compliance certification forms are estimated to be \$130. Total revenue losses for public water supply agencies are estimated to be \$133,110, and additional costs for conservation and enforcement are estimated to be \$66,550. Total state and local tax revenue losses are estimated to be \$119,663,

including \$115,714 to state government and \$3,949 to local government. The total fiscal impact to state governmental agencies is estimated to be \$115,779, and the total fiscal impact to local governmental agencies is estimated to be \$203,664.

The proposed regulations are not anticipated to have a financial impact on school districts or to result in costs or savings in federal funding to the State.

Attachment 1 details how these costs were estimated.

ATTACHMENT 1: FISCAL IMPACT STATEMENT Fiscal Effect on State and Local Government

Summary

The fiscal effects resulting from the proposed emergency regulation for Mill and Deer Creek watersheds are the costs that would be incurred by state and local government agencies to respond to any requirements therein, or otherwise due to the requirements therein and the savings to state and local government agencies, pursuant to Government Code section 11346 et seq. This Fiscal Impact Statement has been prepared in accordance with State Administrative Manual 6600-6616.

The fiscal effect on local and state government agencies as a result of the proposed emergency regulation includes: (1) the costs to complete and submit certification forms; (2) revenue losses and other costs for public water supply agencies; and (3) state and local tax revenue losses.

The State Water Board estimates the total cost to all state and local agencies (including city, county, schools, and publicly owned water suppliers) due to the proposed emergency regulation will be \$319,443. The total reporting costs for all state and local agencies to complete and submit compliance certification forms is estimated to be \$130. Total revenue losses for public water supply agencies are estimated to be \$133,110, and additional costs for conservation and enforcement is estimated to be \$66,550. Total state and local tax revenue losses are estimated to be \$119,663, including \$115,714 to state government and \$3,949 to local government. The total fiscal impact to state governmental agencies is estimated to be \$115,779, and the total fiscal impact to local governmental agencies is estimated to be \$203,664.

The proposed regulations are not anticipated to have a financial impact on school districts or to result in costs or savings in federal funding to the State.

Fiscal Costs of Proposed Reporting Requirements

The fiscal effect on local and state government agencies as a result of the proposed reporting requirement includes the costs to complete and submit certification forms. The time and effort required to submit the certification forms is considered an additional cost of compliance for these water right holders and claimants.

The proposed regulation would require all water right holders in Mill and Deer Creek watersheds to complete and submit a certification form upon receipt of orders. The State Water Board determined the total number of water right records held by state and local government agencies in the Mill and Deer watersheds and multiplied that number by an estimated average time to complete a simple online certification form multiplied by an average staff cost per hour. Based on information compiled from the State Water

Board's Electronic Water Rights Information Management System (eWRIMS) database, water right holders and claimants representing 65 water rights and claims (22 in Mill Creek and 43 in Deer Creek) would receive an order and would be required to submit a certification form. These diverters include one state agency (California Department of Transportation) and one local special district (Deer Creek Irrigation District), each with one water right or claim. The estimated maximum amount of time to complete the required certification form as a result of the proposed regulation is one hour of staff time per water right record at an assumed pay rate of \$65 per hour. The cost to local and state governmental agencies for this requirement is therefore \$130 in total.

Fiscal Costs of Implementation of Drought Emergency Minimum Flows

This section presents the methods used to estimate the fiscal effects on state and local government that could result from implementation of the proposed drought emergency minimum flows. The period covered by the regulation is assumed to be one year (365 days) from date of enactment.

The fiscal effect on state and local government is comprised of the following elements:

- 1. A reduction in agricultural and municipal water agency revenues from lost water sales;
- 2. Additional costs to public agencies for conservation and enforcement; and
- 3. Loss in state and local tax revenue associated with reduced public agency revenues and reduced agricultural production resulting from curtailed agricultural supply.

Section 6605 of the State Administrative Manual considers local government to include cities, counties, and special districts. Deer Creek Irrigation District (DCID) is an independent special district organized under the Irrigation District Laws of the State of California (DCID, 1944), and is the only local governmental agency with a water right or claim in either the Deer Creek or Mill Creek watersheds. Some other water right holders in the watersheds, such as Stanford Vina Ranch Irrigation Company (SVRIC), Los Molinos Mutual Water Company, and Mill Creek/Lassen Mutual Water Company, are formed as Non-Profit Mutual Benefit Corporations for water services to the benefit of its members and are not considered state or local governmental agencies in this fiscal analysis. Other diverters on Mill and Deer Creeks include individuals, non-governmental organizations, and private entities.

Water Supply and Demand Data

The proposed emergency regulation would impose drought emergency minimum flow requirements on Mill and Deer Creeks. Compliance with the drought emergency minimum flow requirements could result in reductions in surface water diversions to maintain the drought emergency minimum flow requirements at the Mill Creek Below Highway 99 (MCH) and Deer Creek below Stanford Vina Dam (DVD) gauges. The text below describes how Mill and Deer Creek streamflows measured at these gauges were

compared to the drought emergency minimum flow requirements. During some months, measured flows at the MCH and DVD gauges are less than the drought emergency minimum flow requirements, and additional water would be required to remain instream under the emergency regulation. This amount of additional water is referred to as the monthly shortfall amount, measured in acre-feet (AF).

Mill Creek Watershed

The Department of Water Resources' Mill Creek Below Highway 99 (MCH) gauge is located below Ward Dam and significant diversions and was used to represent the observed (impaired) streamflow in lower Mill Creek. Mean daily flow data from 2018 was compiled and a conservative 40% factor was applied to account for the assumption that flows in Mill Creek are likely lower during the current drought than 2018, which was classified as a below normal water year in the Sacramento Valley. Based on these flows, the amount of additional water that would be required to remain instream to attain the drought emergency minimum flow requirements is represented in the following table as monthly shortfall amounts.

Table A. Monthly Shortfall Amounts at MCH Gauge in Mill Creek, AF

Jan	Feb	Mar	April	May	June	July	Aug	Sept	Oct	Nov	Dec
0	0	0	0	0	284	0	0	0	246	259	0

Deer Creek Watershed

The Department of Water Resources' DVD gauge is located below the Stanford Vina Ranch Irrigation Company Dam and below significant diversions and was used to represent the observed (impaired) streamflow in lower Deer Creek. Mean daily flow data from 2018 was compiled and a conservative 40% factor was applied to account for the assumption that flows in Deer Creek are likely lower during the current drought than 2018. Based on these flows, the amount of additional water needed to remain instream to attain the drought emergency minimum flow requirements is represented in the following table as monthly shortfall amounts.

Table B. Monthly Shortfall Amounts at DVD Gauge in Deer Creek, AF

Jan	Feb	Mar	April	May	June	July	Aug	Sept	Oct	Nov	Dec
0	0	0	0	229	422	0	0	0	685	677	0

Projected Water Supply Reductions

The monthly shortfall amounts at the MCH and DVD gauge locations described above represent estimated monthly reductions in the volume of surface water that would be diverted after the drought emergency minimum flow requirements become effective.

The monthly shortfall amounts and reported water diversion data submitted by water right holders and claimants were used in combination with other water right information from the eWRIMS database to estimate the reductions in surface water diversions that could occur under the proposed emergency regulation. Currently, all diverters are required to submit annual reports of water diversion and use to the State Water Board electronically through the eWRIMS Report Management System (RMS). The annual reports are mandatory filings that document water diversion and uses made during each month of the previous calendar year, including monthly direct diversion volumes, monthly diversion to storage volumes, and monthly water use volumes. For this analysis, water demand is based on the total monthly diversion amount reported for each water right record for calendar year 2018.

Tables C and D indicate the assumed distribution among the types of entities analyzed.

Table C. Entity Type and Estimated Annual Surface Water Supply Reduction, Mill Creek Watershed

Type of Entity	Volume, AF
Private Agriculture	789

The analysis for Deer Creek diversions included consideration of apportionments described in a Tehama County Superior Court decree, including language indicating water diversions would be proportionally diminished during times of shortage (Tehama County Superior Court Decree No. 4189, 1923).

Table D. Entity Type and Estimated Annual Surface Water Supply Reduction, Deer Creek Watershed

Type of Entity	Volume, AF
Private Domestic	4
Local Governmental	1,331
Agencies	
Private Agriculture	678

Revenue Losses and Other Costs to Local Governmental Agencies

Fiscal impacts to the one local governmental agency, Deer Creek Irrigation District (DCID), are assumed to result primarily from changes in water sale revenues and conservation and enforcement costs. The price of water charged by DCID is assumed in this fiscal analysis to be \$100 per AF. The quantity of water that is estimated to be curtailed is 1,331 AF, so the reduction in public agency sales is assumed to be \$133,100.

Reductions in surface water supplies available for diverters as a result of the drought emergency minimum flow requirements may be offset to some extent by increased groundwater pumping. In general, the net loss in water available for sale by public agencies is the amount of curtailed water that cannot be replaced in this fashion. However, any groundwater replacement pumping is assumed to occur from private wells rather than purchases from DCID. Accordingly, this analysis assumes no savings attributed to groundwater replacement for DCID. Groundwater replacement assumptions are factored into the change in tax revenue from reduced agricultural production analysis below.

DCID may incur costs associated with conservation and enforcement measures needed to address the overall shortage of water available for use in their service areas. The costs of implementing these measures are assumed to be \$50 per AF of net curtailed water. Table E presents the anticipated costs that may be incurred by DCID for conservation and enforcement. After accounting for the cost of \$66,550 estimated for conservation and enforcement, DCID may experience a net revenue reduction of \$199,650.

Table E. Estimated DCID Water Sales, Water Conservation and Enforcement Costs, and Change in Net Revenue, Deer Creek Watershed

	Surface Water Supply Reduction (AF)	Cost Per AF	Total
Reduced Revenue from Water Sales	1,331	\$100	\$133,100
Conservation and Enforcement Cost	1,331	\$50	\$66,550
Net Revenue Reduction			\$199,650

Changes to State and Local Government Tax Revenues

Changes in public agency water sales and in public and private agricultural production sales (revenue) can affect government tax revenues. The impact on state and local government income tax revenues is estimated by applying an estimated tax rate to these changes in revenue. An average tax rate of \$99 per \$1,000 was estimated using an IMPLAN¹ model for the region. To estimate the allocation of tax revenues, tax rates reported from the California Department of Tax and Fee Administration were used. California's sales tax rate is 7.25 percent; local taxing districts such as Tehama County apply an additional tax of 0.5 percent (CDTFA, 2021). As such, state tax revenues represent approximately 96.7 percent of all tax collected, and local districts receive the remaining 3.3 percent.² These shares of tax revenue are applied to (1) reduction in water sales and (2) reduction in agricultural product sales.

Tax Revenue Impacts from Changed Public Agency Water Sales

Table F provides a summary of impacts on tax revenues from changes in sales by DCID. Water sales are estimated to be reduced by approximately \$133,110. Applying a 10 percent tax rate yields a change in tax revenue of \$13,310.

¹ Economic impact analysis software - IMPLAN (http://www.implan.com).

 $^{^{2}}$ State share of tax = 7.25% / (7.25 + 0.25), or 96.7 percent.

Table F. Tax Revenue Impacts from Changed Public Agency Water Sales, Deer Creek Watershed

	Rate	Total
Reduction in Agency Sales		\$133,100
Tax Rate	10%	
Decrease in Tax Revenues		\$13,310

There are no public water agencies in the Mill Creek watershed, so there is no change to tax revenues from changes in public agency water sales.

Tax Revenue Impacts from Reduced Agricultural Production

Agricultural production sales revenue by growers would be negatively affected as irrigation surface water supplies are reduced to achieve the drought emergency minimum flow requirements. Reduced agricultural production in turn would reduce associated income tax revenues. An analysis of the impact of curtailments on agricultural gross revenue was performed by multiplying the estimated agricultural revenue generated per AF of applied water by the total amount (from both public and private sources) of irrigation water reduced due to the drought emergency minimum flow requirements.

In the Mill Creek watershed, an estimated 789 AF of curtailment is anticipated. The curtailment is anticipated to occur in June, October, and November. Crop information submitted by water right holders and claimants in annual reports of water diversion and use indicate surface water diversions by private agricultural diverters were primarily used for pasture irrigation. In the Sacramento River Valley and foothills, forage (pasture and alfalfa) is typically irrigated during April through November (Macon, et al. 2020, Forero et al., 2015).

In the Mill Creek watershed, the largest diverter (Los Molinos Mutual Water Company) supplies surface water and does not own wells or storage facilities (CDM, 2003, p. 4-33). Therefore, it was conservatively assumed that there would be no replacement groundwater pumping for curtailed surface water in the Mill Creek watershed.

In a typical year, fully irrigated pasture requires about 4.5 AF per acre (Ferero et al., 2015). The value of irrigated pasture in Tehama County is estimated at \$225 per acre (Tehama County, 2019, p. 5). This is equivalent to \$50 in revenue per AF of applied water. Under these assumptions, curtailment of 789 AF is equivalent to a loss of \$109,671 in production value, using a weighted crop value of \$139 per AF for pasture and alfalfa (see Table G).

In the Deer Creek watershed, groundwater wells are used to provide a source of supply for walnut and almond orchards, and may also supply water for alfalfa and other crops.

Among DCID lands, approximately 80 percent of irrigated lands are supplied by surface water (CDM, 2003, p. 4-40). In this analysis, a 20 percent groundwater replacement assumption to the surface water supply reduction is assumed to be provided by private wells among the DCID-supplied lands. For lands served by SVRIC, approximately 60 percent of the supply volume is from surface water and 40 percent from groundwater. It is common practice for many growers to use surface water for irrigation in late spring and early summer when flows are available, then shift to groundwater wells later in the summer. For some growers with high-efficiency watering systems on orchards, groundwater may be used exclusively (NCWA, 2006, pp. 6-21 to 6-22).

Curtailment of 1,331 AF from DCID is estimated for this analysis with an estimated 20 percent of this amount assumed to be replaced by private wells owned by growers. In addition, curtailment of SVRIC diversions and a private irrigator in the amount of 678 AF are assumed with an estimated 40 percent of this amount assumed to be replaced by increased groundwater pumping from existing wells. These assumptions result in a net reduction in surface water supply in the Deer Creek watershed to all water users of 1,472 AF (see Table G)³ in May, June, October, and November.

Potentially affected crops in the Deer Creek watershed include orchards (walnuts and almonds), alfalfa, and pasture, based on crop information submitted by water right holders and claimants in annual reports of water diversion and use. The water requirement for walnuts is 3 AF per acre (Hasey et al., 2018), and the production value per acre is about \$3,367 (Tehama County, 2019, p. 1). The irrigation period is typically May through September.

Alfalfa requires 3.5 AF per acre for full irrigation (Long et al., 2020). Production value per acre in Tehama County is estimated at \$1,477 per acre based on a yield of 7.0 tons and \$211 revenue per ton (Tehama County 2019, p. 2). Although alfalfa has a lower value than walnuts per AF of applied water, the growing season for alfalfa is longer, and it may better utilize late irrigation for production of forage in late fall or new growth in early spring.

To determine the value of reduced agricultural production in the Deer Creek watershed, a weighted crop value is assumed such that curtailment affects walnut orchards in May and June and alfalfa in October and November; this represents a conservative, worst-case scenario with the highest revenue crops most significantly affected. The actual impact is likely to be less than presented here, as growers would likely prioritize water to their most valuable crops and fields. The weighted value per AF of curtailment is

 $^{^{3}}$ 1,472 AF = 1,331 AF from DCID * (1 – 20%) + 678 AF from two private diverters * (1 – 40%).

approximately \$648. Under these assumptions, the curtailment of 1,472 AF would lead to a reduction of up to \$953,856 in production value.

Table G provides a summary of the reduction in agricultural production in the Mill Creek and Deer Creek watersheds, and the associated tax revenue impacts. The combined total of \$106,353 represents an upper bound tax revenue impact based on the curtailment estimates presented in this analysis. Also, fiscal support to local agencies from the state could in turn be affected, but such tax and funding relationships between the state and numerous local agencies are difficult to characterize and cannot be readily estimated. The proposed regulation is not anticipated to result in costs or savings in federal funding to the State.

Table G. Change in Tax Revenue as a Result of Reduced Agricultural Production, Mill Creek and Deer Creek Watersheds

	Mill Creek	Deer Creek
	Watershed	Watershed
Net Change in Irrigation Supply (AF)	789	1,472
Product Gross Revenue (\$) per AF	\$139	\$648
Change in Agricultural Production (\$)	\$109,671	\$953,856
Net Change in Tax Revenues at 10%	\$10,967	\$95,386
(\$)		

Summary of Fiscal Impacts

Table H displays a summary of the fiscal impacts of implementing the proposed drought emergency regulation in the Mill Creek and Deer Creek watersheds. It includes the reporting costs, as well as four categories of impacts associated with reduced surface water diversions to agriculture.

Table H. Summary of Fiscal Impacts of Implementing the Proposed Drought Emergency Regulation, Mill Creek and Deer Creek Watersheds

	Mill Creek	Deer Creek	Total
Certification Form	\$65	\$65	\$130
Reduced water sales by public water district	\$0	\$133,100	\$133,100
Conservation / enforcement	\$0	\$66,550	\$66,550
Tax revenue reduction due to change in water	\$0	\$13,310	\$13,310
sales			
Tax revenue reduction due to change in	\$10,967	\$95,386	\$106,353
agricultural production			
TOTAL	\$11,032	\$308,411	\$319,443

<u>Distribution of Fiscal Impacts between State Government and Local Government</u>

The fiscal impacts presented above reflect the combined totals for all state and local governmental agencies. Table I presents the impacts separated for those affecting state agencies and state government in aggregate from those affecting local governments and district agencies.

Table I. Summary of Fiscal Impacts of Implementing the Proposed Drought Emergency Regulation, State and Local Governments

	State	Local	Total
Certification Form	\$65	\$65	\$130
Reduced water sales by public water district	\$0	\$133,100	\$133,100
Conservation / enforcement	\$0	\$66,550	\$66,550
Tax revenue reduction due to change in water sales	\$12,871	\$439	\$13,310
Tax revenue reduction due to change in agricultural production	\$102,843	\$3,510	\$106,353
TOTAL	\$115,779	\$203,664	\$319,443

Attachment 1 References

California Department of Water Resources. Flow records from the Mill Creek (MCH) Flow and Temperature Gauge. California Data Exchange Center. Accessed at: http://www.cdec.water.ca.gov/cgi-

<u>progs/selectQuery?station_id=mch&sensor_num=&dur_code=D&start_date=04%2F07</u> %2F2014+00%3A00&end_date=now

California Department of Water Resources. Flow records from the Deer Creek (DVD) Flow and Temperature Gauge. California Data Exchange Center. Accessed at: http://www.cdec.water.ca.gov/cqi-

<u>progs/selectQuery?station_id=dvd&sensor_num=&dur_code=D&start_date=04%2F07%</u> 2F2014+00%3A00&end_date=now

CDM and California Department of Water Resources, Northern Division (CDM). 2003. "Tehama County Flood Control and Water Conservation District, Water Inventory and Analysis," Report, September.

Forero, Larry C., R. Ingram, J. Davy, G. Nader, K. M. Klonsky, D. Stewart. 2015. "Sample Costs to Produce Pasture, Sacramento Valley, Flood Irrigation," University of California Agriculture and Natural Resources Cooperative Extension.

Hasey, J., D. Lightle, K. Jarvis-Shean, L. Milliron, E. Symmes, B. Hanson, A. Fulton, J. Murdock, and D. Sumner. 2018. "Sample Costs to Establish and Produce English Walnuts in the Sacramento Valley, Micro-Sprinkler Irrigated," University of California Agriculture and Natural Resources Cooperative Extension.

Long, R., M. Leinfelder-Miles, S. Light, D. Putnam, J. Murdock, and D. Sumner. 2020. "Sample Costs to Establish and Produce Alfalfa in the Sacramento Valley and Northern San Joaquin Valley, Flood Irrigation," University of California Agriculture and Natural Resources Cooperative Extension.

Macon, D., D. Stewart, and D. Sumner. 2020. "Sample Costs to Produce Irrigated Pasture, Sierra Nevada Foothill, Flood Irrigation," University of California Agriculture and Natural Resources Cooperative Extension.

Northern California Water Association (NCWA). 2006. "Sacramento Valley Integrated Regional Water Management Plan," prepared by CH2M Hill and GEI Consultants, December. Available: https://norcalwater.org/efficient-water-management/efficient-water-management-regional-sustainability/regional-planning/irwmp/.

State of California, State Water Resources Control Board Electronic Water Rights Information Management System [EWRIMS] database,

http://www.waterboards.ca.gov/waterrights/water_issues/programs/ewrims/

Tehama County. 2019. "Tehama County Annual Crop Report 2019," prepared by County of Tehama Department of Agriculture.