PERCHLORATE GROUNDWATER INVESTIGATION REPORT, 30433 POPLAR STREET, BARSTOW, CALIFORNIA

Prepared for

Lahontan Regional Water Quality Control Board 15428 Civic Drive, Suite 100 Victorville, California 92392

URS Project No. 29403643

Date: April 9, 2012



915 Wilshire Boulevard, Suite 700 Los Angeles, CA 90017 Tel: 213.996.2200 Fax: 213.996.2456



April 9, 2012

Mr. Tim E. Post Regional Water Quality Control Board – Lahontan Region 14440 Civic Drive, Suite 200 Victorville, CA 92392-9509

Subject: Transmittal of "Perchlorate Groundwater Investigation Report, 30433 Poplar Street, Barstow, California

Dear Mr. Post,

Please find enclosed the Perchlorate Groundwater Investigation Report, 30433 Poplar Street, Barstow, California. The report was prepared to describe groundwater sampling activities conducted at the above mentioned site from December 12 through 21, 2011.

If you have questions or require clarification, please do not hesitate to contact the undersigned at (213) 996-2200.

Sincerely,

URS Corporation

an Hert

Roberto Piñón, P.Eng., P.E. Senior Engineer Certified URS Project Manager

URS Corporation 915 Wilshire Boulevard, Suite 700, Los Angeles, California 90017 Tel: 213.996.2200 Fax: 213.996.2456 www.urscorp.com

PERCHLORATE GROUNDWATER INVESTIGATION REPORT, 30433 POPLAR STREET, BARSTOW, CALIFORNIA

This Perchlorate Groundwater Investigation Report, 30433 Poplar Street, Barstow, California was prepared by URS Corporation on behalf of the Lahontan Regional Water Quality Control Board in a manner consistent with the level of care and skill ordinarily exercised by professional engineers, geologists, and environmental scientists.


URS Corporation

in #

Roberto Piñón, P.Éng., P.E. Senior Engineer Project Manager



Andrew Vigna, P.G. Project Geologist



Briana

Brian Jacobs, P.G., SIG Principal Scientist

Table of Contents

1.0	Introduction	1
2.0	Background	2
2.1	Perchlorate	2
2.2	Location	2
2.3	Site History	2
2.4	Geology and Hydrogeology	3
3.0	Pre-Field Activities	4
3.1	Initial Coordination Meeting	4
3.2	Work Plan Technical Memorandum	4
3.3	Health and Safety Plan	4
3.4	Quality Assurance and Quality Control	4
3.5	Utility Clearance Procedures	5
3.6	Permits and Access Agreements	5
4.0	Groundwater Investigaton	
4.1	Groundwater Sampling Locations	6
4.2	Groundwater Sampling Depths	7
4.3	Drilling Activities	7
4.4	Groundwater Sampling and Analysis	8
4.5	Waste Storage	9
4.6	Waste Profiling and Disposal	9
5.0	Groundwater Data	1
5.1	Site-Specific Hydrogeology1	1
5.2	Perchlorate Concentrations in Groundwater1	1
5.3	Summary of Groundwater Monitoring Data1	1
6.0	Perchlorate Abatement Options 1	3
6.1	Ion Exchange Systems1	3
6.2	Anoxic Filters1	4
6.3	Feasibility Study1	5
7.0	Conclusions1	7
8.0	Recommendations1	8
8.1	Source Removal1	
8.2	Perchlorate Plume Delination1	8
8.3	Groundwater Monitoring1	
8.4	Hydraulic Capture of Perchlorate-Impacted Groundwater1	9
8.5	Feasibility Study1	
9.0	Limitations and Exceptions	
10.0	References	2

List of Tables

Table 1 – Groundwater Sampling Locations	. 6
Table 2 – Summary of IDW Characterization Analysis	
Table 3 –Groundwater Elevations and Perchlorate Concentrations	12

List of Figures

- Figure 1 Site Location Map
- Figure 2 Site Map with Groundwater Sampling Locations
- Figure 3 Geologic Cross Section
- Figure 4 Groundwater Elevation Contour Map
- Figure 5 Perchlorate Isoconcentrations in Groundwater
- Figure 6 Perchlorate Isoconcentrations near the Site

List of Appendices

- Appendix A Boring Logs
- Appendix B Photo Log
- Appendix C Field Notes
- Appendix D Laboratory Reports
- Appendix E Waste Manifests

List of Abbreviations

BC2	BC2 Environmental
Calscience	Calscience Environmental Laboratories
CDPH	California Department of Public Health
ClO4	Perchlorate
Cl	Chloride
DOD	Department of Defense
DOT	Department of Transportation
EPA	United States Environmental Protection Agency
ft^2/ft^3	Square feet per cubic foot.
GPS	Global Positioning System
HASP	Health and Safety Plan
IDW	Investigation Derived Waste
LRWQCB	Lahontan Regional Water Quality Control Board
MCL	Maximum Contaminant Limit
mL	Milliliter
mg/kg	Milligrams per Kilogram
mg/L	Milligrams per Liter
NA	Not Analyzed
ND	Not detected above laboratory reporting limits
NPDES	National Pollutant Discharge Elimination System
OEHHA	Environmental Health Hazard Assessment
OH	Hydroxide
PHG	Public Heath Goal
QA/QC	Quality Assurance/Quality Control
TPH	Total Petroleum Hydrocarbons
VOCs	Volatile Organic Compounds
URS	URS Corporation
USA	Underground Service Alert
USCS	Unified Soil Classification System
USGS	United States Geological Survey
µg/kg	Micrograms per Kilogram
μg/L	Micrograms per Liter

1.0 INTRODUCTION

URS Corporation (URS) prepared this Perchlorate Groundwater Investigation Report, 30433 Poplar Street, Barstow, California on behalf of the Lahontan Regional Water Quality Control Board (LRWQCB) to document the groundwater sampling activities performed to delineate a plume of perchlorate in groundwater. The perchlorate plume is located in the area hydraulically downgradient of a residential property located at 30433 Poplar Street in Barstow, California (the Site) and extends approximately 1.25 miles south-southeast (the investigation area).

Groundwater sampling activities were performed from December 9 through December 21, 2011. The purpose of the groundwater investigation was to collect groundwater samples, confirm the suspected presence of perchlorate in groundwater, delineate the lateral extent of the plume, and estimate the direction of the plume migration.

Soil lithology data were collected during drilling activities to provide additional information about the subsurface hydrogeologic conditions within the investigation area and impacted groundwater.

2.0 BACKGROUND

The following sections provide a background on perchlorate, the Site location, and Site history including regional geology and hydrogeology.

2.1 PERCHLORATE

Perchlorate is a known thyroid gland disruptor and its concentration in soil and groundwater is regulated. Its maximum contaminant limit (MCL) in the State of California is six micrograms per liter (μ g/L). In January 2011, the Office of Environmental Health Hazard Assessment (OEHHA) proposed a one μ g/L public heath goal (PHG) for perchlorate in drinking water.

In the United States, soil and groundwater at several properties have been impacted with perchlorate. Historical releases of perchlorate to the environment have resulted from the perchlorate manufacturing process, and the manufacture of perchlorate-containing products which includes matches, fireworks, flares and perchlorate containing waste associated with these products. Perchlorate was also used to manufacture and test ordnance, explosives, and solid rocket-fuel propulsion based systems.

Solid perchlorate is used as an oxidant since it decomposes exothermically to produce oxygen; however, the perchlorate molecule is very stable in solution as a result of its chemical structure which consists of a chlorine molecule encased in four oxygen molecules. When perchlorate impacts groundwater, it is stable, and generally will not be reduced.

Perchlorate in groundwater may be difficult to contain since it is stable and very soluble. This causes perchlorate to disperse quickly when compared to other chemicals of concern such as petroleum hydrocarbons.

2.2 LOCATION

The Site is a five-acre parcel located at 30433 Poplar Street (Figure 1). The Site is within the Mojave Desert Geomorphic Province, a broad interior region of isolated mountain ranges separated by expanses of desert in Southern California. The Site is immediately bounded to the north by Poplar Street, to the south by undeveloped land, and to the east and west by residential properties and undeveloped land (Figure 2). The source area of the perchlorate contamination is in the northwest portion of the Site.

The investigation area is bounded to the north by Poplar Street, to the south and west by the Mojave River, and to the east by residential properties, undeveloped parcels, and Soap Mine Road. The investigation area consists mostly of undeveloped land or former agricultural fields (Figure 2).

2.3 SITE HISTORY

The Site was the personal property of the owner of the former Mojave River Pyrotechnics Corporation. In the mid-1980s, the former Mojave River Pyrotechnics Corporation, located at 36131 Yucca Avenue in Barstow, California, was contracted by the U.S. Army to manufacture various fireworks devices to simulate battlefield explosions. Perchlorate (ClO_4) is a strong oxidizing agent that was used to manufacture these fireworks.

Suspected illegal disposal of perchlorate waste may have impacted soil at the Site, and soil sampling conducted at the property confirmed that the soil is impacted with perchlorate.

Water samples collected from two private and one public water supply well located downgradient of the Site reported concentrations of perchlorate exceeding the MCL. Since perchlorate is soluble in water, the LRWQCB and U.S. Environmental Protection Agency (EPA) suspected that perchlorate concentrations in groundwater may have resulted from unauthorized storage and disposal activities.

Since there are known groundwater impacts of perchlorate from the Site, the LRWQCB requested a groundwater investigation to delineate perchlorate in the area that extends from the source area to the east-southeast towards, and beyond the Golden State Water Company's Soap Mine Road water production well.

2.4 GEOLOGY AND HYDROGEOLOGY

The investigation area is located in the Mojave Groundwater Basin between the Mojave River to the southwest and the Mitchel mountains to the northeast and east. The Site and investigation areas are relatively flat lying with elevations above mean sea level ranging from 2,080 feet on the north side to 2,055 feet on the south side. The groundwater at the Site is mainly influenced by the sub-flow of the alluvial channel of the Mojave River, and an adjoining drainage channel extending from the Mojave River channel to south end of the Mitchel range. The distance from the north to south sides of the investigation area is approximately 1.5 miles.

Depth to groundwater is approximately 16 to 25 feet below grade surface (bgs), and the direction of groundwater flow is assumed to be sub-parallel to the Mojave River.

The Site is situated on alluvial fan deposits of the far-travelled Quaternary age alluvium of the Mojave River. The alluvium is relatively fine grained and compositionally homogeneous, and consists of sand and minor pebble gravel composed largely of granitic detritus. Most of the detritus probably originated far to the south in the western San Bernardino Mountains, where the headwaters of the Mojave River are located.

The river deposits are subdivided into deposits of low stream terraces with moderate plant cover and unvegetated deposits on the floor of the active river channel. The unvegetated sandy alluvium is periodically eroded and re-deposited by southwesterly winds, resulting in a nearly continuous narrow belt of sand dunes along the north side of the active river channel.

3.0 PRE-FIELD ACTIVITIES

Pre-field activities for this project included initial coordination meetings, preparation of a work plan technical memorandum, preparation of a health and safety plan, utility clearances, and property access agreements. These activities are summarized in the following sections.

3.1 INITIAL COORDINATION MEETING

A project kickoff conference call was held on November 8, 2011. Activities associated with prefield work included the following: proposing a technical approach and investigation strategy, determining site-specific data quality objectives, determining the requirements for handling and transportation of samples and investigation-derived waste (IDW), defining project quality assurance/quality control (QA/QC) requirements, establishing health and safety requirements to prepare a health and safety plan, and performing a Site walk to discuss access issues.

3.2 WORK PLAN TECHNICAL MEMORANDUM

A work plan technical memorandum was submitted to the LRWQCB on November 17, 2011 describing the installation of 22 discrete groundwater sampling locations designated TW-1 through TW-22, describing site-specific data quality objectives, determining the requirements for handling and transportation of samples, handling of IDW, and defining project QA/QC requirements. Adjustments to the work plan were made based on access agreements, access limitations of the drilling equipment, conflicts with utility alignments including a high pressure gas pipeline within the investigation area, and rush analytical results obtained from the first sampling locations. The sampling locations, the property boundaries, and known utility alignments are illustrated in Figure 2.

3.3 HEALTH AND SAFETY PLAN

The site-specific Health and Safety Plan (HASP) was prepared based on physical and chemical hazards associated with the field tasks described in the work plan; described requirements for personal protective equipment; directions and route to the nearest occupational clinic and hospital; job safety analyses and safety management standards. The HASP was prepared in accordance with federal and state regulations, and URS' health and safety policies and procedures (which include a description of daily tailgate meetings). Copies of the HASP were available with the driller and with the Site Health and Safety Officer (generally a URS staff member) during on-site activities. The HASP for this project was distributed to the LRWQCB and subcontractors on November 29, 2011.

3.4 QUALITY ASSURANCE AND QUALITY CONTROL

All samples were collected with decontaminated and non-disposable sampling equipment between all sampling locations. For QA/QC purposes, duplicate samples and equipment blanks were collected and analyzed using EPA Methods 314.0 and 331.0. All Samples were transported under chain-of-custody to the laboratory. For additional information on QA/QC procedures see Section 4.4.

3.5 UTILITY CLEARANCE PROCEDURES

A geophysical survey was conducted by Pacific Coast Locators on December 1, 2011, to clear sampling locations TW-1 through TW-19 of utilities and other hazardous underground obstacles prior to initiating subsurface investigation activities. The geophysical survey was conducted to identify the possible presence of subsurface utility lines. The sampling locations at the Site were marked with white paint and stakes as required by Underground Service Alert (USA).

USA was contacted on December 6, 2011 (Ticket A13400502), more than 48 hours prior to commencing groundwater investigation field activities. USA contacted utility owners within the investigation area. Three of the utility owners requested a meeting on-site prior to commencing drilling activities on December 12, 2011. URS met with representatives from El Paso Gas, PG&E, and the Mojave Water Agency. The three utilities have large transmission lines that transect the investigation area. Sampling locations TW-3, TW-4, TW-10, TW-13, TW-17, TW-20, TW-21, and TW-22 were closest to the transmission pipelines and each representative visited these locations. Each utility was clearly marked adjacent to these sampling locations with either paint or flagging. As a final precaution, a hand auger was be used to clear the boring locations to a depth seven feet bgs to verify the presence or absence of buried underground utilities.

3.6 PERMITS AND ACCESS AGREEMENTS

The LRWQCB contacted the County of San Bernardino Department of Environmental Health (the County) to determine if groundwater well installation permits were required for the project. Staff at the County indicated to the LRWQCB that groundwater well installation permits were not required for this project based on a detailed description of the groundwater sampling activities. Instead of constructing permanent groundwater monitoring wells, exploration holes (uncased temporary excavations for the immediate determination of hydrologic conditions) were used; therefore, well permits were not required.

The LRWQCB obtained written access agreements from the various property owners prior to entering private property within the investigation area.

4.0 GROUNDWATER INVESTIGATON

Groundwater sampling activities were conducted from December 9 through December 21, 2011. Field activities were concluded January 18, 2012, when the drums containing IDW were collected and transported off-site for disposal (see Section 4.6 for specifics concerning waste characterization and disposal location). This section summarizes the groundwater sampling locations, depth to groundwater, and field drilling and sampling activities.

4.1 GROUNDWATER SAMPLING LOCATIONS

Groundwater sampling locations were selected based on an array of transects cutting across the assumed trend of the groundwater plume, extending approximately 1.25 miles south-southeast from the Site. Sample location density was highest in the parcels to the area immediately southeast of the Site. Sampling locations were generally lined up in rows (transects) perpendicular to the trend of the groundwater flow direction. The location of these transects was based on assumed groundwater flow direction, available groundwater quality analytical results from private residential wells, and access constraints.

The alignment of the sampling location transects was generally in a northeast-southwest trend as illustrated on Figure 2. Sampling locations TW-1 through TW-3, and TW-20 were in the first transect southeast of the source area; the second transect included sampling locations TW-4 through TW-7, and TW-10; the third transect included sampling locations TW-11 through TW-15; in the fourth transect included TW-8 through TW-9; and TW-16 through TW-19 in the fifth transect.

Sampling locations TW-21 and TW-22 were not located within a transect. Rather, they were located based on initial groundwater analytical data associated with sampling locations TW-1 through TW-20

Global Positioning System (GPS) coordinates of each sampling location are noted in the following table:

Sample Location	Latitude	Longitude	
TW-1	N34° 54.763'	W116° 59.796'	
TW-2	N34° 54.729'	W116° 59.807'	
TW-3	N34° 54.693'	W116° 59.852'	
TW-4	N34° 54.610'	W116° 59.740'	
TW-5	N34° 54.630'	W116° 59.700'	
TW-6*	N34° 54.679'	W116° 59.694'	
TW-7	N34° 54.707'	W116° 59.655'	
TW-8*	N34° 54.678'	W116° 59.567'	
TW-9	N34° 54.584'	W116° 59.616'	
TW-10	N34° 54.544'	W116° 59.651'	
TW-11	N34° 54.295'	W116° 59.678'	
TW-12	N34° 54.350'	W116° 59.610'	
TW-13	N34° 54.390'	W116° 59.553'	

Table 1 – Groundwater Sampling Locations

Sample Location	Latitude	Longitude	
TW-14	N34° 54.432'	W116° 59.517'	
TW-15	N34° 54.477'	W116° 59.385'	
TW-16*	N34° 54.158'	W116° 59.343'	
TW-17	N34° 54.075'	W116° 59.371'	
TW-18	N34° 54.031'	W116° 59.439'	
TW-19	N34° 54.913'	W116° 59.489'	
TW-20*	N34° 54.658'	W116° 59.861'	
TW-21*	N34° 54.222'	W116° 59.422'	
TW-22*	N34° 53.900'	W116° 59.164'	
MW-25**	N34° 49.989'	W116° 59.430'	

Notes:

GPS locations are approximate

* TW-6, TW-8, TW-16, and TW-20 through TW-22 were measured indirectly in the field with compass and tape measure relative to previous GPS locations or fixed points in the field.

** Existing groundwater monitoring well included for reference.

4.2 GROUNDWATER SAMPLING DEPTHS

Groundwater samples were collected within the first encountered groundwater, in the upper five feet below the potentiometric surface (water table). The depths to groundwater ranged from approximately 16 to 25 feet bgs across the investigation area. Depths to first encountered groundwater and elevations at the time of sample collection are summarized in Table 3.

4.3 DRILLING ACTIVITIES

Groundwater sampling locations were drilled under the supervision of a California Registered Professional Geologist who recorded visual observations of soil and water and performed soil logging in accordance with the Unified Soil Classification System (USCS). BC2 Environmental (BC2) was subcontracted to drill and collect groundwater samples at the 22 sampling locations. BC2 initially mobilized a hollow-stem auger and later mobilized a Geoprobe[®] rig due to difficult terrain conditions caused by very loose sandy soils and hummocky terrain.

The following is a description of drilling activities performed within the investigation area:

- <u>Soil Borings</u> The borings were drilled using a combination of hollow-stem auger and direct push methods to a maximum depth of 30 feet bgs. These borings were advanced to depths below water table ranging from 2.19 to 8.58 feet. The upper seven feet of each boring location was drilled using a hand auger to safely clear unidentified subsurface utilities, followed by either a truck-mounted 8- inch hollow-stem auger or direct push drill rig. Sampling locations TW-1 through TW-8, and TW-10 through TW-19 were drilled using a CME-85 rig with and 8 inch hollow stem augers. Sampling locations TW-9 and TW-20 through TW-22 were drilled using a Geoprobe[®] 7820DT track-mounted limited access drill rig.
- <u>Soil Characterization</u> Eight groundwater sampling locations, TW-3, TW-4, TW-7, TW-10, TW-13, TW-19, TW-20, and TW-22, were logged for soil characterization purposes using the USCS. A cross-section with the Site lithology is shown in Figure 3. Boring logs

with lithologic descriptions and observations encountered during drilling activities are included in Appendix A.

- <u>PVC Casing and Screens</u> Once the water table was encountered, the borehole was advanced approximately five feet below the static water table. A temporary casing consisting of 2 inch PVC riser pipe with a five foot screen at the bottom, was lowered down the auger flights. The five-foot screen was factory slotted PVC (2 inch diameter casing with 0.020 inch-wide slots). The casing was covered with a 250 micron filter sock. Once the temporary riser and screen were set in the borehole, the augers were lifted up to facilitate the flow of groundwater in to the temporary well screen.
- <u>Groundwater Level Measurement</u> The groundwater level was allowed to equilibrate for at least 15 minutes after the casing was lowered into the boring. This also allowed the suspended solids in the water to settle. Depths to groundwater were measured using a Solinst[®] 101 P2 water level meter. Groundwater depths varied from 24 to 25 feet bgs in the northwest portion of the investigation area, and 16 to 18 feet bgs in the southeast portion of the investigation area.
- <u>Borehole Abandonment</u> Boreholes drilled within the investigation area as part of this project were abandoned shortly after groundwater samples were collected and before the drill rig moved off the drilling location. Sampling locations TW-1 through TW-8, and TW-10 through TW-19 were each abandoned using two sacks of cement/bentonite slurry seal for the entire length of the borehole. Wells TW-8, TW-20, TW-21, and TW-22 were abandoned using hydrated No. 3 bentonite chips.
- <u>Investigation-Derived Waste</u> Soil cuttings and decontamination water were collected as IDW, placed into Department of Transportation (DOT) approved 55 gallon drums, and stored within a designated drum staging area.

A photo log of field activities is included in Appendix B, and the field notes are included in Appendix C.

4.4 GROUNDWATER SAMPLING AND ANALYSIS

The following is a description of the groundwater sampling activities conducted within the investigation area:

- <u>Groundwater Sample Collection</u> Disposable bailers were used to collect groundwater from within the PVC screen. Discrete groundwater samples (i.e., no purge) were transferred from the bailers to either a 125 milliliter (mL) or 100 mL high-density polyethylene bottle depending on the volumes required by the analysis specified (EPA Methods 314.0 or 331.0, respectively). Sample containers were appropriately labeled and preserved in accordance with the QA/QC Plan.
- <u>Sample Preservation and Transportation</u> Samples were placed on ice in a cooler and transported under chain-of-custody to Calscience Environmental Laboratories (Calscience) in Garden Grove, California. The samples collected during the first days of

sampling were analyzed using a same day or one day rush turnaround time to help guide future sample location decisions.

- <u>Sample Analysis</u> Samples were analyzed for perchlorate utilizing EPA Method 314.0 (a chromatographic method), which has a detection limit of 2.0 μ g/L. For quality control and confirmation of perchlorate detections, samples TW-5, TW-13, and TW-17 were analyzed for perchlorate using EPA Method 331.0 (a mass spectrometer method), which has a detection limit less than 0.1 μ g/L.
- Equipment Blanks Non-disposable field sampling equipment was decontaminated prior to mobilization to the next sampling location. Equipment blank water samples were collected at the end of each sampling day after equipment decontamination. Deionized laboratory grade water provided by the analytical laboratory was poured over equipment that had been used down-hole and collected for analysis. Equipment blank water samples were analyzed for perchlorate using EPA Method 331.0. Equipment blanks were labeled as "EB-" and the date of collection.

Laboratory reports and a data validation report are included in Appendix D.

4.5 WASTE STORAGE

A total of 27 drums of soil and one drum of decontamination water were generated as IDW during the groundwater investigation. The drums were labeled "Non-Hazardous" with the generator's information, and staged in the drum staging area located at the southernmost end of Shady Lane prior.

Decontamination water was collected from the 55 gallon drum following decontamination from the sampling locations with highest impact. The contents of each drum were documented in the field notes (Appendix C).

4.6 WASTE PROFILING AND DISPOSAL

Representative samples of IDW soil and decontamination water were collected and submitted to Calscience for waste profile analysis. The soil sample was collected in an eight ounce glass jar and three 5 gram Encore[®] samples. The samples were analyzed for total petroleum hydrocarbons (TPH) carbon chain C6 through C44 using EPA Method 8015B (M), volatile organic compounds (VOCs) using EPA Method 8260B/5035, and Title 22 metals by EPA Method 6010B/7471A.

The IDW water was collected within laboratory preserved 40 ml VOA vials, an amber bottle, and a polyethylene bottle. IDW soil was analyzed for TPH carbon chain C6 through C44 using EPA Method 8015B, VOCs using EPA Method 8260B/5035, and Title 22 metals using EPA Method 6010/7471A.

Waste profiling results are summarized in Table 2 and laboratory analytical reports are included in Appendix D.

Sample ID	Date Collected	Perchlorate Concentration (µg/L)	TPH Carbon Chain (mg/kg- soil) (μg/L - water)	VOCs (µg/kg- soil) (µg/L - water)	Title 22 Metals (mg/kg- soil) (mg/L - water)	
		EPA Method 314.0	EPA Method 8015B (M)	EPA Method 8260B/5035	EPA Method 6010B/ 7470A	
TW-3 Soil	12/12/2011	NA	ND	ND	As = 0.758 Ba = 17.6 Cr = 2.03 Co = 1.40 Cu = 1.57 Pb = 0.732 Ni = 1.25 V = 7.20 Zn = 7.96	
Decon Water	12/20/2011	120	100	1.3 (ethylbenzene) 22 (acetone)	Ba = 0.0131 Cr = 0.0166 Mo = 0.0197 V = 0.0482 Zn = 0.0173	

Table 2 – Summary of IDW Characterization Analysis

Notes: TPH = total petroleum hydrocarbons

VOCs = volatile organic compounds

 $\mu g/L = micrograms per liter$

mg/kg = milligrams per kilogram

 $\mu g/kg = micrograms \ per \ kilogram$

mg/L = milligrams per liter

NA = not analyzed

ND = not detected above laboratory reporting limits

Ar, Ba, Cr, Co, Cu, Mo, Pb, Ni, V, Zn = atomic symbols for the elements arsenic, barium, chromium, cobalt, copper, molybdenum, lead, nickel, vanadium, and zinc, respectively.

Transportation and disposal of the IDW to a treatment and disposal facility occurred on January 18, 2012. One drum of wastewater and 27 drums of waste soil were transported and disposed as non-hazardous waste at Crosby & Overton located at 1630 West 16th Street, Long Beach, California. Waste manifests are included in Appendix E.

5.0 GROUNDWATER DATA

This section describes the site-specific hydrogeology, the perchlorate concentrations in groundwater, and summarizes the groundwater monitoring data collected during the Site investigation.

5.1 SITE-SPECIFIC HYDROGEOLOGY

Groundwater was encountered within Quaternary-age (recent) alluvium at the investigation area at depths ranging from approximately 16.42 to 25.50 feet bgs. The alluvial materials are composed of poorly-graded, fine to coarse-grained mixtures of clays, silts, and sands,

The deepest groundwater was located at the northern portion of the investigation area, and gradually decreased towards the southeast. Assumed groundwater gradient direction at the Site is approximately south-southeast (Figure 4); however, the groundwater flow direction was estimated based on limited gauging data collected as part of this project and was not estimated using data from permanent groundwater monitoring wells.

Groundwater velocities in the Mojave River channel deposits have been documented in previous studies at a rate of 1.0 to 1.5 feet per day (United States Geological Survey [USGS], 1975). These rates are validated by the apparent evolution of the perchlorate-impacted groundwater with respect to the distance from the source property to the furthest extent of the known perchlorate-impacted groundwater, the time in which perchlorate was allegedly released into the environment, and the fact that dissolved perchlorate travels at the same rate as groundwater velocity (Department of Defense [DOD], 2007).Depths to groundwater measurements were converted to elevations with the use of the USGS Nebo Quadrangle Topographic Map (USGS, 1953). The groundwater elevation contour map with the gradient and groundwater flow direction are included in Figure 4.

5.2 PERCHLORATE CONCENTRATIONS IN GROUNDWATER

Perchlorate was detected in 12 of the 22 groundwater samples collected within the investigation area. Detectable concentrations of perchlorate ranged from 4.5 to $13,000\mu$ g/L. The perchlorate-impacted groundwater appears to be highest near the Site and gradually decrease toward the southeast. The perchlorate in groundwater forms a narrow plume with an approximate width ranging from 1,300 feet on the north portion of the investigation area to approximately 700 feet on the south portion. The perchlorate iso-concentration contour maps showing the sampling locations and perchlorate concentrations is included in Figure 5 and Figure 6.

5.3 SUMMARY OF GROUNDWATER MONITORING DATA

The results of the laboratory analytical report with regards to dissolved perchlorate concentrations in the groundwater are summarized in Table 3.

Sample ID	Date Collected	le 3 –Groundwat Depth to Groundwater (feet)	Approximate Ground Surface Elevation 1 (feet +/- msl)	Approximate Groundwater Elevation (ft +/- msl)	Perchlorate Concentration (µg/L)	Perchlorate Concentration (µg/L)
ľ					EPA Method 314.0	EPA Method 331.0
TW-1	12/13/2011	24.30	2078.4	2054.1	61	NA
TW-2	12/15/2011	24.30	2078.7	2054.4	13,000	NA
TW-3	12/12/2011	25.50	2079.0	2053.5	1,000	NA
TW-4	12/13/2011	22.10	2077.3	2055.2	51	NA
TW-5	12/13/2011	23.80	2075.7	2051.9	35	30
TW-6	12/15/2011	23.60	2076.2	2052.6	9,700	NA
TW-7	12/15/2011	22.45	2076.7	2054.3	36	NA
TW-8	12/15/2011	22.15	2073.0	2050.9	ND (< 2.0)	NA
TW-9	12/21/2011	24.55	2072.6	2048.1	5,600	NA
TW-10	12/14/2011	21.85	2074.4	2052.6	ND (< 2.0)	NA
TW-11	12/14/2011	21.97	2071.0	2049.0	ND (< 2.0)	NA
TW-12	12/14/2011	20.95	2071.0	2050.1	ND (< 2.0)	NA
TW-13	12/14/2011	22.40	2072.0	2049.6	13	NA
TW-14	12/14/2011	21.85	2070.0	2048.2	ND (< 2.0)	NA
TW-15	12/16/2011	22.81	2080.0	2057.2	ND (< 2.0)	NA
TW-16	12/16/2011	16.42	2062.1	2045.7	ND (< 2.0)	NA
TW-17	12/15/2011	18.05	2061.0	2043.0	4.5	7.4
TW-18	12/16/2011	16.75	2062.5	2045.8	ND (< 2.0)	NA
TW-19	12/16/2011	18.40	2063.0	2044.6	ND (< 2.0)	NA
TW-20	12/21/2011	24.05	2078.5	2054.5	ND (< 2.0)	NA
TW-21	12/21/2011	18.10	2064.7	2046.6	13	NA
TW-22	12/21/2011	16.52	2054.6	2038.1	8.0	NA

Notes: ¹ = from Nebo Quadrangle, California-San Bernardino Co., 7.5 minute series (topographic), USGS, 1953 MSL = mean sea level

EPA Methods 314.0 and 331.0 both analyze water for dissolved perchlorate concentrations and have reporting limits of 2.0 and 0.1 μ g/l, respectively.

 $\mu g/L = micrograms per liter$

NA = not analyzed by Method 331.0

ND = not detected above laboratory reporting limits

Results of the analysis of IDW are summarized in Table 2.

6.0 PERCHLORATE ABATEMENT OPTIONS

Currently, there are no widely used in-situ technologies for the remediation of perchlorateimpacted groundwater. Pilot testing of in-situ remediation technologies includes groundwater extraction, treatment to remove perchlorate, amendment with acetate (or other designated "electron-donors") plus nutrients, and reinjection into the subsurface. Most in-situ technologies are designed to reduce perchlorate through a biochemical reduction process which is designed to occur in the groundwater. Other alternative amendments used in pilot tests include ethanol, citrate, and vegetable oil. Other pilot test designs include barriers of molasses, cotton seed, and other carbon sources. The effectiveness of in-situ remediation of perchlorate will largely depend on site-specific conditions, and pilot testing is normally recommended prior to full-scale implementation.

Remediation of the Site at this time may be limited to pump and treat alternatives. Groundwater extraction systems will require an arrangement and a design based on existing groundwater conditions. The remediation system's groundwater extraction wells and configuration should be designed to hydraulically contain perchlorate. Once perchlorate-impacted groundwater is extracted from the subsurface, a groundwater treatment system will be required to remove perchlorate prior to disposal or reuse.

Based on URS' experience, ion exchange systems and anoxic filters are considered proven technologies that are cost effective in the treatment of water impacted with perchlorate. Other technologies such as reverse osmosis systems are not discussed, as these are separation technologies that generate high concentration waste streams which require further treatment and disposal.

6.1 **ION EXCHANGE SYSTEMS**

Ion exchange is a process in which ions of a species are displaced from an insoluble exchange material (ion exchange resin) by ions of a different species in water (target ions). The removal of target ions is achieved through commercially available ion exchange resins. Anion exchange resins exchange target anions for chloride (Cl⁻) or hydroxide (OH⁻), and cation exchange resins exchange cations for sodium (Na⁺) or hydrogen (H⁺) ions depending on the functional groups. The functional group used for removal of perchlorate is the quaternary amine functional group (- $N(R)_{3}^{+}$

$$\operatorname{Resin} - N(R)_3 \operatorname{Cl} + ClO_4^- \leftrightarrow \operatorname{Resin} - N(R)_3 ClO_4 + Cl^-$$

Ion exchange resins are comprised of small polymer beads with a large surface area per unit of volume (units in ft^2/ft^3) where ion exchange takes place. The resin is placed in vessels, and water is pumped through the resin until the resin's ion exchange capacity is exhausted. To remove solids and restore the resin ion exchange capacity, the resin may be either replaced or backwashed with a prepared solution of salt, acid, or sodium hydroxide solution. If a backwash system is used, a backwash solution is prepared based on the resin specifications.

Commercially available anion exchange resins designed to remove perchlorate include the following strong base anion resins: DOWEXTM1, and DOWEXTM PSR-2 which exchange chloride ions (Cl⁻) for perchlorate. Other anions removed by these resins include nitrates, hexavalent chromium, and uranium.

- <u>Disadvantages</u> When ion exchange systems are equipped with backwash systems a waste brine containing the target ions is generated. The brine generally requires additional treatment prior to discharge or transportation to a disposal facility. Ion exchange systems which are not equipped with regeneration systems are simple to install and operate; however, since the resin is not regenerated it requires replacement and the process may generate large amounts of spent ion exchange resin which requires off-site disposal as solid waste. According to the equipment suppliers, an ion exchange regeneration system is not recommended while using DOWEXTM1, and DOWEXTM PSR-2, and solid waste disposal or incineration of the resin is recommended.
- <u>Advantages</u> Ion exchange systems are proven technology in the removal of many inorganic substances, and have a proven their effectiveness in the removal of perchlorate from water to very low target concentrations (drinking water levels). Several ion exchange resins have been permitted for use in drinking water applications. Ion exchange vessels can be quickly installed at a site and serviced, which make them suitable for emergency remediation operations. If adequately designed, ion exchange systems may perform under varying process conditions including variations in water chemistry and flows.

Ion exchange system selection, design, and specification will depend on water chemistry, flows, initial concentrations, and target concentrations. An initial assessment is required to determine if ion exchange is economically feasible based on water chemistry and treatment requirements.

Ion exchange systems may be most cost-effective in remediation of perchlorate-impacted groundwater when remediation projects are expected to be short term, and where low capital costs are required. Ion exchange systems available from several ion exchange system suppliers.

The above mentioned ion exchange resins are California Department of Public Health (CDPH) approved for drinking water applications.

6.2 ANOXIC FILTERS

Biological treatment is used in a wide range of water and wastewater treatment applications for the removal of biodegradable constituents. The biological treatment process has been demonstrated to chemically reduce perchlorate, nitrates, hexavalent chromium in water through the use of anoxic filters which have been implemented as fluidized bed, packed bed, and membrane anoxic digesters.

Perchlorate can be reduced biologically through microorganisms that use an electron donor (such as methanol, acetic acid, ammonia, or hydrogen) and a compound such as perchlorate as an electron acceptor. The electron donor and the electron acceptor are metabolized by the microorganisms to generate energy for growth and reproduction. The microbial metabolism will generate byproducts, of which the most common are carbon dioxide and water. In the biological reduction process used for the treatment of nitrate and perchlorate, the nitrates are reduced to nitrogen gas N_2 , and perchlorates are reduced to a chloride ion (CI).

Nitrate reduction is catalyzed by microorganisms (denitrification) through the following equation:

$$5CH_3 \ COOH + 8NO_3^- \xrightarrow{Microorganisms} 4N_2 + 10CO_2 + 6H_2O + 8OH^-$$

Perchlorate reduction catalyzed by microorganisms through the following equation:

 $5CH_3 COOH + 8ClO_4^- \xrightarrow{Microorganisms} 8Cl^- + 14CO_2 + 10H_2O + 8OH^-$

The effective operation of the anoxic filter process requires adequate control of treatment system conditions (e.g., dissolved oxygen concentration, temperature, and nutrient availability). The adequate treatment conditions allow the reactor to select for microorganisms that perform the required reactions.

- <u>Disadvantages</u> Anoxic filters require the construction of biodigesters that control groundwater treatment conditions. The capital costs associated with the construction of biodigesters may be higher than other treatment systems. The treatment system may require longer startup periods to establish the presence of perchlorate reducing microorganisms. The technology is subject to biological water treatment limitations, and its performance may be affected after extended system shutdowns or sudden increases in contaminants.
- <u>Advantages</u> Anoxic filters do not generate brine and are a proven technology used in the removal of many inorganic substances. They have a proven effectiveness in water applications for the reduction of perchlorate to very low target concentrations. Perchlorate system selection, design, and specification will depend on the water chemistry, flows, initial concentrations, and target concentrations. Anoxic filters may offer lower lifecycle costs (capital plus operation costs) in long-term water treatment applications because there are fewer wastes generated and requiring disposal.

Anoxic filters are available from two manufacturers which include Envirogen, and APT Water. Envirogen supplies anoxic filters using a fluidized bed reactor and methanol or acetate as an electron donor. APT Water's design uses hollow-membranes and hydrogen gas as an electron donor. Both vendors provide technologies that are CDPH approved, or are close to receiving CDPH approval for drinking water applications.

6.3 FEASIBILITY STUDY

To select the most cost effective solution for the treatment of perchlorate-impacted groundwater at the Site, a feasibility study should be conducted to evaluate the following:

- <u>Hydraulic Containment</u> The groundwater extraction flow rates required to hydraulically contain the perchlorate plume and prevent lateral dispersion.
- <u>Remediation Timeframes</u> The estimated timeframe required for groundwater extraction systems to abate and cleanup the perchlorate plume at the Site.
- <u>Process Reliability and Uptime</u> The potential for operation interruptions caused by equipment malfunction, media replacement or regeneration, etc. and performance of the remediation processes under these conditions.
- <u>Treated Water Disposal</u> Identify water disposal options including sewer, storm water, or drinking water systems (requires compliance with drinking water standards).



• <u>Identify Permitting Requirements</u> – Based on the water disposal options, identify permitting requirements associated with preferred disposal options (e.g., NPDES permitting, or sewer regulations), and permitting costs.

7.0 CONCLUSIONS

Based on groundwater sampling activities conducted at the Site and investigation areas, the following is concluded:

- Groundwater sampling performed within the investigation area confirmed the presence of perchlorate. Perchlorate was detected within the upper five feet of the saturated zone at 12 of the 22 sampling locations.
- Perchlorate concentrations ranged from non-detectable to 13,000µg/L at TW-2, located approximately 300 feet east of the source area. The lowest detectable concentration was 4.5µg/L at TW-17, located approximately one mile southeast of the Site.
- The remaining 10 samples did not contain concentrations greater than the laboratory reporting limit of $2.0 \ \mu g/L$.
- The perchlorate-impacted groundwater plume tapers from a maximum width of approximately 1,300 feet on the north end to approximately 400 feet on the south end, and extends at least 1.25 miles southeast of the Site. The axis of the plume follows the same general direction of groundwater flow (south-southeast) which is roughly parallel to the Mojave River Channel. The perchlorate-impacted groundwater plume encompasses an estimated area of 98 acres.
- Lateral delineation of the perchlorate-impacted groundwater plume has been defined to non-detectable concentrations, with the exception of the area south-southeast of sampling location TW-22.
- The data collected during this groundwater investigation did not include groundwater sampling at varying depths below the water table. Therefore, a vertical delineation of the perchlorate plume was not assessed.

8.0 **RECOMMENDATIONS**

Based on the data and conclusions presented in this report, the following actions are recommended and arranged based on priority: (1) remove perchlorate-impacted soil and groundwater from the source; (2) finalize lateral delineation at the south southeast end of the plume, and vertically delineate the perchlorate plume at the Site near the source; (3) install permanent groundwater monitoring wells and initiate a groundwater monitoring program; (4) assess hydraulic capture requirements for the plume; and (5) conduct a feasibility study to select a technology for Site remediation by comparing technical and functional requirements, and estimating preliminary remediation costs.

8.1 SOURCE REMOVAL

High concentrations of perchlorate in the soil at the source will continue to impact groundwater with perchlorate. Source removal and control recommendations include the following:

- <u>Excavation and Disposal</u> The most effective method to remediate a Site is through source removal in soil. Since source removal has not yet been implemented, the perchlorate in soil may continue to leach into the groundwater and disperse. Excavation and treatment (i.e., composting) or disposal of perchlorate-impacted soil, should be conducted as soon as possible to reduce the lifecycle remediation costs of groundwater remediation.
- <u>Groundwater Pump and Treat at the Source</u> –To reduce lifecycle remediation costs, groundwater removal at the source should be conducted as soon as possible to remove the perchlorate mass in groundwater prior its dispersion. Groundwater removal at the source could include extraction and off-site disposal for water with high concentrations of perchlorate, and extraction ion exchange treatment for lower concentrations.

Additional discussion of remediation efforts associated with pump-and-treat systems are described below.

8.2 PERCHLORATE PLUME DELINATION

Groundwater sampling activities were conducted to confirm the presence of perchlorate in groundwater. Based on the methods described in this report, the samples were collected approximately five feet below first encountered groundwater; therefore, vertical delineation of the perchlorate plume was not performed. Based on the groundwater characterization reports, the following is recommended:

• <u>Lateral Delineation</u> – The area south-southeast of TW-22 has not been fully characterized. Lateral delineation can be performed using a combination of sampling locations using a Geoprobe rig, installing groundwater monitoring wells, and using existing monitoring well and groundwater extraction well data from nearby wells.

- <u>Vertical Delineation</u> Deeper groundwater monitoring wells in the vicinity of the Site (and source) are recommended to evaluate the vertical distribution of the perchlorate plume which includes the installation of paired wells.
- <u>Lithological Investigation</u> During vertical delineation of perchlorate, soil lithology should be logged to determine if there are confining layers below the Site that may limit the vertical dispersion of the perchlorate plume.

The perchlorate plume delineation data should be used to design the groundwater monitoring program described below.

8.3 GROUNDWATER MONITORING

A groundwater monitoring program is recommended to evaluate plume dispersion and collect the groundwater monitoring data required to design a remediation system. A Sampling and Analysis Plan (SAP) is recommended and groundwater monitoring wells should be installed at the Site based on the following:

- <u>Location of Wells</u> Groundwater monitoring wells should be installed to delineate the vertical and lateral extent of perchlorate concentrations in groundwater. The location of the wells should be selected to monitor the changes of perchlorate concentrations over time and accurately estimate groundwater gradient, flow velocity, and direction.
- <u>Groundwater Sampling Schedule</u> A groundwater monitoring program should be developed to monitor water quality conditions and the effectiveness of remediation efforts conducted at the Site. The sampling schedule should be scheduled on a quarterly basis during the first year and semi-annually, thereafter, at a minimum.

8.4 HYDRAULIC CAPTURE OF PERCHLORATE-IMPACTED GROUNDWATER

The design of a hydraulic capture system requires adequate understanding of local hydrogeology and perchlorate dispersion through groundwater monitoring and hydrogeological parameter data (such as hydraulic conductivity, well efficiency, etc.). This information will be used to design the groundwater extraction well network to capture the perchlorate plume.

Prior to the design of a groundwater extraction system, groundwater monitoring and characterization data are used to establish the groundwater flows, and estimate the groundwater extraction requirements (e.g., number of wells, flow directions, and optimum locations of extraction/injection wells) to hydraulically contain the perchlorate at the Site.

8.5 FEASIBILITY STUDY

Once the hydraulic containment requirements are identified, a feasibility study is recommended to identify the most cost-effective groundwater treatment solution for Site remediation. A feasibility study should identify the following aspects:

- <u>Technologies</u> Technologies suitable for the control of perchlorate in groundwater should be identified.
- <u>Capital Costs</u> Capital costs include the design and construction of groundwater extraction wells, water conveying infrastructure including pumps and pipes, and startup of water treatment systems. Capital costs often include permitting costs.

- <u>Annual Operation Costs</u> Annual operations costs include replacement costs, power, chemicals, operator and on-going permitting costs.
- <u>Project Lifecycle Costs</u> Project lifecycle costs are estimated by adding the capital and the operation costs over the period of operation estimated to complete the project. A net present value analysis should be conducted to account for the benefit of deferring costs into the future.
- <u>Required Footprint</u> The required footprint for each technology is identified to determine if there is a need to purchase real estate for system installation and operation.
- <u>Utility Requirements</u> The utility requirements for each option is identified such as water, electricity, sewage, or gas.
- <u>Technical Advantages</u> Technical advantages and drawbacks for each technology are identified in the feasibility study, including required uptime, and operation

Pilot testing costs are identified for technologies that are not considered proven.

9.0 LIMITATIONS AND EXCEPTIONS

The conclusions presented in this report are professional opinions based solely on indicated data described in this report, and our interpretation of the available information and documents reviewed as described in this report. The conclusions are intended exclusively for the purpose outlined herein and the Site location and project indicated.

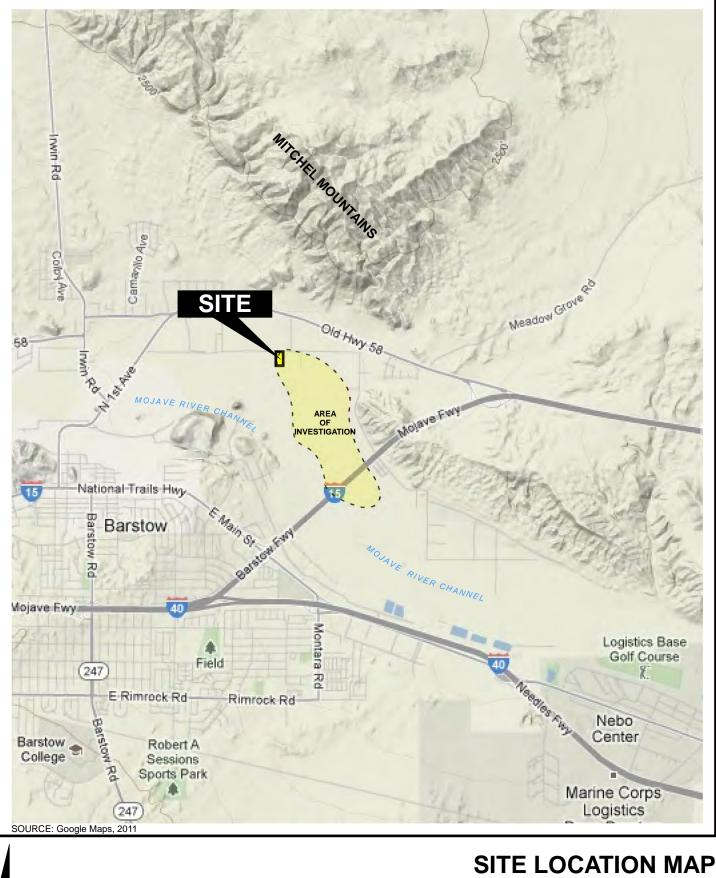
It should be recognized that this study was not intended to be a definitive investigation of contamination at the Site. Given that the scope for this investigation was limited, it is possible that currently unrecognized contamination exists at the Site and surrounding areas.

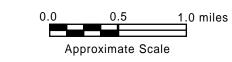
Opinions and recommendations presented herein apply to the Site conditions existing during conduct of our work and cannot necessarily apply to Site changes of which URS is unaware and has not had the opportunity to evaluate. Changes in the conditions of this property may occur over time because of natural processes or the works of man on the Site or adjacent properties. Changes in applicable standards may also occur as a result of legislation or the broadening of knowledge. Accordingly, the findings of this report may be invalidated, wholly or in part, by changes beyond our control or other information becoming available.

10.0 REFERENCES

- Department of Defense Environmental Data Quality Workgroup (DOD), 2007. DOD Perchlorate Handbook. August.
- Hughes, Jerry L., 1975. Evaluation of Ground-water Degradation Resulting from Waste Disposal to Alluvium Near Barstow, California. USGS.
- United States Department of the Interior Geologic Survey (USGS), 1953. Nebo Quadrangle, California- San Bernardino Co., NW/4 Daggett 15' Quadrangle, 7.5 minute series (topographic).
- URS, 2011. Work Plan to Perform Perchlorate Groundwater Investigation Near 30433 Poplar Street, Barstow, California. November 29, 2011.

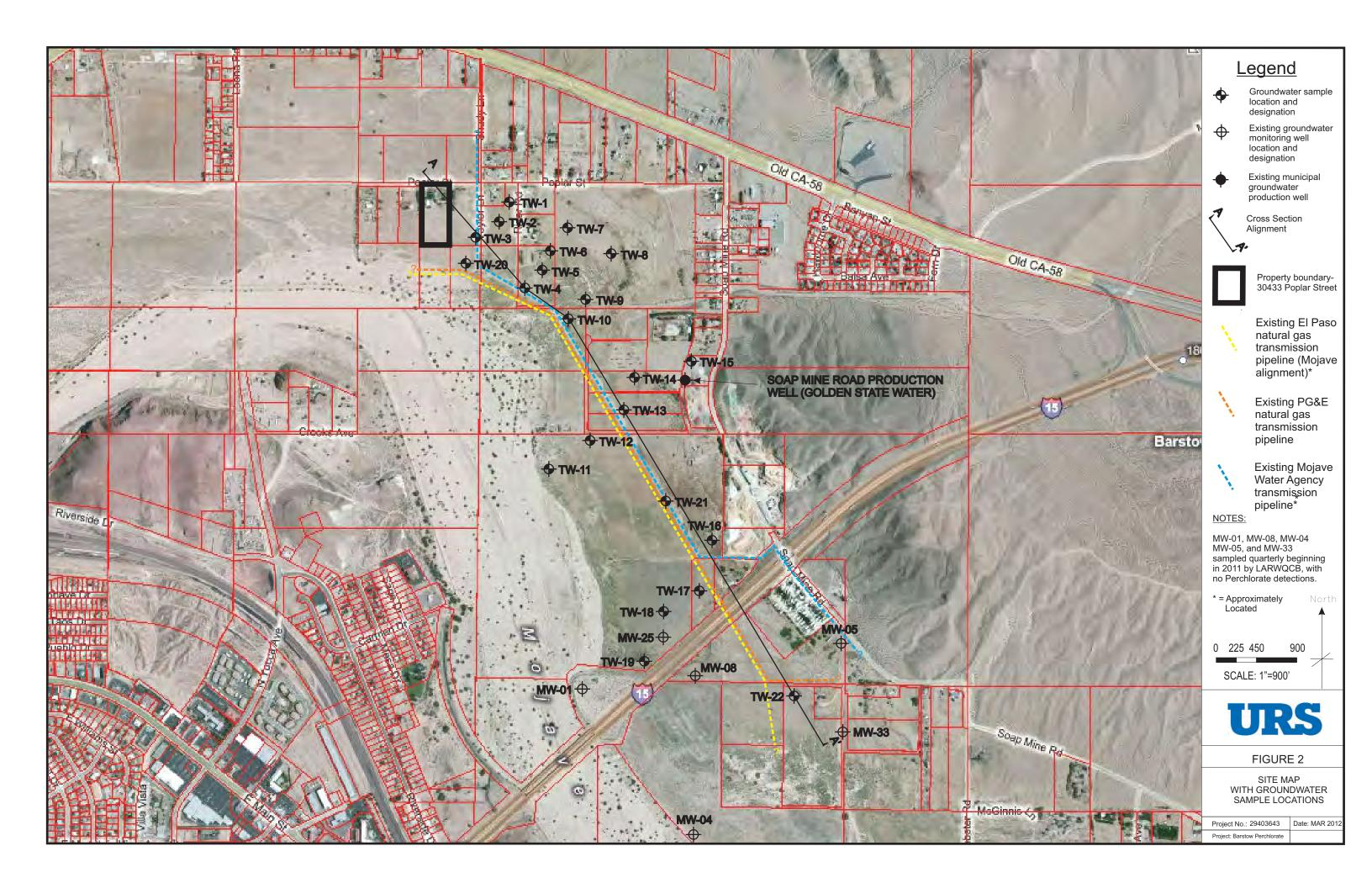
FIGURES

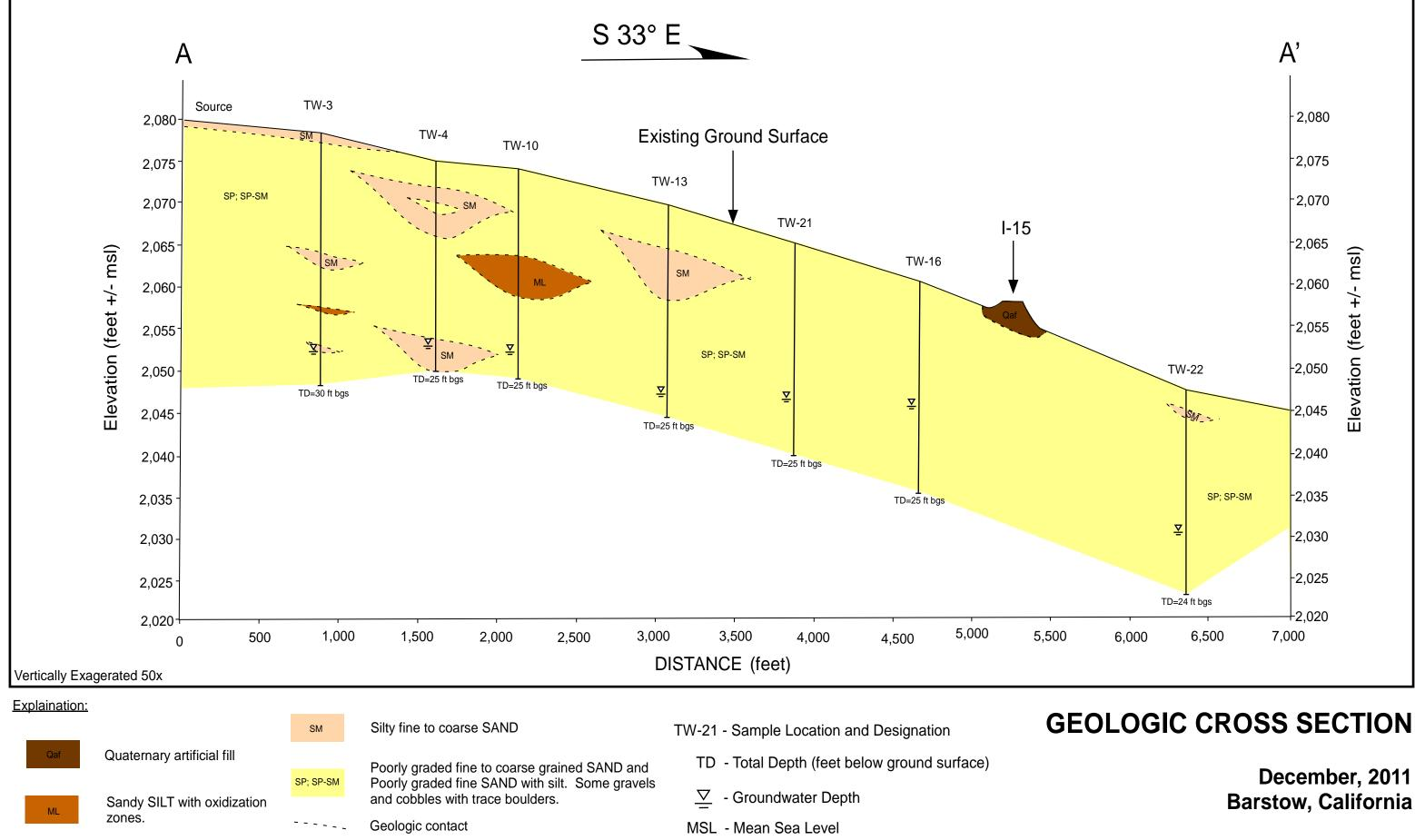




December, 2011

Barstow, California





URS

Barstow, California

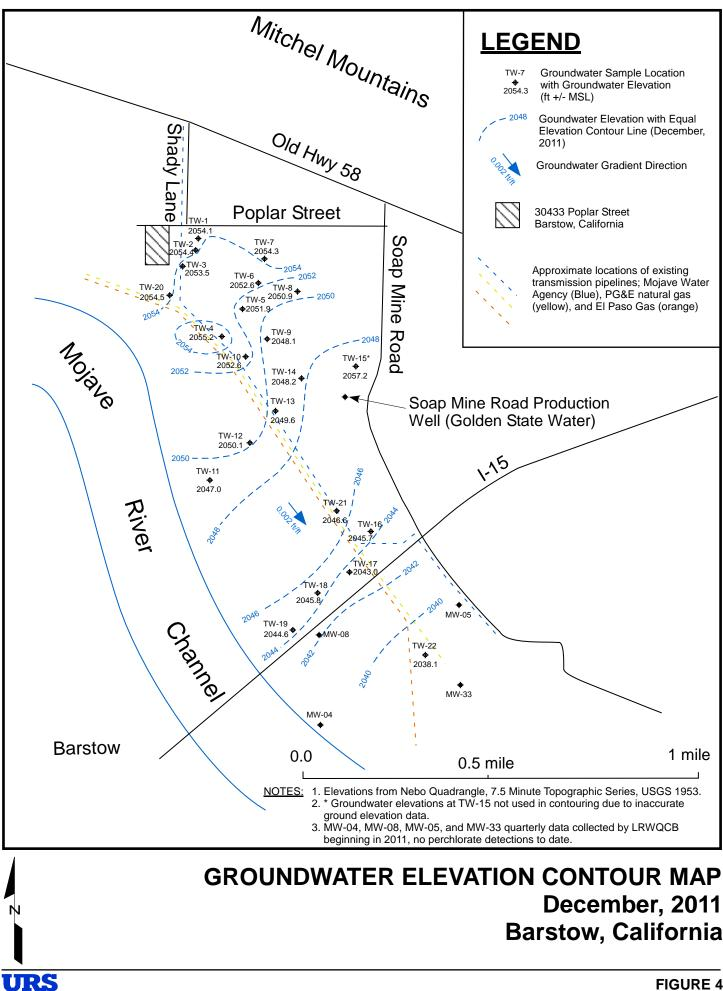
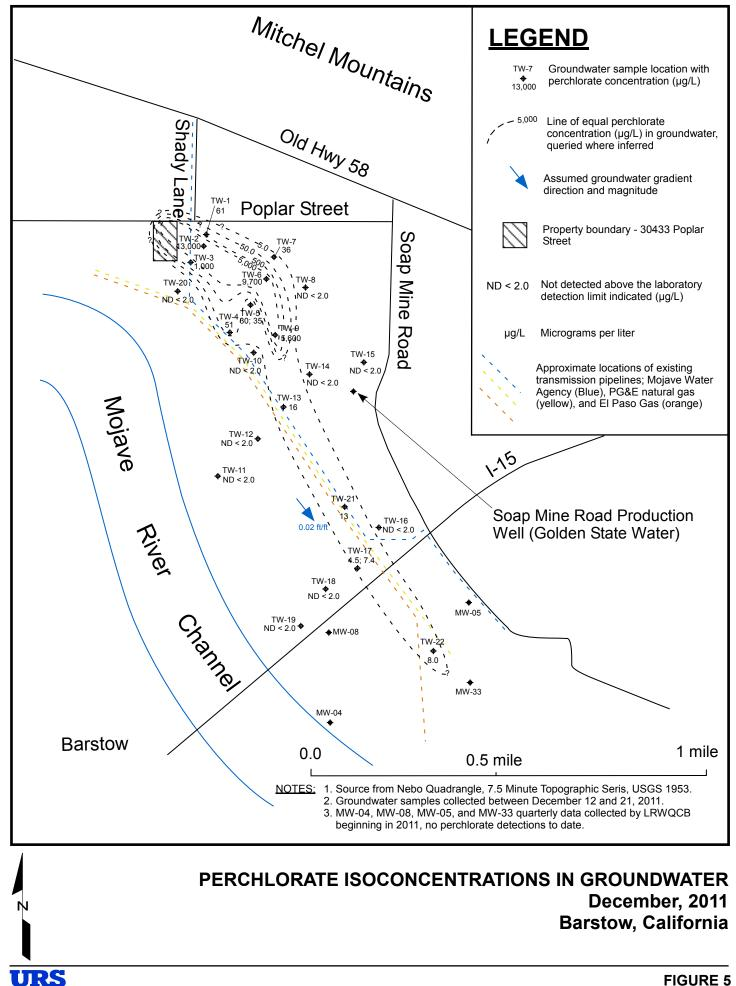
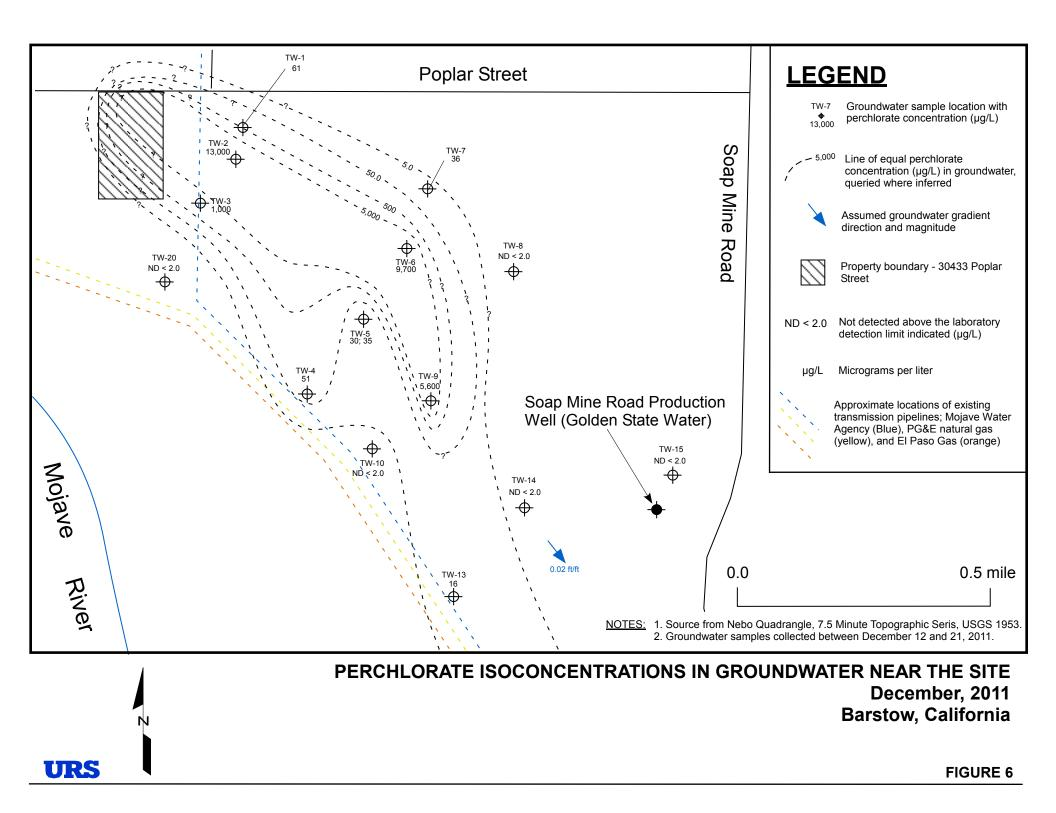


FIGURE 4





APPENDIX A – BORING LOGS

Log of TW-3

Date(s) Drilled	12/12/11	Logged By	A. Vigna	Checked By	B. Jacobs
Drilling Method	Hollow Stem Auger	Drilling Contractor	BC2 Environmental	Total Depth of Borehole	30.0 feet bgs
Drill Rig Type	CME 85	Drill Bit Size/Type	8 inch HSA	Surface Elevation (ft-msl)	2079.00
Groundwater Level (feet bgs)	25.50	Sampling Method(s)	Cal. Mod. Split Spoon	Top of PVC Elevation	N/A
Diameter of Hole (inches)	8 Diameter of Well (inches) -	Type of Well Casing	N/A	Screen Perforation	N/A
Type of Sand Pack	N/A	Type/Thickne of Seal(s)	^{SS} Bentonite grout, 0 to 30 feet bgs		
Comments	Hand Augered to 7'				

	:	SAMPL	ES							
Elevation, feet	Depth, feet Type	Number	Blows/6 in.	Inches Recovered	Graphic Log	MATERIAL DESCRIPTION	PID Headspace (ppm)	PID Background (ppm)	Sample Time	REMARKS
	0					Silty coarse SAND (SM): Brown (10 YR 5/3), dry				
-2075	_					Poorly graded coarse SAND (SP): Brown (10 YR 5/3), dry	-			
2070	6 - 8 - 10 - 		11 27 50 for 3"			Becomes brown (10 YR 4/3), damp Becomes light yellowish brown (10 YR 6/4), to very pale brown (10 YR 7/4), dense, dry	- - - - - N/A	N/A	N/A	
2065	16		13 27 50 for 1"			Silty coarse SAND (SM): Brown (10 YR 4/3), moist, dense Poorly graded coarse SAND with gravel (SP): Pale brown (10 YR 6/3), dense, dry	N/A	N/A	N/A	
2060	18 - 20 - 22 - 22 -		16 29 50 for 2"			Becomes brown (10 YR 5/3) - Sandy SILT (ML): Yellowish brown (10 YR 5/4), hard, moist, - oxidation zones present Poorly graded coarse SAND (SP): Brown (10 YR 5/3), very dense, moist	N/A	N/A	N/A	
2055	26		19 29 50 for 1"			Silty fine SAND (SM): Yellowish brown (10 YR 5/4), very dense, moist Poorly graded coarse SAND (SP): Brown (10 YR 5/3), very dense, wet	N/A	N/A	N/A	
-2050	28 - - 30					Boring terminated at 30' bgs. Groundwater encountered at	-			-
	32					 26.5' bgs during drilling and measured at 25.50' bgs in 2 inch temporary, slotted PVC after drilling. 	-			
-2045	34 -						-			



Log of TW-4

Date(s) Drilled	12/13/11		Logged By	A. Vigna	Checked By	B. Jacobs
Drilling Method	Hollow Ster	n Auger	Drilling Contractor	BC2 Environmental	Total Depth of Borehole	25.0 feet bgs
Drill Rig Type	CME 85		Drill Bit Size/Type	8 inch HSA	Surface Elevation (ft-msl)	2077.00
Groundwater Level (feet bgs)	22.10		Sampling Method(s)	Cal. Mod. Split Spoon	Top of PVC Elevation	N/A
Diameter of Hole (inches)	8	Diameter of Well (inches)	Type of Well Casing	N/A	Screen Perforation	N/A
Type of Sand Pack	N/A		Type/Thickne of Seal(s)	^{SS} Bentonite grout, 0 to 25 feet bgs		
Comments	Hand Auger	ed to 7'				

	S	AMPLES							
Elevation, feet	Depth, feet Type	Number Blows/6 in.	Inches Recovered	Graphic Log	MATERIAL DESCRIPTION	PID Headspace (ppm)	PID Background (ppm)	Sample Time	REMARKS
2075	2				Poorly graded medium SAND (SP): Yellowish brown (10 YR 5/4), dry Silty fine SAND (SM): Brown (10 YR 4/3), moist	-			
2070	4 - 6 - 				Poorly graded fine SAND (SP): Pale brown (10 YR 6/3) Silty fine to medium SAND (SM): Brown (10 YR 5/3), moist	-			
	8 - - 10 - -	11 22 45			Poorly graded coarse SAND (SP): Very pale brown (10 YR 7/3), dense, dry, gravel present	- - N/A	N/A	N/A	
	12 - - 14 -	11			Poorly graded coarse SAND with silt (SP-SM): Brown (10 YR	- - - N/A	N/A	N/A	
2060	16 - X - 18 -	17 29			 4/3), medium dense, moist, gravel present Becomes light yellowish brown (10 YR 6/4) 	-			
2055	20 22 22 24	16 24 49			Silty coarse SAND (SM): Brown (10 YR 5/3), dense, wet	- - -	N/A	N/A	
2050	26 - 28 -				Boring terminated at 25' bgs. Groundwater encountered at 21' bgs during drilling and measured at 22.10' bgs in 2 inch temporary slotted PVC after drilling.	-			_



Log of TW-7

Date(s) Drilled	12/15/11	Logged By	A. Vigna	Checked By	B. Jacobs
Drilling Method	Hollow Stem Auger	Drilling Contractor	BC2 Environmental	Total Depth of Borehole	30.0 feet bgs
Drill Rig Type	CME 85	Drill Bit Size/Type	8 inch HSA	Surface Elevation (ft-msl)	2076.00
Groundwater Level (feet bgs)	22.45	Sampling Method(s)	Cal. Mod. Split Spoon	Top of PVC Elevation	N/A
Diameter of Hole (inches)	8 Diameter of Well (inches) -	Type of Well Casing	N/A	Screen Perforation	N/A
Type of Sand Pack	N/A	Type/Thickne of Seal(s)	Bentonite grout, 0 to 30 feet bgs		
Comments	Hand Augered to 7'				

		S	AMPL	ES							
Elevation, feet		Type	Number	Blows/6 in.	Inches Recovered	Graphic Log	MATERIAL DESCRIPTION	PID Headspace (ppm)	PID Background (ppm)	Sample Time	REMARKS
2075	0-						Poorly graded fine SAND with silt (SP): Brown (10 YR 5/3), moist				
	2 -						Poorly graded fine SAND (SP): Pale brown (10 YR 6/3), moist,	-			
	- 4 -						micaceous	-			
	4 -										
2070	6 -							-			
	- 8										
	-						Becomes brown (10 YR 5/3), dry	-			
2065	10	X		12 15				N/A	N/A	N/A	
2065	12 -			22			Becomes poorly graded coarse sand with coarse gravel; medium dense, oxidation zones				
	-							-			
	14 -							1			
2060	16 -	Х		19 21 50			Silty fine SAND with gravel (SM): Yellowish brown (10 YR 5/4), dense, dry; lenses of sandy SILT and poorly graded coarse	N/A	N/A	N/A	
	- 18 -			for 3"			sand	-			
	10 -										
	20	\square		18 22			Clayey coarse SAND (SC): Yellowish brown (10 YR 5/4),	N/A	N/A	N/A	
2055	22 -	Д		22 50 for 5"			dense, moist				
				101 5				-			
	24 -							-			
2050	26 -	X		17 24			Poorly graded fine SAND (SP): Yellowish brown (10 YR 5/4), dense, moist	N/A	N/A	N/A	
	-			50 for 2"				-			
	28 -						Becomes coarse, wet				
	30-						Boring terminated at 30' bgs. Groundwater encountered at				-
2045	20						28.5' bgs during drilling and measured at 22.45' bgs in 2 inch temporary slotted PVC casing after drilling.	-			
	32 -					ļ	· · · · ·]			
	34 -							-			

Log of TW-10

Date(s) Drilled	12/14/11	Logged By	A. Vigna	Checked By	B. Jacobs
Drilling Method	Hollow Stem Auger	Drilling Contractor	BC2 Environmental	Total Depth of Borehole	25.0 feet bgs
Drill Rig Type	CME 85	Drill Bit Size/Type	8 inch HSA	Surface Elevation (ft-msl)	2074.00
Groundwater Level (feet bgs)	21.85	Sampling Method(s)	Cal. Mod. Split Spoon	Top of PVC Elevation	N/A
Diameter of Hole (inches)	8 Diameter of Well (inches) -	Type of Well Casing	N/A	Screen Perforation	N/A
Type of Sand Pack	N/A	Type/Thickne of Seal(s)	Bentonite Grout, 0 to 25 feet bgs		
Comments	Hand Augered to 7'				

		S	AMPL	ES							
Elevation, feet	D epth, feet	Type	Number	Blows/6 in.	Inches Recovered	Graphic Log	MATERIAL DESCRIPTION	PID Headspace (ppm)	PID Background (ppm)	Sample Time	REMARKS
							Poorly graded fine SAND with silt (SP-SM): moist, micaceous				
-2070	2 - 4 - 6 -						Poorly graded fine SAND (SP): Brown (10 RY 4/3), dry	-			
-2065	- 8 - -						Becomes yellowish brown (10 YR 5/4), poorly graded coarse sand	-			
	10 12 -	X		12 20 25			Sandy SILT (ML): Brown (10 YR 5/3), very stiff, dry, micaceous	N/A	N/A	N/A	
-2060	14 - 			27				 N/A	N/A	N/A	
	16 - - 18 -	Х		50 for 4"			Poorly graded coarse SAND with gravel (SP): Brownish yellow - (10 YR 6/6), very dense, moist, lens of brown (10 YR 4/3) sandy SILT	-			
-2055	20 - 22 -	Χ		17 29 36		¥.	Becomes brown (10 YR 5/3), dense, wet	N/A	N/A	N/A	
-2050	24 - 						Boring terminated at 25' bgs. Groundwater encountered at 20'	-			_
	26 -					-	 bgs during drilling and measured at 21.85' bgs in temporary 2 inch slotted PVC casing after drilling. 	-			
-2045	28 - - 30-						- - 	-			
							IIDC				•



Log of TW-13

Date(s) Drilled	12/14/11	Logged By	A. Vigna	Checked By	B. Jacobs
Drilling Method	Hollow Stem Auger	Drilling Contractor	BC2 Environmental	Total Depth of Borehole	25.0 feet bgs
Drill Rig Type	CME 85	Drill Bit Size/Type	8 inch HSA	Surface Elevation (ft-msl)	2072.00
Groundwater Level (feet bgs)	22.40	Sampling Method(s)	Cal. Mod. Split Spoon	Top of PVC Elevation	N/A
Diameter of Hole (inches)	8 Diameter of Well (inches) -	Type of Well Casing	N/A	Screen Perforation	N/A
Type of Sand Pack	N/A	Type/Thickne of Seal(s)	Bentonite grout, 0 to 25 feet bgs		
Comments	Hand Augered to 7'				

		S	SAMPL	ES							
Elevation, feet	− Depth, feet	Type	Number	Blows/6 in.	Inches Recovered	Graphic Log	MATERIAL DESCRIPTION	PID Headspace (ppm)	PID Background (ppm)	Sample Time	REMARKS
							Poorly graded coarse SAND (SP): Yellowish brown (10 YR - 5/4), moist	-			
-2070	2						Becomes pale brown (10 YR 6/3), poorly graded fine sand, dry				
	4						Poorly graded fine SAND with silt (SP-SM): Pale brown (10 YR - 6/3), moist, micaceous	-			
-2065	6	-					Silty fine SAND (SM): Brown (10 YR 4/3), moist	-			
	8 -	-					-	-			
	10-	M		13 19				N/A	N/A	N/A	
-2060	12 ·			24			Poorly graded coarse SAND with silt (SP-SM): Pale brown (10 - YR 6/3), dense, dry	_			
	14						Poorly graded coarse SAND (SP): Light brown (7.5 YR 6/4),	-			
-2055	16 ·	X		17 29 36			 densé, moist, gravel present - 	N/A 	N/A	N/A	
	18 · 20-			10			- - 	- - - - - - - - - - - - - - - - - - -	N/A	N/A	
-2050	- 22 -	Х		12 24 50 for 3"		×	lenses of yellowish brown (10 YR 5/4) sandy CLAY and sandy SILT, very dense, moist	-		N/A	
	24							-			_
-2045	26 ·						Boring terminated at 25' bgs. Groundwater measured at 22.40' bgs in temporary 2 inch slotted PVC after drilling.				
	28						-	_			
	30-										
							VIN				

Log of TW-19

Date(s) Drilled	12/16/11	Logged By	A. Vigna	Checked By	B. Jacobs
Drilling Method	Hollow Stem Auger	Drilling Contractor	BC2 Environmental	Total Depth of Borehole	20.0 feet bgs
Drill Rig Type	CME 85	Drill Bit Size/Type	8 inch HSA	Surface Elevation (ft-msl)	2063.00
Groundwater Level (feet bgs)	18.40	Sampling Method(s)	Cal. Mod. Split Spoon	Top of PVC Elevation	N/A
Diameter of Hole (inches)	8 Diameter of Well (inches) -	Type of Well Casing	N/A	Screen Perforation	N/A
Type of Sand Pack	N/A	Type/Thickne of Seal(s)	Bentonite grout, 0 to 20 feet bgs		
Comments	Hand Augered to 7'				

	SAMPI	LES							
Elevation, feet Depth, feet	Type Number	Blows/6 in.	Inches Recovered	Graphic Log	MATERIAL DESCRIPTION	PID Headspace (ppm)	PID Background (ppm)	Sample Time	REMARKS
2 -2060 4	-				Poorly graded fine SAND (SP): Brown (10 YR 5/3), dry - - - -				
6 2055 8 10-		19 24 50 for 2"			Becomes light yellowish brown (10 YR 6/4), poorly graded coarse sand with gravel, very dense, moist	- - - - N/A	N/A	N/A	
12 2050 14 16		50 for 4"			Silty fine SAND (SM): Brown (10 YR 5/3), very dense, dry Poorly graded coarse SAND (SP) with gravel: Light yellowish brown (10 YR 6/4), very dense, wet	- - _ _ N/A	N/A	N/A	
2045 18 20-	-		-		Silty fine SAND (SM): Brown (10 YR 4/3), very dense, wet Boring terminated at 20' bgs. Groundwater encountered at 15.5' bgs during drilling and measured at 18.40' bgs in	- - -			-
22 2040 24	-			-	15.5' bgs during drilling and measured at 18.40' bgs in temporary 2 inch slotted PVC casing after drilling.	-			

Log of TW-20

Date(s) Drilled	12/20/11 & 12/21/11	Logged By	A. Vigna	Checked By	B. Jacobs
Drilling Method	Hand Auger/Direct Push	Drilling Contractor	BC2 Environmental	Total Depth of Borehole	28.0 feet bgs
Drill Rig Type	Geoprobe 7822DT	Drill Bit Size/Type	Macrocore	Surface Elevation (ft-msl)	2078.00
Groundwater Level (feet bgs)	24.05	Sampling Method(s)	Dual Tube with acetate sleeve	Top of PVC Elevation	N/A
Diameter of Hole (inches)	2.5 Diameter of Well (inches) -	Type of Well Casing	N/A	Screen Perforation	N/A
Type of Sand Pack	N/A	Type/Thickne of Seal(s)	^{SS} Hydrated bentonite chips, 0 to 28	l feet bgs	
Comments	Hand Augered to 7'				

	SAMPL	ES							
Elevation, feet Depth,	⊢Ζ	Blows/6 in.	Inches Recovered	Graphic Log	MATERIAL DESCRIPTION	PID Headspace (ppm)	PID Background (ppm)	Sample Time	REMARKS
□ .º △ . -2075 2 -2070 8 -2070 8 -2065 12 -2065 14 16 -2060 18 20 -2055 24 26		BIO	36 36 40 48 48		Silty medium SAND (SM): Brown (10 YR 5/3), dry Poorly graded medium SAND (SP): Yellowish brown (10 YR 5/4), dry Becomes pale brown (10 YR 6/3), poorly graded fine sand, moist Silty fine SAND (SM): Brown (10 YR 4/3), moist Poorly graded coarse SAND (SP): Light yellowish brown (10 YR 6/4), dry Silty fine SAND (SM): Brown (10 YR 5/3), dry Poorly graded coarse SAND (SP): Light yellowish brown (10 YR 6/4), dry Poorly graded coarse SAND with gravel (SP): Brownish yellow (10 YR 6/6), dry Poorly graded fine SAND with gravel (SP): Brownish yellow (10 YR 6/6), dry Poorly graded fine SAND with gravel (SP-SM): Very pale brown (10 YR 8/3), dry Becomes pale brown (10 YR 6/3), poorly graded coarse sand with increasing gravel content Sandy SILT (ML): Yellowish brown (10 YR 5/4), moist Poorly graded coarse SAND with gravel (SP): Brown (10 YR 5/3)			Sam	Slow to advance drill due to rocks. Refusal encountered 12/20/11. Stepout completed on 12/21/12
-2050 28 30	-				Boring terminated at 28' bgs. Groundwater measured at 24.05' bgs in 1 inch temporary slotted PVC casing after drilling.	-			-
	<u> </u>								1



Log of TW-22

Date(s) Drilled	12/21/11	Logged By	A. Vigna	Checked By	B. Jacobs
Drilling Method	Hand Auger/Direct Push	Drilling Contractor	BC2 Environmental	Total Depth of Borehole	24.0 feet bgs
Drill Rig Type	Geoprobe 7822DT	Drill Bit Size/Type	Macrocore	Surface Elevation (ft-msl)	2054.00
Groundwater Level (feet bgs)	16.52	Sampling Method(s)	Dual Tube with acetate sleeve	Top of PVC Elevation	N/A
Diameter of Hole (inches)	2.5 Diameter of Well (inches) -	Type of Well Casing	N/A	Screen Perforation	N/A
Type of Sand Pack	N/A	Type/Thickne of Seal(s)	Hydrated bentonite chips, 0 to 24	l feet bgs	
Comments	Hand Augered to 7'				

		S	AMPL	ES							
Elevation, feet	Depth, feet	Type	Number	Blows/6 in.	Inches Recovered	Graphic Log	MATERIAL DESCRIPTION	PID Headspace (ppm)	PID Background (ppm)	Sample Time	REMARKS
	0-						Poorly graded fine SAND with silt (SP-SM): Pale brown (10 YR - 6/3), dry, micaceous	_			Push with point from 0 to 20' bgs.
	2 -						Silty fine SAND (SM): Brown (10 YR 5/3), moist	1			to 20 bgs.
-2050	4 -						Poorly graded fine SAND (SP): Yellowish brown to light - yellowish brown (10 YR 5.5/4), moist	_			
	6 -						Silty fine SAND (SM): Very dark grayish brown (10 YR 3/2), - moist	_			
	- 8						 Poorly graded medium SAND with silt (SP-SM): Brown to pale brown (10 YR 5.5/3), micaceous 	-			
-2045	-							-			
	10-						 · ·	_			
	12 -							_			
-2040	14 -							_			
	16 -					V		_			
	18 -						- · · ·	_			
-2035	20-				42		Poorly graded coarse SAND (SP): Brown (10 YR 5/3), wet,	_			
	22 -						- lenses of silt	_			
-2030	24 -						Boring terminated at 24' bgs. Groundwater encountered at 20'				-
	26 -						bgs during drilling, measured at 16.52' bgs in 1 inch temporary _ slotted PVC after drilling.	-			
	28 -						· · ·	-			
-2025	- 30-							-			

APPENDIX B – PHOTO LOG

Barstow Perchlorate Site Investigation Photos Barstow, California





PHOTOGRAPH 1.

View of typical ground penetrating radar survey in the vicinity of temporary wells prior to drilling activities.



PHOTOGRAPH 2.

View of grass sod patch extending along the transmission pipeline trench backfill, in the vicinity of temporary well TW-13; facing southeast.



PHOTOGRAPH 3.

Representative view of the HSA drill rig at sampling location TW-16. Barstow Perchlorate Site Investigation Photos Barstow, California

URS





PHOTOGRAPH 4.

1.

Representative view of drilling activities on private, residential property at sampling location TW-

Representative view of undeveloped land at the site with direct push, limited access drill rig and driller in the background.

PHOTOGRAPH 6.

Representative view of screened 2 inch PVC with filter fabric used to collect groundwater sample.

Barstow Perchlorate Site Investigation Photos Barstow, California





PHOTOGRAPH 7.

Representative view of screened 1 inch PVC temporary well casing used with the direct push drill rig for collecting groundwater samples.

PHOTOGRAPH 8.

Representative view (close-up) of 1 inch screened PVC.

PHOTOGRAPH 9.

View of existing groundwater monitoring well at the site (one of many installed by others).



APPENDIX C – FIELD NOTES



PAGE | OF 2

DATE OF FIELD WORK 12/12/11 PROJECT Barstow Perchlorote				
LOCATION Poplar Avet Shady Lane		СНА		'
FIELD PERSONNEL A. Nigna				
TYPE OF WORK PERFORMED: Sould wate (Check all that apply)	o pr/vapor/other) □Excavat Destruction □Geophy		Observation/Oversight er	
EQUIPMENT USED: Auger (Indicate quantity) Bucket Dust Mask Hammer Marking Paint PID Sampling Jar/VOAs Trash Bags Water Level Meter Other	□ Baggies □ Digital Camera ☑ EnCore Sampler ☑ Ice Chest/Cooler ☑ Paper Towels □ Rope □ Socket Wrench Set □ Field Truck	♀Gld □Inta □pH □So □Tef	ilers II (battery/electric) U (battery/electric) U (rubber/leather/surgical) U (conductivity Meter U (conducti	
SUBCONTRACTORS IN THE FIELD	TIME	E OF ARRIVAL	NAME OF PERSONNEL	
BC2-	092	30	Cameron, Ty, Greatf	
	-			<u>.</u>
		·····	-	
	HEALTH & SAF	FETY MEETING	CONDUCTED (Time) 1945	_
FIELD NOTES				
0530 - Leave URS LA office after 0745-Arrive at Banstow site. Eric ((El Paro Gus) a ila t contra	
boring locations near their tr		. No confl) on site to spot our icts ofter site work	
through.				
0500-Tim Post (LRWRCB) on-site.		· · · · · · · · · · · · · · · · · · ·		
0930-BCZ on site		t		<u> </u>
0945-Dan Wyatt (Mojave) on-site		ng locatio	ns along their transmissi	ioih
line. He suggests moving TW-1	3 off a bit.			
1015-Mob to TW-3 \$ set up 1030-Begin hand augering			······································	-
1145-Reach water at 30 ft, equilibrat	to to ~25 ft.		· · · · · · · · · · · · · · · · · · ·	
1215- Growt borehole				-
1230- Mob to TW-2, get stuck				
1330- Set up at TW-2.				
	o 30 Ft, water ec	quilibrates	to 24.3 ft bgs.	
1430- Sample groundwater at TW-2				,
1945-Collect equipment blank QA/QC	······································	······		_
1510-Leave site for UPS shipping sto	ve		URS DAILY FIELD REPOR	 77
Revised 2002				



	PAGE ¹ OF ¹
1545-Ship samples via UPS, last pickup for overnight was at day is at 4	I lost nickly for nort
1345 - Ship samples via his, last pickup for overnight was at	1, Just propuls to then
day is at 4	· · · · · · · · · · · · · · · · · · ·
	· · · · · · · · · · · · · · · · · · ·
	· · · · ·
	······································
	·
\ \	· · · · · · · · · · · · · · · · · · ·
	<u> </u>
	<u>\</u>
	$ \longrightarrow $
	<u> </u>
	· · · ·

TOTAL CHARGABLE FIELD HOURS

I:\FIELD FORMS\Daily Field Report.doc Revised 2002



PAGE OF 2

DATE OF FIELD WORK 12/13/1			
PROJECT Barstows LRWQCB			
LOCATION Barstey, CA	······		
FIELD PERSONNEL A. Vigna		6.	
	~		······································
TYPE OF WORK PERFORMED: Xamp (Check all that apply) Image: Check all that apply		xcavation Site Observation/Oversight eophysical Other	
	Baggies	Bailers	
(Indicate quantity)	□Digital Camera □EnCore Sample		
	⊠Encore sample ⊠Ice Chest/Coole	er	
☐ Marking Paint	Paper Towels	DpH/Conductivity Meter	
		Soil Sampling Rings & Caps	
)⊠Sampling Jar/V ⊡Trash Bags	/OAs ⊟Socket Wrench □Field Truck	Set □Teflon Squares □Tyvek Suit	
□ Water Level Me			
□Other	<u>с</u>		
SUBCONTRACTORS IN THE FIELD		TIME OF ARRIVAL NAME OF PERSONNEL	
BC2		07265 Ty, Cameron, Greaff	<u> </u>
	AMU-1,44		
		· · · · · · · · · · · · · · · · · · ·	
	>bel drums from pre ailgate safety meeting		
0730-Arrive at TW-ZI	sampling location.)	
0600- begin handaugering		·	
0810-Begin drilling Tw-1			
0830-Encounter groundwater			
0900 - Collect gw level date.			
0900- Collect gw level data. 0910- Additional drums pr	rrive on site.		
0900- Collect gw level data. 0910-Additional drums pr 0925-Recon equipment	rrive on site.	a. He said Tw-4 Tw-5 \$ Marcha Tw-7.	
0900- Collect gw level data. 0910- Additional drums pr 0925- Decon equipment 1030-Walk alignment w/ dr	rrive on site. iller prior to mob. rig	g. He said TW-4, TW-5, & Morybe, TW-7	
0900- Collect gw level data. 0910- Additional drums av 0925- Pecon equipment 1030-Walk alignment w/ dr pre accessible, TW-6	rrive on site. iller prior to mob. rig	g. He said TW-4, TW-5, * Moybe TW-7	·····
0900- Collect gw level data. 0910- Additional drums pr 0925-recon equipment 1030-Walk alignment w/ dr pre accessible, TW-6 1046-Set up at TW-4 1200-Collect water sample	rrive on site. iller prior to mob. rig is not. (314.0)		· · · · · · · · · · · · · · · · · · ·
0900- Collect gw level data. 0910- Additional drums pr 0925-tecon equipment 1030-Walk alignment w/ dr pre accessible, TW-6 1046-Set up at Tw-4 1200-Collect water sample 1215-Mob to TW-5, get star	rrive on site. iller prior to mob. rig is not. (314.0) ck. Handiauger TW-5		
0900- Collect gw level data. 0910- Additional drums pr 0925-tecon equipment 1030-Walk alignment w/ dr pre accessible, TW-6 1046-Set up at Tw-4 1200-Collect water sample 1215-Mob to TW-5, get stur 1420-2 of 3, rehicles unstud	rrive on site. iller prior to mob. rig is not. (314.0) ck. Handiauger TW-5		
0900- Collect gw level data. 0910- Additional drums pr 0925-recon equipment 1030-Walk alignment w/ dr pre accessible, TW-6 1046-Set up at TW-4 1200-Collect water sample 1215-Mob to TW-5, get star 1420-2 of 3 rehicles unstar 1425-Begin drilling TW-5.	rrive on site. iller prior to mob. rig is not. (314.0) ck. Hand auger TW-5 ck		
0900- Collect gw level data. 0910- Additional drums pr 0925-tecon equipment 1030-Walk alignment w/ dr pre accessible, TW-6 1046-Set up at Tw-4 1200-Collect water sample 1215-Mob to TW-5, get star	rrive on site. iller prior to mob. rig is not. (314.0) ck. Handlauger TW-5 ck er, drill to 30 ft bgs.	while working to free the vehicles.	

I:\FIELD FORMS\Daily Field Report.doc Revised 2002



2 OF 2 PAGE hole, decon the drill bit and collect an equipment blank 1515-Trip blue ice, wet fice Works (UPS) to ship samples. Packed samples w 1525-ÔЙ NING to towels along with fragile sticker ice, and paper Drill rig \$ 1-ton support of sand 555 - Returned to truc out - stil tr TW-S Drums Leare next site Ín sand dark 1700 - Flatbed

TOTAL CHARGABLE FIELD HOURS

I:\FIELD FORMS\Daily Field Report.doc Revised 2002



PAGE OF 2

TROUEDT BUN MU	w Perchlorate		
LOCATION Brunsto	w cA		CHARGEABLE MILEAGE
FIELD PERSONNEL	A. Vigne		
TYPE OF WORK PERF Check all that apply)		il/water/vapor/other) □Excavation ction/Destruction □Geophysical	Site Observation/Oversight ∕□Other
EQUIPMENT USED:	□Auger	Baggies	Bailers
Indicate quantity)	Bucket	Digital Camera	Drill (battery/electric)
Indicate quantity)	□Bucket □Dust Mask	Digital Camera EnCore Sampler	☐ □Drill (battery/electric) □Gloves (rubber/leather/surgical)
Indicate quantity)			
Indicate quantity)	Dust Mask	□EnCore Sampler □Ice Chest/Cooler	☐Gloves (rubber/leather/surgical) ☐Interface Probe
Indicate quantity)	□Dust Mask □Hammer	EnCore Sampler	□Gloves (rubber/leather/surgical) □Interface Probe □pH/Conductivity Meter
Indicate quantity)	□Dust Mask □Hammer □Marking Paint □PID	EnCore Sampler Ice Chest/Cooler Paper Towels	□Gloves (rubber/leather/surgical) □Interface Probe □pH/Conductivity Meter □Soil Sampling Rings & Caps
Indicate quantity)	□Dust Mask □Hammer □Marking Paint □PID □Sampling Jar/VOAs	□ EnCore Sampler □ Ice Chest/Cooler □ Paper Towels □ Rope	□Gloves (rubber/leather/surgical) □Interface Probe □pH/Conductivity Meter □Soil Sampling Rings & Caps □Teflon Squares
Indicate quantity)	□Dust Mask □Hammer □Marking Paint □PID	EnCore Sampler Cooler Paper Towels Rope Socket Wrench Set	□Gloves (rubber/leather/surgical) □Interface Probe □pH/Conductivity Meter □Soil Sampling Rings & Caps

SUBCONTRACTORS IN THE FIELD	TIME OF ARRIVAL	NAME OF PERSONNEL
BC2	 0715	Conneron, Ty, Feff Geoff

HEALTH & SAFETY MEETING CONDUCTED (Time) 0720
FIELD NOTES
Otor - Arrive as site.
Ö715-BC2 on site
0720-Conduct darily HAS meeting
0725-Refill water tanks vive Mojave, Ripeline
0730-Scout sampling locations with driller.
0745 - Forklift arrival on site
0815- Pull suggest truck out of sand
0825-Finish filling water tanks.
0840-Mob to TW-10
0850-Begin handaugering
0915-Begin drilling
16945-Encounter aroundwater, sample (314.0), GW @ 21.85 Ft.
005-Augers ant of hole begin mixing growt.
1030-Meb to TW-12
1040-Begin hundangering TW-12
1100-Begin drilling
1110-Encounter gw sample (314.0). GW @ 20.95 ft (NOSE)
1200-Mob to TW-11 Measure distance From TW-11 to abandoned residential well 142 ft W. of



2 OF 2 PAGE

TW-11
17110-Begin hundangering TW-11
1225-Brain drilling
1235- Encounter Tow @ 21.97 ft bas, soundle (314.0)
TW-11 1216-Begin hundaugering TW-11 1225-Begin drilling 1235-Encounter - gw @ 21.97ftbg>, soundle (314.0) 1320-Refill water 1340-Mob to TW-13 1850-Begin ha day again
12+0-Mob to TW-123
1850 - Bearing handquatering.
1910-Begin dvilling
1445-Somple TW-13 (331.0). GW at 22.40 ft bas
1950 - Begin handongering. 19710 - Begin dvilling 1945 - Somple TW-12 (331.0). GW at 22.40 ft bas 1945 - Demob From TW-13.
1520-Arrive at TW-14, begin handangering.
1550- Gill encountered at 21.85 ft bys, Sample water (314.0)
1520-Arrive at TW-14, begin handaugering. 1550-Arrive at TW-14, begin handaugering. 1550-GW encountered at 21.85 ft bys, Sample water (314.0) 1620-Arrive at Baystow Office Works to ship samples, missed driver. 1655-Arrive at Victorville UPS Store, ship samples. 1655-Arrive back at site, BC2 working to fill up water tanks on Vehicles. 1750-Leave site, end of day
1620-Arrive at Dirstow Office Works to ship soumples, missed driver.
1655-Arrive at Victorville UPS Store Ship samples.
1735-Arrive back of site BLZ working to fill up weter lamps on vulletos.
1750-Leone Site, END OF Day

TOTAL CHARGABLE FIELD HOURS

I:\FIELD FORMS\Daily Field Report.doc Revised 2002



PAGE | OF 2

		IT And			
DATE OF FIELD WOR PROJECT Barston		er 15, 2011		·····	
LOCATION BONST			CH		
FIELD PERSONNEL	A. Vigna				
TYPE OF WORK PERF (Check all that apply)	ORMED: XSampling (soil/wat	/vapor/other) □Ex Destruction □Ge		Observation/Oversight er	· · · · · · · · · · · · · · · · · · ·
EQUIPMENT USED: (Indicate quantity)	☐Auger ☐Bucket	⊟Baggies	🛄 Ba		
(indicate quantity)	Dust Mask	□Digital Camera □EnCore Sampler		ll (battery/electric) oves (rubber/leather/surgical)	
	Hammer	XIce Chest/Cooler	r ⊡inte	erface Probe	
	☐Marking Paint ,☐PID	Î́́́APaper Towels ⊡Rope		/Conductivity Meter Il Sampling Rings & Caps	
	Sampling Jar/VOAs	Socket Wrench	Set 🗆 Tel	Ion Squares	
	XTrash Bags XWater Level Meter	Field Truck	Ту	vek Suit	
	Other				
SUBCONTRACTORS IN T	HE FIELD		TIME OF ARRIVAL	NAME OF PERSONNEL	
	102			Counteron, TY, Jeff	Geoff
				· , , ,	
· · · · · · · · · · · · · · · · · · ·	مربق میرون می				
			SAFETY MEETING	CONDUCTED (Time) 0020	
FIELD NOTES	·····				,
0705- Arrive at					
0725-BC2 cn 0745-Comeron	site less Comeron	whe is gettin	ng more cen	ent.	
	iocentions TW-63.	TW-7			
0915-Mob to TI			ann atair a aire antear	· · · · · · · · · · · · · · · · · · ·	
0820-Conduct o	doily tailorte H\$S	meeting			
CE25-Begin hung	Laugerina TW-61.	NSOUN of GP	'S location)	•	
0840-Becjin drill	inc, drilled to 30 ff1	295. 105 tt.	<u></u>		
0900-Somole a	er gw, depth to war	er is 23.60	<u> 17 BGS.</u>	· · · · · · · · · · · · · · · · · · ·	
0905-Grout hol	W		·	·······	
0930-Mob to.T	·J-7.	······			
0945-Begin handa	ngering		······		
1010 - Begin drilli	ng, drill to 30 ft bas	•			
1050-Encounter	gen at 22.45 ft bgs			····	
110- Collegt Sam	nple IW-t.				
199. Moh L. T.	oring. D-B beain handause	T1)-4	inaccesible.	new/alt. spot is 110-	Ha.
I:\FIELD FORMS\Daily Field Report.doc	N2°E.	A Wig, IN D	inaccesible,	URS DAILY FIELD	
Revised 2002		,			



PAGE 2 OF 2 TW-8, drill to 30 ft bas 1200- Beain dangering 1250 - Encounter GW sample (314.0 1330-Demob From TW-8, get stuck 1400 - Mob TW-2 tion again re-sample 1415-Beain drilling (314.0 1455 ていむ -Sample 1515-Lene duos TW-17 - leare for site to drop off mob 1545 TW-17. Comeron, Tim, and I in the walk old we 1605 - Beain booted 300 to 400 TW-17. approx Ç. surface and 000 of TW-IT ofprox. 400 ft. N 1615 - Begin TW-17 barina location 21 ft bas, encounter ow-35-Drill 6 22 GW@ 18.05 Ft bas well TW-17 blan equipment Sample Collect drop off ot drum staging area or 71 0-120 druin drums **O** PN Ę, ÷

TOTAL CHARGABLE FIELD HOURS

I:\FIELD FORMS\Daily Field Report.doc Revised 2002



PAGE) OF

	× 12/16/11		
PROJECT Borst	Revenlevate		in the second
	IOJECT Joinshow CHARGEABLE MILEAGE ICATION Bonshow CA CHARGEABLE MILEAGE IDD PERSONNEL A. Vigne Ste Observation/Oversight ED PERSONNEL A. Vigne Other Other PE OF WORK PERFORMED: Alger Digital Camera Other Other JIPMENT USED: Auger Digital Camera Other Other Dut Mask Encore Sampler Claives (rubber/leather/surgical) Image: Claive Cooler Interface Probe Bucket Digital Camera Other Digital Camera Other Bucket Digital Camera Other Image: Claives (rubber/leather/surgical) Bucket Digital Camera Other Image: Claives (rubber/leather/surgical) Bucket Digital Camera Other Image: Claives (rubber/leather/surgical) Bucket Digital Camera Solid Sampling Isons & Cape Solid Sampling Isons & Cape Bucket Digital Camera Track Bage Solid Sampling Isons & Cape Solid Sampling Isons & Cape Contractors In The Field Rope Solid Sampling Isons & Cape Solid Sampling Isons & Cape Solid Sampling Isons		
LOCATION Borshol, CA CHARGEABLE MILEAGE FIELD PERSONNEL A. Vignes CHARGEABLE MILEAGE TYPE OF WORK PERFORMED: Sampling (soil/wete)/vapor/other) Excevation (Check all that apply) Well Construction/Destruction Geophysical EQUIPMENT USED: Auger Baggies Mailers (Indicate quantity) Bucket Digital Camera Drill (battery/electric) Bucket Digital Camera Drill (battery/electric) Bailers Hammer Mac Chest/Cooler Interface Probe Boiling Rings & Caps Hammer Mac Chest/Cooler Dinterface Probe Boiling Rings & Caps Bampling Jar/VOAs Socket Wrench Set Drifon Squares Boiling Rings & Caps Bampling Jar/VOAs Socket Wrench Set Tofion Squares Boiling Rings & Caps SubBCONTRACTORS IN THE FIELD TIME OF ARRIVAL NAME OF PERSONNEL Subcontractors in the Field D Time of Arrival NAME OF PERSONNEL Field NOTES Matcher Shit. Diftal Site. Diftal Site. Off-Arrival of field Site. Cards - Arrival of field Site. Cards - Arrival of field Site.			
		~	
	ORMED: Sampling (soil/w UWell Constructio	ater/vapor/other) □Excavation n/Destruction □Geophysical	
			XBailers
(Indicate quantity)			
		Field Truck	
		· · · · · · · · · · · · · · · · · · ·	
	□Other	· · · · · · · · · · · · · · · · · · ·	
SUBCONTRACTORS IN TH	HE FIELD		
		· · ·	
	· · · ·		
		🕅 HEALTH & SAFETY	MEETING CONDUCTED (Time) 0750
	G.H. sta	······	
	- · · · · · · · · · · · · · · · · · · ·		
		······	
- 120- 11		negetia	
		THENTING	
			· · · · · · · · · · · · · · · · · · ·
		15 (it has	
MUE-Cil)		ES FT W35.	T1)-19
Dama Cra L L	scates to 10.73 .77	bgs, carrect sampt	2 100 10
1915 Kalman	Tw) 19 has be		
Milli-Ber up at	100-11, begin han	aangering.	
0930-Begin hand 0945-Encounter	Chil Chil	- 	
0950- Water	19.40 It bas, collect	Samala	· · · · · · · · · · · · · · · · · · ·
1015 - Gan LI	10. TO IT DOS, COLLECT	Sample	
1015 arout hole	and mole to TW-1	U. IEn I For Pl	N-SON Participation
1000-Arrive at The	J-10. NUW location (20parox, 430 to 500 ft	W-SW of previous location.
1005 Begin Manda	ngering. H local per	ispaper correspondant	on site \$ Tim Oscorts her around
11145 - Encounter G	W. Local poper corres	pondent off site	

I:\FIELD FORMS\Daily Field Report.doc Revised 2002



PAGE 2 OF 2 1100 - Somple, GW at TW-16. GW @ 16.42 Ft bgs. 20- Grou hole. Tom TW-16 TW-15 \$ set up - TW-5 in Brubater Mann gravel yard which is excavated approx 5ft dis 25 H bas. to 22.81 A bas 00 - Collect en G off Dins water le Collect Equipment blank somple - Mix cleaning BOLLAI noles that rums 45-260 100-5 e sur કભ ictorville ì'n 445-601 arrivo package \$ shin sources next 1520-Arrive Tore tor Yam 5 ru Some schedule. BC2 available Sam (BC2 week rei next poke W hen Tues \$ [Nednesday. han ror of rrive dos

TOTAL CHARGABLE FIELD HOURS

I:\FIELD FORMS\Daily Field Report.doc Revised 2002



PAGE) OF

DATE OF FIELD WORK PROJECT LOCATION	Burstow Perchlorote Bonstow, CA		CHARGEABLE MILEAGE
FIELD PERSONNEL	A. ligna		
TYPE OF WORK PERFO	DRMED: XSampling (soil/vate	/vapor/other) □Excavation estruction □Geophysical	☐Site Observation/Oversight ☐Other
EQUIPMENT USED: (Indicate quantity)	Auger Bucket Dust Mask Hammer Marking Paint PID Sampling Jar/VOAs Trash Bags Water Level Meter Other	A Baggies Digital Camera EnCore Sampler A Lee Chest/Cooler A Paper Towels Rope Socket Wrench Set Field Truck	XBailers
SUBCONTRACTORS IN TH		TIME OF AR	
PUL			Joaquin, Eliud
	j		
· · · · · · · · · · · · · · · · · · ·			i
0420-BC2 on	Site. Lilgate H#S meeting k w (Flind.	estigation	
0840 - Forklift 0855-501-00 0-	TW-20, new loca		W/ assistant (Randolph) 240 ft S-SW (S45°W) of
TW-3. 0910-Begin hand 0925-Begin dril 1015-Encember	angering TW-20	eristics. A bys. Drill rig shu	ts down and world re-start.
1030-Vrillers co 115-Timt Randa	Il office, rig won't	N-strat.	
1120-Jample deco	on water drum (Souph	e ID. Docon).	
1400-Still broke c 1700-Drill da, re	town.	transmitter of remot	e control unit.
705-Resume drill		pencomtered refuso	
1740 Pack up & de	mob from sample loca	tion TW-ZO. Try ago	
I:\FIELD FORMS\Daily Field Report.doc Revised 2002	•		URS DAILY FIELD REPORT



PAGE OF

· · · · · · · · · · · · · · · · · · ·	
	i i i i i i i i i i i i i i i i i i i

TOTAL CHARGABLE FIELD HOURS



PAGE OF

1

DATE OF FIELD WORK 12/24/11	
PROJECT BRITSTON Perchlorate	
LOCATION BUTSTOW CA	CHARGEABLE MILEAGE
FIELD PERSONNEL A. Vigna	
TYPE OF WORK PERFORMED: Sampling (soil/water/wapor/other) (Check all that apply) Well Construction/Destruction	□Excavation □Site Observation/Oversight □Geophysical □Other
EQUIPMENT USED: Auger Auger	Bailers
(Indicate quantity)	
□Dust Mask □EnCore Sa □Hammer 又Ice Chest/C	
☐ Marking Paint	
	□ Soil Sampling Rings & Caps
□Sampling Jar/VOAs □Socket Wre □Trash Bags □XField Truck	
Water Level Meter	
□Other	·
SUBCONTRACTORS IN THE FIELD	0645 Elind. Tagamin.
	0645 Elind, Jonquin.
20	· · · · · · · · · · · · · · · · · · ·
	LTH & SAFETY MEETING CONDUCTED (Time) 0700
FIELD NOTES	
CG45 - Arrive on site. BC2 already here	
0715 - Mon pack to TW-20 for final at	mpt, step out next to irevious attempt
	compily step out next to previous estempt
0230-Encounter GW & 29.03 Ft bys. DADO-Collect GW sample TW-20.	
0615-Deven equipment & de mob.	
0845-Mob to "Tw-9.	
0900-Arrive at TW-9. Begin handangering.	
0915 Begin drilling.	
0930-Encounter GW at 24.55 ft bos.	
Calto-sample TW-9 (314,0).	
1000- Pecon equipment & demob.	the states in the states where the
1010-Mob to new location, TW-21, ~12 way b/t	TW-1777W-13. Location -1/2 way blt
Nojare \$ PG\$E pipeines. 1030-Begin, handangering TW-21	
1046 Begin drilling Tw-21	
1100 - Encounter GW at 18.10 ft bgs. Sample	TW-21 (314.0)
115-Demob from TW-21	



DAILY FIELD REPORT PAGE 2 OF 2. 1120 SASE of I-15. Approx 75 Moh 10.27 property At 00 corner 1145-Bea hundaugering in 1215 - Encounter GW @ 16.52 Ft bas collect Sanple (314.0) Y. long 1230equipment blanks temporary 1 in ch Ret 04 O in Fautory N-07 0!0 per 101 C Ŵ 27 Staging Se wo 1313- Pump Soi LDI area 7 of drum 1330-Sign Gar paperwo 60 . •

TOTAL CHARGABLE FIELD HOURS

roje	oct Loo	cation:	W LR Barste 29403	w,c		Log of Bor Sheet	Ing TW-3
(a)elta bellh	121	12/11				Define A. Vigna Checked By	
nii Foç Job	CM	EAU	tem Au 5	ger .		Drilling BC2. Totel Derith Contractor BC2. d'Borenole Sempler Call. Mod. Split Spoon Burelon - Barelon -	<u> </u>
oreinol iemele	e Frinches)	55		lerof () Ichee) ()	- in	Drill Bit StarType HSA TopoTPUC Type of Well Centry 2 in PVC w/ sock Stream Well Centry 2 in PVC w/ sock Partneton (- 2.020 inch
peof and Pa crime		nd o	worred	. 0	ł.	blow counts bentonite via townhole	ft bas
			SAMPLES	ý dovi V dovi			
15	Depth. feet	Type Number	Blows/Foot	Inches Recovered	Graphic Log		
	0			-	SM	Brown (10YR 5/3), silty SAND,	
						Brown (10YR 5/3), silty, SAND, dry counse Brown (10YR 5/3), poorly graded course SAND, dry	
	5- -						
	•						
	- 10	11	$ \rightarrow $			becomes brown (104R 4/3), domp. becomes light ylw. bon. (104R 4/4) toy pale brown (104R 7/4), dry.	
		175				to pale brown (104 R = 7/4), dry.	
•	15	+ 12		-	SM	den. (TOYR 4/3), silly crs. SAND,	
		137.50	+>_	-		Rate brog (10YR 6/3), poorly graded crs. SAND w/gravel,	
	•	17				dry. becomes brn. (10YR 5/3)	
	20	+ + + +	199-1-2		ML	Tw. Brn. (10/R =1/4), sandy SILT,	
			79			(IW. Brn. (107R 5/4) sandy SILT, (100Kst; oxidi zation zones present. Brn. (104R 5/3), poorly graded crs. SAND; maist.	
	25	Щ -	19		5m-	VILS, bon - (10/R 5/4) silfy fine - V	
			19- -251- 59- 79		5P	Brn. (10YR 5/3), posity gruded borne SAND, wet.	

roject Location: 1 roject Number: 2		CA		Log of Boring <u>TW-4</u> Sheet <u>I</u> of <u>I</u>						
Head 12/13/11	······································		By A. Vigna By B. Vigna Contractor BC 2	Chec By Total cfBc	sed Depila rehole 25					
miRig (ME 85 sundwater 22.1	the second s		Sertifier Col. Mod. Splits Driffett Streetlype 8 inch HSA Theory 2 which HSA	poon Bew Top: Bew	ace alion					
rehole ameter (inches) Sect nol Pack mments familia	Well(Inches)	- to 7	Type of Well Casing 2 inch PVC (Te Type and Depth Bentonite of Ft bas.		70 ft bg:	>				
	AMPLES	Recovered Graphic Log	MATERIAL DESCRIPTION	Well Well WC	CVA CVA Background (pom) Sample Time	REMARKS				
20 		58 58 58 58 58 58 58 58 58 58 58 58 58 5	Sellowish brn. (10YR 5/4) gradded med. SAND, dry Pt. ytod. brn. (10YR 4/3) fine SAND, moist. Parte brn. (10YR 6/3), poor Name SAND. Brn. (10YR 5/3), silty fine wed. SAND, moist. W. gale, brn. (10YR 7/3), poor graded crs. SAND, dry; gr present. Brn. (10YR 4/3), silty poorly o crs. SAND w/ silt, moist; present. becomes It. ylw. brn. (10YR 6 Brn. (10YR 5/3), silty crs. 5 wet	, peorly , silty ly graded to to to to ty avel graded graded graded graded graded						

Report ENV_23AW_TEMP; File: URS_TE-1.GPJ; 7/24/2002 2

⁾ roje	ctLo	cat	ion:	to ~~ B6-rst 2940?	ژورک				Log of Boring <u>TW-10</u> Sheet <u>1</u> of <u>1</u>						
ale(s) illed	12	/1	4/1					By A. Vigna Draing Contractor BC2	L	Checker By	1	· · · · · · · · · · · · · · · · · · ·			
11 Rig pe	<u>HS/</u> Cr 2	1E	81	5	·····			Contractor DUA Sempler Coll. Mect. Split Drill Bit	Spepin	of Borel Surface Blevelo TopofF	1	.00			
	(Inches			H Di	3,5 Instard I (Incher	s) 2	- in ₍	h Welcesing 2 inch PVC	······································	Bealo	on <i>O</i> .()	20			
ncirac		(wn)		ang		C	ta	7 ft bass	jiest	·····					
feet	Depth. feet	Type	Number	SAMPLE Blows/Foot	T	Inches Recovered	Graphic Log	MATERIAL DESCRIPTI	38	Log VVA Headspace	OVA Background (ppm)	Sample Tine	remarks		
	5						58- 58	Brn: (109R \$/3), poorly grad SAND wil silf maist; mi Brn. (109R \$/3), poorly grad SAND, dry.	led fine crucerss ad fine			•••			
	10		·	12 -		_		Becomes glubon. (1018 5/4), i graded course SAND.							
		+		12337年 1				Brn. (10YR 5/3), sandy S dry; microcecus							
	1 5			27 - 50/4	-			Brn. Ylw. (12YR 6/6), poort Cros SAND wil growel, m lenses of brn. (101R 4/3 SILT, maist.	· ·]						
	20-			1230			21.95 Y	becomes brn. (107R 5/3), we	₁+ -						
	25							• • •							
	30 -														

Report ENV_23AW_TEMP; File: URS_TE-1.GPL; 7/242002 2

Project Location: Project Number:	294036	043		· · · · ·			et_[-	W-13 1
	/11			Logged A. Vigna		Checked By			
Drilling HSA				Contector BC2			* 2'	5F	t bas
Type VILE C				Semiler Co.I. Mod. Selit Spoon		Surface Elevation	-		
Level 66.90	Diemeier			Stertype Dinch HOA		TopolP Bevalor Screen			
Borenole Diameter (Inches) <u>(</u> Type of Sand Pack	Weil (Ind	hee)		Type and Death Bentenite arout	61	Perforatio	<u>n () .</u>	· · · · · · · · · · · · · · · · · · ·	0.
Comments Hand	anger	0 to	7.P	t bas	<u>U te</u>	15+	1 6	<u>95</u>	
	SAMPLES								······································
Erevation, feet feet Type Number	siows/Foot	Inches Recovered Graphic	8	MATERIAL DESCRIPTION	Well Completion Loo	VA eadspace om)	VA ackground om)	Sample Time	REMARKS
			Pale Pale	brn (104R 5/4), peoriy grades Ars. SAND, moist mes, pole birn. (104R 6/3), peorly meded fine SAND, dry. brn. (104R 6/3), poorly reded fine SAND wishit, moist neoceans. (104R 4/3), silty fine SAND, woist brn. (107R 6/3), poorly woist brn. (107R 6/3), poorly woist brn. (107R 6/3), poorly woist brn. (107R 6/3), poorly woist brn. (107R 6/3), poorly woist the SAND wil SILT moist, gravel present. poorly graded crs. SAND. yellowish brn. (107R 5/4) es of sandy CLAY and sandy. 1LT, moist.					Contains carbonete

-2

Project: Bowshi Project Location: 3 Project Number: 7	curstow		B	L	og o	f Borin Sheet_		
Dates 12/15/1 Dated 12/15/1 Metrod HSA Data Ris CME 85	1		By A. Vigna Duling Contractor BC2 Sempler Type Cal. Med. Selit	Spoon	1	Checked By Totel Depth d'Bonehole 3 Suffece Bavellon) ft	bgs
Soundwater 22.45 sorehole Someter (Inches) { ypeor Sand Pack - Comments 11	Diamatar of Well (Inches)	2	The end bent and the arms of t	•		lopo/PVC Bevellon — Somen Perforation () (20	
HWOU C	MOJES) to	7 ft bas		ş			
feet Type Number	Blows/Foot Inches Recovered	Graphic Log			Well Completion Log	Headspace (1000) OVA Background (1000)	Sample Time	Remarks
5-		as Ip	Brn. (104R 5/3), Boorly grad SAND W/ Silt, moist. Pale brn. (IOYR 6/3), poor fine SAND, moist; min	te fine ly gradec ia ceans				Bistike Magnetite present.
10-12 12 12 12 12 12 12 12 12 12 12 12 12 12 12 12 12 1			becomes brn. (104R 5/3), du becomes poorly graded cr w/gravel; oxidization zo cri.	Y. s. JAND ines.				
15 15 15 15 15 15 15 17 17 12 12 12			YIN. brn. (IOVR 5/4), silty SAND w/ granel, dry; H of sandy SILT and poo graded crs. SAND.	enses ely				
The second		jc Ž	YIW. brn. (1018 514), claye. ASAND, moist. crs	γ Υ	ъ. -			
25 14		SP .	YIW. brn. (10YR 5/4), sift po graded SAND, moist becomes crs, wet.	orty				
30					f.			

Report ENV_23AW_TEMP; File: URS_TE-1.6PJ; 7/24/2002 2

UK

$\frac{12}{10} \frac{12}{10} \frac{11}{10} \frac{11}{10} \frac{1}{10} \frac{1}{1$	Project: Barstow Perch Project Location: Bourstow, G Project Number: 29403642	Α	Log of Boring TU-19 Sheet of					
$\frac{10}{10} = \frac{10}{10} = \frac{5}{10} = \frac{5}{10$	Atilia 12/10/11 Anthros HSA Anthros HSA Anthros ME 85 Acumotivater 19.40 anthrose (Inches) & Diameter of Viel (Inches)	2 Drilling Contreador BC2 Sertplar Contendor Sertplan Startplar Startplar Startplar Startplar Startplar Contendor Sertplar Startplar Startplar Startplar Contendor Sertplar Startplar Startplar Contendor Sertplar Startplar Contendor Sertplar Startplar Startplar Startplar Startplar Startplar Contendor Sertplar Sta	By Totel Depth 20,0 d'Borehole 20,0 lif Specin Bevelon Top of PVC					
$\frac{10}{10} \frac{1}{10} $		rs 7 ft bq5	grout.					
10 10 10 10 10 10 10 10 10 10			LION Remaining the sector of t					
	$10 - 1 = \frac{19}{24} = \frac{29}{29/2} = \frac{15}{20} = \frac{50/4}{20} = \frac{1}{20} = 1$	SAND, dry. - - - - - - - - - - - - -	10°YR 6/4)- ANDW gravel;					

Report ENV_23AW_TEMP; File: URS_TE-1.GPJ; 7/24/2002 2

Project: Bourstow Perchlorete Project Location: Burstow, CA Project Number: 29403643		Log of Boring Sheet	
Diales 12/20/11 #12/21/11 Diales Hond anger # Direct Pinsh	Diffing Contextor BC2	Checked By Totel Depth of Bonshole 26	
Charles Cheepister 7922 Groundwater 24.05 Borehole Demoter (Inches) 2.5 Well (Inches) 2.5		Toole Stelevel Bavalon - TopolPvC Bavalon - Screen	
Typed SindPack - Comments Hermol auger 0 fo 7	There and Depth Hy araled Dim	tonite chips.	
Elevation, feet Type Number Number Number Secovered Graphic Log	MATERIAL DESCRIPTION	Well Well Completion Log NAM Background Background Background	PER REMARKS
5	rn. (104R.5/3), silty med SAND, dry Iw. brn. (107R.5/4), poo grouted med. SAND, d @ 3.5ft becomes pade i (104R. 6/3), poonly groute fine SAND, moist. n. (101R. 4/3), silty fine SAI moist. t. ylw. brn. (104R. 6/4), p. grouted Cr5. SAND, dry rn. (101R.5/3), silty fine SAI n. ylw. (107R. 6/6), poorly cr5. SAND widronel; di pole brn. (104R. 8/3), p grouted fine SAND wi dry. 4 becomes pole brn. (101R. poorly grouted cr5. SAND incr. grout cr5. SAND worly grouted cr5. SAND worly grouted fine SAND wi grouted fine SAND wi dry. 4 becomes pole brn. (101R. worly grouted cr5. SAND incr. grout cr5. SAND Sandy SILT, moist. n. (101R.5/4), sitty sandy SILT, moist.	-iy iry. in JD, socily iND, groved Y Jocriy grovel, ist	Slow to advance dirill due to rocks Refused encudered 12/20/11. stepcist 12/21/11
30	URS		

Report ENV_23AW_TEMP; File: URS_TE-1.GPJ; 7242002 2

Proj Proje	aro	catio	n:P	bors	tow). C	A			.og (•	W-22
Proje	ct Nu	mbe	r: 2	.940	રે(43	-				She	et_1_	of_i	
Delle(s) Drilled			_					Logged A. Vigina	·		Checked By	1		
Dritting Method	Pir	ect	P	nsh				Dilling Contractor BC 2	1		Totel De of Boreh	3 24	ft	bas
Type Generation	Ge	pro	be	74	22	<u>D</u>	1	Sentier Pucil tube in	acetat	c slee	Surface			
Groundw Level Borehole	<u> </u>	<u>.5</u>	2	De	meter	of e	,	Size/Type		-	Topol P Bevalor Screen			
Borehole Diamete Typect Sand Pa	r(Inches)		>	W	meter al (inch	es)	·	Typed Well Casing I in PVC (from Type and Depth Hay directed	· · · · · · · · · · · · · · · · · · ·	<u> </u>	Periorati	<u>m Ø.(</u>		
Commer	. 11	md		ano	e.c		0	· Typeand Deph Hydricted	benton	<u>;te</u>	000	mble	25 1	No.8)
		[[AMPLE			<u> </u>			Г с	T			
Elevation, feet	Depth.	Type	Number	Blows/Foot		Inches Recovered	Graphic Log	MATERIAL DESCRIPT	ON	Well Completion Log	OVA Headspace Homi)	OVA Background (ppm)	Sample Time	REMARKS
			_	·	1		sp- sm	Parter bron, (101R 6/3), po graphed fine SAND	sisht,					
	•	-	-	-		مورون برورون	SM SP	> May, micaceous. Brn. (104R 5/2), silty fi maist.						
	5				-		~	VILL. brn. to II. yiw. br. pourly graded fine	. CIOTR ST	j/4)				
	-		_]	-20-	_	-	5m	i moist	The The					Push w/ Point from
	-						58-	V. dk. gry. brn. (10YR 3 L. fine SAND, moist.	25501	. •				To ft bgs to
							-	Brn to parte brn. (1048 possily graded Med. W/silt; Micaceous.	. 5.5(3) . SAND					20 Pt bgs
	10							w/silt, Micaceans.						
	•								:					
	۰ -													
	15-						~		-					
	-						Ϋ́							
	•													
	20-	<u>- -</u>					ST	Re (INVERIA) -	·					
	4					42		Brn. (104 R 5/3) graded crs. SAND; len	ses of					
	4							silt wet.	•					
	25		1											
	-													
	•													
	^*							· · · · ·						
	30													I

APPENDIX D – LABORATORY REPORTS



Data Validation Memorandum 3500 Porsche Way, Suite 300 Ontario, CA 91764 Telephone – (909) 980-4000 Fax – (909) 980-1399

то:	Roberto Pinon	FILE: 2940364.40000
FROM:	Lily Bayati, Ontario QA/QC Group	SITE: Barstow Poplar Street
DATE:	January 30, 2012	
SUBJECT:	Summary of Limited Data Validation for Cals 11-12-1131, 11-12-1227, 11-12-1370, and 11-1	I ·

Introduction

This report summarizes the findings of the limited data validation (completeness check) of 24 water samples, one soil sample, and six equipment blanks. These samples were collected December 12-21, 2011 as part of the groundwater investigation activities conducted at 30433 Poplar Street, in Barstow, California. Calscience Environmental Laboratories, Inc. in Garden Grove, California analyzed the samples. The samples are listed in Table 1 included at the end of this document. The data were reviewed in accordance with URS Standard Operating Procedures and the principles presented in *USEPA National Functional Guidelines for Laboratory Data Review, Organics* (EPA 2008), and *USEPA National Functional Guidelines for Laboratory Data Review, Inorganics* (EPA 2010).

Executive Summary

All samples were analyzed as requested and all holding times were met. No data were qualified. Overall, based on this limited validation covering the QC parameters listed below, the data are useable for their intended purpose.

1.0 Data Review Narratives

Twenty- four water samples and six equipment blanks were collectively analyzed for perchlorate by EPA methods 314.0 and 331.0. In addition, one water sample and one soil sample were analyzed for TPH-carbon range (EPA 8015B modified), volatile organic compounds (VOCs; EPA method 8260B) and total metals (EPA 6010B/7471A/7470). The laboratory data were reviewed to evaluate compliance with these methods and the quality of the data reported. This data review process did not include result recalculation or transcription error checking from the raw data. The following summarizes the results of this review.

The areas of review are listed below. A check mark (\checkmark) indicates an area of review in which all data were acceptable. A crossed circle (\otimes) signifies areas where issues were raised during the course of the validation review and should be considered to determine any impact on data quality and usability.

- ✓ Overall Assessment
- ✓ Data Completeness
- ✓ Holding Times and Preservation
- ✓ Method Blanks
- ✓ System Monitoring Compounds (Surrogates)
- ✓ Laboratory Control Samples (LCS/ LCSD)
- ✓ Matrix Spike/Matrix Spike Duplicate Samples (MS/MSD)

✓ Compound Identification and Quantitation

1.1 Overall Assessment

The data reported in this package, are considered to be usable for meeting project objectives. All results are considered to be valid; the analytical completeness defined as the ratio of the number of valid analytical results (valid analytical results include values qualified as estimated) to the total number of analytical results requested on samples submitted for analysis, for the project is 100%. Additionally, because all samples in this data set were collected and analyzed under similar prescribed conditions, the data within this set are considered to be comparable.

1.2 Data Completeness

All analyses were performed as requested on the chain-of-custody (COC) forms with one exception. Sample TW-2 (sampled on 12/13/11) was not analyzed due to broken sample container. This sample was re-collected on 12/15/11 and analyzed as requested.

1.3 Holding Times and Preservation

All analyses were performed within the method-specified holding times. In addition, all samples were collected and preserved appropriately.

1.4 Method Blanks

Method blanks were analyzed at the proper frequency for the number and types of samples analyzed. Target analytes were not detected in the associated method blanks.

1.5 <u>System Monitoring Compounds</u> (Surrogates)

Appropriate numbers of surrogate compounds were spiked into each sample for the EPA 8015B and 8260B analyses. All surrogate compound recoveries were within the laboratory's statistically determined acceptance ranges.

1.6 <u>Laboratory Control Samples</u> (LCS/ LCSD)

LCSs were prepared in duplicate (LCSD) and analyzed at the proper frequency for each analysis. The LCS and LCSD recoveries of all spiked analytes and the relative percent differences (RPDs) between the LCS/LCSD results were within laboratory's statistically determined acceptance ranges.

1.7 Matrix Spike/Matrix Spike Duplicate (MS/MSD)

Sample **TW-3**, **TW-8**, **TW-11**, **TW-18**, **TW-20** (EPA 314.0), **TW-5**, **TW-13** (EPA 331.0) were utilized for MS/MSD analyses. All average MS/MSD recoveries reported and RPD between the results were within the laboratory's statistically determined acceptance ranges. For all other analyses, MS/MSDs for project samples were not provided. Consequently matrix effects cannot be determined.

1.8 Compound Identification and Quantitation

All compounds reported and the detection limits obtained comply with project specifications. All dilutions were appropriate.

		Calscience	Environmenta	<u>l Laborat</u> or	ries, Inc.
Client Sample	Matrix	SDG	Laboratory Number	Date Sampled	Analyses Performed
TW-3	Water	11-12-0927	11-12-0927-1	12/12/11	EPA 314.0
TW-3 SOIL	Soil	11-12-0927	11-12-0927-2	12/12/11	EPA 8260B, 6010B, 7471A, 8015B
TW-2	Water	11-12-0927	11-12-0927-3	12/12/11	NA
EB-121211 (Equipment Blank)	Water	11-12-0927	11-12-0927-4	12/12/11	EPA 314.0
TW-1	Water	11-12-1002	11-12-1002-1	12/13/11	EPA 314.0
TW-4	Water	11-12-1002	11-12-1002-2	12/13/11	EPA 314.0
TW-5	Water	11-12-1002	11-12-1002-3	12/13/11	EPA 331.0
TW-5	Water	11-12-1002	11-12-1002-4	12/13/11	EPA 314.0
EB-121311 (Equipment Blank)	Water	11-12-1002	11-12-1002-5	12/13/11	EPA 314.0
TW-10	Water	11-12-1131	11-12-1131-1	12/14/11	EPA 314.0
TW-12	Water	11-12-1131	11-12-1131-2	12/14/11	EPA 314.0
TW-11	Water	11-12-1131	11-12-1131-3	12/14/11	EPA 314.0
TW-13	Water	11-12-1131	11-12-1131-4	12/14/11	EPA 331.0
TW-14	Water	11-12-1131	11-12-1131-5	12/14/11	EPA 314.0
EB-121411 (Equipment Blank)	Water	11-12-1131	11-12-1131-6	12/14/11	EPA 314.0
TW-6	Water	11-12-1227	11-12-1227-1	12/15/11	EPA 314.0
TW-7	Water	11-12-1227	11-12-1227-2	12/15/11	EPA 314.0
TW-8	Water	11-12-1227	11-12-1227-3	12/15/11	EPA 314.0
TW-2	Water	11-12-1227	11-12-1227-4	12/15/11	EPA 314.0
TW-17	Water	11-12-1370	11-12-1370-1	12/15/11	EPA 314.0, 331.0
EB-121511 (Equipment Blank)	Water	11-12-1370	11-12-1370-2	12/15/11	EPA 314.0
TW-18	Water	11-12-1370	11-12-1370-3	12/16/11	EPA 314.0
TW-19	Water	11-12-1370	11-12-1370-4	12/16/11	EPA 314.0
TW-16	Water	11-12-1370	11-12-1370-5	12/16/11	EPA 314.0
TW-15	Water	11-12-1370	11-12-1370-6	12/16/11	EPA 314.0
EB-121611 (Equipment Blank)	Water	11-12-1370	11-12-1370-7	12/16/11	EPA 314.0
Decon	Water	11-12-1644	11-12-1644-1	12/20/11	EPA 8260B, 6010B, 7470A, 8015B, 314.0
TW-20	Water	11-12-1644	11-12-1644-2	12/21/11	EPA 314.0
TW-9	Water	11-12-1644	11-12-1644-3	12/21/11	EPA 314.0
TW-21	Water	11-12-1644	11-12-1644-4	12/21/11	EPA 314.0
TW-22	Water	11-12-1644	11-12-1644-5	12/21/11	EPA 314.0
EB-122111	Water	11-12-1644	11-12-1644-6	12/21/11	EPA 314.0
EPA 314.0: [] EPA 331.0: [] EPA 8260B: [] EPA 8015B: []	Extractable F	nic Compounds (uel Hydrocarbons			nics (DRO), Oil Range Organics (ORO)
EPA 7470:	Total Metals Mercury Mercury	8			

Table I Calscience Environmental Laboratories, Inc.

ATTACHMENT A

DATA VALIDATION QUALIFIER DEFINITIONS AND INTERPRETATION KEY Assigned by URS's Data Review Team

DATA QUALIFIER DEFINITIONS FOR ORGANIC ANALYES

- U The analyte was analyzed for, but was not detected above the reported sample quantitation limit.
- J The analyte was positively identified; the associated numerical value is the approximate concentration of the analyte in the sample.
- N The analysis indicates the presence of an analyte for which there is presumptive evidence to make a "tentative identification."
- NJ The analysis indicates the presence of an analyte that has been "tentatively identified" and the associated numerical value represents its approximate concentration.
- UJ The analyte was not detected above the reported sample quantitation limit. However, the reported quantitation limit is approximate and may or may not represent the actual limit of quantitation necessary to accurately and precisely measure the analyte in the sample.
- R The sample results are rejected due to serious deficiencies in the ability to analyze the sample and meet quality control criteria. The presence or absence of the analyte cannot be verified.

DATA QUALIFIER DEFINITIONS FOR INORGANIC ANALYSES

- U The analyte was analyzed for, but was not detected above the level of the reported sample quantitation limit.
- J The result is an estimated quantity. The associated numerical value is the approximate concentration of the analyte in the sample.
- J+ The result is an estimated quantity, but the result may be biased high.
- J- The result is an estimated quantity, but the result may be biased low.
- UJ The analyte was analyzed for, but was not detected. The reported sample quantitation limit is approximate and may be inaccurate or imprecise.
- R The data are unusable. The sample results are rejected due to serious deficiencies in meeting quality control (QC) criteria. The analyte may or may not be present in the sample.

URS DATA QUALIFIER DEFINITIONS - REASON CODE DEFINITIONS

- a Analytical sequence deficiency or omission.
- b Gross compound breakdown (4,4'-DDT/Endrin).
- c Calibration failure; poor or unstable response.
- d Laboratory duplicate imprecision.
- e Laboratory duplicate control sample imprecision.
- f Field duplicate imprecision.
- h holding time violation.
- i Internal standard failure.
- k Serial dilution imprecision.
- 1 Laboratory control sample recovery failure.
- m Matrix spike/matrix spike duplicate recovery failure.
- n Interference check sample recovery failure.
- o Calibration blank contamination (metals/inorganics only).
- p Preparation blank contamination (metals/inorganics only).
- q Quantitation outside linear range.
- r Linearity failure in initial calibration.
- s Surrogate spike recovery failure
- (GC organics and GC/MS organics only).
- t Instrument tuning failure.
- u No valid confirmation column (GC Organics only).
- v Value is estimated below the MDA (Rads only).
- w Retention time (RT) outside of RT window.
- x Equipment blank contamination.
- y Trip blank contamination.
- z Method blank contamination.

INTERPRETATION KEY

The following example shows how an analytical result which includes qualifiers assigned by both the URS data review team and the analytical laboratory could be displayed in the data tables:

<5.20 Uz | JB

The qualifier assigned by the URS data review team precedes the "|"; the qualifier assigned by the laboratory follows it. In this example, the result is qualified as a non-detection data to the bias introduced by contamination of the associated method blank. Presence of the analyte in the method blank is indicated by the laboratory qualifier (B). The qualifier assigned by the URS data review team (Uz) indicates that the analyte concentration is considered to be below the adjusted detection limit (quantitation limit) based on the level of contamination in the method blank.

I:\PROJECT FILES\DTSC\29403643_SWRCB-Barstow CA Poplar St (11-128-556)\400_Technical\450_DRAFT REPORTS\Groundwater Monitoring Report\Barstow Perchlorate - Jan 2012.docx



WORK ORDER NUMBER: 11-12-0927

The difference is service



AIR SOIL WATER MARINE CHEMISTRY

Analytical Report For Client: URS Corporation Client Project Name: Barstow Perchlorate / 29403643 Attention: Roberto Pinon 915 Wilshire Blvd., Suite 700 Los Angeles, CA 90017-3437

Vikos Patel

Approved for release on 12/14/2011 by: Vikas Patel Project Manager



ResultLink >

Email your PM)

Calscience Environmental Laboratories certifies that the test results provided in this report meet all NELAC requirements for parameters for which accreditation is required or available. Any exceptions to NELAC requirements are noted in the case narrative. The original report of subcontracted analyses, if any, is provided herein, and follows the standard Calscience data package. The results in this analytical report are limited to the samples tested and any reproduction thereof must be made in its entirety. Note that the Chain-of-Custody Record and Sample Receipt Form are integral parts of this report.




40 Lincoln Way, Garden Grove, CA 92841-1432 🔹 TEL: (714) 895-5494 🔸 FAX: (714) 894-7501 🔹 www.calscience.com

Contents



Client Project Name: Barstow Perchlorate / 29403643 Work Order Number: 11-12-0927

1	Detections Summary	3
2	Client Sample Data	4
	2.1 EPA 314.0 Perchlorate (Aqueous)	4
	2.2 EPA 8015B (M) C6-C44 (Solid)	5
	2.3 EPA 8260B Volatile Organics Prep 5035 (Solid)	6
	2.4 EPA 6010B/7471A CAC Title 22 Metals / EPA 7471A Mercury (Solid) .	8
3	Quality Control Sample Data	9
	3.1 MS/MSD and/or Duplicate	9
	3.2 LCS/LCSD	12
4	Glossary of Terms and Qualifiers	17
5	Chain of Custody/Sample Receipt Form	18





Client: URS Corporation 915 Wilshire Blvd., Suite 700 Los Angeles, CA 90017-3437 Attn: Roberto Pinon 11-12-0927 Barstow Perchlorate / 29403643 12/13/11 11:30

Work Order:

Project name:


Received:

	DETE	CTIONS SU	MMARY			
Client Sample ID Analyte	Result	Qualifiers	Reporting Limit	Units	Method	Extraction
TW-3						
Perchlorate	1000		40	ug/L	EPA 314.0	N/A
TW-3 Soil						
Arsenic	0.758		0.750	mg/kg	EPA 6010B	EPA 3050B
Barium	17.6		0.500	mg/kg	EPA 6010B	EPA 3050B
Chromium	2.03		0.250	mg/kg	EPA 6010B	EPA 3050B
Cobalt	1.40		0.250	mg/kg	EPA 6010B	EPA 3050B
Copper	1.57		0.500	mg/kg	EPA 6010B	EPA 3050B
Lead	0.732		0.500	mg/kg	EPA 6010B	EPA 3050B
Nickel	1.25		0.250	mg/kg	EPA 6010B	EPA 3050B
Vanadium	7.20		0.250	mg/kg	EPA 6010B	EPA 3050B
Zinc	7.96		1.00	mg/kg	EPA 6010B	EPA 3050B

Subcontracted analyses, if any, are not included in this summary.

*MDL is shown.

7440 Lincoln Way, Garden Grove, CA 92841-1427 · TEL:(714) 895-5494 · FAX: (714) 894-7501





nelac

Method Blank	099-05-203-1,379	N/A	Aqueous	IC 8	N/A	12/13/11 11:55	111213L01		
Perchlorate ND	2.0	1		ug/L					
Parameter Resu		DF	Qual	<u>Units</u>					
EB-121211	11-12-0927-4-A	12/12/11 15:00	Aqueous	IC 8	N/A	12/13/11 16:02	111213L01		
Perchlorate 1000	40	20		ug/L					
Parameter Resu	lt <u>RL</u>	<u>DF</u>	<u>Qual</u>	<u>Units</u>					
TW-3	11-12-0927-1-A	12/12/11 12:00	Aqueous	IC 8	N/A	12/13/11 15:16	111213L01		
Client Sample Number	Lab Sample Number	Date/Time Collected	Matrix	Instrument	Date Prepared	Date/Time Analyzed	QC Batch ID		
Project: Barstow Perchlorate / 294	03643					Pa	age 1 of 1		
		Method:				E	PA 314.0		
Los Angeles, CA 90017-3437		Preparat	tion:			N/#			
915 Wilshire Blvd., Suite 700		Work Order No: 11-12-092							
URS Corporation		Date Re	ceived:				12/13/11		

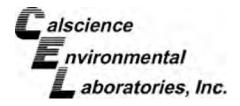


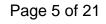
7440 Linco

7440 Lincoln Way, Garden Grove, CA 92841-1427 · TEL:(714) 895-5494 · FAX: (714) 894-7501

<u>Units</u>

ug/L



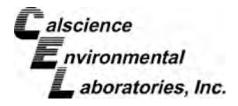


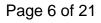


URS Corporation 915 Wilshire Blvd., Suite Los Angeles, CA 90017 Project: Barstow Perch	-3437	103643			Date Rec Work Ord Preparatio Method: Units:	ler No:			EP	11- EP A 80	12/13/11 12-0927 A 3550B 015B (M) mg/kg ge 1 of 1
Client Sample Number		1000-10	La	b Sample Number	Date/Time Collected	Matrix	Instrument	Date Prepared	Date/ Analy	Time /zed	QC Batch ID
TW-3 Soil			11-12-0	0927-2-A	12/12/11 11:55	Solid	GC 46	12/13/11	12/14 00:4		111213B11A
Comment(s): -The Total concent Parameter C6 C7 C8 C9-C10 C11-C12 C13-C14 C15-C16 C17-C18 C19-C20 Surrogates: Decachlorobiphenyl Method Blank	ration includes i <u>Result</u> ND ND ND ND ND ND ND <u>REC (%)</u> 116	<u>RL</u> 5.0 5.0 5.0 5.0 5.0 5.0 5.0 5.0 5.0 5.0	DF 1 1 1 1 1 1 1 1 2 0 0 0 0 0 0 0 0 0 0 0	Qual	entrations (estima <u>Parameter</u> C21-C22 C23-C24 C25-C28 C29-C32 C33-C36 C37-C40 C41-C44 C6-C44 Total	ated), if an	y, below the R	L reported a <u>Result</u> ND ND ND ND ND ND 12/13/11	RL 5.0 5.0 5.0 5.0 5.0 5.0 5.0 5.0 5.0		Qual 111213B11A
Parameter C6 C7 C8 C9-C10 C11-C12 C13-C14 C15-C16 C17-C18 C19-C20 Surrogates: Decachlorobiphenyl	Result ND ND ND ND ND ND ND ND ND REC (%) 102	<u>RL</u> 5.0 5.0 5.0 5.0 5.0 5.0 5.0 5.0 5.0 5.0	DF 1 1 1 1 1 1 1 1 1 1 0 0ua	Qual	Parameter C21-C22 C23-C24 C25-C28 C29-C32 C33-C36 C37-C40 C41-C44 C6-C44 Total			Result ND ND ND ND ND ND ND ND ND	<u>RL</u> 5.0 5.0 5.0 5.0 5.0 5.0 5.0 5.0 5.0		Qual

hu

7440 Lincoln Way, Garden Grove, CA 92841-1427 · TEL:(714) 895-5494 · FAX: (714) 894-7501






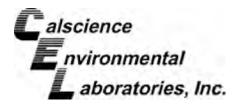


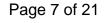
Date Received:	12/13/11
Work Order No:	11-12-0927
Preparation:	EPA 5035
Method:	EPA 8260B
Units:	ug/kg
	Page 1 of 2

Project: Barstow Perchlorate / 29403643

Client Sample Number				b Sample lumber	Date/Time Collected	Matrix	Instrument	Date Prepared	Date/T Analy		QC Batch ID
TW-3 Soil			11-12-0	927-2-C	12/12/11 11:55	Solid	GC/MS PP	12/13/11	12/13 13:5		111213L01
Parameter	<u>Result</u>	<u>RL</u>	<u>DF</u>	<u>Qual</u>	Parameter			<u>Result</u>	<u>RL</u>	<u>DF</u>	Qual
Acetone	ND	48	0.954		1,3-Dichloropr	opane		ND	0.95	0.9	54
Benzene	ND	0.95	0.954		2,2-Dichloropr	opane		ND	4.8	0.9	54
Bromobenzene	ND	0.95	0.954		1,1-Dichloropr	opene		ND	1.9	0.95	54
Bromochloromethane	ND	1.9	0.954		c-1,3-Dichloro	propene		ND	0.95	0.95	54
Bromodichloromethane	ND	0.95	0.954		t-1,3-Dichlorop	propene		ND	1.9	0.95	54
Bromoform	ND	4.8	0.954		Ethylbenzene			ND	0.95	0.95	54
Bromomethane	ND	19	0.954		2-Hexanone			ND	19	0.95	54
2-Butanone	ND	19	0.954		Isopropylbenze	ene		ND	0.95	0.9	54
n-Butylbenzene	ND	0.95	0.954		p-Isopropyltolu	ene		ND	0.95	0.95	54
sec-Butylbenzene	ND	0.95	0.954		Methylene Chl	oride		ND	9.5	0.9	54
tert-Butylbenzene	ND	0.95	0.954		4-Methyl-2-Pe	ntanone		ND	19	0.95	54
Carbon Disulfide	ND	9.5	0.954		Naphthalene			ND	9.5	0.9	54
Carbon Tetrachloride	ND	0.95	0.954		n-Propylbenze	ne		ND	1.9	0.9	54
Chlorobenzene	ND	0.95	0.954		Styrene			ND	0.95	0.9	54
Chloroethane	ND	1.9	0.954		1,1,1,2-Tetrac	hloroethane		ND	0.95	0.9	54
Chloroform	ND	0.95	0.954		1,1,2,2-Tetrac	hloroethane		ND	1.9	0.9	54
Chloromethane	ND	19	0.954		Tetrachloroeth	ene		ND	0.95	0.9	54
2-Chlorotoluene	ND	0.95	0.954		Toluene			ND	0.95	0.9	54
4-Chlorotoluene	ND	0.95	0.954		1,2,3-Trichlord	benzene		ND	1.9	0.9	54
Dibromochloromethane	ND	1.9	0.954		1,2,4-Trichlord	benzene		ND	1.9	0.95	54
1,2-Dibromo-3-Chloropropane	ND	4.8	0.954		1,1,1-Trichlord	ethane		ND	0.95	0.9	54
1,2-Dibromoethane	ND	0.95	0.954		1,1,2-Trichlord	ethane		ND	0.95	0.9	54
Dibromomethane	ND	0.95	0.954		1,1,2-Trichlord	-1,2,2-Triflu	loroethane	ND	9.5	0.9	54
1,2-Dichlorobenzene	ND	0.95	0.954		Trichloroethen			ND	1.9	0.9	54
1,3-Dichlorobenzene	ND	0.95	0.954		Trichlorofluoro	methane		ND	9.5	0.95	54
1,4-Dichlorobenzene	ND	0.95	0.954		1,2,3-Trichlord	propane		ND	1.9	0.9	54
Dichlorodifluoromethane	ND	1.9	0.954		1,2,4-Trimethy	lbenzene		ND	1.9	0.9	54
1,1-Dichloroethane	ND	0.95	0.954		1,3,5-Trimethy	lbenzene		ND	1.9	0.95	54
1,2-Dichloroethane	ND	0.95	0.954		Vinyl Acetate			ND	9.5	0.95	54
1,1-Dichloroethene	ND	0.95	0.954		Vinyl Chloride			ND	0.95	0.9	54
c-1,2-Dichloroethene	ND	0.95	0.954		p/m-Xylene			ND	1.9	0.9	54
t-1,2-Dichloroethene	ND	0.95	0.954		o-Xylene			ND	0.95	0.9	54
1,2-Dichloropropane	ND	0.95	0.954		Methyl-t-Butyl	Ether (MTB	E)	ND	1.9	0.9	54
Surrogates:	<u>REC (%)</u>	<u>Control</u> Limits	<u>Qua</u>	l	Surrogates:			<u>REC (%)</u>	<u>Control</u> Limits	<u>C</u>	<u>tual</u>
1,4-Bromofluorobenzene	94	80-120			Dibromofluoro	methane		99	79-133		
1,2-Dichloroethane-d4	107	71-155			Toluene-d8			98	80-120		








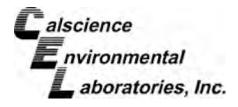


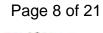
Date Received:	12/13/11
Work Order No:	11-12-0927
Preparation:	EPA 5035
Method:	EPA 8260B
Units:	ug/kg
	Page 2 of 2

Project: Barstow Perchlorate / 29403643

Client Sample Number			L	₋ab Sample Number	Date/Time Collected	Matrix	Instrument	Date Prepared	Date/T Analyz		QC Batch ID
Method Blank			095-0	01-025-22,39	7 N/A	Solid	GC/MS PP	12/13/11	12/13/ 12:5		111213L01
Parameter	<u>Result</u>	<u>RL</u>	<u>DF</u>	<u>Qual</u>	Parameter			<u>Result</u>	<u>RL</u>	DF	Qual
Acetone	ND	50	1		1,3-Dichloropr	opane		ND	1.0	1	
Benzene	ND	1.0	1		2,2-Dichloropr	opane		ND	5.0	1	
Bromobenzene	ND	1.0	1		1,1-Dichloropr	opene		ND	2.0	1	
Bromochloromethane	ND	2.0	1		c-1,3-Dichloro	propene		ND	1.0	1	
Bromodichloromethane	ND	1.0	1		t-1,3-Dichloro	oropene		ND	2.0	1	
Bromoform	ND	5.0	1		Ethylbenzene			ND	1.0	1	
Bromomethane	ND	20	1		2-Hexanone			ND	20	1	
2-Butanone	ND	20	1		Isopropylbenz	ene		ND	1.0	1	
n-Butylbenzene	ND	1.0	1		p-Isopropyltolu	lene		ND	1.0	1	
sec-Butylbenzene	ND	1.0	1		Methylene Ch	oride		ND	10	1	
tert-Butylbenzene	ND	1.0	1		4-Methyl-2-Pe	ntanone		ND	20	1	
Carbon Disulfide	ND	10	1		Naphthalene			ND	10	1	
Carbon Tetrachloride	ND	1.0	1		n-Propylbenze	ene		ND	2.0	1	
Chlorobenzene	ND	1.0	1		Styrene			ND	1.0	1	
Chloroethane	ND	2.0	1		1,1,1,2-Tetrac	hloroethane		ND	1.0	1	
Chloroform	ND	1.0	1		1,1,2,2-Tetrac	hloroethane	•	ND	2.0	1	
Chloromethane	ND	20	1		Tetrachloroeth	nene		ND	1.0	1	
2-Chlorotoluene	ND	1.0	1		Toluene			ND	1.0	1	
4-Chlorotoluene	ND	1.0	1		1,2,3-Trichlor	obenzene		ND	2.0	1	
Dibromochloromethane	ND	2.0	1		1,2,4-Trichlor	obenzene		ND	2.0	1	
1,2-Dibromo-3-Chloropropane	ND	5.0	1		1,1,1-Trichlor	bethane		ND	1.0	1	
1,2-Dibromoethane	ND	1.0	1		1,1,2-Trichlor	bethane		ND	1.0	1	
Dibromomethane	ND	1.0	1		1,1,2-Trichlor	o-1,2,2-Triflu	uoroethane	ND	10	1	
1,2-Dichlorobenzene	ND	1.0	1		Trichloroether			ND	2.0	1	
1,3-Dichlorobenzene	ND	1.0	1		Trichlorofluoro	omethane		ND	10	1	
1,4-Dichlorobenzene	ND	1.0	1		1,2,3-Trichlor			ND	2.0	1	
Dichlorodifluoromethane	ND	2.0	1		1,2,4-Trimethy	/lbenzene		ND	2.0	1	
1,1-Dichloroethane	ND	1.0	1		1,3,5-Trimethy	/lbenzene		ND	2.0	1	
1,2-Dichloroethane	ND	1.0	1		Vinyl Acetate			ND	10	1	
1,1-Dichloroethene	ND	1.0	1		Vinyl Chloride			ND	1.0	1	
c-1,2-Dichloroethene	ND	1.0	1		p/m-Xylene			ND	2.0	1	
t-1,2-Dichloroethene	ND	1.0	1		o-Xylene			ND	1.0	1	
1,2-Dichloropropane	ND	1.0	1		Methyl-t-Butyl	Ether (MTE	E)	ND	2.0	1	
Surrogates:	<u>REC (%)</u>	<u>Control</u> Limits	<u>Q</u>	ual	Surrogates:			<u>REC (%)</u>	<u>Control</u> Limits	<u>C</u>	Qual
1,4-Bromofluorobenzene	95	80-120			Dibromofluoro	methane		96	79-133		
1,2-Dichloroethane-d4	103	71-155			Toluene-d8			99	80-120		









URS Corpor					Date Re					2/13/11
	e Blvd., Suite 70				Work O	der No:				2-0927
Los Angeles	s, CA 90017-34	37			Prepara	tion:	EPA	3050B / E	PA 7471	A Total
					Method:			EPA 6010)B / EPA	7471A
					Units:					mg/kg
Project: Ba	rstow Perchlora	te / 2940364	3						Page	e 1 of 1
		107 201000							0	
Client Sample Nu	ımber		Lab San Numbe		Date /Time Collected	Matrix	Instrument	Date Prepared	Date/Time Analyzed	QC Batch ID
TW-3 Soil			11-12-09		12/12/11 11:55	Solid	ICP 5300	12/13/11	12/13/11 19:10	111213L01
Comment(s):	-Mercury analysis wa	as performed on 1	2/13/11 16:	57 with batcl	n 111213L01.					
Parameter and a set of the set o	Result	<u>RL</u>	DF	Qual	Parameter		<u>Result</u>	<u>RL</u>	DF	Qual
Antimony	ND	0.750	1		Mercury		ND	0.083	5 1	
Arsenic	0.758	0.750	1		Molybdenum	I	ND	0.250	1	
Barium	17.6	0.500	1		Nickel		1.25	0.250	1	
Beryllium	ND	0.250	1		Selenium		ND	0.750	1	
Cadmium	ND	0.500	1		Silver		ND	0.250	1	
Chromium	2.03	0.250	1		Thallium		ND	0.750	1	
Cobalt	1.40	0.250	1		Vanadium		7.20	0.250	1	
Copper	1.57	0.500	1		Zinc		7.96	1.00	1	
Lead	0.732	0.500	1							
Method Blank			099-04-0	007-8,402	N/A	Solid	Mercury	12/13/11	12/13/11 12:04	111213L01
Comment(s):	-Preparation/analysis	for Mercury was	performed l	oy EPA 7471	A.					
Parameter	Result	<u>RL</u>	<u>DF</u>	Qual						
Mercury	ND	0.0835	1							
Method Blank			097-01-0	002-15,505	N/A	Solid	ICP 5300	12/13/11	12/13/11 19:06	111213L01
Parameter	Result	RL	DF	Qual	Parameter		Result	RL	DF	- Qual
Antimony	ND	0.750	1		Lead		ND	0.500		
Arsenic	ND	0.750	1		Molybdenum	1	ND	0.250	-	
Barium	ND	0.500	1		Nickel		ND	0.250	•	
Beryllium	ND	0.250	1		Selenium		ND	0.750	1	
Cadmium	ND	0.500	1		Silver		ND	0.250	1	
Chromium	ND	0.250	1		Thallium		ND	0.750	1	
Cobalt	ND	0.250	1		Vanadium		ND	0.250	1	
Copper	ND	0.500	1		Zinc		ND	1.00	1	

eturn to C

7440 Lincoln Way, Garden Grove, CA 92841-1427 · TEL:(714) 895-5494 · FAX: (714) 894-7501



	ED IN A	CCORDA	
202	5-2	E. C.	
4J	ne	20	417
¥			I

URS Corporation	Date Received:	12/13/11
915 Wilshire Blvd., Suite 700	Work Order No:	11-12-0927
Los Angeles, CA 90017-3437	Preparation:	N/A
	Method:	EPA 314.0

Project Barstow Perchlorate / 29403643

Quality Control Sample ID	Matrix	Matrix Instrument F		Date Prepared			ISD Batch umber	
TW-3	Aqueous	IC 8 N/A		/A 12/13/11		N/A 12/13/11 11		213S01
Parameter	SPIKE ADDED	MS %REC	MSD %REC	<u>%REC CL</u>	<u>RPD</u>	RPD CL	<u>Qualifiers</u>	
Perchlorate	2500	95	93	80-120	1	0-15		

Return to Contents

RPD - Relative Percent Difference, CL - Control Limit

MM





URS Corporation	Date Received:	12/13/11
915 Wilshire Blvd., Suite 700	Work Order No:	11-12-0927
Los Angeles, CA 90017-3437	Preparation:	EPA 3550B
	Method:	EPA 8015B (M)

Project Barstow Perchlorate / 29403643

Quality Control Sample ID	Matrix	Matrix Instrument		Date Prepared		MS/MSD Bat Number			
11-12-0791-3	Solid	GC 46	GC 46 12/13/11		12/13/11 12/13/11 1		11 12/13/11		213S11
Parameter	SPIKE ADDED	MS %REC	MSD %REC	<u>%REC CL</u>	<u>RPD</u>	RPD CL	<u>Qualifiers</u>		
TPH as Diesel	400.0	100	99	64-130	1	0-15			

Return to Contents

RPD - Relative Percent Difference, CL - Control Limit

hn

7440 Lincoln Way, Garden Grove, CA 92841-1427 . TEL:(714) 895-5494 · FAX: (714) 894-7501





URS Corporation	Date Received:	12/13/11
915 Wilshire Blvd., Suite 700	Work Order No:	11-12-0927
Los Angeles, CA 90017-3437	Preparation:	EPA 7471A Total
	Method:	EPA 7471A

Project Barstow Perchlorate / 29403643

Quality Control Sample ID	Matrix	Matrix Instrument		Date Prepared			ISD Batch umber		
11-12-0777-1	Solid	Mercury	12/13/11		12/13/11 12/13/11		12/13/11 111213S0		213S01
Parameter	SPIKE ADDED	MS %REC	MSD %REC	<u>%REC CL</u>	<u>RPD</u>	RPD CL	<u>Qualifiers</u>		
Mercury	0.8350	108	111	71-137	3	0-14			

RPD - Relative Percent Difference, CL - Control Limit

hn

7440 Lincoln Way, Garden Grove, CA 92841-1427 . TEL:(714) 895-5494 · FAX: (714) 894-7501





Date Received:N/AWork Order No:11-12-0927Preparation:EPA 3050BMethod:EPA 6010B

Project: Barstow Perchlorate / 29403643

Quality Control Sample ID	Matrix	Instrument	Date Preparec)ate alyzed	LCS	/LCSD Batch Number	
097-01-002-15,505	Solid	ICP 5300	12/13/1	1 12/1	3/11	1	11213L01	
Parameter	SPIKE ADDED	LCS %REC	LCSD %REC	<u>%REC CL</u>	ME CL	RPD	RPD CL	Qualifiers
Antimony	25.00	99	99	80-120	73-127	1	0-20	
Arsenic	25.00	99	99	80-120	73-127	0	0-20	
Barium	25.00	102	102	80-120	73-127	1	0-20	
Beryllium	25.00	99	98	80-120	73-127	1	0-20	
Cadmium	25.00	101	100	80-120	73-127	1	0-20	
Chromium	25.00	99	98	80-120	73-127	1	0-20	
Cobalt	25.00	107	106	80-120	73-127	1	0-20	
Copper	25.00	100	99	80-120	73-127	1	0-20	
Lead	25.00	104	103	80-120	73-127	1	0-20	
Molybdenum	25.00	102	101	80-120	73-127	1	0-20	
Nickel	25.00	104	103	80-120	73-127	1	0-20	
Selenium	25.00	99	99	80-120	73-127	1	0-20	
Silver	12.50	94	94	80-120	73-127	1	0-20	
Thallium	25.00	100	100	80-120	73-127	0	0-20	
Vanadium	25.00	96	96	80-120	73-127	1	0-20	
Zinc	25.00	107	106	80-120	73-127	1	0-20	

Total number of LCS compounds : 16

Total number of ME compounds : 0

Total number of ME compounds allowed : 1

LCS ME CL validation result : Pass

n M

RPD - Relative Percent Difference, CL - Control Limit

N/A





URS Corporation	
915 Wilshire Blvd., Suite 700	
Los Angeles, CA 90017-3437	

Date Received:	N/A
Work Order No:	11-12-0927
Preparation:	N/A
Method:	EPA 314.0

Project: Barstow Perchlorate / 29403643

Quality Control Sample ID	Matrix	Instrument	Date Prepared	Date Analyzed		LCS/LCSD Batch Number	
099-05-203-1,379	Aqueous	IC 8	N/A	12/13/11		111213L01	
Parameter	SPIKE AD	DED_LCS %REC	LCSD %REC	%REC CL	<u>RPD</u>	RPD CL	Qualifiers
Perchlorate	25	97	98	85-115	0	0-15	

RPD - Relative Percent Difference, CL - Control Limit

hM

7440 Lincoln Way, Garden Grove, CA 92841-1427 \cdot $\ \mbox{TEL:(714)}$ 895-5494 $\ \cdot$ FAX: (714) 894-7501





Date Received: Work Order No: Preparation: Method: N/A 11-12-0927 EPA 3550B EPA 8015B (M)

Project: Barstow Perchlorate / 29403643

Quality Control Sample ID	Matrix	Instrument	Date Prepared	Date Analyzed	1	LCS/LCSD Batch Number	
099-14-085-512	Solid	GC 46	12/13/11	12/13/11		111213B11A	
Parameter	<u>SPIKE AE</u>	DED LCS %REC	LCSD %REC	<u>%REC CL</u>	<u>RPD</u>	RPD CL	<u>Qualifiers</u>
TPH as Diesel	400.0	0 100	102	75-123	2	0-12	

Return to Contents

RPD - Relative Percent Difference, CL - Control Limit

hM

7440 Lincoln Way, Garden Grove, CA 92841-1427 • TEL:(714) 895-5494 • FAX: (714) 894-7501





Date Received: Work Order No: Preparation: Method: N/A 11-12-0927 EPA 7471A Total EPA 7471A

Project: Barstow Perchlorate / 29403643

Quality Control Sample ID	Matrix	Instrument	Date Prepared	Date Analyzed		LCS/LCSD Batch Number	
099-04-007-8,402	Solid	Mercury	12/13/11	12/13/11		111213L01	
Parameter	<u>SPIKE AD</u>	DED_LCS %REC	LCSD %REC	<u>%REC CL</u>	<u>RPD</u>	RPD CL	<u>Qualifiers</u>
Mercury	0.835	0 96	96	85-121	1	0-10	

RPD - Relative Percent Difference, CL - Control Limit

hM

7440 Lincoln Way, Garden Grove, CA 92841-1427 • TEL:(714) 895-5494 • FAX: (714) 894-7501





Date Received:N/AWork Order No:11-12-0927Preparation:EPA 5035Method:EPA 8260B

Project: Barstow Perchlorate / 29403643

Quality Control Sample ID	Matrix	Instrument	Date Prepared		Date alyzed	LCS	/LCSD Batch Number	1
095-01-025-22,397	Solid	GC/MS PP	12/13/1	1 12/1	3/11	1	111213L01	
Parameter	SPIKE ADDED	LCS %REC	LCSD %REC	<u>%REC CL</u>	ME CL	RPD	RPD CL	Qualifiers
Benzene	50.00	98	101	80-120	73-127	3	0-20	
Carbon Tetrachloride	50.00	110	113	65-137	53-149	3	0-20	
Chlorobenzene	50.00	104	107	80-120	73-127	3	0-20	
1,2-Dibromoethane	50.00	106	110	80-120	73-127	4	0-20	
1,2-Dichlorobenzene	50.00	101	106	80-120	73-127	6	0-20	
1,2-Dichloroethane	50.00	106	110	80-120	73-127	4	0-20	
1,1-Dichloroethene	50.00	106	108	68-128	58-138	2	0-20	
Ethylbenzene	50.00	105	106	80-120	73-127	1	0-20	
Toluene	50.00	97	101	80-120	73-127	4	0-20	
Trichloroethene	50.00	102	106	80-120	73-127	4	0-20	
Vinyl Chloride	50.00	118	118	67-127	57-137	0	0-20	
Methyl-t-Butyl Ether (MTBE)	50.00	99	100	70-124	61-133	1	0-20	

Total number of LCS compounds :12Total number of ME compounds :0

Total number of ME compounds allowed : 1

LCS ME CL validation result : Pass

n M

RPD - Relative Percent Difference, CL - Control Limit

7440 Lincoln Way, Garden Grove, CA 92841-1427 • TEL:(714) 895-5494 • FAX: (714) 894-7501



hA

nvironmental Glossary of Terms and Qualifiers



Work Order Number: 11-12-0927

Qualifier	Definition
*	See applicable analysis comment.
<	Less than the indicated value.
>	Greater than the indicated value.
1	Surrogate compound recovery was out of control due to a required sample dilution.
	Therefore, the sample data was reported without further clarification.
2	Surrogate compound recovery was out of control due to matrix interference. The associated method blank surrogate spike compound was in control and, therefore, the sample data was reported without further clarification.
3	Recovery of the Matrix Spike (MS) or Matrix Spike Duplicate (MSD) compound was out of control due to matrix interference. The associated LCS and/or LCSD was in control and, therefore, the sample data was reported without further clarification.
4	The MS/MSD RPD was out of control due to matrix interference. The LCS/LCSD RPD was in control and, therefore, the sample data was reported without further clarification.
5	The PDS/PDSD or PES/PESD associated with this batch of samples was out of control due to a matrix interference effect. The associated batch LCS/LCSD was in control and, hence, the associated sample data was reported without further clarification.
6	Surrogate recovery below the acceptance limit.
7	Surrogate recovery above the acceptance limit.
В	Analyte was present in the associated method blank.
BU	Sample analyzed after holding time expired.
Е	Concentration exceeds the calibration range.
ET	Sample was extracted past end of recommended max. holding time.
HD	The chromatographic pattern was inconsistent with the profile of the reference fuel standard.
HDH	The sample chromatographic pattern for TPH matches the chromatographic pattern of the specified standard but heavier hydrocarbons were also present (or detected).
HDL	The sample chromatographic pattern for TPH matches the chromatographic pattern of the specified standard but lighter hydrocarbons were also present (or detected).
J	Analyte was detected at a concentration below the reporting limit and above the laboratory method detection limit. Reported value is estimated.
ME	LCS/LCSD Recovery Percentage is within Marginal Exceedance (ME) Control Limit range.
ND	Parameter not detected at the indicated reporting limit.
Q	Spike recovery and RPD control limits do not apply resulting from the parameter concentration in the sample exceeding the spike concentration by a factor of four or greater.
SG	The sample extract was subjected to Silica Gel treatment prior to analysis.
X	% Recovery and/or RPD out-of-range.
Z	Analyte presence was not confirmed by second column or GC/MS analysis.
	Solid - Unless otherwise indicated, solid sample data is reported on a wet weight basis, not corrected for % moisture. All QC results are reported on a wet weight basis.

Return to Contents

1		
	Return to Contents	

¢

Please note that pages 1 and 2 of 2 of our T/Cs are printed on the reverse side of the Green and Yellow copies respectively.


X SoCal Laboratory 5063 Commercial Circle, Suite H Garden Grove, CA 92841-1427 5063 Commercial Circle, Suite H (714) 895-5494 (925) 689-9022	te H		PL NG2	L71 0		Date_ <u>12/12</u> 4 Page1	121/1				
5		CLIENT PROJECT	ECT NAME	NAME / NUMBER				P.O. NO.:			
Wilshive Blud Ster 200		PROJECT CONTACT:	renlorat NTACT:	2112.	6490		<u></u>	SAMPLER(S): (PRINT)): (PRIN	()	
STATE STATE	9017	Robert.	Piñen	5			A	Andrew	Vian]	
E-MAIL: Reborks Pirron () (185. Com			5000	REQ	REQUESTED		NAL	ANALYSES	Þ		NATION CONTRACTOR
		(t	(
GLOBAL ID	LOG CODE	.(66-04			(58				(0.1	0.10
Reave let somplus settle out and cellect aliquet frem upper portion.) or (C6-C36) oi	8260) or (Core Prep (50)	(1		(X747/01 [ð.812 to 9917	-14A) or (TO-15 0-31	112 por47	ie poyt
		or GRC		28) səts		808) sə (2808	3310) or	7196 or	-OT) sO 	SM A)
DATE TIME MATRIX OF	Unpres Preser Field F	·····	BTEX /		SVOCs	Pesticid	3) sAN9	Cr(VI) [AJEN	(1)Eb
12/12/11 1200 Americs ()								ļ	ļ	\ge	
1 1155 Seil H		\times			$\mathbf{\mathbf{x}}$						
1420 Anneals 1 >											
V 1500 Aquerals 1 >										\times	
-											
	+						· · · .				
						$\left \right $					
								1		\square	
				<u> </u>			<u></u>				A
Rece	Received by: (Signature/Affiliation)	ture/Affiliation)					Date:	11/21		Time: 1540	5
C Rece	Received by: (Signature/Affiliation)	ture/Affiliation)					Date:		= 	Time:	
Rece	Received by: (Signature/Affiliation)	ture/Affiliation)	<i>v.</i> 7				Date:	ate:	Ē	Time:	¢
	1/200	く 〜	Ž				1		-		

11

Page 19 of 21

0927

Return to Con



		Page	e 20 of 21
Calscience Environmental WORK ORDER	#: 11- 1	2- ℤ [727
SAMPLE RECEIPT F	ORM	Cooler	<u>/</u> of _/_
CLIENT: UPS ORP		=: <u>12 //</u>	
TEMPERATURE: Thermometer ID: SC3 (Criteria: 0.0 °C – 6.0 °C, not fro	ozen)		
Temperature • •C - 0.3 °C (CF) = • •C	☑ Blank	🗆 Samp	ble
/ Sample(s) outside temperature criteria (PM/APM contacted by:		-	
□ Sample(s) outside temperature criteria but received on ice/chilled on sam		plina.	
□ Received at ambient temperature, placed on ice for transport by			
Ambient Temperature:		Initi	al: <u>P</u>
CUSTODY SEALS INTACT:			
□ Cooler □ □ No (Not Intact) ☑Not Prese	ent □ N//	A Initi	ial: <u> </u>
□ Sample □ □ No (Not Intact)	ent	Initi	
SAMPLE CONDITION:	Yes	No	N/A
Chain-Of-Custody (COC) document(s) received with samples			
COC document(s) received complete			
Collection date/time, matrix, and/or # of containers logged in based on sample lat	oels.		
□ No analysis requested. □ Not relinquished. □ No date/time relinquished.		_	
Sampler's name indicated on COC Sample container label(s) consistent with COC	/		
Sample container (s) intact and good condition			
Proper containers and sufficient volume for analyses requested			
Analyses received within holding time			
pH / Res. Chlorine / Diss. Sulfide / Diss. Oxygen received within 24 hou			
Proper preservation noted on COC or sample container			
□ Unpreserved vials received for Volatiles analysis			
Volatile analysis container(s) free of headspace	🗆		
Tedlar bag(s) free of condensation			
CONTAINER TYPE:			
Solid: □4ozCGJ □8ozCGJ ☑16ozCGJ □Sleeve () ∠EnCo	ores [®] ⊡Ter	raCores® 🗆	
Water: DVOA DVOAh DVOAna ₂ D125AGB D125AGBh D125AG	Bp □1AGB	□1AGB na ;	₂ □1AGB s
□500AGB □500AGJ □500AGJs □250AGB □250CGB □250CG			□500PB
□250PB □250PBn Ø125PB □125PBznna Ø100PJ □100PJna ₂ □			
Air: □ Tedlar [®] □ Summa [®] Other: □ Trip Blank Lot#: Container: C: Clear A: Amber P: Plastic G: Glass J: Jar B: Bottle Z: Ziploc/Resealable Bag Preservative: h: HCL n: HNO ₃ na ₂ :Na ₂ S ₂ O ₃ na: NaOH p: H ₃ PO ₄ s: H ₂ SO ₄ u: Ultra-pure znna: Zn/4	E: Envelope	Reviewed b	y: <u>Wi</u>

SOP T100_090 (12/06/11)

Return to Contents



WORK ORDER #: **11-12-** <a>[

Page 21 of 21

SAMPLE ANOMALY FORM

SAMPLES - CONTAINERS & LABELS:	Comments:
 Sample(s) NOT RECEIVED but listed on COC Sample(s) received but NOT LISTED on COC Holding time expired – list sample ID(s) and test Insufficient quantities for analysis – list test Improper container(s) used – list test Improper preservative used – list test No preservative noted on COC or label – list test & notify lab Sample labels illegible – note test/container type Sample label(s) do not match COC – Note in comments Sample ID 	(-3) 1 of 1 100 ml plastic container received
□ Date and/or Time Collected	broken
Project Information	
☐ # of Container(s)	
☐ Analysis	~
Sample container(s) compromised – Note in comments	
Water present in sample container	
Broken	
☐ Sample container(s) not labeled	
☐ Air sample container(s) compromised – Note in comments	
□ Flat	
□ Very low in volume	·
Leaking (Not transferred - duplicate bag submitted)	
☐ Leaking (transferred into Calscience Tedlar [®] Bag*)	
☐ Leaking (transferred into Client's Tedlar [®] Bag*)	
□ Other:	
HEADSPACE – Containers with Bubble > 6mm or $\frac{1}{4}$ inch:	

	ID(s)	Received	Sample #	Container ID(s)	# of Vials Received	Sample #	Container ID(s)	# of Cont. received		Analysis
										-
Commen	ts:					: 				
Transfer	red at Clie	ent's requ	iest.				Ir	nitial / Da	ite: <u>WS</u>	12 / 13 /11

SOP T100_090 (08/3



WORK ORDER NUMBER: 11-12-1002

The difference is service



AIR SOIL WATER MARINE CHEMISTRY

Analytical Report For Client: URS Corporation Client Project Name: Barstow LRWQCB / 29403643 Attention: Roberto Pinon 915 Wilshire Blvd., Suite 700 Los Angeles, CA 90017-3437

Vikos Patel

Approved for release on 02/1/2012 by: Vikas Patel Project Manager



ResultLink >

Email your PM)

Calscience Environmental Laboratories certifies that the test results provided in this report meet all NELAC requirements for parameters for which accreditation is required or available. Any exceptions to NELAC requirements are noted in the case narrative. The original report of subcontracted analyses, if any, is provided herein, and follows the standard Calscience data package. The results in this analytical report are limited to the samples tested and any reproduction thereof must be made in its entirety. Note that the Chain-of-Custody Record and Sample Receipt Form are integral parts of this report.



10 Lincoln Way, Garden Grove, CA 92841-1432 🔹 TEL: (714) 895-5494 🔸 FAX: (714) 894-7501 🔹 www.calscience.com

Contents



Client Project Name: Barstow LRWQCB / 29403643 Work Order Number: 11-12-1002

1	Detections Summary	3
2	Client Sample Data	4 4 5
3	Quality Control Sample Data	6 6 8
4	Glossary of Terms and Qualifiers	10
5	Chain of Custody/Sample Receipt Form	11





Client: URS Corporation 915 Wilshire Blvd., Suite 700 Los Angeles, CA 90017-3437 Attn: Roberto Pinon Work Order: Project name: Received:


11-12-1002 Barstow LRWQCB / 29403643 12/14/11 10:30

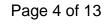
	DETE	CTIONS SU	MMARY			
Client Sample ID Analyte	Result	Qualifiers	Reporting Limit	Units	Method	Extraction
TW-1 Perchlorate	61		2.0	ug/L	EPA 314.0	N/A
TW-4 Perchlorate	51		2.0	ug/L	EPA 314.0	N/A
TW-5 Perchlorate	30		1.0	ug/L	EPA 331.0 (M)	N/A
TW-5 Perchlorate	35		2.0	ug/L	EPA 314.0	N/A

Subcontracted analyses, if any, are not included in this summary.

*MDL is shown.

7440 Lincoln Way, Garden Grove, CA 92841-1427 · TEL:(714) 895-5494 · FAX: (714) 894-7501






STREAM ACCORDANCE

URS Corporation		Date Re	ceived:				12/14/11
915 Wilshire Blvd., Suite 700		Work Or	der No:			11	-12-1002
Los Angeles, CA 90017-3437		Preparat	ion:				N/A
		Method:				E	PA 314.0
Project: Barstow LRWQCB / 29403643						Pa	ge 1 of 1
Client Sample Number	Lab Sample Number	Date/Time Collected	Matrix	Instrument	Date Prepared	Date/Time Analyzed	QC Batch ID
TW-1	11-12-1002-1-A	12/13/11 08:30	Aqueous	IC 8	N/A	12/14/11 15:26	111214L01
Parameter Result	<u>RL</u>	<u>DF</u>	<u>Qual</u>	<u>Units</u>			
Perchlorate 61	2.0	1		ug/L			
TW-4	11-12-1002-2-A	12/13/11 11:40	Aqueous	IC 8	N/A	12/14/11 15:40	111214L01
Parameter Result	<u>RL</u>	<u>DF</u>	<u>Qual</u>	<u>Units</u>			
Perchlorate 51	2.0	1		ug/L			
TW-5	11-12-1002-4-A	12/13/11 15:10	Aqueous	IC 8	N/A	12/14/11 15:55	111214L01
Parameter Result	<u>RL</u>	<u>DF</u>	<u>Qual</u>	<u>Units</u>			
Perchlorate 35	2.0	1		ug/L			
EB-121311	11-12-1002-5-A	12/13/11 15:20	Aqueous	IC 8	N/A	12/14/11 15:11	111214L01
Parameter Result	<u>RL</u>	<u>DF</u>	<u>Qual</u>	<u>Units</u>			
Perchlorate ND	2.0	1		ug/L			
Method Blank	099-05-203-1,380	N/A	Aqueous	IC 8	N/A	12/14/11 14:28	111214L01
Parameter Result	<u>RL</u>	<u>DF</u>	<u>Qual</u>	<u>Units</u>			
Perchlorate ND	2.0	1		ug/L			







Page 5 of 13

Page 1 of 1

URS Corporation 915 Wilshire Blvd., Suite 700 Los Angeles, CA 90017-3437
 Date Received:
 12/14/11

 Work Order No:
 11-12-1002

 Preparation:
 N/A

 Method:
 EPA 331.0 (M)

Project: Barstow LRWQCB / 29403643

Client Sample Number		Lab Sample Number	Date/Time Collected	Matrix	Instrument	Date Prepared	Date/Time Analyzed	QC Batch ID
TW-5		11-12-1002-3-A	12/13/11 15:05	Aqueous	LC/MS 1	12/14/11	12/14/11 21:29	111214L01
Parameter	<u>Result</u>	<u>RL</u>	<u>DF</u>	Qual	<u>Units</u>			
Perchlorate	30	1.0	1		ug/L			
Method Blank		099-12-420-36	N/A	Aqueous	LC/MS 1	12/14/11	12/14/11 21:10	111214L01
Parameter	<u>Result</u>	<u>RL</u>	<u>DF</u>	<u>Qual</u>	<u>Units</u>			

RL - Reporting Limit , DF - Dilution Factor , Qual - Qualifiers



IN ACCORD

ACCREDIT



URS Corporation 915 Wilshire Blvd., Suite 700	Date Received: Work Order No:	12/14/11 11-12-1002
Los Angeles, CA 90017-3437	Preparation:	N/A
	Method:	EPA 314.0

Project Barstow LRWQCB / 29403643

Quality Control Sample ID	Matrix	Instrument		ate pared	Date Analyzed	MS/MSD Batch Number			
11-12-1057-1	Aqueous	IC 8	N	/A	12/14/11	111	214S01		
Parameter	SPIKE ADDED	MS %REC	MSD %REC	<u>%REC CL</u>	<u>RPD</u>	RPD CL	<u>Qualifiers</u>		
Perchlorate	50	89	88	80-120	2	0-15			

Return to Contents

RPD - Relative Percent Difference, CL - Control Limit

hM

7440 Lincoln Way, Garden Grove, CA 92841-1427 . TEL:(714) 895-5494 · FAX: (714) 894-7501

IN ACCORD

ACCREDIA



URS Corporation	Date Received:	12/14/11
915 Wilshire Blvd., Suite 700	Work Order No:	11-12-1002
Los Angeles, CA 90017-3437	Preparation:	N/A
	Method:	EPA 331.0 (M)

Project Barstow LRWQCB / 29403643

Quality Control Sample ID	Matrix	Instrument	t Pre	ate pared	Date Analyzed	MS/MSD Batch Number			
TW-5	Aqueous	LC/MS 1	12/1	4/11	12/14/11	111	214S01		
Parameter	SPIKE ADDED	MS %REC	MSD %REC	<u>%REC CL</u>	<u>RPD</u>	<u>RPD CL</u>	<u>Qualifiers</u>		
Perchlorate	10	90	83	80-120	2	0-15			


Return to Contents

RPD - Relative Percent Difference, CL - Control Limit

hM

7440 Lincoln Way, Garden Grove, CA 92841-1427 . TEL:(714) 895-5494 · FAX: (714) 894-7501

N/A





URS Corporation 915 Wilshire Blvd., Suite 700 Los Angeles, CA 90017-3437

N/A
11-12-1002
N/A
EPA 314.0

Project: Barstow LRWQCB / 29403643


Quality Control Sample ID	Matrix	Instrument	Date Prepared	Date Analyzec	I	LCS/LCSD Batch Number	
099-05-203-1,380	Aqueous	IC 8	N/A	12/14/11		111214L01	
Parameter	SPIKE AD	DED LCS %REC	LCSD %REC	<u>%REC CL</u>	<u>RPD</u>	RPD CL	<u>Qualifiers</u>
Perchlorate	25	101	102	85-115	2	0-15	

CL - Control Limit RPD - Relative Percent Difference,

hM

7440 Lincoln Way, Garden Grove, CA 92841-1427 • TEL:(714) 895-5494 • FAX: (714) 894-7501

N/A





URS Corporation 915 Wilshire Blvd., Suite 700 Los Angeles, CA 90017-3437

N/A
11-12-1002
N/A
EPA 331.0 (M)

Project: Barstow LRWQCB / 29403643


Quality Control Sample ID	Matrix	Instrument	Date Prepared	Date Analyzed		LCS/LCSD Batch Number	
099-12-420-36	Aqueous	LC/MS 1	12/14/11	12/14/11		111214L01	
Parameter	SPIKE AD	DED_LCS %REC	LCSD %REC	<u>%REC CL</u>	<u>RPD</u>	RPD CL	<u>Qualifiers</u>
Perchlorate	10	96	100	85-115	4	0-15	

Return to Contents

CL - Control Limit RPD - Relative Percent Difference,

hM

7440 Lincoln Way, Garden Grove, CA 92841-1427 • TEL:(714) 895-5494 • FAX: (714) 894-7501



hhu

Glossary of Terms and Qualifiers



Work Order Number: 11-12-1002

<u>Qualifier</u>	Definition
*	See applicable analysis comment.
<	Less than the indicated value.
>	Greater than the indicated value.
1	Surrogate compound recovery was out of control due to a required sample dilution.
	Therefore, the sample data was reported without further clarification.
2	Surrogate compound recovery was out of control due to matrix interference. The
	associated method blank surrogate spike compound was in control and, therefore, the
_	sample data was reported without further clarification.
3	Recovery of the Matrix Spike (MS) or Matrix Spike Duplicate (MSD) compound was out
	of control due to matrix interference. The associated LCS and/or LCSD was in control
Л	and, therefore, the sample data was reported without further clarification. The MS/MSD RPD was out of control due to matrix interference. The LCS/LCSD RPD
4	was in control and, therefore, the sample data was reported without further clarification.
5	The PDS/PDSD or PES/PESD associated with this batch of samples was out of control
Ū	due to a matrix interference effect. The associated batch LCS/LCSD was in control and,
	hence, the associated sample data was reported without further clarification.
6	Surrogate recovery below the acceptance limit.
7	Surrogate recovery above the acceptance limit.
В	Analyte was present in the associated method blank.
BU	Sample analyzed after holding time expired.
E	Concentration exceeds the calibration range.
ET	Sample was extracted past end of recommended max. holding time.
HD	The chromatographic pattern was inconsistent with the profile of the reference fuel
	standard.
HDH	The sample chromatographic pattern for TPH matches the chromatographic pattern of
	the specified standard but heavier hydrocarbons were also present (or detected).
HDL	The sample chromatographic pattern for TPH matches the chromatographic pattern of
J	the specified standard but lighter hydrocarbons were also present (or detected). Analyte was detected at a concentration below the reporting limit and above the
5	laboratory method detection limit. Reported value is estimated.
ME	LCS/LCSD Recovery Percentage is within Marginal Exceedance (ME) Control Limit
	range.
ND	Parameter not detected at the indicated reporting limit.
Q	Spike recovery and RPD control limits do not apply resulting from the parameter
	concentration in the sample exceeding the spike concentration by a factor of four or
	greater.
SG	The sample extract was subjected to Silica Gel treatment prior to analysis.
X	% Recovery and/or RPD out-of-range.
Z	Analyte presence was not confirmed by second column or GC/MS analysis.
	Solid - Unless otherwise indicated, solid sample data is reported on a wet weight basis, not
	corrected for % moisture. All QC results are reported on a wet weight basis. MPN - Most Probable Number

Return to Contents

RD					. <u> </u>																	Pag	e 11	of '
000									0.150		M2Et			X										9
CHAIN OF CUSTODY RECORD	_	-		(L)						01] (6) H	141 - 11A	\vdash	\sim	X 0	X	X						Time: 5 4 C	Time:	Time:
6				SAMPLER(S): (PRINT)	5				(Af OT) 10 (Af					9						E			<u></u>	
ŢS	ť	1		LER(S	Vigne	Ш Ш Ш			[9.812 ro 99			 								$\overline{1}$		1 =	+	
ы С	T	P.O. NO.		SAMPI	A. \	XS.			(X172)	0103) sle	T22 Met									\uparrow		2	-	141
ō	Date 17/17/1					ANALYSES			(0228	310) or (8	8) sAN9											Date,	Date	Date:
AI		2	4	2		1				(280	8) 88 04											1		
ΰ	Date	-	Ľ.	3						(1808) se	Pesticide													
			104 N2 64 2			ES1					SVOCs													K
	6		1 20	2		REQUESTED	<u> </u>	(<u></u>	ore Prep (503											<u> </u>				R
		CLIENT PROJECT NAME / NUMBER	ę	3	~	Ш Ш Ш			(0															
		AME /	S COL	N N H	Pixon						NOCs (8													
		JECT N	4	NTAC			(28) 38TN) H9T 								-					
		PRO.		PROJECT CONTACT:	Roberta		(+		n (C6-C36) or	ט האט נ												ation)	ation)	ation)
lnc.	/# OA		1	ROLE	A Car					OF ORO									+			/Affilia	e/Affilia	/Affilia
			<u>e</u> -	<u>.) u</u>	-R_)						Field Fi	<u> </u>							1			nature	nature	nature
					ZIP			DE			Preserv	 						-	1			Received by: (Signature/Affiliation)	Received by: (Signature/Affiliation)	Received by: (Signature/Affiliation)
Itories,	е Н				-			LOG CODE			Unpreserved		. /		$\overline{\mathbf{x}}$,					ved by	ved by	ved by
Ĵ	e, Suit 77				F1006	Ş		<u> </u>		porde	1		$\underline{\times}$	\times	\times	\mathbf{X}		-				Recei	Recei	Recei
rati	NorCal Service Center 5063 Commercial Circle, Suite H Concord, CA 94520-8577				6	Piñon QURS. com	D2				NO. PO.	8	5		-			\square				<u>}</u>	1	
0 Q	vice C nercia A 945	770		0		ES	STANDARD		Please let aqueous samples settle butine taking aliquet		MATRIX	Aqueors	Agueous,	Rweevy	4 giveous	Anona A	-							
Ľ	al Ser Comr ord, C	7706-689 (976)		OOF		8] ST/		\$ 53									1						
ťal	NorC 5063 Conc	(928)		Ste.	STATE	202			hym		TIME	0630	2	15/85	1510	1520								
G				,					9 So		SAMPLING	80	QHI	15	<u>S</u>	$\overline{\Sigma}$		ļ		ļ				
MM			<u>erporation</u>	BIND		E-MAIL: Ruberto	72		er.		SAMF	=												
10	-1427		tot	و		R.l			no		DATE	161/21				>1							10	
μV	92841		9.0	Wilshine		-MAIL:	48 HR		tet tek			2					\square						2	
Ē	Way CA	ţ ,	7	3					S.C.												6			
č	abora ncoln Grove	20-04	LIK'S	915	LA	2200	HR	GLOBAL ID	Ales							_						()	T (i)	(e)
Calscience Environmental Labora	K SoCal Laboratory 7440 Lincoln Way Garden Grove, CA 92841-1427	14) 8	7	5	ــ	12	X 24 HR				SAMPLE ID		-		. ^	121						Relinquished by: (Signature)	Relinquished by: (Signature)	Relinquished by: (Signature)
JIS		;LIENT				96	N	L.	UCTIO		SAM	1-3-1	h-M	TW-5	J.W.J	EB-1213	-					<u>y: (Siç</u>	y: (Siç	y: (Siç
ů		LABORATORY CLIENT		<i>i</i> ò		213 0	TURNAROUND TIME	COELT EDF	SPECIAL INSTRUCTIONS			12	F	12	15	E						thed b	thed b	thed b
-08-		IORAT		ADDRESS	≻		RARC	COE	ECIAL			aladara.			59885 1			<u>89888</u>		82220	1993-993	inquis	inquis	inquis
ſ,		LAB		ADI	CITY	TEL			SPE		LAB USE ONLY		Ч	5	4-	5						Rel	Rel	Rel

ورفور

Return to Contents


on the reverse side of the Greet Please note that pages 1 and 2 of 2 of our 1/Cs are printed

Page 12 of 13 1002



1 OF 1

SHIP TO: ATTN: SAMPLE RECEIVING CALSCIENCE ENVIRONMENTAL LABS 7440 LINCOLN WAY GARDEN GROVE CA 92841



REF 1: PM PKG ID 100666 REF 2: FROM URS CORP ANDREW HS 10.0.49 LP2844 21.08 10/2011

SEX NOTICE ON REVERSE regarding UPS terms, and notice of limitation of liability. Where allowed by law, shapper authorizes UPS to set as forwarding agent for export control and costons purpose. It reported incm the US is apport conflicts that the commodilies, including or otherware were exported from the US in accordance with the Export Administration Regulations. Direction contrast, to law is prohibited to law is prohibited to law is prohibited to the law is prohibi

• • • •

				Page	13 of 13
Calscience		RK ORDER #:	11 12		[n]
Environmental	WO	RK ORDER #:	- 2		ĽЬ
aboratories, inc.	SAMPLE REC	EIPT FOR	RM o	ooler _/	of /
CLIENT: <u>UPS</u>	-		DATE	12/1	4/11
TEMPERATURE: Thermome	ter ID: SC3 (Criteria: 0.0 °C	– 6.0 °C, not frozen	ı)		
Temperature <u>3.1</u>	°C - 0.3 °C (CF) = <u>2</u>	- <u>8</u> °C 🗵	Blank	□ Sample	•
Sample(s) outside temperat	ure criteria (PM/APM contact	ed by:).			
	ure criteria but received on ic		ay of samplii	ng.	
□ Received at ambient temp			•	-	
Ambient Temperature:				Initial:	12
	· · · · · · · · · · · · · · · · · · ·	<u>.</u>			
CUSTODY SEALS INTACT	•				
□ Cooler □	□ No (Not Intact)	Not Present	□ N/A	Initial	: <u>4</u>
□ Sample □	Do (Not Intact)	Not Present	,	Initial	:_ <u>pt</u>
SAMPLE CONDITION:			Yes	No	N/A
Chain-Of-Custody (COC) docu			/		
COC document(s) received co			. 12		
Collection date/time, matrix, an					
	lot relinquished.	•	4	-	_
Sampler's name indicated on C Sample container label(s) cons			1		
Sample container(s) intact and			/		
Proper containers and sufficier					
Analyses received within holding					
pH / Res. Chlorine / Diss. Sulfi					
Proper preservation noted on (
Unpreserved vials received f	-				
Volatile analysis container(s) fr	•	•••••			
Tedlar bag(s) free of condensa CONTAINER TYPE:	ation				Ø
Solid: □4ozCGJ □8ozCGJ	□16ozCGJ □Sleeve() □EnCores	s [®] ⊡Terra(Cores® 🗆	
Water: □VOA □VOAh □VO					
□500AGB □500AGJ □500/	*				
□250PB □250PBn ☑125PB	(-3)				
Air: □Tedlar [®] □Summa [®] Container: C: Clear A: Amber P: Plasti Preservative: h: HCL n: HNO ₃ na₂:Na₂S	Other: Trip Blac G: Glass J: Jar B: Bottle Z: Zip	ank Lot#: loc/Resealable Bag E:	Labeled/(Envelope F	Checked by: Reviewed by:	146

Return to Contents



WORK ORDER NUMBER: 11-12-1131

The difference is service



AIR SOIL WATER MARINE CHEMISTRY

Analytical Report For Client: URS Corporation Client Project Name: Barstow Perchlorate / 29403643 Attention: Roberto Pinon 915 Wilshire Blvd., Suite 700 Los Angeles, CA 90017-3437

Vikos Patel

Approved for release on 12/16/2011 by: Vikas Patel Project Manager



Calscience Environmental Laboratories certifies that the test results provided in this report meet all NELAC requirements for parameters for which accreditation is required or available. Any exceptions to NELAC requirements are noted in the case narrative. The original report of subcontracted analyses, if any, is provided herein, and follows the standard Calscience data package. The results in this analytical report are limited to the samples tested and any reproduction thereof must be made in its entirety. Note that the Chain-of-Custody Record and Sample Receipt Form are integral parts of this report.



ResultLink)

Email your PM)


40 Lincoln Way, Garden Grove, CA 92841-1432 🔹 TEL: (714) 895-5494 🔸 FAX: (714) 894-7501 🔹 www.calscience.com

Contents



Client Project Name: Barstow Perchlorate / 29403643 Work Order Number: 11-12-1131

1	Detections Summary	3
2	Client Sample Data	4 4 5
3	Quality Control Sample Data	6 6 8
4	Glossary of Terms and Qualifiers	10
5	Chain of Custody/Sample Receipt Form	11





Client: **URS** Corporation 915 Wilshire Blvd., Suite 700 Los Angeles, CA 90017-3437 Attn: Roberto Pinon

Work Order: 11-12-1131 Project name: Barstow Perchlorate / 29403643 12/15/11 10:00

DETECTIONS SUMMARY Client Sample ID Reporting Analyte Result Qualifiers Units Extraction Limit Method TW-13 Perchlorate 16 1.0 N/A ug/L EPA 331.0 (M)


Received:

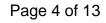
Subcontracted analyses, if any, are not included in this summary.

Return to Contents

*MDL is shown.

7440 Lincoln Way, Garden Grove, CA 92841-1427 · TEL:(714) 895-5494 · FAX: (714) 894-7501






S nelac #

URS Corporation			Date Re	ceived:				12/15/11
915 Wilshire Blvd., Suite 700			Work Order No: 11-12-1131					
Los Angeles, CA 90017-3437			Preparation: N/A					
			Method:				E	PA 314.0
Project: Barstow Perchlorate	/ 29403643						Pa	ige 1 of 1
Client Sample Number		Lab Sample Number	Date/Time Collected	Matrix	Instrument	Date Prepared	Date/Time Analyzed	QC Batch ID
TW-10		11-12-1131-1-A	12/14/11 09:50	Aqueous	IC 8	N/A	12/15/11 12:51	111215L01
Parameter	<u>Result</u>	DI	<u>DF</u>	Qual	<u>Units</u>			
Perchlorate	ND	<u>RL</u> 2.0	1	Quai	ug/L			
Perchiorale	ND	2.0	I		ug/L			
TW-12		11-12-1131-2-A	12/14/11 11:10	Aqueous	IC 8	N/A	12/15/11 13:06	111215L01
Berrandez	Decili	D	DE	0	11.20			
Parameter	<u>Result</u>	<u>RL</u>	<u>DF</u>	<u>Qual</u>	<u>Units</u>			
Perchlorate	ND	2.0	1		ug/L			
TW-11		11-12-1131-3-A	12/14/11 12:45	Aqueous	IC 8	N/A	12/15/11 13:20	111215L01
Parameter	<u>Result</u>	<u>RL</u>	<u>DF</u>	Qual	<u>Units</u>			
Perchlorate	ND	2.0	1		ug/L			
TW-14		11-12-1131-5-A	12/14/11	Aqueous	IC 8	N/A	12/15/11 13:35	111215L01
			15:55				13.35	
Parameter	<u>Result</u>	RL	DF	Qual	<u>Units</u>			
Perchlorate	ND	2.0	1		ug/L			
EB-121411		11-12-1131-6-A	12/14/11 16:00	Aqueous	IC 8	N/A	12/15/11 12:37	111215L01
Parameter	<u>Result</u>	<u>RL</u>	<u>DF</u>	<u>Qual</u>	<u>Units</u>			
Perchlorate	ND	2.0	1		ug/L			
		-			- 3-			
Method Blank		099-05-203-1,381	N/A	Aqueous	IC 8	N/A	12/15/11 11:54	111215L01
Parameter	<u>Result</u>	<u>RL</u>	<u>DF</u>	Qual	<u>Units</u>			
Perchlorate	ND	2.0	1	_	ug/L			

RL - Reporting Limit , DF - Dilution Factor , Qual - Qualifiers

Mulana



915 Wilshire Blvd., Suite 700

Los Angeles, CA 90017-3437

URS Corporation

Date Received:

Work Order No:

Preparation:

Method:



12/15/11 11-12-1131 N/A

EPA 331.0 (M)

Page 1 of 1

Project: Barstow Perchlorate / 29403643

Client Sample Number		Lab Sample Number	Date/Time Collected	Matrix	Instrument	Date Prepared	Date/Time Analyzed	QC Batch ID
TW-13		11-12-1131-4-A	12/14/11 14:45	Aqueous	LC/MS 1	12/16/11	12/16/11 11:06	111216L01
Parameter	<u>Result</u>	RL	<u>DF</u>	<u>Qual</u>	<u>Units</u>			
Perchlorate	16	1.0	1		ug/L			
Method Blank		099-12-420-37	N/A	Aqueous	LC/MS 1	12/16/11	12/16/11 10:47	111216L01
Parameter	<u>Result</u>	<u>RL</u>	DF	Qual	<u>Units</u>			
Perchlorate	ND	1.0	1		ug/L			

hM

IN ACCORD

ACCREDIT



URS Corporation	Date Received:	12/15/11
915 Wilshire Blvd., Suite 700	Work Order No:	11-12-1131
Los Angeles, CA 90017-3437	Preparation:	N/A
	Method:	EPA 314.0

Project Barstow Perchlorate / 29403643

Quality Control Sample ID	Matrix	Instrument		Date Prepared					ISD Batch umber
TW-11	Aqueous	IC 8	N/A		12/15/11	111215S01			
Parameter	SPIKE ADDED	MS %REC	MSD %REC	<u>%REC CL</u>	<u>RPD</u>	RPD CL	<u>Qualifiers</u>		
Perchlorate	50	97	97	80-120	1	0-15			

Return to Contents

RPD - Relative Percent Difference, CL - Control Limit

hM

7440 Lincoln Way, Garden Grove, CA 92841-1427 . TEL:(714) 895-5494 · FAX: (714) 894-7501

IN ACCORD

ACCREDIN



URS Corporation	Date Received:	12/15/11
915 Wilshire Blvd., Suite 700	Work Order No:	11-12-1131
Los Angeles, CA 90017-3437	Preparation:	N/A
	Method:	EPA 331.0 (M)

Project Barstow Perchlorate / 29403643

Quality Control Sample ID	Matrix		Date Instrument Prepared		Matrix Instrument Prepared Analyzed		Analyzed	N	ISD Batch umber
TW-13	Aqueous	LC/MS 1	12/1	6/11	12/16/11	111	216S01		
Parameter	SPIKE ADDED	MS %REC	MSD %REC	<u>%REC CL</u>	<u>RPD</u>	RPD CL	<u>Qualifiers</u>		
Perchlorate	10	86	84	80-120	1	0-15			

Return to Contents

RPD - Relative Percent Difference, CL - Control Limit

hM

7440 Lincoln Way, Garden Grove, CA 92841-1427 . TEL:(714) 895-5494 · FAX: (714) 894-7501





URS Corporation					
915 Wilshire Blvd., Suite 700					
Los Angeles, CA 90017-3437					

N/A
11-12-1131
N/A
EPA 314.0

Project: Barstow Perchlorate / 29403643

Quality Control Sample ID	Matrix	Instrument	Date Prepared	Date Analyzed		LCS/LCSD Batch Number	
099-05-203-1,381	Aqueous	IC 8	N/A	12/15/11		111215L01	
Parameter	SPIKE AD	DED LCS %REC	LCSD %REC	%REC CL	<u>RPD</u>	RPD CL	<u>Qualifiers</u>
Perchlorate	25	101	102	85-115	1	0-15	

RPD - Relative Percent Difference, CL - Control Limit

MM

7440 Lincoln Way, Garden Grove, CA 92841-1427 \cdot $\ \mbox{TEL:(714)}$ 895-5494 $\ \cdot$ FAX: (714) 894-7501

N/A

N/A





URS Corporation 915 Wilshire Blvd., Suite 700 Los Angeles, CA 90017-3437 Date Received: Work Order No: 11-12-1131 Preparation: Method: EPA 331.0 (M)

Project: Barstow Perchlorate / 29403643

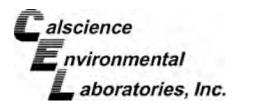
Quality Control Sample ID	Matrix	Instrument	Date Prepared	Date Analyzec	l	LCS/LCSD Batch Number	
099-12-420-37	Aqueous	LC/MS 1	12/16/11	12/16/11		111216L01	
Parameter	<u>SPIKE AD</u>	DDED LCS %REC	LCSD %REC	<u>%REC CL</u>	<u>RPD</u>	RPD CL	<u>Qualifiers</u>
Perchlorate	10	91	86	85-115	6	0-15	

RPD - Relative Percent Difference, CL - Control Limit

hM

7440 Lincoln Way, Garden Grove, CA 92841-1427 . TEL:(714) 895-5494 . FAX: (714) 894-7501

Return to Contents



hhu

Glossary of Terms and Qualifiers



Work Order Number: 11-12-1131

Qualifier	Definition
*	See applicable analysis comment.
<	Less than the indicated value.
>	Greater than the indicated value.
1	Surrogate compound recovery was out of control due to a required sample dilution.
I	Therefore, the sample data was reported without further clarification.
2	Surrogate compound recovery was out of control due to matrix interference. The
2	associated method blank surrogate spike compound was in control and, therefore, the
	sample data was reported without further clarification.
3	Recovery of the Matrix Spike (MS) or Matrix Spike Duplicate (MSD) compound was out
C C	of control due to matrix interference. The associated LCS and/or LCSD was in control
	and, therefore, the sample data was reported without further clarification.
4	The MS/MSD RPD was out of control due to matrix interference. The LCS/LCSD RPD
	was in control and, therefore, the sample data was reported without further clarification.
5	The PDS/PDSD or PES/PESD associated with this batch of samples was out of control
	due to a matrix interference effect. The associated batch LCS/LCSD was in control and,
	hence, the associated sample data was reported without further clarification.
6	Surrogate recovery below the acceptance limit.
7	Surrogate recovery above the acceptance limit.
В	Analyte was present in the associated method blank.
BU	Sample analyzed after holding time expired.
E	Concentration exceeds the calibration range.
ET	Sample was extracted past end of recommended max. holding time.
HD	The chromatographic pattern was inconsistent with the profile of the reference fuel
	standard.
HDH	The sample chromatographic pattern for TPH matches the chromatographic pattern of
	the specified standard but heavier hydrocarbons were also present (or detected).
HDL	The sample chromatographic pattern for TPH matches the chromatographic pattern of
1	the specified standard but lighter hydrocarbons were also present (or detected). Analyte was detected at a concentration below the reporting limit and above the
J	laboratory method detection limit. Reported value is estimated.
ME	LCS/LCSD Recovery Percentage is within Marginal Exceedance (ME) Control Limit
	range.
ND	Parameter not detected at the indicated reporting limit.
Q	Spike recovery and RPD control limits do not apply resulting from the parameter
-	concentration in the sample exceeding the spike concentration by a factor of four or
	greater.
SG	The sample extract was subjected to Silica Gel treatment prior to analysis.
Х	% Recovery and/or RPD out-of-range.
Z	Analyte presence was not confirmed by second column or GC/MS analysis.
	Solid - Unless otherwise indicated, solid sample data is reported on a wet weight basis, not corrected for % moisture. All QC results are reported on a wet weight basis. MPN - Most Probable Number

	Calscience Environmental Laboratories, Inc.	nvironm	ental L	.aborate	ories, Ir	<u>ດ</u>							CHAIN OF			UST	60	R	CUSTODY RECORD	ð	
	1100 1110 B	92841-1427	NorCal 5063 Co 5063 Co Concore (925) 66	NorCal Service Center 5063 Commercial Circle, 1 Concord, CA 94520-8577 (925) 689-9022	e, Suite H 77	<u> </u>	MO#/LA	BUSE	ALINO ONLY				Date	17/14/	1/1-	`ور ا		45 (BODDED)			
LABO	ABORATORY CLIENT: UPS	Corporation	50					ROJEC	T NAME	/ NUMBE	Щ-Ч	טמר טמר	20122400	2	P.O. NO.						
ADDRESS:	N SIP	Wilshine	BIND	Ste. 700			PROJECT CONTACT:	2 CONT	ICI LIN DORANC	200	2	Į į	2		SAMI	SAMPLER(S): (PRINT): (PRI	E .			
CIT∕	ĽĄ		STATE '		90017		Rober	.tº	Р. 1. А	Ç 0					Å	Andrew	2	Vigne	5		
Щ.	1 0077 9 2 61Z	E-MALL: FOR	Piren @ WRS	RS. COM						R	REQUESTED	IST I	· · •	ANALYSES	Γ	SES SES		> .			
TUR)	TURNAROUND TIME:] STANDARD		-	(4)	((
	JF GLOBAL				LOG CODE		FO-90)1				32)					·····	(9				
SPEC	SPECIAL INSTRUCTIONS: TREASE R	let aqueres samp	Sample's	settle.			0 (980-90) or (9 Prep (50					(9.812 10 () or (TO-1!		$\frac{0.1}{6.1}$		
			-		рә рәла	tered	סר 6RO סר 0RO סר (י		0928) 38TN	260) 260)	/ Terra Core	(0728)	(†808) se	310) or (827		9617 10 961	A41-OT) 20	(9) [TO-3]			
R		SAMF	SAMPLING			liə ble) H		8) sO() s00/		8) 280 8) 241		7] (IV)	οV - 1		1791 1791		
USE	SAMPLE (D · (A)	DATE	TIME	MATRIX OF CONT.	n	эiЯ						١S				ci	iA				
-	TW-120	iz/it/ui	0920	Aqueus 1	\times													4	\mathbf{z}		
Ы	T-1-2		1110	Aquark 1	\times														$\overline{\mathbf{x}}$		
m	1-2-1		1245	Reveauss i	X													$\overline{\gamma}$			
4	C1-12		itts	Aquees !	\times														X		
14	HI-ML		1555	Acress 1	\times													<u> </u>			
ف	EBJIZIHI		1600	Aquer 18	\times														\rightarrow		
· .				-																	
		-												_							
, i .																	- V	_			
																- Contraction of the local diversion of the l	Z	$\overline{}$			R
Reli	Relinquished by: (Signature)	1 110		-	Received by: (Signature/Affiliation)	Signatu	re/Affiliat	tion)							Date: 12//1	4 N)		90	age	age ₁
Relí	Relinquished by: (Signature)				Received by: (Signature/Affiliation)	Signatu	re/Affiliat	tion)						<u>م</u>	Date:			Time:			11 o
Reli	Relinquished by: (Signature)		(san)	12/12/11 PC	Received by: (Signature/Affiliation)	Signatu	re/Affiliat	(ion)	Ń					<u>ő</u> –	Date: 12/15/17	11		Time: 10	ime: o 2 ØD	115	f 13
		1	1		Krank													09/01	06/01/10 Revision	ision	1

ł/

DISTRIBUTION: White with final report, Green and Yellow to Client. Please note that pages 1 and 2 of 2 of our T/Cs are printed on the reverse side of the

reverse side of the _____nd Yellow copies respectively.

Page 12 of 13

Return to Co





ISH 13.00N E2844 21.5V 10/2011

			Page 13	of 13
	WORK ORDER #:	11-12	- / / 3	3 🖊
Laboratories, Inc.	RECEIPT FOR	RM c	ooler _/_ c	of /
			12/15/	
CLIENT: URS CORP		DAIE.	12/19/	<u> </u>
TEMPERATURE: Thermometer ID: SC3 (Criteria:		1		
Temperature°C - 0.3 °C (CF) =	<u> </u>	Blank	☐ Sample	
Sample(s) outside temperature criteria (PM/APM of the second s	contacted by:).			
□ Sample(s) outside temperature criteria but receive	d on ice/chilled on same da	y of samplin	g.	
□ Received at ambient temperature, placed on	ice for transport by Co	urier.		
Ambient Temperature:			Initial:	<u>pr</u>
CUSTODY SEALS INTACT:				.20
□ Cooler □ □ No (Not Int	•	□ N/A		
□ Sample □ □ No (Not Int	act)		Initial:	<u>n</u>
SAMPLE CONDITION:	· · · · · · · · · · · · · · · · · · ·	ſes	No N	I/A
Chain-Of-Custody (COC) document(s) received wit				
COC document(s) received complete	•			
Collection date/time, matrix, and/or # of containers logg				hanna
☐ No analysis requested. ☐ Not relinquished. ☐ N				-
Sampler's name indicated on COC		z		
Sample container label(s) consistent with COC		Ø		
Sample container(s) intact and good condition		· /		
Proper containers and sufficient volume for analyse	es requested	Z		
Analyses received within holding time		1		
pH / Res. Chlorine / Diss. Sulfide / Diss. Oxygen re	ceived within 24 hours			Ø
Proper preservation noted on COC or sample cont	ainer	d		
\Box Unpreserved vials received for Volatiles analysis				
Volatile analysis container(s) free of headspace				e
Tedlar bag(s) free of condensation				e
Solid: □4ozCGJ □8ozCGJ □16ozCGJ □Sle	eve () □EnCores	[®] □TerraC	ores [®] □	
Water: □VOA □VOAh □VOAna₂ □125AGB □	125AGB h □125AGB p	□1AGB □	I1AGB na₂ □1/	AGB s
□500AGB □500AGJ □500AGJs □250AGB [□250CGB □250CGB s]1PB na □500)PB
□250PB □250PBn 🖓125PB □125PB znna 🕅	00PJ □100PJ na₂ □	□		
Air: □Tedlar [®] □Summa [®] Other: □ T Container: C: Clear A: Amber P: Plastic G: Glass J: Jar B: Bottle			hecked by: eviewed by:	
Preservative: h: HCL n: HNO ₃ na ₂ :Na ₂ S ₂ O ₃ na: NaOH p: H_3 PO ₄ s: h				立

SOP T100_090 (12/06/11)

Return to Contents



WORK ORDER NUMBER: 11-12-1227

The difference is service



AIR SOIL WATER MARINE CHEMISTRY

Analytical Report For Client: URS Corporation Client Project Name: Barstow Perchlorate / 29403643 Attention: Roberto Pinon 915 Wilshire Blvd., Suite 700 Los Angeles, CA 90017-3437

Vikos Patel

Approved for release on 12/16/2011 by: Vikas Patel Project Manager



ResultLink)

Email your PM)

Calscience Environmental Laboratories certifies that the test results provided in this report meet all NELAC requirements for parameters for which accreditation is required or available. Any exceptions to NELAC requirements are noted in the case narrative. The original report of subcontracted analyses, if any, is provided herein, and follows the standard Calscience data package. The results in this analytical report are limited to the samples tested and any reproduction thereof must be made in its entirety. Note that the Chain-of-Custody Record and Sample Receipt Form are integral parts of this report.




40 Lincoln Way, Garden Grove, CA 92841-1432 • TEL: (714) 895-5494 • FAX: (714) 894-7501 • www.calscience.com

Contents



Client Project Name: Barstow Perchlorate / 29403643 Work Order Number: 11-12-1227

1	Detections Summary	3
2	Client Sample Data	4 4
3	Quality Control Sample Data 3.1 MS/MSD and/or Duplicate 3.1 MS/MSD and/or Duplicate 3.2 LCS/LCSD	5 5 6
4	Glossary of Terms and Qualifiers	7
5	Chain of Custody/Sample Receipt Form	8





Client: URS Corporation 915 Wilshire Blvd., Suite 700 Los Angeles, CA 90017-3437 Attn: Roberto Pinon Work Order:11-12-1227Project name:Barstow PeReceived:12/16/11 07

11-12-1227 Barstow Perchlorate / 29403643 12/16/11 07:50


DETECTIONS SUMMARY

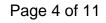
Client Sample ID Analyte	Result	Qualifiers	Reporting Limit	Units	Method	Extraction
TW-6						
Perchlorate	9700		1600	ug/L	EPA 314.0	N/A
TW-7						
Perchlorate	36		2.0	ug/L	EPA 314.0	N/A
TW-2						
Perchlorate	13000		800	ug/L	EPA 314.0	N/A

Subcontracted analyses, if any, are not included in this summary.

*MDL is shown.

7440 Lincoln Way, Garden Grove, CA 92841-1427 · TEL:(714) 895-5494 · FAX: (714) 894-7501





Soneac Marker

URS Corporation 915 Wilshire Blvd., Suite Los Angeles, CA 90017-3			Date Red Work Or Preparat	der No:				12/16/11 -12-1227 N/A
Project: Barstow Perchlo	rate / 2940364	13	Method:					PA 314.0 nge 1 of 1
Client Sample Number		Lab Sample Number	Date/Time Collected	Matrix	Instrument	Date Prepared	Date/Time Analyzed	QC Batch ID
TW-6		11-12-1227-1-A	12/15/11 09:00	Aqueous	IC 8	N/A	12/16/11 12:21	111216L01
<u>Parameter</u> Perchlorate	<u>Result</u> 9700	<u>RL</u> 1600	<u>DF</u> 800	Qual	<u>Units</u> ug/L			
TW-7		11-12-1227-2-A	12/15/11 11:10	Aqueous	IC 8	N/A	12/16/11 11:13	111216L01
<u>Parameter</u> Perchlorate	<u>Result</u> 36	<u>RL</u> 2.0	DF 1	<u>Qual</u>	<u>Units</u> ug/L			
TW-8		11-12-1227-3-A	12/15/11 12:50	Aqueous	IC 8	N/A	12/16/11 11:27	111216L01
<u>Parameter</u> Perchlorate	<u>Result</u> ND	<u>RL</u> 2.0	<u>DF</u> 1	Qual	<u>Units</u> ug/L			
TW-2		11-12-1227-4-A	12/15/11 14:55	Aqueous	IC 8	N/A	12/16/11 12:50	111216L01
<u>Parameter</u> Perchlorate	<u>Result</u> 13000	<u>RL</u> 800	<u>DF</u> 400	Qual	<u>Units</u> ug/L			
Method Blank		099-05-203-1,382	N/A	Aqueous	IC 8	N/A	12/16/11 10:15	111216L01
<u>Parameter</u> Perchlorate	<u>Result</u> ND	<u>RL</u> 2.0	<u>DF</u> 1	<u>Qual</u>	<u>Units</u> ug/L			

hu

IN ACCORD

ACCREDIT



URS Corporation	Date Received:	12/16/11
915 Wilshire Blvd., Suite 700	Work Order No:	11-12-1227
Los Angeles, CA 90017-3437	Preparation:	N/A
	Method:	EPA 314.0

Project Barstow Perchlorate / 29403643

Quality Control Sample ID	Matrix	Instrument		ate pared	Date Analyzed		ISD Batch umber
TW-8	Aqueous	IC 8	N	/A	12/16/11	111	216S01
Parameter	SPIKE ADDED	MS %REC	MSD %REC	<u>%REC CL</u>	<u>RPD</u>	RPD CL	<u>Qualifiers</u>
Perchlorate	50	100	97	80-120	3	0-15	

Return to Contents

RPD - Relative Percent Difference, CL - Control Limit

hM

7440 Lincoln Way, Garden Grove, CA 92841-1427 . TEL:(714) 895-5494 · FAX: (714) 894-7501

N/A





URS Corporation
915 Wilshire Blvd., Suite 700
Los Angeles, CA 90017-3437

Date Received:	N/A
Work Order No:	11-12-1227
Preparation:	N/A
Method:	EPA 314.0


Project: Barstow Perchlorate / 29403643

Quality Control Sample ID	Matrix	Instrument	Date Prepared	Date Analyzed		LCS/LCSD Batch Number	
099-05-203-1,382	Aqueous	IC 8	N/A	12/16/11		111216L01	
Parameter	SPIKE AD	DED_LCS %REC	LCSD %REC	<u>%REC CL</u>	<u>RPD</u>	RPD CL	Qualifiers
Perchlorate	25	99	100	85-115	1	0-15	

Return to Contents

RPD - Relative Percent Difference, CL - Control Limit

hM



LMM

Glossary of Terms and Qualifiers



Work Order Number: 11-12-1227

Qualifier	Definition
*	See applicable analysis comment.
<	Less than the indicated value.
	Greater than the indicated value.
> 1	
I	Surrogate compound recovery was out of control due to a required sample dilution. Therefore, the sample data was reported without further clarification.
2	Surrogate compound recovery was out of control due to matrix interference. The
2	associated method blank surrogate spike compound was in control and, therefore, the
	sample data was reported without further clarification.
3	Recovery of the Matrix Spike (MS) or Matrix Spike Duplicate (MSD) compound was out
	of control due to matrix interference. The associated LCS and/or LCSD was in control
	and, therefore, the sample data was reported without further clarification.
4	The MS/MSD RPD was out of control due to matrix interference. The LCS/LCSD RPD
	was in control and, therefore, the sample data was reported without further clarification.
5	The PDS/PDSD or PES/PESD associated with this batch of samples was out of control
	due to a matrix interference effect. The associated batch LCS/LCSD was in control and,
C	hence, the associated sample data was reported without further clarification.
6	Surrogate recovery below the acceptance limit.
7	Surrogate recovery above the acceptance limit.
В	Analyte was present in the associated method blank.
BU	Sample analyzed after holding time expired.
E	Concentration exceeds the calibration range.
ET	Sample was extracted past end of recommended max. holding time.
HD	The chromatographic pattern was inconsistent with the profile of the reference fuel standard.
HDH	The sample chromatographic pattern for TPH matches the chromatographic pattern of
וושח	the specified standard but heavier hydrocarbons were also present (or detected).
HDL	The sample chromatographic pattern for TPH matches the chromatographic pattern of
TID L	the specified standard but lighter hydrocarbons were also present (or detected).
J	Analyte was detected at a concentration below the reporting limit and above the
	laboratory method detection limit. Reported value is estimated.
ME	LCS/LCSD Recovery Percentage is within Marginal Exceedance (ME) Control Limit
	range.
ND	Parameter not detected at the indicated reporting limit.
Q	Spike recovery and RPD control limits do not apply resulting from the parameter
	concentration in the sample exceeding the spike concentration by a factor of four or
00	greater.
SG	The sample extract was subjected to Silica Gel treatment prior to analysis.
X	% Recovery and/or RPD out-of-range.
Z	Analyte presence was not confirmed by second column or GC/MS analysis.
	Solid - Unless otherwise indicated, solid sample data is reported on a wet weight basis, not
	corrected for % moisture. All QC results are reported on a wet weight basis.
	MPN - Most Probable Number

Return to Contents


	^		
	O Contente		
	Dotturn +		

Please note that pages 1 and 2 of 2 of our T/Cs are printed on the reverse side of the Green and Yellow copies respectively.

Calscience Environmental Laboratories,	invironm	ental L	aborato	vries, Inc.							CHAIN OF	N N N	Ц С	STC	YOO .	CUSTODY RECORD	0 2 2 0	
T440 Lincoln Way		NorCal S 5063 Cor	NorCal Service Center 5063 Commercial Circle, Suite H	Suite H	0W	1000	14 10 10	124		The set	Date	12/12/11	S/II			_		
Garden Grove, CA 92841-1427 (714) 895-5494	\ 92841-1427	Concord, CA 94 (925) 689-9022	CA 94520-857 -9022	1						1000000	Page			of				
LABORATORY CLIENT:	Caroon than				CLIE	NT PROJ	CLIENT PROJECT NAME / NUMBER:	E / NUN	BER:	-			P.O. NO.	.: 0				
1.5	Will Line Rhid	1 <1 = Z00	0	an gan th for for the first of the for the second state water and the second state of	<u>لم</u>	Barsters Perch	Perchlowate	Tero Tero		29403643	643		ICIVIO		CAMPA VOID REAL	Ĺ	******	
				GIF										<u> </u>		(
F		SIAIC CA		90017	200	Roberto	Pinon	_					Andrews	a (199	Vienc	ړ		
TEL. 213 9916 2200 1	E-MAIL: Roberto, 1	Riven QURS.	-	Com					gu	REQUESTED		NAI	ANALYSES		`			
TURNAROUND TIME:]48 HR 72 HR		STANDARD			((
COELT EDF GLOBAL ID				LOG CODE	1	t)			(<u></u>									
SPECIAL INSTRUCTIONS:	AND MALE AND	A DE	n a fan de fan fan de fan fan de fan fan fan de		1	36) or			b (203						GL-01	0^		
*Please	*Please allow aqueous before toking aliquet.	us sample wet.	samples to settle		(0-90) or (C6-C	.) o (0928	(090	Core Pre		(1	(0728)	(X747\01	210 991 T	-14A) or (7	$h1\xi$		***
	\			pə/	or GRC	סו DRC) BBTN			(0728)			.09) sis					
LAB USE ONLY SAMPLE ID	DATE	SAMPLING TIME	MATRIX OF CONT.	Unpres Preser	(g) H9T	(b) H9T) H9T		Oxygena VOCs (8		SVOCs	Pesticide PCBs (8	8) sANG	teM SST		HT - VOI	3571		
1 76-6	12/15/11	0900	Aquer	×							-					X		1
2 TW-7		1110	Aqueeus 1	X	ļ											X		1
3 tw-8		1250	Aqueerus 1	X												X		
4 TW-2	X	1455	Aquecuss 1	\times												X		
								$\left \right $										I
														\vdash				I
V	1														B			1
Relinquished by: (Signature)	L Vu			Received by: (Signature/Affiliation)	ture/Af	iliation)		-				Date Date	12/1	-	<u>}₹v</u>	55 55 55	-	Pag
Relinquished by: (Signature)	8			Received by: (Signature)	15	(filiation)		צו	$\left \mathcal{X} \right $			Date:	<u>و</u>	=	Ē	TIME TO	2	e 8 d
Relinquished by: (Signature)				Received by: (Signature/Affiliation)	ture/Af	iliation)						Date:				Time:		of 11
DISTRIBUTION: White with final report, Green and Yellow to Client.	final report, Green ar	nd Yellow to Clie	nt.												ŏ	06/01/10 Revision	Revision	1

Ĺ

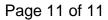
teturn to Co

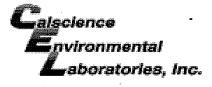


			Page 1	0 of 11
Calscience Environmental	WORK ORDER #:	11-12	2-12	27
Laboratories, Inc. SAMPLE	RECEIPT FOR	RM	Cooler <u>\</u>	_of__
CLIENT: UPS		DATE:		/11
TEMPERATURE: Thermometer ID: SC3 (Criteria:	0.0 °C – 6.0 °C, not frozen			
Temperature <u>2.</u> . <u>→</u> °C - 0.3 °C (CF) =		. /	□ Sample	
□ Sample(s) outside temperature criteria (PM/APM o				
□ Sample(s) outside temperature criteria but receive		av of sampli	ina	
Received at ambient temperature, placed on		• •	ing.	
Ambient Temperature:	ice for transport by con	uner.	Initial:	WB
CUSTODY SEALS INTACT:	/			
□ Cooler □ □ No (Not Int	act) 🗹 Not Present	□ N/A	Initial:	WB
□ Sample □ □ No (Not Int	act) 🖸 Not Present		Initial:	111/6
SAMPLE CONDITION:		Yes	No	N/A
Chain-Of-Custody (COC) document(s) received wit		/		
COC document(s) received complete	•••••••••••••••••••••••••••••••••••••••			
Collection date/time, matrix, and/or # of containers logg	ed in based on sample labels.			
☐ No analysis requested. ☐ Not relinquished. ☐ N	-			
Sampler's name indicated on COC		8		
Sample container label(s) consistent with COC		<i>•</i>	8	
Sample container(s) intact and good condition		/		
Proper containers and sufficient volume for analyse	•			
Analyses received within holding time				
pH / Res. Chlorine / Diss. Sulfide / Diss. Oxygen re				
Proper preservation noted on COC or sample cont				
Unpreserved vials received for Volatiles analysis Volatile analysis container(s) free of headspace			<u> </u>	
Tedlar bag(s) free of condensation				
CONTAINER TYPE:	•••••••••••••••••••••••••••••••••••••••			
Solid: □4ozCGJ □8ozCGJ □16ozCGJ □Sle	eve () □EnCores	® □Terra	Cores [®] □	
Water: □VOA □VOAh □VOAna₂ □125AGB □	125AGB h □125AGB p	□1AGB [∃1AGB na₂ □	1AGB s
□500AGB □500AGJ □500AGJs □250AGB [□250CGB □250CGB s	□1PB [□1PB na □5	00PB
□250PB □250PBn ☑125PB □125PB znna □1	00PJ □100PJ na₂ □	□		
Air: □Tedlar [®] □Summa [®] Other: □ The Container: C: Clear A: Amber P: Plastic G: Glass J: Jar B: Bottle Preservative: h: HCL n: HNO ₃ na ₂ :Na ₂ S ₂ O ₃ na: NaOH p: H ₃ PO ₄ s: H	Z: Ziploc/Resealable Bag E: E	Envelope F	Reviewed by:	¥

SOP T100_090 (12/06/11)

Return to Contents





٠.

WORK ORDER #: 11-12-12 2 3

SAMPLE ANOMALY FORM

SAMPLES - CONTAINERS & LABELS:	Comments:
□ Sample(s) NOT RECEIVED but listed on COC	(-2) SAMPLING DATE 15 12/14/1
□ Sample(s) received but NOT LISTED on COC	TIME MATCHED!
Holding time expired – list sample ID(s) and test	
Insufficient quantities for analysis – list test	·
□ Improper container(s) used – list test	
Improper preservative used – list test	
□ No preservative noted on COC or label – list test & notify lab	
Sample labels illegible – note test/container type	
Sample label(s) do not match COC – Note in comments	
Sample ID	
Date and/or Time Collected	
Project Information	
☐ # of Container(s)	
□ Analysis	
Sample container(s) compromised – Note in comments	
Water present in sample container	· · · · · · · · · · · · · · · · · · ·
Broken	
Sample container(s) not labeled	د -
Air sample container(s) compromised – Note in comments	
Flat	
□ Very low in volume	
Leaking (Not transferred - duplicate bag submitted)	
Leaking (transferred into Calscience Tedlar [®] Bag*)	
Leaking (transferred into Client's Tedlar [®] Bag*)	
Other:	

HEADSPACE – Containers with Bubble > 6mm or $\frac{1}{4}$ inch:

Sample #	Container ID(s)	# of Vials Received	Sample #	Container ID(s)	# of Vials Received	Sample #	Container ID(s)	# of Cont. received	Analysis
Commen	ts:				•	-		2	

*Transferred at Client's request.

Initial / Date: 00 12 /1/11



WORK ORDER NUMBER: 11-12-1370

The difference is service



AIR SOIL WATER MARINE CHEMISTRY

Analytical Report For Client: URS Corporation Client Project Name: Barstow Perchlorate / 29403643 Attention: Roberto Pinon 915 Wilshire Blvd., Suite 700 Los Angeles, CA 90017-3437

Vikos Patel

Approved for release on 12/19/2011 by: Vikas Patel Project Manager



ResultLink)

Email your PM)

Calscience Environmental Laboratories certifies that the test results provided in this report meet all NELAC requirements for parameters for which accreditation is required or available. Any exceptions to NELAC requirements are noted in the case narrative. The original report of subcontracted analyses, if any, is provided herein, and follows the standard Calscience data package. The results in this analytical report are limited to the samples tested and any reproduction thereof must be made in its entirety. Note that the Chain-of-Custody Record and Sample Receipt Form are integral parts of this report.




40 Lincoln Way, Garden Grove, CA 92841-1432 • TEL: (714) 895-5494 • FAX: (714) 894-7501 • www.calscience.com

Contents



Client Project Name: Barstow Perchlorate / 29403643 Work Order Number: 11-12-1370

1	Detections Summary	3
2	Client Sample Data	4 4
3	Quality Control Sample Data 3.1 MS/MSD and/or Duplicate 3.1 MS/MSD and/or Duplicate 3.2 LCS/LCSD	6 6 7
4	Glossary of Terms and Qualifiers	8
5	Chain of Custody/Sample Receipt Form	9





Client: URS Corporation 915 Wilshire Blvd., Suite 700 Los Angeles, CA 90017-3437 Attn: Roberto Pinon Work Order:11-12Project name:BarsReceived:12/12


11-12-1370 Barstow Perchlorate / 29403643 12/17/11 08:30

	DETEC	TIONS SU	MMARY			
Client Sample ID Analyte	Result	Qualifiers	Reporting Limit	Units	Method	Extraction
TW-17						
Perchlorate	4.5		2.0	ug/L	EPA 314.0	N/A

Subcontracted analyses, if any, are not included in this summary.

*MDL is shown.

7440 Lincoln Way, Garden Grove, CA 92841-1427 · TEL:(714) 895-5494 · FAX: (714) 894-7501




Page 4 of 11

*nelao

URS Corporation			Date Re	ceived:				12/17/11
915 Wilshire Blvd., Suite 700			Work Or	der No:			11	-12-1370
Los Angeles, CA 90017-3437	7		Preparat	ion:				N/A
			Method:				E	PA 314.0
Project: Barstow Perchlorate	/ 29403643						Pa	ige 1 of 2
Client Sample Number		Lab Sample Number	Date/Time Collected	Matrix	Instrument	Date Prepared	Date/Time Analyzed	QC Batch ID
TW-17		11-12-1370-1-A	12/15/11 16:45	Aqueous	IC 8	N/A	12/17/11 11:48	111217L01
Parameter	Result	<u>RL</u>	<u>DF</u>	<u>Qual</u>	<u>Units</u>			
Perchlorate	4.5	2.0	1		ug/L			
EB-121511		11-12-1370-2-A	12/15/11 16:55	Aqueous	IC 8	N/A	12/17/11 11:19	111217L01
Parameter	Result	<u>RL</u>	<u>DF</u>	<u>Qual</u>	<u>Units</u>			
Perchlorate	ND	2.0	1		ug/L			
TW-18		11-12-1370-3-A	12/16/11 08:45	Aqueous	IC 8	N/A	12/17/11 12:03	111217L01
Parameter	Result	RL	DF	Qual	Linite			
Perchlorate	ND	2.0	<u>DF</u> 1	Quai	<u>Units</u> ug/L			
reichiolale		2.0	ı		ug/L			
TW-19		11-12-1370-4-A	12/16/11 09:50	Aqueous	IC 8	N/A	12/17/11 12:17	111217L01
Desembles	Deput		DE	Qual	Linita			
Parameter Parahlarata	<u>Result</u> ND	<u>RL</u> 2.0	<u>DF</u> 1	<u>Qual</u>	<u>Units</u> ug/L			
Perchlorate	ND	2.0	I		ug/L			
TW-16		11-12-1370-5-A	12/16/11 11:15	Aqueous	IC 8	N/A	12/17/11 12:31	111217L01
Parameter	Result	<u>RL</u>	<u>DF</u>	<u>Qual</u>	<u>Units</u>			
Perchlorate	ND	2.0	1	<u>a uu</u>	ug/L			
					~y, _			
TW-15		11-12-1370-6-A	12/16/11 13:00	Aqueous	IC 8	N/A	12/17/11 12:46	111217L01
Parameter	<u>Result</u>	<u>RL</u>	<u>DF</u>	<u>Qual</u>	<u>Units</u>			
Perchlorate	ND	2.0	1		ug/L			
					-			

 $\label{eq:RL-Reporting Limit} RL - Reporting Limit \ , \qquad DF - Dilution Factor \ , \qquad Qual - Qualifiers$

hM





URS Corporation			Date Re	ceived:				12/17/11
915 Wilshire Blvd., Suite	700		Work Or	der No:			11	-12-1370
Los Angeles, CA 90017-	3437		Preparat	ion:				N/A
-			Method:				E	PA 314.0
Project: Barstow Perchle	orate / 2940364	3					Pa	ige 2 of 2
Client Sample Number		Lab Sample Number	Date/Time Collected	Matrix	Instrument	Date Prepared	Date/Time Analyzed	QC Batch ID
EB-121611		11-12-1370-7-A	12/16/11 13:10	Aqueous	IC 8	N/A	12/17/11 11:34	111217L01
Parameter	<u>Result</u>	<u>RL</u>	<u>DF</u>	Qual	<u>Units</u>			
Perchlorate	ND	2.0	1		ug/L			
Method Blank		099-05-203-1,383	N/A	Aqueous	IC 8	N/A	12/17/11 10:36	111217L01
Parameter	<u>Result</u>	<u>RL</u>	DF	Qual	<u>Units</u>			

1

ug/L

RL - Reporting Limit , DF - Dilution Factor , Qual - Qualifiers

ND

2.0

Mulhan

Perchlorate

7440 Lincoln Way, Garden Grove, CA 92841-1427 · TEL:(714) 895-5494 · FAX: (714) 894-7501

IN ACCORD

ACCREDIT



URS Corporation	Date Received:	12/17/11
915 Wilshire Blvd., Suite 700	Work Order No:	11-12-1370
Los Angeles, CA 90017-3437	Preparation:	N/A
	Method:	EPA 314.0

Project Barstow Perchlorate / 29403643

Quality Control Sample ID	Matrix	Instrument		ate pared	Date Analyzed		ISD Batch umber
TW-18	Aqueous	IC 8	N	/Α	12/17/11	111	217S01
Parameter	SPIKE ADDED	MS %REC	MSD %REC	<u>%REC CL</u>	<u>RPD</u>	RPD CL	<u>Qualifiers</u>
Perchlorate	50	96	94	80-120	2	0-15	

RPD - Relative Percent Difference, CL - Control Limit

hM

7440 Lincoln Way, Garden Grove, CA 92841-1427 . TEL:(714) 895-5494 · FAX: (714) 894-7501

N/A





URS Corporation
915 Wilshire Blvd., Suite 700
Los Angeles, CA 90017-3437

N/A
11-12-1370
N/A
EPA 314.0

Project: Barstow Perchlorate / 29403643


Quality Control Sample ID	Matrix	Instrument	Date Prepared	Date Analyzed		LCS/LCSD Batch Number	
099-05-203-1,383	Aqueous	IC 8	N/A	12/17/11		111217L01	
Parameter	SPIKE AD	DED_LCS %REC	LCSD %REC	<u>%REC CL</u>	<u>RPD</u>	RPD CL	Qualifiers
Perchlorate	25	99	98	85-115	1	0-15	

RPD - Relative Percent Difference, CL - Control Limit

hM

7440 Lincoln Way, Garden Grove, CA 92841-1427 \cdot $\ \mbox{TEL:(714)}$ 895-5494 $\ \cdot$ FAX: (714) 894-7501

Return to Contents



LMM

Glossary of Terms and Qualifiers



Work Order Number: 11-12-1370

<u>Qualifier</u>	Definition
*	See applicable analysis comment.
<	Less than the indicated value.
>	Greater than the indicated value.
1	Surrogate compound recovery was out of control due to a required sample dilution.
	Therefore, the sample data was reported without further clarification.
2	Surrogate compound recovery was out of control due to matrix interference. The
	associated method blank surrogate spike compound was in control and, therefore, the
	sample data was reported without further clarification.
3	Recovery of the Matrix Spike (MS) or Matrix Spike Duplicate (MSD) compound was out
	of control due to matrix interference. The associated LCS and/or LCSD was in control
Λ	and, therefore, the sample data was reported without further clarification.
4	The MS/MSD RPD was out of control due to matrix interference. The LCS/LCSD RPD was in control and, therefore, the sample data was reported without further clarification.
5	The PDS/PDSD or PES/PESD associated with this batch of samples was out of control
0	due to a matrix interference effect. The associated batch LCS/LCSD was in control and,
	hence, the associated sample data was reported without further clarification.
6	Surrogate recovery below the acceptance limit.
7	Surrogate recovery above the acceptance limit.
В	Analyte was present in the associated method blank.
BU	Sample analyzed after holding time expired.
E	Concentration exceeds the calibration range.
ET	Sample was extracted past end of recommended max. holding time.
HD	The chromatographic pattern was inconsistent with the profile of the reference fuel
	standard.
HDH	The sample chromatographic pattern for TPH matches the chromatographic pattern of
	the specified standard but heavier hydrocarbons were also present (or detected).
HDL	The sample chromatographic pattern for TPH matches the chromatographic pattern of
J	the specified standard but lighter hydrocarbons were also present (or detected). Analyte was detected at a concentration below the reporting limit and above the
J	laboratory method detection limit. Reported value is estimated.
ME	LCS/LCSD Recovery Percentage is within Marginal Exceedance (ME) Control Limit
ND	Parameter not detected at the indicated reporting limit.
Q	Spike recovery and RPD control limits do not apply resulting from the parameter
	concentration in the sample exceeding the spike concentration by a factor of four or
	greater.
SG	The sample extract was subjected to Silica Gel treatment prior to analysis.
Х	% Recovery and/or RPD out-of-range.
Z	Analyte presence was not confirmed by second column or GC/MS analysis.
	Solid - Unless otherwise indicated, solid sample data is reported on a wet weight basis, not
	corrected for % moisture. All QC results are reported on a wet weight basis.
	MPN - Most Probable Number

1		
	Return to Contents	

Please note that pages 1 and 2 of 2 of our T/Cs are printed on the reverse side of the Green and Yellow copies respectively.

Calscience Environmental Laboratories, Inc	Environm	ental Labora	tories, Inc.					0		С	SUS:	USTOD) \$12/16	X RE	CHAIN OF CUSTODY RECORD
Garden Grove, CA 92841-1427 (714) 895-5494	y 2A 92841-1427	5063 Commercial Circle, Suite H Concord, CA 94520-8577 (925) 689-9022	ircle, Suite H -8577					Page_			1 1			
DRY CLIENT: URS	Cerperation	5		CLIENT PF	μũ	ae / Nume 1 1	l		0	<u>а</u> 0.4	P.O. NO.:			
ADDRESS: 915 Wilshine	Ishine Blud	V '		PROJECT CO	1z	<u>rechlorate</u>		54950447	5	SAI	SAMPLER(S): (PRINT)	(S): (PF	(TNI)	
CITY LA		1	gool Flool	Roberto	o Piñen	Ś				Å	Andrew	7	Vigne	,
TEL: 213 99 6 2200	E-MAIL Roberto.	. Piñon @ URS. com	con			R M	REQUESTED	STEI		ANALYSES	SES		þ	
TURNAROUND TIME:	48 HR72 HR	HR STANDARD		(†	(
			LOG CODE	40-90) i			(98					(
SPECIAL INSTRUCTIONS: 7160-5	Please allow agreeves	tours soundtes t	, a	no (969-93) n		(0	ore Prep (503				[9.812 or 218.6]	AP) or (A P		0.116
			erved ltered	סו GRO מ סו DRO מ	28) 38 TM	1260) 1260) 1260		(0128) (1808) se	(280	310) or (8 310) or (8 315 (6010		-1-OT) 20	OT] (9) H	Ma
LAB SAMPLE ID	SAMF	MATRIX	reser		PH (8) sOO S) sOO		esticide	8) s 80			ir - VO		asr
4	DATE	TIME							d			A		1
2 58-121511	11/21/21	1(c) Active is											뛰	
1-	12/16/11												\uparrow	
4 TW-19			X										\succ	
5 TW-16		1115 Aquean	×										Γ	
6 TW-15		1300 Aqueens	X											
7 EB-121611		1310 Apresides	XI					ļ						
		-												
													-Ę	
	1. 11													
Relinquished by: (Signature)	the Vier		Received by: (Signature/Affiliation)	ure/Affiliatio	(L					Date July	×		ju ju	6
Relinquished by: (Signature)		5 0427	Received by: (Signature/Affiliation)	ure/Affiliatio	র।					Date; Z//1			Time: 08	30
Relinquished by: (Signature)			Received by: (Signature/Affiliation)	ure/Affiliatio	(u					Date:	4		Time:	
DISTRIBUTION: White with final report, Green and Yellow to Client.	i final report, Green ar	nd Yellow to Client.	_									1	06/01/	06/01/10 Revision

N

Page 9 of 11

Page 10 of 11



			Pa	age 11 of 11
Environmental	WOI	RK ORDER #: 11	-12-🔲	370
A-aboratories, inc.	SAMPLE REC	CEIPT FORM	Cooler	of
CLIENT: UPS			те: <u>12</u> /	/17/11
TEMPERATURE: Thermometer	er ID: SC3 (Criteria: 0.0 °C			
Temperature <u>2.0</u> °	·		nk 🗌 San	nple
□ Sample(s) outside temperatur				
Sample(s) outside temperature			ampling.	
□ Received at ambient tempe				
Ambient Temperature:	□ Filter		In	itial: γU
CUSTODY SEALS INTACT:				300
Cooler	_ D No (Not Intact)	· · ·		itial: $\frac{\gamma C}{\gamma C}$
□ Sample □	_ □ No (Not Intact)	D Not Present	In	iitial: <u>KM</u>
SAMPLE CONDITION:		Yes	No	N/A
Chain-Of-Custody (COC) docun	nent(s) received with sar			
COC document(s) received com			Ľ	
\angle Collection date/time, matrix, and			/—	
□ No analysis requested. □ No				:
Sampler's name indicated on Co	· · · · ·			
Sample container label(s) consi	,	,		
Sample container(s) intact and		, , , , , , , , , , , , , , , , , , ,		
Proper containers and sufficient				
Analyses received within holding	g time	Ø		
pH / Res. Chlorine / Diss. Sulfid	e / Diss. Oxygen receive	d within 24 hours… 🗆		Ø
Proper preservation noted on C	OC or sample container.	Þ		
Unpreserved vials received for	r Volatiles analysis			
Volatile analysis container(s) fre	e of headspace	🛛		Ø
Tedlar bag(s) free of condensat CONTAINER TYPE:	ion			Ø
Solid: 40zCGJ 80zCGJ	□16ozCGJ □Sleeve ()	FerraCores [®]	□
Water: DVOA DVOAh DVOA	\na₂ □125AGB □125A	GBh □125AGBp □1A	GB □1AGBr	1a₂ □1AGBs
□500AGB □500AGJ □500A	GJs □250AGB □250	CGB □250CGBs □1	PB □1PB na	I □500PB
□250PB □250PBn Ø125PB	□125PBznna □100PJ	□100PJ na₂ □		
Air: □Tedlar [®] □Summa [®] O				by: <u>КМ</u>
Container: C: Clear A: Amber P: Plastic Preservative: h: HCL n: HNO ₃ na ₂ :Na ₂ S ₂ C				d by: <u> </u>

SOP T100_090 (12/06/11)

Return to Contents



Supplemental Report 1

Additional requested analyses have been added to the original report.

WORK ORDER NUMBER: 11-12-1370

The difference is service



AIR SOIL WATER MARINE CHEMISTRY

Analytical Report For Client: URS Corporation Client Project Name: Barstow Perchlorate / 29403643 Attention: Roberto Pinon 915 Wilshire Blvd., Suite 700 Los Angeles, CA 90017-3437

Vikas Patel

Approved for release on 01/3/2012 by: Vikas Patel Project Manager



ResultLink)

Email your PM >

Calscience Environmental Laboratories certifies that the test results provided in this report meet all NELAC requirements for parameters for which accreditation is required or available. Any exceptions to NELAC requirements are noted in the case narrative. The original report of subcontracted analyses, if any, is provided herein, and follows the standard Calscience data package. The results in this analytical report are limited to the samples tested and any reproduction thereof must be made in its entirety. Note that the Chain-of-Custody Record and Sample Receipt Form are integral parts of this report.




40 Lincoln Way, Garden Grove, CA 92841-1432 🔹 TEL: (714) 895-5494 🔹 FAX: (714) 894-7501 🔹 www.calscience.com

Contents



Client Project Name: Barstow Perchlorate / 29403643 Work Order Number: 11-12-1370

1	Detections Summary	3
2	Client Sample Data	4 4 6
3	Quality Control Sample Data	7 7 9
4	Glossary of Terms and Qualifiers	11
5	Chain of Custody/Sample Receipt Form	12





Client: URS Corporation 915 Wilshire Blvd., Suite 700 Los Angeles, CA 90017-3437 Attn: Roberto Pinon 11-12-1370 Barstow Perchlorate / 29403643 12/17/11 08:30

DETECTIONS SUMMARY							
Client Sample ID Analyte Result Qualifiers Limit Units Method Extraction							
Analyte				•••••			
TW-17							
Perchlorate	4.5		2.0	ug/L	EPA 314.0	N/A	
Perchlorate	7.4		1.0	ug/L	EPA 331.0 (M)	N/A	


Work Order:

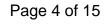
Project name:

Received:

Subcontracted analyses, if any, are not included in this summary.

*MDL is shown.








URS Corporation			Date Re					12/17/11
915 Wilshire Blvd., Suite			Work Or				11	-12-1370
Los Angeles, CA 90017	-3437		Preparat Method:	.1011.			F	N/A PA 314.0
			Method.				-	17,014.0
Project: Barstow Perch	lorate / 2940364	3					Pa	ige 1 of 2
Client Sample Number		Lab Sample Number	Date/Time Collected	Matrix	Instrument	Date Prepared	Date/Time Analyzed	QC Batch ID
TW-17		11-12-1370-1-A	12/15/11 16:45	Aqueous	IC 8	N/A	12/17/11 11:48	111217L01
Parameter	Result	<u>RL</u>	DE	<u>Qual</u>	<u>Units</u>			
Perchlorate	4.5	2.0	1		ug/L			
EB-121511		11-12-1370-2-A	12/15/11 16:55	Aqueous	IC 8	N/A	12/17/11 11:19	111217L01
Parameter	Result	<u>RL</u>	<u>DF</u>	Qual	<u>Units</u>			
Perchlorate	ND	2.0	1		ug/L			
TW-18		11-12-1370-3-A	12/16/11 08:45	Aqueous	IC 8	N/A	12/17/11 12:03	111217L01
Parameter	Result	<u>RL</u>	<u>DF</u>	Qual	<u>Units</u>			
Perchlorate	ND	2.0	1		ug/L			
TW-19		11-12-1370-4-A	12/16/11 09:50	Aqueous	IC 8	N/A	12/17/11 12:17	111217L01
Parameter	Result	<u>RL</u>	DE	Qual	<u>Units</u>			
Perchlorate	ND	2.0	1		ug/L			
TW-16		11-12-1370-5-A	12/16/11 11:15	Aqueous	IC 8	N/A	12/17/11 12:31	111217L01
Parameter	<u>Result</u>	<u>RL</u>	DF	<u>Qual</u>	<u>Units</u>			
Perchlorate	ND	2.0	1		ug/L			
TW-15		11-12-1370-6-A	12/16/11 13:00	Aqueous	IC 8	N/A	12/17/11 12:46	111217L01
Parameter	<u>Result</u>	<u>RL</u>	DE	Qual	<u>Units</u>			
Perchlorate	ND	2.0	1		ug/L			

 $\label{eq:RL-Reporting Limit} RL - Reporting Limit \ , \qquad DF - Dilution Factor \ , \qquad Qual - Qualifiers$

hM






Page 5 of 15

URS Corporation			Date Re	ceived:				12/17/11
915 Wilshire Blvd., Suite 7	00		Work Or	der No:			11	-12-1370
Los Angeles, CA 90017-34	137		Preparat	tion:				N/A
-			Method:				E	PA 314.0
Project: Barstow Perchlor	ate / 29403643	3					Pa	age 2 of 2
Client Sample Number		Lab Sample Number	Date/Time Collected	Matrix	Instrument	Date Prepared	Date/Time Analyzed	QC Batch ID
EB-121611		11-12-1370-7-A	12/16/11 13:10	Aqueous	IC 8	N/A	12/17/11 11:34	111217L01
Parameter	<u>Result</u>	<u>RL</u>	<u>DF</u>	<u>Qual</u>	<u>Units</u>			
Perchlorate	ND	2.0	1		ug/L			
Method Blank		099-05-203-1,383	N/A	Aqueous	IC 8	N/A	12/17/11 10:36	111217L01
Parameter	Result	<u>RL</u>	<u>DF</u>	<u>Qual</u>	<u>Units</u>			
Perchlorate	ND	2.0	1		ug/L			

RL - Reporting Limit , DF - Dilution Factor , Qual - Qualifiers

Mulhan





Page 1 of 1

URS Corporation 915 Wilshire Blvd., Suite 700 Los Angeles, CA 90017-3437 Date Received: 12/17/11 Work Order No: 11-12-1370 Preparation: N/A Method: EPA 331.0 (M)

Project: Barstow Perchlorate / 29403643

Client Sample Number		Lab Sample Number	Date/Time Collected	Matrix	Instrument	Date Prepared	Date/Time Analyzed	QC Batch ID
TW-17		11-12-1370-1-A	12/15/11 16:45	Aqueous	LC/MS 1	12/21/11	12/21/11 17:32	111221L01A
Parameter	Result	<u>RL</u>	<u>DF</u>	<u>Qual</u>	<u>Units</u>			
Perchlorate	7.4	1.0	1		ug/L			
Method Blank		099-12-420-38	N/A	Aqueous	LC/MS 1	01/01/95	12/21/11 15:34	111221L01A
Parameter	<u>Result</u>	<u>RL</u>	<u>DF</u>	Qual	<u>Units</u>			
Perchlorate	ND	1.0	1		ug/L			



IN ACCORD

ACCREDIT



URS Corporation 915 Wilshire Blvd., Suite 700	Date Received: Work Order No:	12/17/11 11-12-1370
Los Angeles, CA 90017-3437	Preparation:	N/A
	Method:	EPA 314.0

Project Barstow Perchlorate / 29403643

Quality Control Sample ID	Matrix	Instrument	Date Prepared		Date Analyzed		ISD Batch umber
TW-18	Aqueous	IC 8	N	/Α	12/17/11	111	217S01
Parameter	SPIKE ADDED	MS %REC	MSD %REC	<u>%REC CL</u>	<u>RPD</u>	RPD CL	<u>Qualifiers</u>
Perchlorate	50	96	94	80-120	2	0-15	

RPD - Relative Percent Difference, CL - Control Limit

hM

IN ACCORD

ACCREDIN



URS Corporation	Date Received: Work Order No:	12/17/11 11-12-1370
915 Wilshire Blvd., Suite 700 Los Angeles, CA 90017-3437	Preparation:	N/A
	Method:	EPA 6850

Project Barstow Perchlorate / 29403643

Quality Control Sample ID	Matrix	Instrument		Date Prepared		MS/MSD Bat d Number	
11-12-1441-1	Aqueous	LC/MS 1	12/2	1/11	12/21/11	111	221S01
Parameter	SPIKE ADDED	MS %REC	MSD %REC	<u>%REC CL</u>	<u>RPD</u>	RPD CL	<u>Qualifiers</u>
Perchlorate	10	82	81	80-120	0	0-15	

Return to Contents

RPD - Relative Percent Difference, CL - Control Limit

hM

N/A





URS Corporation				
915 Wilshire Blvd., Suite 700				
Los Angeles, CA 90017-3437				

Date Received:	N/A
Work Order No:	11-12-1370
Preparation:	N/A
Method:	EPA 314.0
Preparation:	N/A

Project: Barstow Perchlorate / 29403643

Quality Control Sample ID	Matrix	Instrument	Date Prepared	Date Analyzed		LCS/LCSD Batch Number	
099-05-203-1,383	Aqueous	IC 8	N/A	12/17/11		111217L01	
Parameter	SPIKE AD	DED_LCS %REC	LCSD %REC	%REC CL	<u>RPD</u>	RPD CL	<u>Qualifiers</u>
Perchlorate	25	99	98	85-115	1	0-15	

RPD - Relative Percent Difference, CL - Control Limit

hM

N/A





URS Corporation
915 Wilshire Blvd., Suite 700
Los Angeles, CA 90017-3437

Date Received:	N/A
Work Order No:	11-12-1370
Preparation:	N/A
Method:	EPA 331.0 (M)

Project: Barstow Perchlorate / 29403643

Quality Control Sample ID	Matrix	Instrument	Date Prepared	Date Analyzed	1	LCS/LCSD Batch Number	
099-12-420-38	Aqueous	LC/MS 1	01/01/95	12/21/11		111221L01A	
Parameter	<u>SPIKE AI</u>	DDED_LCS %REC	LCSD %REC	%REC CL	<u>RPD</u>	RPD CL	<u>Qualifiers</u>
Perchlorate	10	90	92	85-115	2	0-15	

Return to Contents

RPD - Relative Percent Difference, CL - Control Limit

hM

7440 Lincoln Way, Garden Grove, CA 92841-1427 \cdot $\ \mbox{TEL:(714)}$ 895-5494 $\ \cdot$ FAX: (714) 894-7501

Return to Contents



hmm

Glossary of Terms and Qualifiers



Work Order Number: 11-12-1370

<u>Qualifier</u>	Definition
<u>Quaimer</u> *	See applicable analysis comment.
<	Less than the indicated value.
	Greater than the indicated value.
>	
1	Surrogate compound recovery was out of control due to a required sample dilution. Therefore, the sample data was reported without further clarification.
2	Surrogate compound recovery was out of control due to matrix interference. The
Z	associated method blank surrogate spike compound was in control and, therefore, the
	sample data was reported without further clarification.
3	Recovery of the Matrix Spike (MS) or Matrix Spike Duplicate (MSD) compound was out
-	of control due to matrix interference. The associated LCS and/or LCSD was in control
	and, therefore, the sample data was reported without further clarification.
4	The MS/MSD RPD was out of control due to matrix interference. The LCS/LCSD RPD
	was in control and, therefore, the sample data was reported without further clarification.
5	The PDS/PDSD or PES/PESD associated with this batch of samples was out of control
	due to a matrix interference effect. The associated batch LCS/LCSD was in control and,
•	hence, the associated sample data was reported without further clarification.
6	Surrogate recovery below the acceptance limit.
7	Surrogate recovery above the acceptance limit.
В	Analyte was present in the associated method blank.
BU	Sample analyzed after holding time expired.
E	Concentration exceeds the calibration range.
ET	Sample was extracted past end of recommended max. holding time.
HD	The chromatographic pattern was inconsistent with the profile of the reference fuel
	standard.
HDH	The sample chromatographic pattern for TPH matches the chromatographic pattern of
HDL	the specified standard but heavier hydrocarbons were also present (or detected).
HUL	The sample chromatographic pattern for TPH matches the chromatographic pattern of the specified standard but lighter hydrocarbons were also present (or detected).
J	Analyte was detected at a concentration below the reporting limit and above the
0	laboratory method detection limit. Reported value is estimated.
ME	LCS/LCSD Recovery Percentage is within Marginal Exceedance (ME) Control Limit
	range.
ND	Parameter not detected at the indicated reporting limit.
Q	Spike recovery and RPD control limits do not apply resulting from the parameter
	concentration in the sample exceeding the spike concentration by a factor of four or
	greater.
SG	The sample extract was subjected to Silica Gel treatment prior to analysis.
Х	% Recovery and/or RPD out-of-range.
Z	Analyte presence was not confirmed by second column or GC/MS analysis.
	Solid - Unless otherwise indicated, solid sample data is reported on a wet weight basis, not corrected for % moisture. All QC results are reported on a wet weight basis. MPN - Most Probable Number

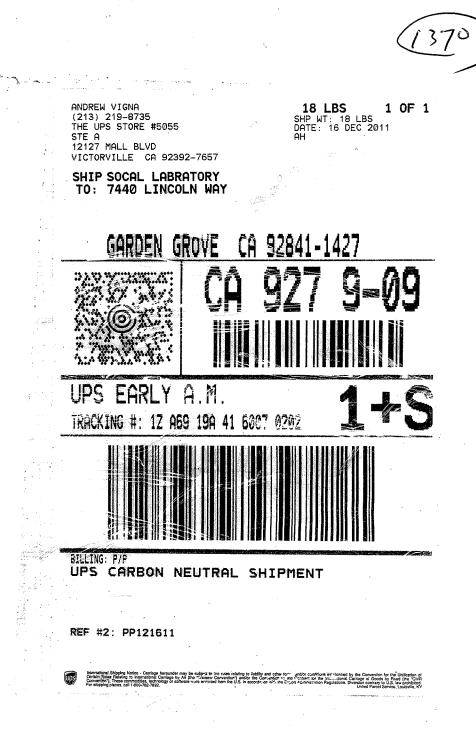
1		
	Return to Contents	

Please note that pages 1 and 2 of 2 of our T/Cs are printed on the reverse side of the Green and Yellow copies respectively.

Calscience Environmental Laboratories,	<i>i</i> ronm	ental L	aborat	ories	, Inc.							CH	NN	0 E O	SUS:	00	× R	CHAIN OF CUSTODY RECORD
Garden Grove, CA 92841-1427	41-1427	5063 Co Concord	NorCal Service Center 5063 Commercial Circle, Suite H Concord, CA 94520-8577	le, Suite F 577	_	#ow	LAB USE	ONLY				Date	12/15	Date 12/15/11 \$12/16	-	5/10	11/0	
(714) 895-5494		(925) 68	9-9022									Page	-			of	*****	
LABORATORY CLIENT: NRS CONP	Cerperation	c				CLIEN	CLIENT PROJECT NAME / NUMBER	DT NAM	≡ / NUM	BER:	6	ç	ŝ	О. -	P.O. NO.:			
ADDRESS: 915 Milchine	RIVA W	Ste. 700	00				DONS FONTACT	rechlorate	place	रे	144	54950447	$\frac{2}{\sqrt{2}}$	SAM	SAMPLER(S): (PRINT)	s). (pi	DINT)	
	2111			ł	ZIP		2									5		
LA		CA	A	202	90017	90X	Koberto	L'Ner	٢					Anc	And rew	-	ligne	2
2200	E-MAIL Roberts.	Piñon @ URS	WRS. com	~					R	O U	REQUESTED	-	ANA	ANALYSES	SES		>	
TURNAROUND TIME: X SAME DAY 24 HR 48 HR	IR 🗌 72	L K	STANDARD				()	(
				- DOJ	LOG CODE		ر (Ce-C4			32)						(
special instructions: Please allow aqueeus sou settle prior to taking	How orgh	eeus ser	soumptes to				n (C6-C36) or		((ore Prep (503			(022)		[9.812 to 99	th-OT) of (Af		0.116
				рәліә		Or GRO		28) 38 TN	(0928) 928) (826)		(0728)	(1808) 26	310) or (8	0103) els		.r-OT) 20	OT] (9) H	. WA
LAB SAMPLE ID	SAMF DATE	SAMPLING	MATRIX OF	Oubres	Preser		(b) H9T		8) sOOV		SVOCs		8) s809 BCBs (8			NOV - 1iA		asn
1 TW-17	12/15/11	1645	Aqueous 1	X													\vdash	
2 EB-121511 1	11/5/11	55%	Aqueetus /	Х														$\overline{\mathbf{X}}$
3 TW-18 12	2/16/11	0845	Aquesus 1	X													\sim	V
4 TW-19	-	0260	Aquecis 1	K													\sim	
S TW-16		115	Aqueas 1	\times													_	\times
6 TW-15		1300	Agueers 1	\times													\sim	$\langle \rangle$
7 EB-121611		1310	Antecus	Х													γ	
			-															
					-				_								-Ç	
	1.																7.KV /	
Relinquished by: (Signature)	- Vin			Received	Received by: (Signature/Affiliation)	ture/Affil	iation)						ã 2	16 16	Ű,		<u>19</u>	ଚ
Relinquished by: (Signature)	0		2 am	Received	Received by: (Signature/Affiliation)	ture/Affil	ation)							2/17/	1 - 1		Time: Ø8	0
Relinquished by: (Signature)			7	Received	Received by: (Signature/Affiliation)	ture/Affil	iation)						å	Date:			Time:	
DISTRIBUTION: White with final report, Green and Yellow to Client.	eport, Green al	nd Yellow to Cli	ent.										-			1	06/01	06/01/10 Revision

N

Page 12 of 15



			Pa	ge 14 of 15
Environmental	WOI	RK ORDER #: 11-	12-🗋 🕻	370
aboratories, inc.	SAMPLE REC	CEIPT FORM	Cooler _	of
CLIENT: UPS			ге: <u>12 /</u>	
TEMPERATURE: Thermomet	er ID: SC3 (Criteria: 0.0 °C	– 6.0 °C, not frozen)		
Temperature 2.0°	C - 0.3 °C (CF) =	°C 🛛 🖾 Blan	k 🗌 🗆 Sam	ple
Sample(s) outside temperatu	re criteria (PM/APM contac	ed by:).		
Sample(s) outside temperatu	re criteria but received on id	e/chilled on same day of sa	mpling.	
Received at ambient tempe	erature, placed on ice fo	r transport by Courier.		
Ambient Temperature: 🗆 Air	□ Filter		Init	tial: $\underline{\gamma}\underline{U}$
CUSTODY SEALS INTACT:				318 -
Cooler	_ □ No (Not Intact)	Ø Not Present □ N		tial: $\frac{\gamma C}{1}$
□ Sample □	_ □ No (Not Intact)	Not Present	Ini	tial: <u>KM</u>
SAMPLE CONDITION:		Yes	No	N/A
Chain-Of-Custody (COC) docur	ment(s) received with san			
COC document(s) received con			ت لا	
\angle Collection date/time, matrix, and				
□ No analysis requested. □ N				P
Sampler's name indicated on C				
Sample container label(s) cons	ډ	,		
Sample container(s) intact and		,		
Proper containers and sufficien				
Analyses received within holdin				
pH / Res. Chlorine / Diss. Sulfic				
Proper preservation noted on C	COC or sample container.	Þ		
Unpreserved vials received for		·		
Volatile analysis container(s) fr	ee of headspace			Ø
Tedlar bag(s) free of condensa CONTAINER TYPE:	tion	0		Ø
Solid: 40zCGJ 80zCGJ	□16ozCGJ □Sleeve ()	erraCores®	<u> </u>
Water: UVOA UVOAh UVOA	A na₂ □125AGB □125A	GBh □125AGBp □1AG	GB □1AGBn	a₂ □1AGBs
□500AGB □500AGJ □500A	AGJs □250AGB □250	CGB □250CGB s □1F	PB □1PBna	□500PB
□250PB □250PBn Ø125PB	□125PBznna □100PJ	□100PJ na₂ □	□	
Air: □Tedlar [®] □Summa [®] C	Dther:	ank Lot#: Labe	eled/Checked	by: <u>КМ</u>
Container: C: Clear A: Amber P: Plastic Preservative: h: HCL n: HNO ₃ na ₂ :Na ₂ S ₂	G: Glass J: Jar B: Bottle Z: Zi	oloc/Resealable Bag E: Envelope	Reviewed	by: <u>ү</u>

SOP T100_090 (12/06/11)

Return to Contents

Vikas Patel

From:
Sent:
To:
Subiect:

Roberto Pinon [rpinon@wtechtransfer.com] Wednesday, December 21, 2011 1:57 PM Vikas Patel Re: Barstow: Sample T-17 Analysis with EPA Method 331

Standard tat

----- Reply message -----From: "Vikas Patel" <<u>vipatel@calscience.com</u>> To: "Roberto Pinon" <<u>rpinon@wtechtransfer.com</u>> Cc: "<u>TPost@waterboards.ca.gov</u>" <<u>TPost@waterboards.ca.gov</u>>, "<u>andrew.vigna@urs.com</u>" <<u>andrew.vigna@urs.com</u>>, "Vikas Patel" <<u>vipatel@calscience.com</u>> Subject: Barstow: Sample T-17 Analysis with EPA Method 331 Date: Wed, Dec 21, 2011 1:08 pm

How soon did you need the results. Do you plan on sending more samples for EPA 331 tonight?

Vik Patel Project Manager Calscience Environmental Laboratories, Inc. 714-895-5494 x211

From: Roberto Pinon [mailto:rpinon@wtechtransfer.com]
Sent: Wednesday, December 21, 2011 8:26 AM
To: Vikas Patel
Cc: 'Tim Post (<u>TPost@waterboards.ca.gov</u>)'; <u>andrew.vigna@urs.com</u>
Subject: Barstow: Sample T-17 Analysis with EPA Method 331

Vik,

For the barstow samples, please re-run sample T-17 using EPA Method 331 (the method with the lower 1ppb reporting limit).

If you have questions or require clarification, please do not hesitate to contact me.

Roberto Piñón, P.Eng., P.E. | Senior Engineer Direct: (213) 996-2462 URS Corporation 915 Wilshire Boulevard, Suite 700 | Los Angeles, CA 90017-3409

PLEASE NOTE: This message, including any attachments, may include privileged, confidential and/or inside information. Any distribution or use of this communication by anyone other than the intended recipient is strictly prohibited and may be unlawful. If you are not the intended recipient, please notify the sender by replying to this message and then delete it from your system.



WORK ORDER NUMBER: 11-12-1644

The difference is service



AIR SOIL WATER MARINE CHEMISTRY

Analytical Report For Client: URS Corporation Client Project Name: Barstow Perchlorate / 29403643 Attention: Roberto Pinon 915 Wilshire Blvd., Suite 700 Los Angeles, CA 90017-3437

Vikos Patel

Approved for release on 01/3/2012 by: Vikas Patel Project Manager



ResultLink)

Email your PM)

Calscience Environmental Laboratories certifies that the test results provided in this report meet all NELAC requirements for parameters for which accreditation is required or available. Any exceptions to NELAC requirements are noted in the case narrative. The original report of subcontracted analyses, if any, is provided herein, and follows the standard Calscience data package. The results in this analytical report are limited to the samples tested and any reproduction thereof must be made in its entirety. Note that the Chain-of-Custody Record and Sample Receipt Form are integral parts of this report.



40 Lincoln Way, Garden Grove, CA 92841-1432 • TEL: (714) 895-5494 • FAX: (714) 894-7501 • www.calscience.com

Contents



Client Project Name: Barstow Perchlorate / 29403643 Work Order Number: 11-12-1644

1	Detections Summary	3
2	Client Sample Data	4
	2.1 EPA 314.0 Perchlorate (Aqueous)	4
	2.2 EPA 8015B (M) C6-C44 (Aqueous)	6
	2.3 EPA 8260B Volatile Organics (Aqueous)	7
	2.4 EPA 6010B/7470A CAC Title 22 Metals / EPA 7470A Mercury	9
3	Quality Control Sample Data	10
	3.1 MS/MSD and/or Duplicate	10
	3.2 LCS/LCSD	16
4	Glossary of Terms and Qualifiers	21
5	Chain of Custody/Sample Receipt Form	22






Client: URS Corporation 915 Wilshire Blvd., Suite 700 Los Angeles, CA 90017-3437 Attn: Roberto Pinon Work Order: Project name: Received: 11-12-1644 Barstow Perchlorate / 29403643 12/21/11 16:15

	DETE	CTIONS SUI	MMARY			
Client Sample ID			Reporting			
Analyte	Result	Qualifiers	Limit	Units	Method	Extraction
Decon						
Barium	0.0131		0.0100	mg/L	EPA 6010B	EPA 3010A Total
Chromium	0.0166		0.0100	mg/L	EPA 6010B	EPA 3010A Total
Molybdenum	0.0197		0.0100	mg/L	EPA 6010B	EPA 3010A Total
Vanadium	0.0482		0.0100	mg/L	EPA 6010B	EPA 3010A Total
Zinc	0.0173		0.0100	mg/L	EPA 6010B	EPA 3010A Total
Perchlorate	120		4.0	ug/L	EPA 314.0	N/A
C6-C44 Total	100		50	ug/L	EPA 8015B (M)	EPA 3510C
Acetone	22		20	ug/L	EPA 8260B	EPA 5030C
n-Butylbenzene	1.1		1.0	ug/L	EPA 8260B	EPA 5030C
Ethylbenzene	1.3		1.0	ug/L	EPA 8260B	EPA 5030C
Toluene	2.3		1.0	ug/L	EPA 8260B	EPA 5030C
1,2,4-Trimethylbenzene	3.8		1.0	ug/L	EPA 8260B	EPA 5030C
1,3,5-Trimethylbenzene	1.9		1.0	ug/L	EPA 8260B	EPA 5030C
p/m-Xylene	4.7		1.0	ug/L	EPA 8260B	EPA 5030C
o-Xylene	2.4		1.0	ug/L	EPA 8260B	EPA 5030C
TW-9						
Perchlorate	5600		200	ug/L	EPA 314.0	N/A
TW-21						
Perchlorate	13		2.0	ug/L	EPA 314.0	N/A
TW-22						
Perchlorate	8.0		2.0	ug/L	EPA 314.0	N/A

Subcontracted analyses, if any, are not included in this summary.

*MDL is shown.






12/21/11

URS Corporation 915 Wilshire Blvd., Suit		Date Re Work Or	der No:			11	12/21/11 -12-1644	
Los Angeles, CA 90017	7-3437		Preparat Method:				E	N/A PA 314.0
Project: Barstow Perch	nlorate / 2940364	13					Pa	ige 1 of 2
Client Sample Number		Lab Sample Number	Date/Time Collected	Matrix	Instrument	Date Prepared	Date/Time Analyzed	QC Batch ID
Decon		11-12-1644-1-E	12/20/11 11:20	Aqueous	IC 13	N/A	12/23/11 14:55	111223L01
Parameter	Result	RL	DF	Qual	<u>Units</u>			
Perchlorate	120	4.0	2		ug/L			
TW-20		11-12-1644-2-A	12/21/11 08:00	Aqueous	IC 13	N/A	12/23/11 13:57	111223L01
Parameter	<u>Result</u>	<u>RL</u>	<u>DF</u>	<u>Qual</u>	<u>Units</u>			
Perchlorate	ND	2.0	1		ug/L			
TW-9		11-12-1644-3-A	12/21/11 09:40	Aqueous	IC 13	N/A	12/23/11 15:09	111223L01
Parameter	Result	<u>RL</u>	DF	Qual	<u>Units</u>			
Perchlorate	5600	200	100		ug/L			
TW-21		11-12-1644-4-A	12/21/11 11:00	Aqueous	IC 13	N/A	12/23/11 14:26	111223L01
Parameter	Result	<u>RL</u>	DE	<u>Qual</u>	<u>Units</u>			
Perchlorate	13	2.0	1	<u></u>	ug/L			
TW-22		11-12-1644-5-A	12/21/11 00:15	Aqueous	IC 13	N/A	12/23/11 14:40	111223L01
Parameter	Result	<u>RL</u>	DF	Qual	<u>Units</u>			
Perchlorate	8.0	2.0	1		ug/L			
EB-122111		11-12-1644-6-A	12/21/11 00:30	Aqueous	IC 13	N/A	12/23/11 13:28	111223L01
Parameter	Result	<u>RL</u>	DE	Qual	<u>Units</u>			
Perchlorate	ND	2.0	1	<u></u>	ug/L			

RL - Reporting Limit , DF - Dilution Factor , Qual - Qualifiers

М





Page 5 of 24

Page 2 of 2

URS Corporation 915 Wilshire Blvd., Suite 700 Los Angeles, CA 90017-3437


Date Received:	12/21/11
Work Order No:	11-12-1644
Preparation:	N/A
Method:	EPA 314.0

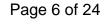
Project: Barstow Perchlorate / 29403643

Client Sample Number		Lab Sample Number	Date/Time Collected	Matrix	Instrument	Date Prepared	Date/Time Analyzed	QC Batch ID
Method Blank		099-05-203-1,387	N/A	Aqueous	IC 13	N/A	12/23/11 10:50	111223L01
Parameter	<u>Result</u>	<u>RL</u>	DF	<u>Qual</u>	<u>Units</u>			
Perchlorate	ND	2.0	1		ug/L			

RL - Reporting Limit , DF - Dilution Factor , Qual - Qualifiers










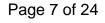
URS Corporation					Date Red	eived:					12/21/11
915 Wilshire Blvd., Suite 70	00				Work Ord	der No:				11-	12-1644
Los Angeles, CA 90017-34					Preparat						A 3510C
	01				Method:	011.					
									EP	'A 80)15B (M)
					Units:						ug/L
Project: Barstow Perchlora	ate / 294	03643								Pa	ge 1 of 1
Client Sample Number				ab Sample Number	Date/Time Collected	Matrix	Instrument	Date Prepared	Date/ Anal		QC Batch ID
Decon			11-12-	1644-1-G	12/20/11 11:20	Aqueous	GC 46	12/22/11	12/2 23:		111222B15A
Comment(s): -The Total concentration	n includes i	ndividual	carbon r	ande conce	entrations (estim	nated), if any	, below the R	L reported	as ND.		
Parameter	Result	<u>RL</u>	DF	Qual	Parameter	,,,,,,,,,,,,,,,,,,,,,,,,,,,,,,,,,,,,,,,	,	Result	RL	DF	Qual
 C6	ND	50	1		C21-C22			ND	50	1	
C7	ND	50	1		C23-C24			ND	50	1	
C8	ND	50	1		C25-C28			ND	50	1	
C9-C10	ND	50	1		C29-C32			ND	50	1	
C11-C12	ND	50	1		C33-C36			ND	50	1	
C13-C14	ND	50	1		C37-C40			ND	50	1	
C15-C16	ND	50	1		C41-C44			ND	50	1	
C17-C18	ND	50	1		C6-C44 Total			100	50	1	
C19-C20	ND	50 Constral	1	-1							
Surrogates:	<u>REC (%)</u>	<u>Control</u> Limits	<u>Qu</u>	ai							
Decachlorobiphenyl	91	68-140									
Method Blank			099-14	4-065-132	N/A	Aqueous	GC 46	12/22/11	12/2 20:		111222B15A
Parameter	Result	RL	DF	Qual	Parameter			Result	<u>RL</u>	DF	Qual
 C6	ND	50	1		C21-C22			ND	50	1	
C7	ND	50	1		C23-C24			ND	50	1	
C8	ND	50	1		C25-C28			ND	50	1	
C9-C10	ND	50	1		C29-C32			ND	50	1	
C11-C12	ND	50	1		C33-C36			ND	50	1	
C13-C14	ND	50	1		C37-C40			ND	50	1	
C15-C16	ND	50	1		C41-C44			ND	50	1	
C17-C18	ND	50	1		C6-C44 Total			ND	50	1	
C19-C20	ND	50 Control	1	-1							
Surrogates:	<u>REC (%)</u>	<u>Control</u> Limits	<u>Qu</u>	aı							
Decachlorobiphenyl	115	68-140									

n M

RL - Reporting Limit , DF - Dilution Factor Qual - Qualifiers ,

```
7440 Lincoln Way, Garden Grove, CA 92841-1427 • TEL:(714) 895-5494 •
                                                                       FAX: (714) 894-7501
```








URS Corporation 915 Wilshire Blvd., Suite 700 Los Angeles, CA 90017-3437

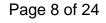
Date Received:	12/21/11
Work Order No:	11-12-1644
Preparation:	EPA 5030C
Method:	EPA 8260B
Units:	ug/L
	Page 1 of 2

Project: Barstow Perchlorate / 29403643

Client Sample Number				Lab Sample Number	Date/Time Collected	Matrix	Instrument	Date Prepared	Date/ Analy		QC Batch ID
Decon			11-12-1644-1-A		12/20/11 11:20	Aqueous	GC/MS QQ	12/22/11	12/22 20:		111222L01
Parameter	<u>Result</u>	<u>RL</u>	DF	Qual	Parameter			<u>Result</u>	<u>RL</u>	<u>DF</u>	Qual
Acetone	22	20	1		1,3-Dichlorop	propane		ND	1.0	1	
Benzene	ND	0.50	1		2,2-Dichlorop	, propane		ND	1.0	1	
Bromobenzene	ND	1.0	1		1,1-Dichlorop	propene		ND	1.0	1	
Bromochloromethane	ND	1.0	1		c-1,3-Dichlor			ND	0.50	1	
Bromodichloromethane	ND	1.0	1		t-1,3-Dichloro	propene		ND	0.50	1	
Bromoform	ND	1.0	1		Ethylbenzene	;		1.3	1.0	1	
Bromomethane	ND	10	1		2-Hexanone			ND	10	1	
2-Butanone	ND	10	1		Isopropylben	zene		ND	1.0	1	
n-Butylbenzene	1.1	1.0	1		p-Isopropylto	luene		ND	1.0	1	
sec-Butylbenzene	ND	1.0	1		Methylene Cl	nloride		ND	10	1	
tert-Butylbenzene	ND	1.0	1		4-Methyl-2-P	entanone		ND	10	1	
Carbon Disulfide	ND	10	1		Naphthalene			ND	10	1	
Carbon Tetrachloride	ND	0.50	1		n-Propylbenz	ene		ND	1.0	1	
Chlorobenzene	ND	1.0	1		Styrene			ND	1.0	1	
Chloroethane	ND	5.0	1		1,1,1,2-Tetra	chloroethane	•	ND	1.0	1	
Chloroform	ND	1.0	1		1,1,2,2-Tetra	chloroethane	•	ND	1.0	1	
Chloromethane	ND	10	1		Tetrachloroet	hene		ND	1.0	1	
2-Chlorotoluene	ND	1.0	1		Toluene			2.3	1.0	1	
4-Chlorotoluene	ND	1.0	1		1,2,3-Trichlo	robenzene		ND	1.0	1	
Dibromochloromethane	ND	1.0	1		1,2,4-Trichlo	robenzene		ND	1.0	1	
1,2-Dibromo-3-Chloropropane	ND	5.0	1		1,1,1-Trichlo	roethane		ND	1.0	1	
1,2-Dibromoethane	ND	1.0	1		1,1,2-Trichlo	ro-1,2,2-Trifl	uoroethane	ND	10	1	
Dibromomethane	ND	1.0	1		1,1,2-Trichlo	roethane		ND	1.0	1	
1,2-Dichlorobenzene	ND	1.0	1		Trichloroethe	ne		ND	1.0	1	
1,3-Dichlorobenzene	ND	1.0	1		Trichlorofluo	omethane		ND	10	1	
1,4-Dichlorobenzene	ND	1.0	1		1,2,3-Trichlo	ropropane		ND	5.0	1	
Dichlorodifluoromethane	ND	1.0	1		1,2,4-Trimeth	nylbenzene		3.8	1.0	1	
1,1-Dichloroethane	ND	1.0	1		1,3,5-Trimeth	nylbenzene		1.9	1.0	1	
1,2-Dichloroethane	ND	0.50	1		Vinyl Acetate			ND	10	1	
1,1-Dichloroethene	ND	1.0	1		Vinyl Chlorid	e		ND	0.50	1	
c-1,2-Dichloroethene	ND	1.0	1		p/m-Xylene			4.7	1.0	1	
t-1,2-Dichloroethene	ND	1.0	1		o-Xylene			2.4	1.0	1	
1,2-Dichloropropane	ND	1.0	1		Methyl-t-Buty	I Ether (MTE	BE)	ND	1.0	1	
Surrogates:	<u>REC (%)</u>	<u>Control</u> Limits	<u>(</u>	Qual	Surrogates:			<u>REC (%)</u>	<u>Control</u> Limits	<u>(</u>	<u>Qual</u>
1,4-Bromofluorobenzene	101	80-120			Dibromofluor	omethane		104	80-126		
1,2-Dichloroethane-d4	105	80-134			Toluene-d8			101	80-120		









URS Corporation 915 Wilshire Blvd., Suite 700 Los Angeles, CA 90017-3437


Date Received:	12/21/11
Work Order No:	11-12-1644
Preparation:	EPA 5030C
Method:	EPA 8260B
Units:	ug/L
	Page 2 of 2

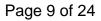
Project: Barstow Perchlorate / 29403643

Client Sample Number				Sample umber	Date/Time Collected	Matrix	Instrument	Date Prepared	Date/ Analy		QC Batch ID
Method Blank			099-14-0	01-6,659	N/A	Aqueous	GC/MS QQ	12/22/11	12/2: 14:		111222L01
Parameter	Result	<u>RL</u>	DF	<u>Qual</u>	Parameter			<u>Result</u>	<u>RL</u>	<u>DF</u>	Qual
Acetone	ND	20	1		1,3-Dichlorop	ropane		ND	1.0	1	
Benzene	ND	0.50	1		2,2-Dichlorop	•		ND	1.0	1	
Bromobenzene	ND	1.0	1		1,1-Dichlorop	ropene		ND	1.0	1	
Bromochloromethane	ND	1.0	1		c-1,3-Dichlor	opropene		ND	0.50	1	
Bromodichloromethane	ND	1.0	1		t-1,3-Dichloro	propene		ND	0.50	1	
Bromoform	ND	1.0	1		Ethylbenzene			ND	1.0	1	
Bromomethane	ND	10	1		2-Hexanone			ND	10	1	
2-Butanone	ND	10	1		Isopropylbenz	zene		ND	1.0	1	
n-Butylbenzene	ND	1.0	1		p-Isopropyltol	uene		ND	1.0	1	
sec-Butylbenzene	ND	1.0	1		Methylene Ch	loride		ND	10	1	
tert-Butylbenzene	ND	1.0	1		4-Methyl-2-Pe	entanone		ND	10	1	
Carbon Disulfide	ND	10	1		Naphthalene			ND	10	1	
Carbon Tetrachloride	ND	0.50	1		n-Propylbenz	ene		ND	1.0	1	
Chlorobenzene	ND	1.0	1		Styrene			ND	1.0	1	
Chloroethane	ND	5.0	1		1,1,1,2-Tetra	chloroethane	•	ND	1.0	1	
Chloroform	ND	1.0	1		1,1,2,2-Tetra	chloroethane	•	ND	1.0	1	
Chloromethane	ND	10	1		Tetrachloroet	hene		ND	1.0	1	
2-Chlorotoluene	ND	1.0	1		Toluene			ND	1.0	1	
4-Chlorotoluene	ND	1.0	1		1,2,3-Trichlor	obenzene		ND	1.0	1	
Dibromochloromethane	ND	1.0	1		1,2,4-Trichlor	obenzene		ND	1.0	1	
1,2-Dibromo-3-Chloropropane	ND	5.0	1		1,1,1-Trichlor	oethane		ND	1.0	1	
1,2-Dibromoethane	ND	1.0	1		1,1,2-Trichlor	o-1,2,2-Trifl	uoroethane	ND	10	1	
Dibromomethane	ND	1.0	1		1,1,2-Trichlor	oethane		ND	1.0	1	
1,2-Dichlorobenzene	ND	1.0	1		Trichloroethe	ne		ND	1.0	1	
1,3-Dichlorobenzene	ND	1.0	1		Trichlorofluor	omethane		ND	10	1	
1,4-Dichlorobenzene	ND	1.0	1		1,2,3-Trichlor	opropane		ND	5.0	1	
Dichlorodifluoromethane	ND	1.0	1		1,2,4-Trimeth	iylbenzene		ND	1.0	1	
1,1-Dichloroethane	ND	1.0	1		1,3,5-Trimeth	iylbenzene		ND	1.0	1	
1,2-Dichloroethane	ND	0.50	1		Vinyl Acetate			ND	10	1	
1,1-Dichloroethene	ND	1.0	1		Vinyl Chloride	e		ND	0.50	1	
c-1,2-Dichloroethene	ND	1.0	1		p/m-Xylene			ND	1.0	1	
t-1,2-Dichloroethene	ND	1.0	1		o-Xylene			ND	1.0	1	
1,2-Dichloropropane	ND	1.0	1		Methyl-t-Buty	I Ether (MTE	BE)	ND	1.0	1	
Surrogates:	<u>REC (%)</u>	<u>Control</u> Limits	<u>Qual</u>		Surrogates:			<u>REC (%)</u>	<u>Control</u> Limits	<u>C</u>	Qual
1,4-Bromofluorobenzene	99	80-120			Dibromofluor	omethane		91	80-126		
1,2-Dichloroethane-d4	87	80-134			Toluene-d8			99	80-120		

hM

FAX: (714) 894-7501






Sonelac H

URS Corporation 915 Wilshire Blvd., Suite 700 Los Angeles, CA 90017-3437

Date Receive	d: 12/21/11
Work Order N	o: 11-12-1644
Preparation:	EPA 3010A Total / EPA 7470A Total
Method:	EPA 6010B / EPA 7470A
Units:	mg/L
	Page 1 of 1

Project: Barstow Perchlorate / 29403643

-									-	
Client Sample Nu	Imber		Lab Sam Numbe		Date /Time Collected	Matrix	Instrument	Date Prepared	Date/Time Analyzed	QC Batch ID
Decon			11-12-16	644-1-F	12/20/11 11:20	Aqueous	ICP 5300	12/22/11	12/29/11 11:19	111222LA3
Comment(s):	-Mercury analysis was	s performed on 12	2/22/11 19:0	06 with batcl	h 111222L01					
Parameter	Result	<u>RL</u>	<u>DF</u>	Qual	Parameter		Result	<u>RL</u>	DF	Qual
Antimony	ND	0.0150	1		Molybdenu	Im	0.0197	0.010	00 1	
Arsenic	ND	0.0100	1		Nickel		ND	0.010	00 1	
Barium	0.0131	0.0100	1		Selenium		ND	0.015	50 1	
Beryllium	ND	0.0100	1		Silver		ND	0.005	500 1	
Cadmium	ND	0.0100	1		Thallium		ND	0.015	50 1	
Chromium	0.0166	0.0100	1		Vanadium		0.0482	0.010	00 1	
Cobalt	ND	0.0100	1		Mercury		ND	0.000)500 1	
Copper	ND	0.0100	1		Zinc		0.0173	0.010	00 1	
Lead	ND	0.0100	1							
Method Blank			099-04-0	08-5,751	N/A	Aqueous	Mercury	12/22/11	12/22/11 14:05	111222L01
Comment(s):	-Preparation/analysis	for Mercury was	performed b	oy EPA 7470)A.					
Parameter	Result	<u>RL</u>	DF	Qual						
Mercury	ND	0.000500	1							
Method Blank			097-01-0	03-12,253	N/A	Aqueous	ICP 5300	12/22/11	12/22/11 15:01	111222LA3
Parameter	Result	<u>RL</u>	<u>DF</u>	<u>Qual</u>	Parameter		<u>Result</u>	<u>RL</u>	DF	Qual
Antimony	ND	0.0150	1		Lead		ND	0.010	•	
Arsenic	ND	0.0100	1		Molybdenu	Im	ND	0.010	•	
Barium	ND	0.0100	1		Nickel		ND	0.010	•	
Beryllium	ND	0.0100	1		Selenium		ND	0.015	•	
Cadmium	ND	0.0100	1		Silver		ND	0.005		
Chromium	ND	0.0100	1		Thallium		ND	0.015	•	
Cobalt	ND	0.0100	1		Vanadium		ND	0.010	•	
Copper	ND	0.0100	1		Zinc		ND	0.010	00 1	



Calscience nvironmental Quality Control - Spike/Spike Duplicate aboratories, Inc.

. 60	IN ACCO.	PDA.
201	S.	1ºcm
4°20	e a	
× I		1

URS Corporation 915 Wilshire Blvd., Suite 700 Los Angeles, CA 90017-3437 Date Received: Work Order No: Preparation: Method: 12/21/11 11-12-1644 EPA 3010A Total EPA 6010B

Project Barstow Perchlorate / 29403643

Quality Control Sample ID	Matrix	Instrumen		Date Prepared			ISD Batch umber
11-12-1631-1	Aqueous	ICP 5300	12/2	2/11	12/22/11	111	222SA3
Parameter	SPIKE ADDED	MS %REC	MSD %REC	<u>%REC CL</u>	<u>RPD</u>	RPD CL	Qualifiers
Antimony	0.5000	83	84	72-132	1	0-10	
Arsenic	0.5000	89	89	80-140	1	0-11	
Barium	0.5000	110	108	87-123	1	0-6	
Beryllium	0.5000	104	103	89-119	1	0-8	
Cadmium	0.5000	107	106	82-124	1	0-7	
Chromium	0.5000	104	104	86-122	1	0-8	
Cobalt	0.5000	113	111	83-125	1	0-7	
Copper	0.5000	103	103	78-126	1	0-7	
Lead	0.5000	112	110	84-120	1	0-7	
Molybdenum	0.5000	104	104	78-126	1	0-7	
Nickel	0.5000	109	108	84-120	1	0-7	
Selenium	0.5000	104	101	79-127	2	0-9	
Silver	0.2500	101	99	86-128	2	0-7	
Thallium	0.5000	111	110	79-121	1	0-8	
Vanadium	0.5000	101	101	88-118	0	0-7	
Zinc	0.5000	109	108	89-131	0	0-8	

hM





URS Corporation 915 Wilshire Blvd., Suite 700 Los Angeles, CA 90017-3437 Date Received Work Order No: Preparation: Method: 12/21/11 11-12-1644 EPA 3010A Total EPA 6010B

Return to Contents

Project: Barstow Perchlorate / 29403643

Quality Control Sample ID		Matrix	Instrument	Date Prepared	Date Analyzed		PDS / PDSD Batch Number	
11-12-1631-1		Aqueous	ICP 5300	12/22/11	12/2	22/11	111222SA3	
Parameter	SPIKE ADDED	PDS %REC	PDSD %REC	<u>%REC CL</u>	<u>RPD</u>	<u>RPD C</u>	L Qualifiers	
Antimony	0.5000	79	78	75-125	1	0-10		
Arsenic	0.5000	88	87	75-125	1	0-11		
Barium	0.5000	107	107	75-125	0	0-6		
Beryllium	0.5000	101	101	75-125	0	0-8		
Cadmium	0.5000	104	103	75-125	0	0-7		
Chromium	0.5000	102	101	75-125	1	0-8		
Cobalt	0.5000	110	109	75-125	1	0-7		
Copper	0.5000	102	103	75-125	1	0-7		
Lead	0.5000	109	107	75-125	1	0-7		
Molybdenum	0.5000	102	101	75-125	1	0-7		
Nickel	0.5000	107	106	75-125	1	0-7		
Selenium	0.5000	99	99	75-125	0	0-9		
Silver	0.2500	87	86	75-125	1	0-7		
Thallium	0.5000	108	106	75-125	2	0-8		
Vanadium	0.5000	99	99	75-125	1	0-7		
Zinc	0.5000	107	106	75-125	1	0-8		

h M

IN ACCORD

ACCREDIT



URS Corporation	Date Received:	12/21/11
915 Wilshire Blvd., Suite 700	Work Order No:	11-12-1644
Los Angeles, CA 90017-3437	Preparation:	N/A
	Method:	EPA 314.0

Project Barstow Perchlorate / 29403643

Quality Control Sample ID	Matrix	Instrument		Date Prepared		Date MS/MS Analyzed Nur	
TW-20	Aqueous	IC 13	N	/Α	12/23/11	1112	223S01B
Parameter	SPIKE ADDED	MS %REC	MSD %REC	<u>%REC CL</u>	<u>RPD</u>	RPD CL	Qualifiers
Perchlorate	50	88	91	80-120	3	0-15	

Return to Contents

RPD - Relative Percent Difference, CL - Control Limit

h.M



	IN ACCORD	
2	A P	"CE
CC.P	Pe ac	
Ξ.		I I

URS Corporation	Date Received:	12/21/11
915 Wilshire Blvd., Suite 700	Work Order No:	11-12-1644
Los Angeles, CA 90017-3437	Preparation:	EPA 3510C
	Method:	EPA 8015B (M)

Project Barstow Perchlorate / 29403643

Quality Control Sample ID	Matrix	Date Instrument Prepare			Date Analyzed	MS/MSD Bate Number	
11-12-1638-2	Aqueous	GC 46	12/2	2/11	12/27/11	111	222S15
Parameter	SPIKE ADDED	MS %REC	MSD %REC	<u>%REC CL</u>	<u>RPD</u>	RPD CL	<u>Qualifiers</u>
TPH as Diesel	2000	96	96	55-133	1	0-30	

Return to Contents

RPD - Relative Percent Difference, CL - Control Limit

hm

IN ACCORD



Environmental aboratories, In	Quality Control - Spike/Spike Duplicate c.	S nelac
URS Corporation	Date Received:	12/21/11
915 Wilshire Blvd., Suite 700	Work Order No:	11-12-1644
Los Angeles, CA 90017-3437	Preparation:	EPA 7470A Total
	Method:	EPA 7470A

Project Barstow Perchlorate / 29403643

Quality Control Sample ID	Matrix	Instrument		Date Prepared		Date MS/MS Analyzed Nun		
11-12-1631-2	Aqueous	Mercury	12/2	12/22/11		12/22/11 12/22/11 111222S01		222S01
Parameter	SPIKE ADDED	MS %REC	MSD %REC	<u>%REC CL</u>	<u>RPD</u>	RPD CL	<u>Qualifiers</u>	
Mercury	0.01000	89	89	57-141	0	0-10		

Return to Contents

RPD - Relative Percent Difference, CL - Control Limit

hM





URS Corporation 915 Wilshire Blvd., Suite 700	Date Received: Work Order No:	12/21/11 11-12-1644
Los Angeles, CA 90017-3437	Preparation:	EPA 5030C
	Method:	EPA 8260B

Project Barstow Perchlorate / 29403643

Quality Control Sample ID	Matrix	Instrument		ate bared	Date Analyzed		ISD Batch umber
Decon	Aqueous	GC/MS QC	Q 12/2	2/11	12/22/11	111	222S01
Parameter	SPIKE ADDED	MS %REC	MSD %REC	<u>%REC CL</u>	<u>RPD</u>	<u>RPD CL</u>	<u>Qualifiers</u>
Benzene	50.00	100	99	78-120	0	0-20	
Carbon Tetrachloride	50.00	102	102	67-139	0	0-20	
Chlorobenzene	50.00	102	102	80-120	0	0-20	
1,2-Dibromoethane	50.00	100	101	80-123	1	0-20	
1,2-Dichlorobenzene	50.00	104	103	76-120	1	0-20	
1,2-Dichloroethane	50.00	104	104	76-130	0	0-20	
1,1-Dichloroethene	50.00	112	95	70-130	16	0-27	
Ethylbenzene	50.00	101	102	73-127	1	0-20	
Toluene	50.00	101	101	72-126	0	0-20	
Trichloroethene	50.00	100	100	74-122	0	0-20	
Vinyl Chloride	50.00	103	107	65-131	4	0-24	
Methyl-t-Butyl Ether (MTBE)	50.00	99	101	69-123	2	0-20	

hM





URS Corporation 915 Wilshire Blvd., Suite 700 Los Angeles, CA 90017-3437 Date Received: Work Order No: Preparation: Method: N/A 11-12-1644 EPA 3010A Total EPA 6010B

Project: Barstow Perchlorate / 29403643

Quality Control Sample ID	Matrix	Instrument	Date Prepared)ate alyzed	LCS	/LCSD Batch Number	
097-01-003-12,253	Aqueous	ICP 5300	12/22/1	1 12/2	2/11	1	11222LA3	
Parameter	SPIKE ADDE	D LCS %REC	LCSD %REC	<u>%REC CL</u>	ME CL	RPD	RPD CL	Qualifiers
Antimony	0.5000	98	97	80-120	73-127	1	0-20	
Arsenic	0.5000	101	101	80-120	73-127	0	0-20	
Barium	0.5000	107	107	80-120	73-127	0	0-20	
Beryllium	0.5000	100	100	80-120	73-127	0	0-20	
Cadmium	0.5000	102	102	80-120	73-127	0	0-20	
Chromium	0.5000	100	101	80-120	73-127	0	0-20	
Cobalt	0.5000	109	109	80-120	73-127	1	0-20	
Copper	0.5000	100	100	80-120	73-127	0	0-20	
Lead	0.5000	106	106	80-120	73-127	0	0-20	
Molybdenum	0.5000	102	101	80-120	73-127	1	0-20	
Nickel	0.5000	105	105	80-120	73-127	0	0-20	
Selenium	0.5000	99	98	80-120	73-127	1	0-20	
Silver	0.2500	98	98	80-120	73-127	0	0-20	
Thallium	0.5000	106	105	80-120	73-127	1	0-20	
Vanadium	0.5000	99	99	80-120	73-127	0	0-20	
Zinc	0.5000	103	103	80-120	73-127	0	0-20	

Total number of LCS compounds : 16

Total number of ME compounds : 0

Total number of ME compounds allowed : 1

LCS ME CL validation result : Pass

L .M

RPD - Relative Percent Difference, CL - Control Limit

N/A





URS Corporation				
915 Wilshire Blvd., Suite 700				
Los Angeles, CA 90017-3437				

N/A
11-12-1644
N/A
EPA 314.0

Project: Barstow Perchlorate / 29403643

Quality Control Sample ID	Matrix	Instrument	Date Prepared	Date Analyzed	I	LCS/LCSD Batch Number	
099-05-203-1,387	Aqueous	IC 13	N/A	12/23/11		111223L01	
Parameter	SPIKE AD	DED LCS %REC	LCSD %REC	%REC CL	RPD	RPD CL	Qualifiers
Perchlorate	25	93	98	85-115	5	0-15	dumero

RPD - Relative Percent Difference, CL - Control Limit

hM





URS Corporation 915 Wilshire Blvd., Suite 700 Los Angeles, CA 90017-3437 Date Received: Work Order No: Preparation: Method:

N/A 11-12-1644 EPA 3510C EPA 8015B (M)

Project: Barstow Perchlorate / 29403643

Quality Control Sample ID	Matrix	Instrument	Date Prepared	Date Analyzed	1	LCS/LCSD Batch Number	
099-14-065-132	Aqueous	GC 46	12/22/11	12/27/11		111222B15A	
Parameter	<u>SPIKE AD</u>	DED_LCS %REC	LCSD %REC	<u>%REC CL</u>	<u>RPD</u>	RPD CL	<u>Qualifiers</u>
TPH as Diesel	2000	97	111	75-117	13	0-13	

RPD - Relative Percent Difference, CL - Control Limit

hM





URS Corporation 915 Wilshire Blvd., Suite 700 Los Angeles, CA 90017-3437 Date Received: Work Order No: Preparation: Method: N/A 11-12-1644 EPA 7470A Total EPA 7470A

Project: Barstow Perchlorate / 29403643

Quality Control Sample ID	Matrix	Instrument	Date Prepared	Date Analyzed		LCS/LCSD Batch Number	
099-04-008-5,751	Aqueous	Mercury	12/22/11	12/22/11		111222L01	
Parameter	SPIKE AD	DED LCS %REC	LCSD %REC	<u>%REC CL</u>	<u>RPD</u>	RPD CL	<u>Qualifiers</u>
Mercury	0.0100	00 91	91	85-121	1	0-10	

RPD - Relative Percent Difference, CL - Control Limit

hM

N/A

11-12-1644

EPA 5030C

EPA 8260B





URS Corporation 915 Wilshire Blvd., Suite 700 Los Angeles, CA 90017-3437 Date Received: Work Order No: Preparation: Method:

Project: Barstow Perchlorate / 29403643

Quality Control Sample ID	Matrix	Instrument	Date strument Prepared)ate alyzed	LCS	I		
099-14-001-6,659	Aqueous	GC/MS QQ	12/22/1	1 12/2	12/22/11		111222L01		
Parameter	SPIKE ADDED	<u>LCS %REC</u>	LCSD %REC	<u>%REC CL</u>	ME CL	RPD	<u>RPD CL</u>	Qualifier	
Benzene	50.00	99	99	80-120	73-127	0	0-20		
Carbon Tetrachloride	50.00	102	102	66-138	54-150	0	0-20		
Chlorobenzene	50.00	103	102	80-120	73-127	1	0-20		
1,2-Dibromoethane	50.00	101	100	80-120	73-127	1	0-20		
1,2-Dichlorobenzene	50.00	104	102	80-120	73-127	2	0-20		
1,2-Dichloroethane	50.00	105	104	80-129	72-137	1	0-20		
1,1-Dichloroethene	50.00	111	92	71-131	61-141	19	0-20		
Ethylbenzene	50.00	102	102	80-123	73-130	1	0-20		
Toluene	50.00	102	101	79-121	72-128	0	0-20		
Trichloroethene	50.00	100	101	80-120	73-127	1	0-20		
Vinyl Chloride	50.00	100	104	70-136	59-147	4	0-20		
Methyl-t-Butyl Ether (MTBE)	50.00	99	100	72-126	63-135	1	0-22		


Total number of LCS compounds :12Total number of ME compounds :0

Total number of ME compounds allowed : 1

LCS ME CL validation result : Pass

~ M

RPD - Relative Percent Difference, CL - Control Limit



hhu

Glossary of Terms and Qualifiers



Work Order Number: 11-12-1644

Qualifier	Definition
<u>Quaimer</u> *	
	See applicable analysis comment. Less than the indicated value.
<	
>	Greater than the indicated value.
1	Surrogate compound recovery was out of control due to a required sample dilution.
2	Therefore, the sample data was reported without further clarification. Surrogate compound recovery was out of control due to matrix interference. The
2	associated method blank surrogate spike compound was in control and, therefore, the
	sample data was reported without further clarification.
3	Recovery of the Matrix Spike (MS) or Matrix Spike Duplicate (MSD) compound was out
-	of control due to matrix interference. The associated LCS and/or LCSD was in control
	and, therefore, the sample data was reported without further clarification.
4	The MS/MSD RPD was out of control due to matrix interference. The LCS/LCSD RPD
	was in control and, therefore, the sample data was reported without further clarification.
5	The PDS/PDSD or PES/PESD associated with this batch of samples was out of control
	due to a matrix interference effect. The associated batch LCS/LCSD was in control and,
0	hence, the associated sample data was reported without further clarification.
6	Surrogate recovery below the acceptance limit.
7	Surrogate recovery above the acceptance limit.
В	Analyte was present in the associated method blank.
BU	Sample analyzed after holding time expired.
E	Concentration exceeds the calibration range.
ET	Sample was extracted past end of recommended max. holding time.
HD	The chromatographic pattern was inconsistent with the profile of the reference fuel
	standard.
HDH	The sample chromatographic pattern for TPH matches the chromatographic pattern of the specified standard but heavier hydrocarbons were also present (or detected).
HDL	The sample chromatographic pattern for TPH matches the chromatographic pattern of
TIDE	the specified standard but lighter hydrocarbons were also present (or detected).
J	Analyte was detected at a concentration below the reporting limit and above the
•	laboratory method detection limit. Reported value is estimated.
ME	LCS/LCSD Recovery Percentage is within Marginal Exceedance (ME) Control Limit
	range.
ND	Parameter not detected at the indicated reporting limit.
Q	Spike recovery and RPD control limits do not apply resulting from the parameter
	concentration in the sample exceeding the spike concentration by a factor of four or
	greater.
SG	The sample extract was subjected to Silica Gel treatment prior to analysis.
X	% Recovery and/or RPD out-of-range.
Z	Analyte presence was not confirmed by second column or GC/MS analysis.
	Solid - Unless otherwise indicated, solid sample data is reported on a wet weight basis, not
	corrected for % moisture. All QC results are reported on a wet weight basis.
	MPN - Most Probable Number

Return to Contents

		г				1						<u> </u>	1				1				F	Page	e 22	of 2
CHAIN OF CUSTODY RECORD									0.1	HC: 43	350		X	X		×	$\overline{\mathbf{X}}$				E C	\mathbf{v}		
X X	Æ			INT)						C-OT] (9) HG							\sim			+			Time:	Time:
00	12	-		(): (PR	-			(A) or (TO-15	.41-0T) 200	N - JiA									\uparrow				1
ST	Date 12/20/11412/21/11	ō 0	0	SAMPLER(S): (PRINT)	د. مرکد	ЪШ			[9.812 to 96	St7 10 9617]	Cr(VI)									T				
Ū,	<u>(II</u>		P.O. NO.	SAMB		ANALYSES			(X147	7/0103) slate	T22 M	$\overline{\mathbf{X}}$										F		
Ō	- 150	┥┟				AL			(027	(8310) or (82	sAN9	<u> </u>							-1			11/21	Date:	Date:
AIN	2	0	d	n						(2808)	PCBs										╞			
Б О	Date	Page	, i , i	Ś		STED				(1808) səb	Pestici													
			19470112	3		EST				(0728) s	SVOC													
						REQUE		(9	re Prep (503	e / Terra Co	IO) n∃													
				کل ا	5	Ц Ш Ш		(0828) səts			өрүхО											(m		
•			CLIENT PROJECT NAME / NUMBER	PROJECT CONTACT:	Pinon					(0928)	\$JOV ,											Z		
	WO # / LAB USE ONLY		CT No	TACT TACT	ã		(/ MTBE (826	X3T8								\square			, L		
	A USI		ROJE	S CON	10		(_) H9T											(uo	(uo	(uo
			ENT P	5 COLO	Robert		(t)	t2-90	o (960-90)			\geq									17 1125		Milati	Vffiliati
	00000		ີ 6	Ba	<u>L9</u>	3		r	1	ן) מי פּאַס	6) H9T	ļ										ture/P	ture//	ture//
2 C						Andrew Vigno Olk . com, Roberto Timo Olks . Com		111			l bləi٦											Keceived by: (Signature/Affiliation)	Received by: (Signature/Affiliation)	Received by: (Signature/Affiliation)
	•				9017	3		LOG CODE		рәлі	Prese	\bowtie										a by: (d by: (d by: (
	suite F					2		LOG		perved	Unpre											ceive	ceive	ceive
tories,	er rcle, S 8577					1					NO. OF	12	2		-		_	1				9 Y	Re	Re
2 Q Q	Cent Sal Ci 4520-					2.0	ARD		E E			Auvers	the Same	- Sa	Culture 1	5	- Ş	-+						
ã	NorCal Service Center 5063 Commercial Circle, Suite H Concord, CA 94520-8577	-9022		Ste. 700	-	5.	K STANDARD		"Decon" cuty		MATRIX	A A	12	Process.	ES	Aguaco	Aqueors	• -						
	Cal S 3 Cor icord,	5) 685		i.	STATEA	哥	X s				ш		0											
ltal	506 Cor	(92		\sim	STA	Don 1					TIME	1120	0800	0440	1100	1215	1230							
ğ			С О	BIND			72 HR		F		SAMPLING		0	Ö	-	\mathbb{Z}	ដ	╉╋		_	_			
C	2		oroantior	a		New			zylono zlata Anuluni Aov		SAN	M										. \		
0	1-142		Ę	- ż		A			14		DATE	102.1	121		<u> </u>		₹.					<u>_</u>	0	
	9284		, é	Wilshine		E-MAIL:	48 HR		1 2	F		2	\tilde{z}_{1}							_		ر		
ധ	atory Way e, CA	94		Ż		<u> </u>	Ĺ	L ID	Kexter X								2111					N		
Calscience Environmental Labora	socal Laboratory \7440 Lincoln Way Garden Grove, CA 92841-1427	(714) 895-5494	Y	915	A	·	24 HR	GLOBAL ID	C + Find		Δ						EB-1221					(e)	re)	(e)
0 C	oCal I 440 Li arden	14) 8	Ś	5				<u> </u>	NNS.		SAMPLE ID		0			-1	ĒB	!			-	gnatul	gnatui	gnatui
Š	ە <u>بر</u> ە •		CLIENT			2	TIME	<u>ц</u>	UCTIO		SAM	6	12	o,	5	N-27	8				į	X: (Si	y: (Si	y: (Si
ů			LABORATORY CLIENT:			TEL 273 PUG 2200	TURNAROUND TIME	COELT EDF	SPECIAL INSTRUCTIONS				3	Ś	3	3	3				-	Relinquished by: (Signature)	Relinquished by: (Signature)	Relinquished by: (Signature)
			ORATI	ADDRESS:		129	RNAROUND SAME DAY	COEI	CIALI		s, voran er	P	1	- 1-	+		ート	र्वेष्ट्राय न्य	1000		Startest	sinbui	inquis	inquis
		-	LAB	ADD	CITY	TEL	٣Ü		SPE		LAB USE ONLY	-	5	er	5		þ					Rel	Rel	Rel

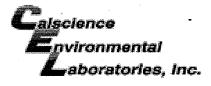
Return to Contents

DISTRIBUTION: Write with that report, oreen and Tenow to client. Please note that pages 1 and 2 of 2 of our T/Cs are printed on the reverse side of the Green and Yellow copies respectively.

			Page 23 of 24
	RK ORDER #: 1 '	1-12-□	644
Laboratories, Inc. SAMPLE REC	EIPT FORM		er <u>/</u> of <u>/</u>
CLIENT: URS CORP			2/2//11
TEMPERATURE: Thermometer ID: SC3 (Criteria: 0.0 °C	– 6.0 °C, not frozen)		
Temperature $4 \cdot 7 \circ C - 0.3 \circ C$ (CF) = 4		lank 🛛 🖂 S	ample
□ Sample(s) outside temperature criteria (PM/APM contact			-
□ Sample(s) outside temperature criteria but received on ic		f sampling.	
□ Received at ambient temperature, placed on ice fo	-		
Ambient Temperature: 🗆 Air 🛛 Filter			Initial: <u></u>
CUSTODY SEALS INTACT:			25
□ Cooler □ □ No (Not Intact)	<u>~</u>	⊐ N/A	Initial: \underline{P}
□ Sample □ □ No (Not Intact)	☑ Not Present		Initial:S
	· · · · · · · · · · · · · · · · · · ·		
SAMPLE CONDITION:	Yes		_
Chain-Of-Custody (COC) document(s) received with sam	•		
COC document(s) received complete			
□ Collection date/time, matrix, and/or # of containers logged in ba			
□ No analysis requested. □ Not relinquished. □ No date/	•	,	-
Sampler's name indicated on COC Sample container label(s) consistent with COC			
Sample container(s) intact and good condition			
Proper containers and sufficient volume for analyses req			
Analyses received within holding time			
pH / Res. Chlorine / Diss. Sulfide / Diss. Oxygen received			
Proper preservation noted on COC or sample container.		~	
□ Unpreserved vials received for Volatiles analysis			Lagues d
Volatile analysis container(s) free of headspace			
Tedlar bag(s) free of condensation			
Solid: □4ozCGJ □8ozCGJ □16ozCGJ □Sleeve (_) □EnCores [®] [□TerraCores [®]	^୬ □
Water: UVOA VOAh UVOAna ₂ U125AGB U125A			
□500AGB □500AGJ □500AGJs □250AGB □2500	-		
□250PB ☑250PBn ☑125PB □125PBznna □100PJ	□100PJ na₂ □		
Air: □Tedlar [®] □Summa [®] Other: □ Trip Bla Container: C: Clear A: Amber P: Plastic G: Glass J: Jar B: Bottle Z: Zip Preservative: h: HCL n: HNO ₃ na ₂ :Na ₂ S ₂ O ₃ na: NaOH p: H ₃ PO ₄ s: H ₂ SO ₄ u:	ank Lot#: La oc/Resealable Bag E: Envel	abeled/Checko ope Review	ed by:

Return to Contents

Page 24 of 24



WORK ORDER #: **11-12-** □ □ Ψ Ψ

SAMPLE ANOMALY FORM

SAMPLES - CONTAINERS & LABELS:	Comments:
☐ Sample(s) NOT RECEIVED but listed on COC	
Sample(s) received but NOT LISTED on COC	
Holding time expired – list sample ID(s) and test	
Insufficient quantities for analysis – list test	
Improper container(s) used – list test	
Improper preservative used – list test	
□ No preservative noted on COC or label – list test & notify lab	
Sample labels illegible – note test/container type	·
Sample label(s) do not match COC – Note in comments	
Sample ID	(-5) LABELED AS TW-23, 12/21/11 @ 12.15
Date and/or Time Collected	@ 12.15
Project Information	
☐ # of Container(s)	
□ Analysis	
Sample container(s) compromised – Note in comments	
Water present in sample container	
🗆 Broken	
☐ Sample container(s) not labeled	
☐ Air sample container(s) compromised – Note in comments	
□ Flat	
□ Very low in volume	
Leaking (Not transferred - duplicate bag submitted)	
\Box Leaking (transferred into Calscience Tedlar $^{ extsf{@}}$ Bag*)	
☐ Leaking (transferred into Client's Tedlar [®] Bag*)	
□ Other:	
HEADSPACE – Containers with Bubble > 6mm or ¼ inch:	
Somplo # Container # of Vials Somplo # Container ID(s) # of Vials Somplo #	Container # of Cont Analysis

Sample # Container # of Vials Received Sample # Container # of Cont. Received Analysis Image: Sample # Image: Sa

*Transferred at Client's request.

Initial / Date: <u>PJ 12 / 2/ /11</u>

SOP T100_090 (08/31/11)

Return to Contents

APPENDIX E – WASTE MANIFESTS

4		ION-HAZARDOUS	1. Generator ID Number	1		3. Emergency Response		4. Waste	Tracking Nun	nber 0005740				
		VASTE MANIFEST enerator's Name and Mailin		REQUIRED	1	800-42		_		0305718				
			ai Water Quality (Control Board	C	Generator's Site Addres	s (if different th	han mailing add	ress)					
		14440 Civic Drive, Suile 200, Victorville, CA. 92392 30433 Poplar Street, Beretow, CA. 92311												
	1.5	Generator's Phone:												
	6, Tra	ansporter 1 Company Nam	e					U.S. EPA ID	Number					
			ed Services, Inc.		CAR000148338									
	7. Tra	ansporter 2 Company Nam	e					U.S. EPA ID		0000110000				
		signated Facility Name and						U.S. EPA ID	Number					
		130 W. 16th Stra												
								i.	C	AD028409019				
	Facili	ty's Phone:	Long Beech, C/	A. 90813 562-43	2-6446	10.0-1			T					
		9. Waste Shipping Name	and Description			10. Conta No.		11. Total Quantity	12. Unit Wt./Vol.					
L	1	1.				140.	Туре	Quantity	VVL/VOI,					
TOR		Man Linninday	us Wento Liquid (Planna Milatard			TT	FE						
ERA		PROTPUTALENCED	on ansato radiato (Decon vieler)		1	-DM 3	55	G					
GENERATOR	1	2.			14									
0														
	(mail													
		3.							3					
		-												
	-													
	-	4.				1.								
					-									
	13. St	ecial Handling Instructions	s and Additional Information											
				endling. Weights o number (600) 424-6		10 10C.	Profiled Project 6			32.5				
	14. G	ENERATOR'S/OFFEROR'	S CERTIFICATION: I hereby	y declare that the contents of thi	is consignment are					and are classified, packaged				
	m	arked and labeled/placarde	ed, and are in all respects in	proper condition for transport ac	cording to applicab	le international and nati	onal governme	ental regulations	5.	and are endedned, publicages,				
	Gene	rator's/Offeror's Printed/Typ	ped Name	ast	Signa	ture	9	Hart	2	Month Day Year				
•	15 In	ternational Shipments	I'm c.	1024	_	Im	6+	NO22		1 13 16				
INT'L			Import to U.S.	L	Export from U.S									
-		porter Signature (for expor ansporter Acknowledgmen				Date leav	ng U.S.:							
TRANSPORTER		porter 1 Printed/Typed Nar			Signa	ture				Month Day Year				
POF			Ben	BUILD	5 1		2			111/8/12				
ANS	Trans	porter 2 Printed/Typed Nar	me	1.10	Signa	ture	1			Month Day Year				
TR														
	17, D	iscrepancy												
T	17a I	Discrepancy Indication Spa	ce Quantity	🗌 туре		Residue		Partial Re	ection	Full Rejection				
									Jacusti					
1						Manifest Reference M	lumber:							
Ł	176.4	Alternate Facility (or Gener	ator)					U.S. EPA ID	Number					
ACIL	-							1						
DF		ty's Phone: Signature of Alternate Facil	ity (or Generator)							Month Day Year				
ATE	174.4	signature of Alternate Facil	ity (or denotator)		1-					Monin Day Tear				
IGN						-								
DESIGNATED FACILITY		LIZE												
1		11												
	18. De	esignated Facility Owner of	r Operator: Certification of re	ceipt of materials covered by the	e manifest except a	s noted in Item 17a								
	Printe	d/Typed Name	Par.		Signa	ture				Month Day Year				
¥	1	TEWIST	120			X				0 2012				
169	BLC	-0 5 11977 (Rev.	9/09)							TRANSPORTER #1				

۰.

4	NON-HAZARDOUS WASTE MANIFEST	1. Generator ID Number	IIPED	2. Page 1 of	3. Emergency Respo	onse Phone	4. Waste Tr	acking Num	ber 0305716				
	5. Generator's Name and Mailin	ng Address			Generator's Site Add		than mailing addr	ess)	0000110				
	14440 Civic Drive	al Water Quality Contro , Sube 200, Victorville,			30433 Pop	lar Street,	Barstow,	CA. 923	11				
	Generator's Phone: 6. Transporter 1 Company Name U.S. EPA ID Number												
	American Integrated Services, Inc. CARODOLARSSB 7. Transporter 2 Company Name U.S. EPA ID Number												
	8. Designated Facility Name an Crosby & Overton 1630 W. 18th Sim	, Inc.			Ŧ		U.S. EPA ID	U.S. EPA ID Number					
	Facility's Phone:	Lona Beach, CA. 908	13 662-432	5445		1	CAD028408018						
	9. Waste Shipping Name				10. C	ontainers Type	11. Total Quantity	12. Unit Wt./Vol.					
GENERATOR -	1. Non-Hazardo	us Wlaste Solid (Soil)			27	DM	15.000	Р					
- GENE	2.			14.1									
	3.												
	4.												
	13. Special Handling Instruction	and Additional Information											
	epproximate. 24 I 14. GENERATOR'S/OFFEROR	Sour emergiency numbers SCERTIFICATION: I hereby declare ed, and are in all respects in proper co ped Name	that the contents of this	consignment are	fully and accurately ole international and	Project described above national governm	it: 32009		And are classified, packaged, Month Day Year				
5	15. International Shipments Transporter Signature (for expor	Import to U.S.		Export from U.		entry/exit:			1 10 10				
-	16. Transporter Acknowledgmer				Date	eaving U.S.:							
SPOR	Transporter 1 Printed/Typed Na			Signa	ature				Month Day Year				
-	Transporter 2 Printed/Typed Na	Ben T	BUISOS	Signa	ature	2			Month Day Year				
6 L	 Discrepancy Discrepancy Indication Spa 	ace Quantity	Птуре		Residue								
		ection	Full Rejection										
	17b. Alternate Facility (or Gener	ator)			Manifest Reference		U.S. EPA ID N	lumber					
FACILI	Facility's Phone:		Ĩ	1									
UESIGNALEU FACILITY	17c. Signature of Alternate Facil	ity (or Generator)		Month Day									
nesi	tilt					i.							
		r Operator: Certification of receipt of m	aterials covered by the	manifest except a	s noted in Item 17a								
	Printed/Typed Name	, visterse		Signa	ture				Month Day Year				
69-	BLC-0 5 11977 (Rev.	No. of Concession, and Concess		N.					TRANSPORTER #1				

. . . .