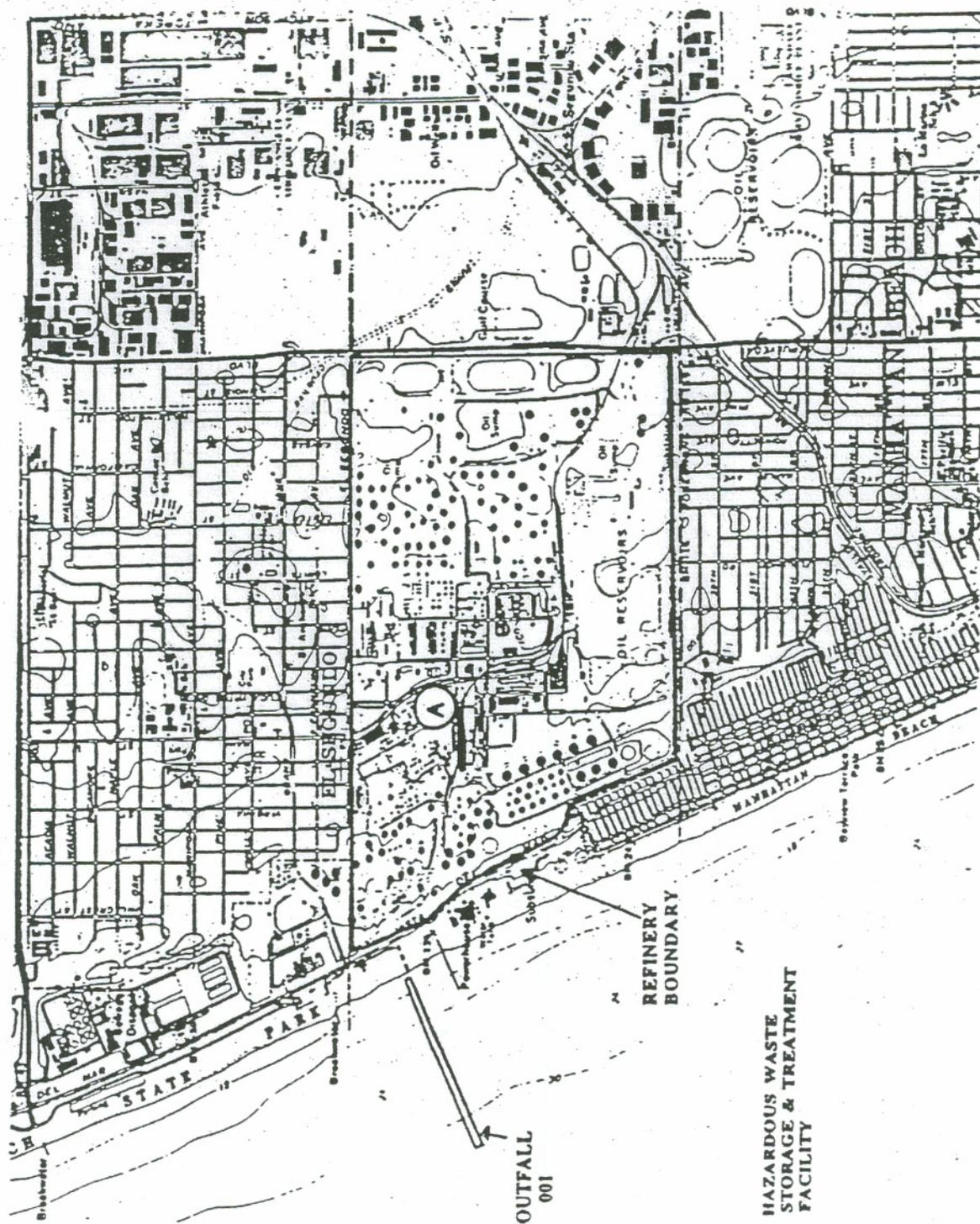
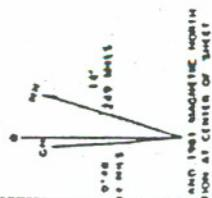


FIGURE 1

MAP 1  
U.S.G.S. TOPOGRAPHICAL MAP  
OF EL SEGUNDO REFINERY



SCALE 1:24000



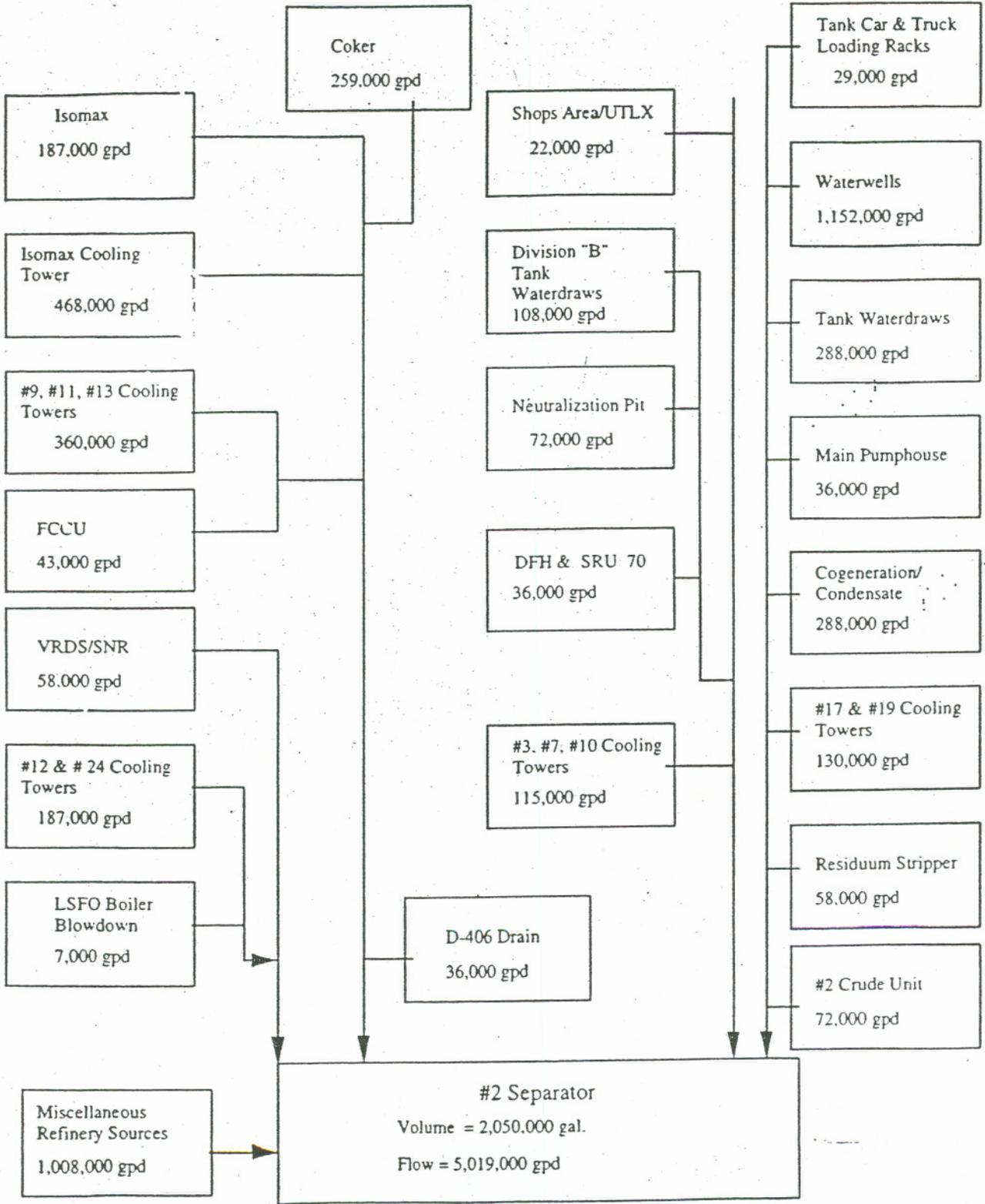
OUTFALL  
001

REFINERY  
BOUNDARY

A - HAZARDOUS WASTE  
STORAGE & TREATMENT  
FACILITY

FIGURE 2

# #2 Separator Flow Contributors\*



\* All flows could change significantly because of variability in refinery systems

FIGURE 3

### #4 Separator Flow Contributors\*

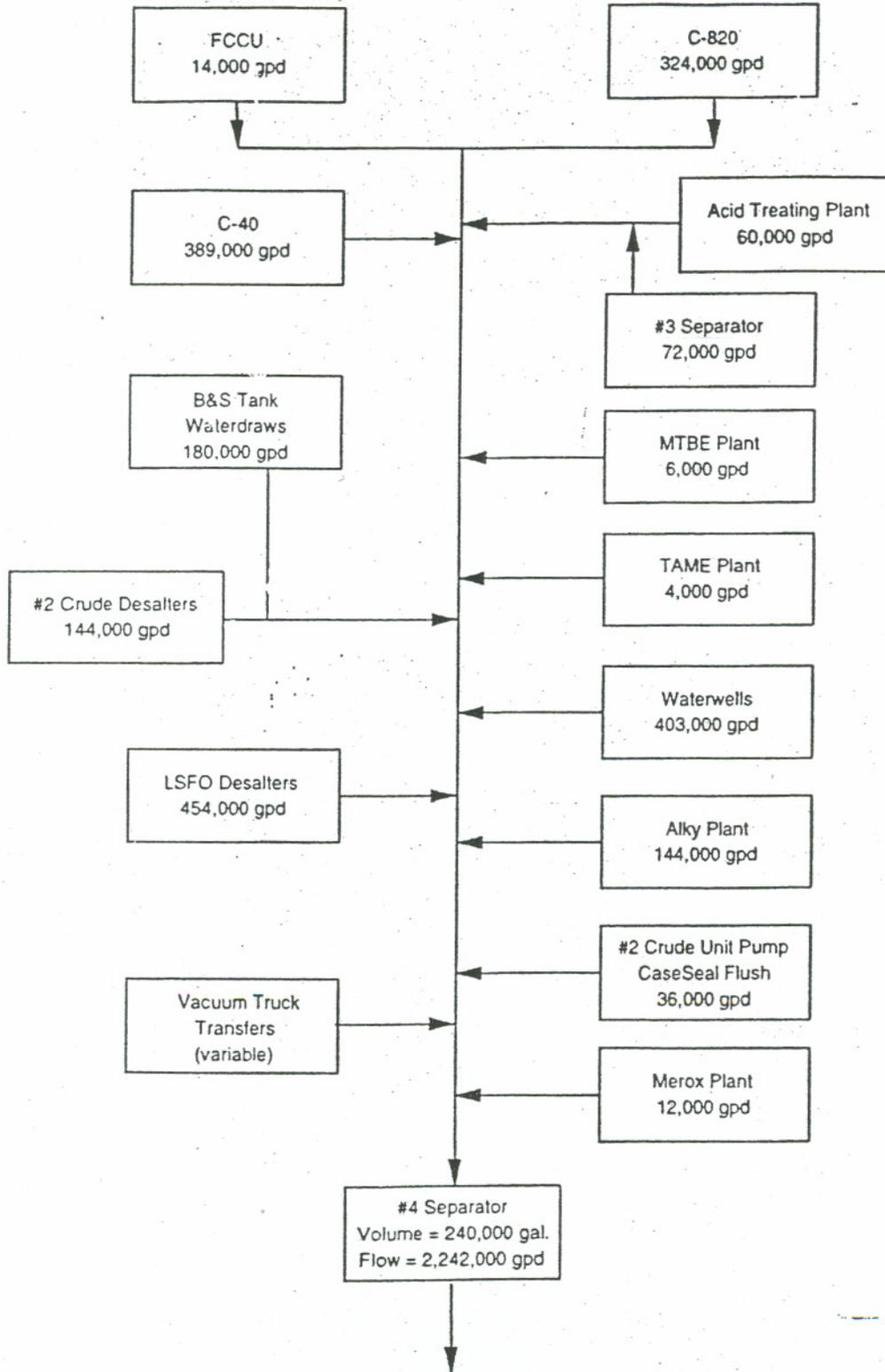
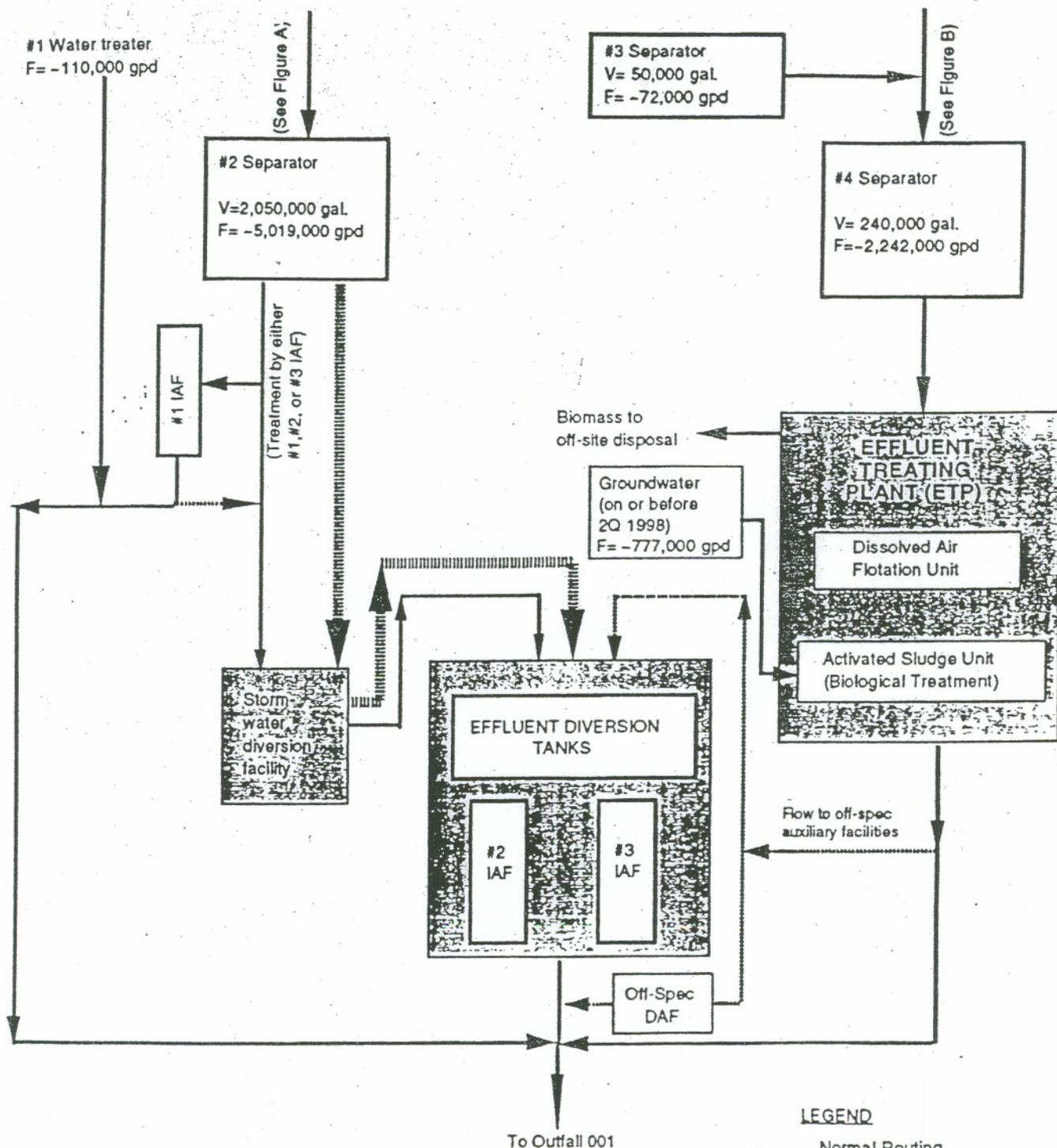


FIGURE 4

# Outfall Flow Contributors\*



LEGEND

- Normal Routing
- - - Off-Spec Flow Routing
- ▨ High Flow Routing