GeoTracker

Steven Mullery State Water Resources Control Board Division of Water Quality

Purpose

- Highlights sites that directly impact or may have the potential to impact groundwater.
- Tracks and archives compliance data from authorized or unauthorized discharges of waste to land, or unauthorized releases of hazardous substances from underground storage tanks.

Programs

- Leaking Underground Storage Tanks (LUST) Cleanup
- Site Cleanup Program (SCP)
- Military
- Land Disposal
- Waste Discharge Requirement (WDR)
- Agricultural Waivers Program (Irrigated Lands Regulatory Program)
- Oil and Gas Monitoring

Statistics

- Average Day
 - 475,000 website hits
 - 450 Electronic data submittals from Regulated community
 - 400 Regulator document uploads
- Overall (uploads from Regulated community)
 - Over 1.64 million submittals
 - Over 230 million analytical results
 - Over 12.2 billion business data elements

Data from EcoInteractive Inc.

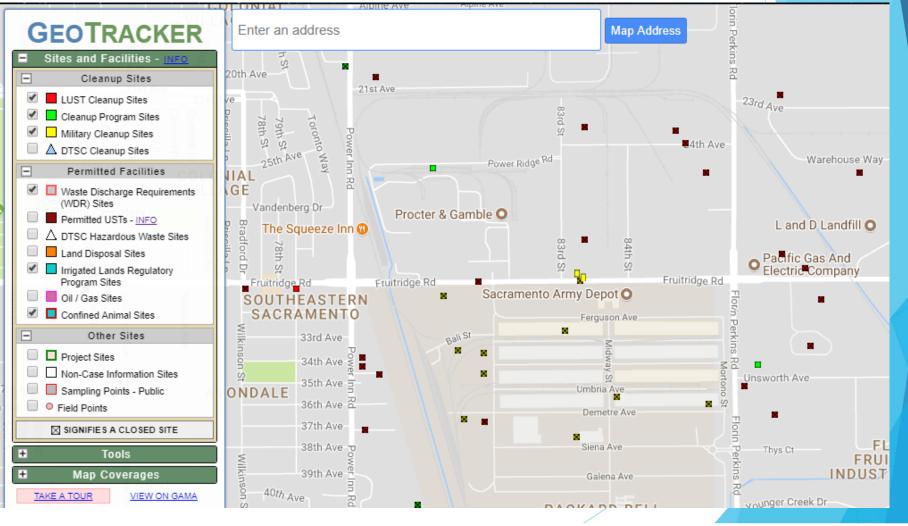
Ways to Find Information

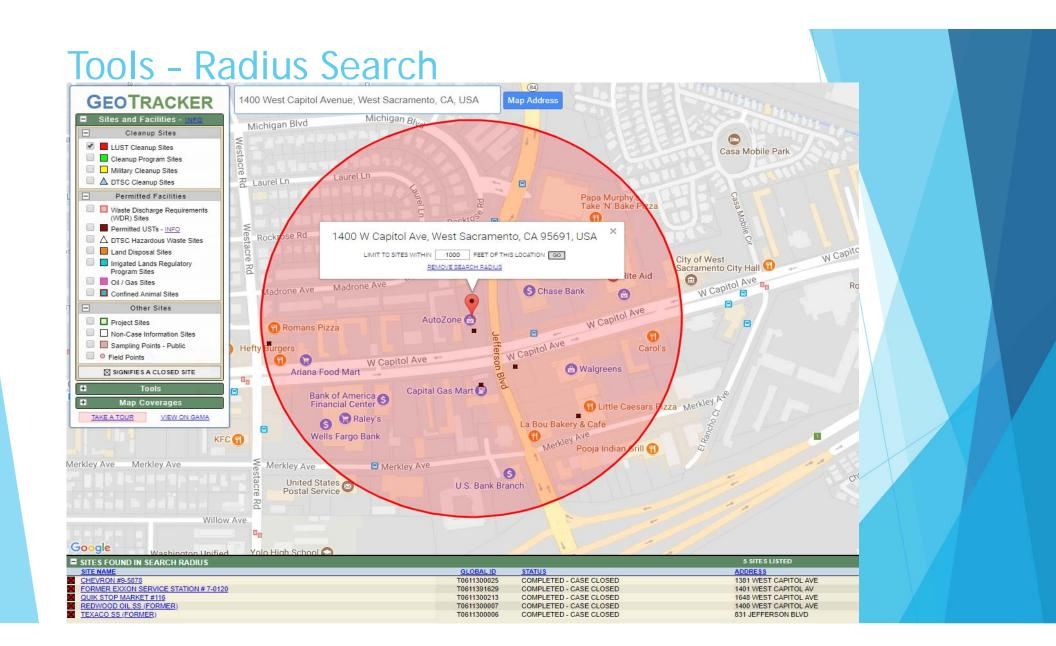
- GeoTracker Map
 - Site Information
- Flat Files
 - Download Data
 - Download ESI Data



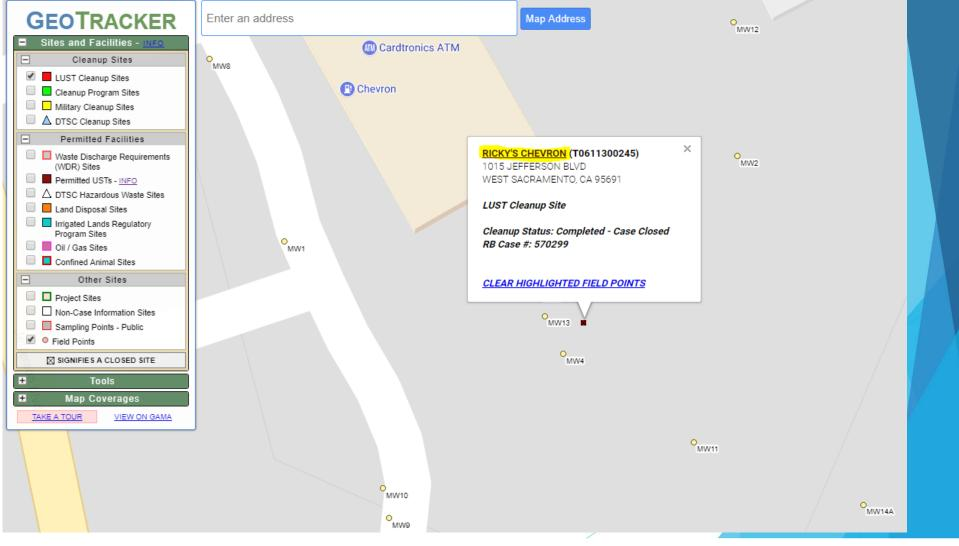
Public Access https://geotracker.waterboards.ca.gov/ STATE WATER RESOURCES CONTROL BOARD GEOTRACKER $\widehat{}$ Tools Information Reports **UST Case Closures** Search GeoTracker Q

Sites and Facilities





Site Information



Site Information - Summary

	Tools	Reports	UST Case Closures	Information	se
CKY'S CHEVR	ON (T0611300245) - (I	MAP)		<u>Sign up f</u>	FOR EMAIL ALEF
15 JEFFERSON B EST SACRAMENT DLO COUNTY <i>IST CLEANUP SIT</i> INTABLE CASE SUMMARY	O, CA 95691 Æ <u>(INFO)</u>			CLEANUP OVERSIGHT AGENCIES CENTRAL VALLEY RWOCE (REGION 55) (LEAU CASEWORKER: DAVID STAVAREK YOLO COUNTY CASEWORKER: ALEEM SHAFT CUF Claim #: CUF Claim #: CUF Amount Paid;	9) - CASE #: 570299 14544 B \$486,
ummary Case Review	vs Cleanup Action Report Regul	atory Activities Environmental Data (I	ESI) Site Maps / Documents Community	Involvement Related Cases LUST CUF Data	
Regulatory Profile	1			PRINTABLE	CASE SUMMARY
EANUP STATUS -	DEFINITIONS				
	CLOSED AS OF 6/26/2012 - C	EANUP STATUS HISTORY			
	IINANTS OF CONCERN		POTENTIAL MEDIA OF		
ASOLINE				DRINKING WATER SUPPLY	10110
<u>LE LOCATION</u> EGIONAL BOARD		USER DEFINED BENI	<u>EFICIAL USE</u> . SUPPLY, GW - FRESHWATER	DESIGNATED BENEFICIAL USE(S) - DEFINIT MUN, AGR, IND, PROC	IONS
GIONAL BOARD			V - GROUNDWATER RECHARGE, GW		
			SS SUPPLY (PROC), GW - INDUSTRIA		
			PPLY (IND), GW - MUNICIPAL AND	-	
			SW - AGRICULTURAL SUPPLY, SW -		
			PORT FISHING, SW - FRESHWATER		
			V - MUNICIPAL AND DOMESTIC SUPP	LY,	
		SW - NAVIGATION, SV	V - SPAWNING, REPRODUCTION, AND	D/OR	
			IT, SW - WATER CONTACT RECREATI	ON,	
		EARLY DEVELOPMEN	in, our maren contract internet an		
			Y ENHANCEMENT, SW - WETLAND		
			Y ENHANCEMENT, SW - WETLAND		
OWR GROUNDWATE	R SUB-BASIN NAME	SW - WATER QUALIT	Y ENHANCEMENT, SW - WETLAND	IED NAME	

The case was opened following an unauthorized release from an underground storage tank system at the subject site. Corrective action is underway as directed by the CVRWQCB. Corrective action may consist of preliminary site investigation, planning and implementation of remedial action, verification monitoring, or a combination thereof. A summary of the site history is available by clicking on either the "Cleanup Status History", "Regulatory Activities" or the "Site Maps/Documents" tab. For a complete site history the case file at the CVRWQCB should be consulted.

Site Information - Environmental Data

RICKY'S CHEVRON (T0611300245) - (MAP)

1015 JEF WEST SA YOLO CO LUST C PRINTABLE

SIGN UP FOR EMAIL ALERTS

YOLO COUNT LUST CLEAN	MENTO, CA 95691						CENTRAL VALL CASEWORI YOLO COUNTY	KER: <u>ALEEM SHAFI</u> ssigned:	(LEAD) - CASE #: 570299 14544 B \$486,390
Summary Cas	e Reviews Cleanup Action Report	Regulatory Activities	Environmental Data	ESI) Site Maps	Documents	Community Involvement	Related Cases	LUST CUF Data	
Individual Well	Analytical Data								
		MIN DERTU T							
FIELD POINT NAME B7-71-75	FIELD POINT CLASS Remediation/Groundwater Monitoring Wel	MIN DEPTH T		TH TO WATER	DEPTH - IN	OP OF CASING TO WELL SCP	CEEN LENG	TH OF WELL SCREEN	FIELD POINT DESCRIPTION
B8-46-50	Remediation/Groundwater Monitoring Wel								
EW-1	Remediation/Groundwater Monitoring Wel								
EW1	Remediation/Groundwater Monitoring Wel		ŧ	16.84					
MW-16E	Remediation/Groundwater Monitoring Wel					100 feet		5 feet	
MW1	Remediation/Groundwater Monitoring Wel	9.75		16.21					
<u>MW10</u>	Remediation/Groundwater Monitoring Wel	10.19)	16.32					
<u>MW10A</u>	Remediation/Groundwater Monitoring Wel	12.17	7	15.62					
<u>MW11</u>	Remediation/Groundwater Monitoring Wel	I 11.36	3	17.51					
<u>MW11B</u>	Remediation/Groundwater Monitoring Wel	I 13.35	5	17.08					
<u>MW12</u>	Remediation/Groundwater Monitoring Wel	I 11.50)	17.48					
<u>MW12B</u>	Remediation/Groundwater Monitoring Wel	I 13.36	3	17.02					
<u>MW13</u>	Remediation/Groundwater Monitoring Wel	I 11.30)	16.66					
MW13D	Remediation/Groundwater Monitoring Wel	I 12.52	2	16.20					
<u>MW14A</u>	Remediation/Groundwater Monitoring Wel	I 8.46		14.60					

Laboratory Analytical Reports (EDF)		EXPORT ALL ED	OF DATA FOR THIS CASE TO EXCEL
TITLE	QUARTER	SUBMITTED BY	SUBMIT DATE
10-29-2003 SOIL SAMPLES	Q4 2003	ROBERT MARTY	7/27/2004
4TH QUARTER 2003	Q4 2003	ROBERT MARTY	7/27/2004
1ST QUARTER 2004	Q1 2004	ROBERT MARTY	10/8/2004
2ND QTR 2004	Q2 2004	ROBERT MARTY	8/8/2004
2ND QUARTER 2004-2	Q2 2004	ROBERT MARTY	8/8/2004
3RD QTR 2004	Q3 2004	ROBERT MARTY	9/10/2004
4TH QUARTER 2004	Q4 2004	ROBERT MARTY	12/20/2004
1ST QTR 2005	Q1 2005	ROBERT MARTY	8/3/2005
QUARTERLY REPORT - SECOND QUARTER 2005	Q2 2005	ROBERT MARTY	12/1/2005
QUARTERLY REPORT - THIRD QUARTER 2005	Q3 2005	ROBERT MARTY	12/1/2005

Site Information – Environmental Data

RICKY'S CHEVRON (T0611300245) - (MAP) SIGN UP FOR EMAIL ALERTS 1015 JEFFERSON BLVD CLEANUP OVER SIGHT AGENCIES WEST SACRAMENTO, CA 95691 CENTRAL VALLEY RWQCB (REGION 5S) (LEAD) - CASE #: 570299 YOLO COUNTY CASEWORKER: DAVID STAVAREK LUST CLEANUP SITE (INFO) YOLO COUNTY PRINTABLE CASE SUMMARY / CSM REPORT CASEWORKER: ALEEM SHAFI CUF Claim #: 14544 в CUF Priority Assigned: CUF Amount Paid: \$486,390 Summary Case Reviews Cleanup Action Report Regulatory Activities Environmental Data (ESI) Site Maps / Documents Community Involvement Related Cases LUST CUF Data (...) EXPORT ALL GEO_XY DATA FOR THIS CASE TO EXCEL Well Latitude / Longitude Data (GEO_XY) TITLE SUBMITTED BY SUBMIT DATE RICKY'S CHEVRON GEO_XY ROBERT MARTY 8/4/2005 GEO_XY(EW-1/MW-16E) ROBERT MARTY 12/30/2008 Well Survey Data (GEO_Z) EXPORT ALL GEO_Z DATA FOR THIS CASE TO EXCEL TITLE SUBMIT DATE SUBMITTED BY RICKY'S GEO_Z ROBERT MARTY 8/4/2005 GEO_Z(EW1/MW16E) ROBERT MARTY 12/30/2008 Well Depth to Water Data (GEO_WELL) EXPORT ALL GEO WELL DATA FOR THIS CASE TO EXCEL

TITLE	SUBMITTED BY	SUBMIT DATE
RICK'S CHEVRON 2ND QTR 2004	ROBERT MARTY	8/6/2004
RICKY'S CHEVRON 3RD QTR 2004	ROBERT MARTY	9/14/2004
RICKY'S CHEVRON 1ST QTR 2004	ROBERT MARTY	10/8/2004
RICKY'S CHEVRON 4TH QTR 2004	ROBERT MARTY	12/20/2004
	/	

(...)

Site Information - Site Maps/Documents

RICKY'S CHEVRON (T0611300245) - (MAP)

SIGN UP FOR EMAIL ALERTS

1015 JEFFERSON BLVD WEST SACRAMENTO, CA 95691 YOLO COUNTY <i>LUST CLEANUP SITE</i> (INFO) PRINTABLE CASE SUMMARY / CSM REPORT	CLEANUP OVERSIGHT AGENCIES CENTRAL VALLEY RWQCB (REGION 5S) (LEAD) - CASE #: 57029 CASEWORKER: <u>DAVID STAVAREK</u> YOLO COUNTY CASEWORKER: <u>ALEEM SHAFI</u>	
	<u>CUF Claim #:</u> <u>CUF Priority Assigned:</u>	14544 B
	CUF Amount Paid:	\$486,390
Summary Case Reviews Cleanup Action Report Regulatory Activities Environmental Data (ESI) Site Maps / Documents Community Involvement	Related Cases LUST CUF Data	

Site Maps (GEO_MAP), Boring Logs (GEO_BORE) and KML / KMZ Files TITLE SUBMITTED BY SUBMITTED SIZE GEO MAP ROBERT MARTY (AUTH_RP) 10/11/2004 86 KB GEO_MAP ROBERT MARTY (AUTH_RP) 8/3/2005 114 KB ROBERT MARTY (AUTH_RP) GEO_BORE (MW13) 8/4/2005 252 KB EW-1 GEO_BORE (EW-1) ROBERT MARTY (AUTH_RP) 2/2/2009 62 KB MW-16E GEO_BORE (MW-16E) ROBERT MARTY (AUTH_RP) 2/2/2009 90 KB

Site Documents				
TITLE	TYPE	SUBMITTED BY	DOCUMENT DATE	SIZE
NO FURTHER ACTION REQUIRED, RICKY' CHEVRON/FORMER JEFFERSON VIDEO AND GAS, 1015 JEFFERSON BOULEVARD, WEST SACRAMENTO, YOLO COUNTY (LUSTIS NO. 570299)	CLOSURE/NO FURTHER ACTION LETTER	DAVID F. STAVAREK (REGULATOR)	6/26/2012	
WELL DESTRUCTION REPORT	WELL DESTRUCTION REPORT	ROBERT MARTY (AUTH_RP)	6/21/2012	1,110 KB
WORK PLAN REVIEW, RICKY'S CHEVRON (FORMER JEFFERSON VIDEO AND GAS), 1015 JEFFERSON BOULEVARD, WEST SACRAMENTO, YOLO COUNTY, LUSTIS #570209	STAFF LETTER	DAVID F. STAVAREK (REGULATOR)	3/1/2012	
RICKYS CHEVRON - MW DESTRUCTION WORKPLAN	WELL DESTRUCTION WORKPLAN	ROBERT MARTY (AUTH_RP)	2/12/2012	1,243 KB
REQUEST FOR WORK PLAN, FORMER JEFFERSON VIDEO AND GAS/RICKY'S CHEVRON, 1015 JEFFERSON BOULEVARD, WEST SACRAMENTO, YOLO COUNTY, LUSTIS NO. 570321	STAFF LETTER	DAVID F. STAVAREK (REGULATOR)	1/30/2012	

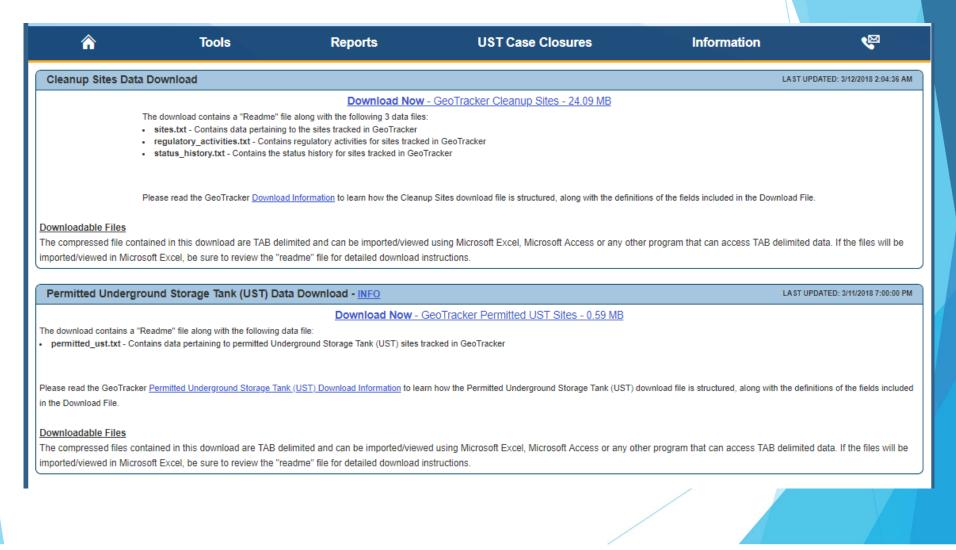
Site Information - Site Maps/Documents

RICKY'S CHEVRON (T0611300245) - (MAP)		SIGN UP FOR EMAIL ALERTS
1015 JEFFERSON BLVD WEST SACRAMENTO, CA 95691 YOLO COUNTY <i>LUST CLEANUP SITE (INFO)</i> PRINTABLE CASE SUMMARY / CSM REPORT		CLEANUP OVERSIGHT AGENCIES CENTRAL VALLEY RWQCB (REGION 5S) (LEAD) - CASE #: 570299 CASEWORKER: DAVID STAVAREK YOLO COUNTY CASEWORKER: ALEEM SHAFT CUF Claim #: 14544 CUF Priority Assigned: B CUF Amount Paid: \$486,390
Summary Case Reviews Cleanup Action Report Regulatory Activities Env	vironmental Data (ESI) Site Maps / Documents Community Involvement	Related Cases LUST CUF Data

Petition Documents				
NO PETITION DOCUMENT SUBMITTALS FOUND FOR THIS FACIL	LITY.			
Monitoring Reports				
TITLE	TYPE	SUBMITTED BY	DOCUMENT DATE	SIZE
QUARTERLY REPORT - SECOND QUARTER 2011	MONITORING REPORT - QUARTERLY	ROBERT MARTY (AUTH_RP)	8/12/2011	13,959 KB
QUARTERLY REPORT - FIRST QUARTER 2011	MONITORING REPORT - QUARTERLY	ROBERT MARTY (AUTH_RP)	6/20/2011	5,667 KB
QUARTERLY REPORT - FOURTH QUARTER 2010	MONITORING REPORT - QUARTERLY	ROBERT MARTY (AUTH_RP)	2/1/2011	4,663 KB
QUARTERLY REPORT - THIRD QUARTER 2010	MONITORING REPORT - QUARTERLY	ROBERT MARTY (AUTH_RP)	11/11/2010	10,279 KB
QUARTERLY REPORT - SECOND QUARTER 2010	MONITORING REPORT - QUARTERLY	ROBERT MARTY (AUTH_RP)	7/22/2010	10,197 KB
ANNUAL REPORT - FOURTH QUARTER 2009	MONITORING REPORT - ANNUALLY	ROBERT MARTY (AUTH_RP)	1/20/2010	16,608 KB
QUARTERLY REPORT - THIRD QUARTER 2009	MONITORING REPORT - QUARTERLY	ROBERT MARTY (AUTH_RP)	11/16/2009	6,352 KB
QUARTERLY REPORT - FIRST QUARTER 2009	MONITORING REPORT - QUARTERLY	ROBERT MARTY (AUTH_RP)	4/6/2009	6,489 KB
QUARTERLY REPORT - FOURTH QUARTER 2008	MONITORING REPORT - QUARTERLY	ROBERT MARTY (AUTH_RP)	2/10/2009	4,971 KB
QUARTERLY REPORT - THIRD QUARTER 2008	MONITORING REPORT - QUARTERLY	ROBERT MARTY (AUTH_RP)	11/14/2008	13,242 KB
QUARTERLY REPORT - SECOND QUARTER 2008	MONITORING REPORT - QUARTERLY	ROBERT MARTY (AUTH_RP)	7/25/2008	5,204 KB
QUARTERLY REPORT - FIRST QUARTER 2008	MONITORING REPORT - QUARTERLY	ROBERT MARTY (AUTH_RP)	5/28/2008	4,735 KB

(...)

Download Data



Download ESI Data

â	Tools	Reports	UST Case Closures	Information	A
	Download ESI Data	1	L	AST UPDATED: 3/11/2018 11:28:38 AM	
		EDF DOCUMENTATION	GEO XY / GEO Z / GEO W	ELL DOCUMENTATION	
	Alameda 📧	F] [GEO_XY] [GEO_Z] [GEO_WELL] [FIELD_POI	Orange [EDF] [GEO_XY] [GEO_Z] [GEO_WELL]	[FIELD_POINTS]	
		GEO_XYI (GEO_Z) (GEO_WELL) (FIELD_POINTS			
] [GEO_XY] [GEO_Z] [GEO_WELL] [FIELD_POIN			
		EO_XY] [GEO_Z] [GEO_WELL] [FIELD_POINTS]	Riverside (EDF) (GEO_XY) (GEO_Z) (GEO_WE		
		EDE) (GEO_XY) (GEO_Z) (GEO_WELL) (FIELD_PO			
		[GEO_XY] [GEO_Z] [GEO_WELL] [FIELD_POINT:			
		a (EDF) (GEO XY) (GEO Z) (GEO WELL) (FIEL			
		DF] [GEO_XY] [GEO_Z] [GEO_WELL] [FIELD_PO			
		EDF) (GEO XY) (GEO Z) (GEO WELL) (FIELD PO			
		[GEO_XY] [GEO_Z] [GEO_WELL] [FIELD_POINTS			
		GEO_XY] [GEO_Z] [GEO_WELL] [FIELD_POINTS]	•		
		EDF) (GEO_XY) (GEO_Z) (GEO_WELL) (FIELD_PC			
		(GEO_XY) (GEO_Z) (GEO_WELL) (FIELD_POIN			
	-	0_XY] [GE0_Z] [GE0_WELL] [FIELD_POINTS]	Santa Clara (EDF) (GEO_XY) (GEO_Z) (GEO		
		O XY) [GEO Z] [GEO WELL] [FIELD POINTS]	Santa Cruz (EDF) (GEO XY) (GEO Z) (GEO)		
	-	GEO_XY] [GEO_Z] [GEO_WELL] [FIELD_POINTS]			
		O XY] [GEO Z] [GEO WELL] [FIELD POINTS]	Sierra (EDF) (GEO_XY) (GEO_Z) (GEO_WELL) (
		[GEO_XY] [GEO_Z] [GEO_WELL] [FIELD_POINT	-		
	-	(EDF) (GEO_XY) (GEO_Z) (GEO_WELL) (FIELD			
		[GEO_XY] [GEO_Z] [GEO_WELL] [FIELD_POINT			
		EO XY] [GEO Z] [GEO WELL] [FIELD POINTS]	Stanislaus (EDF) (GEO_XY) (GEO_Z) (GEO_V		
		DF] [GEQ_XY] [GEQ_Z] [GEQ_WELL] [FIELD_PO			
		(EDF) (GEO_XY) (GEO_Z) (GEO_WELL) (FIELD			
		IGEO XY] IGEO Z) IGEO WELL] IFIELD POINT			
		(GEO_XY) (GEO_Z) (GEO_WELL) (FIELD_POINTS			
		<u>ieo XY) (Geo Z) (Geo Well) (Field Points)</u> DE) (Geo XY) (Geo Z) (Geo Well) (Field Po			
		<u>DF) (GEO_XY) (GEO_Z) (GEO_WELL) (FIELD_PO</u> EO_XY) (GEO_Z) (GEO_WELL) (FIELD_POINTS)	Yolo (EDF) (GEO_XY) (GEO_Z) (GEO_WELL)		
		<u>EO_XY] [GEO_Z] [GEO_WELL] [FIELD_POINTS]</u> <u>[GEO_XY] [GEO_Z] [GEO_WELL] [FIELD_POINT</u>			
	HEYANA (EDF)		ewide Download (EDF)	ELD_POINTO)	
	Note: To download GEO, PE		te Maps / Documents tab for a case and right-click to save each in	ndividual document to your local machine	

Contact Information

Steven Mullery Phone: (916) 341-5850 Email: <u>Steven.Mullery@waterboards.ca.gov</u>

Hamid Foolad Phone: (916) 341-5791 Email: <u>Hamid.Foolad@waterboards.ca.gov</u>

GeoTracker Help Desk Phone: 1 (866) 480-1028 Email: <u>Geotracker@waterboards.ca.gov</u>

