APPENDIX A REVISED TENTATIVE ORDER

CALIFORNIA REGIONAL WATER QUALITY CONTROL BOARD SAN FRANCISCO BAY REGION

REVISED TENTATIVE ORDER

UPDATED WASTE DISCHARGE REQUIREMENTS AND RECISSION OF ORDER NOS. 76-9, 77-138, AND 86-41 FOR:

CITY OF BERKELEY BERKELEY LANDFILL BERKELEY, ALAMEDA COUNTY

The California Regional Water Quality Control Board, San Francisco Bay Region (hereinafter the Regional Water Board), finds that:

DISCHARGER AND LOCATION

1. The City of Berkeley (referred to herein as the Discharger) owns the closed Berkeley Landfill (the Landfill). The Landfill is an approximately 90-acre site located in the City of Berkeley, bounded by San Francisco Bay waters on the west, north, and east sides and Spinnaker Way and the Berkeley Marina on the south (Figure 1). The site is maintained as recreational space and is predominantly used as a public park (Cesar Chavez Park).

PURPOSE OF ORDER UPDATE

- 2. The primary objectives of this Order are to update the Discharger's current Waste Discharge Requirements (WDRs) to:
 - a. Reflect changes in closed landfill regulation since closure of the Landfill in 1990;
 - b. Require the Discharger to apply for coverage under the General Industrial Storm Water Permit;
 - c. Require an Operations and Maintenance Plan;
 - d. Require an evaluation of the Landfill's Leachate Barrier and Sump Collection System; and
 - e. Update the Landfill's Self-Monitoring Program.

SITE DESCRIPTION AND HISTORY

- 3. **Dates of Operation and Closure**: The Landfill began accepting non-hazardous municipal solid waste (class-III) in 1961 and continued operations until 1983, after which asphalt, concrete and clean fill was imported for foundation materials and use as final cover. The Landfill was formally closed in phases over the period 1981 through 1990, and is currently undergoing post closure monitoring and maintenance.
- 4. **Landfill Construction**: The Landfill was constructed on the Bay margin by filling wetlands and shallows. Perimeter levees were constructed extending into the Bay to create cells for

waste placement. Built between 1957 and 1968, the levees were originally a series of earth, rock, and concrete material, but were improved in the late 1970's via Regional Water Board requirements to include the construction of slurry trenches (where necessary to prevent seeps), and placement of riprap armor protection. The levees are trapezoidal with approximate 1:1.5 (horizontal to vertical (H:V)) side slopes and a top width of 25 feet.

- 5. **Waste Characterization**: It is estimated that approximately 1.5 million tons of residential, commercial, and industrial waste was disposed of at the Landfill.
- 6. **Landfill Base Liner**: There is no engineered base liner at the Landfill. In keeping with practices at the time, wastes were disposed of directly on to San Francisco Bay Mud within the perimeter levees. The thickness of Bay Mud beneath the Landfill footprint ranges between 3.5 ft and 16.5 ft above the first water bearing unit (sand aquifer). The hydraulic conductivity of Bay Mud is reported to range between 10⁻⁴ and 10⁻⁸ cm/s, and thus it is considered to have low-permeability.
- 7. **Landfill Final Cover**: The Landfill was closed in five phases, and the cover profile of each phase varies according to planned post-closure uses as open space or a public park. Figure 2 illustrates the locations of each phase.
 - a. Phase I cover is 3-ft to 5-ft thick of soil. A 1985 investigation to determine the physical properties of the soils indicated that it was sufficient to impede water infiltration through the cover into waste.
 - b. Phase II cover consists mainly of a soil mound constructed with minimum slopes of 3% and maximum slopes of 4:1 (H:V). A 1985 investigation indicated that the soil consisted of sandy- and silty-clay at a thickness above refuse ranging between 7 ft and 39 ft, and includes a 2-ft thick continuous low-permeability layer (10⁻⁷ to 10⁻⁸ cm/s), meeting the CCR Title 27 regulations at the time.
 - c. A 1985 investigation revealed that a portion of this area did not contain a continuous layer of low-permeability soil. In response, Phases III and IV were reconstructed with a 2- to 15-ft thick soil foundation layer, overlain by a 1- to 2-ft thick low-permeability clay layer, and a 1.5- to 10-ft thick vegetative layer. The final slopes were constructed with minimum slopes of 3% and maximum slopes of 4.5:1 (H:V).

Phases I thru IV are vegetated and irrigated.

- d. Phase V is a naturally vegetated, non-irrigated area. Exact cover specifications could not be identified; however construction was performed under Regional Water Board oversight.
- 8. **2009** Regional Water Board Requirements Regarding Landfill Cover Maintenance: During a routine inspection in January 2009, Regional Water Board staff identified significant erosion of the cover along the three shorelines of the Landfill. The erosion is a result of significant tunneling by ground squirrels whose large population is of concern at the Landfill. The ground squirrel population appears to be in part the result of feeding by park visitors. In January 2009, Regional Water Board staff required the Discharger to reduce the ground squirrel population in a manner that protects wildlife, as well as visiting dogs and humans; and to repair the damage to the Landfill cover. This requirement was made

pursuant to California Code of Regulations (CCR) Title 27 Section 12090(c)(1). Provision C.10 of this Order requires the Discharger to develop and implement an Operations and Maintenance Plan that addresses maintenance of the cover and control of the rodent population at the Landfill.

- 9. **Storm Water Drainage**: The final cover of the Landfill is graded to allow storm water to sheet flow directly to the Bay or into drainage ditches which discharge to the Bay. Regular maintenance of this system is necessary to minimize infiltration of storm and irrigation water into the Landfill. Provision C.5 of this Order requires the Discharger to apply for coverage under the General Industrial Storm Water Permit. Provision C.10 requires the Discharger to include storm water preparations and maintenance in its Operations and Maintenance Plan.
- 10. Leachate Collection and Removal Systems (LCRS): Historic records indicate there were at least two leachate barrier/sumps employed at the Landfill in the mid- to late-1980's. The barriers consist of approximate 100-foot long berms of compacted clay soil keyed into the top of the levee to act as a dam for potential leachate seeps. Collection sumps were installed behind the barriers. The exact locations of the leachate barrier/sumps are unknown, but can be inferred to be the same as existing sumps LCS-1 and LCS-2 (Figure 3). Fluid removal, which ceased in the early 1990's, consisted of pumping via vacuum truck and disposal in the sanitary sewer and routing to a wastewater treatment plant. It is currently unknown whether fluid removal is necessary to prevent impacts on waters of the State. To address this lack of information, Provision C.9 of this Order requires the Discharger to identify the location of each leachate sump, determine if they are functioning, and assess whether fluids should be routinely (or otherwise) removed.
- 11. **2009 Regional Water Board Requirements Regarding Monitoring System**Maintenance: The Regional Water Board has recently required the Discharger to undertake two actions:
 - a. <u>Destruction of Levee Seepage Wells</u>: In 2009 illicit dumping in the Landfill's levee seepage wells was discovered by Regional Water Board staff. The wells are not useful for monitoring at the Landfill and pose a threat to water quality. In January 2009, the Regional Water Board required the Discharger to properly destroy the levee seepage wells. The Discharger submitted a work plan for well destruction that was approved by the Regional Water Board in April 2009.
 - b. Monitoring Well Security: During a routine inspection in January 2009, Regional Water Board staff determined that wells were not being properly maintained or secured. In January 2009, the Regional Water Board informed the Discharger of its responsibility to properly maintain the monitoring system of the Landfill, pursuant to CCR Title 27 Section 12090(c)(3), and required the Discharger to repair the damaged wells and to ensure monitoring wells are properly secured after monitoring. The Discharger subsequently repaired and secured all well covers.

Provision C.10 of this Order requires the Discharger to develop and implement an Operations and Maintenance Plan that addresses monitoring system operation and maintenance.

REGIONAL WATER BOARD ORDERS

12. The Regional Water Board adopted WDR Order No. 76-9 for the Discharger and Berkeley Landfill Company, permitting the Landfill during its active phase.

- 13. Order No. 77-138 amended Order No. 76-9 to revise the compliance time schedule for the Discharger and Berkeley Landfill Company.
- 14. Order No. 86-41 amended Order No.76-9 to permit the Landfill's closure. The Order required the Discharger to establish a closure and maintenance plan, maintain and operate the LCRS, grade the site to a minimum of 3%, and establish financial assurances. The Self-Monitoring Program was not amended at this time.

GEOLOGICAL AND HYDROGEOLOGICAL SETTING

- 15. **Geology**: The Landfill sits on an alternating sequence of estuarine and alluvial deposits of the Alameda Formation, which overlies the basement Franciscan Formation. The Landfill is located in a seismically active zone, near three major fault zones:
 - a. The San Andreas fault, located approximately 15 miles southwest;
 - b. The Hayward fault, located approximately 3 miles northeast; and
 - c. The Calaveras Fault, located approximately 12 miles northeast.
- 16. **Hydrogeology**: The Landfill is located in the East Bay Plain Groundwater Sub-Basin. Boring logs for the groundwater monitoring wells at the site indicate the following regarding subsurface conditions at the site:
 - a. <u>Perimeter</u>: Boring logs for monitoring wells installed through levee structures indicate subsurface soils along the perimeter consist of 16 to 32.5 ft of sand and gravel fill (used to construct the perimeter levees), underlain by 3.5 to 16.5 ft of Bay Mud, 2 to 3 ft of sand (alluvium), and underlain by additional Bay Mud.
 - b. <u>Central</u>: Boring logs drilled through a buried levee in the center of the site (one of the levees constructed to create new waste cells) indicates subsurface soils in the center consist of 7 ft of sandy clay cover material, underlain by 47 ft of clay and gravel fill, underlain by 13 ft of Bay Mud. Similar to the perimeter borings, beneath the initial layer of Bay Mud lays approximately 2 ft of sand, underlain by additional Bay Mud.
- 17. **Groundwater**: The first water bearing sand unit beneath the Landfill is under confined conditions. Groundwater elevation measurements indicate there is an area of high piezometric head below the center of the Landfill, suggesting groundwater in the confined sand aquifer flows from beneath the center of the Landfill outward in all directions. Since regional information indicates groundwater in the area generally flows westward, it is believed that the high piezometric head under the central part of the Landfill is likely a response to the overlying weight of the waste and cover. Given the low hydraulic conductivity of Bay Mud underlying the waste, it is unlikely the source of groundwater near

the center of the Landfill is leachate. Recent groundwater monitoring for typical Constituents of Concern (COC) in landfills supports this theory, as concentrations were relatively low. Furthermore, piper diagrams indicate the major ion chemistry of groundwater is significantly different from that of the leachate.

- 18. **Surface Water**: The Landfill is a man-made peninsula surrounded by the San Francisco Bay. A typical diurnal high tide elevation for the Bay is approximately 6.1 ft to 9.2 ft, relative to mean lower low water (MLLW) per National Oceanic and Atmospheric Administration tide and current data for the Alameda, California Station. Average rainfall is approximately 23 inches, occurring primarily between November and April.
- 19. Analysis of Potential Hydraulic Connection to San Francisco Bay: Recent and historic monitoring suggests that landfill leachate is not migrating laterally through the levees into San Francisco Bay. Monitoring data to support this finding includes:
 - a. Continuous water level measurements at levee seepage wells: The previous Self-Monitoring Program (SMP, Order No.76-9) required the Discharger to continuously monitor liquid levels in levee seepage wells over a 48-hour period, on a quarterly basis. Historic monitoring data from 1996 to 2008 show static liquid levels, suggesting the absence of tidal fluctuations. This suggests that the waste is not in hydraulic connection with the adjacent Bay water.
 - b. <u>Major ion analyses of leachate</u>: Piper diagrams of the ion balance for primary cations and anions in leachate and groundwater samples obtained as part of the 2008 *Site Characterization and Groundwater Investigation Report* (SCS Engineers for the City of Berkeley, 2009) suggest that groundwater wells are dominated by the salt water of Bay sediments underlying the Landfill, while leachate more closely resembles the ion balance for typical fresh, surface water. This suggests the waste is not in hydraulic connection with the adjacent Bay water.
 - c. <u>Quarterly liquid level monitoring</u>: Relatively static liquid levels have been measured on a quarterly basis at the levee seepage wells, suggesting seasonal but not tidal influence. The absence of tidal influence suggests the waste is not in hydraulic connection with the adjacent Bay water.

MONITORING PROGRAMS

- 20. **Groundwater**: The current Self-Monitoring Program (SMP, Order No. 76-9) requires the Discharger to monitor groundwater levels, presumably to infer whether leachate is migrating into groundwater in the subsurface. Chemical analyses of groundwater have not routinely been required or performed at the site.
- 21. **2007 Regional Water Board Requirements Regarding Groundwater and Leachate Monitoring**: In 2007, Regional Water Board staff required the Discharger to evaluate groundwater and leachate for use in developing the Landfill's updated SMP. In response, the Discharger submitted the *Site Characterization and Groundwater Investigation Report* (SCS Engineers for the City of Berkeley, 2009). A suite of potential constituents of concern were analyzed quarterly for one year for total dissolved solids (TDS), primary cations and anions,

inorganics, volatile organic compounds (VOCs), semi-volatile organic compounds (SVOCs), organochlorine and organophosphorous pesticides, polychlorinated biphenyls (PCBs), total petroleum hydrocarbons (TPH), and extractable Oil and Grease. The groundwater and leachate monitoring wells used during the site characterization activities are the same as those proposed for the SMP, and are illustrated in Figure 3. Significant results consist of the following:

- a. Metals: Cadmium, cobalt, copper, mercury, nickel and zinc were detected in groundwater at levels exceeding (by less than one order of magnitude) the Regional Water Board's Environmental Screening Levels (ESLs, Screening for Environmental Concerns at Sites with Contaminated Soil and Groundwater, Table B, May 2008); Cadmium and zinc were each detected on one occasion only, and were not detected in any samples from leachate wells during the four quarterly events. Thus the detections of cadmium and zinc in groundwater may be anomalous. Copper was not detected in any leachate samples;
- b. Total Petroleum Hydrocarbons as diesel: TPH-d was detected in groundwater at the site at levels below ESLs. TPH-d may be useful in a detection monitoring program as an indicator of a leachate release due to its relatively elevated concentration (an order of magnitude) in some leachate wells;
- VOCs: VOCs were detected in both groundwater and leachate at concentrations below ESLs. The majority of VOCs detected in leachate were not detected in groundwater;
- d. Groundwater/Leachate connection: Piper diagrams indicate groundwater in the first sand aquifer below the Bay Mud is not impacted by leachate; and
- e. Groundwater and Leachate Elevations: The first water bearing sand unit beneath the Landfill is under confined conditions. Groundwater elevation measurements indicate there is an area of high piezometric head below the center of the Landfill, suggesting groundwater in the confined sand aquifer flows radially outward from beneath the center of the Landfill. Leachate is present in the waste mass and is no longer pumped at the Landfill. However, the historic trends of liquid level measurements in monitoring wells at the Landfill suggest that there is no hydraulic connection between leachate in the refuse prism and underlying groundwater or adjacent surface waters.

BASIN PLAN AND BENEFICIAL USES

- 22. The Water Quality Control Plan for the San Francisco Bay Basin (Basin Plan) is the Regional Water Board's master water quality control planning document. It designates beneficial uses and water quality objectives for waters of the State, including surface waters and groundwater. It also includes programs of implementation to achieve water quality objectives. The Basin Plan was duly adopted by the Regional Water Board and approved by the State Water Resources Control Board (State Board), U.S. EPA, and the Office of Administrative Law where required.
- 23. The existing beneficial uses of San Francisco Bay (the receiving water) are:

- a. Ocean, commercial, and sport fishing;
- b. Shellfish harvesting;
- c. Estuarine habitat;
- d. Fish migration;
- e. Preservation of rare and endangered species;
- f. Fish spawning;
- g. Wildlife habitat:
- h. Water contact recreation;
- i. Non-contact water recreation;
- i. Industrial service supply;
- k. Industrial process supply; and
- 1. Navigation.
- 24. The existing and potential beneficial uses of the East Bay Plain Sub-Basin Groundwater are:
 - a. Industrial water supply;
 - b. Agricultural water supply; and
 - c. Municipal and domestic water supply (however due to the proximity of the Bay, groundwater at the site contains elevated TDS levels, which render the groundwater nonpotable).

CALIFORNIA ENVIRONMENTAL QUALITY ACT

25. This action is an Order to enforce the laws and regulations administered by the Regional Water Board. This action is categorically exempt from the provisions of the California Environmental Quality Act pursuant to Section 15308, Title 14CCR.

NOTIFICATIONS AND MEETING

- 26. The Regional Water Board has notified the Discharger and interested agencies and persons of its intent to amend the Waste Discharge Requirements, and has provided them with an opportunity for a public hearing and an opportunity to submit their written views and recommendations.
- 27. The Regional Water Board, in a public meeting, heard and considered all comments pertaining to this amendment of Waste Discharge Requirements.

IT IS HEREBY ORDERED pursuant to the authority in Section 13263 of the California Water Code (CWC), Title 27, Division 2, Subdivision 1 of the California Code of Regulations (CCR), and Chapter 15, Division 3, Title 23 of the California Code of Regulations (Chapter 15) that the Discharger, its agents, successors, and assigns shall meet the applicable provisions contained in CCR Title 27, Chapter 15, and Division 7 CWC, and shall comply with the following:

A. PROHIBITIONS

- 1. Untreated or inadequately treated groundwater or leachate shall not create a condition of pollution or nuisance as defined in CWC Section 13050(m), nor degrade the quality of waters of the State or of the United States.
- 2. No additional waste, with the exception of purge water from monitoring wells or litter receptacles for public park use, shall be deposited or stored at this site.
- 3. Wastes shall not be disposed in any position where they can migrate from the disposal site to adjacent geologic materials, waters of the State or of the United States during disposal operations, closure, and during the post-closure maintenance period, per CCR Title 27 Section 20310(a).
- 4. Waste shall not be exposed.
- 5. Leachate, storm water or groundwater containing leachate, or in contact with waste, shall not be discharged to waters of the State or of the United States unless specifically authorized under an NPDES permit.
- 6. The Discharge of leachate that: 1) has the potential to cause corrosion or decay, or otherwise reduce or impair the integrity of the containment structures; 2) if mixed or commingled with other wastes in the unit, could produce a violent reaction including heat, pressure, fire, explosion, or the production of toxic by-products; 3) require a higher level of containment than provided by the unit; 4) are "restricted hazardous wastes", or 5) impair the integrity of the containment structures, are prohibited per CCR Title 27 Section 20200(b)(2).
- 7. Buildup or mounding of leachate levels within the Landfill, which adversely impacts waters of the State, is prohibited and shall be prevented by operation of a leachate extraction system.
- 8. The creation of any new waste management unit is prohibited.
- 9. The relocation of wastes is prohibited without prior Regional Water Board staff concurrence.
- 10. Excavation within or reconfiguration of any existing waste management unit is prohibited without prior concurrence of Regional Water Board staff. Minor excavation or reconfiguration activities such as for installation of signs or landscaping, or for routine maintenance and repair do not require prior staff concurrence.

11. The Discharger shall not disc the Landfill cap. Alternate methods of controlling vegetative growth, which do not affect the integrity of the Landfill cap, shall be utilized.

- 12. Surface drainage from tributary areas and internal site drainage from surface or subsurface sources shall not contact or percolate through wastes during the life of the site.
- 13. The Discharger shall not perform any intrusive activities on the Landfill surface that have the potential to negatively affect the integrity and proper function of the Landfill cap, such as digging or trenching, without prior Regional Water Board approval.
- 14. The Discharger, or any future owner or operator of the site, shall not cause the following conditions to exist in waters of the State or of the United States at any place outside the existing waste management unit:

a. Surface Waters:

- i. Floating, suspended, or deposited macroscopic particulate matter or foam;
- ii. Bottom deposits or aquatic growth;
- iii. Adverse changes in temperature, turbidity, or apparent color beyond natural background levels;
- iv. Visible, floating, suspended, or deposited oil or other products of petroleum origin; or
- v. Toxic or other deleterious substances to exist in concentrations or quantities that may cause deleterious effects on aquatic biota, wildlife, or waterfowl, or that render any of these unfit for human consumption either at levels created in the receiving waters, or as a result of biological concentrations.

b. Groundwater:

- i. Degradation of groundwater quality; or
- ii. Significant migration of pollutants through subsurface transport.

B. SPECIFICATIONS

- 1. The Discharger shall implement a Detection Monitoring Program (DMP), pursuant to CCR Title 27 Section 20420. The DMP shall be designed to identify any water quality impacts from the Landfill and demonstrate compliance with the Water Quality Protection Standard (WQPS), which is required pursuant to CCR Title 27 Section 20390. The SMP attached to this Order is intended to constitute the DMP for the Landfill.
- 2. The WQPS for the Landfill shall include the following:
 - 1. Constituents of Concern: CCR Title 27 Section 20395 defines Constituents of Concern (COCs) as "all waste constituents, reaction products, and hazardous constituents that are reasonably expected to be in or derived from waste contained in the Unit." COCs include the monitoring parameters identified in the SMP attached to this Order, or any future amendment thereof, and all Appendix II parameters in the federal Subtitle D regulations.

a. Monitoring Parameters: Monitoring parameters (MPs), a subset of the COCs, are typically the most mobile and commonly detected COCs in groundwater at the site and are measured on a more frequent basis than the entire list of COCs. The MPs shall include, at a minimum, all constituents identified as such in the SMP attached to this Order, or any future amendments thereof. The Discharger may propose modification to the MPs as additional data become available concerning site-specific source characteristics and natural background water quality. However, modifications shall only be made upon written concurrence from the Executive Officer.

- c. <u>Concentration Limits</u>: Concentration limits for all COCs detected at the specified monitoring wells are typically established using the background data set pursuant to CCR Title 27 Section 20400. However, use of background data is inappropriate at this site for two reasons:
 - Background groundwater concentrations are difficult to identify given groundwater conditions at the site. Groundwater in the first shallow sand aquifer is under confined conditions, and flows radially outward beneath the central portion of the Landfill from areas of highest piezometric head. Thus there is no up-gradient or side-gradient.
 - The Landfill is surrounded by other former landfills. The Berkeley shoreline was constructed by the filling of wetlands with soil fill, construction debris, and municipal waste.

Therefore, background concentrations would not function as intended by CCR Title 27. Alternate Concentration Limits for the Monitoring Parameters, proposed by the Discharger, will instead be utilized in accordance with CCR Title 27 Section 20080(a)(1). Environmental Screening Levels (ESLs, Table B, most recent established) will be used as Concentration Limits for volatile organic compounds (VOCs) and total petroleum hydrocarbons (TPH). If concentrations exceed the ESLs in three or more out of six consecutive monitoring events, further investigation will be initiated to identify any impact from landfill releases.

Metals will also be used as Monitoring Parameters; however ESLs are not appropriate Concentration Limits for metals because concentrations in groundwater at the Landfill already exceed those values. The Discharger proposes to use statistical trend analysis to identify an increase in concentrations of metals in the groundwater. However, the dataset is currently insufficient to perform such analyses. Therefore, Provision C.12 of this Order requires the Discharger to propose a statistical trend analysis, appropriate to evaluate trends, once a robust dataset has been established. The SMP will be amended to incorporate this change.

d. <u>Point of Compliance</u>: CCR Title 27 Section 20405 defines the Point of Compliance (POC) as the "vertical surface located at the hydraulically downgradient limit of the Unit that extends through the uppermost aquifer underlying the Unit." The POC

shall be the hydraulically downgradient perimeter of the waste fill area, and therefore circumscribes the Landfill.

- e. Monitoring Points: CCR Title 27 Section 20164 defines Monitoring Points as "a well, device, or location specified in the waste discharge requirements at which monitoring is conducted and at which the water quality protection standard applies." Monitoring points for the Landfill, which are located along the POC and at additional locations, are specified in the SMP attached to this Order, or any future amendments thereof.
- 3. The Discharger shall conduct monitoring activities according to the SMP and as may be amended by the Executive Officer, to verify the effectiveness of the Landfill's systems for monitoring, containment, collection, treatment, and removal of groundwater, surface water, and leachate, and landfill gas (to minimize the impairment of beneficial uses of water due to gas migration).
- 4. All monitoring wells shall be constructed in a manner that maintains the integrity of the drill hole, prevents cross-contamination of saturated zones, and produces representative groundwater samples from discrete zones within the aquifer unit each well is intended to monitor.
- 5. The Discharger shall install any reasonable additional groundwater and leachate monitoring devices required to fulfill the terms of any future SMP issued by the Executive Officer.
- 6. All samples shall be analyzed by State-certified laboratories, or laboratories accepted by the Regional Water Board, using approved U.S. EPA methods for the type of analysis to be performed. All laboratories shall maintain quality assurance/quality control records for Regional Water Board review. This specification does not apply to analyses that can only be reasonably performed onsite (e.g., pH).
- 7. The Discharger may file a written request (including supporting documentation) with the Executive Officer, proposing modifications to the attached SMP. If the proposed modifications are acceptable, the Executive Officer may issue a letter of approval that incorporates the proposed revisions into the SMP.
- 8. The Discharger shall maintain the Landfill so as to prevent a statistically significant increase in water quality parameters at points of compliance as provided in CCR Title 27 Section 20420.
- 9. Whenever there is "measurably significant" geochemical evidence of an exceedance of concentration limits (as defined in CCR Title 27 Section 20164) or significant physical evidence of a release, the Discharger shall be prepared to implement an Evaluation Monitoring Program (EMP) pursuant to CCR Title 27 Section 20425, at the direction of the Regional Water Board. In such a case, the Discharger shall continue implementing the DMP as prescribed in the SMP. If required, the EMP shall be implemented to determine the nature and extent of any release detected by the DMP.

10. All reports submitted pursuant to this Order shall be prepared under the supervision of and signed by appropriately licensed professionals, such as a California registered civil engineer, registered geologist, and/or certified engineering geologist, and acceptable to the Executive Officer.

- 11. The Discharger shall notify the Regional Water Board immediately of any failure occurring in the Landfill. Any failure that threatens the integrity of containment or control features or structures at the Landfill shall be promptly corrected after approval of the method and schedule by the Executive Officer.
- 12. Final cover systems for waste management units shall be graded and maintained to promote lateral runoff and prevent ponding and infiltration of water.
- 13. The site shall be protected from any washout or erosion of wastes from inundation, which could occur as a result of a l00-year, 24-hour storm event, or as the result of flooding with a return frequency of 100 years.
- 14. The Discharger shall install new monitoring stations to replace any monitoring wells designated as monitoring stations that are destroyed or lost during landfill development or expansion.
- 15. The Discharger shall maintain all devices or designed features, installed in accordance with this Order such that they continue to operate as intended without interruption.
- 16. The Discharger shall provide and maintain a minimum of two permanent, surveyed monuments near the Landfill from which the location and elevation of wastes, containment structures, and monitoring facilities can be determined throughout the operation, closure, and post-closure maintenance periods. These monuments shall be installed by a licensed land surveyor or registered civil engineer.
- 17. Containment, collection, drainage, and monitoring systems for groundwater, surface water, and leachate shall be maintained and operated as long as waste or leachate is present and poses a threat to water quality.
- 18. Methane and other landfill gases shall be adequately vented, removed from the Landfill, or otherwise controlled to minimize the danger of explosion, adverse health effects, nuisance conditions and the impairment of beneficial uses of water due to gas migration.
- 19. The Discharger shall assure that the structures which control leachate, surface drainage, erosion, and landfill gas are constructed and maintained to withstand conditions generated during the maximum probable earthquake.
- 20. The Discharger shall provide reasonable access to any property it owns or leases at the site to allow for installation, sampling, monitoring, etc., of all devices and equipment necessary for compliance with the requirements of this Order.
- 21. When there are multiple landowners or lease holders involved, the Discharger shall provide reasonable access to any property it owns or leases at the site to allow for installation,

sampling, monitoring, etc., of all devices and equipment necessary for compliance with the requirements of this Order.

22. The Discharger shall comply with all applicable provisions of CCR Title 27 that are not specifically referred to in this Order.

C. PROVISIONS

- 2. **Duty to Comply**: The Discharger shall comply immediately, or as prescribed by the time schedule below, with all Prohibitions, Specifications and Provisions of this Order. All required submittals must be acceptable to the Executive Officer. The Discharger must also comply with all conditions of these waste discharge requirements. Violations may result in enforcement actions, including Regional Water Board orders or court orders requiring corrective action or imposing civil monetary liability, or in modification or revocation of these waste discharge requirements by the Regional Water Board. (CWC Section 13261, 13263, 13265, 13268, 13300, 13301, 13304, 13340, 13350).
- 3. Authority: All technical and monitoring reports required by this Order are required pursuant to CWC Section 13267. Failure to submit reports in accordance with schedules established by this Order or failure to submit a report of sufficient technical quality to be acceptable to the Executive Officer may subject the Discharger to enforcement action pursuant to CWC Section 13268.
- 4. **Self-Monitoring Program**: The Discharger shall implement and comply with the SMP attached to this Order and any revisions issued by the Executive Officer. The attached SMP is intended to constitute a Detection Monitoring Program (DMP) pursuant to CCR Title 27 Section 20420 and is designed to identify significant water quality impacts from the Landfill and demonstrate compliance with the WQPS established pursuant to CCR Title 27 Section 20390. The Discharger shall submit semi-annual monitoring reports, acceptable to the Executive Officer, no later than March 31st and September 30th of each year in accordance with the SMP. Included in the September report shall be a section detailing repair and maintenance activities needed and performed prior to each rainy season.

COMPLIANCE DATE: Immediately upon adoption of this Order REPORT DUE DATE: March 31 and September 30 of each year

4. **Report of Waste Discharge (ROWD)**: The Discharger shall submit a technical report, acceptable to the Executive Officer, describing any proposed material change in the character, location, or volume of a discharge, or in the event of a proposed change in use or development of the Landfill [CWC Section 13260(c)]. The technical report shall describe the project, identify key changes to the design that may impact any portion of the Landfill, and specify components of the design necessary to maintain integrity of the Landfill cover and prevent water quality impacts. No material changes to any portion of the Landfill shall be made without approval by the Executive Officer.

COMPLIANCE DATE: 120 days prior to any proposed material change

5. **Industrial Storm Water Permit:** The Discharger shall apply for coverage under the General Industrial Storm Water Permit. This includes submitting a Notice of Intent to the State Board, and preparing and implementing a Storm Water Pollution Prevention Plan (SWPPP). A copy of the SWPPP and any updates shall be submitted to the Regional Water Board Groundwater Protection and Waste Containment Division case manager.

COMPLIANCE DATE: June 30, 2010

6. **Construction-Related Storm Water Permit**: For any proposed grading or development project greater than one acre in size, the Discharger shall submit a Notice of Intent to the State Board, submit a Storm Water Pollution Prevention Plan (SWPPP) acceptable to the Executive Officer, and implement Best Management Practices (BMPs) for the control of storm water, in accordance with requirements specified in the State Board's General Permit for Storm Water Discharges Associated with Construction Activities (NPDES Permit No. CAS000001). The Discharger will be deemed in compliance with this Provision if another party constructing improvements on property owned by the Discharger, pursuant to an easement granted by the Discharger, has obtained coverage under the General Permit.

COMPLIANCE DATE: 30 days prior to construction

7. **Well Installation or Destruction Report**: The Discharger shall submit a technical report, acceptable to the Executive Officer, which provides well construction details, geologic boring logs, and well development logs for all new wells installed or destroyed as part of the Discharge Monitoring Program (DMP).

REPORT DUE DATE: 60 days following well installation or destruction

8. **Financial Assurance Instrument**: The Discharger shall maintain a Financial Assurance Instrument, acceptable to the Executive Officer, pursuant to CCR Title 27 Section 22210 (a). For the purposes of planning the amount of the fund, the Discharger shall assume a post-closure period of at least 30 years from the date of the final phase of closure construction. However, the post-closure maintenance period shall extend as long as wastes pose a threat to water quality. The Discharger shall submit a report every five years that either validates the Instrument's ongoing validity or proposes and substantiates any needed changes (e.g., a documented increase in the monitoring system's ability to provide reliable early detection of a release can cause a decrease in the Instrument's financial coverage). In addition, the Financial Assurance Instrument shall be updated annually based on inflation, and a brief report of these details shall be submitted.

COMPLIANCE DATE: July 30, 2010 and every five years thereafter, and update for inflation annually

9. **Leachate Barrier and Sump System Maintenance Plan**: The Discharger shall submit a report, acceptable to the Executive Officer, detailing the location and function of the Landfill's leachate barrier and collection sumps (LCSs). The report shall, at a minimum, include a map illustrating the location of each feature, provide recommendations regarding the need for fluid removal, if any, from the LCSs, and include a schedule for regular

maintenance of both the leachate barrier and LCSs. This recommendation shall be incorporated into the Operations and Maintenance Plan in Provision C.10.

REPORT DUE DATE: August 31, 2010

- 10. **Operations and Maintenance Plan**: The Discharger shall submit an Operations and Maintenance Plan, acceptable to the Executive Officer, including, but not necessarily limited to the following:
 - a. Wet season preparations including storm water drainage infrastructure inspection, construction, and maintenance;
 - b. The periodic inspection of the Landfill cover, including subsidence or other disturbance that might increase infiltration of storm water;
 - c. The periodic assessment of rodent population control and any impacts that might threaten the Landfill cover;
 - d. The periodic inspection of perimeter levees for failures which might cause erosion or any other condition which could threaten water quality; and
 - e. The periodic inspection and maintenance of the monitoring systems, LCRSs, and LCSs.

REPORT DUE DATE: August 31, 2010 and update biennially

11. **Long-Term Flood Protection Report**: The Discharger shall submit a report, acceptable to the Executive Officer, for long-term flood protection of the Landfill. The plan shall include a consideration of feasible options for achieving protection from a 100-year flood in the face of rising sea levels and increasing flood frequency and intensity. The plan shall consider methods developed by the San Francisco Bay Conservation and Development Commission to predict and protect against future flooding. The Plan shall be updated every five years throughout the post-closure maintenance period of the Landfill utilizing the most recently available and credible information at the time of the update.

REPORT DUE DATE: September 30, 2010 and update every five years thereafter

12. **Propose SMP Trend Analysis for Metals**: The Discharger shall propose an appropriate method to evaluate if groundwater concentrations of metals are increasing at the Landfill. Currently there is insufficient data to accurately evaluate trends in metal data. A robust dataset consists of eight data-points, and the Landfill currently has one year of data. Thus, a robust seasonal dataset should be available in seven years. Therefore, a workplan, acceptable to the Executive Officer, shall be submitted that proposes and justifies a seasonal statistical trend analysis to be used in the place of Concentration Limits for metals for the Landfill's SMP.

REPORT DUE DATE: September 30, 2015 and update annually

13. **Earthquake Inspection**: The Discharger shall submit a detailed Post-Earthquake Inspection Report acceptable to the Executive Officer, in the event of any earthquake generating ground shaking of Richter Magnitude 7 or greater at or within 30 miles of the Landfill. The report shall describe the containment features, groundwater monitoring, and control facilities potentially impacted by seismic deformations of the Landfill. Damage to any waste containment facility that may impact waters of the State must be reported immediately to the Executive Officer.

COMPLIANCE DATE: Within 6 weeks of earthquake

14. **Change in Site Conditions:** The Discharger shall immediately notify the Regional Water Board of any flooding, ponding, settlement, equipment failure, slope failure, exposure of waste, liner leakage, or other change in site conditions that could impair the integrity of the Landfill cap, waste or leachate containment facilities, and/or drainage control structures and shall immediately make repairs. Within 30 days, the Discharger shall prepare and submit a technical report, acceptable to the Executive Officer, documenting the corrective measures taken.

NOTIFICATION DUE DATE: Immediately upon occurrence **REPORT DUE DATE:** 30 days after initial notification

- 15. **Availability:** A copy of these WDRs shall be maintained by the Discharger and shall be made available by the Discharger to all employees or contractors performing work (maintenance, monitoring, repair, construction, etc.) at the Landfill [CWC Section 13263].
- 16. **Change in Ownership**: The Discharger must notify the Executive Officer in writing at least 30 days in advance of any proposed transfer of this Order's responsibility and coverage to a new discharger. The notice must include a written agreement between the Discharger and the new discharger containing a specific date for the transfer of this Order's responsibility and coverage between the Discharger and the new discharger. This agreement shall include an acknowledgment of which discharger is liable for violations up to the transfer date and which discharger is liable from the transfer date on [CWC Sections 13267 and 13263].
- 17. **ROWD Reporting**: When a discharger becomes aware that it failed to submit any relevant facts in a Report of Waste Discharge (ROWD) or submitted incorrect information in a ROWD or in any report to the Regional Water Board, it shall promptly submit such facts or information [CWC Sections 13260 and 13267].
- 18. **Revision**: These waste discharge requirements are subject to review and revision by the Regional Water Board [CCR Section 13263].
- 19. **Vested Rights**: This Order does not convey any property rights of any sort or any exclusive privileges. The requirements prescribed herein do not authorize the commission of any act causing injury to persons or property, do not protect the Discharger from liability under federal, State or local laws, nor do they create a vested right for the Discharger to continue the waste discharge [CWC Section 13263(g)].

20. **Severability**: Provisions of this Order are severable. If any provisions of these WDRs are found invalid, the remainder of these requirements shall not be affected [CWC Section 9213].

- 21. **Operation and Maintenance**: The Discharger shall, at all times, properly operate and maintain all facilities and systems of treatment and control (and related appurtenances) that are installed or used by the Discharger to achieve compliance with conditions of this Order. Proper operation and maintenance includes effective performance, adequate funding, adequate operator staffing and training, and adequate laboratory and process controls including appropriate quality assurance procedures. This provision requires the operation of backup or auxiliary facilities or similar systems only when necessary to achieve compliance with the conditions of this order [CWC Section 13263(f)].
- 22. **Reporting of Hazardous Substance Release**: If any hazardous substance is discharged in or on any waters of the State, or discharged or deposited where it is, or probably will be, discharged in or on any waters of the State, the Discharger shall report such discharge to the Regional Water Board by calling (510) 622-2300 during regular office hours (Monday through Friday, 8:00 a.m. to 5:00 p.m.). A written report shall be mailed or submitted electronically to the Regional Water Board within 5 business days. The report shall describe: the nature of the hazardous substance, estimated quantity involved, duration of incident, cause of release, estimated size of affected area, nature of effect, corrective actions taken or planned, schedule of corrective actions planned, and persons/agencies notified.
- 23. **Entry and Inspection**: The Discharger shall allow the Regional Water Board, or an authorized representative upon the presentation of credentials and other documents as may be required by law, to:
 - a. Enter upon the Discharger's premises where a regulated facility or activity is located or conducted, or where records must be kept under the conditions of this Order;
 - b. Have access to and copy, at reasonable times, any records that must be kept under the conditions of this Order;
 - c. Inspect at reasonable times any facilities, equipment (including monitoring and control equipment), practices, or operations regulated or required under this Order; and
 - d. Sample or monitor at reasonable times, for the purposes of assuring compliance with this Order or as otherwise authorized by the California Water Code, any substances or parameters at any location [CWC Section 13267].
- 24. **Analytical Methods**: Unless otherwise permitted by the Executive Officer, all analyses shall be conducted at a laboratory certified for such analyses by the State Department of Public Health. The Executive Officer may allow use of an uncertified laboratory under exceptional circumstances, such as when the closest laboratory to the monitoring location is outside the State boundaries and therefore not subject to certification. All analyses shall be required to be conducted in accordance with the latest edition of "Guidelines Establishing"

Test Procedures for Analysis of Pollutants" [40 CFR Part 136] promulgated by U.S. EPA [CCR Title 23 Section 2230].

- 25. **Discharges To Navigable Waters**: Any person discharging or proposing to discharge to navigable waters from a point source (except for discharge of dredged or fill material subject to Section 404 of the Clean Water Act and discharge subject to a general NPDES permit) must file an NPDES permit application with the Regional Water Board [CCR Title 2 Section 223571].
- 26. **Endangerment of Health or the Environment**: The Discharger shall report any event of noncompliance that may endanger human health or the environment. Any such information shall be provided orally to the Executive Officer, or an authorized representative, within 24 hours from the time the Discharger becomes aware of the circumstances by calling (510) 622-2300 during regular office hours (Monday through Friday, 8:00 a.m. to 5:00 p.m.). A written report shall be mailed or submitted electronically to the Regional Water Board within 5 business days of the time a Discharger becomes aware of the circumstances. The written submission shall contain a description of the noncompliance and its cause; the period of noncompliance, including exact dates and times; and, if the noncompliance has not been corrected, the anticipated time it is expected to continue and steps taken or planned to reduce, eliminate, and prevent recurrence of the noncompliance. The Executive Officer, or an authorized representative, may waive the written report on a case-by-case basis if the oral report has been received within 24 hours.
- 27. **Document Distribution**: Copies of all correspondence, technical reports, and other documents pertaining to compliance with this Order shall be provided to the following agencies:
 - a. California Regional Water Quality Control Board, San Francisco Bay Region;
 - b. Alameda County Department of Environmental Health (Local Enforcement Agency); and
 - c. California Integrated Waste Management Board

The Executive Officer may modify this distribution list as needed.

28. Reporting Requirements:

a. Hardcopies:

i. Technical reports/plans, submitted by the Discharger, in compliance with the Prohibitions, Specifications, and Provisions of this Order, shall be submitted to the Regional Water Board on the schedule specified herein. Hard copies of these reports/plans shall consist of a letter report that includes the following:

- a) Identification of any obstacles that may threaten compliance with the schedule;
- b) In the event of non-compliance with any Prohibition, Specification or Provision of this Order, written notification which clarifies the reasons for non-compliance and which proposes specific measures and a schedule to achieve compliance. This written notification shall identify work not completed that was projected for completion, and shall identify the impact of non-compliance on achieving compliance with the remaining requirements of this Order;
- c) In the self-monitoring reports, an evaluation of the current groundwater monitoring system and a proposal for modifications as appropriate; and
- d) A signed transmittal letter and professional certification by a California Licensed Civil Engineer or a Professional Geologist.
- ii. All application reports or information to be submitted to the Executive Officer shall be signed and certified as follows:
 - a) For a corporation by a principle executive officer or the level of vice-president or an appropriate delegate;
 - b) For a partnership or sole proprietorship by a general partner or the proprietor, respectively; or
 - c) For a municipality, state, federal, or other public agency by either a principal executive officer or ranking elected official.

b. Electronic Submittals:

- i. The State Board has adopted regulations requiring electronic report and data submittal to Geotracker [http://www.geotracker.swrcb.ca.gov/]. The text of the regulations can be found at the following link:
 http://www.waterboards.ca.gov/ust/cleanup/electronic_reporting/docs/final_electronic_regs_dec04.pdf
- ii. The Discharger is responsible for submitting the following via the internet:
 - a) Groundwater analytical data:
 - b) Surveyed locations of monitoring wells;
 - c) Boring logs describing monitoring well construction;
 - d) Portable data format (PDF) copies of all reports identified in 1 and 2 above (the document, in its entirety [signature pages, text, figures, tables, etc.] must be saved to a single PDF file);
 - e) Copies of all correspondence, reports, and documents pertaining to compliance with the Prohibitions, Specifications, and Provisions of this Order related to storm water and compliance with the State Board General Permit No. CAS000001 for the Discharge of Storm Water Associated with Industrial Activities; and
 - f) Any additional submittal to GeoTracker the Executive Officer requires.

iii. Upon request, monitoring results shall also be provided electronically in Microsoft Excel® to allow for ease of review of site data, and to facilitate data computations and/or plotting that Regional Water Board staff may undertake during the review process. Data tables submitted in electronic spreadsheet format will not be included in the case of file review and should therefore be submitted on CD and included with the hard copy of the report. Electronic tables shall include the following information:

- a) Well designations;
- b) Well location coordinates (latitude and longitude);
- c) Well construction (including top of well casing elevation, total well depth, screen interval depth below ground surface, screen interval elevation, and a characterization of geology of subsurface the well is located in);
- d) Groundwater depths and elevations (water levels);
- e) Current analytical results by constituent of concern (including detection limits for each constituent);
- f) Historical analytical results (including the past five years, unless otherwise requested); and
- g) Measurement dates.
- 29. This Order supersedes and rescinds Order Nos.76-9, 77-138, and 86-41.

	certify that the foregoing is a full, complete, and rnia Regional Water Quality Control Board, San
Francisco Bay Region on	,
	Denois II Wolfe
	Bruce H. Wolfe Executive Officer
	LACCULIVE OTHER

Attachments:

- Figure 1, Berkeley Landfill Location Map
- Figure 2, Phases of Closure and Cover
- Figure 3, Site Plan Illustrating Groundwater and Leachate Monitoring Wells and Approximate Locations of the Leachate Collection and Recovery Systems, Leachate Collection Sumps, and Slurry Walls.

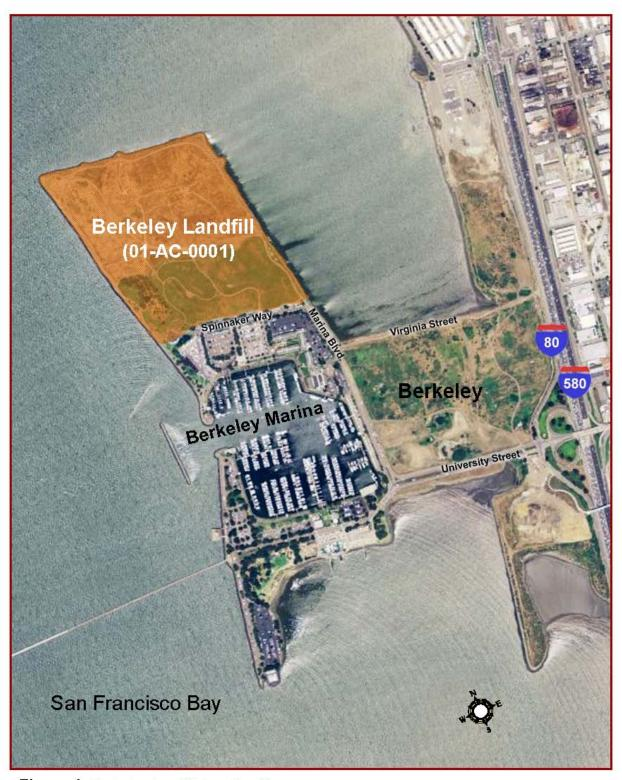


Figure 1: Berkeley Landfill Location Map

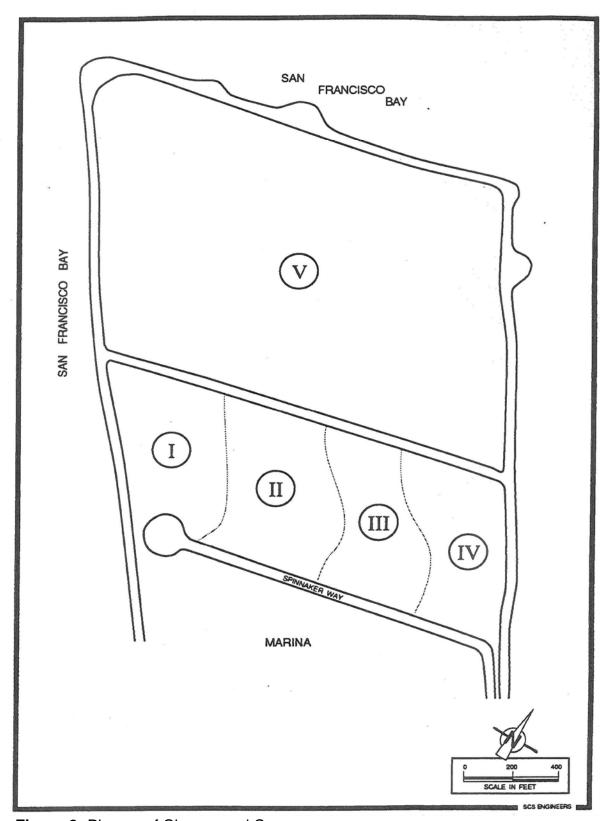


Figure 2: Phases of Closure and Cover

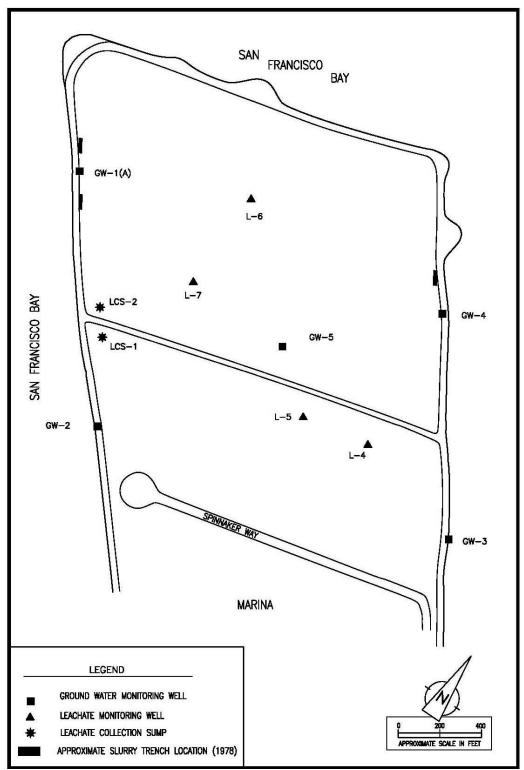


Figure 3: Site Plan Illustrating Groundwater and Leachate Monitoring Wells and Approximate Locations of the Leachate Collection and Recovery Systems, Leachate Collection Sumps, and Slurry Walls.

CALIFORNIA REGIONAL WATER QUALITY CONTROL BOARD SAN FRANCISCO BAY REGION

SELF-MONITORING PROGRAM

FOR

CITY OF BERKELEY

BERKELEY LANDFILL, ALAMEDA COUNTY

REVISED TENTATIVE ORDER

CONSISTS OF

PART A

AND

PART B

PART A

This Self-Monitoring Program (SMP) specifies monitoring and reporting requirements, including:

- a. General monitoring requirements for landfills and waste management units (Part A);
- b. Self-monitoring report content and format (Part A);
- c. Self-monitoring report submittal frequency and schedule (Part B);
- d. Monitoring locations and frequency (Part B); and
- e. Monitoring parameters and analytes (Part B).

A. AUTHORITY AND PURPOSE

For discharges of waste to land, water quality monitoring is required pursuant to the California Code of Regulations (CCR), Division 2, Title 27, Subdivision 1, Chapter 3, Subchapter 3, Sections 20380 through 20435. The principal purposes of an SMP are: (1) to document compliance with waste discharge requirements (WDRs) and prohibitions established by the Regional Water Board, (2) to facilitate self-policing by the waste Discharger in the prevention and abatement of pollution arising from the waste discharge, (3) to develop or assist in the development of effluent standards of performance and toxicity standards, and (4) to assist the Discharger in complying with the requirements of Title 27.

B. MONITORING REQUIREMENTS

Monitoring refers to the observation, inspection, measurement, and/or sampling of environmental media, and the Landfill containment and control facilities, and waste disposed in the Landfill. The following defines the types of monitoring that may be required.

Monitoring of Environmental Media

The Regional Water Board may require monitoring of groundwater, surface water, storm water, leachate, landfill gas and any other environmental media that may pose a threat to water quality or provide an indication of a water quality threat at the site.

Sample collection, storage, and analyses shall be performed according to the most recent version of U.S. EPA-approved methods or in accordance with a sampling and analysis plan (SAP) approved by Regional Water Board staff. Analytical testing of environmental media required by this SMP shall be performed by a California State-approved laboratory for the required analyses. The director of the laboratory whose name appears on the certification shall be responsible for supervising all analytical work in his/her laboratory and shall have signing authority for all reports or may designate signing of all such work submitted to the Regional Water Board.

All monitoring instruments and devices used to conduct monitoring in accordance with this SMP shall be maintained and calibrated as necessary to ensure their continued accuracy. All flow measurement devices shall be calibrated at least once every two years.

Receiving waters refer to any surface water that actually or potentially receives surface or groundwater that pass over, through, or under waste materials or impacted soils. In this case, the

groundwater beneath and adjacent to the Landfill areas and the surface run-off from the site are considered receiving waters.

Standard Observations

Standard observations refer to observations within the limits of the Landfill, at their perimeter, and of the receiving waters beyond their limits. Standard observations to be performed and recorded include:

1. The Landfill:

- a. Evidence of ponded water on the Landfill, including a map of approximate locations, and an estimate of the size of the area affected and the volume of water;
- b. Evidence of odors, including their presence or absence, characterization, source, and distance of travel from source; and
- c. Evidence of erosion and/or daylighted waste, including a map of the approximate location and an assessment of the likelihood that soil or waste was lost to the Bay.

2. Perimeter of the Landfill:

- a. Evidence of liquid leaving or entering the Landfill, estimated size of affected area and flow rate (show affected area on map):
- b. Evidence of odors, including their presence or absence, characterization, source, and distance of travel from source;
- c. Evidence of erosion and/or daylighted waste; and
- d. Measurement of groundwater elevations.

3. Receiving Waters:

- a. Floating and suspended materials of waste origin, including their presence or absence, source, and size of affected area;
- b. Discoloration and turbidity: description of color, source, and size of affected area;
- c. Evidence of odors, presence or absence, characterization, source, and distance of travel from source:
- d. Evidence of beneficial use, such as presence of water associated with wildlife;
- e. Estimated flow rate; and
- f. Weather conditions, such as estimated wind direction and velocity, total precipitation.

Facilities Inspections

Facilities inspections refer to the inspection of all containment and control structures and devices associated with the Landfill. Containment and control facilities may include the following:

- 1. Final cover:
- 2. Storm-water management system (SWMS) elements such as perimeter drainage and diversion channels, ditches and down-chutes, and detention and sedimentation ponds or collection tanks;
- 3. Landfill gas system; and

4. Leachate barrier and collection sump system (LCS) elements such as leachate storage tanks, pumps and control equipment.

Quality Assurance/Quality Control (QA/QC) Sample Monitoring

The Discharger shall collect duplicate, field blank, equipment blank (if appropriate) and trip blank samples for each semiannual monitoring event at the following frequencies:

- 1. Duplicate sample one sample per 20 regular samples;
- 2. Field blank one per semiannual monitoring event;
- 3. Equipment blank one sample per 10 monitoring stations; and
- 4. Trip blank one sample per cooler.

C. REPORTING REQUIREMENTS

Reporting responsibilities of waste dischargers are specified in Sections 13225(a), 13267(b), 13383, and 13387(b) of the California Code of Regulations (CCR) and this Regional Water Board's Resolution No.73-16 and Order No. 93-113. At a minimum, each Self-Monitoring Report (SMR) shall include the following information:

- 1. <u>Transmittal Letter</u>: A cover letter transmitting the essential points of the monitoring report shall be included with each SMR. The transmittal letter shall discuss any violations during the reporting period and actions taken or planned to correct the problem. The letter shall also certify the completion of all monitoring requirements. The letter shall be signed by the Discharger's principal executive officer or his/her duly authorized representative, and shall include a statement by the official, under penalty of perjury, that the report is true and correct to the best of the official's knowledge.
- 2. <u>Graphic Presentation</u>: The following maps, figures, and graphs (if applicable) shall be included in each SMR to visually present data collected pursuant to this SMP:
 - a. Plan-view maps showing all monitoring and sampling locations, waste management units, containment and control structures, treatment facilities, surface water bodies, and site/property boundaries;
 - b. Groundwater level/piezometric surface contour maps for each groundwater-bearing zone of interest showing inferred groundwater gradients and flow directions under/around the Landfill, based upon the past and present water level elevations and pertinent visual observations; and
 - c. Any other maps, figures, photographs, cross-sections, graphs, and charts necessary to visually demonstrate the appropriateness and effectiveness of sampling, monitoring, characterization, investigation, or remediation activities relative to the goals of this SMP.
- 3. <u>Tabular Presentation</u>: The following data (if applicable) shall be presented in tabular form and included in each SMR to show a chronological history and allow quick and easy reference:
 - a. Well designation;
 - b. Well location coordinates (latitude and longitude);

c. Well construction (including top of well casing elevation, total well depth, screen interval depth below ground surface, and screen interval elevation);

- d. Groundwater depths;
- e. Groundwater elevations;
- f. Current analytical results (including analytical method and detection limits for each constituent);
- g. Historical analytical results (including at least the past five years unless otherwise requested); and
- h. Measurement dates.

4. Compliance Evaluation Summary and Discussion:

- a. A summary and certification of completion of all environmental media monitoring, standard observations, and facilities inspections;
- b. The signature of the laboratory director or his/her designee indicating that he/she has supervised all analytical work in his/her laboratory; and
- c. Provide a discussion of the field and laboratory results that includes the following information:
 - i. Data interpretations;
 - ii. Conclusions:
 - iii. Recommendations;
 - iv. Newly implemented or planned investigations and remedial measures;
 - v. Data anomalies;
 - vi. Variations from protocols;
 - vii. Condition of wells; and
 - viii. Effectiveness of leachate monitoring and control facilities.
- 5. <u>Appendices</u>: The following information shall be provided as appendices in electronic format only unless requested otherwise by Regional Water Board staff and unless the information is already contained in a SAP approved by Regional Water Board staff:
 - a. New boring and well logs;
 - b. Method and time of water level measurements;
 - c. Purging methods and results including the type of pump used, pump placement in the well, pumping rate, equipment and methods used to monitor field pH, temperature, and electrical conductivity, calibration of the field equipment, pH temperature, conductivity, and turbidity measurements, and method of disposing of the purge water;
 - d. Sampling procedures, field, equipment, and travel blanks, number and description of duplicate samples, type of sample containers and preservatives used, the date and time of sampling, the name of the person actually taking the samples, and any other relevant observations; and
 - e. Documentation of laboratory results, analytical methods, detection limits (DLs) and reporting limits (RLs), and Quality Assurance/Quality Control (QA/QC) procedures for the required sampling.

D. CONTINGENCY REPORTING

1. The Discharger shall report to the Regional Water Board by telephone (510-622-2300, Monday through Friday, 8 a.m to 5 p.m.) any measurably significant discharge (CCR Title 27 Section 20164) from the disposal area immediately after it is discovered. The Discharger shall submit a written report with the Regional Water Board within five days of discovery of any discharge. The written report shall contain the following information:

- a. A map showing the location(s) of discharge;
- b. Approximate flow rate;
- c. Nature of effects (e.g., all pertinent observations and analyses); and
- d. Corrective measures underway or proposed.
- 2. The Discharger shall submit a written report to the Regional Water Board within seven days of determining that a statistically significant difference occurred between a SMP sample set and an approved Water Quality Protection Standard (WQPS). The written report shall indicate which WQPS(s) have been exceeded. If appropriate, the Discharger shall resample at the compliance point(s) where this difference has been found within 30 days.
- 3. If re-sampling and analysis confirms the earlier finding of a statistically significant difference between SMP results and WQPS(s), the Discharger shall, upon determination by the Executive Officer, submit to the Regional Water Board an amended Report of Waste Discharge (ROWD) as specified in CCR Title 27 Section 20420 for establishment of an Evaluation Monitoring Program (EMP) meeting the requirements of CCR Title 27 Section 20425.

E. REPORTING REQUIREMENTS

The Discharger shall submit SMRs to Regional Water Board staff in accordance with the schedule indicated in Table B-1. Reports due at the same time maybe combined into one report for convenience, as long as monitoring activities and results pertaining to each monitoring period are clearly distinguishable. Reports shall be submitted in accordance with Provision C.3 in the WDRs.

F. MAINTENANCE OF WRITTEN RECORDS

The Discharger shall maintain information required pursuant to this SMP for at least five years. The five-year period of retention shall be extended during the course of any unresolved litigation regarding a discharge or when requested by the Regional Water Board.

PART B

A. MONITORING LOCATIONS AND FREQUENCY

Monitoring locations, frequencies, parameters, and analytes are specified in Table B-1 of this SMP and as indicated below. Monitoring locations are shown in Figure 3.

1. Environmental Media

a. Groundwater:

Groundwater shall be monitored at the locations specified in Table B-1 and shown on Figure 3. Monitoring frequencies, parameters, and analytes shall be in accordance with Table B-1. Groundwater elevations shall be measured quarterly (see Standard Observations in Part A).

b. Leachate:

Leachate shall be monitored at the locations specified in Table B-1 and shown on Figure 3. Monitoring frequencies, parameters, and analytes shall be in accordance with Table B-1.

c. Storm Water:

Storm water shall be monitored according to the Landfill's Storm Water Pollution Prevention Plan (SWPPP).

2. Standard Observations

Standard observations (described in Part A) shall be made within the Landfill, along the perimeter of the Landfill, and of the water courses and receiving waters beyond their limits. Standard observations shall be conducted at the frequency specified in Table B-1.

3. Facilities Inspections

The Discharger shall inspect all containment and control structures and devices associated with the Landfill to ensure proper and safe operation.

4. Quality Assurance/Quality Control Samples

The QA/QC samples shall be analyzed for VOCs (field blank, equipment blank and trip blank) or for same tests as a regular sample (duplicate sample).

B. REPORTING SCHEDULE

The Discharger shall submit SMRs to Regional Water Board staff in accordance with the schedule indicated in Table B-1. Reports due at the same time maybe combined into one report for convenience, as long as monitoring activities and results pertaining to each monitoring period are clearly distinguishable.

Table B-1: Self-Monitoring Program

Groundwater Wells: GW-1A, GW-2, GW-3, GW-4, and GW-5		Leachate Wells: L-4, L-5, L-6, and L-7
Monitoring Event	Frequency	Parameters
Constituents of Concern	Once every five years beginning January 2013	Monitoring Parameters and Total Organic Carbon Dissolved Inorganics – aluminum, antimony, arsenic, barium, beryllium, cadmium, total chromium, cobalt, copper, iron, lead, manganese, molybdenum, nickel, selenium, silver, tin, thallium, vanadium,, zinc, hexavalent chromium, mercury, and cyanide Volatile Organic Compounds Semi-Volatile Organic Compounds Chlorophenoxy Herbicides Organophosphorous Pesticides
Monitoring Parameters	Semi-Annually 1st Semi-Annual Sampling event - January REPORT DUE March 31st 2nd Semi-Annual Sampling event - July REPORT DUE September 30th	Total Dissolved Solids Primary Cations – calcium, magnesium, sodium, and potassium Primary Anions – carbonate, bicarbonate chloride, nitrate (as N), and sulfate Volatile Organic Compounds – aromatics and halogenated compounds Total Petroleum Hydrocarbons – gasoline range (TPH-g) and diesel range (TPH-d) with silica-gel cleanup
Standard Observations	Quarterly	As detailed in Part A

APPENDIX B COMMENTS RECEIVED



, 8

December 28, 2009

Mr. Bruce H. Wolfe, Executive Officer California Regional Water Quality Control Board San Francisco Region 1515 Clay Street, Suite 1400 Oakland, California 94612

SUBJECT: Comments to Tentative Order to Update the Waste Discharge Requirements, City of Berkeley Landfill, Alameda County

Dear Mr. Wolfe:

This letter presents the City of Berkeley's (City) comments on the *Tentative Order to Update the Waste Discharge Requirements for Berkeley Landfill (Cesar Chavez Park), Berkeley, Alameda County* issued for public review by the Regional Water Quality Control Board, San Francisco Bay Region (Regional Water Board) on December 2, 2009. These comments have been prepared in response to the Regional Water Board's request for submittal of written comments on the Tentative Order by the close of business on January 4, 2010.

The City understands the Tentative Order is scheduled to be considered by the Regional Water Board at its regular meeting on February 10, 2010. The Tentative Order would update the Waste Discharge Requirements (WDRs) for the closed City of Berkeley Landfill (Landfill) and rescind Regional Water Board Order No. 76-9, 77-138, and 86-41. WDR Order No. 76-9 was issued in 1976 and permitted the Landfill during its active phase. Order No. 77-138 amended Order No. 76-9 to revise the compliance time schedule. Order No. 86-41 amended Order No. 76-9 to permit the Landfill's closure.

Overall, the Tentative WDRs, including the proposed Monitoring and Reporting Program (MRP) are thorough and consistent with those for landfills with similar history, environmental protection and monitoring features and end use considerations. The site is maintained as recreational space and is used as a public park (Cesar Chavez Park) and has received an award for excellence in post-closure use from the Solid Waste Association of North America. With minor modifications to clarify the documents, the City is of the opinion that the proposed WDRs will provide appropriate means for ensuring long-term environmental protection. The City appreciates being given the opportunity earlier this month to review and provide suggested comments on the draft WDRs and MRP, prior to issuance of the Tentative Order. This response

Comments to Tentative Order for Berkeley Landfill Waste Discharge Requirements December 28, 2009
Page 2

finalizes our comments for the public record, and is intended to provide clarity where deemed necessary.

The City's comments on the Tentative WDRs are provided below and correspond to the Sections and Items listed in the Tentative WDRs. The City takes no exceptions with the MRP.

PURPOSE OF THE ORDER

Item 2. It is the City's understanding that the primary objectives of the Tentative Order are to:

- a. Reflect changes in closed landfill regulation since closure of the Landfill in 1990 as codified in the regulatory standards of Title 27 of the California Code of Regulations (27CCR) promulgated by the State Water Resources Control Board (State Board);
- Require the City to apply for coverage under the General Industrial Strom Water Permit
 in accordance with requirements specified in the State Board's Water Quality Order No.
 97-03-DWQ National Pollutant Discharge Elimination System (NPDES) General Permit
 No. CAS000001 for Storm Water Discharges Associated with Industrial Activities;
- c. Require a Post-Closure Operations and Maintenance Plan;
- d. Require an evaluation of the Landfill's Leachate Barrier and Collection Sump System that were installed as part of active site operations in the 1980's; and
- e. Update the Landfill's Self-Monitoring Program.

SITE DESCRIPTION AND HISTORY

- Item 3. Dates of Operation and Closure. The Landfill was formally closed in phases over the period 1981 through 1990 per CCR Title 14, Title 23 and Regional Water Board requirements in effect at the time. The Landfill is currently undergoing post closure monitoring and maintenance through various programs administered by the Regional Water Board, California Integrated Waste Management Board (CIWMB) and Bay Area Air Quality Management District (BAAQMD).
- Item 5. Waste Characterization. Please note that the reference in Item 5 to the total tonnage of waste disposed of at the Landfill (i.e., approximately 1.5 million tons) is an estimate as accurate records were not required by permit or regulations to be kept at the time.
- **Item 6. Landfill Base Liner.** A permeability of 10⁻⁶ centimeters per second was used in the water balance modeling for the site based on laboratory results of soil samples collected during field investigations conducted during the design of the Landfill cover.
- Item 8. Recent Regional Water Board Requirements Regarding Landfill Cover Maintenance. In response to Regional Water Board requirements, the City is exploring

alternatives that would reduce the ground squirrel population at the site while being both protective of wildlife, dogs, and humans and feasible to implement given the constraints imposed on the site due to existing City ordinances, community acceptance and the use of the site as a public park. The City has received approval from the Berkeley Waterfront Commission to write an ordinance for City Council approval to prohibit squirrel feeding by the public. The City is currently working to obtain acceptance from the Berkeley Humane Commission before seeking City Council approval. The City has also entered negotiations with Alameda County who may act as the lead for implementing vector control activities at the Landfill, as applicable.

The City has also undertaken a project to restore areas where erosion has occurred on the Bay side of the perimeter containment levees due to tidal action. The project includes replacement and improvement of approximately 200 lineal feet of the armor layer construction in two locations along the eastern perimeter levee and approximately 900 linear feet of riprap along the western perimeter levee where significant erosion has occurred, and replacement of four 12-inch diameter storm drain outfalls. This project is currently in the permitting stages, with construction scheduled for 2010.

MONITORING PROGRAMS

Item 20. 2007 Regional Water Board Requirements Regarding Groundwater and Leachate Monitoring.

- a. Metals. During the 2008 site characterization study (4 quarterly monitoring/sampling events), cadmium and zinc were each detected on one occasion only, and were not detected in any samples from leachate wells during the four quarterly events. Thus the detections of cadmium and zinc in groundwater may be anomalous. Copper was not detected in any leachate samples. It is not known whether the metal detections in groundwater are naturally occurring or related to the landfill. However in general, the concentrations of all metals detected in groundwater during the four quarterly events in 2008 were lower than reported for the 1992 Water Quality Solid Waste Assessment Test (SWAT) investigation.
- b. Volatile Organic Compounds (VOCs). In general, and based on the 2008 site characterization study, there is no evidence to suggest groundwater has been impacted by VOCs from the landfill.

A. PROHIBITIONS

Item 29. The site is a closed landfill; therefore references to disposal and closure operations are not applicable.

Item 32. Prohibitions pertaining to the discharge of leachate appear to be written for an active municipal landfill that accepts liquid waste and therefore do not apply to the closed Berkeley Landfill.

Comments to Tentative Order for Berkeley Landfill Waste Discharge Requirements December 28, 2009
Page 4

Item 33. Results of the 2008 Site Characterization showed no leachate impacts to underlying groundwater. If future detection monitoring results indicate a release from the Landfill, the identification of specific remedial measures and appropriate engineered controls to reduce the buildup or mounding of leachate levels within the Landfill if appropriate (including but not limited to operation of a leachate extraction system) would be the subject of an engineering feasibility study required as part of a corrective action program.

Item 34. The Landfill is now a park and future landfilling or creation of new waste management units is not permitted nor contemplated by the City.

B. SPECIFICATIONS

Item 14. The site is a closed landfill; therefore references to landfill development or expansion are not applicable at this time.

Item 18. This item states that landfill gas be controlled to minimize the danger of explosion, adverse health effects, nuisance conditions and the impairment of beneficial uses of water due to gas migration. Please note, the CIWMB and the BAAQMD regulate landfill gas control for public safety and air quality concerns including danger of explosion, adverse health effects, and nuisance conditions due to gas migration. The City suggests the WDRs be specific to control of landfill gas to minimize the impairment of beneficial uses of water. The City will continue to maintain the landfill gas system in accordance with the CIWMB and BAAQMD requirements.

Item 22. The City is the sole owner of the Landfill therefore references to multiple landowners or lease holders are not applicable at this time.

C. PROVISIONS

Item 3. Self-Monitoring Program. The compliance date for implementing the Self-Monitoring Program is specified in Item 3 as "immediately upon adoption of the Tentative Order". Per Table B-1 of the Tentative MRP, semi-annual sampling events shall be conducted in January and July of each calendar year. Assuming the Tentative Order is adopted by the Regional Water Board at its regular meeting on February 10, 2010, the City suggests for clarification, that the first quarterly Standard Observations monitoring event and Semi-Annual monitoring event would occur in the spring and July of 2010, respectively, with the first corresponding Semi-Annual Report due on September 30th, 2010.

Item 8. Financial Assurance Instrument. For the purposes of planning the amount of the Financial Assurance Instrument, the City concurs with a post-closure period of 30 years from the date of the final phase of closure construction as specified. For clarity, this would extend until year 2020.

Item 22. Entry and Inspection. This item allows Regional Water Board staff to inspect facilities and equipment, and conduct sampling and monitoring activities for the purposes of

Comments to Tentative Order for Berkeley Landfill Waste Discharge Requirements December 28, 2009
Page 5

assuring compliance with this Order. Please be advised that the Regional Water Board should assume responsibility for the safety of its personnel and equipment with respect to hazards of sampling or working in a landfill environment.

State Water Resources Control Board Requested Changes to Tentative WDRs and MRP

Per Regional Water Board staff email correspondence to the City dated December 21, 2009, the State Board has requested the following changes to the Tentative WDRs.

Item 1. Revise the Standard Observation tasks to include quarterly monitoring of groundwater elevations and reporting of field data and inferred groundwater gradients in semi-annual reports in accordance with 27CCR 20415(e)(15).

Item 2. Revise the Reporting Requirements Provision to state that the City shall submit any documents required by the Executive Officer via GeoTracker if required.

The City takes no exception to these requested changes.

Please contact Reeve Battle, Assistant Public Works Engineer at 510-981-6336 with questions or comments regarding this submittal.

Sincerely,

Phil Kalmarz

Berkeley City Manager

Cc: Claudette R. Ford, Director of Public Works Mark Zembsch, Deputy City Attorney Jeffery L. Egeberg, Manager of Engineering Lorin Jensen, Supervising Civil Engineer Reeve Battle, Asst. Public Works Engineer From: Lindsay Whalin

To: rbattle@ci.berkeley.ca.us

CC: jmiller@scsengineers.com; Roe, Dilan; Seward, Terry

Date: 2/1/2010 10:52 AM

Subject: Response to City Comments on Berkeley Landfill Tentative Order

Reeve,

Thank you for providing comments on the Tentative Order. Based on our conversation this morning, it is my understanding that:

- 1) The City does not, at this point, plan to contest the Tentative Order (please let me know if this changes);
- 2) The City is not requesting changes to the Tentative Order. The comments were provided for clarification, to be included as part of the public record; and
- 3) The City does not expect Water Board staff to respond to the comments.

Please let me know if any of these points is incorrect.

Regarding other public comments, I will send any I receive to you prior to our meeting with Baykeeper on Thursday the 11th. The end of the comment period is February 4, COB. Friday I am out of the office due to furloughs, so I will try to get them to you and SCS on Monday the 8th.

Best, Lindsay

Please note: To comply with the Governor's order calling for furloughs, California Environmental Protection Agency staff will not be working the first, second, and third Fridays of every month. My work priorities will be adjusted accordingly. I apologize for any inconvenience that this may cause.

Lindsay Whalin Engineering Geologist San Francisco Bay Water Board 1515 Clay Street, Suite 1400 Oakland, CA 94612 Phone 510-622-2363 Fax 510-622-2458



February 4, 2010

Ms. Lindsay Whalin Engineering Geologist San Francisco Bay Water Board 1515 Clay Street, Suite 1400 Oakland, CA 94612 Fax 510-622-2458

Sent via email to <u>LWhalin@waterboards.ca.gov</u>

RE: Signed Comments on Tentative Order to Update Waste Discharge Requirements for Berkeley Landfill (Cesar Chavez Park), Berkeley, Alameda County

Dear Ms. Whalin,

On behalf of San Francisco Baykeeper ("Baykeeper") I respectfully submit these comments to the San Francisco Bay Regional Water Quality Control Board ("Regional Board") on the Tentative Order to Update Waste Discharge Requirements for the Berkeley Landfill ("Tentative Order"). Baykeeper is an environmental non-profit organization that has worked for twenty years to protect the water quality of the San Francisco Bay. Accordingly, we are highly concerned about the water quality and public health impacts of a landfill which is surrounded by the Bay on three sides and is used as a public park and recreation space. I thank the Regional Board for its attention to the need for improved operation and monitoring of the Berkeley Landfill, and for the opportunity to comment on this matter.

The processes outlined in the Tentative Order lack transparency and public input.

It is crucial to the health and well-being of the community that the public have access to monitoring information associated with the Landfill and have an opportunity to provide input on substantial changes to the Landfill. As the Tentative Order states on its first page, the Berkeley Landfill site is maintained as a recreational space and is predominantly used as Cesar Chavez Park. However, several provisions of the draft Tentative Order provide for decision-making, reporting, and substantive revisions outside of the public view.

For example, the Executive Officer may unilaterally modify the Discharger's monitoring activities, the Executive Officer may approve revisions to the Monitoring Plan requested by the Discharger; and the Executive Officer may waive the requirement for a written report on a case-by-case basis over the phone. These provisions do not comply with the public participation

⁴ See page 31, para D.1, Berkeley Tentative Order.



¹ See page 1, para. 1, Berkeley Tentative Order.

² See page 12, para 3, Berkeley Tentative Order.

³ See page 12, para. 7, Berkeley Tentative Order.

Lindsay Whalin

Comments re: Berkeley Landfill TO

Page 2

February 4, 2010

requirements provided by regulation and applicable case law. In addition, the Self-Monitoring Reports are submitted, and their adequacy considered, without public notice or review. Further, if a failure occurs at the Landfill, the Tentative Order contains no requirement to notify the public. If a failure occurs, such as one that threatens the integrity of containment or control features or structures at the Landfill, notification need only be made to the Regional Water Board and subsequent and corrective action is deemed sufficient by the Executive Officer, without public knowledge or participation. For each of these reasons, we request that the Tentative Order be revised to provide for greater public awareness of the management of this important recreational space and its impacts to the San Francisco Bay.

The contingency reporting in the Tentative Order is overly vague.

The Tentative Order provides inadequate guidance for what discharges the applicant must immediately report to the Regional Board. The Tentative Order states only that "significant" discharges must be immediately reported. However, the Tentative Order fails to define what discharges are, and are not, "significant," rendering this provision unenforceable for its vagueness. Please revise this provision to include articulate standards for what discharges must be immediately reported.

In addition, the words "if appropriate" should be deleted from the Order at page 31. If a difference occurs between an SMP sample set and Water Quality Protection Standards ("WQPS"), the Discharger should be required to resample at the compliance point(s) where the difference was found within 30 days.

The Landfill's hydrologic nexus to the Bay requires coverage under an appropriate NPDES Permit.

Though engineering documents supporting this WDR suggest limited hydrologic connectivity to underlying groundwater resources, levees surrounding the landfill likely permit lateral migration of landfill leachate to the San Francisco Bay, thus posing a significant impact. Hydraulic conductivity of existing levees is unknown and monitoring of groundwater levels within the levees has taken place sporadically. In the absence of sufficient data it must be presumed these structures represent a pathway for significant leachate discharge, therefore requiring compliance with NPDES General Permit No. CAS000001, which regulates discharge of stormwater associated with industrial activities. Berkeley Landfill received a mixture of municipal, commercial and industrial waste, making it suitable for coverage under the Industrial Permit. Alternatively, at the Regional Board's discretion, the Berkeley Landfill could receive coverage under another NPDES permit.

⁵ See Cal. Admin. Code, Tit. 27, §§ 21710, (a)(4), 21730; 40 C.F.R. 258.56, 258.57; *Envtl. Def. Ctr. v. EPA*, 344 F.3d 832 (9th Cir. 2003)

⁶ See p. 31, Berkeley Tentative Order

⁷ SCS Engineers. April 2009. *Site Characterization and Groundwater Investigation Report, Berkeley Landfill, Berkeley, California*. Prepared on behalf of the City of Berkeley, Department of Public Works.

⁸ See N. Cal. River Watch v. City of Healdsburg, 496 F.3d 993 (9th Cir. 2007).

Lindsay Whalin Comments re: Berkeley Landfill TO

Page 3

February 4, 2010

Currently, the Tentative Order states that "[1]eachate, storm water or groundwater containing leachate, or in contact with waste, shall not be discharged to waters of the State or of the United States unless specifically authorized under an NPDES permit.⁹ The Tentative Order also states, "[u]ntreated or inadequately treated groundwater or leachate shall not . . . degrade the quality of waters of the State or of the United States." However, the Tentative Order does not provide any factual data to show that no such discharges have, are, and will not occur.

Engineering documents indicate that fairly static leachate levels have been observed in levee seepage wells, suggesting the levees may receive minor tidal influence. However, these wells have been deemed outdated and inappropriate for modern monitoring purposes by the RWQCB, which has ordered these wells to be filled and decommissioned. Further, SCS Engineers have indicated that the leachate wells are not likely functioning properly and construction details for the wells are unavailable, putting into question the overall quality of data collected from existing leachate wells. Instead, these wells should be replaced to modern standards and on-going monitoring should be undertaken to determine the hydraulic conductivity within the levees, as well as the water quality of samples taken from upgraded levee seepage wells.

Given the immediate proximity of the landfill to the Bay and the likelihood of hydrological connectivity to the Bay and surrounding wetlands, this provides compelling evidence that leachate has and will discharge to the Bay, directly contributing to a degradation of water quality, in violation of the draft terms of this Tentative Order. Accordingly, the Regional Board should require that the Berkeley Landfill be covered under the Industrial NPDES permit or other appropriate NPDES permit.

The Regional Board should amend the Specifications with respect to flooding acknowledge and account for projected sea level in the Bay.

Global warming is expected to result in sea level rise in San Francisco Bay of 16 inches (40 cm) by mid-century and 55 inches (1.4 m) by the end of the century, which would be associated with similar increases in anticipated storm surges. While this is unlikely to result in overtopping of levees and existing structures, such increases pose a threat to all shoreline developments and flood control structures. Already there has been "significant erosion of the cover along the three shorelines of the Landfill." The bottom of the landfill is close to the groundwater elevation now and if the sea level rises, as projections suggest is an increasingly certain occurrence, the landfill could be compromised and the water quality impacts would be devastating. The Regional Board should recognize potential risks to the Berkeley Landfill associated with projected sea level rise and storm surges and require climate change adaptation measures, where appropriate.

⁹ See p. 9, Berkeley Tentative Order.

¹⁰ See p. 8, Berkeley Tentative Order.

¹¹ SCS Engineers. April 2009. *Site Characterization and Groundwater Investigation Report, Berkeley Landfill, Berkeley, California.* Prepared on behalf of the City of Berkeley, Department of Public Works.

¹² See page 3, para. 8, Berkeley Tentative Order.

Lindsay Whalin Comments re: Berkeley Landfill TO

Page 4

February 4, 2010

Specifications for protection against earthquakes are vague and unrealistic.

A significant earthquake on either the San Andreas or Hayward fault system could easily cause liquefaction, rendering the soil barrier and Specification #19 at page 13 meaningless.

Methods used to maintain the integrity of the Landfill Final Cover should not impact water quality and should be reported.

Methods used to control vegetative growth and rodent populations should be comply with Best Management Practices for Integrated Pest Management and should not impact waters of the U.S.

All leachate must be removed from the site.

To meet the Prohibition #33 at page 9, the Discharger should be required to prove that all leachate is being collected. Documents indicate leachate removal has not taken place since 1989, although leachate is in fact present within the existing waste prism, based on liquid level monitoring. The presence of liquid leachate is most likely related to surface water infiltration potentially associated with abandoned levee seepage wells. It should be assumed that fluid removal is necessary to prevent impacts on waters of the United States.

Provision #10 of the Order rightly requires the Discharger to identify the location and operability of all leachate sumps; however, the determination of whether to leachate should be removed is wrongly delegated to the Discharger. Given the likelihood of contamination of waters of the United States, the Order should require the collection and removal of all leachate. In addition, existing documentation does not indicate whether existing sump pumps are operable or sufficient to collect and transport leachate from the site to wastewater treatment facilities. Provision #10 should be revised to require monitoring, reporting and oversight within the public view to determine whether leachate is migrating to the Bay and if so, how this discharge shall be mitigated.

The Monitoring Program is Insufficient.

The Detection Monitoring Program for the Berkeley landfill is being developed pursuant to California Code Regulation Title 27.¹⁴ While we appreciate the protections offered by this regulation, the United States Environmental Protection Agency's ("U.S. EPA") Groundwater Monitoring Requirements for Municipal Solid Waste Landfills¹⁵ are more stringent, and should be used as a model for the DMP even if the Berkeley facility is not legally required to comply with the federal regulation.

According to the EPA regulation, most landfills holding solid municipal waste are required to monitor groundwater contamination during their operational life and post-closure care period. While the duration of the post-closure care period may vary, the U.S. EPA offers 30 years as a

¹³ SCS Engineers. April 2009. *Site Characterization and Groundwater Investigation Report, Berkeley Landfill, Berkeley, California*. Prepared on behalf of the City of Berkeley, Department of Public Works.

¹⁴ See page 10, para 4. Berkeley Tentative Order.

¹⁵ 40 C.F.R. § 258.

Lindsay Whalin Comments re: Berkeley Landfill TO Page 5

February 4, 2010

general rule of thumb; therefore, these groundwater monitoring requirements may apply to the Berkeley landfill. ¹⁶

Selection of Monitoring Parameters

The first area where we wish to see adherence to the U.S. EPA standard is the selection of monitoring parameters. The federal regulation requires that groundwater protection standards equal the maximum contaminant level of chemical constituents as stipulated in the Safe Drinking Water Act wherever applicable. Baykeeper would like to see the Berkeley facility enact the most protective regulation on groundwater quality by holding its discharges to drinking water quality standards. At the very least, the DMP should stipulate that Safe Drinking Water Act maximum contaminant levels serve as monitoring parameters when background groundwater concentrations are unavailable, such as for metals. ¹⁸

Further Study Required To Determine Integrity of Existing Levees

Groundwater level data from within the levees is of poor quality and hydraulic conductivity of the levees is apparently unknown, resulting in the presumption that levees serve as a pathway of contaminants to San Francisco Bay. The monitoring program should include the replacement of levee seepage monitoring wells currently considered inadequate for groundwater monitoring for the purposes of groundwater sampling and on-going determination of hydraulic conductivity. Monitoring has been conducted sporadically since 1991 and it is currently impossible to determine whether the levees receive tidal influence based on available historic data. ¹⁹ Wells should be installed permitting appropriate sampling and determination of hydraulic conductivity through levee structures.

Requirement for Replicate Sampling

In 2008 the Regional Board requested that the City of Berkeley conduct sampling and analysis of existing groundwater and leachate wells on a quarterly basis for a period of one year. Monitoring was to include consideration of a range of parameters and specified contaminants. After the first monitoring round in May 2008, monitoring for several key contaminants was dropped after a single round of monitoring failed to detect the presence of these contaminants. Those contaminants excluded from further monitoring included semi-volatile organic compounds, organochlorine and organophosphorus, chlorinated herbicides, polychlorinated biphenyls (PCBs), oil and grease and total petroleum hydrocarbons. Such compounds would serve as key indicators of discharge of landfill leachate to groundwater and the Bay and require further monitoring pursuant to NPDES regulations.²⁰

¹⁶ Subpart F: Closure and Post-Closure Care. Section 6.6.2 Applicability, 40 C.F.R. § 258.61.

¹⁷ Subpart E: Ground-Water Monitoring and Corrective Action. Section 5.13 Assessment Program, 40 C.F.R.§ 258.55.

¹⁸ See page 11, para 6. Berkeley Tentative Order.

¹⁹ SCS Engineers. April 2009. *Site Characterization and Groundwater Investigation Report, Berkeley Landfill, Berkeley, California*. Prepared on behalf of the City of Berkeley, Department of Public Works.

²⁰ See Waste Discharge Requirements (WDRs) for Discharges of Storm Water Associated with Industrial Activities Excluding Construction Activities, State Water Resources Control Board Water Quality Order No. 97-03-DWQ.

Lindsay Whalin

Comments re: Berkeley Landfill TO

Page 6

February 4, 2010

We request that monitoring of groundwater and leachate be carried out on a quarterly basis for an additional year and annually thereafter for the duration of the 30 year post-closure monitoring and reporting period.

Initiation of Impact Investigations

Baykeeper also wishes to see adherence to the U.S. EPA standard when initiating groundwater impact investigations. The DMP stipulates that an investigation of impacts to groundwater must be initiated only when the environmental screening levels for VOCs and TPHs are exceeded at 50% of monitoring events.²¹ Given the existing high concentrations of metals in water samples from the Berkeley landfill, there is no procedure for initiating investigations on the impact of these metals released to groundwater. This requirement is not stringent enough to adequately protect groundwater and surface water resources.

The Berkeley facility should comply with the federal regulation, which stipulates that an assessment monitoring program be established within 90 days of the first measured exceedance. Moreover, the Berkeley facility should begin investigating the impact of metal releases to groundwater supplies immediately. The seven year time period that will be needed to build a robust data set for statistical trend analysis is far too long to postpone an impact investigation on discharges that could be extremely harmful to groundwater and surface water resources. Given the amount of uncertainty concerning appropriate monitoring parameters for metals, such a delay would be irresponsible.

Scheduling and Construction of Monitoring Wells

Baykeeper would like the DMP to establish a monitoring schedule that requires the facility to conduct at least six monitoring events year-round. A year-round monitoring schedule will account for seasonal fluctuations in groundwater volume that could alter the concentrations of chemical constituents. Additionally we ask that the facility not install monitoring wells in landfill areas under artesian conditions. In these areas, groundwater could rise above the level of the monitoring well and release unevaluated and potentially contaminated groundwater to the surrounding Bay waters.

Observations in the Self-Monitoring Plan

Standard observations of the Landfill should be include the estimated size of area affected by ponding and volume of ponded water, and the location of erosion and any evidence of past or potential storm water runoff and sediment transport to the Bay should be described.

Tentative Order is Not Exempt from CEQA.

The Tentative Order is not exempt from CEQA review, because several draft provisions would permit a relaxation of environmental standards. The CEQA Guidelines provide that the

²¹ See page 11, para 5. Berkeley Tentative Order.

²² Subpart E: Assessment Monitoring Program. Section 5.11, 40 C.F.R. §258.55.

²³ See page 17, para 1. Berkeley Tentative Order.

Lindsay Whalin

Comments re: Berkeley Landfill TO

Page 7

February 4, 2010

exemption cited by the Tentative Order does not apply to "relaxation of standards allowing environmental degradation" Indeed, CEQA provides that no exemption may be used where there is a reasonable possibility that the activity will have a significant effect on the environment due to unusual circumstances, and states that an activity has a significant effect if it "has the potential to degrade the quality of the environment." ²⁵

However, as is clear in the Tentative Order, the revisions to the WDRs do have the potential to result in greater environmental impacts to San Francisco Bay than under the existing applicable orders. For example, the Tentative Order's provisions allowing the Executive Officer and the applicant to revise permit requirements without public review or oversight do permit a greater level of environmental impact to occur to the Bay. The Tentative Order does not provide guidelines to protect the environment for the many new exceptions that the Tentative Order permits. Indeed, the Tentative Order allows discharges to the Bay to go unreported so long as such discharges are deemed less than significant by the landfill. These loopholes provide for less oversight, and more contamination reaching the Bay from the landfill. The environmental impacts of these revisions should be evaluated through CEQA.

In conclusion, I appreciate the Regional Board's work to address the long-term maintenance of the Berkeley Landfill and to continually assess and prevent contamination of the Bay by the landfill's wastes and leachate.

Sincerely,

Deb Self

Executive Director, San Francisco Baykeeper

MAGCE

²⁴ CEQA Guidelines, § 15308.

²⁵ Pub. Res. Code, § 21083.

AGENDA

BERKELEY TENTATIVE ORDER COMMENTS

February 11, 2010; 2pm State Building 1515 Clay St. Check in at 14th floor reception area

Participants

Water Board: Lindsay Whalin, Terry Seward

Baykeeper: Deb Self, Ian Wren

City of Berkeley: Reeve Battle, Lorin Jensen

SCS Engineers (Berkeley consultants): Joe Miller, Dilan Roe, E. Wayne Pearce

Objective

To discuss and reach consensus on Berkeley Tentative Order

Time	Agenda Item	Discussion Lead
2:00	Introductions	Group
2:10	Meeting Objective, Background	Lindsay
2:20	Review Baykeeper comments	
:	Summary, Action Items	Lindsay
by 4:00	Adjourn	

From: "Battle, Reeve" <RBattle@ci.berkeley.ca.us>
To: "Lindsay Whalin" <LWhalin@waterboards.ca.gov>

CC: "Jensen, Lorin" <LJensen@ci.berkeley.ca.us>, <jmiller@scsengineers.com>,...

Date: 3/23/2010 10:30 AM

Subject: RE: Comments on Revised TO

Lindsay,

The City understands the Revised Tentative Order is scheduled to be considered by the Regional Water Board at its regular meeting on April 14, 2010. With the exception of the item discussed below, the City takes no objections to the Revised Tentative Order, including revisions to the proposed Self Monitoring Program (SMP).

Item 11 of the Tentative Order Provisions requires the submittal of a Long-Term Flood Protection Report. Overall the City takes no exception to this added provision. However, the Order states that the plan shall consider methods developed by the San Francisco Bay Conservation and Development Commission to predict and protect against future flooding. As the content of such a plan is unfamiliar to the City, we requested clarification from you on these methods and the required content of the plan. Based on our discussions with you, the City will prepare an initial report that identifies reasonably foreseeable potential impacts to the Berkeley Landfill due to projected rising sea levels and extreme storm events as a result of climate change, and possible mitigation measures that would minimize risk to the landfill containment structures. The report will reference guidance documents pertaining to sea level rise adaptation strategies currently being vetted out by the San Francisco Bay Conservation and Development Commission, United States Army Corp of Engineers, and other agencies but will not include detailed engineering analysis or plans for immediate action.

Reeve Battle
Asst. Public Works Engineer
City of Berkeley, Dept. of Public Works
1947 Center St, Suite 400
Berkeley, CA 94704
ph: 510-981-6336
fx: 510-981-6390

----Original Message-----From: Battle, Reeve

Sent: Monday, March 22, 2010 10:18 AM

To: 'Lindsay Whalin'

Subject: RE: Comments on Revised TO

Lindsay,

Dilan is out today. I wanted to talk to her before I sent you the email, but I couldn't get in touch with her. If you'd like, I can try her tomorrow and follow up my earlier email.

Reeve

----Original Message-----

From: Lindsay Whalin [mailto:LWhalin@waterboards.ca.gov]

Sent: Monday, March 22, 2010 10:16 AM

To: Battle, Reeve

Subject: RE: Comments on Revised TO

From: lan Wren <ian@baykeeper.org>

To: Lindsay Whalin <LWhalin@waterboards.ca.gov>

CC: Deb Self <deb@baykeeper.org>

Date: 3/9/2010 2:45 PM

Subject: RE: No comments on Berkeley WDR TO Revision

Hello Lindsay,

Sorry for not responding sooner. I have reviewed the revised Tentative Order and am happy with the amendments, including reference to 48-hour levee monitoring, standards of compliance and triggered actions as well as consideration of climate change. I just noticed one typo referenced below - I assume we're not too concerned with rising seal levels...?

Page 18:

'The plan shall include a consideration of feasible options for achieving protection from a 100-year flood in the face of rising seal levels and increasing flood frequency and intensity.'

Kind Regards,

Ian Wren

----Original Message-----

From: Lindsay Whalin [mailto:LWhalin@waterboards.ca.gov]

Sent: Tuesday, March 09, 2010 12:51 PM

To: deb@baykeeper.org; ian@baykeeper.org; RBattle@ci.berkeley.ca.us; Dilan

Roe; JMiller@scsengineers.com

Subject: No comments on Berkeley WDR TO Revision

Folks

I did not receive comments from anyone on the TO revisions which were due to me COB yesterday. Please let me know ASAP if you want to comment. We need to prepare for next months Board Meeting.

Thanks so much.

Lindsay