Central Coast Groundwater Coalition

2013 Progress Report Central Coast Regional Water Quality Control Bard December 5, 2013



History of CCGC

March – December 2012

Agriculture Task Force raised funds, hired consultants to develop groundwater plan

January – July 2013

Developed plan; approved July 11, 2013 by Regional Water Board

August – September 2013

- Formed board of directors, adopted bylaws: August 4, 2013
- Added membership in northern counties (135,000 acres)

October – November 2013

Added membership in San Luis Obispo, Santa Barbara counties (65,000 acres)

October – December 4, 2013

Sampled 100+ plus domestic and agricultural wells



CCGC Organizational Structure

- > Organized as a public benefit corporation (501c5 approval pending)
- Mission: Fulfill groundwater requirements for members under Irrigated Lands Regulatory Program
- Management
 - Executive Director, Parry Klassen
 - > Board of Directors ; consists of growers, agricultural representatives
 - Seated on August 5, 2013
 - Adopted bylaws
 - Elected officers, executive committee
 - Hired administration organization
 - Grower-Shipper Association of Central California



CCGC Board of Directors

Tim Borel Abby Taylor-Silva The Nunes Company, (President) **Grower-Shipper Association of Central CA (Sec/Treasurer)**

| Pete Aiello | Uesugi Farms |
|-----------------|--------------------------------------|
| Richard Bianchi | Sabor Farms |
| Marshall Braga | Braga Ranches |
| John Eiskamp | JE Farms |
| Mike King | Mission Ranches |
| Dennis Lebow | Reiter Berry |
| Andrew Parolini | McIntyre Vineyards/Monterey Pacific |
| Randy Sharer | |
| Claire Wineman | Grower-Shipper Association of SLO ar |



Grower-Shipper Association of SLO and SB Counties

CCGC Membership Totals

| Total Members | 559 |
|---------------|---------|
| Parcels | 3,325 |
| Acreage | 194,542 |

Counties

 Monterey, San Benito, Santa Clara, Santa Cruz, San Luis Obispo, Santa Barbara, Ventura

CCGC Membership Totals

Central Coast Groundwater Coalition Membership Data

| November 15, 2013 |
|-------------------|
|-------------------|

| | Memberships | Parcels | Acreage |
|------------------|-------------|---------|---------|
| Monterey | 142 | 1,220 | 105,171 |
| San Benito | 43 | 222 | 7,762 |
| Santa Clara | 80 | 279 | 7,414 |
| Santa Cruz | 80 | 448 | 12,060 |
| NORTH NET TOTALS | 313 | 2,169 | 132,408 |
| San Luis Obispo | 119 | 364 | 15,003 |
| Santa Barbara | 146 | 776 | 46,595 |
| Ventura | 4 | 16 | 537 |
| SOUTH NET TOTALS | 246 | 1,156 | 62,135 |
| | | | |

| GRAND TOTAL NET | 550 | 2 2 2 5 | 194 542 |
|------------------------|-----|---------|---------|
| GRAND TOTAL NET | 559 | 3,323 | 194,942 |



CCGC Commitment

Implement and take responsibility for tasks outlined in approved groundwater monitoring plan

- Conduct outreach to members
 - Developed website <u>www.centralcoastgc.org</u>
 - CCGC Update newsletter to members; periodic member meetings planned

Coordinate with the Regional Water Board on adopted plan activities

Met with RB staff in October, November to provide updates on activities, work through new program glitches

North Counties Plan Components

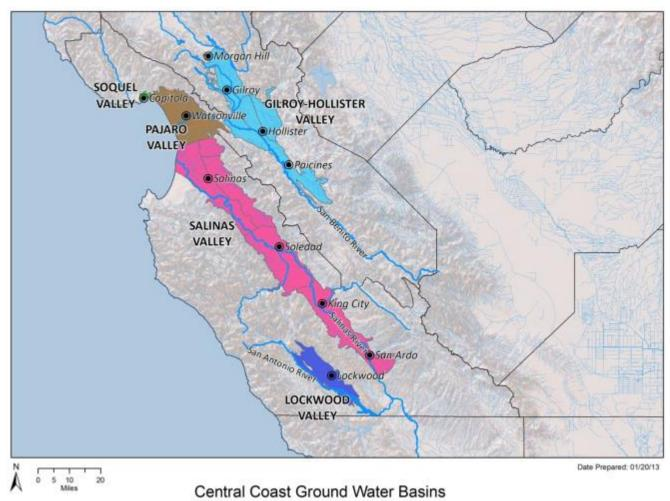
Northern Counties completed in three phases

• Locate & Sample Domestic Supply Wells On Member Owned/Leased Land

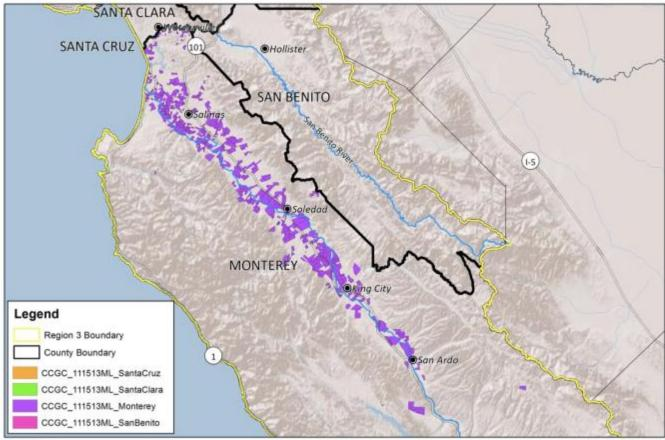
| Phase | Location | Completion Date |
|-----------|----------------------------------|-----------------|
| Phase I | Salinas Valley & Lockwood Valley | March 31, 2014 |
| Phase II | Pajaro Valley | June 30, 2014 |
| Phase III | Gilroy-Hollister area | August 31, 2014 |



Northern Region



Salinas Valley Member Parcels



Source of Layers.

Hydraisgy - NHD hydrodata, 124,000 ecale. Nhp linhd urgis gool Roads, highways, rainodo, county boundary, aity outlines - Coltomia Spatial Information Library. Lans Idea - Familian Magerga & Mantoning Progam Baeemag, Shaded Relef - ESRO Detem - NAD 1983

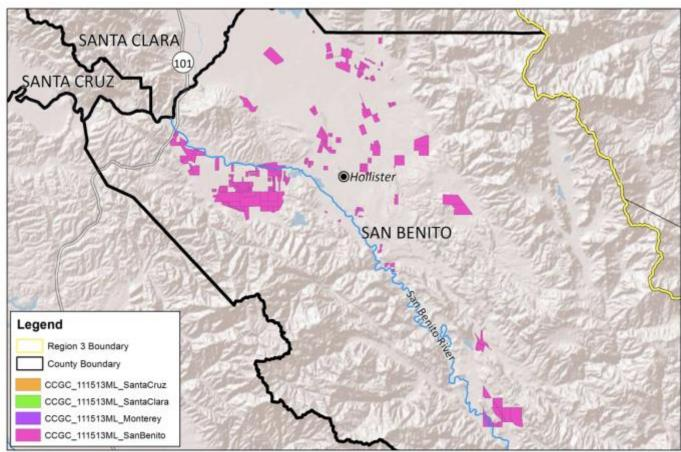


CCGC Member Location in Northern Central Coast Counties - Monterey Date Prepared: 101/15/13

Santa Cruz County Member Parcels




San Benito County Member Parcels



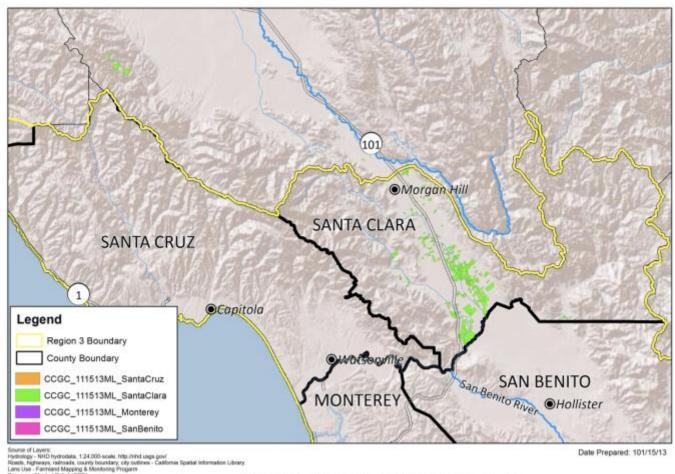
Source of Lavers

Hydrology - Ne'l D Hydrodata, 124.000-easie, http://htt.iaga.gov/ Rodols.hgthwys, calkrads, courby boundray, sty vultimes - California Spatial Information Library Lans Use - Familiand Mapping & Montoing Progam Beennas, Shaded Releft - ISBN .



CCGC Member Location in Northern Central Coast Counties - San Benito Date Prepared: 101/15/13

Santa Clara County Member Parcels



CCGC Member Location in Northern Central Coast Counties - Santa Clara

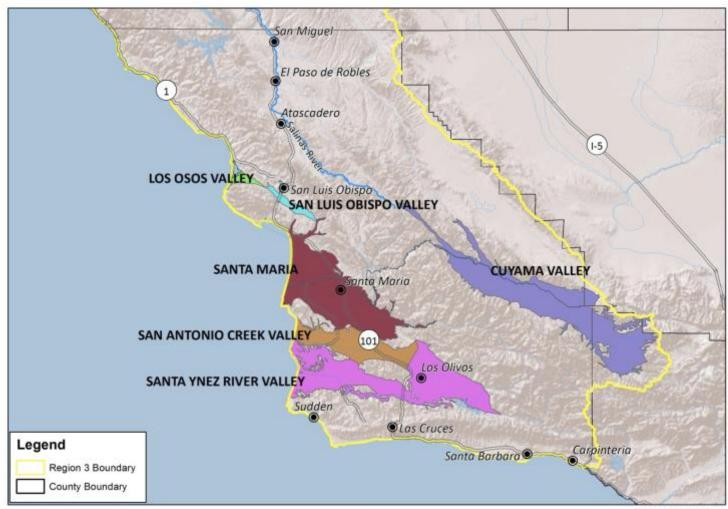
asemup. Shaded Relief - ESP

Mins


10

Datum - NAD 1983

Southern Region



Date Prepared: 10/29/13



Southern Central Coast Ground Water Basins

CentralCoast_2013_b

CCGC South Counties Activities

| Deliverable | Date |
|---|-------------------|
| List of participating L&Gs and list of wells to be sampled in the fall of 2013 for members needing to complete individual monitoring activities | November 15, 2013 |
| Submit list of wells sampled during fall 2013 | January 15, 2014 |
| Complete list of wells sampled for members for individual reporting during spring 2014 | May 31, 2014 |
| | |
| List of wells for sampling in south counties | September 1, 2014 |
| Completion of all compliancia CCCC version | December 1, 2014 |
| Completion of all sampling in CCGC region | December 1, 2014 |
| | |
| Draft final sampling report for south counties | April 15, 2015 |
| Final sampling report for south counties | June 30, 2015 |

Groundwater Monitoring



Steve Deverel

HydroFocus, Inc.

Davis, CA



Groundwater Monitoring Program Objectives

- Characterize domestic supply groundwater quality
 - Spatial variability
 - Factors affecting concentrations



Planning

- Contact growers by email, letter or phone call
- Scheduled well site visits to locate well, obtain GPS coordinates, determine sampling port location and obtain construction information
- Created well information sheets for each well including pictures and maps, well location and sampling port location



Sampling in Salinas Valley

- 76 wells from October 21-25
- All sites sampled for:
 - Total dissolved solids and major ions (calcium, magnesium, sodium, potassium, chloride, sulfate, bicarbonate)
 - Nitrate
 - Stable isotopes of water
 - Nitrogen and oxygen isotopes in nitrate



Sampling in Salinas Valley

- Wells with known depth and less than approximately 250 feet
 - Collected samples for pharmaceuticals
- Domestic wells with a sampling port directly off the well head
 - Collected noble gases, tritium, and chlorofluorocarbons (CFCs) to estimate year of recharge



Salinas Valley Types of Wells Encountered

- Domestic wells
- Irrigation wells used for domestic supply











Salinas Valley October 2013 Sampling Results for Nitrate (MCL = 45 mg/L)

| | <u>Number of</u> wells |
|----------------|---------------------------|
| Exceed N MCL | 32 |
| 80% of N MCL | 2 |
| <80 % of N MCL | 42 |
| Total | 76 |

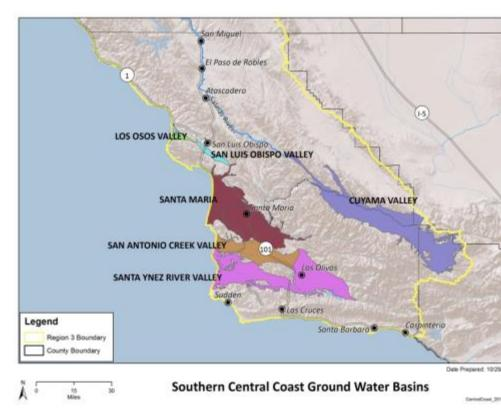
Next steps in Salinas Valley

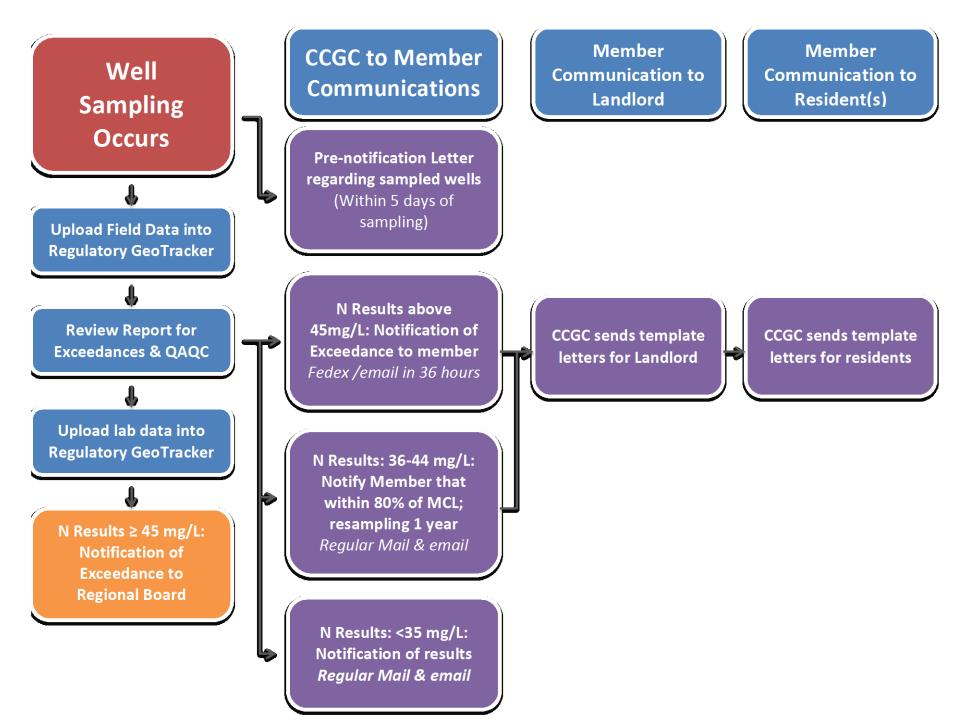
- Perform additional sampling
- Evaluate distribution in light of other data (eNOI, USGS (?), well depths, lithology)
- Ascertain need for additional sampling



This week – Sampling in southern counties

- CCGC agreed to complete individual sampling for growers
- 4 crews sampling about 180 wells
- Total of about 230 wells to sample
- Will finish by end of year/early January





Work Going Forward



Complete new member individual monitoring requirements in groundwater plans

- Collect information from members about responses to N exceedances
- Hold member meetings late February to update on activities

Continue fulfilling tasks outlined in plans

Questions for Us? www.centralcoastgc.org

Parry Klassen



Steve Deverel

Abby Taylor-Silva