



Los Angeles Regional Water Quality Control Board

February 26, 2018

Glenn Adamick Vista Canyon Ranch LLC 27451 Tourney Road, Suite 250 Valencia, CA 91354

VIA CERTIFIED MAIL RETURN RECEIPT REQUESTED No. 7017 1450 0002 1558 7379

Dear Mr. Adamick:

RE: CLEAN WATER ACT SECTION 401 WATER QUALITY CERTIFICATION AND ORDER FOR THE VISTA CANYON (4WQC40117085)

Enclosed please find a CLEAN WATER ACT SECTION 401 WATER QUALITY CERTIFICATION AND ORDER, authorized by Los Angeles Regional Water Quality Control Board Executive Officer, Samuel Unger. This Order is issued to Vista Canyon Ranch LLC for Vista Canyon (Project). Attachments A through C of the Enclosure are also part of the Order.

This Order is issued in response to an application submitted by Vista Canyon Ranch LLC for proposed Project discharges to waters of the state, to ensure that the water quality standards for all waters of the state impacted by the Project are met. You may proceed with your Project according to the terms and conditions of the enclosed Order.

If you require further assistance, please contact me by phone at (213) 576-6759 or by email at <u>Valerie.CarrilloZara@waterboards.ca.gov</u>. You may also contact LB Nye, Senior Environmental Scientist, by phone at (213) 576-6785 or by email at LB.Nye@waterboards.ca.gov.

Sincerely,

Valerie CarrilloZara, P.G., Lead

Section 401 Certification and Wetlands Unit

Los Angeles Water Quality Control Board

Enclosures (1): Order for Vista Canyon, File No. 17-085

File No: 17-085

cc: [Via email only] (w/ enclosure):

Bill Orme CWA Section 401 WQC Program Division of Water Quality State Water Resources Control Board

Melissa Scianni U.S. Environmental Protection Agency, Region 9

Jeff Humble California Department of Fish and Wildlife Streambed Alteration Team

Daniel P. Swenson U.S. Army Corps on Engineers Regulatory Branch, Los Angeles District

Paul Amato U.S. Environmental Protection Agency, Region 9 75 Hawthorne Street San Francisco, CA 94105

Jim Bartel U.S. Fish and Wildlife Service 6010 Hidden Valley Road Carlsbad, CA 92011





Los Angeles Regional Water Quality Control Board

CLEAN WATER ACT SECTION 401 WATER QUALITY CERTIFICATION AND ORDER

Effective Date: February 26, 2018

Reg. Meas. ID: Place ID:

416705 840842

Program Type: Fill/Excavation

WDID:

4WQC40117085

NWP:

USACOE#:

SPL-201200192-AOA

R4 File No

17-085

Project Type: Residential

Project: Vista Canyon (Project)

Applicant: Vista Canyon Ranch, LLC

Applicant Contact: Glenn Adamick

27451 Tourney Road, Suite 250

Valencia, CA 91354 Phone: 661-255-3275

Email: gadamick@jsbdev.com

Water Board Staff: Valerie Carrillo Zara

Engineering Geologist

320 W. 4th Street, Suite 200 Los Angeles, CA 90013 Phone: (213) 576-6759

Email: Valerie.carrillozara@waterboards.ca.gov

Water Board Contact Person:

If you have any questions, please call Los Angeles Regional Water Quality Control Board (Los Angeles Water Board) Staff listed above or (213) 576-6600 and ask to speak with the Water Quality Certification and Wetlands Unit Program Manager.

File No: 17-085

Table of Contents

1.	Order		3			
II.	Public Notic	e	3			
III.	Project Purp	oose	3			
IV.	Project Des	cription	3			
V.	Project Loca	ation	4			
VI.	Project Impa	act and Receiving Waters Information	4			
VII.	Description	of Direct Impacts to Waters of the State	4			
VIII.	Description	of Indirect Impacts to Waters of the State	5			
IX.	Avoidance and Minimization					
Χ.	Compensat	ory Mitigation	6			
XI.	California E	nvironmental Quality Act (CEQA)	6			
XII.	Petitions for	r Reconsideration	6			
XIII.	Fees Recei	ved	6			
XIV.	Conditions.		6			
XV.	Water Qual	ity Certification	17			
Atta	chment A chment B chment C	Signatory Requirements Map Report and Notification Requirements				

File No: 17-085

I. Order

This Clean Water Act (CWA) section 401 Water Quality Certification action and Order (Order) is issued at the request of Vista Canyon Ranch LLC (herein after Permittee) for the Project. This Order is for the purpose described in the application and supplemental information submitted by the Permittee. The application was received on June 8, 2017. The application was deemed complete on October 31, 2017.

II. Public Notice

The Los Angeles Water Board provided public notice of the application pursuant to California Code of Regulations, title 23, section 3858 from July 11, 2017 to the effective date of the Order. The Los Angeles Water Board did not receive any comments during the comment period.

III. Project Purpose

The purpose of the Project is to develop a mixed-use, transit-oriented neighborhood in the City of Santa Clarita. The proposed project consists of three (3) Planning Areas, all located on the southern side of the Santa Clara River corridor and along the Metrolink Trains right-of-way.

IV. Project Description

The Project was previously certified under File No. 12-034, issued on April 24, 2013 which will expire on April 24, 2018. Since the previous certification was issued, construction of the bank stabilization has been completed. Only the Vista Canyon Bridge remains to be constructed. The Vista Canyon Bridge impacts to waters of the U.S. will be 1.11 temporary acres and 0.14 permanent acres. Total Project impacts to waters of the U.S. will be 4.76 temporary acres and 0.14 permanent acres.

The Project is being developed within a 185-acre parcel along the southern side of the Santa Clara River, to the west of Sand Canyon Road. The Project consists of three (3) Planning Areas along the Metrolink Trains right-of-way. The Project includes the development of residential units, mixed commercial units, a park site, trail system, an on-site wastewater treatment facility and other ancillary structures.

The Permittee has Los Angeles County approval for the construction of up to 1,100 residential units and up to 950,000 square feet of commercial area. Additionally, the Project includes the development of a new Metrolink Station, and Bus Transfer Station.

In order to develop the site, a portion of the site (18.3 acres) within the 100-year floodplain has been filled and raised in elevation (and no longer within the floodplain). Flood protection will be provided for the project through the installation of buried bank stabilization. Approximately 4,500 linear feet of buried bank stabilization has been installed along the southern bank and 3,000 linear feet along the northern bank.

The project will also include a new bridge over the Santa Clara River at Lost Canyon. Existing flood revetment structures will be removed from the River and these areas will be restored.

The bridge construction and flood control features will include the installation of 3 bridge piers, approximately 400 cubic yards of grouted riprap and approximately 7,800 cubic yards of concrete. Conventional concrete bank protection, i.e., the grouted riprap and concrete, will be

File No: 17-085

installed for an approximate length of 638 feet along the northern bank of the Santa Clara River under and immediately upstream and downstream of the bridge. Grouted riprap and concrete will be installed for an approximate length of 543 feet along the southern bank of the Santa Clara River under and immediately upstream and downstream of the bridge.

V. Project Location

Latitude	Longitude
34.41615156750	118.44106575700
34.41777987400	118.43844952400
34.41958729340	118.43501128100
34.42277875750	118.42802795000
34.41984003050	118.42806146100
34.34168355240	118.42809571500
34.41286136840	118.43482410000
34.41286366440	118.44092578000

A map showing the Project location is found in Attachment B of this Order.

VI. Project Impact and Receiving Waters Information

The Project is located within the jurisdiction of Los Angeles Regional Water Quality Control Board. Receiving waters and groundwater potentially impacted by this Project are protected in accordance with the applicable water quality control plan (Basin Plan) for the region and other plans and policies which may be accessed online at:

http://www.waterboards.ca.gov/plans policies/. The Basin Plan includes water quality standards, which consist of existing and potential beneficial uses of waters of the state, water quality objectives to protect those uses, and the state and federal antidegradation policies.

It is the policy of the State of California that every human being has the right to safe, clean, affordable, and accessible water adequate for human consumption, cooking, and sanitary purposes. This Order promotes that policy by requiring discharges to meet contaminant levels designed to protect human health and ensure that water is safe for domestic use.

Receiving Water:

Uses:

Santa Clara River

(Hydrologic Unit Code: 180701040351)

Designated Beneficial

al

MUN*, IND, PROC, AGR, GWR, FRSH, REC-1, REC-2, WARM,

WILD, RARE, MIGR, SPWN, SHELL, WET

*Conditional beneficial use

VII. Description of Direct Impacts to Waters of the State

Project fill/excavation quantities for the remaining Vista Canyon Bridge impacts are summarized in Table 1. Permanent impacts are categorized as those resulting in a physical loss in area.

File No: 17-085

				Permanent Impact					
Aquatic Resource Type	Temp	orary Im	pact ¹	Physical Loss of Area			Degradation of Ecological Condition Only		
	Acres	CY ²	LF	Acres	CY	LF	Acres	CY	LF
Stream Channel	1.11			0.14					

VIII. Description of Indirect Impacts to Waters of the State

The Los Angeles Water Board does not expect significant indirect impacts associated with the proposed project. If any geomorphological impacts and/or changes are identified either up- or downstream along the Santa Clara River or its floodplain in the vicinity of the project, the Los Angeles Water Board may require the Permittee to perform additional monitoring.

IX. Avoidance and Minimization

Over time, this project had been modified by the Planning Commission and City Council. The overall effect of these modifications was to reduce the total developed area and the amount of permissible development.

On December 21, 2010, the Planning Commission directed that the following modifications be made:

- Elimination of 26 single-family lots adjacent to the existing La Veda neighborhood. This
 decrease in area would allow for the increase in acreage of the proposed Oak Park to over
 10 acres.
- Retention of a qualified biologist to prepare an animal movement corridor plan.
- Increase in the length of the Vista Canyon Road Bridge from 650 feet to 750 feet, to further span the Santa Clara River.
- Increase the Santa Clara River corridor width by an average of 100 feet. With this
 modification, the average width of the corridor on-site would be approximately 800 feet. The
 original project design called for a corridor with an approximate width of 725 feet.
- Decrease in residential units from 1,350 to 1,100.
- Decrease total project size. Within the 185-acre project site, the original plan was to develop approximately 100 acres. The current development area will be 89 acres, for a net reduction of 11%.
- Decrease filled floodplain. The original project design would have reduced the 100-year floodplain through this segment of the Santa Clara River by 20.4 acres. The modified design will impact 18.3 acres of 100-year floodplain.

The final bridge design incorporates several avoidance elements. The most significant is that the final length or span of the Vista Canyon Road Bridge over the Santa Clara River was increased 15% (100 feet), from 650 to 750 feet, to avoid impacts to the floodplain. Only three of the bridge piers are located within waters of the US. The width of the bridge was minimized to a limited secondary highway, 64 feet, with just one lane of travel in each direction and an emergency center lane. A bike path was included in the bridge design to facilitate non-vehicular

¹ Includes only temporary direct impacts to waters of the state and does not include upland areas of temporary disturbance which could result in a discharge to waters of the state.

² Cubic Yards (CY); Linear Feet (LF)

File No: 17-085

access to the new Metrolink station being constructed as part of the overall project. Lastly, the design of the bridge will incorporate bat roosts at the request of CDFW.

X. Compensatory Mitigation

The applicant proposes to provide compensatory mitigation for this project as a part of the comprehensive mitigation plan "Updated Wetland Mitigation and Monitoring Plan, Vista Canyon Project" prepared by Dudek as described in Water Quality Certification 12-034 issued on April 24, 2013.

In summary, the Permittee has agreed to provide compensatory mitigation for temporary impacts at a ratio of 2:1, in addition to the restoration of the temporarily impacted areas, and for permanent impacts at a 3:1 ratio, as described in Water Quality Certification 12-034 issued on April 24, 2013.

XI. California Environmental Quality Act (CEQA)

On May 10, 2011, the City of Santa Clarita, as lead agency, certified an environmenal impact report (EIR) (State Clearinghouse (SCH) No. 2007071039) for the Project. The Los Angeles Water Board is a responsible agency under CEQA (Pub. Resources Code, § 21069) and in making its determinations and findings, must presume that the City of Santa Clarita's certified environmental document comports with the requirements of CEQA and is valid. (Pub. Resources Code, § 21167.3.) The Los Angeles Water Board has reviewed and considered the environmental document and finds that the environmental document prepared by the City of Santa Clarita addresses the Project's water resource impacts. (Cal. Code Regs., tit. 14, § 15096, subd. (f).)

XII. Petitions for Reconsideration

Any person aggrieved by this action may petition the State Water Board to reconsider this Order in accordance with California Code of Regulations, title 23, section 3867. A petition for reconsideration must be submitted in writing and received within 30 calendar days of the issuance of this Order.

XIII. Fees Received

An application fee of \$720 was received on July 10, 2017. The certification is conditioned upon a total payment of \$16,585. The fee amount was determined as required by California Code of Regulations, title 23, sections 3833(b)(3) and 2200(a)(3), and was calculated as category A - Fill & Excavation Discharges (fee code 84) with the dredge and fill fee calculator.

XIV. Conditions

The Los Angeles Water Board has independently reviewed the record of the Project to analyze impacts to water quality and designated beneficial uses within the watershed of the Project. In accordance with this Order, the Permittee may proceed with the Project under the following terms and conditions:

A. Authorization

Impacts to waters of the state shall not exceed quantities shown in Table 1.

B. Reporting and Notification Requirements

File No: 17-085

The following section details the reporting and notification types and timing of submittals. Requirements for the content of these reporting and notification types are detailed in Attachment C, including specifications for photo and map documentation during the Project. Written reports and notifications must be submitted using the Reporting and Notification Cover Sheet located in Attachment C, which must be signed by the Permittee or an authorized representative.

1. Project Reporting

- a. Annual Reporting: The Permittee shall submit an Annual Report each year on the anniversary of Project effective date. Annual reporting shall continue until a Notice of Project Complete Letter is issued to the Permittee.
- (a) The Annual Reports shall describe in detail all of the project/construction activities performed during the previous year and all restoration and mitigation efforts.
- (b) Mitigation Monitoring Reports shall be included until mitigation success has been achieved and documented.
- (c) The Annual Reports shall describe the status of other agreements (e.g., mitigation banking) or any delays in the mitigation process.
- (d) At a minimum the Annual Reports shall include the following documentation:
 - Color photo documentation of the pre- and post-project and mitigation site conditions;
 - ii. Geographical Positioning System (GPS) coordinates in decimal-degrees format outlining the boundary of the project and mitigation areas;
 - iii. The overall status of project including a detailed schedule of whether or not work has begun on the Project;
 - iv. Copies of all permits revised;
 - v. Water quality monitoring results for each reach (as required) compiled in a spreadsheet format;
 - vi. A Statement of "no net loss" of wetlands associated with this project;
 - vii. Discussion of any monitoring activities and exotic plant control efforts; and
 - viii. A Statement from the permittee or his/her representative that all conditions of this Certification have been met.

2. Project Status Notifications

a. Request for Notice of Completion of Discharges Letter: The Permittee shall submit a Request for Notice of Completion of Discharges Letter following completion of active Project construction activities, including any required restoration and

permittee-responsible mitigation. This request shall be submitted to the Los Angeles Water Board staff within thirty (30) days following completion of all Project construction activities. Upon acceptance of the request, Los Angeles Water Board staff shall issue a Notice of Completion of Discharges Letter to the Permittee which will end the active discharge period and associated annual fees.

- b. Request for Notice of Project Complete Letter: The Permittee shall submit a Request for Notice of Project Complete Letter when construction and/or any postconstruction monitoring is complete,³ and no further Project activities will occur. This request shall be submitted to Los Angeles Water Board staff within thirty (30) days following completion of all Project activities. Upon approval of the request, the Los Angeles Water Board staff shall issue a Notice of Project Complete Letter to the Permittee which will end the post discharge monitoring period and associated annual fees.
- Conditional Notifications and Reports: The following notifications and reports are required as appropriate.
 - a. Accidental Discharges of Hazardous Materials⁴

Following an accidental discharge of a reportable quantity of a hazardous material, sewage, or an unknown material, the following applies (Wat. Code, § 13271):

- As soon as (A) Permittee has knowledge of the discharge or noncompliance,
 (B) notification is possible, and (C) notification can be provided without substantially impeding cleanup or other emergency measures then:
 - first call 911 (to notify local response agency)
 - then call Office of Emergency Services (OES) State Warning Center at: (800) 852-7550 or (916) 845-8911
 - Lastly follow the required OES procedures as set forth in: http://www.caloes.ca.gov/FireRescueSite/Documents/CalOES-Spill Booklet Feb2014 FINAL BW Acc.pdf
- **ii.** Following notification to OES, the Permittee shall notify Los Angeles Water Board, as soon as practicable (ideally within 24 hours). Notification may be via telephone, e-mail, delivered written notice, or other verifiable means.
- iii. Within five (5) working days of notification to the Los Angeles Water Board, the Permittee must submit an Accidental Discharge of Hazardous Material Report.

³ Completion of post-construction monitoring shall be determined by Los Angeles Water Board staff and shall be contingent on successful attainment of restoration and mitigation performance criteria.

⁴ "Hazardous material" means any material that, because of its quantity, concentration, or physical or chemical characteristics, poses a significant present or potential hazard to human health and safety or to the environment if released into the workplace or the environment. "Hazardous materials" include, but are not limited to, hazardous substances, hazardous waste, and any material that a handler or the administering agency has a reasonable basis for believing that it would be injurious to the health and safety of persons or harmful to the environment if released into the workplace or the environment. (Health & Saf. Code, § 25501.)

File No: 17-085

b. Violation of Compliance with Water Quality Standards: The Permittee shall notify the Los Angeles Water Board of any event causing a violation of compliance with water quality standards. Notification may be via telephone, e-mail, or delivered written notice.

- i. Examples of noncompliance events include: lack of storm water treatment following a rain event, discharges causing a visible plume in a water of the state, and water contact with uncured concrete.
- **ii.** This notification must be followed within three (3) working days by submission of a Violation of Compliance with Water Quality Standards Report.

c. In-Water Work

- i. The Permittee shall notify the Los Angeles Water Board at least forty-eight (48) hours prior to initiating work in water or stream diversions. Notification may be via telephone, e-mail, or delivered written notice.
- ii. Within three (3) working days following completion of work in water or stream diversions, an In-Water Work/Diversions Water Quality Monitoring Report must be submitted to Los Angeles Water Board staff.

d. Modifications to Project

Project modifications may require an amendment of this Order. The Permittee shall give advance notice to Los Angeles Water Board staff if Project implementation as described in the application materials is altered in any way or by the imposition of subsequent permit conditions by any local, state or federal regulatory authority by submitting a Modifications to Project Report. The Permittee shall inform Los Angeles Water Board staff of any Project modifications that will interfere with the Permittee's compliance with this Order.

- e. Transfer of Property Ownership: This Order is not transferable in its entirety or in part to any person or organization except after notice to the Los Angeles Water Board in accordance with the following terms:
 - i. The Permittee must notify the Los Angeles Water Board of any change in ownership or interest in ownership of the Project area by submitting a Transfer of Property Ownership Report. The Permittee and purchaser must sign and date the notification and provide such notification to the Los Angeles Water Board at least 10 days prior to the transfer of ownership. The purchaser must also submit a written request to the Los Angeles Water Board to be named as the permittee in a revised order.
 - **ii.** Until such time as this Order has been modified to name the purchaser as the permittee, the Permittee shall continue to be responsible for all requirements set forth in this Order.
- f. Transfer of Long-Term BMP Maintenance: If maintenance responsibility for post-construction BMPs is legally transferred, the Permittee must submit to the Los Angeles Water Board a copy of such documentation and must provide the transferee

with a copy of a long-term BMP maintenance plan that complies with manufacturer or designer specifications. The Permittee must provide such notification to the Los Angeles Water Board with a Transfer of Long-Term BMP Maintenance Report at least 10 days prior to the transfer of BMP maintenance responsibility.

C. Water Quality Monitoring

- 1. General: If surface water is present, continuous visual surface water monitoring shall be conducted to detect accidental discharge of construction related pollutants (e.g. oil and grease, turbidity plume, or uncured concrete).
- 2. Accidental Discharges/Noncompliance: Upon occurrence of an accidental discharge of hazardous materials or a violation of compliance with a water quality standard, Los Angeles Water Board staff may require water quality monitoring based on the discharge constituents and/or related water quality objectives and beneficial uses.

3. In-Water Work or Diversions:

During planned stream diversions any discharge(s) to waters of the state shall conform to the following water quality standards:

- a. Oil and Grease. Waters shall not contain oils, greases, waxes or other materials in concentrations that result in a visible film or coating on the surface of the water or on objects in the water, that cause nuisance, or that otherwise adversely affect beneficial uses.
- **b.** Dissolved Oxygen. No single determination shall be less than 5.0 mg/L, except when natural conditions cause lesser concentrations.
 - The dissolved oxygen content of all surface waters designated as WARM shall not be depressed below 5 mg/L as a result of waste discharges.
- c. pH. The pH of inland surface waters shall not be depressed below 6.5 or raised above 8.5 as a result of waste discharges. Ambient pH levels shall not be changed more than 0.5 units from natural conditions as a result of waste discharge.
- d. Turbidity. Downstream TSS shall be maintained at ambient levels. Where natural turbidity is between 0 and 50 Nephelometric Turbidity Units (NTU), increases shall not exceed 20%. Where natural turbidity is greater than 50 NTU, increases shall not exceed 10%

Sampling shall be conducted in accordance with Table 2 sampling parameters.⁵

⁵ Pollutants shall be analyzed using the analytical methods described in 40 Code of Federal Regulations Part 136; where no methods are specified for a given pollutant, the method shall be approved by Los Angeles Water Board staff. Grab samples shall be taken between the surface and mid-depth and not be collected at the same time each day to get a complete representation of variations in the receiving water. A hand-held field meter may be used, provided the meter utilizes a U.S. EPA-approved algorithm/method and is calibrated and maintained in accordance with the manufacturer's instructions. A calibration and maintenance log for each meter used for monitoring shall be maintained onsite.

File No: 17-085

Table 2: Sample Type and Frequency Requirements						
Parameter	Unit of Measurement	Type of Sample	Minimum Frequency			
Oil and Grease	N/A	Visual	Continuous			
Dissolved Oxygen	mg/L & % saturation	Grab	Daily for the first week, weekly, thereafter			
рН	Standard Units	Grab	Daily for the first week, weekly, thereafter			
Turbidity	NTU	Grab	Daily for the first week, weekly, thereafter			
Temperature	°F (or as °C)	Grab	Daily for the first week, weekly, thereafter			

4. Post-Construction: Visually inspect the Project site during the rainy season for 5 years to ensure excessive erosion, stream instability, or other water quality pollution is not occurring in or downstream of the Project site. If water quality pollution is occurring, contact the Los Angeles Water Board staff member overseeing the Project within three (3) working days. The Los Angeles Water Board may require the submission of a Violation of Compliance with Water Quality Standards Report. Additional permits may be required to carry out any necessary site remediation.

D. Standard

- 1. This Order is subject to modification or revocation upon administrative or judicial review, including review and amendment pursuant to Water Code section 13330, and California Code of Regulations, title 23, chapter 28, Article 6 commencing with sections 3867-3869, inclusive. Additionally, the Los Angeles Water Board reserves the right to suspend, cancel, or modify and reissue this Order, after providing notice to the Permittee, if the Los Angeles Water Board determines that: the Project fails to comply with any of the conditions of this Order; or, when necessary to implement any new or revised water quality standards and implementation plans adopted or approved pursuant to the Porter-Cologne Water Quality Control Act (Wat. Code, § 13000 et seq.) or federal Clean Water Act section 303 (33 U.S.C. § 1313). For purposes of Clean Water Act section 401(d), the condition constitutes a limitation necessary to assure compliance with water quality standards and appropriate requirements of state law.
- 2. This Order is not intended and shall not be construed to apply to any activity involving a hydroelectric facility requiring a Federal Energy Regulatory Commission (FERC) license or an amendment to a FERC license, unless the pertinent certification application was filed pursuant to subsection 3855(b) of chapter 28, title 23 of the California Code of Regulations, and that application specifically identified that a FERC license or amendment to a FERC license for a hydroelectric facility was being sought.
- 3. This Order is conditioned upon total payment of any fee required under title 23 of the California Code of Regulations and owed by the Permittee.
- 4. In the event of any violation or threatened violation of the conditions of this Order, the violation or threatened violation shall be subject to any remedies, penalties, process, or sanctions as provided for under state and federal law. For purposes of Clean Water Act, section 401(d), the applicability of any state law authorizing remedies, penalties, processes, or sanctions for the violation or threatened violation constitutes a limitation

File No: 17-085

necessary to assure compliance with the water quality standards and other pertinent requirements incorporated into this Order.

E. General Compliance

1. Failure to comply with any condition of this Order shall constitute a violation of the Porter-Cologne Water Quality Control Act and the Clean Water Act. The Permittee and/or discharger may then be subject to administrative and/or civil liability pursuant to Water Code section 13385.

- 2. Permitted actions must not cause a violation of any applicable water quality standards, including impairment of designated beneficial uses for receiving waters as adopted in the Basin Plans by any applicable Los Angeles Water Board or any applicable State Water Board (collectively Water Boards) water quality control plan or policy. The source of any such discharge must be eliminated as soon as practicable.
- 3. In response to a suspected violation of any condition of this Order, the Los Angeles Water Board may require the holder of this Order to furnish, under penalty of perjury, any technical or monitoring reports the Water Boards deem appropriate, provide that the burden, including costs, of the reports shall bear a reasonable relationship to the need for the reports and the benefits to be obtained from the reports. The additional monitoring requirements ensure that permitted discharges and activities comport with any applicable effluent limitations, water quality standards, and/or other appropriate requirement of state law.
- **4.** The Permittee must, at all times, fully comply with engineering plans, specifications, and technical reports submitted to support this Order; and all subsequent submittals required as part of this Order. The conditions within this Order and Attachments supersede conflicting provisions within Permittee submittals.
- 5. This Order and all of its conditions contained herein continue to have full force and effect regardless of the expiration or revocation of any federal license or permit issued for the Project. For purposes of Clean Water Act, section 401(d), this condition constitutes a limitation necessary to assure compliance with the water quality standards and other pertinent requirements of state law.
- 6. Construction General Permit Requirement: The Permittee shall maintain compliance with conditions described in, and required by, NPDES General Permit for Storm Water Discharges Associated with Construction and Land Disturbance Activities (Order No. 2009-0009-DWQ; NPDES No. CAS000002).

F. Administrative

- 1. Signatory requirements for all document submittals required by this Order are presented in Attachment A of this Order.
- 2. This Order does not authorize any act which results in the taking of a threatened, endangered or candidate species or any act, which is now prohibited, or becomes prohibited in the future, under either the California Endangered Species Act (Fish & G. Code, §§ 2050-2097) or the federal Endangered Species Act (16 U.S.C. §§ 1531-1544). If a "take" will result from any act authorized under this Order held by the Permittee, the

Permittee must obtain authorization for the take prior to any construction or operation of the portion of the Project that may result in a take. The Permittee is responsible for meeting all requirements of the applicable endangered species act for the Project authorized under this Order.

- 3. The Permittee shall grant Los Angeles Water Board staff, or an authorized representative (including an authorized contractor acting as a Water Board representative), upon presentation of credentials and other documents as may be required by law, permission to:
 - **a.** Enter upon the Project or compensatory mitigation site(s) premises where a regulated facility or activity is located or conducted, or where records are kept.
 - **b.** Have access to and copy any records that are kept and are relevant to the Project or the requirements of this Order.
 - **c.** Inspect any facilities, equipment (including monitoring and control equipment), practices, or operations regulated or required under this Order.
 - d. Sample or monitor for the purposes of assuring Order compliance.
- 4. A copy of this Order shall be provided to any consultants, contractors, and subcontractors working on the Project. Copies of this Order shall remain at the Project site for the duration of this Order. The Permittee shall be responsible for work conducted by its consultants, contractors, and any subcontractors.
- 5. A copy of this Order must be available at the Project site(s) during construction for review by site personnel and agencies. All personnel performing work on the Project shall be familiar with the content of this Order and its posted location at the Project site.
- 6. Lake and Streambed Alteration Agreement The Permittee shall submit a signed copy of the Department of Fish and Wildlife's lake and streambed alteration agreement (SAA), or any amendment to the SAA to the Los Angeles Water Board immediately upon execution.
- 7. This Certification shall expire **five (5) years** from date of this Certification. The Applicant shall submit a complete application at least 90 days prior to termination of this Certification if renewal is requested.

G. Best Management Practices

- 1. Good Site Management "Housekeeping"
- Impacted areas will be restored and re-vegetated as quickly as possible.
- The amount of disturbed areas will be minimized.
- Runoff from upstream drainages will be diverted by using earth dikes, temporary drains, and slope drains.
- Velocity will be reduced through outlet protection, check dams, and slope roughening/terracing.
- Dust control measures, such as sand fences and watering, will be implemented.

• All disturbed areas will be stabilized with blankets, reinforced channel liners, soil cement, fiber matrices, geotextiles, and/or other erosion resistant soil coverings or treatments.

- Construction entrances and exits will be stabilized with aggregate underdrain using filter cloth or another comparable method.
- Sediment control Best Management Practices will be placed at appropriate locations along
 the site perimeter and at all operational internal inlets to the storm drain system at all times
 during the rainy season. Sediment control Best Management Practices may include filtration
 devices and barriers, such as fiber rolls, silt fence, straw bale barriers, and gravel inlet filters,
 and/or with settling devices, such as sediment traps or basins.
- By October 1st of each year, a separate erosion control plan for construction activities shall be submitted to the local municipality describing the erosion control measures that will be implemented during the rainy season (October 1 through April 15).
- A final developed condition hydrology analysis (LACDPW Drainage Concept Report and Final Design Report) shall be prepared in conjunction with final project design when precise engineering occurs. This final analysis will be completed to confirm that the final project design is consistent with the approved drainage concept and this analysis. Those final calculations shall establish design features for the project that satisfy the criterion that postdevelopment peak stormwater runoff discharge rates, velocities, and duration in natural drainage systems mimic pre-development conditions. All elements of the storm drain system shall conform to the policies and standards of the LACDPW, Flood Control Division, as applicable.
- Temporary sediment retention ponds shall be constructed downstream of construction sites that are located in River Corridor when:
 - > The construction site contains flowing or ponded water that drains off site and into the undisturbed streamflow or ponds, or
 - ➤ Streamflow is diverted around the construction site, but the work is occurring in the period November 1st through April 15th when storm flows could inundate the construction site. The sediment ponds shall be constructed of riverbed material and shall prevent sediment-laden water from reaching undisturbed ponds or streamflows. To the extent possible, ponds shall be located in barren or sandy river bottom areas devoid of existing riparian scrub, riparian woodland, or aquatic habitat. The ponds shall be maintained and repaired after flooding events, and shall be restored to pre-construction grades and substrate conditions within 30 days after construction has ended at that particular site. The location and design of sediment retention ponds shall be included in the Storm Water Pollution Prevention Plan prepared by the applicant for all construction activities that require a NPDES General Construction Activity Storm Water Permit.
- Water containing mud, silt, or other pollutants from construction activities shall not be allowed to enter a flowing stream or be placed in locations that may be subject to normal storm flows during periods when storm flows can reasonably be expected to occur.

 Silt settling basins, installed during the construction process, shall be located away from areas of ponded or flowing water to prevent discolored, silt-bearing water from reaching areas of ponded or flowing water during normal flow regimes.

 The applicant shall use best efforts to ensure that no debris, bark, slash sawdust, rubbish, cement or concrete or washing thereof, oil, petroleum products, or other organic material from any construction, or associate activity of whatever nature, shall be allowed to enter into, or be placed where it may be washed by rainfall or runoff into, watercourses included in the permit, When construction operations are completed, any excess materials or debris shall be removed from the work area

2. Storm Water

The project shall comply with the local regulations associated with the Regional Board's Municipal Stormwater Permit issued to Los Angeles County and co-permittees under NPDES No. CAS004001 and Waste Discharge Requirements Order No. R4-2012-0175.

H. Mitigation for Temporary Impacts

1. The Permittee shall restore all areas of temporary impacts to waters of the state and all Project site upland areas of temporary disturbance which could result in a discharge of waters of the statein accordance with the Updated Wetland Mitigation and Monitoring Plan, Vista Canyon Project and incorporated herein by reference. Mitigation shall be provided to offset the proposed temporary loss of 1.11 acres by creating or restoring riparian habitat at a minimum 2:1 area replacement ratio (2.22 acres). Restoration shall include grading of disturbed areas to pre-project contours and revegetation with native species. Restored areas shall be monitored and maintained with native species as necessary for five years. The Permittee shall abide by the following mitigation monitoring requirements:

Table 3: Re	quired P	roject Mi	tigation	Quantity for	Tempora	ry Impacts	36	全工持续信息
Aquatic	Mit.				Ме	thod ⁸	-9,	
Resource Type	Type ⁷	Units	Est.	Re-est.	Reh.	Enh.	Pres.	Unknown
Stream Channel	PR	Acres			2.22			

I. Compensatory Mitigation for Permanent Impacts⁹ Final Compensatory Mitigation Plan The Permittee shall provide compensatory mitigation for impacts to waters of the state in accordance with the Updated Wetland Mitigation and Monitoring Plan,

⁶ For Staff use only: Record quantities in CIWQS table side B for mitigation for temporary impacts and for permanent degradation of ecological condition; ecological restoration/enhancement projects.

⁷ Mitigation type for onsite restoration of temporary impacts is Permittee Responsible (PR).

⁸ Methods: establishment (Est.), reestablishment (Re-est.), rehabilitation (Reh.), enhancement (Enh.), preservation (Pres.). Unknown applies to advance credits with an unknown method and or location.

⁹ Compensatory Mitigation is for permanent physical loss and permanent ecological degradation of a water of the state

File No: 17-085

Vista Canyon Project. Any deviations from, or revisions to, the Updated Wetland Mitigation and Monitoring Plan, Vista Canyon Project must be pre-approved by Los Angeles Water Board staff. The monitoring period shall continue until the Los Angeles Water Board staff determines that performance standards have been met. This may require the monitoring period to be extended.

2. Permittee-Responsible Compensatory Mitigation Responsibility

- **a.** The Permittee is responsible for the required compensatory mitigation in perpetuity. However, the Permittee may transfer the compensatory mitigation requirements associated with long-term management when the following conditions have been met:
 - i. Performance standards are met.
 - ii. A Transfer Agreement to a third party has been approved by Los Angeles Water Board staff.
 - **iii.** An endowment fund has been provided by the Permittee to a third party for management in perpetuity of the mitigation site.
 - iv. A conservation easement, deed restriction, or other appropriate restrictive covenant for the mitigation site has been recorded and approved by Los Angeles Water Board staff.
- Transfer of Long-Term Permittee-Responsible Compensatory Mitigation and Management Responsibility
 - i. A transfer agreement shall be submitted from an authorized representative of the new party (transferee) for acceptance by Los Angeles Water Board staff. This agreement shall demonstrate acceptance and understanding of the responsibility to comply with and fully satisfy the required compensatory mitigation and long-term management conditions. Failure to comply with the mitigation conditions and associated requirements may subject the transferee to enforcement by the Los Angeles Water Board under Water Code section 13385, subdivision (a).
 - ii. Notification of transfer of responsibilities meeting the above condition must be provided to the Los Angeles Water Board staff. A draft transfer agreement is due to Los Angeles Water Board staff no less than thirty (30) days prior to the transfer of the mitigation responsibility. A final transfer agreement is due to Los Angeles Water Board staff within 30 days of the completion of the transfer.

3. Total Required Compensatory Mitigation

- a. The Permittee is required to provide compensatory mitigation for the authorized permanent impact to streambed at a minimum 3:1 area replacement ratio (0.84 acres). This accounts for the comprehensive impacts from the total project from the previous certification (12-034) and also includes the bridge impacts from this certification.
- **b.** Total required Project compensatory mitigation information for permanent physical loss of area is summarized in Table 4.

Reg. Meas. ID: 416705

Place ID: 840842 File No: 17-085

Table 4: Required Project Compensatory Mitigation Quantity for Permanent Physical Loss of Area								
Aquatic Resource	Comp Mit.	Units	Method ¹¹				1	
Type	Type ¹⁰	TO SEE MEDICAL PROPERTY.	Est.	Re-est.	Reh.	Enh.	Pres.	Unknown
Stream Channel	PR	Acres		0.84				

XV. Water Quality Certification

I hereby issue the Order for the Vista Canyon Project, 4WQC40117085, certifying that as long as all of the conditions listed in this Order are met, any discharge from the referenced Project will comply with the applicable provisions of Clean Water Act sections 301 (Effluent Limitations), 302 (Water Quality Related Effluent Limitations), 303 (Water Quality Standards and Implementation Plans), 306 (National Standards of Performance), and 307 (Toxic and Pretreatment Effluent Standards).

This discharge is also regulated pursuant to State Water Board Water Quality Order No. 2003-0017-DWQ which authorizes this Order to serve as Waste Discharge Requirements pursuant to the Porter-Cologne Water Quality Control Act (Wat. Code, § 13000 et seq.).

Except insofar as may be modified by any preceding conditions, all Order actions are contingent on: (a) the discharge being limited and all proposed mitigation being completed in strict compliance with the conditions of this Order and the attachments to this Order; and, (b) compliance with all applicable requirements of Statewide Water Quality Control Plans and Policies, the Regional Water Boards' Water Quality Control Plans and Policies.

Samuel Unger, PE


Executive Officer

Los Angeles Water Quality Control Board

Tel. 26, 2018

¹⁰ Compensatory mitigation type may be: In-Lieu-Fee (ILF); Mitigation Bank (MB); Permittee-Responsible (PR)

¹¹ Methods: establishment (Est.), reestablishment (Re-est.), rehabilitation (Reh.), enhancement (Enh.), preservation (Pres.). Unknown applies to advance credits with an unknown method and or location.



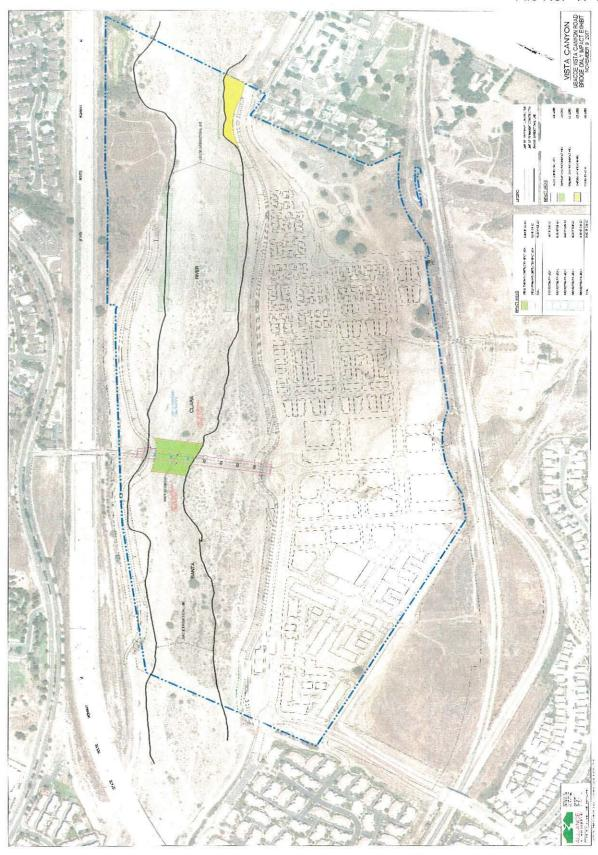
File No: 17-085

SIGNATORY REQUIREMENTS


All Documents Submitted In Compliance With This Order Shall Meet The Following Signatory Requirements:

- 1. All applications, reports, or information submitted to the Los Angeles Water Quality Control Board (Los Angeles Water Board) must be signed and certified as follows:
 - a) For a corporation, by a responsible corporate officer of at least the level of vice-president.
 - b) For a partnership or sole proprietorship, by a general partner or proprietor, respectively.
 - c) For a municipality, or a state, federal, or other public agency, by either a principal executive officer or ranking elected official.
- 2. A duly authorized representative of a person designated in items 1.a through 1.c above may sign documents if:
 - a) The authorization is made in writing by a person described in items 1.a through 1.c above.
 - b) The authorization specifies either an individual or position having responsibility for the overall operation of the regulated activity.
 - c) The written authorization is submitted to the State Water Board Staff Contact prior to submitting any documents listed in item 1 above.
- 3. Any person signing a document under this section shall make the following certification:

"I certify under penalty of law that I have personally examined and am familiar with the information submitted in this document and all attachments and that, based on my inquiry of those individuals immediately responsible for obtaining the information, I believe that the information is true, accurate, and complete. I am aware that there are significant penalties for submitting false information, including the possibility of fine and imprisonment."



Page 1 of 1



Copies of this Form

In order to identify your project, it is necessary to include a copy of the Project specific Cover Sheet below with your report: please retain for your records

Report Submittal Instructions

- Check the box on the Report and Notification Cover Sheet next to the report or notification you are submitting.
 - Part A (Annual Report): This report will be submitted annually from the anniversary of Project effective date until a Notice of Project Complete Letter is issued.
 - Part B (Project Status Notifications): Used to notify the Los Angeles Water Board of the status of the Project schedule that may affect Project billing.
 - Part C (Conditional Notifications and Reports): Required on a case by case basis for accidental
 discharges of hazardous materials, violation of compliance with water quality standards, notification of
 in-water work, or other reports.
- 2. Sign the Report and Notification Cover Sheet and attach all information requested for the Report Type.
- 3. Electronic Report Submittal Instructions:
 - Submit signed Report and Notification Cover Sheet and required information via email to: Valerie.CarrilloZara@waterboards.ca.gov
 - Include in the subject line of the email:
 Subject: ATTN: Valerie CarrilloZara; File No: 17-085, Reg. Measure ID: 416705 Report

Definition of Reporting Terms

- 1. <u>Active Discharge Period</u>: The active discharge period begins with the effective date of this Order and ends on the date that the Permittee receives a Notice of Completion of Discharges Letter or, if no post-construction monitoring is required, a Notice of Project Complete Letter. The Active Discharge Period includes all elements of the Project including site construction and restoration, and any Permittee responsible compensatory mitigation construction.
- 2. Request for Notice of Completion of Discharges Letter: This request by the Permittee to the Los Angeles Water Board staff pertains to projects that have post construction monitoring requirements, e.g. if site restoration was required to be monitored for 5 years following construction. Los Angeles Water Board staff will review the request and send a Completion of Discharges Letter to the Permittee upon approval. This letter will initiate the post-discharge monitoring period and a change in fees from the annual active discharge fee to the annual post-discharge monitoring fee.
- 3. Request for Notice of Project Complete Letter: This request by the Permittee to the Los Angeles Water Board staff pertains to projects that either have completed post-construction monitoring and achieved performance standards or have no post-construction monitoring requirements, and no further Project activities are planned. Los Angeles Water Board staff will review the request and send a Project Complete

File No: 17-085

Letter to the Permittee upon approval. Termination of annual invoicing of fees will correspond with the date of this letter.

4. <u>Post-Discharge Monitoring Period:</u> The post-discharge monitoring period begins on the date of the Notice of Completion of Discharges Letter and ends on the date of the Notice of Project Complete Letter issued by the Los Angeles Water Board staff. The Post-Discharge Monitoring Period includes continued water quality monitoring or compensatory mitigation monitoring.

5. Effective Date: Date of Order issuance.

Map/Photo Documentation Information

When submitting maps or photos, please use the following formats.

1. Map Format Information:

Preferred map formats of at least 1:24000 (1" = 2000') detail (listed in order of preference):

- GIS shapefiles: The shapefiles must depict the boundaries of all project areas and extent of aquatic
 resources impacted. Each shape should be attributed with the extent/type of aquatic resources
 impacted. Features and boundaries should be accurate to within 33 feet (10 meters). Identify
 datum/projection used and if possible, provide map with a North American Datum of 1983 (NAD38) in
 the California Teale Albers projection in feet.
- Google KML files saved from Google Maps: My Maps or Google Earth Pro. Maps must show the
 boundaries of all project areas and extent/type of aquatic resources impacted. Include URL(s) of maps.
 If this format is used include a spreadsheet with the object ID and attributed with the extent/type of
 aquatic resources impacted.
- Other electronic format (CAD or illustration format) that provides a context for location (inclusion of landmarks, known structures, geographic coordinates, or USGS DRG or DOQQ). Maps must show the boundaries of all project areas and extent/type of aquatic resources impacted. If this format is used include a spreadsheet with the object ID and attributed with the extent/type of aquatic resources impacted.
- Aquatic resource maps marked on paper USGS 7.5 minute topographic maps or Digital Orthophoto
 Quarter Quads (DOQQ) printouts. Maps must show the boundaries of all project areas and extent/type
 of aquatic resources impacted. If this format is used include a spreadsheet with the object ID and
 attributed with the extent/type of aquatic resources impacted.
- 2. <u>Photo-Documentation:</u> Include a unique identifier, date stamp, written description of photo details, and latitude/longitude (in decimal degrees) or map indicating location of photo. Successive photos should be taken from the same vantage point to compare pre/post construction conditions.

-	REPORT AN	ID NOTIFICATION COVER SHE	EET		
Project: Vista Canyon Ranch					
Permittee:	Vista Canyon F	Ranch LLC			
Reg. Meas. ID:	416705	Place ID: 840842			
			File No: 17-085		

	Report Type Submitted				
	Part A – Project Reporting				
Report Type	☐ Annual Report				
	Part B - Project Status Notifications				
Report Type	□ Commencement of Construction				
Report Type	☐ Request for Notice of Completion of Discharges Letter				
Report Type	☐ Request for Notice of Project Complete Letter				
	Part C - Conditional Notifications and Reports				
Report Type	☐ Accidental Discharge of Hazardous Material Report				
Report Type	☐ Violation of Compliance with Water Quality Standards Report				
Report Type	☐ In-Water Work/Diversions Water Quality Monitoring Report				
Report Type	☐ Modifications to Project Report				
Report Type	☐ Transfer of Property Ownership Report				
Report Type	☐ Transfer of Long-Term BMP Maintenance Report				

Vista Canyon Ranch Attachment C Reg. Meas. ID: 416705 Place ID: 840842 File No: 17-085

in this document and all attachments and that, based responsible for obtaining the information, I believe that	examined and am familiar with the information submitted on my inquiry of those individuals immediately at the information is true, accurate, and complete. I am ng false information, including the possibility of fine and
Print Name ¹	Affiliation and Job Title
Signature	Date
8	
	to act in my behalf as my representative in the quest, supplemental information in support of this
Permittee's Signature	Date
*This Report and Notification Cover Sheet mus representative and included with all written su	t be signed by the Permittee or a duly authorized bmittals.

Part A – Project Reporting

Report Type	Annual Report					
Report Purpose	Notify the Los Angeles Water Board staff of Project status during both the active discharge and post-discharge monitoring periods.					
When to Submit	Annual reports shall be submitted each year on the anniversary of the Project effective date. Annual reports shall continue until a Notice of Project Complete Letter is issued to the Permittee.					
Report Contents	The contents of the annual report shall include the topics indicated below for each project period. Report contents are outlined in Annual Report Topics below.					
	During the Active Discharge Period					
	Topic 1: Construction Summary					
	Topic 2: Mitigation for Temporary Impacts Status					
	Topic 3: Compensatory Mitigation for Permanent Impacts Status					
	During the Post-Discharge Monitoring Period					
	Topic 2: Mitigation for Temporary Impacts Status					
	Topic 3: Compensatory Mitigation for Permanent Impacts Status					
	Annual Report Topics (1-3)					
Annual Report Topic 1	Construction Summary					
When to Submit	With the annual report during the Active Discharge Period.					
Report Contents	 Project progress and schedule including initial ground disturbance, site clearing and grubbing, road construction, site construction, and the implementation status of construction storm water best management practices (BMPs). If construction has not started, provide estimated start date and reasons for delay. Map showing general Project progress. If applicable: Summary of Conditional Notification and Report Types 6 and 7 (Part C below). 					
	 b. Summary of Certification Deviations. See Certification Deviation Attachment for further information. 					
Annual Report Topic 2	Mitigation for Temporary Impacts Status					
When to Submit	With the annual report during both the Active Discharge Period and Post-Discharge Monitoring Period.					

1. Planned date of initiation and map showing locations of mitigation for **Report Contents** temporary impacts to waters of the state and all upland areas of temporary disturbance which could result in a discharge to waters of the state. 2. If mitigation for temporary impacts has already commenced, provide a map and information concerning attainment of performance standards contained in the restoration plan. **Annual Report Topic 3 Compensatory Mitigation for Permanent Impacts Status** When to Submit With the annual report during both the Active Discharge Period and Post-Discharge Monitoring Period. **Report Contents** *If not applicable report N/A. Part A. Permittee Responsible 1. Planned date of initiation of compensatory mitigation site installation. 2. If installation is in progress, a map of what has been completed to date. 3. If the compensatory mitigation site has been installed, provide a final map and information concerning attainment of performance standards contained in the compensatory mitigation plan. Part B. Mitigation Bank or In-Lieu Fee 1. Status or proof of purchase of credit types and quantities. 2. Include the name of bank/ILF Program and contact information.

3. If ILF, location of project and type if known.

Part B – Project Status Notifications

Report Type	Commencement of Construction
Report Purpose	Notify Los Angeles Water Board staff prior to the start of construction.
When to Submit	Must be received at least seven (7) days prior to start of initial ground disturbance activities.
Report Contents	 Date of commencement of construction. Anticipated date when discharges to waters of the state will occur. Project schedule milestones including a schedule for onsite compensatory mitigation, if applicable.

Report Type	Request for Notice of Completion of Discharges Letter					
Report Purpose	Notify Los Angeles Water Board staff that post-construction monitoring is required and that active Project construction, including any mitigation and permittee responsible compensatory mitigation, is complete.					
When to Submit	Must be received by Los Angeles Water Board staff within thirty (30) days following completion of all Project construction activities.					
Report Contents	 Status of storm water Notice of Termination(s), if applicable. Status of post-construction storm water BMP installation. Pre- and post-photo documentation of all Project activity sites where the discharge of dredge and/or fill/excavation was authorized. Summary of Certification Deviation discharge quantities compared to initial authorized impacts to waters of the state, if applicable. An updated monitoring schedule for mitigation for temporary impacts to waters of the state and permittee responsible compensatory mitigation during the post-discharge monitoring period, if applicable. 					

Report Type	Request for Notice of Project Complete Letter	
Report Purpose	Notify Los Angeles Water Board staff that construction and/or any post- construction monitoring is complete, or is not required, and no further Project activity is planned.	
When to Submit	Must be received by Los Angeles Water Board staff within thirty (30) days following completion of all Project activities.	
Report Contents	 Part A: Mitigation for Temporary Impacts 1. A report establishing that the performance standards outlined in the restoration plan have been met for Project site upland areas of temporary disturbance which could result in a discharge to waters of the state. 	
	2. A report establishing that the performance standards outlined in the restoration plan have been met for restored areas of temporary impacts to waters of the state. Pre- and post-photo documentation of all restoration sites.	

File No: 17-085

Part B: Permittee Responsible Compensatory Mitigation

- **3.** A report establishing that the performance standards outlined in the compensatory mitigation plan have been met.
- **4.** Status on the implementation of the long-term maintenance and management plan and funding of endowment.
- **5.** Pre- and post-photo documentation of all compensatory mitigation sites.
- 6. Final maps of all compensatory mitigation areas (including buffers).

Part C: Post-Construction Storm Water BMPs

- 7. Date of storm water Notice of Termination(s), if applicable.
- 8. Report status and functionality of all post-construction BMPs.

Part C – Conditional Notifications and Reports

Report Type	Accidental Discharge of Hazardous Material Report	
Report Purpose	Notifies Los Angeles Water Board staff that an accidental discharge of hazardous material has occurred.	
When to Submit	Within five (5) working days following the date of an accidental discharge. Continue reporting as required by Los Angeles Water Board staff.	
Report Contents	 The report shall include the OES Incident/Assessment Form, a full description and map of the accidental discharge incident (i.e. location, time and date, source, discharge constituent and quantity, aerial extent, and photo documentation). If applicable, the OES Written Follow-Up Report may be substituted. If applicable, any required sampling data, a full description of the sampling methods including frequency/dates and times of sampling, equipment, locations of sampling sites. Locations and construction specifications of any barriers, including silt curtains or diverting structures, and any associated trenching or anchoring. 	

Report Type	Violation of Compliance with Water Quality Standards Report	
Report Purpose	Notifies Los Angeles Water Board staff that a violation of compliance with water quality standards has occurred.	
When to Submit	The Permittee shall report any event that causes a violation of water quality standards within three (3) working days of the noncompliance event notification to Los Angeles Water Board staff.	
Report Contents	The report shall include: the cause; the location shown on a map; and the period of the noncompliance including exact dates and times. If the noncompliance has not been corrected, include: the anticipated time it is expected to continue; the steps taken or planned to reduce, eliminate, and prevent reoccurrence of the noncompliance; and any monitoring results if required by Los Angeles Water Board staff.	

Report Type	In-Water Work and Diversions Water Quality Monitoring Report	
Report Purpose	Notifies Los Angeles Water Board staff of the completion of in-water work.	
When to Submit	Within three (3) working days following the completion of in-water work. Continue reporting in accordance with the approved water quality monitoring plan.	
Report Contents	eport Contents As required by the approved water quality monitoring plan.	

VERNING TO A SECTION OF THE SECTION		
Report Type	Modifications to Project Report	
	하다 중요하게 마스타지(100mm) 등 공원하다. [18 7번째 다음에 Lab (10 mm) 보이고 10 mm) 다음이 다른 10 mm, 10 mm, 10 mm, 10 mm, 10 mm, 10 mm	

Report Purpose	Notifies Los Angeles Water Board staff if the Project, as described in the application materials, is altered in any way or by the imposition of subsequent permit conditions by any local, state or federal regulatory authority.
When to Submit	If Project implementation as described in the application materials is altered in any way or by the imposition of subsequent permit conditions by any local, state or federal regulatory authority.
Report Contents	A description and location of any alterations to Project implementation. Identification of any Project modifications that will interfere with the Permittee's compliance with the Order.

Report Type	Transfer of Property Ownership Report Notifies Los Angeles Water Board staff of change in ownership of the Project of Permittee-responsible mitigation area.	
Report Purpose		
When to Submit	At least 10 working days prior to the transfer of ownership.	
Report Contents	Market Market Control of the Control	

Report Type	Transfer of Long-Term BMP Maintenance Report	
Report Purpose	Notifies Los Angeles Water Board staff of transfer of long-term BMP maintenance responsibility.	
When to Submit	At least 10 working days prior to the transfer of BMP maintenance responsibility.	
Report Contents	A copy of the legal document transferring maintenance responsibility of post- construction BMPs.	

 $^{^{2}}$ Best Management Practices (BMPs) is a term used to describe a type of water pollution or environmental control.