



Los Angeles Regional Water Quality Control Board

June 17, 2019

Daniel Bernstein Andora Properties I, LLC 9748 Topanga Canyon Chatsworth, CA 91311

VIA CERTIFIED MAIL RETURN RECEIPT REQUESTED No. 7008 1140 0002 8672 0543

Dear Mr. Bernstein:

RE: CLEAN WATER ACT SECTION 401 WATER QUALITY CERTIFICATION AND ORDER FOR THE ANDORA SUBDIVISION PROJECT (4WQC40118096)

Enclosed please find a Clean Water Act Section 401 Water Quality Certification and Order, authorized by Los Angeles Regional Water Quality Control Board Executive Officer, Renee Purdy. This Order is issued to Daniel Bernstein and Andora Properties I, LLC for the Andora Subdivision Project. Attachments A through C of the Enclosure are also part of the Order.

This Order is issued in response to an application submitted by the Andora Properties I, LLC for proposed Project discharges to waters of the state, to ensure that the water quality standards for all waters of the state impacted by the Project are met. You may proceed with your Project according to the terms and conditions of the enclosed Order.

If you require further assistance, please contact Valerie Carrillo Zara by phone at (213) 576-6759 or by email at <u>Valerie.CarrilloZara@waterboards.ca.gov.</u>

You may also contact LB Nye, Senior Environmental Scientist, by phone at (213) 576-6785 or by email at LB.Nye@waterboards.ca.gov.

Sincerely,

Jenny Newman Regional Programs Section Chief Los Angeles Water Quality Control Board

Enclosures (1): Order for Andora Subdivision Project, File No. 18-096

IRMA MUÑOZ, CHAIR | RENEE PURDY, EXECUTIVE OFFICER

320 West 4th St., Suite 200, Los Angeles, CA 90013 | www.waterboards.ca.gov/losangeles

cc: [Via email only] (w/ enclosure):

Michael Cady Rincon Consultants

Elizabeth Payne CWA Section 401 WQC Program Division of Water Quality State Water Resources Control Board

Stephen Estes U.S. Army Corps of Engineers Regulatory Branch, Los Angeles District

Brock Warmuth California Department of Fish and Wildlife Streambed Alteration Team Los Alamitos Field Office

Melissa Scianni Office of Water US EPA, Region 9

Jonathan Snyder U.S. Fish and Wildlife Service





#### Los Angeles Regional Water Quality Control Board

#### CLEAN WATER ACT SECTION 401 WATER QUALITY CERTIFICATION AND ORDER

| Effective Date:    | June 17, 2019  | Reg. Meas. ID:<br>Place ID:  | 425395<br>851236             |  |  |
|--------------------|--|--|------------------------------|--|--|
| Program Type:      | Fill/Excavation  | xcavation WDID: 4WQC4011809  |                              |  |  |
|                    |  | NWP:   | 29<br>SDL 2018 00717 CMF     |  |  |
|                    |  | USACOE#:<br>R4 File No   | SPL-2018-00717-SME<br>18-096 |  |  |
| Desired Toron      | Desidential  |  | Λ                            |  |  |
| Project Type:      | Residential  | R.   |                              |  |  |
| Project:           | Andora Subdivision Project   |  |                              |  |  |
| Applicant:         | Andora Properties I, LLC   | ndora Properties I, LLC  |                              |  |  |
| Applicant Contact: | Daniel Bernstein<br>9748 Topanga Canyon<br>Chatsworth, CA 91311<br>Phone: (818) 772-2626<br>Email: daniel@dbinc.net  | 9748 Topanga Canyon<br>Chatsworth, CA 91311<br>Phone: (818) 772-2626 |                              |  |  |
| Applicant's Agent: | Michael Cady<br>Rincon Consultants, Inc.<br>50 East 1st Street Suite 301<br>Los Angeles, CA 90012<br>Phone: (213) 788-4842<br>Email: mcady@Princonconsultants.com                |  |                              |  |  |
| Water Board Staff: | Valerie Carrillo Zara<br>Engineering Geologist<br>320 W. 4th Street, Suite 200<br>Los Angeles, CA 90013<br>Phone: 213-576-6759<br>Email: Valerie.carrilloZara@waterboards.ca.gov |  | a.gov                        |  |  |

#### Water Board Contact Person:

If you have any questions, please call Los Angeles Regional Water Quality Control Board (Los Angeles Water Board) Staff listed above or (213) 576-6600 and ask to speak with the Water Quality Certification and Wetlands Unit Program Manager.

IRMA MUÑOZ, CHAIR | RENEE PURDY, EXECUTIVE OFFICER

#### **Table of Contents**

| <b>i.</b> ' | Order3  |
|-------------|---|
| II <i>.</i> | Public Notice   |
| III.        | Project Purpose                                       |
| IV.         | Project Description                                   |
| V.          | Project Location4                                     |
| VI.         | Project Impact and Receiving Waters Information5      |
| VII.        | Description of Direct Impacts to Waters of the State5 |
| VIII.       | Avoidance and Minimization5                           |
| IX.         | Compensatory Mitigation6                              |
| Х.          | California Environmental Quality Act (CEQA)6          |
| XI.         | Petitions for Reconsideration6                        |
| XII.        | Fees Received   |
| XIII.       | Conditions6   |
| XIV.        | Water Quality Certification15                         |

| Attachment A | Maps                                 |
|--------------|--------------------------------------|
| Attachment B | Signatory Requirements               |
| Attachment C | Report and Notification Requirements |

#### I. Order

This Clean Water Act (CWA) section 401 Water Quality Certification action and Order (Order) is issued at the request of Andora Properties (herein after Permittee) for the Project. This Order is for the purpose described in the application and supplemental information submitted by the Permittee. The application was received on August 30, 2018. The application was deemed complete on March 8, 2019.

Additionally, Los Angeles Water Board Staff issued a Denial Without Prejudice on October 15, 2018.

#### II. Public Notice

The Los Angeles Water Board provided public notice of the application pursuant to California Code of Regulations, title 23, section 3858 from September 11, 2018 to the effective date of the Order. The Los Angeles Water Board did not receive any comments during the comment period.

#### III. Project Purpose

The Project purpose is the construction of an equestrian-oriented residential community.

#### IV. Project Description

The Project will construct an equestrian-oriented residential community of 33 homes along two new public streets extending from the current terminus of Andora Avenue.

The following objectives have been identified for the Project:

- To develop a high-quality, single-family residential/equestrian community that respects the scale and character of the surrounding neighborhood;
- To design a community with architectural features and materials appropriate for the location of the site, the size of the buildings, and surrounding uses;
- To preserve and enhance the equestrian amenities and hiking connectivity in the San Fernando Valley;
- To minimize grading on-site through the use of landform and contour-grading techniques;
- To conform with the objectives of the Chatsworth–Porter Ranch Community Plan, specifically, to preserve a substantial portion of the Project Site as permanent open space to protect the views, unique topography, recreational uses, natural habitat, and biological resources, and to cluster development in hillsides;
- To preserve known archeological resources; and
- To provide additional housing that meets the City of Los Angeles' growing population and housing needs.

The Project clusters residential development in the easterly portion of the site and uses Andora Avenue as the primary means of access to the community in order to minimize the amount of grading necessary and preserve the steeper hillside portions of the site in the open space lots. The 33 single family residential/horse keeping lots will include a graded pad area for the development of single family homes.

Andora Avenue will be extended by 740 feet from its current terminus to provide access to the residential lots. Other components of the Project include a secondary emergency access road, utility infrastructure, permanent preservation of two open space lots, equestrian trails and a horse-watering station. A second single-entry access road ("Street A") extends south and easterly approximately 730-feet from the Andora Avenue extension and consists of a 54-foot-wide public right-of-way (including 18-foot curb to center line and 9-foot sidewalk/parkway) and a cul-de-sac bulb with a minimum 35-foot radius.

The grading and earthwork activities will consist of clearing and grubbing, and recontouring and compacting surface soils to construct building pads, streets, and other infrastructure necessary for the proposed 35-lot Project, per the Conceptual Grading Plan. It is estimated that grading will require approximately 191,748 cubic yards of cut and 195,418 cubic yards of fill, requiring the import of 3,670 cubic yards of soil.

The project site contains several ephemeral streambeds, portions of which are within the proposed grading footprint. Drainage segments within the footprint will be filled and permanently removed to accommodate building pads. In total, the drainage acreage to be impacted totals 0.16 acre. The impacted features include the upstream-most section of an ephemeral drainage that originates at a rock outcrop in the northern portion of the site, as well as a drainage feature on the southern slope of the property that does not exhibit an ordinary high water mark. Additionally, a concrete-lined roadside ditch along Andora Avenue will be impacted during widening of the road. Waters on the site that are outside the proposed grading footprint will not be impacted. The impacted features are illustrated on the Figure 'Impacted Jurisdictional Features,' included in Attachment A. In all cases, drainage from the constructed project will be directed to a storm drain system in accordance with approved drainage plans.

Prior to construction, the project will produce a stormwater pollution protection plan (SWPPP). The SWPPP will identify, construct, implement, and maintain Best Management Practices (BMPs) to reduce or eliminate pollutants in stormwater discharges and authorized non-stormwater discharges from the Site during construction.

A bioswale filtration system will be designed and used on lots via a capture and use system. The captured water will be used to water landscaping through a drip irrigation system.

#### V. Project Location

| Latitude  | Longitude   |
|-----------|-------------|
| 34.245842 | -118.632556 |
| 34.242220 | -118.632512 |
| 34.242296 | -118.626505 |
| 34.243441 | -118.623549 |
| 34.245766 | -118.623833 |
| 34.248345 | -118.626272 |
| 34.249317 | -118.625891 |
| 34.245867 | -118.628741 |

Maps showing the Project location are found in Attachment A of this Order.

#### VI. Project Impact and Receiving Waters Information

The Project is located within the jurisdiction of the Los Angeles Regional Water Quality Control Board. Receiving waters and groundwater potentially impacted by this Project are protected in accordance with the applicable water quality control plan (Basin Plan) for the region and other plans and policies which may be accessed online at: <u>http://www.waterboards.ca.gov/plans\_policies/</u>. The Basin Plan includes water quality standards, which consist of existing and potential beneficial uses of waters of the state, water quality objectives to protect those uses, and the state and federal antidegradation policies.

It is the policy of the State of California that every human being has the right to safe, clean, affordable, and accessible water adequate for human consumption, cooking, and sanitary purposes. This Order promotes that policy by requiring discharges to meet contaminant levels designed to protect human health and ensure that water is safe for domestic use.

| Receiving Water:               | Browns Canyon Wash<br>(Hydrologic Unit Code: 180701050202) |
|--------------------------------|--|
| Designated Beneficial<br>Uses: | MUN*, GWR, WARM, WILD, REC-1, REC-2                        |
| 0.000                          | *Conditional beneficial use                                |

#### VII. Description of Direct Impacts to Waters of the State

Total Project fill/excavation quantities for all impacts are summarized in Table 1. Permanent impacts are categorized as those resulting in a physical loss in area and also those degrading ecological condition only.

|                          |                               |                 |    | ALC: ALC: |   | Permane | nt Impact |    |    |
|--------------------------|-------------------------------|-----------------|----|-----------|---|---------|-----------|----|----|
| Aquatic<br>Resource Type | Temporary Impact <sup>1</sup> |                 |    |           | Degradation of Ecological<br>Condition Only |         |           |    |    |
|                          | Acres                         | CY <sup>2</sup> | LF | Acres     | CY  | LF      | Acres     | CY | LF |
| Stream Channel           |                               |                 |    | 0.16      |   | 2,083   |           |    |    |

#### VIII. Avoidance and Minimization

The current project has undergone three iterations: the 45-Home Design project, the 42-Home Design project, and the current 33-Home Design project that was approved by the City of Los Angeles. The current project has over 21 acres less project impacts than the 45-Home Design and almost 8 acres less than the 42-Home Design originally proposed in the project's Draft EIR. The current project will develop 16% of the site. Overall grading has been reduced by 51 percent from the 45-Home Design, from 41.97 acres graded to 20.62 acres. The current 33-Home Design project impacts 52% less waters of the State than the 45-Home Design.

<sup>&</sup>lt;sup>1</sup> Includes only temporary direct impacts to waters of the state and does not include upland areas of temporary disturbance which could result in a discharge to waters of the state.

<sup>&</sup>lt;sup>2</sup> Cubic Yards (CY); Linear Feet (LF)

#### IX. Compensatory Mitigation

The Permittee has agreed to provide the compensatory mitigation described in section XIII.H. for permanent impacts.

#### X. California Environmental Quality Act (CEQA)

On September 1, 2016, the City of Los Angeles, as lead agency, certified an environmenal impact report (EIR) (State Clearinghouse (SCH) No. 2015021057) for the Project and filed a Notice of Determination (NOD) at the SCH on March 30, 2017. The Los Angeles Water Board is a responsible agency under CEQA (Pub. Resources Code, § 21069) and in making its determinations and findings, must presume that City of Los Angeles's adopted environmental document comports with the requirements of CEQA and is valid. (Pub. Resources Code, § 21167.3.) The Los Angeles Water Board has reviewed and considered the environmental document and finds that the environmental document prepared by City of Los Angeles adequately addresses the Project's water resource impacts. (Cal. Code Regs., tit. 14, § 15096, subd. (f).)

#### XI. Petitions for Reconsideration

Any person aggrieved by this action may petition the State Water Board to reconsider this Order in accordance with California Code of Regulations, title 23, section 3867. A petition for reconsideration must be submitted in writing and received within 30 calendar days of the issuance of this Order.

#### XII. Fees Received

The fee amount for the proposed project has been determined as required by California Code of Regulations, title 23, sections 3833(b)(3) and 2200(a)(3), and was calculated as Fill and Excavation Discharges with the dredge and fill fee calculator.

| Table 2: Record of Fees Received |           |         |  |
|----------------------------------|-----------|---------|--|
| Date Received                    | Check No. | Amount  |  |
| August 30, 2018                  | 1388      | \$1,500 |  |
| March 21, 2019                   | 1029      | \$818   |  |
|                                  | Total     | \$2,318 |  |

#### XIII. Conditions

The Los Angeles Water Board has independently reviewed the record of the Project to analyze impacts to water quality and designated beneficial uses within the watersheds of the Project. In accordance with this Order, the Permittee may proceed with the Project under the following terms and conditions:

#### A. Authorization

Impacts to waters of the state shall not exceed quantities shown in Table 1.

#### **B.** Reporting and Notification Requirements

Requirements for the content of these reporting and notification types are detailed in Attachment C, including specifications for photo and map documentation during the

Project. Written reports and notifications must be submitted using the Reporting and Notification Cover Sheet located in Attachment C, which must be signed by the Permittee or an authorized representative.

#### 1. Project Reporting

a. Annual Reporting: The Permittee shall submit an Annual Report each year on the anniversary of Project effective date. Annual Reporting requirements are detailed in Attachment C. Annual reporting shall continue until a Notice of Project Complete Letter is issued to the Permittee.

#### 2. Project Status Notifications

- a. Commencement of Construction: The Permittee shall submit a Commencement of Construction Report at least seven (7) days prior to start of initial ground disturbance activities.
- b. Request for Notice of Completion of Discharges Letter: The Permittee shall submit a Request for Notice of Completion of Discharges Letter following completion of active Project construction activities, including any required restoration and permittee-responsible mitigation. This request shall be submitted to the Los Angeles Water Board staff within thirty (30) days following completion of all Project construction activities. Upon acceptance of the request, Los Angeles Water Board staff shall issue a Notice of Completion of Discharges Letter to the Permittee which will end the active discharge period and associated annual fees.
- **c.** Request for Notice of Project Complete Letter: The Permittee shall submit a Request for Notice of Project Complete Letter when construction and/or any post-construction monitoring is complete,<sup>3</sup> and no further Project activities will occur. This request shall be submitted to Los Angeles Water Board staff within thirty (30) days following completion of all Project activities. Upon approval of the request, the Los Angeles Water Board staff shall issue a Notice of Project Complete Letter to the Permittee which will end the post discharge monitoring period and associated annual fees.
- **3. Conditional Notifications and Reports:** The following notifications and reports are required as appropriate.

#### a. Accidental Discharges of Hazardous Materials<sup>4</sup>

Following an accidental discharge of a reportable quantity of a hazardous material, sewage, or an unknown material, the following applies (Wat. Code, § 13271):

<sup>&</sup>lt;sup>3</sup> Completion of post-construction monitoring shall be determined by Los Angeles Water Board staff and shall be contingent on successful attainment of restoration and mitigation performance criteria.

<sup>&</sup>lt;sup>4</sup> "Hazardous material" means any material that, because of its quantity, concentration, or physical or chemical characteristics, poses a significant present or potential hazard to human health and safety or to the environment if released into the workplace or the environment. "Hazardous materials" include, but are not limited to, hazardous substances, hazardous waste, and any material that a handler or the administering agency has a reasonable basis for believing that it would be injurious to the health and safety of persons or harmful to the environment if released into the workplace or the environment. (Health & Saf. Code, § 25501.)

- i. As soon as (A) Permittee has knowledge of the discharge or noncompliance, (B) notification is possible, and (C) notification can be provided without substantially impeding cleanup or other emergency measures then:
  - first call 911 (to notify local response agency)
  - then call Office of Emergency Services (OES) State Warning Center at: (800) 852-7550 or (916) 845-8911
  - Lastly, follow the required OES procedures as set forth in: <u>http://www.caloes.ca.gov/FireRescueSite/Documents/CalOES-Spill\_Booklet\_Feb2014\_FINAL\_BW\_Acc.pdf</u>
- **ii.** Following notification to OES, the Permittee shall notify Los Angeles Water Board, as soon as practicable (ideally within 24 hours). Notification may be via telephone, e-mail, or delivered written notice.
- iii. Within five (5) working days of notification to the Los Angeles Water Board, the Permittee must submit an Accidental Discharge of Hazardous Material Report.
- **b.** Violation of Compliance with Water Quality Standards: The Permittee shall notify the Los Angeles Water Board of any event causing a violation of compliance with water quality standards. Notification may be via telephone, e-mail, or delivered written notice.
  - i. Examples of noncompliance events include: lack of any reporting in a timely manner, lack of storm water treatment following a rain event, discharges causing a visible plume in a water of the state, water contact with uncured concrete, and exceedances of limits for the analytes for *In-Water Work or Diversions* listed below.
  - **ii.** This notification must be followed within three (3) working days by submission of a Violation of Compliance with Water Quality Standards Report.

#### c. In-Water Work or Diversion

- i. If stream diversion will be necessary, the Permittee shall submit to the Los Angeles Water Board staff a Stream Diversion Plan, with a diagram and a narrative description of the method to divert the stream and associated BMPs for acceptance at least 30 days in advance of any stream diversion.
- ii. During stream diversion, water quality monitoring shall be conducted. Requirements for water quality monitoring are below.
- iii. The Permittee shall notify the Los Angeles Water Board at least forty-eight (48) hours prior to initiating work in water or stream diversions. Notification may be via telephone, e-mail, or delivered written notice.
- iv. Within three (3) working days following completion of work in water or stream diversions, an In-Water Work/Diversions Water Quality Monitoring Report must be submitted to Los Angeles Water Board staff.

#### d. Modifications to Project

Project modifications may require an amendment of this Order. The Permittee shall give advance notice to Los Angeles Water Board staff if Project implementation as described in the application materials is altered in any way or by the imposition of subsequent permit conditions by any local, state or federal regulatory authority by submitting a Modifications to Project Report. The Permittee shall inform Los Angeles Water Board staff of any Project modifications that will interfere with the Permittee's compliance with this Order.

- e. Transfer of Property Ownership: This Order is not transferable in its entirety or in part to any person or organization except after notice to the Los Angeles Water Board in accordance with the following terms:
  - i. The Permittee must notify the Los Angeles Water Board of any change in ownership or interest in ownership of the Project area by submitting a Transfer of Property Ownership Report. The Permittee and purchaser must sign and date the notification and provide such notification to the Los Angeles Water Board at least 10 days prior to the transfer of ownership.
  - **ii.** Until such time as this Order has been modified to name the purchaser as the permittee, the Permittee shall continue to be responsible for all requirements set forth in this Order.
- f. Transfer of Long-Term BMP Maintenance: If maintenance responsibility for postconstruction BMPs such as debris basins is legally transferred, the Permittee must submit to the Los Angeles Water Board a copy of such documentation and must provide the transferee with a copy of a long-term BMP maintenance plan that complies with manufacturer or designer specifications. The Permittee must provide such notification to the Los Angeles Water Board with a Transfer of Long-Term BMP Maintenance Report at least 10 days prior to the transfer of BMP maintenance responsibility.

#### C. Water Quality Monitoring

- 1. General: If surface water is present, continuous visual surface water monitoring shall be conducted to detect accidental discharge of construction related pollutants (e.g. oil and grease, turbidity plume, or uncured concrete).
- 2. Accidental Discharges/Noncompliance: Upon occurrence of an accidental discharge of hazardous materials or a violation of compliance with a water quality standard, Los Angeles Water Board staff may require water quality monitoring based on the discharge constituents and/or related water quality objectives and beneficial uses.

#### 3. In-Water Work or Diversions:

During planned work in water any discharge(s) to waters of the state shall conform to the following water quality standards:

**a.** Oil and Grease. Waters shall not contain oils, greases, waxes or other materials in concentrations that result in a visible film or coating on the surface of the water or

on objects in the water, that cause nuisance, or that otherwise adversely affect beneficial uses.

- b. Dissolved Oxygen. No single determination shall be less than 5.0 mg/L, except when natural conditions cause lesser concentrations. The dissolved oxygen content of all surface waters designated as WARM shall not be depressed below 5 mg/L as a result of waste discharges.
- c. pH. The pH of inland surface waters shall not be depressed below 6.5 or raised above 8.5 as a result of waste discharges. Ambient pH levels shall not be changed more than 0.5 units from natural conditions as a result of waste discharge.
- **d.** Turbidity. Downstream TSS shall be maintained at ambient levels. Where natural turbidity is between 0 and 50 Nephelometric Turbidity Units (NTU), increases shall not exceed 20%. Where natural turbidity is greater than 50 NTU, increases shall not exceed 10%.

| Table 3: Sample Ty | be and Frequency       | Requirements      |   |
|--------------------|------------------------|-------------------|---|
| Parameter          | Unit of<br>Measurement | Type of<br>Sample | Minimum Frequency                               |
| Oil and Grease     | N/A                    | Visual            | Continuous                                      |
| Dissolved Oxygen   | mg/L & %<br>saturation | Grab              | Daily for the first week,<br>weekly, thereafter |
| рН                 | Standard Units         | Grab              | Daily for the first week,<br>weekly, thereafter |
| Turbidity          | NTU                    | Grab              | Daily for the first week,<br>weekly, thereafter |
| Temperature        | °F (or as °C)          | Grab              | Daily for the first week,<br>weekly, thereafter |

Sampling shall be conducted in accordance with Table 3 sampling parameters.<sup>5</sup>

Baseline sampling shall be conducted at least one location within the project boundary for each phase. All other sampling shall take place at a minimum of two locations. In streams or flowing water the sample locations shall be upstream and downstream. Results of the analyses shall be submitted to this Regional Board by the 15th day of each subsequent sampling month. A map or drawing indicating the locations of sampling points shall be included with each submittal. A summary of results shall discuss the analysis. Every measurement not meeting the compliance limits shall be accompanied by an explanation, the actions taken to correct the degradation to waters, and addressed in *Violation of Compliance with Water Quality Standards* reporting above.

<sup>&</sup>lt;sup>5</sup> Pollutants shall be analyzed using the analytical methods described in 40 Code of Federal Regulations Part 136; where no methods are specified for a given pollutant, the method shall be approved by Los Angeles Water Board staff. Grab samples shall be taken between the surface and mid-depth and not be collected at the same time each day to get a complete representation of variations in the receiving water. A hand-held field meter may be used, provided the meter utilizes a U.S. EPA-approved algorithm/method and is calibrated and maintained in accordance with the manufacturer's instructions. A calibration and maintenance log for each meter used for monitoring shall be maintained onsite.

4. Post-Construction: Visually inspect the Project site during the rainy season for five (5) years to ensure excessive erosion, stream instability, or other water quality pollution is not occurring in or downstream of the Project site. If water quality pollution is occurring, contact the Los Angeles Water Board staff member overseeing the Project within three (3) working days. The Los Angeles Water Board may require the submission of a Violation of Compliance with Water Quality Standards Report. Additional permits may be required to carry out any necessary site remediation.

#### **D. Standard**

- 1. This Order is subject to modification or revocation upon administrative or judicial review, including review and amendment pursuant to Water Code section 13330, and California Code of Regulations, title 23, chapter 28, Article 6 commencing with sections 3867-3869, inclusive. Additionally, the Los Angeles Water Board reserves the right to suspend, cancel, or modify and reissue this Order, after providing notice to the Permittee, if the Los Angeles Water Board determines that: the Project fails to comply with any of the conditions of this Order; or, when necessary to implement any new or revised water quality standards and implementation plans adopted or approved pursuant to the Porter-Cologne Water Quality Control Act (Wat. Code, § 13000 et seq.) or federal Clean Water Act section 303 (33 U.S.C. § 1313). For purposes of Clean Water Act section 401(d), the condition constitutes a limitation necessary to assure compliance with water quality standards and appropriate requirements of state law.
- 2. This Order is not intended and shall not be construed to apply to any activity involving a hydroelectric facility requiring a Federal Energy Regulatory Commission (FERC) license or an amendment to a FERC license, unless the pertinent certification application was filed pursuant to subsection 3855(b) of chapter 28, title 23 of the California Code of Regulations, and that application specifically identified that a FERC license or amendment to a FERC license for a hydroelectric facility was being sought.
- 3. This Order is conditioned upon total payment of any fee required under title 23 of the California Code of Regulations and owed by the Permittee.
- 4. In the event of any violation or threatened violation of the conditions of this Order, the violation or threatened violation shall be subject to any remedies, penalties, process, or sanctions as provided for under state and federal law. For purposes of Clean Water Act, section 401(d), the applicability of any state law authorizing remedies, penalties, processes, or sanctions for the violation or threatened violation constitutes a limitation necessary to assure compliance with the water quality standards and other pertinent requirements incorporated into this Order.

#### E. General Compliance

- 1. Failure to comply with any condition of this Order shall constitute a violation of the Porter-Cologne Water Quality Control Act and the Clean Water Act. The Permittee and/or discharger may then be subject to administrative and/or civil liability pursuant to Water Code section 13385.
- 2. Permitted actions must not cause a violation of any applicable water quality standards, including impairment of designated beneficial uses for receiving waters as adopted in the Basin Plans by any applicable Los Angeles Water Board or any applicable State Water

Board (collectively Water Boards) water quality control plan or policy. The source of any such discharge must be eliminated as soon as practicable.

- 3. In response to a suspected violation of any condition of this Order, the Los Angeles Water Board may require the holder of this Order to furnish, under penalty of perjury, any technical or monitoring reports the Water Boards deem appropriate, provide that the burden, including costs, of the reports shall bear a reasonable relationship to the need for the reports and the benefits to be obtained from the reports. The additional monitoring requirements ensure that permitted discharges and activities comport with any applicable effluent limitations, water quality standards, and/or other appropriate requirement of state law.
- 4. The Permittee must, at all times, fully comply with engineering plans, specifications, and technical reports submitted to support this Order; and all subsequent submittals required as part of this Order. The conditions within this Order and Attachments supersede conflicting provisions within Permittee submittals.
- 5. This Order and all of its conditions contained herein continue to have full force and effect regardless of the expiration or revocation of any federal license or permit issued for the Project. For purposes of Clean Water Act, section 401(d), this condition constitutes a limitation necessary to assure compliance with the water quality standards and other pertinent requirements of state law.
- 6. Construction General Permit Requirement: If enrolled, the Permittee shall maintain compliance with conditions described in, and required by, NPDES General Permit for Storm Water Discharges Associated with Construction and Land Disturbance Activities (Order No. 2009-0009-DWQ, as amended by 2010-0014-DWQ and 2012-0006-DWQ); (General Construction Permit).

#### F. Administrative

- 1. Signatory requirements for all document submittals required by this Order are presented in Attachment B of this Order.
- 2. This Order does not authorize any act which results in the taking of a threatened, endangered or candidate species or any act, which is now prohibited, or becomes prohibited in the future, under either the California Endangered Species Act (Fish & G. Code, §§ 2050-2097) or the federal Endangered Species Act (16 U.S.C. §§ 1531-1544). If a "take" will result from any act authorized under this Order held by the Permittee, the Permittee must obtain authorization for the take prior to any construction or operation of the portion of the Project that may result in a take. The Permittee is responsible for meeting all requirements of the applicable endangered species act for the Project authorized under this Order.
- **3.** The Permittee shall grant Los Angeles Water Board staff, or an authorized representative (including an authorized contractor acting as a Water Board representative), upon presentation of credentials and other documents as may be required by law, permission to:
  - **a.** Enter upon the Project or compensatory mitigation site(s) premises where a regulated facility or activity is located or conducted, or where records are kept.

- **b.** Have access to and copy any records that are kept and are relevant to the Project or the requirements of this Order.
- **c.** Inspect any facilities, equipment (including monitoring and control equipment), practices, or operations regulated or required under this Order.
- d. Sample or monitor for the purposes of assuring Order compliance.
- 4. A copy of this Order shall be provided to any consultants, contractors, and subcontractors working on the Project. Copies of this Order shall remain at the Project site for the duration of this Order. The Permittee shall be responsible for work conducted by its consultants, contractors, and any subcontractors.
- 5. A copy of this Order must be available at the Project site(s) during construction for review by site personnel and agencies. All personnel performing work on the Project shall be familiar with the content of this Order and its posted location at the Project site.
- 6. This Order shall expire five (5) years from date of this Order. The Applicant shall submit a complete application at least 90 days prior to termination of this Order if renewal is requested.

#### G. Best Management Practices

- 1. Any portion of the dedicated open space or deed-restricted areas of the Project shall be revegetated with seed and plants (e.g., Venturan coastal sage scrub/grassland or Santa Susana tarplant) collected from the Project Site prior to grading and replanted on the graded areas to establish plantings (subject to fuel modification requirements).
- **2.** Orange temporary construction fencing shall be installed along the Project perimeter during grading and construction.
- **3.** Siltation fencing shall be installed along the perimeter of any Project area with natural habitat downslope during grading and construction.
- 4. The Project developer shall implement dust control and periodic washing of habitat foliage within 100 feet of the Project-grading perimeter if dust drifts onto adjoining habitat areas.
- 5. The project shall comply with the local regulations associated with the Los Angeles Water Board's Municipal Stormwater Permit issued to Los Angeles County and copermittees under NPDES No. CAS004001 and Waste Discharge Requirements Order No. R4-2012-0175 or subsequent order.
- 6. If not enrolled in the General Construction Permit, the Permittee shall develop and implement a site-specific Storm Water Pollution Prevention Plan (SWPPP) and a Rain Event Action Plan (REAP) as described in the General Construction Permit.

#### H. Compensatory Mitigation for Permanent Impacts<sup>6</sup>

**Final Compensatory Mitigation Plan** The Permittee shall provide compensatory mitigation for impacts to waters of the state in accordance with Habitat Mitigation and Monitoring Plan (Compensatory Mitigation Plan) dated February 2019 and incorporated herein by reference. Any deviations from, or revisions to, the Habitat Mitigation and Monitoring Plan must be approved by Los Angeles Water Board staff. The monitoring period shall continue until the Los Angeles Water Board staff determines that performance standards have been met. This may require the monitoring period to be extended.

#### 2. Permittee-Responsible Compensatory Mitigation Responsibility

- **a.** Permittee responsible compensatory mitigation installation shall be completed within 90 days of authorized impacts.
- **b.** The Permittee is responsible for the required compensatory mitigation in perpetuity. However, the Permittee may transfer the compensatory mitigation requirements associated with long-term management when the following conditions have been met:
  - i. Performance standards are met.
  - **ii.** A Transfer Agreement to a third party has been approved by Los Angeles Water Board staff.
  - iii. An endowment fund has been provided by the Permittee to a third party for management in perpetuity of the mitigation site.
  - iv. A conservation easement, deed restriction, or other appropriate restrictive covenant for the mitigation site has been recorded and approved by Los Angeles Water Board staff.
- c. Transfer of Long-Term Permittee-Responsible Compensatory Mitigation and Management Responsibility
  - i. A transfer agreement shall be submitted from an authorized representative of the new party (transferee) for acceptance by Los Angeles Water Board staff. This agreement shall demonstrate acceptance and understanding of the responsibility to comply with and fully satisfy the required compensatory mitigation and long-term management conditions. Failure to comply with the mitigation conditions and associated requirements may subject the transferee to enforcement by the Los Angeles Water Board under Water Code section 13385, subdivision (a).
  - ii. Notification of transfer of responsibilities meeting the above condition must be provided to the Los Angeles Water Board staff. A draft transfer agreement is due to Los Angeles Water Board staff no less than thirty (30) days prior to the transfer of the mitigation responsibility. A final transfer agreement is due to Los Angeles Water Board staff within 30 days of the completion of the transfer.

<sup>&</sup>lt;sup>6</sup> Compensatory Mitigation is for permanent physical loss and permanent ecological degradation of a water of the state.

#### 3. Total Required Compensatory Mitigation

- **a.** The Permittee is required to provide compensatory mitigation for the authorized permanent impact to stream channel by enhancement at a minimum 3:1 area replacement ratio (0.63 acres).
- **b.** Total required Project compensatory mitigation information for permanent physical loss of area, ecological degradation and temporal loss is summarized in Table 4.

| Table 4: Re       | quired P                  | roject Co | mpensat | ory Mitigat | ion Quant | ity               |       |         |
|-------------------|---------------------------|-----------|---------|-------------|-----------|-------------------|-------|---------|
| Aquatic Comp      |                           |           |         |             | Me        | thod <sup>8</sup> |       |         |
| Resource<br>Type  | Mit.<br>Type <sup>7</sup> | Units     | Est.    | Re-est.     | Reh.      | Enh.              | Pres. | Unknown |
| Stream<br>Channel | PR                        | Acres     |         |             |           | 0.63              |       |         |

#### XIV. Water Quality Certification

I hereby issue the Order for the Andora Subdivision Project, (4WQC40118096) certifying that as long as all of the conditions listed in this Order are met, any discharge from the referenced Project will comply with the applicable provisions of Clean Water Act sections 301 (Effluent Limitations), 302 (Water Quality Related Effluent Limitations), 303 (Water Quality Standards and Implementation Plans), 306 (National Standards of Performance), and 307 (Toxic and Pretreatment Effluent Standards).

This discharge is also regulated pursuant to State Water Board Water Quality Order No. 2003-0017-DWQ which authorizes this Order to serve as Waste Discharge Requirements pursuant to the Porter-Cologne Water Quality Control Act (Wat. Code, § 13000 et seq.).

Except insofar as may be modified by any preceding conditions, all Order actions are contingent on: (a) the discharge being limited and all proposed mitigation being completed in strict compliance with the conditions of this Order and the attachments to this Order; and, (b) compliance with all applicable requirements of Statewide Water Quality Control Plans and Policies, the Regional Water Boards' Water Quality Control Plans and Policies.

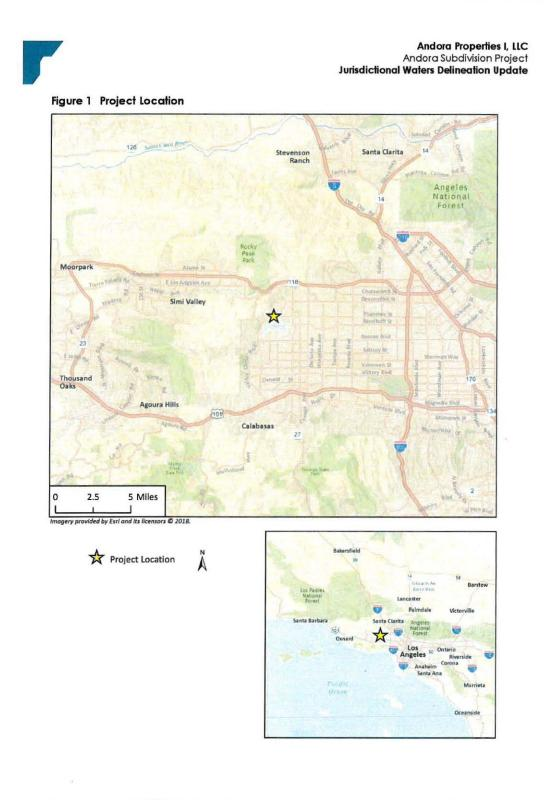
Renée Purdy / Executive Officer Los Angeles Water Quality Control Board

6/17/19 Date

<sup>7</sup> Compensatory mitigation type may be: In-Lieu-Fee (ILF); Mitigation Bank (MB); Permittee-Responsible (PR)

<sup>8</sup> Methods: establishment (Est.), reestablishment (Re-est.), rehabilitation (Reh.), enhancement (Enh.), preservation (Pres.). Unknown applies to advance credits with an unknown method and or location.

Attachment A Project Maps

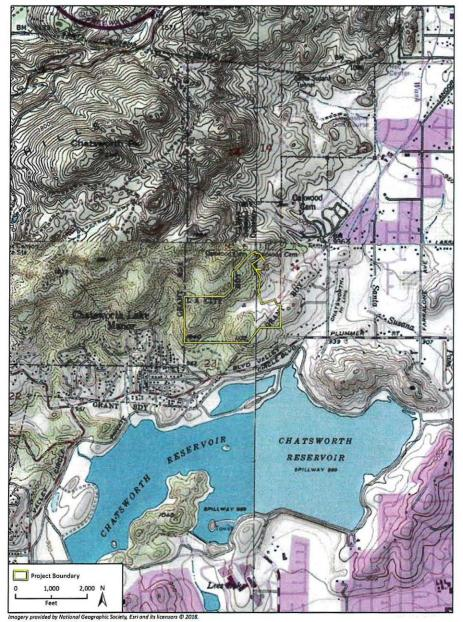


Page E-2

5

Andora Properties I, LLC Andora Subdivision Project Jurisdictional Waters Delineation Update

Figure 2 Project Location on USGS Topographic Map

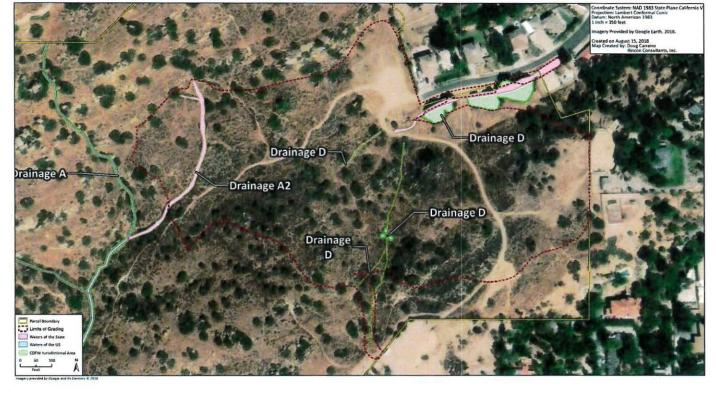


Page E-3

Andora Properties I, LLC Andora Subdivision Project Jurisdictional Waters Delineation Update



5



Page E-5

Attachment B Signatory Requirements

.

#### SIGNATORY REQUIREMENTS

All Documents Submitted In Compliance With This Order Shall Meet The Following Signatory Requirements:

- 1. All applications, reports, or information submitted to the Los Angeles Water Quality Control Board (Los Angeles Water Board) must be signed and certified as follows:
  - a) For a corporation, by a responsible corporate officer of at least the level of vice-president.
  - b) For a partnership or sole proprietorship, by a general partner or proprietor, respectively.
  - c) For a municipality, or a state, federal, or other public agency, by either a principal executive officer or ranking elected official.
- 2. A duly authorized representative of a person designated in items 1.a through 1.c above may sign documents if:
  - a) The authorization is made in writing by a person described in items 1.a through 1.c above.
  - b) The authorization specifies either an individual or position having responsibility for the overall operation of the regulated activity.
  - c) The written authorization is submitted to the Los Angeles Water Board Staff Contact prior to submitting any documents listed in item 1 above.
- 3. Any person signing a document under this section shall make the following certification:

"I certify under penalty of law that I have personally examined and am familiar with the information submitted in this document and all attachments and that, based on my inquiry of those individuals immediately responsible for obtaining the information, I believe that the information is true, accurate, and complete. I am aware that there are significant penalties for submitting false information, including the possibility of fine and imprisonment."

Attachment C Report and Notification Requirements

.

## **Copies of this Form**

Include a copy of the Project specific Cover Sheet below with your report: please retain a copy for your records.

### **Report Submittal Instructions**

- 1. Check the box on the Report and Notification Cover Sheet next to the report or notification you are submitting.
  - Part A (Annual Report): This report will be submitted annually from the anniversary of Project effective date until a Notice of Project Complete Letter is issued.
  - **Part B (Project Status Notifications):** Used to notify the Los Angeles Water Board of the status of the Project schedule that may affect Project billing.
  - Part C (Conditional Notifications and Reports): Required on a case by case basis for accidental discharges of hazardous materials, violation of compliance with water quality standards, notification of in-water work, or other reports.
- 2. Sign the Report and Notification Cover Sheet and attach all information requested for the Report Type.
- 3. Electronic Report Submittal Instructions:
  - Submit signed Report and Notification Cover Sheet and required information via email to: <u>Valerie.CarrilloZara@waterboards.ca.gov</u>
  - Include in the subject line of the email:

Subject: ATTN: Valerie Carrillo Zara; File No: 18-096, Reg. Measure ID: 425395 Report

## **Definition of Reporting Terms**

 <u>Active Discharge Period</u>: The active discharge period begins with the effective date of this Order and ends on the date that the Permittee receives a Notice of Completion of Discharges Letter or, if no postconstruction monitoring is required, a Notice of Project Complete Letter. The Active Discharge Period includes all elements of the Project including site construction and restoration, and any Permittee responsible compensatory mitigation construction.

2. <u>Request for Notice of Completion of Discharges Letter:</u> This request by the Permittee to the Los Angeles Water Board staff pertains to projects that have post construction monitoring requirements, e.g. if site restoration was required to be monitored for 5 years following construction. Los Angeles Water Board staff will review the request and send a Completion of Discharges Letter to the Permittee upon approval. This letter will initiate the post-discharge monitoring period and a change in fees from the annual active discharge fee to the annual post-discharge monitoring fee.

- 3. <u>Request for Notice of Project Complete Letter:</u> This request by the Permittee to the Los Angeles Water Board staff pertains to projects that either have completed post-construction monitoring and achieved performance standards or have no post-construction monitoring requirements, and no further Project activities are planned. Los Angeles Water Board staff will review the request and send a Project Complete Letter to the Permittee upon approval. Termination of annual invoicing of fees will correspond with the date of this letter.
- 4. <u>Post-Discharge Monitoring Period</u>: The post-discharge monitoring period begins on the date of the Notice of Completion of Discharges Letter and ends on the date of the Notice of Project Complete Letter issued by the Los Angeles Water Board staff. The Post-Discharge Monitoring Period includes continued water quality monitoring or compensatory mitigation monitoring.
- 5. <u>Effective Date:</u> Date of Order issuance.

## **Map/Photo Documentation Information**

When submitting maps or photos, please use the following formats.

#### <u>Map Format Information:</u> Preferred map formats of at least 1:24000 (1" = 2000') detail (listed in order of preference):

- GIS shapefiles: The shapefiles must depict the boundaries of all project areas and extent of aquatic resources impacted. Each shape should be attributed with the extent/type of aquatic resources impacted. Features and boundaries should be accurate to within 33 feet (10 meters). Identify datum/projection used and if possible, provide map with a North American Datum of 1983 (NAD38) in the California Teale Albers projection in feet.
- Google KML files saved from Google Maps: My Maps or Google Earth Pro. Maps must show the boundaries of all project areas and extent/type of aquatic resources impacted. Include URL(s) of maps. If this format is used include a spreadsheet with the object ID and attributed with the extent/type of aquatic resources impacted.
- Other electronic format (CAD or illustration format) that provides a context for location (inclusion of landmarks, known structures, geographic coordinates, or USGS DRG or DOQQ). Maps must show the boundaries of all project areas and extent/type of aquatic resources impacted. If this format is used include a spreadsheet with the object ID and attributed with the extent/type of aquatic resources impacted.
- Aquatic resource maps marked on paper USGS 7.5 minute topographic maps or Digital Orthophoto Quarter Quads (DOQQ) printouts. Maps must show the boundaries of all project areas and extent/type of aquatic resources impacted. If this format is used include a spreadsheet with the object ID and attributed with the extent/type of aquatic resources impacted.
- 2. <u>Photo-Documentation:</u> Include a unique identifier, date stamp, written description of photo details, and latitude/longitude (in decimal degrees) or map indicating location of photo. Successive photos should be taken from the same vantage point to compare pre/post construction conditions.

|                | REPORT AND NOTI        | FICATION C | OVER SHEET |                 |
|----------------|------------------------|------------|------------|-----------------|
| Project:       | Andora Subdivision Pro | oject      |            |                 |
| Permittee:     | Daniel Bernstein       |            |            | 2               |
| Reg. Meas. ID: | 425395                 | Place ID:  | 851236     | File No: 18-096 |

|             | Report Type Submitted   |
|-------------|---|
|             | Part A – Project Reporting                                    |
| Report Type | Annual Report   |
|             | Part B - Project Status Notifications                         |
| Report Type | Commencement of Construction                                  |
| Report Type | Request for Notice of Completion of Discharges Letter         |
| Report Type | Request for Notice of Project Complete Letter                 |
|             | Part C - Conditional Notifications and Reports                |
| Report Type | Accidental Discharge of Hazardous Material Report             |
| Report Type | □ Violation of Compliance with Water Quality Standards Report |
| Report Type | □ In-Water Work/Diversions Water Quality Monitoring Report    |
| Report Type | Modifications to Project Report                               |
| Report Type | Transfer of Property Ownership Report                         |

"I certify under penalty of law that I have personally examined and am familiar with the information submitted in this document and all attachments and that, based on my inquiry of those individuals immediately responsible for obtaining the information, I believe that the information is true, accurate, and complete. I am aware that there are significant penalties for submitting false information, including the possibility of fine and imprisonment."

| Print Name <sup>1</sup> | Affiliation and Job Title |
|-------------------------|---------------------------|
|                         |                           |
| Signature               | Date                      |

# <sup>1</sup>STATEMENT OF AUTHORIZATION (include if authorization has changed since application was submitted)

I hereby authorize \_\_\_\_\_\_\_ to act in my behalf as my representative in the submittal of this report, and to furnish upon request, supplemental information in support of this submittal.

Permittee's Signature

Date

\*This Report and Notification Cover Sheet must be signed by the Permittee or a duly authorized representative and included with all written submittals.

## Part A – Project Reporting

| Report Type           | Annual Report   |
|-----------------------|---|
| Report Purpose        | Notify the Los Angeles Water Board staff of Project status during both the active discharge and post-discharge monitoring periods.  |
| When to Submit        | Annual reports shall be submitted each year on the anniversary of Project<br>effective date. Annual reports shall continue until a Notice of Project<br>Complete Letter is issued to the Permittee.   |
| Report Contents       | The contents of the annual report shall include the topics indicated below for each project period. Report contents are outlined in Annual Report Topics below.   |
|                       | During the Active Discharge Period  |
|                       | Topic 1: Construction Summary   |
|                       | Topic 2: Mitigation for Temporary Impacts Status  |
|                       | Topic 3: Compensatory Mitigation for Permanent Impacts Status   |
|                       | During the Post-Discharge Monitoring Period   |
|                       | Topic 2: Mitigation for Temporary Impacts Status  |
|                       | Topic 3: Compensatory Mitigation for Permanent Impacts Status   |
|                       | Annual Report Topics (1-3)  |
| Annual Report Topic 1 | Construction Summary  |
| When to Submit        | With the annual report during the Active Discharge Period.  |
| Report Contents       | <ol> <li>Project progress and schedule including initial ground disturbance, site clearing and grubbing, road construction, site construction, and the implementation status of construction storm water best management practices (BMPs). If construction has not started, provide estimated start date and reasons for delay.</li> <li>Color photos, pre-project and current.</li> <li>Map showing general Project progress.</li> <li>If applicable:         <ul> <li>Summary of any conditional reports sent during the year such as "Accidental Discharge of Hazardous Material Report" or "Accidental Discharge of Hazardous Material Report"</li> <li>Copies of revised permits from other agencies</li> <li>Compilation of all water quality monitoring results for the year in a spreadsheet format.</li> </ul> </li> </ol> |
| Annual Report Topic 2 | Mitigation for Temporary Impacts Status   |
| When to Submit        | With the annual report during both the Active Discharge Period and Post-  |

| Report Contents       | *If not applicable report N/A.  |
|-----------------------|---|
|                       |   |
|                       | <ol> <li>Planned date of initiation and map showing locations of mitigation for<br/>temporary impacts to waters of the state and all upland areas of temporary<br/>disturbance which could result in a discharge to waters of the state.</li> <li>If mitigation for temporary impacts has already commenced, provide a<br/>map and information concerning attainment of mitigation success.</li> </ol>  |
| Annual Report Topic 3 | Compensatory Mitigation for Permanent Impacts Status  |
| When to Submit        | With the annual report during both the Active Discharge Period and Post-<br>Discharge Monitoring Period.  |
| Report Contents       | *If not applicable report N/A.  |
|                       | <ol> <li>Part A. Permittee Responsible</li> <li>Planned date of initiation of compensatory mitigation site installation.</li> <li>If installation is in progress, a map of what has been completed to date.</li> <li>If the compensatory mitigation site has been installed, provide a final map<br/>and information concerning attainment of performance standards<br/>contained in the compensatory mitigation plan.</li> <li>Part B. Mitigation Bank or In-Lieu Fee</li> </ol> |
|                       | <ol> <li>Status or proof of purchase of credit types and quantities.</li> </ol>   |
|                       | 2. Include the name of bank/ILF Program and contact information.  |
|                       | 3. If ILF, location of project and type if known.   |

# Part B – Project Status Notifications

| Report Type     | Commencement of Construction  |
|-----------------|---|
| Report Purpose  | Notify Los Angeles Water Board staff prior to the start of construction.  |
| When to Submit  | Must be received at least seven (7) days prior to start of initial ground disturbance activities.   |
| Report Contents | <ol> <li>Date of commencement of construction.</li> <li>Anticipated date when discharges to waters of the state will occur.</li> <li>Project schedule milestones including a schedule for onsite compensatory mitigation, if applicable.</li> </ol> |

| Report Type     | Request for Notice of Completion of Discharges Letter   |
|-----------------|---|
| Report Purpose  | Notify Los Angeles Water Board staff that post-construction monitoring is required and that active Project construction, including any mitigation and permittee responsible compensatory mitigation, is complete. |
| When to Submit  | Must be received by Los Angeles Water Board staff within thirty (30) days following completion of all Project construction activities.  |
| Report Contents | <ol> <li>Pre- and post-photo documentation of all Project activity sites where the<br/>discharge of dredge and/or fill/excavation was authorized.</li> </ol>  |

| - [·····] <b>2</b> . | An updated monitoring schedule for mitigation for temporary impacts to |
|----------------------|--|
|                      | waters of the state and permittee responsible compensatory mitigation  |
|                      | during the post-discharge monitoring period, if applicable.            |

| Report Type     | Request for Notice of Project Complete Letter   |
|-----------------|---|
| Report Purpose  | Notify Los Angeles Water Board staff that construction and/or any post-<br>construction monitoring is complete, or is not required, and no further Project<br>activity is planned.  |
| When to Submit  | Must be received by Los Angeles Water Board staff within thirty (30) days following completion of all Project activities.   |
| Report Contents | <ul> <li>Part A: Mitigation for Temporary Impacts</li> <li>1. A report establishing that areas of temporary impacts to waters of the state, and upland areas of temporary disturbance which could result in a discharge to waters of the state, have been successfully restored and all identified success criteria have been met. Pre- and post-photo documentation of all restoration sites.</li> </ul>   |
|                 | <ol> <li>Part B: Permittee Responsible Compensatory Mitigation</li> <li>A report establishing that the performance standards outlined in the compensatory mitigation plan have been met.</li> <li>Status on the implementation of the long-term maintenance and management plan and funding of endowment.</li> <li>Pre- and post-photo documentation of all compensatory mitigation sites.</li> <li>Final maps of all compensatory mitigation areas (including buffers).</li> </ol> |
|                 | <ul> <li>Part C: Post-Construction Storm Water BMPs</li> <li>6. Date of storm water permit Notice of Termination(s), if applicable.</li> <li>7. Report status and functionality of all post-construction BMPs.</li> </ul>   |

Part C – Conditional Notifications and Reports

| Report Type    | Accidental Discharge of Hazardous Material Report  |
|----------------|--|
| Report Purpose | Notifies Los Angeles Water Board staff that an accidental discharge of hazardous material has occurred.  |
| When to Submit | Within five (5) working days following the date of an accidental discharge.<br>Continue reporting as required by Los Angeles Water Board staff.  |
|                | <ol> <li>The report shall include the OES Incident/Assessment Form, a full<br/>description and map of the accidental discharge incident (i.e. location,<br/>time and date, source, discharge constituent and quantity, aerial extent,<br/>and photo documentation). If applicable, the OES Written Follow-Up<br/>Report may be substituted.</li> <li>If applicable, any required sampling data, a full description of the sampling<br/>methods including frequency/dates and times of sampling, equipment,<br/>locations of sampling sites.</li> </ol> |

| 3. | Locations and construction specifications of any barriers, including silt |
|----|---|
|    | curtains or diverting structures, and any associated trenching or         |
|    | anchoring.  |

| Report Type     | Violation of Compliance with Water Quality Standards Report  |
|-----------------|--|
| Report Purpose  | Notifies Los Angeles Water Board staff that a violation of compliance with water quality standards has occurred.   |
| When to Submit  | The Permittee shall report any event that causes a violation of water quality standards within three (3) working days of the noncompliance event notification to Los Angeles Water Board staff.  |
| Report Contents | The report shall include: the cause; the location shown on a map; and the period of the noncompliance including exact dates and times. If the noncompliance has not been corrected, include: the anticipated time it is expected to continue; the steps taken or planned to reduce, eliminate, and prevent reoccurrence of the noncompliance; and any monitoring results if required by Los Angeles Water Board staff. |

| Report Type     | In-Water Work and Diversions Water Quality Monitoring Report                |
|-----------------|---|
|                 |   |
|                 |   |
|                 |   |
|                 |   |
|                 |   |
|                 |   |
|                 |   |
|                 |   |
|                 |   |
|                 |   |
|                 |   |
|                 |   |
|                 |   |
| Report Purpose  | Notifies Los Angeles Water Board staff of the completion of in-water work.  |
|                 |   |
|                 |   |
|                 |   |
|                 |   |
|                 |   |
|                 |   |
|                 |   |
|                 |   |
|                 |   |
|                 |   |
| When to Submit  |   |
|                 | Within three (3) working days following the completion of in-water work.    |
|                 |   |
|                 |   |
|                 |   |
|                 |   |
|                 |   |
|                 |   |
|                 |   |
|                 | Continue reporting in accordance with the approved water quality monitoring |
|                 |   |
|                 |   |
|                 |   |
|                 |   |
|                 |   |
|                 |   |
|                 |   |
|                 |   |
|                 | plan.   |
|                 |   |
|                 |   |
|                 |   |
| Report Contents | As required by the approved water quality monitoring plan.                  |
|                 |   |
|                 |   |
|                 |   |
|                 |   |
|                 |   |
|                 |   |
|                 |   |
|                 |   |
|                 |   |

| Report Type     | Modifications to Project Report   |
|-----------------|---|
| Report Purpose  | Notifies Los Angeles Water Board staff if the Project, as described in the application materials, is altered in any way or by the imposition of subsequent permit conditions by any local, state or federal regulatory authority.                                       |
| When to Submit  | Prior to any alteration or modification of Project activities.  |
| Report Contents | A description and location of any alterations of Project activities. Identify any Project modifications that will interfere with the Permittee's compliance with the Order. Any alteration may require an Amendment, to be determined by Los Angeles Water Board staff. |

| Report Type     | Transfer of Property Ownership Report   |
|-----------------|---|
| Report Purpose  | Notifies Los Angeles Water Board staff of change in ownership of the Project or Permittee-responsible mitigation area.                                      |
| When to Submit  | At least 10 working days prior to the transfer of ownership.  |
| Report Contents | <ol> <li>A statement that the Permittee has provided the purchaser with a copy of<br/>this Order and that the purchaser understands and accepts:</li> </ol> |

|                 | <ul> <li>a. the Order's requirements and the obligation to implement them or be subject to administrative and/or civil liability for failure to do so; and</li> <li>b. responsibility for compliance with any long-term BMP<sup>1</sup> maintenance plan requirements in this Order.</li> <li>2. A statement that the Permittee has informed the purchaser to submit a written request to the Los Angeles Water Board to be named as the permittee in a revised order.</li> </ul> |
|-----------------|---|
| Report Type     | Transfer of Long-Term BMP Maintenance Report  |
| Report Purpose  | Notifies Los Angeles Water Board staff of transfer of long-term BMP maintenance responsibility.   |
| When to Submit  | At least 10 working days prior to the transfer of BMP maintenance responsibility.   |
| Report Contents | A copy of the legal document transferring maintenance responsibility of post-<br>construction BMPs.   |

<sup>&</sup>lt;sup>1</sup> Best Management Practices (BMPs) is a term used to describe a type of water pollution or environmental control.