



Los Angeles Regional Water Quality Control Board

May 7, 2019

Nathan Stockmeir Sherwood Development Company 2300 Norfield Court Thousand Oaks, CA 91361

VIA CERTIFIED MAIL RETURN RECEIPT REQUESTED No. 7008 1140 0002 8672 1007

Dear Mr. Nathan Stockmeir:

RE: CLEAN WATER ACT SECTION 401 WATER QUALITY CERTIFICATION AND ORDER FOR THE LAKE SHERWOOD TRACTS (4WQC40118108)

Enclosed please find a Clean Water Act Section 401 Water Quality Certification and Order, authorized by Los Angeles Regional Water Quality Control Board Executive Officer, Renee Purdy. This Order is issued to Nathan Stockmeir and Sherwood Development Company for Lake Sherwood Tracts. Attachments A through C of the Enclosure are also part of the Order.

This Order is issued in response to an application submitted by the Sherwood Development Company for proposed Project discharges to waters of the state, to ensure that the water quality standards for all waters of the state impacted by the Project are met. You may proceed with your Project according to the terms and conditions of the enclosed Order.

If you require further assistance, please contact Valerie Carrillo Zara by phone at (213) 576-6759 or by email at Valerie.CarrilloZara@waterboards.ca.gov

You may also contact LB Nye, Senior Environmental Scientist, by phone at (213) 576-6785 or by email at LB.Nye@waterboards.ca.gov

Sincerely

LB Nye, Senior Environmental Scientist Section 401 Certification and Wetlands Unit Los Angeles Water Quality Control Board

Enclosures (1): Order for Lake Sherwood Tracts, File No. 18-108

cc: [Via email only] (w/ enclosure):

Jessica Hitchcock Envicom Corporation

Elizabeth Payne
CWA Section 401 WQC Program
Division of Water Quality
State Water Resources Control Board

Aaron Allen U.S. Army Corps of Engineers Regulatory Division, Ventura Field Office

Brock Warmuth
California Department of Fish and Wildlife
Streambed Alteration Team
Los Alamitos Field Office

Melissa Scianni Office of Water US EPA, Region 9

Christopher Diel Assistant Field Supervisor U.S. Fish and Wildlife Service Ventura, CA





Los Angeles Regional Water Quality Control Board

CLEAN WATER ACT SECTION 401 WATER QUALITY CERTIFICATION AND ORDER

Effective Date: May 7, 2019

Place ID:

425890

Program Type: Fill/Excavation

Reg. Meas. ID:

852015

WDID:

4WQC40118108

NWP:

29

USACOE#:

2004-00293-JWM

R4 File No

18-108

Project Type: Residential

Project: Lake Sherwood Tracts

Applicant: Sherwood Development Company

Applicant Contact: Nathan Stockmeir

Sherwood Development Company

2300 Norfield Court

Thousand Oaks, CA 91361

Phone: (805)371-0234

Email: nstockmeir@sherwooddc.com

Applicant's Agent:

Travis Cullen

Envicom Corporation

4165 E Thousand Oaks Blvd, Suite. 2

Westlake Village, CA 91362 Phone: (818)879-4700

Email: tcullen@envicomcorporation.com

Water Board Staff: Valerie Carrillo Zara

Engineering Geologist

320 W 4th St #200 Los Angeles, CA 90013 Phone: (213) 576-6759

Email: Valerie.CarrilloZara@waterboards.ca.gov

Water Board Contact Person:

If you have any questions, please call Los Angeles Regional Water Quality Control Board (Los Angeles Water Board) Staff listed above or (213) 576-6600 and ask to speak with the Water Quality Certification and Wetlands Unit Program Manager.

IRMA MUÑOZ, CHAIR | RENEE PURDY, EXECUTIVE OFFICER



Reg. Meas. ID: 425890 Place ID: 852015

File No. 18-108

Table of Contents

l.	Order	3		
Н.	Public Notice	3		
III.	Project Purpose	3		
IV.	Project Description	3		
V.	Project Location	5		
VI.	Project Impact and Receiving Waters Information	5		
VII.	Description of Direct Impacts to Waters of the State	6		
VIII.	Avoidance and Minimization	6		
IX.	Compensatory Mitigation	7		
X.	California Environmental Quality Act (CEQA)	7		
XI.	Petitions for Reconsideration			
XII.	Fees Received	7		
XIII.	Conditions			
XIV.	Water Quality Certification	16		
	chment A Maps			

Attachment B

Signatory Requirements
Report and Notification Requirements Attachment C

I. Order

This Clean Water Act (CWA) section 401 Water Quality Certification action and Order (Order) is issued at the request of Sherwood Development Company (herein after Permittee) for the Project. This Order is for the purpose described in the application and supplemental information submitted by the Permittee. The application was received on October 22, 2018. The application was deemed complete on March 18, 2019.

II. Public Notice

The Los Angeles Water Board provided public notice of the application pursuant to California Code of Regulations, title 23, section 3858 from October 23, 2018 to the effective date of the Order. The Los Angeles Water Board did not receive any comments during the comment period.

III. Project Purpose

The Permittee proposes to develop residential lots on Tract 4409 in the existing community of Lake Sherwood.

IV. Project Description

The Sherwood Country Club Tract 4409 is located in the Lake Sherwood area of Ventura County, California. The Project site is bordered by the cities of Thousand Oaks, Westlake Village and Malibu. The two main water bodies on, or adjacent to, the project site are Potrero Creek and Carlisle Creek.

Nine ephemeral drainages exist on the property. Portions of seven drainages will be impacted by the project. See maps in Attachment A.

A CWA section 401 Water Quality Certification (File No 05-204) was issued to the Permittee on September 27, 2006 which authorized permanent impacts to 0.493 acres of Waters of the United States. This included impacts associated with development within Tracts 4409-2, -3, -4, -5, -6, -7, and -8. In 2008, the Permittee put the project on hold.

At this time, the Permittee intends to develop Tracts 4409-2, -3, -4, and -6 which will result in permanent impacts to 0.1729 acres of Waters. The 0.1729 acres of impact currently proposed within 4409-2, -3, -4, and -6 are consistent with the impacts that were permitted for these same phases under Water Quality Certification File No. 05-204.

Tracts 4409-2 and -4 will be developed first and are anticipated to take approximately 1 year to complete the grading impacts. On Tracts 4409-2 and -4, the Project will consist of construction of five single family home sites and associated activities located along Stafford Road.

Four drainages named 5, 6, 7, and 8 on Attachment A, page 5, will be impacted during construction on Tracts 4409-2 and -4.

Drainage 5 will have impacts to 0.039 acres/568.15 linear feet from grading of the pads for Lots 75 and 76 and a driveway. At the top of the cut slope behind Lot 76, Drainage 5 will be intercepted with an inlet structure that will collect flows and convey them through a 24-inch subterranean storm drain line that will connect with the existing storm drain line running in West Stafford Road.

Reg. Meas. ID: 425890 Place ID: 852015

File No. 18-108

Drainage 6 will have impacts to 0.0194 acres/282.32 linear feet (a small portion of these impacts will be impacted during construction of Tract 4409-6) from grading of pad for Lot 37. Drainage 6 will be intercepted with an inlet structure that will collect flows and convey them through a 24-inch subterranean storm drain line that will connect with the existing storm drain line running in West Stafford Road.

Drainage 7 will have impacts to 0.0017 acres/25.35 linear feet from grading of the pad for Lot 38 (0.0017 acres include impacts to Tract 4409-2 and -4 and Tract 4409-6 below). In the proposed condition, flows within Drainage 7 will be diverted along the west side of the grading for the pad on Lot 38 and ultimately collected with an inlet on the west side of the driveway that will connect to the existing storm drain system via a 24-inch pipe.

Drainage 8 will have impacts to 0.0019 acres/27.52 linear feet from grading of the pad for Lot 39. Flows within Drainage 8 will be diverted along the west side of the grading for the pad on Lot 39 and ultimately collected with an inlet on the west side of the driveway that would connect to the existing storm drain system via a 24-inch pipe.

Tract 4409-6 will be developed second. On Tract 4409-6, the Project will consist of development of 19 single-family residences and associated activities. Tract 4409-6 is anticipated to take approximately 12-18 months to complete.

Drainages 3, 4, 6, and 7 will be impacted during construction on Tract 4409-6.

Drainage 3 will have impacts to 0.0109 acres/287.9 linear feet from grading for the slopes and road way for Morvale Drive. Flows within Drainage 3 will be collected along the north side of Morvale Drive and conveyed south across Morvale Drive, down the fill slope and released back into the alignment of Drainage 3 onto a rip-rap energy dissipator pad.

Drainage 4 and its seven tertiary drainages will have total impacts to 0.0633 acres/2269.09 linear feet from grading of the pads for Lots 65, 66, and Morvale Drive. Flows collected from within the grading area will be conveyed through constructed drains that will release flows back into Drainage 4 onto a rip-rap energy dissipator pad.

Drainage 6 will have total impacts to 0.0194 acres/282.32 linear feet from grading for Morvale Drive and associated slopes.

Drainage 7 will have total impacts to 0.0017 acres/25.35 linear feet also from grading for Morvale Drive and associated slopes (0.0017 acres include impacts to Tract 4409-2 and -4 above and to Tract 4409-6).

Tract 4409-3 consists of one single-family residence and an access road that would connect Morvale Drive to Williamsburg Way. Tract 4409-6 will be graded before Tract 4409-3. Tract 4409-3 is also anticipated to take approximately 12-18 months to complete.

Drainage 9 will be impacted during construction on Tract 4409-3. Drainage 9 will have impacts to 0.0397 acres/540.84 linear feet from grading around Williamsburg Way, which will provide access to the pad for Lot 45. Flows within drainage 9 will be collected along the west side of the slopes for Williamsburg Way and will be conveyed via a 24-inch storm

drain pipe to the east side of the grading for Williamsburg Way and will ultimately outlet onto a rip-rap pad.

Development of the remainder of the phases within Tract 4409 that were previously permitted under Water Quality Certification File No. 05-204 are not anticipated to occur within the next 5-10 years.

The remainder of the 0.36 acres (3,206 linear feet) of Waters within Tracts 4409-2, -3, -4, and -6 that are outside of the project development footprint will be preserved under a conservation easement.

V. Project Location

<u>Latitude</u>	<u>Longitude</u>
34.122062	-118.893543
34.121934	-118.888968
34.123009	-118.886664
34.122382	-118.879118
34.123793	-118.878734
34.123235	-118.883760
34.124684	-118.888196
34.123267	-118.892306

Maps showing the Project location are found in Attachment A of this Order.

VI. Project Impact and Receiving Waters Information

The Project is located within the jurisdiction of Los Angeles Regional Water Quality Control Board. Receiving waters and groundwater potentially impacted by this Project are protected in accordance with the applicable water quality control plan (Basin Plan) for the region and other plans and policies which may be accessed online at:

http://www.waterboards.ca.gov/plans policies/. The Basin Plan includes water quality standards, which consist of existing and potential beneficial uses of waters of the state, water quality objectives to protect those uses, and the state and federal antidegradation policies.

It is the policy of the State of California that every human being has the right to safe, clean, affordable, and accessible water adequate for human consumption, cooking, and sanitary purposes. This Order promotes that policy by requiring discharges to meet contaminant levels designed to protect human health and ensure that water is safe for domestic use.

Receiving Water:

Lake Sherwood

(Hydrologic Unit Code: 180701040101)

Designated Beneficial

MUN*, GWR, NAV, REC-1, REC-2, WARM, WILD, WET

Uses:

*Conditional beneficial use

VII. Description of Direct Impacts to Waters of the State

Impacted Waters by Drainage				
Drainage Impacted Waters (acre				
DR3	0.0109			
DR4	0.0633			
DR5	0.039			
DR6	0.0194			
DR7	0.0017			
DR8	0.0019			
DR9	0.0367			
SUM	0.1729			

Total Project fill/excavation quantities for all impacts are summarized in Table 1. Permanent impacts are categorized as those resulting in a physical loss in area and also those degrading ecological condition only.

				Permanent Impact					
Aquatic Resource Type	Temporary Impact ¹			Physical Loss of Area			Degradation of Ecological Condition Only		
	Acres	CY ²	LF	Acres	CY	LF	Acres	CY	LF
Stream Channel				0.17		3,901			

VIII. Avoidance and Minimization

Water Quality Certification File No. 05-204 issued on September 27, 2006, permitted permanent impacts to 0.493 acres of Waters of the United States. This included impacts associated with development within Tracts 4409-2, -3, -4, -5, -6, -7, and -8. In 2008, Sherwood Development Company put the project on hold.

At this time, the Permittee has proposed to move forward with development of Tracts 4409-2, -3, -4, and -6 which would result in permanent impacts to 0.17 acres of Waters. Development of the remainder of the phases within Tract 4409 are not anticipated to occur within the next 5-10 years. The 0.17 acres of impact currently proposed within 4409-2, -3, -4, and -6 are generally consistent with the impacts that were permitted for these same phases under Water Quality Certification File No. 05-204.

¹ Includes only temporary direct impacts to waters of the state and does not include upland areas of temporary disturbance which could result in a discharge to waters of the state.

² Cubic Yards (CY); Linear Feet (LF)

IX. Compensatory Mitigation

The Permittee has agreed to provide compensatory mitigation for direct impacts described in section H for permanent impacts.

X. California Environmental Quality Act (CEQA)

In 1987, the County of Ventura certified a Final Environmental Impact Report (FEIR) for the Lake Sherwood/Hidden Valley Area Plan (SCH No. 85121114). In March of 1993, the County of Ventura approved a Mitigated Negative Declaration (MND) (SCH No. 92121046) which approved development of residential lots and associated infrastructure within Tract 4409, which is located within the Lake Sherwood/Hidden Valley Area Plan. In May 2005, the County of Ventura approved an Addendum to the 1993 MND, which allowed for modification of Tract 4409 to its current configuration.

XI. Petitions for Reconsideration

Any person aggrieved by this action may petition the State Water Board to reconsider this Order in accordance with California Code of Regulations, title 23, section 3867. A petition for reconsideration must be submitted in writing and received within 30 calendar days of the issuance of this Order.

XII. Fees Received

The fee amount for the proposed project has been determined as required by California Code of Regulations, title 23, sections 3833(b)(3) and 2200(a)(3), and was calculated as Fill and Excavation Discharges with the dredge and fill fee calculator.

Table 2. Record of Fees Received					
Date Received	Check No.	Amount			
October 22, 2018	4185943	\$2,256			
March 18, 2019	6008	\$207			
	4	Total: \$2,463			

XIII. Conditions

The Los Angeles Water Board has independently reviewed the record of the Project to analyze impacts to water quality and designated beneficial uses within the watersheds of the Project. In accordance with this Order, the Permittee may proceed with the Project under the following terms and conditions:

A. Authorization

Impacts to waters of the state shall not exceed quantities shown in Table 1.

B. Reporting and Notification Requirements

Requirements for the content of these reporting and notification types are detailed in Attachment C, including specifications for photo and map documentation during the

Project. Written reports and notifications must be submitted using the Reporting and Notification Cover Sheet located in Attachment C, which must be signed by the Permittee or an authorized representative.

1. Project Reporting

a. Annual Reporting: The Permittee shall submit an Annual Report each year on the anniversary of Project effective date. Annual Reporting requirements are detailed in Attachment C. Annual reporting shall continue until a Notice of Project Complete Letter is issued to the Permittee.

2. Project Status Notifications

- a. Commencement of Construction: The Permittee shall submit a Commencement of Construction Report at least seven (7) days prior to start of initial ground disturbance activities.
- b. Request for Notice of Completion of Discharges Letter: The Permittee shall submit a Request for Notice of Completion of Discharges Letter following completion of active Project construction activities, including any required restoration and permittee-responsible mitigation. This request shall be submitted to the Los Angeles Water Board staff within thirty (30) days following completion of all Project construction activities. Upon acceptance of the request, Los Angeles Water Board staff shall issue a Notice of Completion of Discharges Letter to the Permittee which will end the active discharge period and associated annual fees.
- c. Request for Notice of Project Complete Letter: The Permittee shall submit a Request for Notice of Project Complete Letter when construction and/or any post-construction monitoring is complete,³ and no further Project activities will occur. This request shall be submitted to Los Angeles Water Board staff within thirty (30) days following completion of all Project activities. Upon approval of the request, the Los Angeles Water Board staff shall issue a Notice of Project Complete Letter to the Permittee which will end the post discharge monitoring period and associated annual fees.
- **3. Conditional Notifications and Reports:** The following notifications and reports are required as appropriate.
 - a. Accidental Discharges of Hazardous Materials⁴

Following an accidental discharge of a reportable quantity of a hazardous material, sewage, or an unknown material, the following applies (Wat. Code, § 13271):

³ Completion of post-construction monitoring shall be determined by Los Angeles Water Board staff and shall be contingent on successful attainment of restoration and mitigation performance criteria.

⁴ "Hazardous material" means any material that, because of its quantity, concentration, or physical or chemical characteristics, poses a significant present or potential hazard to human health and safety or to the environment if released into the workplace or the environment. "Hazardous materials" include, but are not limited to, hazardous substances, hazardous waste, and any material that a handler or the administering agency has a reasonable basis for believing that it would be injurious to the health and safety of persons or harmful to the environment if released into the workplace or the environment. (Health & Saf. Code, § 25501.)

- i. As soon as (A) Permittee has knowledge of the discharge or noncompliance, (B) notification is possible, and (C) notification can be provided without substantially impeding cleanup or other emergency measures then:
 - first call 911 (to notify local response agency)
 - then call Office of Emergency Services (OES) State Warning Center at: (800) 852-7550 or (916) 845-8911
 - Lastly follow the required OES procedures as set forth in: http://www.caloes.ca.gov/FireRescueSite/Documents/CalOES-Spill Booklet Feb2014 FINAL BW Acc.pdf
- ii. Following notification to OES, the Permittee shall notify Los Angeles Water Board, as soon as practicable (ideally within 24 hours). Notification may be via telephone, e-mail, or delivered written notice.
- iii. Within five (5) working days of notification to the Los Angeles Water Board, the Permittee must submit an Accidental Discharge of Hazardous Material Report.
- b. Violation of Compliance with Water Quality Standards: The Permittee shall notify the Los Angeles Water Board of any event causing a violation of compliance with water quality standards. Notification may be via telephone, e-mail, or delivered written notice.
 - i. Examples of noncompliance events include: lack of any reporting in a timely manner, lack of storm water treatment following a rain event, discharges causing a visible plume in a water of the state, water contact with uncured concrete, and exceedances of limits for the analytes for *In-Water Work or Diversions* listed below.
 - ii. This notification must be followed within three (3) working days by submission of a Violation of Compliance with Water Quality Standards Report.

c. In-Water Work or Diversion

- i. If stream diversion will be necessary, the Permittee shall submit to the Los Angeles Water Board staff a Stream Diversion Plan, with a diagram and a narrative description of the method to divert the stream and associated BMPs for acceptance at least 30 days in advance of any stream diversion.
- During stream diversion, water quality monitoring shall be conducted.
 Requirements for water quality monitoring are below.
- iii. The Permittee shall notify the Los Angeles Water Board at least forty-eight (48) hours prior to initiating work in water or stream diversions. Notification may be via telephone, e-mail, or delivered written notice.
- iv. Within three (3) working days following completion of work in water or stream diversions, an In-Water Work/Diversions Water Quality Monitoring Report must be submitted to Los Angeles Water Board staff.

d. Modifications to Project

Project modifications may require an amendment of this Order. The Permittee shall give advance notice to Los Angeles Water Board staff if Project implementation as described in the application materials is altered in any way or by the imposition of subsequent permit conditions by any local, state or federal regulatory authority by submitting a Modifications to Project Report. The Permittee shall inform Los Angeles Water Board staff of any Project modifications that will interfere with the Permittee's compliance with this Order.

- **e.** Transfer of Property Ownership: This Order is not transferable in its entirety or in part to any person or organization except after notice to the Los Angeles Water Board in accordance with the following terms:
 - i. The Permittee must notify the Los Angeles Water Board of any change in ownership or interest in ownership of the Project area by submitting a Transfer of Property Ownership Report. The Permittee and purchaser must sign and date the notification and provide such notification to the Los Angeles Water Board at least 10 days prior to the transfer of ownership.
 - ii. Until such time as this Order has been modified to name the purchaser as the permittee, the Permittee shall continue to be responsible for all requirements set forth in this Order.
- f. Transfer of Long-Term BMP Maintenance: If maintenance responsibility for post-construction BMPs such as debris basins is legally transferred, the Permittee must submit to the Los Angeles Water Board a copy of such documentation and must provide the transferee with a copy of a long-term BMP maintenance plan that complies with manufacturer or designer specifications. The Permittee must provide such notification to the Los Angeles Water Board with a Transfer of Long-Term BMP Maintenance Report at least 10 days prior to the transfer of BMP maintenance responsibility.

C. Water Quality Monitoring

- 1. **General:** If surface water is present, continuous visual surface water monitoring shall be conducted to detect accidental discharge of construction related pollutants (e.g. oil and grease, turbidity plume, or uncured concrete).
- 2. Accidental Discharges/Noncompliance: Upon occurrence of an accidental discharge of hazardous materials or a violation of compliance with a water quality standard, Los Angeles Water Board staff may require water quality monitoring based on the discharge constituents and/or related water quality objectives and beneficial uses.

3. In-Water Work or Diversions:

During planned work in water or stream diversions any discharge(s) to waters of the state shall conform to the following water quality standards:

a. Oil and Grease. Waters shall not contain oils, greases, waxes or other materials in concentrations that result in a visible film or coating on the surface of the water or on objects in the water, that cause nuisance, or that otherwise adversely affect beneficial uses.

b. Dissolved Oxygen. No single determination shall be less than 5.0 mg/L, except when natural conditions cause lesser concentrations. The dissolved oxygen content of all surface waters designated as WARM shall not be depressed below 5 mg/L as a result of waste discharges.

- c. pH. The pH of inland surface waters shall not be depressed below 6.5 or raised above 8.5 as a result of waste discharges. Ambient pH levels shall not be changed more than 0.5 units from natural conditions as a result of waste discharge.
- **d.** Turbidity. Downstream TSS shall be maintained at ambient levels. Where natural turbidity is between 0 and 50 Nephelometric Turbidity Units (NTU), increases shall not exceed 20%. Where natural turbidity is greater than 50 NTU, increases shall not exceed 10%.

Sampling shall be conducted in accordance with Table 3 sampling parameters.5

Table 3: Sample Type and Frequency Requirements						
Parameter	Unit of Measurement	Type of Sample	Minimum Frequency			
Oil and Grease	N/A	Visual	Continuous			
Dissolved Oxygen	mg/L & % saturation	Grab	Daily for the first week, weekly, thereafter			
рН	Standard Units	Grab	Daily for the first week, weekly, thereafter			
Turbidity	NTU	Grab	Daily for the first week, weekly, thereafter			
Temperature	°F (or as °C)	Grab	Daily for the first week, weekly, thereafter			

Baseline sampling shall be conducted at least at one location within the project boundary for each drainage. All other sampling shall take place at a minimum of two locations. In streams or flowing water the sample locations shall be upstream and downstream. Results of the analyses shall be submitted to this Regional Board by the 15th day of each subsequent sampling month. A map or drawing indicating the locations of sampling points shall be included with each submittal. A summary of results shall discuss the analysis. Every measurement not meeting the compliance limits shall be accompanied by an explanation, the actions taken to correct the degradation to waters, and addressed in *Violation of Compliance with Water Quality Standards* reporting above.

⁵ Pollutants shall be analyzed using the analytical methods described in 40 Code of Federal Regulations Part 136; where no methods are specified for a given pollutant, the method shall be approved by Los Angeles Water Board staff. Grab samples shall be taken between the surface and mid-depth and not be collected at the same time each day to get a complete representation of variations in the receiving water. A hand-held field meter may be used, provided the meter utilizes a U.S. EPA-approved algorithm/method and is calibrated and maintained in accordance with the manufacturer's instructions. A calibration and maintenance log for each meter used for monitoring shall be maintained onsite.

- 1. This Order is subject to modification or revocation upon administrative or judicial review, including review and amendment pursuant to Water Code section 13330, and California Code of Regulations, title 23, chapter 28, Article 6 commencing with sections 3867-3869, inclusive. Additionally, the Los Angeles Water Board reserves the right to suspend, cancel, or modify and reissue this Order, after providing notice to the Permittee, if the Los Angeles Water Board determines that: the Project fails to comply with any of the conditions of this Order; or, when necessary to implement any new or revised water quality standards and implementation plans adopted or approved pursuant to the Porter-Cologne Water Quality Control Act (Wat. Code, § 13000 et seq.) or federal Clean Water Act section 303 (33 U.S.C. § 1313). For purposes of Clean Water Act section 401(d), the condition constitutes a limitation necessary to assure compliance with water quality standards and appropriate requirements of state law.
- 2. This Order is not intended and shall not be construed to apply to any activity involving a hydroelectric facility requiring a Federal Energy Regulatory Commission (FERC) license or an amendment to a FERC license, unless the pertinent certification application was filed pursuant to subsection 3855(b) of chapter 28, title 23 of the California Code of Regulations, and that application specifically identified that a FERC license or amendment to a FERC license for a hydroelectric facility was being sought.
- 3. This Order is conditioned upon total payment of any fee required under title 23 of the California Code of Regulations and owed by the Permittee.
- 4. In the event of any violation or threatened violation of the conditions of this Order, the violation or threatened violation shall be subject to any remedies, penalties, process, or sanctions as provided for under state and federal law. For purposes of Clean Water Act, section 401(d), the applicability of any state law authorizing remedies, penalties, processes, or sanctions for the violation or threatened violation constitutes a limitation necessary to assure compliance with the water quality standards and other pertinent requirements incorporated into this Order.

E. General Compliance

- 1. Failure to comply with any condition of this Order shall constitute a violation of the Porter-Cologne Water Quality Control Act and the Clean Water Act. The Permittee and/or discharger may then be subject to administrative and/or civil liability pursuant to Water Code section 13385.
- 2. Permitted actions must not cause a violation of any applicable water quality standards, including impairment of designated beneficial uses for receiving waters as adopted in the Basin Plans by any applicable Los Angeles Water Board or any applicable State Water Board (collectively Water Boards) water quality control plan or policy. The source of any such discharge must be eliminated as soon as practicable.
- 3. In response to a suspected violation of any condition of this Order, the Los Angeles Water Board may require the holder of this Order to furnish, under penalty of perjury, any technical or monitoring reports the Water Boards deem appropriate, provide that the burden, including costs, of the reports shall bear a reasonable relationship to the need for the reports and the benefits to be obtained from the reports. The additional monitoring requirements ensure that permitted discharges and activities comport with

any applicable effluent limitations, water quality standards, and/or other appropriate requirement of state law.

- **4.** The Permittee must, at all times, fully comply with engineering plans, specifications, and technical reports submitted to support this Order; and all subsequent submittals required as part of this Order. The conditions within this Order and Attachments supersede conflicting provisions within Permittee submittals.
- 5. This Order and all of its conditions contained herein continue to have full force and effect regardless of the expiration or revocation of any federal license or permit issued for the Project. For purposes of Clean Water Act, section 401(d), this condition constitutes a limitation necessary to assure compliance with the water quality standards and other pertinent requirements of state law.
- 6. Construction General Permit Requirement: If enrolled, the Permittee shall maintain compliance with conditions described in, and required by, NPDES General Permit for Storm Water Discharges Associated with Construction and Land Disturbance Activities (Order No. 2009-009-DWQ and NPDES No. CAS 000002 as amended by Order No. 2010-0014-DWQ, Order No. 2012-0006-DWQ, and any amendments thereto) (General Construction Permit).

F. Administrative

- 1. Signatory requirements for all document submittals required by this Order are presented in Attachment B of this Order.
- 2. This Order does not authorize any act which results in the taking of a threatened, endangered or candidate species or any act, which is now prohibited, or becomes prohibited in the future, under either the California Endangered Species Act (Fish & G. Code, §§ 2050-2097) or the federal Endangered Species Act (16 U.S.C. §§ 1531-1544). If a "take" will result from any act authorized under this Order held by the Permittee, the Permittee must obtain authorization for the take prior to any construction or operation of the portion of the Project that may result in a take. The Permittee is responsible for meeting all requirements of the applicable endangered species act for the Project authorized under this Order.
- 3. The Permittee shall grant Los Angeles Water Board staff, or an authorized representative (including an authorized contractor acting as a Water Board representative), upon presentation of credentials and other documents as may be required by law, permission to:
 - **a.** Enter upon the Project or compensatory mitigation site(s) premises where a regulated facility or activity is located or conducted, or where records are kept.
 - **b.** Have access to and copy any records that are kept and are relevant to the Project or the requirements of this Order.
 - **c.** Inspect any facilities, equipment (including monitoring and control equipment), practices, or operations regulated or required under this Order.
 - d. Sample or monitor for the purposes of assuring Order compliance.

site for the duration of this Order. The Permittee shall be responsible for work conducted by its consultants, contractors, and any subcontractors.

- **5.** A copy of this Order must be available at the Project site(s) during construction for review by site personnel and agencies. All personnel performing work on the Project shall be familiar with the content of this Order and its posted location at the Project site.
- 6. Lake and Streambed Alteration Agreement The Permittee shall submit a signed copy of the Department of Fish and Wildlife's lake and streambed alteration agreement to the Los Angeles Water Board immediately upon execution and prior to any discharge to waters of the state.
- 7. This Order shall expire **five (5) years** from date of this Order. The Applicant shall submit a complete application at least 90 days prior to termination of this Order if renewal is requested.

G. Best Management Practices

- 1. Good Site Management "Housekeeping"
- Impacted areas will be restored and re-vegetated as quickly as possible.
- The amount of disturbed areas will be minimized.
- Runoff from upstream drainages will be diverted by using earth dikes, temporary drains, and slope drains.
- Velocity will be reduced through outlet protection, check dams, and slope roughening/terracing.
- Dust control measures, such as sand fences and watering, will be implemented.
- All disturbed areas will be stabilized with blankets, reinforced channel liners, soil cement, fiber matrices, geotextiles, and/or other erosion resistant soil coverings or treatments.
- Construction entrances and exits will be stabilized with aggregate underdrain using filter cloth or another comparable method.
- Sediment control Best Management Practices will be placed at appropriate locations along the site perimeter and at all operational internal inlets to the storm drain system at all times during the rainy season. Sediment control Best Management Practices may include filtration devices and barriers, such as fiber rolls, silt fence, straw bale barriers, and gravel inlet filters, and/or with settling devices, such as sediment traps or basins.
- By October 1st of each year, a separate erosion control plan for construction activities shall be submitted to the local municipality describing the erosion control measures that will be implemented during the rainy season (October 1 through April 15).
- Water containing mud, silt, or other pollutants from construction activities shall not be allowed to enter a flowing stream or be placed in locations that may be subject to normal storm flows during periods when storm flows can reasonably be expected to occur.

 Silt settling basins, installed during the construction process, shall be located away from areas of ponded or flowing water to prevent discolored, silt-bearing water from reaching areas of ponded or flowing water during normal flow regimes.

The applicant shall use best efforts to ensure that no debris, bark, slash sawdust, rubbish, cement or concrete or washing thereof, oil, petroleum products, or other organic material from any construction, or associate activity of whatever nature, shall be allowed to enter into, or be placed where it may be washed by rainfall or runoff into, watercourses included in the permit, When construction operations are completed, any excess materials or debris shall be removed from the work area

2. Storm Water

The project shall comply with the local regulations associated with the Los Angeles Water Board's Municipal Stormwater Permit issued to Ventura County and co-permittees under NPDES No. CAS004002 and Waste Discharge Requirements Order No. R4-2010-0108 or subsequent order.

If not enrolled in the General Construction Permit, the Permittee shall develop and implement a site-specific Storm Water Pollution Prevention Plan (SWPPP) and a Rain Event Action Plan (REAP) as described in the General Construction Permit.

H. Compensatory Mitigation for Permanent Impacts⁶ Purchase of Mitigation Credits by Permittee for Compensatory Mitigation

The Permittee entered into an In-Lieu Fee Mitigation Agreement with the Mountains Restoration Trust to mitigate for 0.76 acres of permanent impact at a 4:1 ratio and 0.21 acres of temporary impact at a 3:1 ratio. Therefore, in total, 3.67 acres were purchased by the Permittee to mitigate project impacts to waters. This certification requires only a portion of those mitigation credits.

The proposed project will impact 0.17 acres of waters. Mitigating those impacts at a 4:1 ratio will require 0.68 acres of compensatory mitigation. As the Permittee previously provided in-lieu fees to the Mountains Restoration Trust for the preservation of 3.67 acres of riparian habitat, 2.99 acres of the prior-purchased mitigation credits remain and may be applied toward future required mitigation for the remainder of the impacts within Tract 4409 as originally intended in the in-lieu fee agreements with the Mountains Restoration Trust.

2. Total Required Compensatory Mitigation

- a. The Permittee is required to provide compensatory mitigation for the authorized permanent impact to Stream Channel by rehabilitation at a minimum 4:1 area replacement ratio (0.68 acres).
- **b.** Total required Project compensatory mitigation information for permanent physical loss of area, ecological degradation and temporal loss is summarized in Table 4.

⁶ Compensatory Mitigation is for permanent physical loss and permanent ecological degradation of a water of the state.

Reg. Meas. ID: 425890 Place ID: 852015

File No. 18-108

Table 4: Re		roject C	ompensat	ory Mitigat		ity thod ⁸		
Aquatic Resource Type	Comp Mit. Type ⁷	Mit. Units	Est.	Re-est.	Reh.	Enh.	Pres.	Unknown
Stream Channel	MB	Acres			0.68			

XIV. Water Quality Certification

I hereby issue the Order for the Lake Sherwood Tracts, (4WQC40118108) certifying that as long as all of the conditions listed in this Order are met, any discharge from the referenced Project will comply with the applicable provisions of Clean Water Act sections 301 (Effluent Limitations), 302 (Water Quality Related Effluent Limitations), 303 (Water Quality Standards and Implementation Plans), 306 (National Standards of Performance), and 307 (Toxic and Pretreatment Effluent Standards).

This discharge is also regulated pursuant to State Water Board Water Quality Order No. 2003-0017-DWQ which authorizes this Order to serve as Waste Discharge Requirements pursuant to the Porter-Cologne Water Quality Control Act (Wat. Code, § 13000 et seq.).

Except insofar as may be modified by any preceding conditions, all Order actions are contingent on: (a) the discharge being limited and all proposed mitigation being completed in strict compliance with the conditions of this Order and the attachments to this Order; and, (b) compliance with all applicable requirements of Statewide Water Quality Control Plans and Policies, the Regional Water Boards' Water Quality Control Plans and Policies.

Renée Purdy

Executive Officer

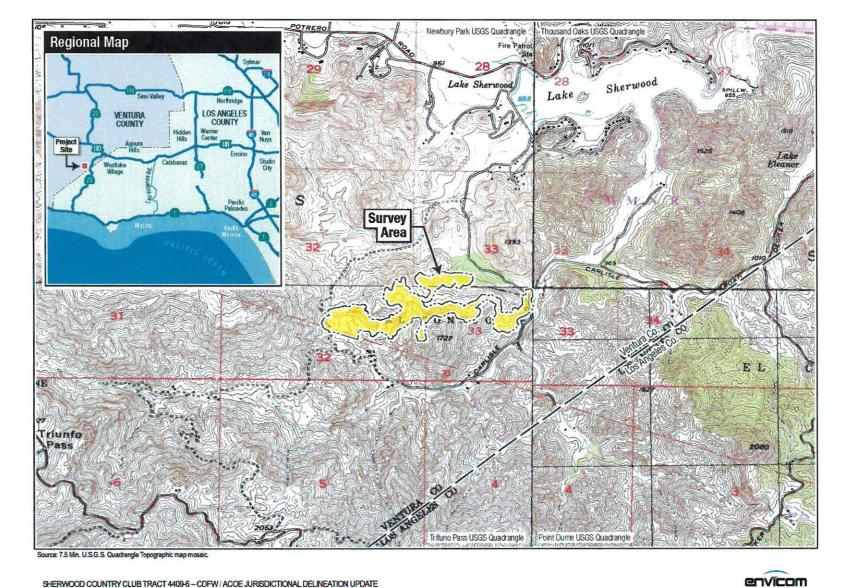
Los Angeles Water Quality Control Board

5/7/19 Date

⁷ Compensatory mitigation type may be: In-Lieu-Fee (ILF); Mitigation Bank (MB); Permittee-Responsible (PR)

⁸ Methods: establishment (Est.), reestablishment (Re-est.), rehabilitation (Reh.), enhancement (Enh.), preservation (Pres.). Unknown applies to advance credits with an unknown method and or location.





SHERWOOD COUNTRY CLUB TRACT 44096 -- CDFW / ACOE JURISDICTIONAL DELINEATION UPDATE

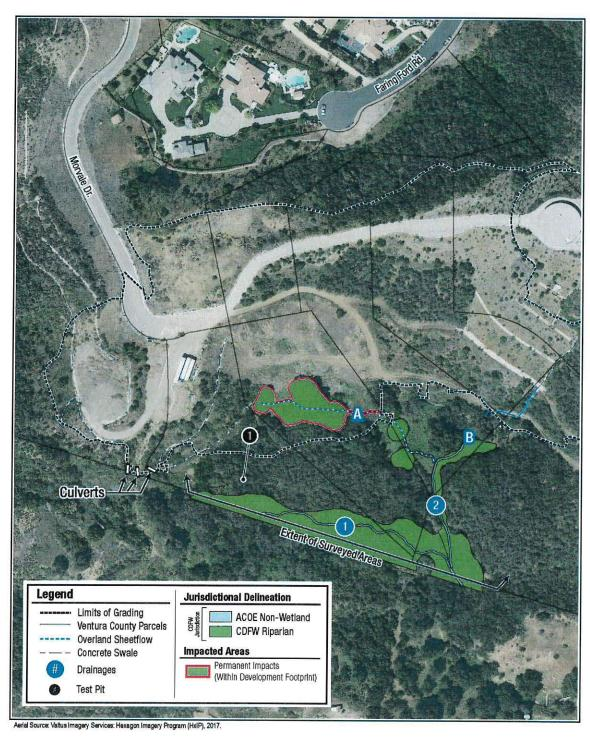
USGS Regional Project Location





Aerial of the Survey Area and Photo Location Map

File No: 18-108



LAKE SHERWOOD TRACT 4409-2, -3, -4, & -6 - CDPW/ACCE JURISDICTIONAL DELINEATION UPDATE

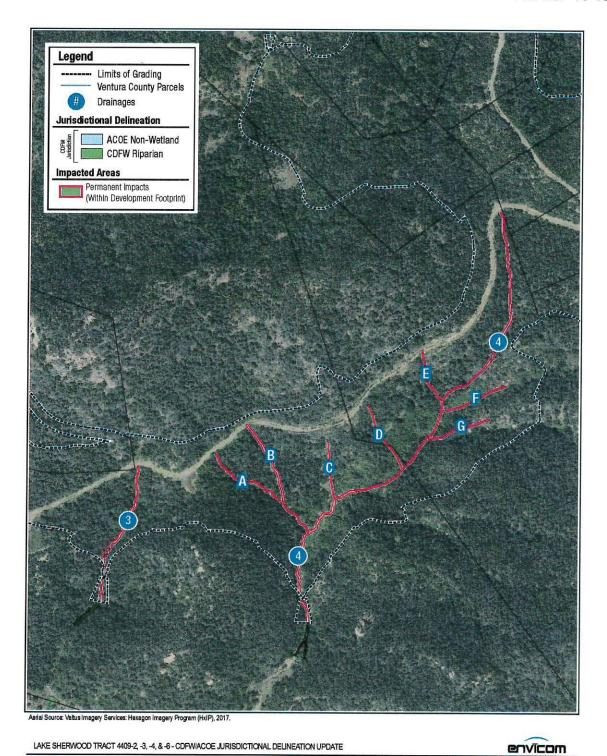
Jurisdictional Delineation Impacts Map

<u>envicom</u>





File No: 18-108



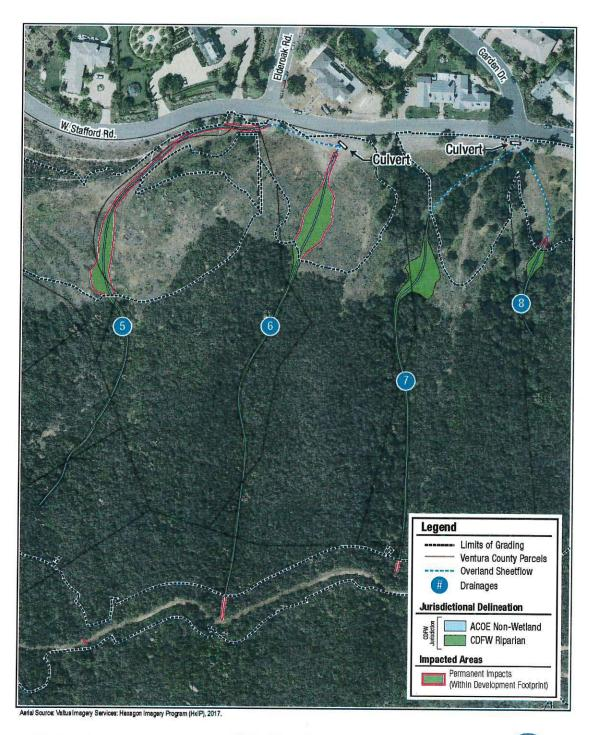
Jurisdictional Delineation Impacts Map







File No: 18-108



LAKE SHERWOOD TRACT 4409-2, -3, -4, &-6 - CDFW/ACOE JURISDICTIONAL DELINEATION UPDATE

envicom

Place ID: 852015 File No: 18-108



LAKE SHERWOOD TRACT 4409-2, -3, -4, & -6 - CDFW/ACOE JURISDICTIONAL DELINEATION UPDATE

envicom

Jurisdictional Delineation Impacts Map







Regulatory Measure ID: 425890

Place ID: 852015 File No: 18-108

SIGNATORY REQUIREMENTS

All Documents Submitted In Compliance With This Order Shall Meet The Following Signatory Requirements:

- 1. All applications, reports, or information submitted to the Los Angeles Water Quality Control Board (Los Angeles Water Board) must be signed and certified as follows:
 - For a corporation, by a responsible corporate officer of at least the level of vice-president.
 - b) For a partnership or sole proprietorship, by a general partner or proprietor, respectively.
 - c) For a municipality, or a state, federal, or other public agency, by either a principal executive officer or ranking elected official.
- 2. A duly authorized representative of a person designated in items 1.a through 1.c above may sign documents if:
 - a) The authorization is made in writing by a person described in items 1.a through 1.c above.
 - b) The authorization specifies either an individual or position having responsibility for the overall operation of the regulated activity.
 - c) The written authorization is submitted to the Los Angeles Water Board Staff Contact prior to submitting any documents listed in item 1 above.
- 3. Any person signing a document under this section shall make the following certification:

"I certify under penalty of law that I have personally examined and am familiar with the information submitted in this document and all attachments and that, based on my inquiry of those individuals immediately responsible for obtaining the information, I believe that the information is true, accurate, and complete. I am aware that there are significant penalties for submitting false information, including the possibility of fine and imprisonment."

Copies of this Form

Include a copy of the Project specific Cover Sheet below with your report: please retain a copy for your records.

Report Submittal Instructions

- 1. Check the box on the Report and Notification Cover Sheet next to the report or notification you are submitting.
 - Part A (Annual Report): This report will be submitted annually from the anniversary of Project effective date until a Notice of Project Complete Letter is issued.
 - Part B (Project Status Notifications): Used to notify the Los Angeles Water Board of the status of the Project schedule that may affect Project billing.
 - Part C (Conditional Notifications and Reports): Required on a case by case basis for accidental
 discharges of hazardous materials, violation of compliance with water quality standards,
 notification of in-water work, or other reports.
- 2. Sign the Report and Notification Cover Sheet and attach all information requested for the Report Type.
- 3. Electronic Report Submittal Instructions:
 - Submit signed Report and Notification Cover Sheet and required information via email to: Valerie.CarrilloZara@waterboards.ca.gov
 - Include in the subject line of the email:

Subject: ATTN: Valerie Carrillo Zara; File No: 18-108, Reg. Measure ID: 425890 Report

Definition of Reporting Terms

- 1. Active Discharge Period: The active discharge period begins with the effective date of this Order and ends on the date that the Permittee receives a Notice of Completion of Discharges Letter or, if no post-construction monitoring is required, a Notice of Project Complete Letter. The Active Discharge Period includes all elements of the Project including site construction and restoration, and any Permittee responsible compensatory mitigation construction.
- 2. Request for Notice of Completion of Discharges Letter: This request by the Permittee to the Los Angeles Water Board staff pertains to projects that have post construction monitoring requirements, e.g. if site restoration was required to be monitored for 5 years following construction. Los Angeles Water Board staff will review the request and send a Completion of Discharges Letter to the Permittee upon approval. This letter will initiate the post-discharge monitoring period and a change in fees from the annual active discharge fee to the annual post-discharge monitoring fee.

- 3. Request for Notice of Project Complete Letter: This request by the Permittee to the Los Angeles Water Board staff pertains to projects that either have completed post-construction monitoring and achieved performance standards or have no post-construction monitoring requirements, and no further Project activities are planned. Los Angeles Water Board staff will review the request and send a Project Complete Letter to the Permittee upon approval. Termination of annual invoicing of fees will correspond with the date of this letter.
- 4. <u>Post-Discharge Monitoring Period:</u> The post-discharge monitoring period begins on the date of the Notice of Completion of Discharges Letter and ends on the date of the Notice of Project Complete Letter issued by the Los Angeles Water Board staff. The Post-Discharge Monitoring Period includes continued water quality monitoring or compensatory mitigation monitoring.
- 5. Effective Date: Date of Order issuance.

Map/Photo Documentation Information

When submitting maps or photos, please use the following formats.

1. Map Format Information:

Preferred map formats of at least 1:24000 (1" = 2000') detail (listed in order of preference):

- GIS shapefiles: The shapefiles must depict the boundaries of all project areas and extent of aquatic resources impacted. Each shape should be attributed with the extent/type of aquatic resources impacted. Features and boundaries should be accurate to within 33 feet (10 meters). Identify datum/projection used and if possible, provide map with a North American Datum of 1983 (NAD38) in the California Teale Albers projection in feet.
- Google KML files saved from Google Maps: My Maps or Google Earth Pro. Maps must show the boundaries of all project areas and extent/type of aquatic resources impacted. Include URL(s) of maps. If this format is used include a spreadsheet with the object ID and attributed with the extent/type of aquatic resources impacted.
- Other electronic format (CAD or illustration format) that provides a context for location (inclusion
 of landmarks, known structures, geographic coordinates, or USGS DRG or DOQQ). Maps must
 show the boundaries of all project areas and extent/type of aquatic resources impacted. If this
 format is used include a spreadsheet with the object ID and attributed with the extent/type of
 aquatic resources impacted.
- Aquatic resource maps marked on paper USGS 7.5 minute topographic maps or Digital
 Orthophoto Quarter Quads (DOQQ) printouts. Maps must show the boundaries of all project
 areas and extent/type of aquatic resources impacted. If this format is used include a spreadsheet
 with the object ID and attributed with the extent/type of aquatic resources impacted.
- 2. <u>Photo-Documentation:</u> Include a unique identifier, date stamp, written description of photo details, and latitude/longitude (in decimal degrees) or map indicating location of photo. Successive photos should be taken from the same vantage point to compare pre/post construction conditions.

	REPORT AND NOTII	FICATION C	OVER SHEET	
Project:	Lake Sherwood Tracts			
Permittee:	Nathan Stockmeir			
Reg. Meas. ID:	425890	Place ID:	852015	File No: 18-108

Report Type Submitted					
	Part A – Project Reporting				
Report Type	□ Annual Report				
	Part B - Project Status Notifications				
Report Type	□ Commencement of Construction				
Report Type	☐ Request for Notice of Completion of Discharges Letter				
Report Type	☐ Request for Notice of Project Complete Letter				
	Part C - Conditional Notifications and Reports				
Report Type	☐ Accidental Discharge of Hazardous Material Report				
Report Type	☐ Violation of Compliance with Water Quality Standards Report				
Report Type	☐ In-Water Work/Diversions Water Quality Monitoring Report				
Report Type	☐ Modifications to Project Report				
Report Type	☐ Transfer of Property Ownership Report				

Print Name ¹	Affiliation and Job Title
Signature	Date
	•.
¹STATEMENT OF AUTHORIZATION (includance) I hereby authorize submittal of this report, and to furnish upon resubmittal.	to act in my behalf as my representative in the equest, supplemental information in support of this
· · · · · · · · · · · · · · · · · · ·	
Permittee's Signature	Date
*This Report and Notification Cover Sheet mus representative and included with all written su	st be signed by the Permittee or a duly authorized bmittals.
Pa	ge 4 of 9

Part A – Project Reporting

Report Type	Annual Report
Report Purpose	Notify the Los Angeles Water Board staff of Project status during both the active discharge and post-discharge monitoring periods.
When to Submit	Annual reports shall be submitted each year on the anniversary of Project effective date. Annual reports shall continue until a Notice of Project Complete Letter is issued to the Permittee.
Report Contents	The contents of the annual report shall include the topics indicated below for each project period. Report contents are outlined in Annual Report Topics below.
	During the Active Discharge Period
	Topic 1: Construction Summary
	Topic 2: Mitigation for Temporary Impacts Status
	Topic 3: Compensatory Mitigation for Permanent Impacts Status
	During the Post-Discharge Monitoring Period
	Topic 2: Mitigation for Temporary Impacts Status
	Topic 3: Compensatory Mitigation for Permanent Impacts Status
	Annual Report Topics (1-3)
Annual Report Topic 1	Construction Summary
When to Submit	With the annual report during the Active Discharge Period.
Report Contents	 Project progress and schedule including initial ground disturbance, site clearing and grubbing, road construction, site construction, and the implementation status of construction storm water best management practices (BMPs). If construction has not started, provide estimated start date and reasons for delay. Color photos, pre-project and current. Map showing general Project progress. If applicable: Summary of any conditional reports sent during the year such as "Accidental Discharge of Hazardous Material Report" or "Accidental Discharge of Hazardous Material Report" Copies of revised permits from other agencies Compilation of all water quality monitoring results for the year in a spreadsheet format.
Annual Report Topic 2	Mitigation for Temporary Impacts Status
When to Submit	With the annual report during both the Active Discharge Period and Post-Discharge Monitoring Period.

Report Contents	*If not applicable report N/A.
	 Planned date of initiation and map showing locations of mitigation for temporary impacts to waters of the state and all upland areas of temporary disturbance which could result in a discharge to waters of the state. If mitigation for temporary impacts has already commenced, provide a map and information concerning attainment of mitigation success.
Annual Report Topic 3	Compensatory Mitigation for Permanent Impacts Status
When to Submit	With the annual report during both the Active Discharge Period and Post- Discharge Monitoring Period.
Report Contents	*If not applicable report N/A.
	 Part A. Permittee Responsible Planned date of initiation of compensatory mitigation site installation. If installation is in progress, a map of what has been completed to date. If the compensatory mitigation site has been installed, provide a final map and information concerning attainment of performance standards contained in the compensatory mitigation plan. Part B. Mitigation Bank or In-Lieu Fee Status or proof of purchase of credit types and quantities. Include the name of bank/ILF Program and contact information. If ILF, location of project and type if known.

Part B – Project Status Notifications

Report Type	Commencement of Construction
Report Purpose	Notify Los Angeles Water Board staff prior to the start of construction.
When to Submit	Must be received at least seven (7) days prior to start of initial ground disturbance activities.
Report Contents	 Date of commencement of construction. Anticipated date when discharges to waters of the state will occur. Project schedule milestones including a schedule for onsite compensatory mitigation, if applicable.

Report Type	, , , , , , , , , , , , , , , , , , , ,	Request for Notice of Completion of Discharges Letter
Report Purpose		Notify Los Angeles Water Board staff that post-construction monitoring is
		required and that active Project construction, including any mitigation and
		permittee responsible compensatory mitigation, is complete.
When to Submit		Must be received by Los Angeles Water Board staff within thirty (30) days
	. *	following completion of all Project construction activities.
Report Contents		 Pre- and post-photo documentation of all Project activity sites where the discharge of dredge and/or fill/excavation was authorized.

2.	An updated monitoring schedule for mitigation for temporary impacts to
	waters of the state and permittee responsible compensatory mitigation
	during the post-discharge monitoring period, if applicable.

Report Type	Request for Notice of Project Complete Letter
Report Purpose	Notify Los Angeles Water Board staff that construction and/or any post- construction monitoring is complete, or is not required, and no further Project activity is planned.
When to Submit	Must be received by Los Angeles Water Board staff within thirty (30) days following completion of all Project activities.
Report Contents	 Part A: Mitigation for Temporary Impacts 1. A report establishing that areas of temporary impacts to waters of the state, and upland areas of temporary disturbance which could result in a discharge to waters of the state, have been successfully restored and all identified success criteria have been met. Pre- and post-photo documentation of all restoration sites.
	 Part B: Permittee Responsible Compensatory Mitigation A report establishing that the performance standards outlined in the compensatory mitigation plan have been met. Status on the implementation of the long-term maintenance and management plan and funding of endowment. Pre- and post-photo documentation of all compensatory mitigation sites. Final maps of all compensatory mitigation areas (including buffers).
	 Part C: Post-Construction Storm Water BMPs 6. Date of storm water permit Notice of Termination(s), if applicable. 7. Report status and functionality of all post-construction BMPs.

Part C – Conditional Notifications and Reports

Report Type	Accidental Discharge of Hazardous Material Report
Report Purpose	Notifies Los Angeles Water Board staff that an accidental discharge of hazardous material has occurred.
When to Submit	Within five (5) working days following the date of an accidental discharge. Continue reporting as required by Los Angeles Water Board staff.
Report Contents	 The report shall include the OES Incident/Assessment Form, a full description and map of the accidental discharge incident (i.e. location, time and date, source, discharge constituent and quantity, aerial extent, and photo documentation). If applicable, the OES Written Follow-Up Report may be substituted. If applicable, any required sampling data, a full description of the sampling methods including frequency/dates and times of sampling, equipment, locations of sampling sites.

3. Locations and construction specifications of any barriers, including silt
curtains or diverting structures, and any associated trenching or
anchoring.

Report Type	Violation of Compliance with Water Quality Standards Report
Report Purpose	Notifies Los Angeles Water Board staff that a violation of compliance with water quality standards has occurred.
When to Submit	The Permittee shall report any event that causes a violation of water quality standards within three (3) working days of the noncompliance event notification to Los Angeles Water Board staff.
Report Contents	The report shall include: the cause; the location shown on a map; and the period of the noncompliance including exact dates and times. If the noncompliance has not been corrected, include: the anticipated time it is expected to continue; the steps taken or planned to reduce, eliminate, and prevent reoccurrence of the noncompliance; and any monitoring results if required by Los Angeles Water Board staff.

Report Type	In-Water Work and Diversions Water Quality Monitoring Report
Report Purpose	Notifies Los Angeles Water Board staff of the completion of in-water work.
When to Submit	Within three (3) working days following the completion of in-water work. Continue reporting in accordance with the approved water quality monitoring plan.
Report Contents	As required by the approved water quality monitoring plan.

Report Type	Modifications to Project Report
Report Purpose	Notifies Los Angeles Water Board staff if the Project, as described in the application materials, is altered in any way or by the imposition of subsequent permit conditions by any local, state or federal regulatory authority.
When to Submit	Prior to any alteration or modification of Project activities.
Report Contents	A description and location of any alterations of Project activities. Identify any Project modifications that will interfere with the Permittee's compliance with the Order. Any alteration may require an Amendment, to be determined by Los Angeles Water Board staff.

Report Type	Transfer of Property Ownership Report
Report Purpose	Notifies Los Angeles Water Board staff of change in ownership of the Project or Permittee-responsible mitigation area.
When to Submit	At least 10 working days prior to the transfer of ownership.
Report Contents	 A statement that the Permittee has provided the purchaser with a copy of this Order and that the purchaser understands and accepts: a. the Order's requirements and the obligation to implement them or be subject to administrative and/or civil liability for failure to do so; and

	 b. responsibility for compliance with any long-term BMP¹ maintenance plan requirements in this Order. 2. A statement that the Permittee has informed the purchaser to submit a written request to the Los Angeles Water Board to be named as the permittee in a revised order.
Report Type	Transfer of Long-Term BMP Maintenance Report
Report Purpose	Notifies Los Angeles Water Board staff of transfer of long-term BMP maintenance responsibility.
When to Submit	At least 10 working days prior to the transfer of BMP maintenance responsibility.
Report Contents	A copy of the legal document transferring maintenance responsibility of post-construction BMPs.

¹ Best Management Practices (BMPs) is a term used to describe a type of water pollution or environmental control.