Individual Form Reporting Year 2016 - 2017

# City of Glendale Alternate Compliance Plan

December 15, 2017

# Los Angeles River Watershed Trash TMDL Prepared Pursuant to Resolution No. R15-006



# **Resolution No. R15-006**

#### City of Glendale

# Executive Summary

This Alternate Compliance Plan has been prepared with specific application to the California Regional Board, Los Angeles Region Resolution R15-006, commonly referred to as the Los Angeles River Trash TMDL Amendment.

As documented in reports annually submitted to the Regional Board, Glendale has demonstrated continued compliance with the Trash TMDL (R07-12) since the original effective date in 2008. The Trash TMDL Amendment, adopted in 2015, provides Los Angeles River MS4 permittees with several options to demonstrate compliance with the final WLA. As described in this Report, Glendale has achieved compliance for the reporting year in accordance with the Amendment.

# Background

The Los Angeles Regional Water Quality Control Board (RWQCB) approved the Trash TMDL for the Los Angeles River watershed on September 19, 2001. This TMDL was subsequently rescinded on July 17, 2006. On September 3, 2008 the current Trash TMDL (Resolution 07-012) became effective. This TMDL established a nine-year schedule for reducing trash discharges from sources along the Los Angeles River to meet the numeric target of zero discharged by September 30, 2016.

An Amendment to the Trash TMDL (Resolution No. 15-006) was approved by the Regional Board on June 11, 2016, and was subsequently approved by the State Water Resources Control Board on November 17, 2015, and the USEPA on June 30, 2016. This Amendment provides five approaches for permittees subject to this TMDL to demonstrate compliance with the final zero trash waste load allocation (WLA). These approaches are:

- 1. 100% of all conveyances discharging to the Los Angeles River are retrofitted with trash "full capture" systems (FCSs).
- 2. 98% of all catch basins within the agency's jurisdictional land area in the watershed are retrofitted with FCSs<sup>1</sup>. This approach requires a report on the technical infeasibility for the remaining catch basins and a report documenting partial capture devices and institutional control effectiveness.
- 3. 99% or greater reduction of the baseline load attained through a combination of FCS, partial capture devices, and institutional controls, calculated using a mass balance approach based on a trash daily generation rate (DGR) study. This approach requires all FCSs, partial capture devices, and institutional controls be properly sized, operated, and maintained. Continued DGR studies are also required for compliance reassessment.
- 4. 97% or greater reduction of the baseline load for two or more consecutive years, attained through a combination of FCS, partial capture devices, and institutional controls, and calculated using a mass balance approach based on a trash daily generation rate (DGR) study. This approach requires an evaluation of institutional control effectiveness and any potential enhancements, and a demonstration that opportunities to implement partial capture devices have been fully exploited. Continued DGR studies are also required for compliance reassessment.
- 5. A scientifically based alternative as approved by the Regional Board.

<sup>&</sup>lt;sup>1</sup> 98% of all catch basins within the agency's jurisdictional land area in the watershed are retrofitted with FCS or, alternatively, 98% of the jurisdiction's drainage area is addressed by FCS and at least 97% of the catch basins (or, alternatively, drainage area) within the agency's jurisdiction in the subwatershed (the smaller of the HUC-12 equivalent area or tributary subwatershed) are retrofitted with FCS.

# **Resolution No. R15-006**

Alternative approaches #2 through #5 also require responsible jurisdictions to 1) demonstrate that existing studies of institutional controls and partial capture devices are representative and transferable to the implementing area, 2) provide a schedule for periodic effectiveness demonstrations and evaluations and 3) properly size, operate, and maintain FCSs and partial capture devices consistent with sizing, operation, and maintenance schedules used to determine their effectiveness.

# **Compliance** Approach

**City of Glendale** 

The completion of the City of Glendale's 2017 DGR study has demonstrated the City is in compliance with Approach #3. For the most recent reporting year of 2016-2017 Glendale reported a 99.42% percent compliance level. For the reporting year of 2015-2016 Glendale reported a compliance level of 99.68%.

#### Requirements for Compliance Approach #3 and City Compliance Status

Pursuant to the Amendment to the Los Angeles River Watershed Trash TMDL, responsible jurisdictions may achieve compliance with the final WLA when they:

"...employ institutional controls or a combination of full capture systems, partial capture systems, and institutional controls [which result in a] reduction of trash from the jurisdiction's baseline load...between 99% and 100% as calculated using a mass balance approach, and the [trash capture] devices are properly sized, operated, and maintained."

#### The City's WLA reduction is between 99% and 100%

City Status: For the most recent reporting year of 2016-2017 Glendale reported a 99.42% percent compliance level. This was determined through a DGR Study conducted during the summer of 2017, as explained in Attachment A.<sup>2</sup>

#### Summary of Full Capture Systems, Partial Capture Systems, and Institutional Controls

The results obtained during the 2017 DGR study indicated an effective implementation of institutional control measures such as anti-littering statutes, street sweeping, catch basin cleaning, trash/recycling pick-up, public outreach, and community clean-up programs. A highlight of these institutional controls is the City's recently adopted ordinance banning plastic bags. This ban reached full implementation in July, 2014. Details on this measure, as well as a quantification of its potential benefits, is included in Attachment B. Summaries of all remaining implemented institutional controls are also included in Attachment B<sup>3</sup>. The City of Glendale expects a similar reduction through the continued implementation of its plastic bag ban.

The City has installed full-capture screens in city-owned catch basins large enough to accommodate them. The only catch basins that remain "open", are those that 1) are located in sump conditions, 2) cannot be retrofitted due to technical infeasibilities, and 3) are not owned by the City. Out of the approximate 1,045 are city-owned catch basins draining to the Los Angeles River, 960 city-owned catch basins have been retrofitted.

<sup>&</sup>lt;sup>2</sup> Attachment A City of Glendale, Daily Generation Rate Study 2017

<sup>&</sup>lt;sup>3</sup> Attachment B City of Glendale, Currently Implemented Institutional Controls 2017

# **Resolution No. R15-006**

# City of Glendale

# Characterization

#### Daily Generation Rate

The Daily Generation Rate (DGR) method is identified in the 2007 LAR Trash TMDL as a method for measuring the effectiveness of the institutional control measures. This method uses a mass balance approach based on a daily trash generation rate for representative drainage areas in the watershed. The DGR study is broken down into two phases, which consists of: 1) physically collecting the trash, and 2) quantifying the collected materials. Collection routes are selected in different designated land-use areas. Representative study areas are selected to include five priority land-use types:

- Commercial
- High/Low Density Residential
- Industrial
- Public Facilities and Educational Institutions
- Open Space and Recreation

At the conclusion of each route, the trash collected from the streets in the commercial, residential, industrial, public facilities/ educational institutions, and open space/recreation areas is delivered directly to a City facility where the trash is quantified per route.

# Quantification

The collected trash from each individual land-use area is quantified and classified by weighing 5-gallon buckets and sorting the contents into five categories, according to material type.

- Plastic: bags, bottles, jugs, Styrofoam
- Paper: bags, newspaper, scraps, wrappers
- Glass: bottles, scraps, broken windows
- Metal: aluminum, steel, copper
- Other: cigarette butts, food, cloth, miscellaneous

The visually estimated composition of the trash loads was averaged for each land-use and is summarized in Table 1.

Table 1. Trash conceled by Material 1	ypc				
Land Usage	Plastic	Paper	Glass	Metal	Other
Commercial	50%	40%	1%	7%	2%
Residential	37%	57%	0%	5%	1%
Industrial	37%	53%	0%	3%	7%
Public Facilities/Educational Institutions	50%	40%	0%	6%	4%
Open Space/ Recreation	42%	48%	1%	4%	5%

#### Table 1: Trash Collected by Material Type

An estimate of the trash produced for each land-use area was calculated by taking the amount of trash collected and extrapolating that value to the remaining number of curb miles for that land-use area. Table 2 lists the DGRs by land use.

3

**City of Glendale** 

## **Resolution No. R15-006**

Land Usage	DGR per Curb Mile (lbs/mile)						
Commercial	0.196						
Residential	0.016						
Industrial	0.079						
Public Facilities/ Educational Institutions	0.166						
Open Space/ Recreation	0.041						

#### Table 2: Daily Generation Rates by Land Use

The 2017 DGR study showed an annual trash discharge into the City's storm drain system of 1,692 lbs. This equates to a 99.42% reduction of trash from the City's baseline WLA. Together, the mass balance approach coupled with structural catch basin compliance and institutional control measures demonstrate that the City has effectively met the compliance target of the Los Angeles River Trash TMDL.

#### **Future Compliance**

Following the recommendation in Section 2.2 of the June 15, 2015, LARWQCB Staff Report, *Reconsideration of Certain Technical Matters of the Trash TMDLs for the Los Angeles River Watershed and the Ballona Creek Watershed*, the City requests to "reduce the frequency of DGR calculations from annually to once every five years as long as there are no reductions in implementation of partial capture devices and institutional controls over the time period and no significant changes in land use that would render the last DGR calculation unrepresentative of current land uses and trash controls within the agency's jurisdiction."

The City will continue to properly maintain its trash capture devices and institutional controls and anticipates a continued compliance level above 99% in the future.

Individual Form Reporting Year 2016 - 2017

# **CITY OF GLENDALE**

Attachment A: Daily Generation Rate Study 2017

Reporting Year 2016 - 2017

# **CITY OF GLENDALE**

DAILY GENERATION RATE 2017 December 15, 2017

Prepared by:



6131 Orangethorpe Ave #300, Buena Park, CA 90620 (562) 802-7880

Individual Form

Reporting Year 2016 - 2017

# **CITY OF GLENDALE**

# DAILY GENERATION RATE 2017

#### Table of Contents

Executive Summary	2
TMDL Background	2
Daily Generation Rate	2
Field Collection	3
Quantification	3
Measuring	4
Results	4
Characterization	4
DGR Per Land Use Area	5
Trash Discharge Levels	5
Conclusion	6

### Figures

Area of Study	7
Commercial Area Route	8
Residential Area Route	8
Industrial Area Route	9
Public Educational/ Facility Area Route	9
Open Space/ Recreation Area Route	10

Reporting Year 2016 - 201

# **CITY OF GLENDALE**

# DAILY GENERATION RATE 2017

## **Executive Summary**

This report summarizes the activities and findings of the Daily Generation Rate (DGR) study conducted in the City of Glendale during the summer of 2017. The DGR was calculated in order to determine the effectiveness of the institutional control measures put in place to comply with this year's Trash Total Maximum Daily Loads (TMDLs) for the Los Angeles River Watershed. The TMDL requires that by 2016 all municipal permittees reduce trash discharges to the LA River to zero. However, the 2015 Los Angeles River Trash TMDL Amendment provides permittees several other options to demonstrate compliance. The City's strategy for compliance is based on Approach #3, which includes all of the following—full exploitation of the capture systems, evaluation of institutional controls, and a waste load allocation (WLA) reduction between 99% and 100%. The results of the study discussed herein indicate that the City of Glendale is in compliance with the Trash TMDL for this year.

#### **TMDL Background**

In August 2007, due to levels of trash in the LA River exceeding water quality objectives, the Los Angeles Regional Water Quality Control Board (RWQCB) adopted the LA River Trash Total Maximum Daily Loads (TMDLs). Subsequently, in December 2009 the RWQCB incorporated the LA River Trash TMDL into the Municipal Stormwater Permit, making the numerical trash limits enforceable. The Trash TMDL established a seven year schedule for reducing trash discharges from sources along the Los Angeles River to meet the numeric target of zero trash in the water. The Baseline Waste Load Allocation for the City of Glendale by the Trash TMDL is 293,498 pounds and the allotted 100% goal for the 2017 year is not to exceed 0 lbs. However, an Amendment to the Trash TMDL (Resolution No. 15-006), approved by the Regional Board on June 11, 2016, provides alternate approaches to demonstrate compliance.

# **Daily Generation Rate**

The DGR Study consisted of two phases: first the field collection of trash, and then its quantification. Collection routes were outlined in different designated land use areas. Representative study routes within five priority land type uses were selected at random. The land type uses were:

- High/Low density residential
- Commercial
- Industrial
- Open space and recreation
- Public/ Educational Facilities

Precise curb miles and collection routes were developed (see Figures).

CITY OF GLENDALE | 10/31/2017

#### **Field Collection:**

Once the collection routes were designated, a manual pick-up was performed. To facilitate this process, a pick-up reaching tool was used. Only pieces of trash <sup>1</sup>/<sub>4</sub> of an inch and greater were collected, since anything smaller than that is not subject to the trash TMDL. Trash accumulated within catch basins along the study route was removed, weighed, and incorporated into the DGR calculation. At the conclusion of each collection route, the trash collected from each of the Commercial, Residential, Industrial, Public Facilities/ Educational Institutions, Open Space/Recreation areas was then delivered a to a City facility where the trash was quantified. The collected street litter was placed in separate piles to avoid mixing. Detailed maps and street sweeping routes are located on Pages 8-10, and summarized in Table 1.



Picture 1: Trash being collected

Land Usage	Estimated Total Curb	Designated Curb Miles	Field Collection	
Commercial	Miles 80	1.6	Dates	
Residential	569	1.6	Aug. 10 <sup>th</sup> –Aug. 31 <sup>st</sup>	
			Aug. 16 <sup>th</sup> –Sept. 6 <sup>th</sup>	
Industrial	15	1.1	Aug. 21 <sup>st</sup> –Sept. 10 <sup>th</sup>	
Public Facilities / Education Institutions	7	1.1	Aug. 14 <sup>th</sup> –Sept. 4 <sup>th</sup>	
Open Space / Recreation	26	2.0	Aug. 7 <sup>th</sup> –Sept. 4 <sup>th</sup>	

Table 1: Land Usage Miles

## Quantification:

This phase consisted of the evaluating and weighing the trash which took place at a City facility. The loads of trash were delivered from the routes and separated by individual land use area.

This study uses the definition of litter as defined by the California Government Code Section 68055.1(g):

"Litter means all improperly discarded waste material, including, but not limited to, convenience food, beverage, and other product packages or containers constructed of steel, aluminum, glass, paper, plastic, and other natural and synthetic materials, thrown or deposited on the elands and water of the state, but not including the properly discarded waste of the primary processing of agriculture, mining, logging, sawmilling or manufacturing."



Picture 2: Weighing the trash.

The collected trash from each individual land use area was then manually quantified and classified using the following procedures:

- 1. Gardening gloves were utilized to grab the trash, from only one specific load, and placed onto 5-gallon buckets.
- 2. The bucket was suspended from a hand-held device that measured total weight. The weight of the bucket was subtracted from the total weight.
- 3. The trash was sorted into five categories, according to material content/type, and approximately quantified (by %).

Standard safety precautions were followed during the trash weighing process. This was repeated for the remainder of the unloaded trash. Trash collected from each area was quantified separately. All piles were kept separated to avoid combining the trash from the five different areas.

# Measuring

A digital scale was used to weigh the trash, and a 5-gallon bucket was used to estimate its volume. Each full bucket of anthropogenic trash was weighed separately, concluding with a final characterization by different type of constituents.

#### Results

Data collected from the trash sorting is summarized in Table 2:



Picture 3: Trash collected during this study.

Land Usage	Designated Curb Miles	Trash (lbs)	Days Since Last Sweeping
Commercial	1.6	10.2	13
Residential	10.1	5.0	13
Industrial	1.1	2.7	13
Public Facilities/Educational Institutions	1.1	5.9	13
Open Space / Recreation	2.0	3.1	13
Total	15.9	26.9	

#### Table 2: Trash Collected per Land Usage Area

## Characterization

The characterization of trash was done by separating it according to the following constituents.

- Plastic: bags, bottles, jugs, Styrofoam
- Paper: bags, newspaper, scraps, wrappers
- Glass: bottles, scraps, broken windows
- Metal: aluminum, steel, copper
- Other: cigarette butts, food, cloth, miscellaneous

The visually estimated composition of the trash loads was averaged for each land-use and is summarized in Table 3:

Land Usage	Plastic	Paper	Glass	Metal	Other
Commercial	50%	40%	1%	7%	2%
Residential	37%	57%	0%	5%	1%
Industrial	37%	53%	0%	3%	7%
Public Facilities/Educational Institutions	50%	40%	0%	6%	4%
Open Space / Recreation	42%	48%	1%	4%	5%

#### Table 3: Composition

ay

Individual Form

Reporting Year 2016 - 20

#### DGR per Land Use Area

An estimate of the trash produced for each land use area was calculated by taking the amount of trash collected for the study and extrapolating that value to the remaining number of curb miles for that land use area. The DGR was then determined by converting the trash per week (dependent on street sweeper's schedule) to trash collected per day. The final DGR value represents the amount of the trash generated for the entire city per day.

Land Usage	DGR (lbs/dav)
Commercial	15.6
Residential	8.9
Industrial	1.2
Public Facilities/Educational Institutions	1.2
Open Space / Recreation	1.1
Total	28.0

# Trash Discharge Levels

The annual amount of trash that is being discharged into the storm drain system on a yearly basis was determined using the DGR values and the number of rain events during the year.

The stormwater discharge for a given rain event was calculated by multiplying the number of days since the last street sweeping by the DGR. The average number of days between a rain event and last street sweeping was estimated to be 3.6 for all areas since sweeping takes place once every other week. The estimated weight of trash draining to catch basins during raining events was obtained by multiplying the average number of days between a rain event and the last street sweeping by the DGR values. The annual weight of trash draining to the catch basins was estimated by multiplying calculated values by the total number of rain occurrences during the 2016-2017 season (17 rain events recorded<sup>1</sup>). These values were the estimated final discharge amount of trash being discharged into the storm drain system. The estimated total storm year trash discharge is 1,692 pounds for the 2016-2017 season; this is considered to be the worst-case scenario for the maximum annual weight of trash draining to catch basins from rain events. Table 5 shows the calculated values of trash washed into the storm drain system in 2017.

Table 5: Stormwater Discharge							
Land Usage Discharge (lbs)							
Commercial	944.8						
Residential	536.4						
Industrial	72.3						
Public Facilities/Educational Institutions	73.4						
Open Space / Recreation	65.5						
Total	1,692						

#### Table 5: Stormwater Discharge

#### Conclusion

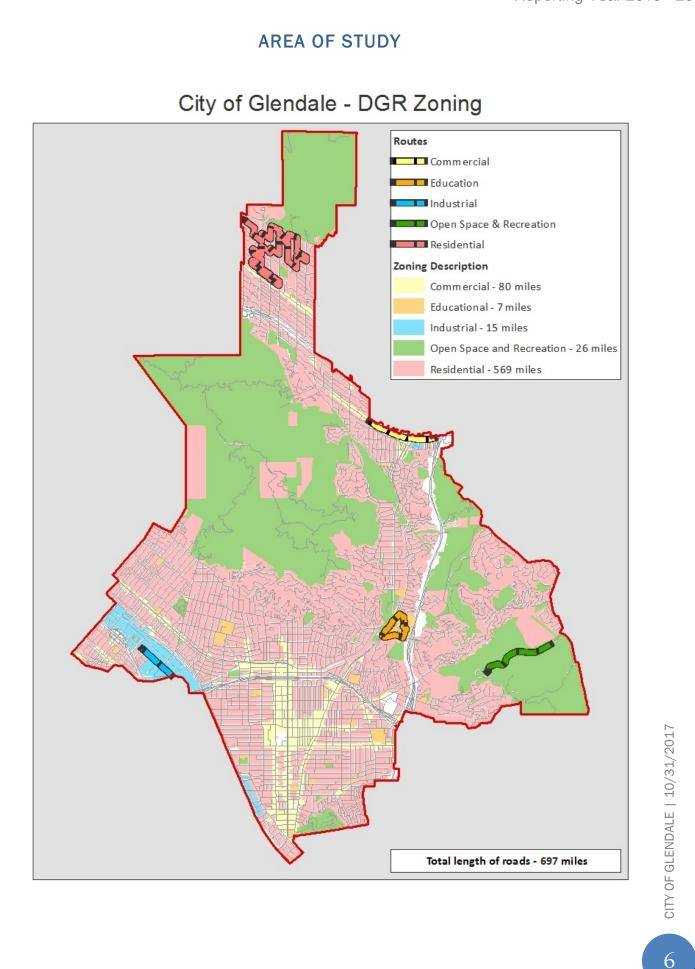
The city's estimated Total Storm Year Trash Discharge was 1,692 pounds. The baseline waste load allocation for Glendale is 293,498 pounds, so this accounts for a WLA reduction of 99.42%. Since the City's WLA reduction for the year is greater than 99%, Glendale fulfills Criterion 1 of Compliance Approach #3 in the Trash Amendment.

5

Value obtained from the National Oceanic and Atmospheric Administration (NOAA) National Weather Service. Only rain events greater than 0.25 inch and not within 3 days of another event where considered

Individual Form

Reporting Year 2016 - 2017



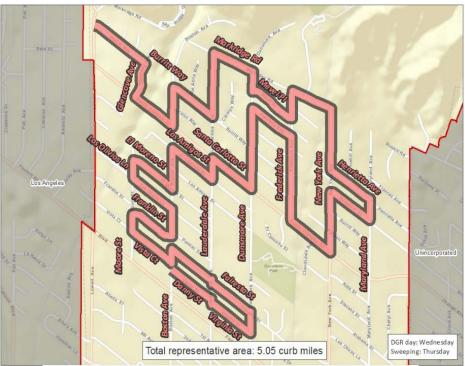
56

Reporting Year 2016 - 2017

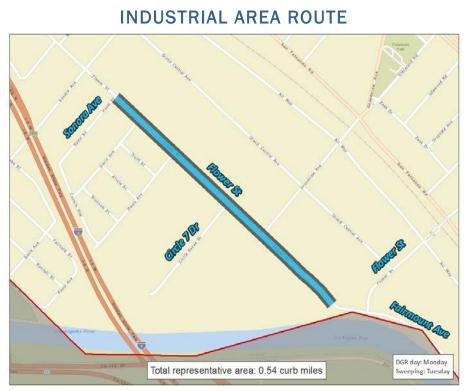


Study Mileage: 1.6 curb miles (i.e. survey both sides of street

# **RESIDENTIAL AREA ROUTE**



Study Mileage: 10.1 curb miles (i.e. survey boths sides of street)



Study Mileage: 1.1 curb miles (i.e. survey both sides of street)



# PUBLIC/EDUCATIONAL AREA ROUTE

Study Mileage: 1.1 curb miles (i.e. survey one side of street)

56

Individual Form

Reporting Year 2016 - 2017



Study Mileage: 2.0 curb miles (i.e. survey both sides of street)

Individual Form Reporting Year 2016 - 2017

# **CITY OF GLENDALE**

Attachment B: Currently Implemented Institutional Controls 2017

CITY OF GLENDALE

#### Attachment B-Currently Implemented Institutional Controls and Potential Enhancements

# Currently Implemented Institutional Controls

Compliance Approach #3 requires "institutional controls shall be deemed in compliance with the final WLA when the reduction of trash from the jurisdiction's baseline load is between 99% and 100%". Listed below is an inventory of currently implemented institutional controls. The effectiveness of these institutional controls is demonstrated through the City's 2017 Daily Generation Rate Study.

## Plastic Bag Ban

The City of Glendale adopted a bag ordinance in January of 2013. Similar to LA County's ordinance, it bans plastic bags and places a 10 cent charge on paper bags. The ordinance became effective in larger stores and farmer's markets starting July 1, 2013 and expanded to other covered stores January 1, 2014.

There is quantitative evidence of the effectiveness of these bans on decreasing trash discharge to the storm drain system. The City of Los Angeles' "Quantification Study of Institutional Measures for Trash TMDL Compliance 2012-2013" is an assessment of the City of Los Angeles' institutional measures and their effectiveness. The study discusses the decrease in the percentage of plastics during trash clean-up events since 2009. The ban on plastic bags is believed to have had a substantial impact; "During Year 1 of this Study (summer 2012), over 1,700 single use plastic grocery bags were collected; however, in Year 2 (summer 2013), just over 850 plastic bags were found within the Study areas, representing a 51 percent reduction in number of items. This number is expected to continue to drop as the City complies with the new ordinance."

The City of Glendale expects a similar reduction through the continued implementation of its plastic bag ban.

#### Sweeping

The City of Glendale's Integrated Waste Management Division currently sweeps the entire city, roughly 800 miles of streets and gutters, once every two weeks. One-third of that sweeping area has posted weekly no-parking signs to facilitate street sweeping and other required maintenance.

## Public Outreach

Glendale Clean & Beautiful, Inc. is operated by dedicated volunteers and representatives of the public, private and non-profit sectors who work together to conduct service projects in the city of Glendale. This includes the strategic areas of: Community and Neighborhood Beautification, Recycling and Sustainability, Graffiti Prevention and Eradication, and Litter Prevention and Eradication. *Glendale Clean & Beautiful* and the *Crescent Valley Chamber of Commerce* have provided multiple "Foothill Clean-Up Days" focused on weed abatement and litter removal. The most recent "Foothill Clean-Up Day" was November 4, 2017.

"The Great Los Angeles River Clean-Up" is a three-day volunteer event to remove trash from the LA River and surrounding areas of the channel. The *Friends of the Los Angeles River* (FoLar)] and the *Glendale Parks and Open Space Foundation* have scheduled the Glendale Narrows Riverwalk cleanup date on April 16, 2016.

#### Attachment B-Currently Implemented Institutional Controls and Potential Enhancements

#### Recycling/Garbage

*Residential Curbside Pick-Up* is available to residents on scheduled pick-up days accepting: Aluminum, Tin, Metal, Bi-Metal Cans, Beverage cartons, CDs, DVDs, Cardboard, Glass Bottles, Jars, Paper, Plastic Bags, Plastic Bottles, and Scrap Metal.

*Drop Off at the Glendale Recycling Center* is available seven days a week. The Center accepts: Aluminum cans CRV, plastics #1 - #7, glass CRV, scrap plastic #1 - #7, injection plastic (toys), cardboard, newspaper, magazines, junk mail, white/colored paper, phone books, mixed paper, scrap metal, aluminum, copper/wire, brass, and appliances E-Waste: TV's, computers/towers, printers, radios, CD players, tablets, cell phones, vacuums, cables and batteries.

#### Hazardous Waste Disposal

Residential drop-off for Hazardous Waste is available Wednesday and Saturday at the Glendale Environmental Management Center including: Fluorescent bulbs and tubes, household cleaners, medications, paint, automotive fluids and all types of batteries, pest control products, drain cleaners, propane, pool care products and sharps (in an appropriate container).

#### Bulky Item Collection

Residential Bulky and Electronic Item Pickup Services are free and available to residents during the normal schedule garbage pick-up.

# **Trash TMDL Compliance Reporting Forms**

#### Part 7.1.C(1)(b)(2) L.A. County MS4 Permit City of Glendale Annual Report (Dec-2017)

Total Storm Year Trash Discharge by Reporting Period							
Col. 1	Col. 2	Col. 3	Col. 4	Col. 5			
Reporting Period	Total Trash Discharged (lb. or gal.)	Effluent Limitation (lb. or gal.)	Compliance	Comments			
31-Oct-11							
31-Oct-12							
31-Oct-13							
31-Oct-14							
31-Oct-15	1,194	9,685					
31-Oct-16	934	0					
31-Oct-17	1,692	0	99.42%	This year's study indicates that the City is within a 99.42 percent compliance level. See attached Alternative Compliance Plan.			
Baseline Waste Load Al	llocation	293,498					
Notations:							
Form	Continue to add to this form	for each annual reporting per	iod				
Column 1:	Reporting Period: Part 7.1.(C	()(1) of Order No. 01-182 as a	amended by Order No. R4-20	l 09-0130			
Column 2:	As calculated pursuant to Part 7.1.(B)(1)(b)(2) of Order No. 01-182 as amended by Order No. R4-2009-0130						
	Alternative approaches per Part 7.1.(B)(1)(b)(3) must be approved in advance by the Executive Officer						
Column 3:	Effluent Limitation per Part 7.1, Appendix 7-1, Table 1a or 1b, of Order No. 01-182 as amended by Order No. R4-2009-0130						
Column 4:	Compliance - Yes, if total storm year trash discharge is less than or equal to applicable Interim or Final Effluent Limitation						
Column 5:	Provide comments, if necessary						

Institutional Controls

Individual Storm Event and Total Storm Year Trash Discharge

Part 7.1.C(1)(b)(2) L.A. County MS4 Permit **City of Glendale** 

Annual Report (Dec-2017)

Glendale 2.4 WSW

Rainfall Station:

Reporting Year: 2016-2017 Prepared by: JLHA

Total Trash Discharged by Storm Event Col. 1 Col. 2 Col. 3 Col. 4 Col. 5 Col. 6 Col. 7 Col. 8 Amount of Trash Recovered Date of Last Storm Event from Street Date of Storm Precipitation Catchbasin Trash DGR Depth Discharge Sweeping Event Days Comments s 11/13/16 11/21/16 7.9 28.00 1.04 0 220.9 Like most cities, the entire City of 28.00 12/09/16 12/16/16 1.16 6.1 0 171.1 Glendale is not swept in one day. 28.00 12/17/16 12/22/16 0.51 4.4 0 123.2 Approximately equal parts of the City are 28.00 12/22/16 12/24/16 2.03 2.0 0 54.6 swept (Monday, Tuesday, Wednesday, 0 28.00 12/29/16 01/05/17 0.28 6.3 175.0 Thursday, and Friday) once every two 28.00 01/05/17 01/07/17 0.25 2.0 0 54.6 weeks. Thus, during any given rain event, 28.00 01/07/17 01/09/17 0.58 1.9 0 51.8 different parts of the City were swept 28.00 01/09/17 1.8 0 01/11/17 0.91 50.4 between 1 to 14 days previously. Rainfall 01/11/17 01/12/17 0.54 1.0 0 26.6 28.00 data was obtained from the closest 28.00 01/12/17 01/13/17 0.44 1.0 0 26.6 National Oceanic and Atmospheric 28.00 01/14/17 0.70 4.4 0 01/19/17 123.2 Administration preceipitation 01/19/17 01/20/17 0.38 1.0 0 28.00 26.6 station. Using the DGR of 28.00 lbs, and 0 28.00 01/20/17 01/21/17 1.64 1.0 28.0 accounting for the bi-weekly process to 01/20/17 3.0 0 clean all areas of the City, the storm 28.00 01/23/17 1.77 82.6 28.00 01/29/17 2/6/17 0.38 7.6 0 212.8 event trash discharge equates to an 28.00 02/06/17 02/11/17 0.40 4.2 0 117.6 approximate discharge of 99.6 lbs per 28.00 02/12/17 02/18/17 2.43 5.3 0 147.0 rain event. This accounts for a total storm year trash discharge of 1692.5 lbs. Total Storm Year Trash Discharge 1.692.5 Notations: Form Add additional rows for storm events, if necessary Station Name of rainfall station used, indicate only the L.A. County station number Total Storm Year Trash Discharge = Sum of individual storm event discharges for reporting period (October 1 - September 30). Col. 1 DGR for Jurisdiction from DGR Sampling Data worksheet Col. 2 Date of last street sweeping Col. 3 Date of storm event with 0.25 inch or more of rainfall Col. 4 Depth of rainfall taken from nearest rainfall station (in.) Number of days between date of last street sweeping and storm event. For each day of a storm event that generates precipitation greater Col. 5 than 0.25 inch, the Permittee shall calculate a storm event discharge. When more than one storm event occurs prior to the next street sweeping the discharge shall be calculated from the date of the last storm event discharge calculation.

 Col. 6
 Amount of trash recovered from catchbasins, if any (lb. or gal.)

 Col. 7
 Storm Event Discharge = Col. 1 x Col. 5 - Col. 7 [trash discharged by the storm event],

 Col. 8
 Provide comments, if necessary

#### Part 7.1.C(1)(b)(2) L.A. County MS4 Permit City of Glendale Annual Report (Dec-2017)

Date: 12/15/2017 Reporting Year: 2016-2017 Prepared by: JLHA

					Tras	h Collection for Calcul	ation of Daily Gener	ation Rate, DGR		
Col. 1	Col. 2	Col. 3	Col. 4	Col. 5	Col. 6	Col. 7	Col. 8	Col. 9	Col. 10	Col. 11
Land Use Category	Total Area within Jurisdiction	Representative Area for DGR Calculation	Date of Last Street Sweeping	Date of DGR Sampling	Length of Collection Period	Trash Collection from Representative Area (lb. or gal.)	Trash Cleaned Out from Catch Basin(s) within the Representative Area (lb. or gal.)	Total Amount of Trash Generated in Representative area	Total Trash Generated within Representative Area	Comments
Commercial	79.63	1.63		1 5			1			
Commercial	10.00	1.00	7/28/17	8/10/17	13	2.44	0	2.44		Commercial areas swept 2 or 3 days per month (alternating
			8/11/17	8/24/17	13	2.06	0	2.06		Fridays). DGR sampling collected weekly by hand, and prior
			8/25/17	8/31/17	6	4.94	0.80	5.74		to street sweeping activities (Thursdays).
			0/23/17	0/51/17	0	4.34	0.00	5.74		—
		Tatal Dava			32				15.63	
High/Low Density		Total Days:		1	32	1	1	1	1	
Residential	569.26	10.09		1	1	l	I-	1		
			8/3/17	8/16/17	13	1.75	0	1.75		Residential areas swept 2 or 3 days per month (alternating Thursdays). DGR sampling collected weekly by hand, and
			8/17/17	8/30/17	13	1.50	0	1.50		prior to street sweeping activities (Wednesdays).
			8/31/17	9/6/17	6	1.25	0.53	1.78		
									0.07	
		Total Days:	1	I	32	I	I	I	8.87	
Industrial	15.15	1.08	la e un	I	l.e.	l	1-	l		hadrateich anna annach 0 an 0 dara a sa marth (altarration
			8/8/17	8/21/17	13	0.94	0	0.94		Industrial areas swept 2 or 3 days per month (alternating Tuesdays). DGR sampling collected weekly by hand, and
			8/22/17	9/4/17	13	0.88	0	0.88		prior to street sweeping activities (Mondays).
			9/5/17	9/10/17	5	0.25	0.58	0.83		
									1.00	
		Total Days:			31				1.20	
Public Facilities / Educational Institutions	7.29	1.1							·	
			8/1/17	8/14/17	13	1.94	0	1.94		Public & Educational areas swept 2 or 3 days per month
			8/15/17	8/28/17	13	0.94	0	0.94		(alternating Tuesdays). DGR sampling collected weekly by
			8/29/17	9/4/17	6	2.19	0.80	2.99		hand, and prior to street sweeping activities (Mondays).
		Total Days:			32				1.21	
Open Space / Recreation	26.06	1.99						,	1	
			7/25/17	8/7/17	13	1.06	0	1.06		Open Space & Recreational areas swept 2 or 3 days per
			8/8/17	8/21/17	13	0.19	0	0.19		month (alternating Mondays). DGR sampling collected
			8/22/17	9/4/17	12	1.50	0.40	1.90		weekly by hand, and prior to street sweeping activities (Mondays),
										(Wondays),
		Total Days:			38				1.08	
Total Area	697.39	15.89			55		Total Trash (lbs)	26.92		
i otai Area	691.99	15.69					DGR (lbs/day)	20.92	28.00	
Notes:	* Total collection notice	d must equal 30 days for each	representative lond	1	+		Dort (ibs/day)	1	20.00	-
Notes: Col. 1					l ne monitorina aroun	Alternatively, describe land us	e type as designated by the	City.		
Col. 2						be accounted for using other a				
Col. 3						a may be accounted for using o				
			or DGR calculation should	be representative, proport	ionally, of the land u	ses within the jurisdiction and r	nust be approved by the EC	prior to the 30-day collecti	on period.	
Col. 4	Date of last street swe			L	L					
Col. 5 Col. 6		g (direct measurement of depo eriod in days - The DGR colle								
Col. 6 Col. 7		eriod in days - The DGR colle representative area through st			manve land use are	a	+	+		
Col. 8					e CBs durina the DC	GR collection period must be inc	L cluded in the total trash gene	rated.		
		d off such that no trash can er								
Col. 9	Total amount of trash	generated in representative ar	ea (sum of Col. 7 and Col.	8), lb. or gal.						
Col. 10		d within Representative Area (	estimated in 30 day period	)						
Col. 11	Provide comments, if		L	<u> </u>						
Note: Sampling must be conducted	i during any 30-day pe	rioa, starting June 22nd throug	gn September 22nd of eac	n year.	1		1		1	

Col. 1	Col. 2	Col. 3	Col. 4	Col. 5	Col. 6	Col. 7	Col. 8	Col. 9	Col. 10	Col. 11
	C01. 2					Col. 7	COL 8 CB	C0I. 9		
FCD(s) Installed	FCD Location	Nearest Cross Street	FCD Owner	Maintained By	Installation Date	CB ID	Туре	CB Owner	Maintained By	Maintenance and other O&M comments
Voo	End of Tyburn St.	San Fernando	Glendale	Clandala	2010	010005		Glendale	Glendale	As needed
Yes		San Femanuo	Giendale	Giendale	2010	010005		Gieriuale	Gieridale	As needed
Yes	W/S Brand Bl. N/O San Fernando Metal Lid	San Fernando	Glendale	Glendale	2012	010020		Glendale	Glendale	As needed
Yes	N/S. W. Chevy Chase Dr. E/O railroad property. Concrete lid.		Glendale	Glendale	2012	010025		Glendale	Glendale	As needed
Yes	s/s san fernando w/o brand	brand	Glendale	Glendale	2012	010030		Glendale	Glendale	As needed
Yes	E/s BRAND n/o Vasser	Vasser	Glendale	Glendale	2012	010040		Glendale	Glendale	As needed
Yes	E/S Brand N/O San Fernando Metal Lid in Street	San Fernando	Glendale	Glendale	2012	010048		Glendale	Glendale	As needed
Yes	E/S Brand N/O San Fernando Metal Lid in Street	San Fernando	Glendale	Glendale	2012	010049		Glendale	Glendale	As needed
Yes	Dead-end of Fernando Ct. W/O. Gardena Ave. 1 grate	Gardena	Glendale	Glendale	2010	010050		Glendale	Glendale	As needed
No	W/S. Gardena Ave. N/O. Los Feliz Rd. Metal lid.	glendale	Glendale	Glendale	2013	010060		Glendale	Glendale	As needed
No	N/O. Los Feliz Rd. Ramp drain. Metal lid. Water drains to 010060.	glendale	Glendale	Glendale	2013	010061		Glendale	Glendale	As needed
Yes	E/S Gardena N/O Los Feliz	Los Feliz	Glendale	Glendale	2006	010065		Glendale	Glendale	As needed
Yes	N/S Los Feliz E/O Gardena	Gardena	Glendale	Glendale	2006	010070		Glendale	Glendale	As needed
Yes	S/S Los Feliz E/O Gardena	Gardena	Glendale	Glendale	2006	010075		Glendale	Glendale	As needed
Yes	N/S Los Feliz E/O Orange	Orange	Glendale	Glendale	2005	010095		Glendale	Glendale	As needed
Yes	S/S Chevy Chase Dr. E/O Brand	Brand	Glendale	Glendale	2006	010126		Glendale	Glendale	As needed
Yes	N/S. Chevy Chase Dr. E/O Brand Blvd Metal lid.	Brand	Glendale		2012	010127		Glendale	Glendale	As needed
Yes	E/S Brand Blvd. N/O Chevy Chase	Chevy Chase	Glendale	Glendale	2005	010128		Glendale	Glendale	As needed

Col. 1	Col. 2	Col. 3	Col. 4	Col. 5	Col. 6	Col. 7	Col. 8	Col. 9	Col. 10	Col. 11
FCD(s) Installed	FCD Location	Nearest Cross Street	FCD Owner	Maintained By	Installation Date	CB ID	СВ Туре	CB Owner	Maintained By	Maintenance and other O&M comments
Yes	W/S Brand N/O Chevy Chase	Chevy Chase	Glendale	Glendale	2005	010129		Glendale	Glendale	As needed
Yes	E/S Brand Blvd. N/O Chevy Chase	Chevy Chase	Glendale	Glendale	2005	010130		Glendale	Glendale	As needed
No	W/S. San Fernando Rd. S/O. Elk St. Concrete lid.	Elk	Glendale	Glendale	2013	010160		Glendale	Glendale	
Yes	E/S San Fernando Rd S/O Elk	Elk	Glendale	Glendale	2007	010161		Glendale	Glendale	As needed
No	S/S Vine St E/O San Fernando Rd. Metal lid	San Fernando	Glendale	Glendale	2013	010163		Glendale	Glendale	As needed
No	S/S Elk St. E/O. San Fernando Rd. Concrete lid.3	San Fernando	Glendale	Glendale	2013	010165		Glendale	Glendale	As needed
Yes	N/S Vine E/O San Fernando Rd	San Fernando	Glendale	Glendale	2007	010164		Glendale	Glendale	As needed
Yes	N/S Elk E/O San Fernando Rd	San Fernando	Glendale	Glendale	2007	010170		Glendale	Glendale	As needed
Yes	E/S San Fernando Rd. S/O Colorado Blvd	Colorado Blvd	Glendale	Glendale	2010	010175		Glendale	Glendale	As needed
Yes	S/S Colorado Blvd. E/O I-5 Colorado Blvd Freeway Ramp	Colorado Blvd	Glendale	Glendale	2010	010205		Glendale	Glendale	As needed
No	E/S. Glendale Ave. N/O Cerritos St. Concrete lid.	cerritos	Glendale	Glendale	2013	020010		Glendale	Glendale	As needed
No	N/S Mission St. W/O Colby St Conrete lid, Metal lid.in street.	colby	Glendale	Glendale	2013	020015		Glendale	Glendale	As needed
Yes	325 Heminger St. N/S of street		Glendale	Glendale	2010	020030		Glendale	Glendale	As needed
Yes	Across from 325 Heminger St.		Glendale	Glendale	2010	020031		Glendale	Glendale	As needed
No	404 Roads End St. S/S		Glendale	Glendale	2010	020035		Glendale	Glendale	As needed
Yes	335 Madison Way S/S		Glendale	Glendale	2010	020040		Glendale	Glendale	As needed
Yes	335 Madison Way N/S		Glendale	Glendale	2010	020041		Glendale	Glendale	As needed

Col. 1	Col. 2	Col. 3	Col. 4	Col. 5	Col. 6	Col. 7	Col. 8	Col. 9	Col. 10	Col. 11
FCD(s) Installed	FCD Location	Nearest Cross Street	FCD Owner	Maintained By	Installation Date	CB ID	СВ Туре	CB Owner	Maintained By	Maintenance and other O&M comments
No	S/S Cypress St. E/O Mariposa St.Concrete lid	Mariposa	Glendale	Glendale	2013	020045		Glendale	Glendale	As needed
Yes	1258 Mariposa St.		Glendale	Glendale	2005	020050		Glendale	Glendale	As needed
Yes	1256 Mariposa St E/S		Glendale	Glendale	2010	020051		Glendale	Glendale	As needed
Yes	Across from 1258 Mariposa St.		Glendale	Glendale	2010	020052		Glendale	Glendale	As needed
No	1261 Mariposa St.		Glendale	Glendale	2010	020053		Glendale	Glendale	As needed
Yes	1245 Corona Dr. W/S		Glendale	Glendale	2010	020130		Glendale	Glendale	As needed
No	Across from 1245 Corona Dr.		Glendale	Glendale	2013	020135		Glendale	Glendale	As needed
Yes	1409 Palmer Ave. W/S		Glendale	Glendale	2010	020141		Glendale	Glendale	As needed
Yes	Across from 1409 Palmer Ave. E/S		Glendale	Glendale	2010	020142		Glendale	Glendale	As needed
Yes	1358 Romulus Dr.		Glendale	Glendale	2012	020155		Glendale	Glendale	As needed
Yes	1280 Mariposa St.		Glendale	Glendale	2010	020240		Glendale	Glendale	As needed
Yes	1281 Mariposa St.		Glendale	Glendale	2010	020245		Glendale	Glendale	As needed
Yes	Across from 326 Cypress St.		Glendale	Glendale	2010	020250		Glendale	Glendale	As needed
Yes	S/S Maple St. E/O Verdugo Rd. Metal lid.	Verdugo Rd	Glendale	Glendale	2012	030135		Glendale	Glendale	As needed
No	N/S. Windsor St. E/O Verdugo Rd. Concrete lid.	Verdugo	Glendale	Glendale	2013	030150		Glendale	Glendale	As needed
No	E/S. Verdugo Rd. S/O Acacia Ave. Concrete lid.	Acacia	Glendale	Glendale	2013	030195		Glendale	Glendale	As needed
Yes	S/S of Maple, W of Zinnia	Zinnia	Glendale	Glendale	2010	030205		Glendale	Glendale	As needed

Col. 1	Col. 2	Col. 3	Col. 4	Col. 5	Col. 6	Col. 7	Col. 8	Col. 9	Col. 10	Col. 11
FCD(s) Installed	FCD Location	Nearest Cross Street	FCD Owner	Maintained By	Installation Date	CB ID	СВ Туре	CB Owner	Maintained By	Maintenance and other O&M comments
Yes	Middle of Zinnia St, N of Maple	Maple	Glendale	Glendale	2010	030210		Glendale	Glendale	As needed
No	N/S. Dixon St. E/O. Verdugo Rd. Metal lid.	Verdugo	Glendale	Glendale	2013	030260		Glendale	Glendale	As needed
Yes	S/S. Dixon St. E/O. Verdugo Rd. Metal lid	Verdugo Rd	Glendale	Glendale	2010	030255		Glendale	Glendale	As needed
Yes	N/S. Colorado Blvd. E/O. Verdugo Rd. Metal lid.	Verdugo Rd	Glendale	Glendale	2012	030390		Glendale	Glendale	As needed
No	S/S. Dead-End of Orange Grove. E/O. Campus Dr. Metal lid.	Campus	Glendale	Glendale	2013	030396		Glendale	Glendale	As needed
No	E/S. Carr St. N/O Harvard St. Metal lid.	Harvard	Glendale	Glendale	2013	030400		Glendale	Glendale	As needed
Yes	N/S Broadway E/O Verdugo E/S. Adams St. N/O. Broadway. 3 oblong	Verdugo	Glendale	Glendale	2007	030415		Glendale	Glendale	As needed
No	metal lids in street. W/S. Adams St. N/O. Broadway. Metal lid in	Broadway	Glendale	Glendale	2013	030530		Glendale	Glendale	As needed
No	sidewalk, 3 metal lids in street. W/S. Adams St. N/O. Chevy Chase Dr.	Broadway	Glendale	Glendale	2013	030550		Glendale	Glendale	As needed
No	Metal lid.		Glendale	Glendale	2013	030556		Glendale	Glendale	As needed
Yes	E/S Glendale Ave. N/O Broadway	Broadway	Glendale	Glendale	2010	030559		Glendale	Glendale	As needed
Yes	E/S Isabel N/O Broadway	Broadway	Glendale	Glendale	2004	030575		Glendale	Glendale	As needed
Yes	E/S Isabel N/O Broadway N/O 030575	Broadway	Glendale	Glendale	2004	030578		Glendale	Glendale	As needed
Yes	N/S. Broadway. E/O. Isabel St. Metal lid in street.	Isabel St	Glendale	Glendale	2012	030580		Glendale	Glendale	As needed
Yes	501 E Broadway		Glendale	Glendale	2004	030581		Glendale	Glendale	As needed
Yes	W/S Isabel N/O Broadway	Broadway	Glendale	Glendale	2005	030585		Glendale	Glendale	As needed
Yes	100 N. Jackson St. W/S., N/O. Broadway. Metal lid.	Broadway	Glendale	Glendale	2012	030605		Glendale	Glendale	As needed

Col. 1	Col. 2	Col. 3	Col. 4	Col. 5	Col. 6	Col. 7	Col. 8	Col. 9	Col. 10	Col. 11
FCD(s)		Nearest Cross	FCD	Maintained	Installation		CB		Maintained	Maintenance and other
Installed	FCD Location	Street	Owner	Ву	Date	CB ID	Туре	CB Owner	Ву	O&M comments
	611 E. Wilson Ave. N/S., W/O Glendale							<u> </u>		
Yes	Ave. Metal lid	Glendale	Glendale	Glendale	2011	030615		Glendale	Glendale	As needed
Yes	100 N. Jackson St. E/S., N/O. Broadway. Metal lid	Broadway	Glendale	Glondala	2011	030610		Glendale	Glendale	As needed
165	Alley E/O. Brand Blvd. S/O. California St. 1	Dioddwdy	Gieriuaie	Gieridale	2011	000010		Olchuaic	Cicildaic	
No	grate		Glendale	Glendale	2013	030732		Glendale	Glendale	As needed
	S/S. Lexington Dr W/O. Verdugo Rd. Metal									
No	lid.		Glendale	Glendale	2013	030893		Glendale	Glendale	As needed
Yes	N/S Broadway E/O Kenwood	Kenwood	Glendale	Glendale	2006	030895		Glendale	Glendale	As needed
Yes	E/S Kenwood N/O Broadway	Broadway	Glendale	Glendale	2007	030900		Glendale	Glendale	As needed
Yes	W/S Kenwood N/O Broadway	Broadway	Glendale	Glendale	2007	030905		Glendale	Glendale	As needed
103		Diodalitay	Cicildaic	Cicridaic	2007	000000		Ciciliadio		
Yes	620 E. Colorado		Glendale	Glendale	2011	030915		Glendale	Glendale	As needed
No	720 E. Colorado Blvd. Metal lid.		Glendale	Glendale	2013	030920		Glendale	Glendale	As needed
Yes	818 E. Colorado		Glendale	Glendale	2011	030925		Glendale	Glendale	As needed
Yes	900 E. Colorado Blvd. Metal lid.		Glendale	Glendale	2012	030930		Glendale	Glendale	As needed
Yes	1020 E. Colorado Blvd. Metal lid.		Glendale	Glendale	2012	030935		Glendale	Glendale	As needed
No	1108 E. Colorado Blvd. Metal lid.		Glendale	Glendale	2013	030940		Glendale	Glendale	As needed
No	1216 E. Colorado Blvd. Metal lid.		Glendale	Glendale	2013	030945		Glendale		As needed
No	1510 E. Colorado Blvd. Metal lid.		Glendale	Glendale	2013	030975		Glendale	Glendale	As needed
No	1530 E. Colorado Blvd. Metal lid.		Glendale	Glendale	2013	030980		Glendale	Glendale	
No	1523 E. Colorado Blvd. Metal lid.		Glendale	Glendale	2013	030995		Glendale	Glendale	As needed

Col. 1	Col. 2	Col. 3	Col. 4	Col. 5	Col. 6	Col. 7	Col. 8	Col. 9	Col. 10	Col. 11
FCD(s)		Nearest Cross	FCD	Maintained	Installation	001.1	CB	0011.0	Maintained	Maintenance and other
Installed	FCD Location	Street	Owner	Ву	Date	CB ID	Туре	CB Owner	Ву	O&M comments
No	Across from 1500 E. Colorado Blvd. Metal lid.		Glendale	Glendale	2013	031000		Glendale	Glendale	As needed
No	1447 E. Colorado Blvd. Metal lid.		Glendale	Glendale	2013	031005		Glendale	Glendale	As needed
No	1425 E. Colorado Blvd. Metal lid.		Glendale	Glendale	2013	031010		Glendale	Glendale	As needed
No	1369 E. Colorado Blvd. Metal lid.		Glendale	Glendale	2013	031015		Glendale	Glendale	As needed
No	1341 E. Colorado Blvd. Metal lid.		Glendale	Glendale	2013	031020		Glendale	Glendale	As needed
No	1315 E. Colorado Blvd. Metal lid.		Glendale	Glendale	2013	031025		Glendale	Glendale	As needed
No	1233 E. Colorado Blvd. Metal lid.		Glendale	Glendale	2013	031030		Glendale	Glendale	As needed
Yes			Glendale	Glendale	2013	031035		Glendale	Glendale	As needed
No	1101 E. Colorado Blvd. Metal lid.		glendale	Glendale	2013	030140		Glendale	Glendale	As needed
No	917 E. Colorado Blvd. Metal lid.		Glendale	Glendale	2013	030145		Glendale	Glendale	As needed
Yes	905 E Colorado		Glendale	Glendale	2007	031050		Glendale	Glendale	As needed
Yes	W/S Cedar N/O Colorado	Colorado Blvd	Glendale	Glendale	2007	031052		Glendale	Glendale	As needed
Yes	E/S Cedar N/O Colorado	Colorado Blvd	Glendale	Glendale	2007	031053		Glendale	Glendale	As needed
Yes	815 E. Colorado Blvd. Metal lid.		Glendale	Glendale	2012	031055		Glendale	Glendale	As needed
Yes	725 E. Colorado		Glendale	Glendale	2010	031060		Glendale	Glendale	As needed
Yes	627 E. Colorado Blvd. Metal lid.		Glendale	Glendale	2013	031065		Glendale	Glendale	As needed
Yes	537 E. Colorado Blvd. Metal lid.		Glendale	Glendale	2012	031070		Glendale	Glendale	As needed

Col. 1	Col. 2	Col. 3	Col. 4	Col. 5	Col. 6	Col. 7	Col. 8	Col. 9	Col. 10	Col. 11
FCD(s) Installed	FCD Location	Nearest Cross Street	FCD Owner	Maintained By	Installation Date	CB ID	СВ Туре	CB Owner	Maintained By	Maintenance and other O&M comments
Yes	808 E. California St. 3 grates		Glendale	Glendale	2010	031075		Glendale	Glendale	As needed
Yes	Across from 808 California St. 4 grates		Glendale	Glendale	2010	031080		Glendale	Glendale	As needed
Yes	301 N. Glendale Ave. Metal lid.		Glendale	Glendale	2011	031090		Glendale	Glendale	As needed
No	238 S. Brand Blvd. E/S. Metal lid.		Glendale	Glendale	2013	030115		Glendale	Glendale	As needed
Yes	158 S. Brand Blvd. E/S. Metal lid		Glendale	Glendale	2010	031125		Glendale	Glendale	As needed
No	1580 E. Glenoaks		Glendale	Glendale	2013	040053		Glendale	Glendale	As needed
Yes	W/S. Vallejo Dr. N/O. Wilson Terr. Metal lid	Wilson Terr	Glendale	Glendale	2010	040055		Glendale	Glendale	As needed
Yes	S/S. Wilson Terr. E/O. Richland Ave. 1 grate	Richland Ave	Glendale	Glendale	2010	040058		Glendale	Glendale	As needed
Yes	N/S. Wilson Terr. E/O Richland Ave. Metal lid.	Richland Ave	Glendale	Glendale	2012	040060		Glendale	Glendale	As needed
Yes	E/S. Harvey Dr. @ Orchard Ave. Metal lid.	Orchard Ave	Glendale	Glendale	2012	040065		Glendale	Glendale	As needed
Yes	2620 Sleepy Hollow Place S/S. E/O. Sleepy Hollow Dr.	Sleepy Hollow Dr	Glendale	Glendale	2010	040105		Glendale	Glendale	As needed
Yes	2620 Sleepy Hollow Place S/S. E/O. Sleepy Hollow Dr. 2 grates. (middle)		Glendale	Glendale	2013	040106		Glendale	Glendale	As needed
Yes	2620 Sleepy Hollow Place S/S E/O. Sleepy Hollow Dr	Sleepy Hollow Dr	Glendale	Glendale	2010	040107		Glendale	Glendale	As needed
Yes	W/O. 2617 Sleepy Hollow Place N/S. E/O. Sleepy Hollow	Sleepy Hollow Dr	Glendale	Glendale	2010	040110		Glendale	Glendale	As needed
Yes	N/S. of street in Glenoaks Park. Metal lid		Glendale	Glendale	2011	040127		Glendale	Glendale	As needed
Yes	W/S. Fergus Dr. N/O. Hollister Terr. 4 grates	Hollister Terr	Glendale	Glendale	2011	040130		Glendale	Glendale	As needed
No	W/S. Fergus Dr. N/O. Hollister Terr. Metal lid.		Glendale	Glendale	2013	040131		Glendale	Glendale	As needed

Col. 1	Col. 2	Col. 3	Col. 4	Col. 5	Col. 6	Col. 7	Col. 8	Col. 9	Col. 10	Col. 11
FCD(s) Installed	FCD Location	Nearest Cross Street	FCD Owner	Maintained By	Installation Date	CB ID	СВ Туре	CB Owner	Maintained By	Maintenance and other O&M comments
No	2741 E Glenoaks Metal lid		Glendale	Glendale	2013	040132		Glendale	Glendale	As needed
No	3740 E Glenoaks metal lid		Glendale	Glendale	2013	040133		Glendale	Glendale	As needed
Yes	Dead-end of Suncourt Terr. S/O. Gardner Pl. 1 grate	Gardner Pl	Glendale	Glendale	2011	040135		Glendale	Glendale	As needed
Yes	W/S. Harvey Dr. N/O. Eden Ave. Metal lid	Eden	Glendale	Glendale	2006	040236		Glendale	Glendale	As needed
No	W/S. Hill Dr. @ Eden Ave. Concrete lid.	Eden	Glendale	Glendale	2013	040225		Glendale	Glendale	As needed
No	N/S. Eden Ave. N/O. Hill Dr. Concrete lid.	Hill	Glendale	Glendale	2013	040230		Glendale	Glendale	As needed
No	E/S. Harvey Dr. N/O. Eden Ave. 1 grate.		Glendale	Glendale	2013	040235		Glendale		As needed
No	S/S. Lilac Ln. E/O. Chevy Chase Dr. Metal lid.		Glendale	Glendale	2013	040240		Glendale	Glendale	As needed
No	S/S. Lilac Ln. E/O. Chevy Chase. Dr. Metal lid. Water flows from 040240.		Glendale	Glendale	2013	040241		Glendale	Glendale	As needed
Yes	12" N/S. Lilac.Ln. E/O. Chevy Chase Dr. Metal lid	Chevy Chase Dr	Glendale	Glendale	2011	040245		Glendale	Glendale	As needed
Yes	N/S. Lilac Ln. E/O. Chevy Chase Dr. Metal lid	Chevy Chase Dr	Glendale	Glendale	2011	040246		Glendale	Glendale	As needed
Yes	W/S Elanore S/O Lilac	Lilac	Glendale	Glendale	2007	040250		Glendale	Glendale	As needed
Yes	E/S. Eleanore Dr. S/O. Lilac Ln. Metal lid	Lilac	Glendale	Glendale	2011	040255		Glendale	Glendale	As needed
No	W/S. Solway St. S/O. Chevy Chase Dr. Metal lid.		Glendale	Glendale	2013	040260		Glendale	Glendale	
Yes	W/S. Solway St. S/O. Chevy Chase Dr. Metal lid	Chevy Chase Dr	Glendale	Glendale	2010	040261		Glendale	Glendale	As needed
Yes	W/S. Solway St. S/O. Chevy Chase Dr. 2 grates	Chevy Chase Dr	Glendale	Glendale	2010	040262		Glendale	Glendale	As needed
No	W/S.Ridge Dr. N/O. Solway St. Metal lid.		Glendale	Glendale	2013	040385		Glendale	Glendale	As needed

Col. 1	Col. 2	Col. 3	Col. 4	Col. 5	Col. 6	Col. 7	Col. 8	Col. 9	Col. 10	Col. 11
FCD(s)		Nearest Cross	FCD	Maintained	Installation		CB		Maintained	Maintenance and other
Installed	FCD Location	Street	Owner	Ву	Date	CB ID	Туре	CB Owner	Ву	O&M comments
No	S/S. Ridge Dr. N/O. Solway St. Metal lid.		Glendale	Glendale	2013	040390		Glendale	Glendale	As needed
110	W/S. Ridge Dr. across from 730 Ridge Dr. 2		Oleridale	Gieridale	2013	010000		Clondalo	Clondalo	
Yes	grates		Glendale	Glendale	2011	040395		Glendale	Glendale	As needed
Yes	730 Ridge Dr. E/S. 2 grates		Glendale	Glendale	2011	040400		Glendale	Glendale	As needed
100	Cul-de-sac of Trenton Ave. W/O. Glenmore		Clonadio	Clondalo	2011					
No	Blvd. Metal lid.		Glendale	Glendale	2013	040415		Glendale	Glendale	As needed
Yes	Luton Dr. N/S. Concrete lid		Glendale	Glendale	2010	040420		Glendale	Glendale	As needed
	S/S. La Loma Rd. W/O. Woodbury Rd.									
Yes	Metal lid.	Woodbury Rd	Glendale	Glendale	2012	040430		Glendale	Glendale	As needed
	N/S. La Loma Rd. W/O. Woodbury Rd. 1									
Yes	grate	Woodbury Rd	Glendale	Glendale	2010	040435		Glendale	Glendale	As needed
	E/S. Verdugo Rd. N/O. Chevy Chase Dr.							<u>.</u>		
No	Metal lid.		Glendale	Glendale	2013	040440		Glendale	Glendale	As needed
Yes	Verdugo Rd. N/O. freeway bridge Metal lid		Glendale	Glendale	2010	040445		Glendale	Glendale	As needed
	Foot Note: Alley runs behind 744 N.									
Yes	Verdugo Rd.	Verdugo Rd	Glendale	Glendale	2012	040460		Glendale	Glendale	As needed
Yes	1141 Verdugo E/S Center Island		Glendale	Glendale	2007	040467		Glendale	Glendale	As needed
Yes	E/S Verdugo across from 040467		Glendale	Glendale	2006	040470		Glendale	Glendale	As needed
Yes	1141 Verdugo Service Road W/S		Glendale	Glendale	2006	040471		Glendale	Glendale	As needed
Yes	1141 Verdugo Service Road		Glendale	Glendale	2007	040472		Glendale	Glendale	As needed
	W/S. Sweetbriar Dr. S/O. Calle Vaquero.									
Yes	Metal lid. 1 grate	Calle Vaquero	Glendale	Glendale	2011	040475		Glendale	Glendale	As needed
Maa	W/S. Sweetbriar Dr. S/O. Calle			Olandala	0010	040470		Clandala	Glendale	As peoded
Yes	Vaquero.Metal lid. 1 grate. E/S Sweetbriar Dr. S/O. Calle Vaguero.	Calle Vaquero	Glendale	Giendale	2012	040476		Glendale	Giendale	As needed
Yes	E/S.: Sweetbriar Dr. S/O. Calle Vaquero. Metal lid	Calle Vaquero	Glendale	Glendale	2011	040477		Glendale	Glendale	As needed
165		Calle Vaquelo	Gieriuale	Gieriuale	2011	040477		Ciciliaie	Cieriuale	AS needed

Col. 1	Col. 2	Col. 3	Col. 4	Col. 5	Col. 6	Col. 7	Col. 8	Col. 9	Col. 10	Col. 11
FCD(s)	001.2	Nearest Cross	FCD	Maintained	Installation	001. 7	CB	001. 5	Maintained	Maintenance and other
Installed	FCD Location	Street	Owner	By	Date	CB ID	Туре	CB Owner	By	O&M comments
Yes	E/S. Sweetbriar Dr. S/O. Calle Vaquero. Metal lid. 1 grate	Calle Vaquero	Glendale	Glendale	2011	040480		Glendale	Glendale	As needed
Yes	E/S. Sweetbriar Dr. S/O. Calle Vaquero. 1 grate	Calle Vaquero	Glendale	Glendale	2011	040481		Glendale	Glendale	As needed
No	Cul-de-sac @ 752 Foxkirk Rd. Metal lid.		Glendale	Glendale	2013	040488		Glendale	Glendale	As needed
Yes	S/S. Mountain Ave. W/O. Foxkirk Rd. Metal lid	Foxkirk Rd	Glendale	Glendale	2010	040490		Glendale	Glendale	As needed
Yes	N/S. Mountain Ave. W/O. Foxkirk Rd. 2 grate.	Foxkirk Rd	Glendale	Glendale	2011	040495		Glendale	Glendale	As needed
Yes	W/S Verdugo @ Civic Center		Glendale	Glendale	2006	040560		Glendale	Glendale	As needed
No	E/S. Verdugo Rd. S/O. Canada Blvd. Concrete lid. Drains to 040570 - captured		Glendale	Glendale	2013	040565		Glendale	Glendale	As needed
Yes	W/S. Verdugo Rd. S/O. Canada Blvd. Metal lid.	Canada Blvd	Glendale	Glendale	2012	040570		Glendale	Glendale	As needed
Yes	N/W. corner of golf course parking lot. 1 grate.		Glendale	Glendale	2012	040650		Glendale	Glendale	As needed
Yes	2550 St Andrews Dr. 1 grate		Glendale	Glendale	2012	050066		Glendale	Glendale	As needed
Yes	2550 St Andrews Dr. 1 grate		Glendale	Glendale	2012	050067		Glendale	Glendale	As needed
No	2987 Edmonton Rd. N/S. Metal lid.		Glendale	Glendale	2013	050095		Glendale	Glendale	As needed
Yes	2921 Graceland Way. N/S. 1 grate.		Glendale	Glendale	2012	050111		Glendale	Glendale	As needed
Yes	2887 Graceland Way. N/S. 1 grate.		Glendale	Glendale	2012	050115		Glendale	Glendale	As needed
No	lid. Water flows into street & CB. from open channel.		Glendale	Glendale	2013	050170		Glendale	Glendale	As needed
Yes	1528 Sheridan Rd. Metal lid. Water flows from GWP. Property.		Glendale	Glendale	2012	050173		Glendale	Glendale	As needed
Yes	1770 Golf Club Dr. S/S. S/O. Chevy Knoll Dr. Metal lid	Chevy Knoll Dr	Glendale	Glendale	2013	050195		Glendale	Glendale	As needed

Col. 1	Col. 2	Col. 3	Col. 4	Col. 5	Col. 6	Col. 7	Col. 8	Col. 9	Col. 10	Col. 11
FCD(s)		Nearest Cross	FCD	Maintained	Installation		СВ		Maintained	Maintenance and other
Installed	FCD Location	Street	Owner	By	Date	CB ID	Туре	CB Owner	Ву	O&M comments
	E/S. Chevy Knoll Dr. N/O. Golf Club Dr. 4									
Yes	grates.	Golf Club Dr	Glendale	Glendale	2012	050200		Glendale	Glendale	As needed
	W/S. Chevy Knoll Dr. N/O. Golf Club Dr. 4									
No	grates.		Glendale	Glendale	2013	050205		Glendale	Glendale	As needed
	W/S. Chevy Knoll Dr. N/O Golf Club Dr. 2									
Yes	grates.	Golf Club Dr	Glendale	Glendale	2012	050206		Glendale	Glendale	As needed
	W/S. St. Gregory Rd. S/O. Hollywell Pl.									
Yes	Metal lid.	Hollywell Pl	Glendale	Glendale	2012	050230		Glendale	Glendale	As needed
Vee	E/S. St. Gregory Rd. S/O. Hollywell Pl. 2	Hollywell Pl	Claudala	Clandala	2012	050235		Glendale	Glendale	As needed
Yes	grates. N/S. Linda Vista Rd. E/O. Chevy Chase Dr.		Glendale	Giendale	2012	050255		Gieriuale	Gieridale	As needed
Yes	Metal lid.	Chevy Chase Dr	Glendale	Glandala	2012	050238		Glendale	Glendale	As needed
163	N/S. Hollywell Pl. E/O. St. Gregory Rd. 8		Oleriuale	Cleridale	2012	000200		Ciciliadic	Clondale	
Yes	grates.	St. Gregory Rd	Glendale	Glendale	2012	050240		Glendale	Glendale	As needed
100	S/S. Hollywell Pl. E/O. St. Gregory Rd. Metal		Clondalo		2012					
Yes	lid.	St. Gregory Rd	Glendale	Glendale	2012	050245		Glendale	Glendale	As needed
	concrete channel, then into a natural									
No	streambed.		Glendale	Glendale	2013	050255		Glendale	Glendale	As needed
	E/S. Figueroa St. N/O. Foxglove Rd. 2									
Yes	grates.	Foxglove Rd	Glendale	Glendale	2012	050277		Glendale	Glendale	As needed
Yes	N/O. 3430 Figueroa St. E/S. 2 grates.		Glendale	Glendale	2012	050285		Glendale	Glendale	As needed
	Across from 3604 Saint Elizabeth Rd. N/S. 2									
Yes	grates.		Glendale	Glendale	2012	050300		Glendale	Glendale	As needed
N/	2604 Spint Elizabeth Dd. S/S. 2 grates			Olamiala	0040	050305		Glendale	Glendale	As needed
Yes	3604 Saint Elizabeth Rd. S/S. 2 grates. E/S. Figueroa St. S/O. San Augustine Dr. 1		Glendale	Giendale	2012	050305		Giendale	Giendale	As needed
Yes	arate.	San Augustine Dr	Glendale	Glandala	2012	050310		Glendale	Glendale	As needed
165	S/S San Augustine Dr. E/O. Figueroa St. 1		Gieriuaie	Gieridale	2012	030310		Clenuale	Oleridale	
Yes	grate.	San Augustine Dr	Glendale	Glendale	2012	050315		Glendale	Glendale	As needed
103	S/S. San Augustine Dr. E/O. Figueroa St. 2		Sichale		2012				0.0110010	
Yes	grates. Water flows from 050315.	Figueroa St	Glendale	Glendale	2012	050316		Glendale	Glendale	As needed
	N/S. San Augustine Dr. E/O. Figueroa St.	<b>U</b>								
Yes	Metal lid.	Figueroa St	Glendale	Glendale	2012	050320		Glendale	Glendale	As needed

Col. 1	Col. 2	Col. 3	Col. 4	Col. 5	Col. 6	Col. 7	Col. 8	Col. 9	Col. 10	Col. 11
FCD(s)		Nearest Cross	FCD	Maintained	Installation		СВ		Maintained	Maintenance and other
Installed	FCD Location	Street	Owner	Ву	Date	CB ID	Туре	CB Owner	Ву	O&M comments
Yes	3823 San Augustine Dr. N/S. Metal lid.		Glendale	Clandala	2012	050335		Glendale	Glendale	As needed
Tes	3820 San Augustine Dr. S/S. Metal lid.		Gieriuaie	Gleridale	2012	000000		Oleriuale	Clendale	ASTIEEded
Yes	Water flows from 050335.		Glendale	Glendale	2013	050340		Glendale	Glendale	As needed
	3875 Karen Lynn Dr. W/S. Metal lid. Water									
Yes	flows from 050365 & 050370.		Glendale	Glendale	2012	050360		Glendale	Glendale	As needed
	Across from 3875 Karen Lynn Dr. E/S. Metal									
Yes	lid.		Glendale	Glendale	2012	050365		Glendale	Glendale	As needed
Yes	3900 Karen Lynn Dr. S/S. 1 grate.		Glendale	Glendale	2012	050370		Glendale	Glendale	As needed
	San Augustine Dr. Water flows through 18"									
Yes	RCP., Energy Dissipater, into PRIVATE	San Augustine Dr	Glendale	Glendale	2012	050375		Glendale	Glendale	As needed
Yes	3610 Chevy Chase Dr. S/S. Metal lid.		Glendale		2012	050380		Glendale	Glendale	As needed
100	W/S. Fullmoon Dr. S/O. Chevy Chase Dr. 2		Ciciliadic		2012			Clonadio		
Yes	grates.		Glendale	Glendale	2012	050385		Glendale	Glendale	As needed
	N/S. Chevy Chase Dr. E/O. Emerald Isle Dr.									
Yes	Metal lid.	Emerald Isle Dr	Glendale	Glendale	2012	050400		Glendale	Glendale	As needed
	N/S. Chevy Chase Dr. E/O. Emerald Isle Dr.									
Yes	Metal lid. Water flows from 050400.	Emerald Isle Dr	Glendale	Glendale	2012	050401		Glendale	Glendale	As needed
	W/S. Emerald Isle Dr. N/O. Grangemont Rd.							<u>.</u>		
Yes	1 grate.	Grangemont Rd.	Glendale	Glendale	2012	050455		Glendale	Glendale	As needed
Yes	S/S. Kirkham Dr. W/O. Emerald Isle Dr. 1 grate. Water flows from 050475.	Emerald Isle Dr	Glendale	Glandala	2012	050470		Glendale	Glendale	As needed
163	N/S. Kirkham Dr. W/O. Emerald Isle Dr.		Oleridale	Oleridale	2012	000470		Ciciliaale	Cleridale	
Yes	Metal lid.	Emerald Isle Dr	Glendale	Glendale	2012	050475		Glendale	Glendale	As needed
	S/S. Chevy Chase Dr. E/O. Sussex Ct. 2									
Yes	grates.	Sussex Ct	Glendale	Glendale	2012	050675		Glendale	Glendale	As needed
	N/S. Chevy Chase Dr. @ Sussex Ct. Metal									
Yes	lid.	Sussex Ct	Glendale	Glendale	2012	050685		Glendale	Glendale	As needed
	N/S. Sussex Ct. E/O. Chevy Chase Dr. 2							<u>.</u>		
Yes	grates.	Chevy Chase Dr	Glendale	Glendale	2012	050686		Glendale	Glendale	As needed
	E/S. Buckingham Pl. N/O. Buckingham Rd.		Clandala	Clandala	0010	050700		Clandala	Clandala	As possed
No	1 grate.		Glendale	Giendale	2013	050700		Glendale	Glendale	As needed

Col. 1	Col. 2	Col. 3	Col. 4	Col. 5	Col. 6	Col. 7	Col. 8	Col. 9	Col. 10	Col. 11
FCD(s)		Nearest Cross	FCD	Maintained	Installation		CB		Maintained	Maintenance and other
Installed	FCD Location	Street	Owner	By	Date	CB ID	Туре	CB Owner	Ву	O&M comments
	Cul-de-sac Buckingham Pl. N/O.									
Yes	Buckingham Rd. Metal lid.	Buckingham Rd	Glendale	Glendale	2012	050705		Glendale	Glendale	As needed
	N/S. Buckingham Rd. E/O. Buckingham Pl.									
Yes	Metal lid.	Buckingham Pl	Glendale	Glendale	2012	050710		Glendale	Glendale	As needed
	S/S. Buckingham Rd. E/O. Buckingham Pl.									
Yes	1 grate.	Buckingham Pl	Glendale	Glendale	2012	050711		Glendale	Glendale	As needed
	3000 Block, Camino San Rafael E/S. Metal									
Yes	lid.		Glendale	Glendale	2013	050725		Glendale	Glendale	As needed
	3000 Block, Camino San Rafael E/S. Metal									
Yes	lid.		Glendale	Glendale	2013	050730		Glendale	Glendale	As needed
	3000 Block, Camino San Rafael W/S., S/O.							<u>.</u>		
Yes	Thurlene Extension. Metal lid.	Thurlene Extension	Glendale	Glendale	2013	050745		Glendale	Glendale	As needed
	3000 Block, Camino San Rafael W/S., S/O.					050750				
Yes	Thurlene Extension. Metal lid.	Thurlene Extension	Glendale	Glendale	2013	050750		Glendale	Glendale	As needed
	3000 Block, Camino San Rafael W/S., N/O.	Thurley - Extension			0040	050755		Claudala	Claudala	As as a she d
Yes	Thurlene Extension. Metal lid.	Thurlene Extension	Glendale	Glendale	2013	050755		Glendale	Glendale	As needed
	3000 Block, Camino San Rafael. E/S., N/O.	Thurlong Extension		Olevelala	0040	50760		Clandala	Glendale	As possed
Yes	Thurlene Extension. Metal lid.	Thurlene Extension	Glendale	Glendale	2012	50760		Glendale	Giendale	As needed
	3000 Block, Camino San Rafael. W/S. Four drain holes from V-Ditch.		Claudala	Claudala	2012	50765		Glendale	Glendale	As needed
Yes	3000 Block, Camino San Rafael. E/S. Metal		Glendale	Giendale	2013	50765		Gieriuale	Gieriuaie	As needed
Vaa	lid.		Glendale	Glendale	2013	50770		Glendale	Glendale	As needed
Yes	3000 Block, Camino San Rafael. W/S.,		Giendale	Giendale	2013	30770		Gieriuale	Gleriuale	As needed
Yes	S/O. Ridge Motorway. Gate #1, Metal lid.	Ridge Motorway	Glendale	Glendale	2012	50775		Glendale	Glendale	As needed
165	3000 Block, Camino San Rafael. E/S., S/O.		Gieriuaie	Gleriuale	2012	30773		Olendale	Cicildaic	
Yes	Ridge Motorway. Gate #1, Metal lid.	Ridge Motorway	Glendale	Glendale	2013	50780		Glendale	Glendale	As needed
103	3000 Block, Camino San Rafael. E/S., S/O.		Oleridale	Cleridale	2013	00700		Ciciliadic	Cloridale	
Yes	Ridge Motorway. Gate #1, Metal lid.		Glendale	Glendale	2012	050785		Glendale	Glendale	As needed
103					2012					
No	Dead-end of Kirkby Rd. W/O. Verdugo Rd.		Glendale	Glendale	2013	060010		Glendale	Glendale	As needed
					2010					
Yes	W/S Verdugo & Canada "Y" under bridge	Canada	Glendale	Glendale	2007	060011		Glendale	Glendale	As needed
	Canada Blvd. At Verdugo Rd. "Y" , under									
No	Ped. Bridge.		Glendale	Glendale	2013	060012		Glendale	Glendale	As needed

Col. 1	Col. 2	Col. 3	Col. 4	Col. 5	Col. 6	Col. 7	Col. 8	Col. 9	Col. 10	Col. 11
FCD(s) Installed	FCD Location	Nearest Cross Street	FCD Owner	Maintained By	Installation Date	CB ID	СВ Туре	CB Owner	Maintained By	Maintenance and other O&M comments
Yes	1904 Verdugo Loma Dr. S/S. Metal lid	Canada	Glendale	Glendale	2013	060015		Glendale	Glendale	As needed
Yes	S/S. Kirkby Rd. E/O. Verdugo Rd. 2 grates	Verdugo	Glendale	Glendale	2013	060025		Glendale	Glendale	As needed
Yes	N/S Kirkby Rd. E/O. Verdugo Rd. 2 grates	Verdugo	Glendale	Glendale	2013	060030		Glendale	Glendale	As needed
Yes	E/S. Verdugo Rd. N/O. Kirkby Rd.	Kirkby	Glendale	Glendale	2013	060035		Glendale	Glendale	As needed
No	W/S. Verdugo Rd. @ Sherer Ln		Glendale	Glendale	2013	060040		Glendale	Glendale	As needed
Yes	E/S Verdugo Rd N/O Sherer Ln	Sherer Ln	Glendale	Glendale	2006	060045		Glendale	Glendale	As needed
No	S/S. Sherer Ln. E/O. Verdugo Rd		Glendale	Glendale	2013	060055		Glendale	Glendale	As needed
No	N/S. Sherer Ln. E/O. Verdugo Rd		Glendale	Glendale	2013	060060		Glendale	Glendale	As needed
No	N/S. Sherer Ln. S/O. Loma Vista Rd.		Glendale	Glendale	2013	060065		Glendale	Glendale	As needed
No	W/S. Loma Vista Rd. N/O. Sherer Ln		Glendale	Glendale	2013	060070		Glendale	Glendale	As needed
Yes	S/S. Sherer Ln. E/O. Loma Vista Rd	Loma Vista	Glendale	Glendale	2013	060075		Glendale	Glendale	As needed
Yes	1999 Sherer Ln. W/S. 1 grate.		Glendale	Glendale	2013	060078		Glendale	Glendale	As needed
Yes	S/S. Crestshire Dr. E/O. Sherer Ln.	Sherer	Glendale	Glendale	2013	060090		Glendale	Glendale	As needed
No	E/S. Sherer Ln. N/O. Crestshire Dr. 2 grates.		Glendale	Glendale		060080		Glendale	Glendale	As needed
No	N/S. Crestshire Dr. E/O. Sherer Ln.		Glendale	Glendale		060085		Glendale	Glendale	As needed
No	S/S. Crestshire Dr. E/O. Sherer Ln.		Glendale	Glendale		60091		Glendale	Glendale	As needed
No	S/S. Crestshire Dr. E/O. Sherer Ln.		Glendale	Glendale		60092		Glendale	Glendale	As needed

Col. 1	Col. 2	Col. 3	Col. 4	Col. 5	Col. 6	Col. 7	Col. 8	Col. 9	Col. 10	Col. 11
FCD(s) Installed	FCD Location	Nearest Cross Street	FCD Owner	Maintained By	Installation Date	CB ID	CB Type	CB Owner	Maintained By	Maintenance and other O&M comments
No	W/S. Verdugo Rd. S/O. Oak Knoll Rd.		Glendale	Glendale		60095		Glendale	Glendale	As needed
No	E/S. Verdugo Rd. S/O. Oak Knoll Rd.		Glendale	Glendale		60100		Glendale	Glendale	As needed
Yes	E/S. Cathay St. S/O. Hillside Dr. 1	Hillside	Glendale	Glendale	2013	060111		Glendale	Glendale	As needed
No	N/S. Wabasso Way. W/O. Verdugo Rd.		Glendale	Glendale		060155		Glendale	Glendale	As needed
No	S/S. Wabasso Way. W/O. Verdugo Rd.		Glendale	Glendale		060160		Glendale	Glendale	As needed
No	E/S. Verdugo Rd. S/O. Calafia St.		Glendale	Glendale	2013	060180		Glendale	Glendale	As needed
Yes	S/S. Calafia St. E/O. Verdugo Rd.	Verdugo	Glendale	Glendale	2013	060185		Glendale	Glendale	As needed
Yes	S/S. Calafia St. E/O. Verdugo Rd.	Verdugo	Glendale	Glendale	2013	060186		Glendale	Glendale	As needed
yes	N/S. Calafia St. E/O. Verdugo Rd.	Verdugo	Glendale	Glendale	2013	060190		Glendale	Glendale	As needed
Yes	N/S. Calafia St. E/O. Verdugo Rd.	Verdugo	Glendale	Glendale	2013	060191		Glendale	Glendale	As needed
No	N/S. Glorietta Ave. @ GWP sub station and Woodland Ave.		Glendale	Glendale		060340		Glendale	Glendale	As needed
No	2020 El Arbolita Dr. S/S. Metal lid.		Glendale	Glendale		060420		Glendale	Glendale	As needed
No	2021 El Arbolita Dr. N/S.		Glendale	Glendale		060425			Glendale	As needed
Yes	2091 El Arbolita Dr. E/S.		Glendale	Glendale	2013	060434		Glendale	Glendale	As needed
Yes	2091 El Arbolita Dr. E/S.		Glendale	Glendale	2013	060435		Glendale	Glendale	As needed
Yes	2096 El Arbolita Dr. W/S.		Glendale	Glendale	2013	060440		Glendale	Glendale	As needed
Yes	2104 El Arbolita Dr. W/S.		Glendale	Glendale	2013	060445		Glendale	Glendale	As needed

Col. 1	Col. 2	Col. 3	Col. 4	Col. 5	Col. 6	Col. 7	Col. 8	Col. 9	Col. 10	Col. 11
FCD(s) Installed	FCD Location	Nearest Cross Street	FCD Owner	Maintained By	Installation Date	CB ID	СВ Туре	CB Owner	Maintained By	Maintenance and other O&M comments
Yes	2125 El Arbolita Dr. E/S.		Glendale	Glendale	2013	060450		Glendale	Glendale	As needed
Yes	Cul-de-sac of El Arbolita Dr. S/O.		Glendale	Glendale	2013	060455		Glendale	Glendale	As needed
No	E/S. El Arbolita Dr. N/O. Montecito Dr.		Glendale	Glendale	2013	060462		Glendale	Glendale	As needed
No	E/S. El Arbolita Dr. S/O. Montecito Dr.		Glendale	Glendale	2013	060463		Glendale	Glendale	As needed
Yes	Dead-end of Amarillo Dr. N/S., W/O. El Arbolita Dr.		Glendale	Glendale	2013	060465		Glendale	Glendale	As needed
Yes	N/S. Montecito Dr. E/O. El Tovar Dr.	El Tovar Dr	Glendale	Glendale	2013	060466		Glendale	Glendale	As needed
Yes	N/S. Montecito Dr. E/O. El Arbolita Dr.	El Arbolita	Glendale	Glendale	2013	060467		Glendale	Glendale	As needed
Yes	S/S. Montecito Dr. E/O. El Arbolita Dr.	El Arbolita	Glendale	Glendale	2013	060468		Glendale	Glendale	As needed
Yes	3060 Sparr Blvd. N/O. Montecito Dr.	Montecito	Glendale	Glendale	2013	060477		Glendale	Glendale	As needed
Yes	N/S. Castera Ave. E/O. Verdugo Rd.		Glendale	Glendale	2013	060484		Glendale	Glendale	As needed
No	S/S Castera Ave. E/O. Verdugo Rd,		Glendale	Glendale	2013	060485		Glendale	Glendale	As needed
No	E/S. Verdugo Rd. Between Castera Ave. & Vickers Dr.		Glendale	Glendale	2013	060490		Glendale	Glendale	As needed
No	E/S. Verdugo Rd. Between Castera Ave. & Vickers Dr.		Glendale	Glendale	2013	060491		Glendale	Glendale	As needed
No	E/S. Verdugo Rd. Between Castera Ave. & Vickers Dr.		Glendale	Glendale	2013	060492		Glendale	Glendale	As needed
No	E/S. Verdugo Rd. Between Castera Ave. & Vickers Dr.		Glendale	Glendale	2013	060493		Glendale	Glendale	As needed
No	E/S. Verdugo Rd. Between Castera Ave. & Vickers Dr.		Glendale	Glendale	2013	060494		Glendale	Glendale	As needed
Yes	N/S. Valderas Dr. E/O. Clifton Pl.	Clifton	Glendale	Glendale	2012	060502		Glendale	Glendale	As needed

Col. 1	Col. 2	Col. 3	Col. 4	Col. 5	Col. 6	Col. 7	Col. 8	Col. 9	Col. 10	Col. 11
FCD(s) Installed	FCD Location	Nearest Cross Street	FCD Owner	Maintained By	Installation Date	CB ID	CB Type	CB Owner	Maintained By	Maintenance and other O&M comments
No	S/S. Broadview Dr. S/O. Valihi Way		Glendale	Glendale	2013	060546		Glendale	Glendale	As needed
No	N/S. Verdugo Blvd. W/O. Park Pl.		Glendale	Glendale	2013	060550		Glendale	Glendale	As needed
Yes	S/S. Valderas Dr. E/O. Clifton Pl.	Clifton	Glendale	Glendale	2012	060503		Glendale	Glendale	As needed
Yes	N/S. Verdugo Blvd. E/O. Park Pl.	Park	Glendale	Glendale	2012	060555		Glendale	Glendale	As needed
Yes	N/S. Rosecrest Dr. E/O. Stancrest Dr.		Glendale	Glendale	2013	060556		Glendale	Glendale	As needed
Yes	N/S. Rosecrest Dr. E/O. Stancrest Dr.	Stancrest	Glendale	Glendale	2012	060557		Glendale	Glendale	As needed
No	2060 Verdugo Blvd. S/S.		Glendale	Glendale	2013	060560		Glendale	Glendale	As needed
Yes	S/S. Rosecrest Dr. E/O. Stancrest Dr.	Stancrest	Glendale	Glendale	2012	060565		Glendale	Glendale	As needed
No	3472 Stancrest Dr. N/S. S/O. Rosecrest Dr.	Rosecrest	Glendale	Glendale	2013	060570		Glendale	Glendale	As needed
Yes	S/S. Stancrest Dr. W/O. route 2 freeway bridge	Rosecrest	Glendale	Glendale	2012	060575		Glendale	Glendale	As needed
Yes	W/S. Stancrest Frontage Road. E/O. freeway 1	Rosecrest	Glendale	Glendale	2012	060580		Glendale	Glendale	As needed
Yes	E/S. Stancrest Frontage Road. E/O. freeway 1		Glendale	Glendale	2012	060585		Glendale	Glendale	As needed
Yes	S/S. Verdugo Blvd. E/O. route 2 freeway		Glendale	Glendale	2012	060597		Glendale	Glendale	As needed
No	W/S. Stancrest Frontage Road. E/O. freeway 1		Glendale	Glendale	2013	060590		Glendale	Glendale	As needed
No	W/S. Stancrest Frontage Road. E/O. freeway 1		Glendale	Glendale	2013	060595		Glendale	Glendale	As needed
Yes	S/S. Verdugo Blvd. E/O. route 2 freeway		Glendale	Glendale	2012	060598		Glendale	Glendale	As needed
No	Dead-end of Stancrest Frontage Road, W/S.		Glendale	Glendale	2013	060600		Glendale	Glendale	As needed

Col. 1	Col. 2	Col. 3	Col. 4	Col. 5	Col. 6	Col. 7	Col. 8	Col. 9	Col. 10	Col. 11
FCD(s)		Nearest Cross	FCD	Maintained	Installation		CB		Maintained	Maintenance and other
Installed	FCD Location	Street	Owner	Ву	Date	CB ID	Туре	CB Owner	Ву	O&M comments
No	Dead-end of Stancrest Frontage Road, E/S.		Glendale	Glendale	2013	060605		Glendale	Glendale	As needed
	S/S. Verdugo Blvd. E/O. route 2 freeway off									
Yes	ramp S/S. Verdugo Blvd. E/O. route 2 freeway off		Glendale	Glendale	2012	060606		Glendale	Glendale	As needed
Yes	ramp		Glendale	Glendale	2012	060607		Glendale	Glendale	As needed
No	N/S. Verdugo Blvd. E/O. Hilldale Dr. (LCF)		Glendale	Glendale	2013	060608		Glendale	Glendale	As needed
Yes	E/S. Montrose Ave. N/O. Verdugo Blvd.	Verdugo	Glendale	Glendale	2012	060611		Glendale	Glendale	As needed
Yes	W/S Montrose Ave N/O Verdugo Blvd	Verdugo	Glendale	Glendale	2006	060612		Glendale	Glendale	As needed
No	W/S. Montrose Ave. N/O. Verdugo Blvd. @ 2012		Glendale	Glendale		060613		Glendale		As needed
Yes	S/S. Honolulu Ave. W/O. Verdugo Blvd.	Verdugo	Glendale	Glendale	2012	060615		Glendale	Glendale	As needed
Yes	N/S. Honolulu Ave. W/O. Verdugo Blvd.	Verdugo	Glendale	Glendale	2012	060620		Glendale	Glendale	As needed
No	2301 Honolulu		Glendale	Glendale	2013	060644		Glendale	Glendale	As needed
Yes	E/S. Wickham Way N/O. Honolulu Ave.	Honolulu	Glendale	Glendale	2012	060645		Glendale	Glendale	As needed
Yes	W/S. Wickham Way N/O. Honolulu Ave.	Honolulu	Glendale	Glendale	2012	060650		Glendale	Glendale	As needed
Yes	W/S. Roselawn Ave. N/O. Broadview Dr.	Broadview	Glendale	Glendale	2012	060665		Glendale	Glendale	As needed
Yes	E/S. Roselawn Ave. N/O. Broadview Dr.	Broadview	Glendale	Glendale	2012	060670		Glendale	Glendale	As needed
Yes	N/S. Broadview Ave. E/O. Roselawn Dr.	Roselawn	Glendale	Glendale	2012	060675		Glendale	Glendale	As needed
Yes	S/S. Broadview Ave. E/O. Roselawn Dr.	Roselawn	Glendale	Glendale	2012	060680		Glendale	Glendale	As needed
Yes	W/S. Roselawn Dr. S/O. Broadview Ave.	Broadview	Glendale	Glendale	2012	060685		Glendale	Glendale	As needed

Col. 1	Col. 2	Col. 3	Col. 4	Col. 5	Col. 6	Col. 7	Col. 8	Col. 9	Col. 10	Col. 11
FCD(s) Installed	FCD Location	Nearest Cross Street	FCD Owner	Maintained By	Installation Date	CB ID	СВ Туре	CB Owner	Maintained By	Maintenance and other O&M comments
Yes	S/S. Broadview Ave. W/O. Roselawn Dr.	Roselawn	Glendale	Glendale	2012	060690		Glendale	Glendale	As needed
yes	N/S. Broadview Ave. W/O. Roselawn Dr	Roselawn	Glendale	Glendale	2012	060695		Glendale	Glendale	As needed
Yes	1267 Oak Circle Dr.		Glendale	Glendale	2013	060700		Glendale	Glendale	As needed
Yes	Dead-end Valverde PI.		Glendale	Glendale	2013	060705		Glendale	Glendale	As needed
Yes	Dead end Mildine Dr.		Glendale	Glendale	2013	060710		Glendale	Glendale	As needed
Yes	S/S. La Crescenta Ave. E/O. Urquidez Ave.	Urquidez	Glendale	Glendale	2012	060715		Glendale	Glendale	As needed
Yes	N/S. La Crescenta Ave. E/O. Urquidez Ave.	Urquidez	Glendale	Glendale	2012	060720		Glendale	Glendale	As needed
No	S/S. La Crescenta Ave. at Las Palmas Ave.		Glendale	Glendale	2013	060730		Glendale	Glendale	As needed
Yes	S/S. La Crescenta Ave. and Las Palmas Ave	Las Palmas	Glendale	Glendale	2012	060731		Glendale	Glendale	As needed
No	N/S. La Crescenta Ave. and La Palmas Ave.		Glendale	Glendale	2013	060732		Glendale		As needed
No	W/S. Las Palmas Ave. N/O. La Crescenta Ave.		Glendale	Glendale	2013	060735		Glendale	Glendale	As needed
Yes	S/S Paloma E/O La Crescenta	La Crescenta	Glendale	Glendale	2007	060740		Glendale	Glendale	As needed
Yes	N/S Paloma E/O La Crescenta	La Crescenta	Glendale	Glendale	2007	060741		Glendale	Glendale	As needed
Yes	E/S. Downing Ave. N/O. La Crescenta Ave.	La Crescenta	Glendale	Glendale	2012	060745		Glendale	Glendale	As needed
Yes	W/S. Downing Ave. N/O. La Crescenta Ave.	La Crescenta	Glendale	Glendale	2012	060746		Glendale	Glendale	As needed
Yes	3222 La Crescenta Ave. & Downing Ave.	Downing	Glendale	Glendale	2012	060747		Glendale	Glendale	As needed
No	W/S. Verdugo Rd. N/O. La Crescenta Ave.		Glendale	Glendale	2013	060750		Glendale	Glendale	As needed

Col. 1	Col. 2	Col. 3	Col. 4	Col. 5	Col. 6	Col. 7	Col. 8	Col. 9	Col. 10	Col. 11
FCD(s) Installed	FCD Location	Nearest Cross Street	FCD Owner	Maintained By	Installation Date	CB ID	СВ Туре	CB Owner	Maintained By	Maintenance and other O&M comments
Yes	S/S. La Crescenta Ave. W/O. Verdugo Rd.	Verdugo	Glendale	Glendale	2012	060753		Glendale	Glendale	As needed
Yes	S/S. La Crescenta Ave. W/O. Verdugo Rd.	Verdugo	Glendale	Glendale	2012	060754		Glendale	Glendale	As needed
No	N/S. La Crescenta Ave. W/O. Verdugo Rd.		Glendale	Glendale	2013	060756		Glendale	Glendale	As needed
No	W/S. Canada Blvd. S/O. Verdugo Rd.		Glendale	Glendale	2013	060761		Glendale	Glendale	As needed
Yes	E/S. Canada Blvd. S/O. Verdugo Rd.	Verdugo	Glendale	Glendale	2012	060766		Glendale	Glendale	As needed
No	W/S. Canada Blvd. N/O. Santa Maria Ave.		Glendale	Glendale	2013	060770		Glendale	Glendale	As needed
No	E/S. Canada Blvd. N/O. Santa Maria Ave.		Glendale	Glendale	2013	060775		Glendale	Glendale	As needed
Yes	Dead-end of J. Lee Circle.	Beaudry	Glendale	Glendale	2013	060830		Glendale	Glendale	As needed
Yes	S/S. Daily Circle. E/O. Beaudry Terr.	Beaudry	Glendale	Glendale	2013	060835		Glendale	Glendale	As needed
Yes	S/S. Peters Circle. W/O. Beaudry Terr	Beaudry	Glendale	Glendale	2013	060840		Glendale		As needed
No	3278 Dora Verdugo Dr.,		Glendale	Glendale	2013	060841		Glendale	Glendale	As needed
Yes	E/S. Beaudry Terr. S/O. Barnes Cir.	Barnes	Glendale	Glendale	2013	060845		Glendale	Glendale	As needed
Yes	3163 Barnes Cir. N/S. flow to 060851 - captured		Glendale	Glendale	2013	060850		Glendale	Glendale	As needed
Yes	N/S. Barnes Cir. W/O. Beaudry Terr.	Beaudry	Glendale	Glendale	2013	060851		Glendale	Glendale	As needed
Yes	3221 Barnes Cir. S/S.	Beaudry	Glendale	Glendale	2013	060855		Glendale	Glendale	As needed
yes	3247 Barnes Cir. N/S.	Beaudry	Glendale	Glendale	2013	060857		Glendale	Glendale	As needed
Yes	N/S. Santa Maria Ave. W/O. Canada Blvd.	Canada	Glendale	Glendale	2012	060860		Glendale	Glendale	As needed

Col. 1	Col. 2	Col. 3	Col. 4	Col. 5	Col. 6	Col. 7	Col. 8	Col. 9	Col. 10	Col. 11
FCD(s)	00112	Nearest Cross	FCD	Maintained	Installation	001.7	CB	001. 0	Maintained	Maintenance and other
Installed	FCD Location	Street	Owner	By	Date	CB ID	Туре	CB Owner	By	O&M comments
No	S/S. Santa Maria Ave. W/O. Canada Blvd.		Glendale	Glendale	2013	60865		Glendale	Glendale	As needed
No	Dead-end of Sombra Dr. E/O. Canada Blvd. Foot note: CB. & lid is behind fences.		Glendale	Glendale	2013	60870		Glendale	Glendale	As needed
Yes	W/S. Canada Blvd. N/O. Don Carlos Ave. flow to 060901 - captured		Glendale	Glendale	2013	060900		Glendale	Glendale	As needed
Yes	W/S. Canada Blvd. N/O. Don Carlos Ave.	Don Carlos	Glendale	Glendale	2012	060901		Glendale	Glendale	As needed
No	N/S. Don Carlos Ave. W/O. Canada Blvd.		Glendale	Glendale	2013	60905		Glendale	Glendale	As needed
Yes	W/S. Canada Blvd. N/O. Del Valle Ave. flow to 060911 - captured		Glendale	Glendale	2013	060910		Glendale	Glendale	As needed
Yes	W/S. Canada Blvd. N/O. Del Valle Ave.	Del Valle	Glendale	Glendale	2012	060911		Glendale	Glendale	As needed
No	N/S. Del Valle Ave. W/O. Canada Blvd.		Glendale		2013	60930		Glendale	Glendale	As needed
yes	N/S. Sunshine Dr. W/O. Colina Dr.	Colina	Glendale	Glendale	2013	060943		Glendale		As needed
yes	N/S. Sunshine Dr. W/O. Colina Dr.	Colina	Glendale	Glendale	2013	060944		Glendale	Glendale	As needed
Yes	N/S. Sunshine Dr. W/O. Colina Dr.	Colina	Glendale	Glendale	2013	060945		Glendale	Glendale	As needed
Yes	N/S. Sunshine Dr. W/O. Colina Dr.	Colina	Glendale	Glendale	2013	060948		Glendale	Glendale	As needed
No	W/S.Canada Blvd. N/O. Verdugo Park entrance		Glendale	Glendale	2013	60950		Glendale	Glendale	As needed
No	E/S. Canada Blvd. N/O. Parking Lot # 34		Glendale	Glendale	2013	60955		Glendale	Glendale	As needed
No	W/S.Canada Blvd. S/O. Verdugo Park entrance.		Glendale	Glendale	2013	60960		Glendale	Glendale	As needed
No	W/S. Canada Blvd. S/O. Verdugo Park entrance.		Glendale	Glendale	2013	60961		Glendale	Glendale	As needed
No	E/S. Canada Blvd. S/O. Parking Lot # 34		Glendale	Glendale	2013	60965		Glendale	Glendale	As needed

Col. 1	Col. 2	Col. 3	Col. 4	Col. 5	Col. 6	Col. 7	Col. 8	Col. 9	0-1-40	0-1-11
	001. 2					Col. 7	Col. 8 CB	C0I. 9	Col. 10	Col. 11
FCD(s) Installed	FCD Location	Nearest Cross Street	FCD Owner	Maintained By	Installation Date	CB ID	Туре	CB Owner	Maintained By	Maintenance and other O&M comments
No	W/S. Canada Blvd. S/O. Verdugo Park entrance.		Glendale	Glendale	2013	060970		Glendale	Glendale	As needed
Yes	E/S. Canada Blvd. N/O. Colina Dr. 5	Colina	Glendale	Glendale	2012	060985		Glendale	Glendale	As needed
yes	W/S. Canada Blvd. N/O. Colina Dr. flow to 060989 - captured		Glendale	Glendale		060988		Glendale	Glendale	As needed
Yes	W/S. Canada Blvd. N/O. Colina Dr.	Colina	Glendale	Glendale	2012	060989		Glendale	Glendale	As needed
Yes	W/S. Canada Blvd. N/O. Colina Dr.	Colina	Glendale	Glendale	2012	060990		Glendale	Glendale	As needed
No	1308 Greenbrier Rd.		Glendale	Glendale	2013	070003		Glendale	Glendale	As needed
No	1315 Greenbrier Rd.		Glendale	Glendale	2013	070004		Glendale	Glendale	As needed
No	1465 Mountain Ave.		Glendale	Glendale	2013	070005		Glendale	Glendale	As needed
Yes	1365 E. Mountain St. Located on Greenbrier Rd. N/O. address,	Greenbrier	Glendale	Glendale	2012	070006		Glendale	Glendale	As needed
Yes	1400 Royal Blvd. Corner of Royal & Del Monte.	Del Monte	Glendale	Glendale	2013	070010		Glendale	Glendale	As needed
Yes	1400 Royal Blvd. Middle CB. of three.	Del Monte	Glendale	Glendale	2013	070011		Glendale	Glendale	As needed
Yes	1400 Royal Blvd. Located next to 1410 Royal Blvd.	Del Monte	Glendale	Glendale	2013	070012		Glendale	Glendale	As needed
No	1400 Royal Blvd. Located next to 1410 Royal Blvd.		Glendale	Glendale	2013	070015		Glendale	Glendale	As needed
Yes	1431 Royal Blvd. Located on Imperial at Royal.	Imperial	Glendale	Glendale	2013	070020		Glendale	Glendale	As needed
Yes	1441 Royal Blvd. Located on Imperial at Royal	Imperial	Glendale	Glendale	2013	070025		Glendale	Glendale	As needed
Yes	1447 S/S. Royal Blvd.		Glendale	Glendale	2013	070030		Glendale	Glendale	As needed
Yes	1450 Royal Blvd. N/O. Moreno Dr.	Moreno	Glendale	Glendale	2013	070035		Glendale	Glendale	As needed

Col. 1	Col. 2	Col. 3	Col. 4	Col. 5	Col. 6	Col. 7	Col. 8	Col. 9	Col. 10	Col. 11
FCD(s) Installed	FCD Location	Nearest Cross Street	FCD Owner	Maintained By	Installation Date	CB ID	СВ Туре	CB Owner	Maintained By	Maintenance and other O&M comments
No	1835 Los Flores Dr.		Glendale	Glendale	2013	070050		Glendale	Glendale	As needed
No	1860 Los Flores Dr.		Glendale	Glendale	2013	070055		Glendale	Glendale	As needed
Yes	Across from 1860 Los Flores Dr.		Glendale	Glendale	2013	070060		Glendale	Glendale	As needed
Yes	Across from 1643 Moreno Dr.		Glendale	Glendale	2013	070065		Glendale	Glendale	As needed
Yes	1474 Royal Blvd. Located on Puebla Dr.		Glendale	Glendale	2013	070070		Glendale	Glendale	As needed
Yes	1502 Royal Blvd. Located on Puebla Dr.	Puebla	Glendale	Glendale	2013	070075		Glendale	Glendale	As needed
Yes	1502 Royal Blvd.		Glendale	Glendale	2013	070080		Glendale	Glendale	As needed
Yes	1520 Arboles Dr.		Glendale	Glendale	2013	070085		Glendale	Glendale	As needed
Yes	1533 Arboles Dr.		Glendale	Glendale	2013	070090		Glendale	Glendale	As needed
Yes	1533 Arboles Dr.		Glendale	Glendale	2013	070091		Glendale	Glendale	As needed
Yes	1530 Arboles Dr.		Glendale	Glendale	2013	070095		Glendale	Glendale	As needed
Yes	914 Kilmary		Glendale	Glendale	2007	070230		Glendale	Glendale	As needed
Yes	1458 Royal Blvd.		Glendale	Glendale	2013	070031		Glendale	Glendale	As needed
Yes	1450 Royal Blvd. N/O. Moreno Dr. next to drain 070035		Glendale	Glendale	2013	070033		Glendale	Glendale	As needed
Yes	1450 Royal Blvd. Located on Moreno Dr.	Moreno	Glendale	Glendale	2013	070039		Glendale	Glendale	As needed
Yes	1450 Royal Blvd. Located on Moreno Dr.	Moreno	Glendale	Glendale	2013	070040		Glendale	Glendale	As needed
Yes	1446 Royal Blvd. Located on Moreno Dr.	Moreno	Glendale	Glendale	2013	070045		Glendale	Glendale	As needed

<u> </u>	0.1.0	0.1.0		<u></u>	0.1.0	<u> </u>				0.1.44
Col. 1	Col. 2	Col. 3 Nearest Cross	Col. 4 FCD	Col. 5 Maintained	Col. 6	Col. 7	Col. 8 CB	Col. 9	Col. 10 Maintained	Col. 11 Maintenance and other
FCD(s) Installed	FCD Location	Street	Owner	By	Installation Date	CB ID	Туре	CB Owner	By	O&M comments
Yes	1446 Royal Blvd. Located on Moreno Dr.	Moreno	Glendale	Glendale	2013	070046		Glendale	Glendale	As needed
Yes	1502 Royal Blvd.		Glendale	Glendale	2013	070081		Glendale	Glendale	As needed
Yes	1502 Royal Blvd.		Glendale	Glendale	2013	070082		Glendale	Glendale	As needed
Yes	Alcalde Way @ Alcalde Dr. LACSD.	Alcalde	Glendale	Glendale	2013	070110		Glendale	Glendale	As needed
Yes	1501 Arboles Dr. Located on Royal Blvd	Royal Blvd	Glendale	Glendale	2013	070115		Glendale	Glendale	As needed
Yes	1501 Arboles Dr. Located on Royal Blvd.	Royal Blvd	Glendale	Glendale	2013	070116		Glendale	Glendale	As needed
No	1510 Royal Blvd. Located on Princes Dr.		Glendale	Glendale	2013	070120		Glendale	Glendale	As needed
No	Across from 1333 Torres Dr.		Glendale	Glendale	2013	070125		Glendale	Glendale	As needed
No	E/O. 1408 Torres Dr.		glendale	Glendale	2013	070130		Glendale	Glendale	As needed
Yes	1011 Old Phillips Rd.		Glendale	Glendale	2013	070134		Glendale	Glendale	As needed
No	1011 Old Phillips Rd.		Glendale	Glendale	2013	070135		Glendale	Glendale	As needed
No	Across from 1011 Old Phillips Rd.		Glendale	Glendale	2013	070136		Glendale	Glendale	As needed
Yes	1022 Old Phillips Rd. Located on Kildonan Dr.	Kildonan	Glendale	Glendale	2013	070140		Glendale	Glendale	As needed
Yes	1022 Old Phillips Rd. Located on Kildonan Dr.	Kildonan	Glendale	Glendale	2013	070141		Glendale	Glendale	As needed
Yes	1102 Trafalgar Dr.	Old Phillips	Glendale	Glendale	2013	070142		Glendale	Glendale	As needed
Yes	1114 Trafalgar Dr.	Old Phillips	Glendale	Glendale	2013	070143		Glendale	Glendale	As needed
Yes	1101 Trafalgar Dr.	Old Phillips	Glendale	Glendale	2013	070144		Glendale	Glendale	As needed

Col. 1	Col. 2	Col. 3	Col. 4	Col. 5	Col. 6	Col. 7	Col. 8	Col. 9	Col. 10	Col. 11
FCD(s)	001.2	Nearest Cross	FCD	Maintained	Installation	001. 7	CB	001. 0	Maintained	Maintenance and other
Installed	FCD Location	Street	Owner	By	Date	CB ID	Туре	CB Owner	By	O&M comments
Yes	1030 Old Phillips Rd.		Glendale	Glendale	2013	070150		Glendale	Glendale	As needed
	1033 Old Phillips Rd. Located on Moorside									
Yes	Dr.	Moorside	Glendale	Glendale	2013	070155		Glendale	Glendale	As needed
	1045 Old Phillips Rd. Located on Moorside									
Yes	Dr.	Moorside	Glendale	Glendale	2013	070160		Glendale	Glendale	As needed
Yes	858 Moorside Dr.	Old Phillips	Glendale	Glendale	2013	070161		Glendale	Glendale	As needed
Yes	901 Moorside Dr.	Old Phillips	Glendale	Glendale	2013	070162		Glendale	Glendale	As needed
Yes	1045 Old Phillips Rd.		Glendale	Glendale	2013	070165		Glendale	Glendale	As needed
Yes	930 Whitehaven Ter	Old Phillips	Glendale	Glendale	2013	070170		Glendale	Glendale	As needed
No	1071 Old Phillips Rd. Located across from 930 Whitehaven Ter.		Glendale	Glendale	2013	070175		Glendale	Glendale	As needed
Yes	1066 Old Phillips Rd. Located on Wolverton Ter.	Wolverton	Glendale	Glendale	2013	070180		Glendale	Glendale	As needed
Yes	1076 Old Phillips Rd. Located on Wolverton Ter.	Wolverton	Glendale	Glendale	2013	070185		Glendale	Glendale	As needed
Yes	1076 Old Phillips Rd.		Glendale		2013	070190		Glendale	Glendale	As needed
	1091 Old Phillips Rd. Located on Penshore			Clonicale	2010			Ciciliaalo		
No	Ter.		Glendale	Glendale	2013	070200		Glendale	Glendale	As needed
Yes	930 Penshore Ter.	Old Phillips	Glendale	Glendale	2013	070205		Glendale	Glendale	As needed
No	1091 Old Phillips Rd.		Glendale	Glendale	2013	070206		Glendale	Glendale	As needed
No	1100 Old Phillips Rd. Located on Bramford Dr.		Glendale	Glendale	2013	070210		Glendale	Glendale	As needed
Yes	1100 Old Phillips Rd.		Glendale	Glendale	2013	070215		Glendale	Glendale	As needed
Yes	920 Stewarton Way.	Old Phillips	Glendale	Glendale	2013	070220		Glendale	Glendale	As needed

Col. 1	Col. 2	Col. 3	Col. 4	Col. 5	Col. 6	Col. 7	Col. 8	Col. 9	Col. 10	Col. 11
FCD(s) Installed	FCD Location	Nearest Cross Street	FCD Owner	Maintained By	Installation Date	CB ID	СВ Туре	CB Owner	Maintained By	Maintenance and other O&M comments
	1111 Old Phillips Rd. Located on Stewarton									
yes	Way.	Stewarton	Glendale	Glendale	2013	070225		Glendale	Glendale	As needed
Yes	935 Kilmary Dr.	Old Phillips	Glendale		2013	070235		Glendale	Glendale	As needed
yes	1102 La Zanja Dr. Locate on Ethel St. N/O. La Zanja Dr.	Ethel	Glendale	Glendale	2013	070370		Glendale	Glendale	As needed
Yes	1400 Ethel St.		Glendale	Glendale	2012	070375		Glendale	Glendale	As needed
Yes	834 Cavanagh Rd.		Glendale	Glendale	2013	070391		Glendale	Glendale	As needed
Yes	930 Cavanagh Rd. Pipe access		Glendale	Glendale	2013	070395		Glendale	Glendale	As needed
Yes	606 Boligh Rd. Located in cul-de-sac of Boligh Rd.		Glendale	Glendale	2013	070400		Glendale	Glendale	As needed
Yes	1550 Melwood Rd. Located across from 1550 Melwood Rd. @ Secclusion Dr.		Glendale	Glendale	2013	070405		Glendale	Glendale	As needed
Yes	2032 Rimcrest Dr.		Glendale	Glendale	2013	070430		Glendale	Glendale	As needed
Yes	2026 Rimcrest Dr.		Glendale	Glendale	2013	070440		Glendale	Glendale	As needed
Yes	2021 Rimcrest Dr.		Glendale	Glendale	2013	070442		Glendale	Glendale	As needed
Yes	921 E. Mountain St.		Glendale	Glendale	2013	070525		Glendale	Glendale	as needed
No	1139 N. Brand Blvd.		Glendale	Glendale	2013	070540		Glendale	Glendale	As needed
No	Cielito Dr. @ Ridgeview Dr. Located across from 070455		Glendale	Glendale	2013	070455		Glendale	Glendale	As needed
No	800 E Glenoaks Blvd. S/S. Concrete lid.		Glendale	Glendale	2013	070605		Glendale		As needed
Yes	501 E Glenoaks		Glendale	Glendale	2007	070610		Glendale	Glendale	As needed
No	501 E. Glenoaks Blvd. Located on Jackson		Glendale	Glendale	2013	070615		Glendale	Glendale	As needed

Col. 1	Col. 2	Col. 3	Col. 4	Col. 5	Col. 6	Col. 7	Col. 8	Col. 9	Col. 10	Col. 11
FCD(s) Installed	FCD Location	Nearest Cross Street	FCD Owner	Maintained By	Installation Date	CB ID	СВ Туре	CB Owner	Maintained By	Maintenance and other O&M comments
Yes	500 E Glenoaks		Glendale	Glendale	2007	070620		Glendale	Glendale	As needed
Yes	301 E. Glenoaks Blvd. 70' E/O. Louise St.	Louise	Glendale	Glendale	2012	070625		Glendale	Glendale	As needed
Yes	S/S Monterey E/O Glendale	Glendale	Glendale	Glendale	2007	070630		Glendale	Glendale	As needed
Yes	100 E. Glenoaks Blvd. N/S.		Glendale	Glendale	2012	070636		Glendale	Glendale	As needed
No	724 N. Jackson St. Location on Monterey Ave.		Glendale	Glendale	2013	070665		Glendale	Glendale	As needed
No	N/S. Lexington Dr. W/O. Verdugo Rd.		Glendale	Glendale	2013	070760		Glendale	Glendale	As needed
No	S/S. Lexington Dr. W/O. Verdugo Rd.		Glendale	Glendale	2013	070763		Glendale	Glendale	As needed
Yes	708 N. Kenwood St. In cul-de-sac.		Glendale	Glendale	2013	070655		Glendale	Glendale	As needed
Yes	708 N. Jackson St. Next to bridge over 134 freeway.		Glendale	Glendale	2013	070660		Glendale	Glendale	As needed
Yes	Across from 724 N. Jackson St. on Monterey Ave. N/E. corner.	Monterey	Glendale	Glendale	2012	070670		Glendale	Glendale	As needed
Yes	708 N. Isabel St in cul-de-sac.		Glendale	Glendale	2012	070675		Glendale	Glendale	As needed
Yes	714 N. Howard St. in cul-de-sac.		Glendale	Glendale	2012	070680		Glendale	Glendale	As needed
Yes	708 N. Geneva St.		Glendale	Glendale	2012	070685		Glendale	Glendale	As needed
Yes	N/S. Monterey Ave. E/O. Coronado Dr.	Coronado	Glendale	Glendale	2012	070701		Glendale	Glendale	As needed
Yes	W/S. of Cordova St. N/O. Monterey Ave.	Monterey	Glendale	Glendale	2012	070705		Glendale	Glendale	As needed
Yes	E/S. of Cordova St. N/O. Monterey Ave.	Monterey	Glendale	Glendale	2012	070710		Glendale	Glendale	As needed
Yes	W/S. of Portola St. N/O. Monterey Ave.	Monterey	Glendale	Glendale	2013	070720		Glendale	Glendale	As needed

Col. 1	Col. 2	Col. 3	Col. 4	Col. 5	Col. 6	Col. 7	Col. 8	Col. 9	Col. 10	Col. 11
FCD(s)		Nearest Cross	FCD	Maintained	Installation		CB		Maintained	Maintenance and other
Installed	FCD Location	Street	Owner	Ву	Date	CB ID	Туре	CB Owner	Ву	O&M comments
Yes	E/S. of Portola St. N/O. Monterey Ave.	Monterey	Glendale	Glendale	2013	070725		Glendale	Glendale	As needed
Yes	S/S. of Monterey Ave. E/O. Glendale Ave	Glendale	Glendale	Glendale	2012	070730		Glendale	Glendale	As needed
Yes	W/S. of Adams St. N/O. Monterey Ave.	Monterey	Glendale	Glendale	2013	070740		Glendale	Glendale	As needed
Yes	W/S. of Adams St. N/O. Monterey Ave. 6 grates	Monterey	Glendale	Glendale	2013	070745		Glendale	Glendale	As needed
Yes	Cul-de-sac of Naranja St. S/O. Monterey Ave. Metal lid.	Monterey	Glendale	Glendale	2013	070750		Glendale	Glendale	As needed
Yes	N/S. @ 221 Monterey Rd. Wilson Middle School. Metal lid		Glendale	Glendale	2013	070753		Glendale	Glendale	As needed
Yes	N/S Harvard E/O San Fernando Rd	San Fernando	Glendale	Glendale	2007	080010		Glendale	Glendale	As needed
Yes	E/S. San Fernando Rd. S/O. Broadway. Concrete lid.	Broadway	Glendale	Glendale	2012	080095		Glendale	Glendale	As needed
Yes	N/S. Broadway E/O. San Fernando Rd. 6 grates.	San Fernando	Glendale	Glendale	2012	080105		Glendale	Glendale	As needed
No	S/S. Wilson Ave. E/O. San Fernando Rd. Concrete lid.		Glendale	Glendale	2013	080130		Glendale	Glendale	As needed
Yes	S/S California St. E/O. San Fernando Rd. Concrete lid.	San Fernando	Glendale	Glendale	2012	080170		Glendale	Glendale	As needed
Yes	N/S. California St. E/O San Fernando Rd. Concrete lid.	San Fernando	Glendale	Glendale	2012	080175		Glendale	Glendale	As needed
Yes	E/S. San Fernando Rd. N/O Milford St. 6 grates.	Milford	Glendale	Glendale	2012	080180		Glendale	Glendale	As needed
Yes	E/S. San Fernando Rd. N/O Milford St. Water flows to 080180	Milford	Glendale	Glendale	2012	080181		Glendale	Glendale	As needed
Yes	E/S. San Fernando Rd. S/O. Doran St. Metal lid.	Doran	Glendale	Glendale	2012	080185		Glendale	Glendale	As needed
Yes	W/S. San Fernando Rd. S/O. Doran St. 2 grates.	Doran	Glendale	Glendale	2012	080186		Glendale	Glendale	As needed
Yes	N/S. Doran St. E/O. San Fernando Rd. 2 grates.	San Fernando	Glendale	Glendale	2012	080190		Glendale	Glendale	As needed

Col. 1	Col. 2	Col. 3	Col. 4	Col. 5	Col. 6	Col. 7	Col. 8	Col. 9	Col. 10	Col. 11
FCD(s)		Nearest Cross	FCD	Maintained	Installation		СВ		Maintained	Maintenance and other
Installed	FCD Location	Street	Owner	Ву	Date	CB ID	Туре	CB Owner	Ву	O&M comments
	N/S. Doran St. E/O. Commercial St. 4									
Yes	grates.	Commercial	Glendale	Glendale	2012	080196		Glendale	Glendale	As needed
Yes	N/S. Doran St. E/O. Commercial St. 4 grates.	Commercial	Glendale	Clandala	2012	080197		Glendale	Glendale	As needed
165		Commercial	Gieriuaie	Gieriuale	2012	000137		Gieriuale	Gieridale	
Yes	E/S Kenilworth N/O Colorado	Colorado Blvd	Glendale	Glendale	2007	080210		Glendale	Glendale	As needed
	N/S. Colorado Blvd. E/O. Kenilworth Ave.									
No	Metal lid.		Glendale	Glendale	2013	080215		Glendale		As needed
Yes	243 S. Brand Blvd. W/S. N/O. Colorado Blvd. Metal lid.	Colorado	Glendale	Clandala	2012	080285		Glendale	Glendale	As needed
165		Colorado	Gieriuale	Gieridale	2012	000203		Gieriuale	Gieridale	
Yes	N/S. Wilson Ave. E/O. Central Ave. 4 Grates	Central	Glendale	Glendale	2012	080300		Glendale	Glendale	As needed
Yes	S/S. Wilson Ave. E/O Central Ave. 2 Grates	Central	Glendale	Glendale	2012	080305		Glendale	Glendale	As needed
Yes	S/O Wilson dead end of big 5 alley 1 grate	Orange	Glendale	Glendale	2012	080310		Glendale	Glendale	As needed
No	S/S.Goode Ave. E/O. Central Ave. 1 grate.		Glendale	Glendale	2013	090005		Glendale	Glendale	As needed
Yes	N/S Goode E/O Central	Central	Glendale	Glendale	2006	090010		Glendale	Glendale	As needed
No	E/S. Central Ave. N/O. Goode Ave. Terrazzo lid.		Glendale	Glendale	2013	090015		Glendale	Glendale	As needed
No	W/S. Central Ave. N/O. Goode Ave. Metal lid.		Glendale	Glendale	2013	090020		Glendale	Glendale	As needed
Yes	E/S Central S/O Arden	Arden	Glendale	Glendale	2007	090025		Glendale	Glendale	As needed
Yes	S/S Arden E/O Central	Central	Glendale	Glendale	2007	090030		Glendale	Glendale	As needed
Yes	N/S Arden E/O Central	Central	Glendale	Glendale	2007	090035		Glendale	Glendale	As needed
Yes	N/S Glenoaks E/O Pacific	Pacific	Glendale	Glendale	2007	090045		Glendale	Glendale	As needed
Yes	Glenoaks Blvd. S/S Center island. E/O Pacific Ave. Metal lid.		Glendale	Glendale	2013	090046		Glendale	Glendale	As needed

Col. 1	Col. 2	Col. 3	Col. 4	Col. 5	Col. 6	Col. 7	Col. 8	Col. 9	Col. 10	Col. 11
FCD(s) Installed	FCD Location	Nearest Cross Street	FCD Owner	Maintained By	Installation Date	CB ID	СВ Туре	CB Owner	Maintained By	Maintenance and other O&M comments
No	S/S. Glenoaks Blvd. E/O Pacific Ave. Metal lid.		Glendale	Glendale	2013	090047		Glendale	Glendale	As needed
yes	1135 N. Central Ave. W/S. Oblong Metal lid.	Pacific	Glendale	Glendale	2013	090052		Glendale	Glendale	As needed
Yes	N/S Glenoaks E/O Central	Central	Glendale	Glendale	2007	090053		Glendale	Glendale	As needed
No	Glenoaks Blvd. S/S. Center island E/O Central Ave. Metal lid.		Glendale	Glendale	2013	090054		Glendale	Glendale	As needed
No	S/S Glenoaks Blvd. E/O. Central Ave. Metal lid.		Glendale	Glendale	2013	090055		Glendale	Glendale	As needed
No	E/S. Central Ave. S/O Glenoaks Service Road. Metal lid.		Glendale	Glendale	2013	090056		Glendale	Glendale	As needed
No	N/S. Glenoaks Service Road. E/O. Central Ave. Metat lid.		Glendale	Glendale	2013	090057		Glendale	Glendale	As needed
No	S/S. Glenoaks Service Road.@ San Rafael Ave. Metal lid.		Glendale	Glendale	2013	090060		Glendale	Glendale	As needed
No	N/S. Glenoaks Service Road. E/O San Rafael Ave. Metal lid.		Glendale	Glendale	2013	090065		Glendale	Glendale	As needed
No	E/S. San Rafael Ave. N/O. Glenoaks Service Road. Metal lid.		Glendale	Glendale	2013	090070		Glendale	Glendale	As needed
No	W/S. San Rafael Ave. N/O. Glenoaks Service Road. Metal lid.		Glendale	Glendale	2013	090075		Glendale	Glendale	As needed
No	S/S Glenoaks Service Road. E/O Pacific Ave. Metal lid.		Glendale	Glendale	2013	090080		Glendale	Glendale	As needed
Yes	Glenoaks Blvd. & Glenoaks Service Road. Metal lid.	Glenoaks	Glendale	Glendale	2013	090081		Glendale	Glendale	As needed
Yes	S/S Stocker St., E/O Pacific Ave	Pacific	Glendale	Glendale	2007	090085		Glendale	Glendale	C.B. drains into Glendale BMP, cleaned out 3x/year
No	S/S. Glenoaks Blvd. Between Pacific Ave. & Central Ave. 1 grate.		Glendale	Glendale	2013	090091		Glendale	Glendale	As needed
No	Genoaks Blvd. Between Pacific Ave. & Central Ave.S/S. of center island. 1grate.		Glendale	Glendale	2013	090092		Glendale	Glendale	As needed
Yes	N/S Glenoaks Between Pacific & Central	Pacific	Glendale	Glendale	2007	090093		Glendale	Glendale	As needed

Col. 1	Col. 2	Col. 3	Col. 4	Col. 5	Col. 6	Col. 7	Col. 8	Col. 9	Col. 10	Col. 11
FCD(s) Installed	FCD Location	Nearest Cross Street	FCD Owner	Maintained By	Installation Date	CB ID	CB Type	CB Owner	Maintained By	Maintenance and other O&M comments
		Country Ct			0007	000005			Clandala	C.B. drains into Glendale BMP,
Yes	260 W. Kenneth Rd. Water flows into MH.	South St.	Glendale		2007	090095			Glendale	cleaned out 3x/year
Yes	From 090130 & 090131.		Glendale	Glendale	2013	090130		Glendale	Glendale	As needed
Yes	268 W. Kenneth Rd. S/S. Metal lid.		Glendale	Glendale	2013	090131		Glendale	Glendale	As needed
Yes	Central Ave. Metal lid behind fence at 260 Spencer St. 1 grate.	Central	Glendale	Glendale	2013	090146		Glendale	Glendale	As needed
No	N/W. corner of Kenneth Rd. & Cumberland Rd. Concrete lid.		Glendale	Glendale	2013	090150		Glendale	Glendale	As needed
No	N/E. corner of Kenneth Rd. & Cumberland Rd. Concrete lid.		Glendale	Glendale	2013	090155		Glendale	Glendale	As needed
Yes	E/S Cumberland Ter. N/O Cumberland Rd	Cumberland Rd	Glendale	Glendale	2006	090175		Glendale	Glendale	As needed
Yes	W/S Cumberland Ter. N/O Cumberland Rd	Cumberland Rd	Glendale	Glendale	2006	090180		Glendale	Glendale	As needed
Yes	1860 Maginn Dr. N/S. 2 grates.		Glendale	Glendale	2013	090195		Glendale	Glendale	As needed
Yes	across from 1860 Maginn Dr. S/S. 2 grates.		Glendale	Glendale	2013	090200		Glendale	Glendale	As needed
Yes	1991 Maginn Dr. N/S. 2 grates.		Glendale	Glendale	2013	090215		Glendale	Glendale	As needed
Yes	1991 Maginn Dr. S/S. 2 grates.		Glendale	Glendale	2013	090220		Glendale	Glendale	As needed
Yes	341 Wonderview Dr. N/S. 2 grates.		Glendale	Glendale	2013	090230		Glendale	Glendale	As needed
Yes	341 Wonderview Dr. N/S. 2 grates.		Glendale	Glendale	2013	090231		Glendale	Glendale	As needed
Yes	341 Wonderview Dr. S/S. 2 grates.		Glendale	Glendale	2013	090235		Glendale	Glendale	As needed
Yes	245 Wonderview Dr. N/S. 2 grates.		Glendale	Glendale	2013	090240		Glendale	Glendale	As needed
Yes	245 Wonderview Dr. N/S. 2 grates.		Glendale	Glendale	2013	090241		Glendale	Glendale	As needed

Col. 1	Col. 2	Col. 3	Col. 4	Col. 5	Col. 6	Col. 7	Col. 8	Col. 9	Col. 10	Col. 11
FCD(s)		Nearest Cross	FCD	Maintained	Installation		CB		Maintained	Maintenance and other
Installed	FCD Location	Street	Owner	Ву	Date	CB ID	Туре	CB Owner	Ву	O&M comments
Yes	245 Wonderview Dr. S/S. 2 grates.		Glendale	Glendale	2013	090245		Glendale	Glendale	As needed
Yes	245 Wonderview Dr. N/S. 2 grates.		Glendale	Glendale	2013	090246		Glendale	Glendale	As needed
Yes	W/S Hillcrest S/O Robinglen	Robinglen	Glendale	Glendale	2006	090260		Glendale	Glendale	As needed
No	E/S. Hillcrest Ave. S/O. Robin Glen Dr. Metal lid.		Glendale	Glendale	2013	090265		Glendale	Glendale	As needed
No	W/S. Ridgeway Dr. N/O. Kenneth Rd. Metal lid.		Glendale	Glendale	2013	090275		Glendale	Glendale	As needed
No	W/S. Ridgeway Dr. N/O. Kenneth Rd. Metal lid.		Glendale	Glendale	2013	090276		Glendale	Glendale	As needed
No	E/S. Ridgeway Dr. N/O. Kenneth Rd. Metal lid.		Glendale	Glendale	2013	090280		Glendale	Glendale	As needed
No	N/S. Kenneth Rd. W/O. Ridgeway Dr. metal lid.		Glendale	Glendale	2013	090285		Glendale	Glendale	As needed
No	E/S. Virginia Ave. S/O. Pleasant View Terr. Metal lid.		Glendale	Glendale	2013	090287		Glendale	Glendale	As needed
No	W/S. Virginia Ave. S/O. Pleasant View Terr. Metal lid.		Glendale	Glendale	2013	090290		Glendale	Glendale	As needed
Yes	W/S. Grandview Ave. N/O. Glenwood Rd. 2 grates.		Glendale	Glendale	2013	090350		Glendale	Glendale	As needed
No	E/S. Grandview Ave. N/O. Glenwood Rd. 2 grates.		Glendale		2013	090355		Glendale	Glendale	As needed
No	E/S. Grandview Ave. N/O. Glenwood Rd. 2 grates.		Glendale		2013	090356		Glendale	Glendale	As needed
Yes	N/S. Glenwood Rd, E/O. Grandview Ave. Metal lid.	Grandview	Glendale		2013	090365			Glendale	As needed
	W/S Cherry St., N/O South St, c.b. located	South St.				000205		Classific		C.B. drains into Glendale BMP,
Yes	on Cherry St.		Glendale	Giendale	2007	090395		Glendale	Glendale	cleaned out 3x/year C.B. drains into Glendale BMP,
Yes	E/S Cherry N/O South St.	South St.	Glendale	Glendale	2006	090400		Glendale	Glendale	cleaned out 3x/year

Col. 1	Col. 2	Col. 3	Col. 4	Col. 5	Col. 6	Col. 7	Col. 8	Col. 9	Col. 10	Col. 11
FCD(s) Installed	FCD Location	Nearest Cross Street	FCD Owner	Maintained By	Installation Date	CB ID	CB Type	CB Owner	Maintained By	Maintenance and other O&M comments
Yes	568 South St. @ Cherry St. N/S. Glenoaks Blvd. E/O. Concord St. 6	Cherry St.	Glendale	Glendale	2007	090405		Glendale	Glendale	C.B. drains into Glendale BMP, cleaned out 3x/year
Yes	grates.	Concord	Glendale	Glendale	2012	090425		Glendale	Glendale	As needed
Yes	N/S Glenoaks Blvd, E/O Highland Ave (CB on Glenoaks)	Highland Ave	Glendale	Glendale	2007	090440		Glendale	Glendale	C.B. drains into Glendale BMP, cleaned out 3x/year
Yes	E/S Highland Ave., N/O Glenoaks Blvd (CB on Highland next to drvway)	Glenoaks Blvd	Glendale	Glendale	2007	090445		Glendale	Glendale	C.B. drains into Glendale BMP, cleaned out 3x/year
Yes	W/S Highland Ave., N/O Glenoaks Blvd (CB on Highland)	Glenoaks Blvd	Glendale	Glendale	2007	090450		Glendale	Glendale	C.B. drains into Glendale BMP, cleaned out 3x/year
Yes	S/S Dryden St. E/O Highland Ave (CB on S/S Dryden St.)	Highland Ave	Glendale	Glendale	2007	090455		Glendale	Glendale	C.B. drains into Glendale BMP, cleaned out 3x/year
Yes	N/S Dryden St., E/O Highland Ave (CB on N/S Dryden, E/O Highland)	Highland Ave	Glendale	Glendale	2007	090460		Glendale	Glendale	C.B. drains into Glendale BMP, cleaned out 3x/year
Yes	E/S Highland Ave, N/O Dryden St. (CB on Highland, N/O Dryden St)	Dryden St.	Glendale	Glendale	2007	090465		Glendale	Glendale	C.B. drains into Glendale BMP, cleaned out 3x/year
Yes	S/S Palm Dr, E/O Highland Ave (CB on S/S Palm Dr.)	Highland Ave	Glendale	Glendale	2007	090470		Glendale	Glendale	C.B. drains into Glendale BMP, cleaned out 3x/year
Yes	S/S Palm Dr, E/O Highland Ave, 830 Palm Dr (CB on S/S Palm Dr.)	Highland Ave	Glendale	Glendale	2007	090471		Glendale	Glendale	C.B. drains into Glendale BMP, cleaned out 3x/year
Yes	N/S Palm Dr, E/O Highland Ave, 833 Palm Dr. (CB on N/S Palm Dr)	Highland Ave	Glendale	Glendale	2007	090472		Glendale	Glendale	C.B. drains into Glendale BMP, cleaned out 3x/year

		0.1.0								
Col. 1	Col. 2	Col. 3 Nearest Cross	Col. 4 FCD	Col. 5 Maintained	Col. 6	Col. 7	Col. 8 CB	Col. 9	Col. 10	Col. 11 Maintenance and other
FCD(s) Installed	FCD Location	Street	Owner	By	Installation Date	CB ID	Туре	CB Owner	Maintained By	O&M comments
Yes	N/S South St, E/O Highland Ave, 1130 Highland (CB on South/Palm,N/S)	Palm Dr.	Glendale	Glendale	2007	090480		Glendale	Glendale	C.B. drains into Glendale BMP, cleaned out 3x/year
Yes	N/S South St., E/O Virginia, 1138 Virginia (CB on N/S South St.)	Virginia Ave	Glendale	Glendale	2007	090485		Glendale	Glendale	C.B. drains into Glendale BMP, cleaned out 3x/year
Yes	S/S South St, W/O Virginia Ave., 833 Palm (CB on South St)	Virginia Ave	Glendale	Glendale	2007	090490		Glendale	Glendale	C.B. drains into Glendale BMP, cleaned out 3x/year
Yes	S/S South St. @ Virginia Ave, 812 South St (CB on South St)	Virginia Ave	Glendale	Glendale	2007	090491		Glendale	Glendale	C.B. drains into Glendale BMP, cleaned out 3x/year
Yes	812 South St. S/S (CB on South St.)		Glendale	Glendale	2007	090492		Glendale	Glendale	C.B. drains into Glendale BMP, cleaned out 3x/year
Yes	N/S Glenoaks Blvd, E/O Alma St., 919 W Glenoaks (CB on Glenoaks)	Alma St	Glendale	Glendale	2007	090495		Glendale	Glendale	C.B. drains into Glendale BMP, cleaned out 3x/year
Yes	E/S Alma St., N/O Glenoaks Blvd, 919 W Glenoaks (CB on Alma)	Glenoaks Blvd	Glendale	Glendale	2007	090500		Glendale	Glendale	C.B. drains into Glendale BMP, cleaned out 3x/year
Yes	943 W. Glenoaks Blvd, N/S		Glendale	Glendale	2007	090505		Glendale	Glendale	C.B. drains into Glendale BMP, cleaned out 3x/year
Yes	N/S Glenoaks Blvd, E/O Norton Ave, 957 W Glenoaks (CB on Glenoks)	Norton Ave	Glendale	Glendale	2007	090510		Glendale	Glendale	C.B. drains into Glendale BMP, cleaned out 3x/year
Yes	E/S Norton Ave, N/O Glenoaks Blvd, 961 E. Glenoaks (CB on Norton)	Glenoaks Blvd	Glendale	Glendale	2007	090515		Glendale	Glendale	C.B. drains into Glendale BMP, cleaned out 3x/year
Yes	W/S Norton Ave., N/O Glenoaks Blvd, 1101 Norton (CB on Norton)	Glenoaks Blvd	Glendale	Glendale	2007	090520		Glendale	Glendale	C.B. drains into Glendale BMP, cleaned out 3x/year

Col. 1	Col. 2	Col. 3	Col. 4	Col. 5	Col. 6	Col. 7	Col. 8	Col. 9	Col. 10	Col. 11
FCD(s) Installed	FCD Location	Nearest Cross Street	FCD Owner	Maintained By	Installation Date	CB ID	СВ Туре	CB Owner	Maintained By	Maintenance and other O&M comments
Yes	N/S Glenoaks Blvd, E/O Graynold Ave, 981 W Glenoaks	Graynold Ave.	Glendale	Glendale	2007	090525		Glendale	Glendale	C.B. drains into Glendale BMP, cleaned out 3x/year
Yes	E/S Graynold Ave., N/O Glenoaks Blvd, 987 E Glenoaks (CB on Grynld)	Glenoaks Blvd	Glendale	Glendale	2007	090530		Glendale	Glendale	C.B. drains into Glendale BMP, cleaned out 3x/year
Yes	W/S Graynold Ave, N/O Glenoaks Blvd, 1001 W Glenoaks (CB on Gnld)	Glenoaks Blvd	Glendale	Glendale	2007	090535		Glendale	Glendale	C.B. drains into Glendale BMP, cleaned out 3x/year
Yes	N/S Glenoaks Blvd, W/O Graynold Ave, 1001 W Glenoaks	Graynold Ave.	Glendale	Glendale	2007	090538		Glendale	Glendale	C.B. drains into Glendale BMP, cleaned out 3x/year
Yes	N/S Glenoaks Blvd, E/O Idlewood Rd, 921 W Glenoaks (CB on Glnoak)	Idlewood Rd	Glendale	Glendale	2007	090540		Glendale	Glendale	C.B. drains into Glendale BMP, cleaned out 3x/year
Yes	E/S Idlewood Rd, N/O Glenoaks Blvd, 1021 W. Glenoaks	Glenoaks Blvd	Glendale	Glendale	2007	090545		Glendale	Glendale	C.B. drains into Glendale BMP, cleaned out 3x/year
Yes	W/S Idlewood Rd, N/O Glenoaks Blvd, 1029 W Glenoaks Blvd	Glenoaks Blvd	Glendale	Glendale	2007	090550		Glendale	Glendale	C.B. drains into Glendale BMP, cleaned out 3x/year
Yes	N/S Glenoaks Blvd, E/O Cleveland Rd, 1045 W. Glenoaks Blvd	Cleveland Rd	Glendale	Glendale	2007	090555		Glendale	Glendale	C.B. drains into Glendale BMP, cleaned out 3x/year
Yes	E/S Cleveland Rd, N/O Glenoaks Blvd, 1049 W. Glenoaks Blvd	Glenoaks Blvd	Glendale	Glendale	2007	090560		Glendale	Glendale	C.B. drains into Glendale BMP, cleaned out 3x/year
Yes	W/S Cleveland Rd, N/O Glenoaks Blvd, 1101 W Glenoaks Blvd	Glenoaks Blvd	Glendale	Glendale	2007	090565		Glendale	Glendale	C.B. drains into Glendale BMP, cleaned out 3x/year
Yes	N/S Glenoaks Blvd, E/O Bruce Ave, 1119 W Glenoaks Blvd	Bruce Ave	Glendale	Glendale	2007	090570		Glendale	Glendale	C.B. drains into Glendale BMP, cleaned out 3x/year

Col. 1	Col. 2	Col. 3	Col. 4	Col. 5	Col. 6	Col. 7	Col. 8	Col. 9	Col. 10	Col. 11
FCD(s) Installed	FCD Location	Nearest Cross Street	FCD Owner	Maintained By	Installation Date	CB ID	СВ Туре	CB Owner	Maintained By	Maintenance and othe O&M comments
No	W/S. Grandview Ave. N/O. San Fernando Rd. 2 grates.		Glendale	Glendale	2013	090600		glendale	Glendale	As needed
Yes	N/S Alma St., N/O San Fernando Rd, 5900 San Fernando Rd	San Fernando	Glendale	Glendale	2007	090615		Glendale	Glendale	C.B. drains into Glendale BMP, cleaned out 3x/year
Yes	S/S Alma St., N/O San Fernando Rd, 5846 San Fernando Rd	San Fernando	Glendale	Glendale	2007	090620		Glendale	Glendale	C.B. drains into Glendale BMP, cleaned out 3x/year
Yes	S/S Alma St., N/O Kellogg Ave, 738 Kellogg Ave (CB on Alma)	Kellogg Ave	Glendale	Glendale	2007	090625		Glendale	Glendale	C.B. drains into Glendale BMP, cleaned out 3x/year
Yes	N/S Alma St, 806 Kellogg Ave, CB on Alma St.	Kellogg Ave	Glendale	Glendale	2007	090630		Glendale	Glendale	C.B. drains into Glendale BMP, cleaned out 3x/year
Yes	S/S Kellogg Ave, W/O Alma St	Alma St	Glendale	Glendale	2007	090635		Glendale	Glendale	C.B. drains into Glendale BMP, cleaned out 3x/year
Yes	N/S Kellogg Ave, W/O Alma St, 806 Kellogg Ave	Alma St	Glendale	Glendale	2007	090640		Glendale	Glendale	C.B. drains into Glendale BMP, cleaned out 3x/year
Yes	814 Alma St., N/O Patterson Ave	Patterson	Glendale	Glendale	2007	090645		Glendale	Glendale	C.B. drains into Glendale BMP, cleaned out 3x/year
Yes	E/S Alma St., N/O Burchett St., 921 Burchett St	Burchett	Glendale	Glendale	2007	090650		Glendale	Glendale	C.B. drains into Glendale BMP, cleaned out 3x/year
Yes	921 Burchett St., at Alma St	Alma St	Glendale	Glendale	2007	090655		Glendale	Glendale	C.B. drains into Glendale BMP, cleaned out 3x/year
Yes	E/S 716 Concord @ Patterson Metal lid	Patterson	Glendale	Glendale	2012	090705		Glendale	Glendale	As needed
Yes	713 Patterson		Glendale	Glendale	2006	090760		Glendale	Glendale	As needed
Yes	710 Patterson		Glendale	Glendale	2006	090765		Glendale	Glendale	As needed

Col. 1	Col. 2	Col. 3	Col. 4	Col. 5	Col. 6	Col. 7	Col. 8	Col. 9	Col. 10	Col. 11
FCD(s)	001.2	Nearest Cross	FCD	Maintained	Installation	001. 7	CB	001. 5	Maintained	Maintenance and other
Installed	FCD Location	Street	Owner	By	Date	CB ID	Туре	CB Owner	By	O&M comments
	E/S. Concord St. N/O. Fairmont Ave.									
Yes	Concrete lid.	Fairmont	Glendale	Glendale	2012	090770		Glendale	Glendale	As needed
Yes	S/S Fairmont E/O 134		Glendale	Glendale	2007	090775		Glendale	Glendale	As needed
	N/S. Fairmont Ave. E/O. San Fernando Rd.									
Yes	4 grates.	San Fernando	Glendale	Glendale	2012	090780		Glendale	Glendale	As needed
No	n/s cumberland e/o grandview		Glendale	Glendale	2013	090790		Glendale	Glendale	As needed
No	n/s cumberland w/o cleveland		Glendale	Glendale	2013	090795		Glendale	Glendale	As needed
Yes	s/s cumberland w/o cleveland		Glendale	Glendale	2013	090800		Glendale	Glendale	As needed
Yes	w/s cleveland n/o cumberland		Glendale	Glendale	2013	090805		Glendale	Glendale	As needed
Yes	w/s cleveland n/o cumberland		Glendale	Glendale	2013	090810		Glendale	Glendale	As needed
No	e/s cleveland n/o cumberland		Glendale	Glendale	2013	090815		Glendale	Glendale	As needed
No	n/s cumberland e/o cleveland		Glendale	Glendale	2013	090820		Glendale	Glendale	As needed
Yes	s/s cumberland e/o cleveland		Glendale	Glendale	2013	090825		Glendale	Glendale	As needed
Yes	w/s idlewood n/o cumberland		Glendale	Glendale	2013	090830		Glendale	Glendale	As needed
Yes	e/s idlewood n/o cumberland		Glendale	Glendale	2013	090835		Glendale	Glendale	As needed
Yes	n/s cumberland e/o idlewood		Glendale	Glendale	2013	090840		Glendale	Glendale	As needed
Yes	s/s cumberland e/o idlewood		Glendale	Glendale	2013	090845		Glendale	Glendale	As needed
Yes	w/s ben lomond n/o cumberland		Glendale	Glendale	2013	090850		Glendale	Glendale	As needed
Yes	e/s ben lomond n/o cumberland		Glendale	Glendale	2013	090855		Glendale	Glendale	As needed

Col. 1	Col. 2	Col. 3	Col. 4	Col. 5	Col. 6	Col. 7	Col. 8	Col. 9	Col. 10	Col. 11
FCD(s)		Nearest Cross	FCD	Maintained	Installation		СВ		Maintained	Maintenance and other
Installed	FCD Location	Street	Owner	Ву	Date	CB ID	Туре	CB Owner	Ву	O&M comments
No	n/s cumberland e/o ben lomond		Glendale	Clandala	2013	090860		Glendale	Glendale	As needed
No			Giendale	Giendale	2013	090860		Giendale	Giendale	As needed
No	s/s cumberland e/o ben lomond		Glendale	Glendale	2013	090865		Glendale	Glendale	As needed
No	w/s ard eeven n/o cumberland		Glendale	Glendale	2013	090870		Glendale	Glendale	As needed
	S/S. Cumberland Rd. E/O. Ard Eevin Ave.									
Yes	Metal lid		Glendale	Glendale	2013	90885		Glendale	Glendale	As needed
Yes	N/S. Cumberland Rd. E/O. Ard Eevin Ave.		Glendale	Glendale	2013	90890		Glendale	Glendale	As needed
Yes	In Brand Park. W/O Art Center. Metal lid.	Mountain	Glendale	Glendale	2013	100001		Glendale	Glendale	As needed
	In Brand Park next to miss America green									
Yes	cross metal lid	Mountain	Glendale	Glendale	2013	100002		Glendale	Glendale	As needed
	In Brand Park on day camp road next to art									
Yes	center metal lid	Mountain	Glendale	Glendale	2013	100003		Glendale	Glendale	As needed
Yes	In Brand Park on day camp road across from art center metal lid	Mountain	Glendale	Glendale	2013	100004		Glendale	Glendale	As needed
	In Brand Park on day camp road across							Ciciliaalo		
Yes	from art center metal lid	Mountain	Glendale	Glendale	2013	100004A		Glendale	Glendale	As needed
	Cul-de-sac of Foothill Drive. W/O. Vista Dr.									
Yes	Metal lid.	Vista Dr	Glendale	Glendale	2013	100005		Glendale	Glendale	As needed
	S/S. Bel Aire Dr. W/O. Alameda Ave. Metal					400040		<u> </u>		
yes	lid. S/S. Bel Aire Dr. W/O. Alameda Ave. Metal		Glendale	Glendale	2013	100040		Glendale	Glendale	As needed
No	S/S. Bei Aire Dr. W/O. Alameda Ave. Metai lid.		Glendale		2013	100045		Glendale	Glendale	As needed
110	N/S. Bel Aire Dr. W/O. Spazier Ave. Metal				2010			Ciciliadio		
No	lid.		Glendale		2013	100050		Glendale	Glendale	As needed
	S/S. Bel Aire Dr. W/O. Spazier Ave. Metal									
No	lid.		Glendale	Glendale	2013	100055		Glendale	Glendale	As needed
yes	S/S. Bel Aire Dr. W/O. Elm Ave. Metal lid.		Glendale	Glendale	2013	100060		Glendale	Glendale	As needed
yes	W/S. Elm Ave, N/O. Bel Aire Dr. Metal lid.		Glendale		2013	100065		Glendale	Glendale	As needed

Col. 1	Col. 2	Col. 3	Col. 4	Col. 5	Col. 6	Col. 7	Col. 8	Col. 9	Col. 10	Col. 11
FCD(s)	001. 2	Nearest Cross	FCD	Maintained	Installation	001. 7	COI. 0	001. 3	Maintained	Maintenance and other
Installed	FCD Location	Street	Owner	By	Date	CB ID	Туре	CB Owner	By	O&M comments
Yes	E/S. Elm Ave. N/O. Bel Aire Dr. Metal lid.	Bel Aire	Glendale	Glendale	2013	100070		Glendale	Glendale	As needed
	N/S. Bel Aire Dr. W/O. Linden Ave. Metal									
yes	lid.		Glendale	Glendale	2013	100075		Glendale	Glendale	As needed
yes	S/S. Bel Aire Dr. W/O. Linden Ave. Metal lid.	Linden	Glendale	Glendale	2013	100080		Glendale	Glendale	As needed
yes	N/S. Bel Aire Dr. W/O. Lee Dr. Metal lid.		Glendale	Glendale	2013	100085		Glendale	Glendale	As needed
yes	S/S. Bel Aire Dr. W/O. Allen Ave. Metal lid.		Glendale	Glendale	2013	100095		Glendale	Glendale	As needed
No	W/S. Allen Ave. N/O. Bel Aire Dr. Metal lid.			Glendale	2013	100100		Glendale	Glendale	As needed
Yes	W/S. Raymond Ave. N/O. Bel Aire Dr. Metal lid.	Bel Aire	Glendale	Glendale	2013	100160		Glendale	Glendale	As needed
Yes	N/S. Bel Aire Dr. W/O. Western Ave. Metal lid.	Western	Glendale	Glendale	2013	100170		Glendale	Glendale	As needed
Yes	W/S. Western Ave. N/O. Bel Aire Dr. 1 Grate.	Bel Aire	Glendale	Glendale	2013	100175		Glendale	Glendale	As needed
Yes	E/S. Allen Ave. Bel Aire Dr. Metal lid.	Bel Aire	Glendale	Glendale	2013	100105		Glendale	Glendale	As needed
Yes	N/S. Bel Aire Dr. W/O. Irving Ave. Metal lid.	Irving	Glendale	Glendale	2013	100110		Glendale	Glendale	As needed
Yes	S/S. Bel Aire Dr. W/O. Irving Ave. Metal lid.		Glendale		2013	100115		Glendale	Glendale	As needed
Yes	W/S. Irving Ave. N/O. Bel Aire Dr. Metal lid.	Bel Aire	Glendale	Glendale	2013	100120		Glendale	Glendale	As needed
yes	E/S. Irving Ave. N/O. Bel Aire Dr. Metal lid.	Bel Aire	Glendale		2013	100125			Glendale	As needed
,00	N/S. Bel Aire Dr. W/O. Thompson Ave.	20.7 110			2010	100120		Cicildale		
yes	Metal lid.	Thompson	Glendale	Glendale	2013	100130		Glendale	Glendale	As needed
yes	S/S. Bel Aire Dr. W/O. Thompson Ave. Metal lid.	Thompson	Glendale	Glendale	2013	100135		Glendale	Glendale	As needed
yes	W/S. Thompson Ave. N/O. Bel Aire Dr. Metal lid.		Glendale	Glendale	2013	100140		Glendale	Glendale	As needed

Col. 1	Col. 2	Col. 3	Col. 4	Col. 5	Col. 6	Col. 7	Col. 8	Col. 9	Col. 10	Col. 11
FCD(s)		Nearest Cross	FCD	Maintained	Installation		CB		Maintained	Maintenance and other
Installed	FCD Location	Street	Owner	Ву	Date	CB ID	Туре	CB Owner	Ву	O&M comments
	W/S. Thompson Ave. N/O. Bel Aire Dr.									
yes	Metal lid.	Bel Aire	Glendale	Glendale	2013	100145		Glendale	Glendale	As needed
	E/S. Thompson Ave. N/O. Bel Aire Dr.									
yes	Metal lid.	Bel Aire	Glendale	Glendale	2013	100150		Glendale	Glendale	As needed
	N/S. Bel Aire Dr. W/O. Raymond Ave. Metal									
yes	lid.	Raymond	Glendale	Glendale	2013	100155		Glendale	Glendale	As needed
	W/S. Raymond Ave. N/O. Bel Aire Dr. Metal									
yes	lid.	Bel Aire	Glendale	Glendale	2013	100165		Glendale	Glendale	As needed
	W/S. Western Ave. N/O. Bel Aire Dr. 1									
yes	Grate.	Bel Aire	Glendale	Glendale	2013	100180		Glendale	Glendale	As needed
	E/S. Western Ave. N/O. Bel Aire Dr. 1									
yes	Grate.	Bel Aire	Glendale	Glendale	2013	100185		Glendale	Glendale	As needed
	N/S. Bel Aire Dr. W/O. Winchester Ave.									
yes	Metal lid.	Winchester	Glendale	Glendale	2013	100190		Glendale	Glendale	As needed
	W/S. Winchester Ave. N/O. Bel Aire Dr. 1					400405				
yes	Grate.	Bel Aire	Glendale	Glendale	2013	100195		Glendale	Glendale	As needed
	E/S. Winchester Ave. N/O. Bel Aire Dr. 1	Dal Aira			0040	400000				As associated
yes	Grate.	Bel Aire	Glendale	Glendale	2013	100200		Glendale	Glendale	As needed
	W/S. El Miradero Ave. N/O. Bel Aire Dr.	Bel Aire			0040	400005				As associated
yes	Metal lid. N/S. Bel Aire Dr. W/O. Ruberta Ave. Metal	Bel Alle	Glendale	Glendale	2013	100205		Glendale	Glendale	As needed
	lid.	Bel Aire	Clandala	Claudala	2012	100210		Claudala	Classicale	As needed
yes	S/S. Bel Aire Dr. W/O. Ruberta Ave. Metal	Del Alle	Glendale	Giendale	2013	100210		Glendale	Glendale	As needed
	lid.	Ruberta	Glendale	Glendale	2013	100215		Glendale	Glendale	As needed
yes	W/S. Alameda Ave. N/O. Kenneth Rd. Metal	Rubena	Gieriuale	Gleridale	2013	100213		Gieriuale	Gleridale	As needed
VOS	lid.	Kenneth	Glendale	Glendale	2013	100330		Glendale	Glendale	As needed
yes	S/S., Bel Aire Dr. W/O, Grandview Ave.&	Kenneur	Gieriuale	Gleridale	2013	100330		Gieriuale	Gleridale	As needed
Yes	Sonora Ave.	Grandview Ave	Glendale	Glandala	2011	100225		Glendale	Glendale	As needed
165				Gieriuaie	2011	100220		Gieriuale		
Yes	N/S. Bel Aire Dr. W/O 1 grate, metal lid	Grandview Ave	Glendale	Glendale	2011	100220		Glendale	Glendale	As needed
-	E/S. Grandview Ave. N/O. Kenneth Rd. 2				-					
Yes	grates	Kenneth	Glendale	Glendale	2011	100230		Glendale	Glendale	As needed
-	W/S. Grandview Ave. N/O. Kenneth Rd. 2				-					
Yes	grates	Kenneth	Glendale	Glendale	2011	100235		Glendale	Glendale	As needed

Col. 1	Col. 2	Col. 3	Col. 4	Col. 5	Col. 6	Col. 7	Col. 8	Col. 9	Col. 10	Col. 11
FCD(s)		Nearest Cross	FCD	Maintained	Installation	001.7	CB	001.0	Maintained	Maintenance and other
Installed	FCD Location	Street	Owner	By	Date	CB ID	Туре	CB Owner	By	O&M comments
	W/S. Grandview Ave. N/O. Kenneth Rd. 2									
Yes	grates	Kenneth	Glendale	Glendale	2011	100236		Glendale	Glendale	As needed
	W/S. Sonora Ave. N/O. Kenneth Rd. Metal									
No	lid.		Glendale	Glendale	2013	100245		Glendale	Glendale	As needed
	N/S. Kenneth Rd. W/O. Sonora Ave. Metal									
No	lid.		Glendale	Glendale	2013	100250		Glendale	Glendale	As needed
	E/S. Winchester Ave. N/O. Kenneth Rd.									
No	Metal lid.		Glendale	Glendale	2013	100265		Glendale	Glendale	As needed
	W/S. Winchester Ave. N/O. Kenneth Rd.									
No	Metal lid.		Glendale	Glendale	2013	100270		Glendale	Glendale	As needed
	E/S. Western Ave. N/O. Kenneth Rd. Metal									
No	lid.		Glendale	Glendale	2013	100285		Glendale	Glendale	As needed
	E/C Masters Ave N/C Keeseth Dd				0040	400000		<u>.</u>		
No	E/S. Western Ave. N/O. Kenneth Rd.		Glendale	Glendale	2013	100286		Glendale	Glendale	As needed
No	E/S. Allen Ave. N/O. Kenneth Rd. Metal.lid.		Glendale	Glendale	2013	100310		Glendale	Glendale	As needed
Yes	W/S. Allen Ave. N/O. Kenneth Rd. Metal lid.	Kenneth	Glendale	Glendale	2013	100315		Glendale	Glendale	As needed
No	N/S. Kenneth Rd. W/O. Allen Ave. Metal lid.		Glendale	Glendale	2013	100320		Glendale	Glendale	As needed
	N/S. Kenneth Rd. W/O. Alameda Ave. Metal									
No	lid.		Glendale	Glendale	2013	100335		Glendale	Glendale	As needed
	N/S. Glenwood Dr. W/O. Grandview Ave.									
Yes	Metal lid.	Grandview Ave	Glendale	Glendale	2012	100345		Glendale	Glendale	As needed
yes	E/S san Fernando Rd. N/O Doran St. Grate.		Glendale	Glendale	2013	110008		Glendale	Glendale	As needed
	W/S. San Fernando Rd. @ Fairmont Ave. 6									
Yes	grates.	Fairmont	Glendale	Glendale	2012	110010		Glendale	Glendale	As needed
	W/S. San Fernando Rd. N/O. Fairmont Ave.									
Yes	6 grates.	Fairmont	Glendale	Glendale	2012	110015		Glendale	Glendale	As needed
	E/S. San Fernando Rd. N/O. Fairmont Ave.									
Yes	6 grates.	Fairmont	Glendale	Glendale	2012	110020		Glendale	Glendale	As needed
										Glendale BMP,
Yes	N/S 5900 San Fernando Rd, W/O Alma St	Alma St	Glendale	Glendale	2007	110025		Glendale	Glendale	cleaned out 3x/year

	0.1.0	0.1.0		0.1.5	0.1.0					
Col. 1	Col. 2	Col. 3	Col. 4	Col. 5	Col. 6	Col. 7	Col. 8	Col. 9	Col. 10	Col. 11
FCD(s)		Nearest Cross	FCD	Maintained	Installation		CB		Maintained	Maintenance and other
Installed	FCD Location	Street	Owner	Ву	Date	CB ID	Туре	CB Owner	Ву	O&M comments
										Glendale BMP,
Yes	S/S San Fernando Rd, W/O Alma St.	Alma St	Glendale	Glendale	2007	110026		Glendale	Glendale	cleaned out 3x/year
										Glendale BMP,
Yes	N/S 5846 San Fernando Rd, E/O Alma St	Alma St	Glendale	Glendale	2007	110030		Glendale	Glendale	cleaned out 3x/year
	S/S. San Fernando Rd. E/O. Grandview									
Yes	Ave. Metal lid.	Alma St	Glendale	Glendale	2012	110031		Glendale	Glendale	As needed
	S/S. San Fernando Rd. W/O Grandview									
No	Ave. Metal lid.		Glendale	Glendale		110035		Glendale	Glendale	As needed
	N/S. San Fernando Rd. W/O Grandview					440040				
Yes	Ave. 2 grates.	Grandview	Glendale	Glendale	2012	110040		Glendale	Glendale	As needed
	E/C Canara N/O Can Farmanda Dd	Con Formondo			0007	110015		<u>.</u>		
Yes	E/S Sonora N/O San Fernando Rd	San Fernando	Glendale	Glendale	2007	110045		Glendale	Glendale	As needed
Vaa	W/S Sonora N/O San Fernando Rd.	San Fernando	Clandala	Clandala	2007	110050		Glendale	Glendale	As needed
Yes	N/S. San Fernando Rd. W/O. Sonora Ave.	San remanuo	Glendale	Giendale	2007	110030		Giendale	Giendale	As needed
No	Metal lid.		Glendale	Glandala	2013	110055		Glendale	Glendale	As needed
NO	N/S. San Fernando Rd. W/O., Sonora Ave.		Gleriuale	Gieridale	2013	110055		Gieriuale	Gieriuale	
No	Metal lid.		Glendale	Glandala	2013	110056		Glendale	Glendale	As needed
140	S/S. San Fernando Rd. W/O. Sonora Ave.		Olchadic	Olendale	2013	110030		Oleridale	Gieridale	
No	Metal lid.		Glendale	Glendale	2013	110060		Glendale	Glendale	As needed
110	W/S. Sonora Ave. S/O. San Fernando Rd.		Clondalo	Clondalo	2010	110000		Clondalo	Clonado	
Yes	Next to railroad property. Metal lid.	San Fernando	Glendale	Glendale	2012	110065		Glendale	Glendale	As needed
Yes	E/S Sonora S/O San Fernando Rd	San Fernando	Glendale	Glendale	2007	110070		Glendale	Glendale	As needed
	E/S. Western Ave. N/O. San Fernando Rd.									
Yes	Metal lid.	San Fernando	Glendale	Glendale	2012	110075		Glendale	Glendale	As needed
	W/S. Western Ave. N/O. San Fernando Rd.									
Yes	2 grates, Metal lid.	San Fernando	Glendale	Glendale	2012	110080		Glendale	Glendale	As needed
	W/S. Western Ave. N/O. San Fernando Rd.									
Yes	Metal lid.	San Fernando	Glendale	Glendale	2012	110081		Glendale	Glendale	As needed
	N/S. San Fernando Rd. W/O. Western Ave.									
Yes	1 grate.	Western	Glendale	Glendale	2012	110085		Glendale	Glendale	As needed
	S/S. San Fernando Rd. W/O. Western Ave.									
No	Metal lid.		Glendale	Glendale	2013	110090		Glendale	Glendale	As needed

Col. 1	Col. 2	Col. 3	Col. 4	Col. 5	Col. 6	Col. 7	Col. 8	Col. 9	Col. 10	Col. 11
FCD(s)		Nearest Cross	FCD	Maintained	Installation		CB		Maintained	Maintenance and other
Installed	FCD Location	Street	Owner	By	Date	CB ID	Туре	CB Owner	Ву	O&M comments
	E/S. Western Ave. S/O San Fernando Rd. at									
yes	overpass, 1 grate.		Glendale	Glendale	2013	110095		Glendale	Glendale	As needed
	W/S. Western Ave. S/O. San Fernando Rd.									
yes	at overpass, 1 grate.		Glendale	Glendale	2013	110097		Glendale	Glendale	As needed
	N/S. San Fernando Rd. W/O. Western Ave.									
Yes	1 grate.	Western	Glendale	Glendale	2012	110086		Glendale	Glendale	As needed
	E/S. Western Ave. at overpass. S/O. San									
Yes	Fernando Rd.	San Fernando	Glendale	Glendale	2012	110096		Glendale	Glendale	As needed
	Cul-de-sac of Western Ave. S/O. San									
Yes	Fernando Rd. Metal lid.	San Fernando	Glendale	Glendale	2012	110100		Glendale	Glendale	As needed
	Dead-end of Thompson Ave. S/O. San									
Yes	Fernando Rd. Metal lid.	San Fernando	Glendale	Glendale	2012	110105		Glendale	Glendale	As needed
	E/S. Allen Ave. N/O. San Fernando Rd.									
Yes	Metal lid.	San Fernando	Glendale	Glendale	2012	110110		Glendale	Glendale	As needed
	E/S. 1010 Allen Ave. N/O. San Fernando									
Yes	Rd. Metal lid.	San Fernando	Glendale	Glendale	2012	110111		Glendale	Glendale	As needed
	W/S. Allen Ave. N/O. San Fernando Rd.									
Yes	Metal lid.	San Fernando	Glendale	Glendale	2012	110115		Glendale	Glendale	As needed
	W/S. 1013 Allen Ave. N/O. San Fernando									
Yes	Rd. Metal lid.	San Fernando	Glendale	Glendale	2012	110116		Glendale	Glendale	As needed
	N/S. San Fernando Rd. W/O. Allen Ave.									
No	Metal lid.		Glendale	Glendale		110120		Glendale	Glendale	As needed
	N/S. San Fernando Rd. W/O. Allen Ave.									
No	Metal lid.		Glendale	Glendale		110121		Glendale	Glendale	As needed
	S/S. San Fernando Rd. W/O. Allen Ave.	A 11				440405		<u>.</u>		
Yes	Metal lid.	Allen	Glendale	Glendale	2012	110125		Glendale	Glendale	As needed
N	E/S. Allen Ave. S/O. San Fernando Rd.	Son Fornando			0040	110100			Olavadala	As peeded
Yes	Metal lid.	San Fernando	Glendale	Giendale	2012	110126		Glendale	Glendale	As needed
Na	S/S. Dana St. W/O. Thompson Ave. Metal		Clandala	Clandala	2012	110185		Olan dal -	Clandala	As peoded
No	lid.		Glendale	Giendale	2013	110105		Glendale	Glendale	As needed
	N/S. Dana St. W/O. Thompson Ave. Metal.lid.		Clandala	Clandala	2012	110190		Olan dal -	Clandala	As needed
No	E/S. Western Ave. at overpass. N/O. Flower		Glendale	Giendale	2013	110190		Glendale	Glendale	AS HEEDED
		Flower	Clandala	Clandala	2012	110214		Olan dal -	Clandala	As peoded
Yes	St. 1 grate.	Flower	Glendale	Giendale	2012	110214		Glendale	Glendale	As needed

Col. 1	Col. 2	Col. 3	Col. 4	Col. 5	Col. 6	Col. 7	Col. 8	Col. 9	Col. 10	Col. 11
FCD(s)		Nearest Cross	FCD	Maintained	Installation		СВ		Maintained	Maintenance and other
Installed	FCD Location	Street	Owner	Ву	Date	CB ID	Туре	CB Owner	Ву	O&M comments
	W/S. Westrn Ave. at overpass. N/O. Flower									
Yes	St. 1 grate.	Flower	Glendale	Glendale	2012	110215		Glendale	Glendale	As needed
	E/O. Western Ave. overpass. Water flows								<b>.</b>	
Yes	from 110215.		Glendale	Glendale	2012	110216		Glendale	Glendale	As needed
Yes	E/S. Allen Ave. N/O. Victory Blvd. Metal lid	Victory	Glendale	Glendale	2012	110290		Glendale	Glendale	As needed
Yes	W/S. Allen Ave. N/O Victory Blvd. Metal lid.	Victory	Glendale	Glendale	2012	110295		Glendale	Glendale	As needed
Yes	E/S. Irving Ave. N/O. Stanton Ave. Metal lid.	Stanton	Glendale	Clandala	2012	110300		Glendale	Glendale	As needed
165		Stanton	Gieriuale	Gieridale	2012	110300		Gieriuale	Gieridale	
Yes	N/S. Riverside Dr. E/O. Allen Ave. Metal lid.	Allen	Glendale	Glendale	2012	110305		Glendale	Glendale	As needed
Yes	E/S. Allen Ave. N/O. Riverside Dr. Metal lid.	Riverside	Glendale	Glendale	2012	110310		Glendale	Glendale	As needed
Vee	W/S. Allen Ave. N/O. Riverside Dr. Metal lid.	Pivoroido	Clandala	Clandala	0040	110315		Olandala	Clandala	As needed
Yes	W/S. Alleh Ave. N/O. Riverside Dr. Metal lid.	Riverside	Glendale	Giendale	2012	110315		Glendale	Glendale	As needed
Yes	S/S. Riveside Dr. E/O. Allen Ave. Metal lid.	Allen	Glendale	Glendale	2012	110320		Glendale	Glendale	As needed
	Cul-de-sac of Irving Ave. S/O. Riverside Dr.									
No	Metal lid.		Glendale	Glendale	2013	110325		Glendale	Glendale	As needed
N1-	W/S. Rancho Ave. S/O. Riverside Dr. Metal.lid.		Olevelate		0040	110327				As possed
No	N/S. Grand Central Ave. W/O. Grandview		Glendale	Glendale	2013	110327		Glendale	Glendale	As needed
Yes	Ave. Metal lid.	Grandview	Glendale	Glendale	2012	110365		Glendale	Glendale	As needed
100	S/S. Grand Central Ave. W/O. Grandview			Clondalo	2012			Ciciliaalo	Clondulo	
Yes	Ave. Metal lid.	Grandview	Glendale	Glendale	2012	110370		Glendale	Glendale	As needed
	S/S. Grand Central Ave. E/O. Grandview									
Yes	Ave. Metal lid.	Grandview	Glendale	Glendale	2012	110375		Glendale	Glendale	As needed
	N/S. Grand Central Ave. E/O. Grandview					440000				
Yes	Ave. Metal lid.	Grandview	Glendale	Glendale	2012	110380		Glendale	Glendale	As needed
No	Dead-end at 1114 Dolorita Ave.		Glendale	Glendale	2013	120016		Glendale		As needed
Yes	955 Eilinita Ave. N/S. Concrete lid		Glendale	Glendale	2011	120055		Glendale	Glendale	As needed

Col. 1	Col. 2	Col. 3	Col. 4	Col. 5	Col. 6	Col. 7	Col. 8	Col. 9	Col. 10	Col. 11
FCD(s) Installed	FCD Location	Nearest Cross Street	FCD Owner	Maintained By	Installation Date	CB ID	СВ Туре	CB Owner	Maintained By	Maintenance and other O&M comments
No	954 Eilinita Ave. S/S.		Glendale	Glendale	2013	120060		Glendale	Glendale	As needed
No	3610 Emanuel Dr. W/S.		Glendale	Glendale	2013	120075		Glendale	Glendale	As needed
Yes	3615 Emanuel Dr. E/S. Metal lid		Glendale	Glendale	2011	120080		Glendale	Glendale	As needed
Yes	2821 Invale Dr. E/S. Metal lid. CMP crosses street, flows into wash.		Glendale	Glendale	2012	120090		Glendale	Glendale	As needed
Yes	S/S. 2630 Sycamore Ave. E/O. Drain # 120093.	Agner	Glendale	Glendale	2012	120094		Glendale	Glendale	As needed
Yes	S/S. Sycamore Ave. S/W. corner of Sycamore Ave. & Roselawn Ave.	Roselawn Ave	Glendale	Glendale	2012	120095		Glendale	Glendale	As needed
No	N/S. Mesa Lila Lane E/O. Mesa Lila Rd.		Glendale	Glendale	2013	120145		Glendale	Glendale	As needed
No	N/S. Mesa Lila Lane E/O. Mesa Lila Rd		Glendale	Glendale	2013	120146		Glendale	Glendale	As needed
Yes	S/S Mesa Lila Ln. E/O Mesa Lila Rd	Mesa Lila Rd	Glendale	Glendale	2007	120150		Glendale	Glendale	As needed
Yes	3143 Honolulu Ave. N/S. Metal lid		Glendale	Glendale	2011	120160		Glendale	Glendale	As needed
Yes	N/S Honolulu @ Whiting Woods	Whiting Woods	Glendale	Glendale	2007	120165		Glendale	Glendale	As needed
Yes	N/S. Honolulu Ave. W/O. Cloud Ave. Metal lid	Cloud	Glendale	Glendale	2011	120170		Glendale	Glendale	As needed
Yes	W/S. Cloud Ave. N/O. Honolulu Ave. 1 grate	Honolulu	Glendale	Glendale	2011	120175		Glendale	Glendale	As needed
Yes	E/S. Cloud Ave. N/O. Honolulu Ave.	Honolulu	Glendale	Glendale	2013	120180		Glendale	Glendale	As needed
Yes	S/S. Honolulu Ave. W/O. Rosemont Ave.	Rosemont	Glendale	Glendale	2013	120205		Glendale	Glendale	As needed
Yes	N/S Honolulu W/O Rosemont	Rosemont	Glendale	Glendale	2007	120210		Glendale	Glendale	As needed
Yes	W/S. Rosemont Ave. N/O. Honolulu Ave.	Honolulu	Glendale	Glendale	2013	120212		Glendale	Glendale	As needed

Col. 1	Col. 2	Col. 3	Col. 4	Col. 5	Col. 6	Col. 7	Col. 8	Col. 9	Col. 10	Col. 11
FCD(s)	001.2	Nearest Cross	FCD	Maintained	Installation	001.7	CB	001.0	Maintained	Maintenance and other
Installed	FCD Location	Street	Owner	By	Date	CB ID	Туре	CB Owner	By	O&M comments
No	S/S. Hermosa Ave. E/O. Pleasure Way.		Glendale	Glendale	2013	121215		Glendale	Glendale	As needed
yes	E/S. 3161 Pennsylvania Ave. N/O. Parkvista Dr. water flow to 120241 - captured		Glendale	Glendale	2013	120240		Glendale	Glendale	As needed
,00	E/S. 3161 Pennsylvania Ave. N/O. Parkvista		Ciciliaalo	Clondalo	2010			Cionadio		
Yes	Dr.	Parkvista	Glendale	Glendale	2013	120241		Glendale	Glendale	As needed
Yes	W/S. Pennsylvania Ave. N/O. Parkvista Dr.	Parkvista	Glendale	Glendale	2013	120245		Glendale	Glendale	As needed
Yes	3223 Parkvista Dr. N/S.		Glendale	Glendale	2013	120250		Glendale	Glendale	As needed
Yes	Cul-de-sac of Parkvista Dr.		Glendale	Glendale	2013	120255		Glendale	Glendale	As needed
No	2634 Manhattan Ave. S/S.		Glendale	Glendale	2013	120290		Glendale	Glendale	As needed
Yes	2625 Pickens St. N/S.		Glendale	Glendale	2013	120295		Glendale	Glendale	As needed
Yes	3300 Parkvista Pl., a cul-de-sac,		Glendale	Glendale	2013	120355		Glendale	Glendale	As needed
Yes	N/S Mills W/O Pennsylvania	Pennsylvania	Glendale	Glendale	2007	120315		Glendale	Glendale	As needed
Yes	S/S Mills W/O Pennsylvania	Pennsylvania	Glendale	Glendale	2007	120319		Glendale	Glendale	As needed
Yes	S/S Mills Ave. W/O. Pennsylvania Ave.	Pennsylvania	Glendale	Glendale	2012	120320		Glendale	Glendale	As needed
No	N/S. Honolulu Ave. W/O. Pennsylvania Ave.		Glendale	Glendale	2013	120325		Glendale		As needed
Yes	S/S. Honolulu Ave. W/O. Pennsylvania Ave. Metal lid	Pennsylvania	Glendale	Glendale	2011	120330		Glendale	Glendale	As needed
No	2700 Montrose Ave, S/S.		Glendale	Glendale	2013	120340		Glendale	glendale	As needed
No	2700 Montrose Ave, N/S		Glendale	Glendale	2013	120341		Glendale	Glendale	As needed
No	3511 Altura Ave. N/S.		Glendale	Glendale	2013	120377		Glendale		As needed

Col. 1	Col. 2	Col. 3	Col. 4	Col. 5	Col. 6	Col. 7	Col. 8	Col. 9	Col. 10	Col. 11
FCD(s) Installed	FCD Location	Nearest Cross Street	FCD Owner	Maintained By	Installation Date	CB ID	СВ Туре	CB Owner	Maintained By	Maintenance and other O&M comments
Yes	3500 Altura Ave. S/S.		Glendale	Glendale	2013	120378		Glendale	Glendale	As needed
Yes	N/S. El Lado Dr. @ Forest Glen Dr.	Forest Glen	Glendale	Glendale	2013	120405		Glendale	Glendale	As needed
Yes	S/S. El Lado Dr. @ Forest Glen Dr.	Forest Glen	Glendale	Glendale	2013	120410		Glendale	Glendale	As needed
No	N/S. Cedarbend Dr. W/O. Forest Glen Dr.		Glendale	Glendale	2013	120415		Glendale	Glendale	As needed
Yes	S/S. Cedarbend Dr. W/O Forest Glen Dr.	Forest Glen	Glendale	Glendale	2013	120420		Glendale	Glendale	As needed
Yes	3915 Ferntree Place		Glendale	Glendale	2007	120425		Glendale	Glendale	As needed
No	W/S Forest Glen Dr. S/O Beechglen Dr. Metal Lid		Glendale	Glendale	2013	120430A		Glendale	Glendale	As needed
No	E/S. Forest Glen Dr. S/O. Beechglen Dr.		Glendale	Glendale	2013	120435		Glendale	Glendale	As needed
yes	N/S. Honolulu Ave. W/O. Boston Ave.		Glendale	Glendale	2013	120440		Glendale	Glendale	As needed
Yes	W/S. Boston Ave. N/O. Honolulu Ave.	Honolulu	Glendale	Glendale	2013	120446		Glendale	Glendale	As needed
Yes	W/S. Boston Ave. N/O. Honolulu Ave.	Honolulu	Glendale	Glendale	2013	120447		Glendale	Glendale	As needed
Yes	E/S. Boston Ave. N/O. Honolulu Ave.	Honolulu	Glendale	Glendale	2013	120450		Glendale	Glendale	As needed
Yes	E/S. Boston Ave. N/O. Honolulu Ave.	Honolulu	Glendale	Glendale	2013	120451		Glendale	Glendale	As needed
Yes	E/S. Boston Ave. N/O. Honolulu Ave.	Honolulu	Glendale	Glendale	2013	120452		Glendale	Glendale	As needed
No	N/S. Lehman Ave. W/O. Anderson Ave.		Glendale	Glendale	2013	120455		Glendale	Glendale	As needed
Yes	S/S. Lehman Ave. W/O. Anderson Ave.	Anderson	Glendale	Glendale	2013	120460		Glendale	Glendale	As needed
No	Dead-end of Acampo St. S/O. Community Ave.		Glendale	Glendale	2013	120465		Glendale	Glendale	As needed

<u> </u>		0.1.0			0.1.0					0.1.44
Col. 1	Col. 2	Col. 3	Col. 4	Col. 5	Col. 6	Col. 7	Col. 8	Col. 9	Col. 10	Col. 11
FCD(s) Installed	FCD Location	Nearest Cross Street	FCD Owner	Maintained By	Installation Date	CB ID	СВ Туре	CB Owner	Maintained By	Maintenance and other O&M comments
Yes	3935 Foothill Blvd. N/S. 1 grate		Glendale		2011	120500			Glendale	As needed
Yes	3934 Foothill Blvd. S/S. 1 grate		Glendale	Glendale	2011	120505		Glendale	Glendale	As needed
No	E/S. Boston Ave. N/O. Foothill Blvd.		Glendale	Glendale	2013	120510		Glendale	Glendale	As needed
Yes	N/S. Foothill Blvd. E/O. Boston Ave. 4 grates	Boston	Glendale	Glendale	2011	120515		Glendale	Glendale	As needed
Yes	W/S. Lauderdale Ave. N/O. Foothill Blvd. Grates	Foothill	Glendale	Glendale	2011	120525		Glendale	Glendale	As needed
Yes	W/S. Lauderdale Ave. N/O. Foothill Blvd. Grates	Foothill	Glendale	Glendale	2011	120526		Glendale	Glendale	As needed
Yes	W/S. Lauderdale Ave. N/O. Foothill Blvd	Foothill	Glendale	Glendale	2011	120527		Glendale	Glendale	As needed
No	N/S. Foothill Blvd. E/O. Lauderdale Ave.		Glendale	Glendale	2013	120530		Glendale	Glendale	As needed
No	N/S. Foothill Blvd. W/O. Dunsmore Ave		Glendale	Glendale	2013	120535		Glendale	Glendale	As needed
No	W/S. Dunsmore Ave. N/O. Foothill Blvd.		Glendale	Glendale	2013	120540		Glendale	Glendale	As needed
Yes	3502 Foothill Blvd. S/S. Metal lid		Glendale	Glendale	2011	120550		Glendale	Glendale	As needed
Yes	3502 Foothill Blvd. S/S. Metal lid		Glendale	Glendale	2011	120551		Glendale	Glendale	As needed
No	3507 Foothill Blvd. N/S.Water flows to 120556.		Glendale	Glendale	2013	120555		Glendale	Glendale	As needed
Yes	3507 Foothill Blvd. N/S. water flows into Dunsmir Canyon Wash.		Glendale	Glendale	2013	120556		Glendale		As needed
Yes	N/S. Foothill Blvd. W/O. New York Ave. 1 grate		Glendale	Glendale	2011	120560		Glendale	Glendale	As needed
Yes	3322 Foothill Blvd. S/S. Water flows to 120575.		Glendale	Glendale	2012	120574		Glendale	Glendale	As needed
Yes	3322 Foothill Blvd. S/S. Metal Lid		Glendale	Glendale	2007	120575		Glendale	Glendale	As needed

Col. 1	Col. 2	Col. 3	Col. 4	Col. 5	Col. 6	Col. 7	Col. 8	Col. 9	Col. 10	Col. 11
FCD(s)		Nearest Cross	FCD	Maintained	Installation		CB		Maintained	Maintenance and other
Installed	FCD Location	Street	Owner	By	Date	CB ID	Туре	CB Owner	By	O&M comments
Yes	3333 Foothill Blvd. N/S. Metal lid.		Glendale	Glendale	2010	120570		Glendale	Glendale	As needed
No	Water flows to 5147 Pennsylvania Ave. Foot note: No Access in street.		Glendale	Clondala	2013	120586		Glendale	Glendale	As needed
	Ln. Metal lid. Water flows into open channel		Oleriuale	Cleridale	2013	120000		Clericale	Olendale	
No	behind 4632 Melanie In.		Glendale	Glendale	2013	120590		Glendale	Glendale	As needed
Yes	3303 Fairmount Ave. N/S.		Glendale	Glendale	2013	120591		Glendale	Glendale	As needed
Yes	note: First section of pipe is RCP., the rest is CMP.		Glendale	Glendale	2013	120592		Glendale	Glendale	As needed
Yes	lids. Water flows into Dunsmir Canyon Wash.		Glendale	Glendale	2013	120595		Glendale	Glendale	As needed
	E/S. Frederick Ave. N/O. Santa Carlotta									
Yes	Ave. E/S. Frederick Ave. N/O. Santa Carlotta	Foothill	Glendale	Glendale	2013	120602		Glendale	Glendale	As needed
No	Ave.		Glendale	Glendale	2013	120600		Glendale	Glendale	As needed
Nia	W/S. Frederick Ave. N/O. Santa Carlotta Ave.		Clandala	Clandala	0040	120603		Claudala	Glendale	As needed
No	W/S. Frederick Ave. N/O. Santa Carlotta		Glendale	Giendale	2013	120003		Glendale	Giendale	As needed
Yes	Ave.	Foothill	Glendale	Glendale	2013	120604		Glendale	Glendale	As needed
Vaa	W/S. Frederick Ave. N/O. Santa Carlotta Ave	Foothill	Glendale	Glendale	2013	120605		Glendale	Glendale	As needed
Yes	Cul-de-sac. Next to 3417 Mevel PI. Metal lid.	FUUITIIII	Glendale	Giendale	2013	120005		Giendale	Giendale	As needed
No	Water flows to 120601.		Glendale	Glendale	2013	120606		Glendale	Glendale	As needed
Yes	Ave.Metal lid. Water flows into Dunsmir Canyon Wash	Frederick	Glendale	Glendale	2013	120607		Glendale	Glendale	As needed
-	Cul-de-sac of Pontiac St. E/O. Dunsmore									
Yes	Ave. Water flows to 120594	Dunsmore	Glendale	Glendale	2013	120608		Glendale	Glendale	As needed
Yes	Dead-end at 3718 Paraiso Way. E/O. Boston		Glendale	Glendale	2013	120620		Glendale	Glendale	As needed
Yes	Dunsmore Park parking lot, S/E. corner. 2 grates		Glendale	Glendale	2010	120609		Glendale	Glendale	As needed
Yes	W/S Carolyn N/O Burrit	Burrit	Glendale	Glendale	2007	120611		Glendale	Glendale	As needed

Col. 1	Col. 2	Col. 3	Col. 4	Col. 5	Col. 6	Col. 7	Col. 8	Col. 9	Col. 10	Col. 11
FCD(s) Installed	FCD Location	Nearest Cross Street	FCD Owner	Maintained By	Installation Date	CB ID	СВ Туре	CB Owner	Maintained By	Maintenance and othe O&M comments
Yes	E/S Carolyn N/O Burrit	Burrit	Glendale	Glendale	2007	120615		Glendale	Glendale	As needed
No	Next to 3825 Santa Carlotta Ave. N/S. Metal lid.		Glendale	Glendale	2013	120625		Glendale	Glendale	As needed
No	Next to 3830 Santa Carlotta Ave. S/S. Metal.		Glendale	Glendale	2013	120630		Glendale	Glendale	As needed
No	E/S. Boston Ave. N/O. Markridge Rd.		Glendale	Glendale	2013	120635		Glendale	Glendale	As needed
No	W/S. Boston Ave. N/O. Markridge Rd.		Glendale	Glendale	2013	120640		Glendale	Glendale	As needed
No	Across from 3622 Markridge Rd. Metal lid. Water flows to 120650.		Glendale	Glendale	2013	120645		Glendale	Glendale	As needed
Yes	into open channel above Carolyn Way.cul- de-sac. From there water flows into the		Glendale	Glendale	2013	120650		Glendale	Glendale	
Yes	5924 San Fernando Rd	N/S San Fernando W/O Pelanconi Ave	LACFD	LACFD	2008	1689001 WA-II-24, 85		LACFD	LACFD	C.B. drains into Glendale BMP, cleaned out 3x/year
Yes	Island on San Fernando Rd. @ Pelanconi Ave - W/B	Pelanconi Ave	LACFD	LACFD	2008	WA-II-24, ?		LACFD	LACFD	C.B. drains into Glendale BMP, cleaned out 3x/year
Yes	Island on San Fernando Rd. @ Pelanconi Ave - E/B	Pelanconi Ave	LACFD	LACFD	2008	WA-II-24, ?		LACFD	LACFD	C.B. drains into Glendale BMP, cleaned out 3x/year
Yes	On San Fernando Rd @ Pelanconi Ave, Island E/B 30' before Inters.		LACFD	LACFD	2008	WA-II-24, ?		LACFD	LACFD	C.B. drains into Glendale BMP, cleaned out 3x/year
Yes	5914 Pelanconi Ave	S/E Corner	LACFD	LACFD	2008	WA-II-24, ?		LACFD	LACFD	C.B. drains into Glendale BMP, cleaned out 3x/year
Yes	5924 San Fernando Rd	N/W Corner	LACFD	LACFD	2008	WA-II-24, ?		LACFD	LACFD	C.B. drains into Glendale BMP, cleaned out 3x/year

Col. 1	Col. 2	Col. 3	Col. 4	Col. 5	Col. 6	Col. 7	Col. 8	Col. 9	Col. 10	Col. 11
FCD(s) Installed	FCD Location	Nearest Cross Street	FCD Owner	Maintained By	Installation Date	CB ID	CB Type	CB Owner	Maintained By	Maintenance and other O&M comments
Yes	804 Norton Ave E/S	San Fernando	LACFD	LACFD	2008	1689002 WA-II-24, 86		LACFD	LACFD	C.B. drains into Glendale BMP, cleaned out 3x/year
Yes	822 Norton Ave E/S	Zook	LACFD	LACFD	2008	1689006 WA-II-24, 87		LACFD	LACFD	C.B. drains into Glendale BMP, cleaned out 3x/year
Yes	825 Norton Ave	N/O Zook	LACFD	LACFD	2008	1689005 WA-II-24, 88		LACFD	LACFD	C.B. drains into Glendale BMP, cleaned out 3x/year
Yes	823 Norton Ave		LACFD	LACFD	2008	WA-II- 24,89		LACFD	LACFD	C.B. drains into Glendale BMP, cleaned out 3x/year
Yes	820 Graynold Ave		LACFD	LACFD	2008	WA-II-24, 90		LACFD	LACFD	C.B. drains into Glendale BMP, cleaned out 3x/year
Yes	6000 San Fernando Rd - W/S Norton @ San Fernando Rd		LACFD	LACFD	2008	1689003 WA-II-24, 91		LACFD	LACFD	C.B. drains into Glendale BMP, cleaned out 3x/year
Yes	6000 San Fernando Rd - N/S San Fernando W/O Norton		LACFD	LACFD	2008	1689004 WA-II-24, 92		LACFD	LACFD	C.B. drains into Glendale BMP, cleaned out 3x/year
Yes	930 Zook Dr	W/O Norton	LACFD	LACFD	2008	1689008 WA-II-24, 93		LACFD	LACFD	C.B. drains into Glendale BMP, cleaned out 3x/year
Yes	825 Graynold Ave W/S on Graynold @ Zook Dr.	N/O Zook	LACFD	LACFD	2008	1689010 WA-II-24, 94		LACFD	LACFD	C.B. drains into Glendale BMP, cleaned out 3x/year
Yes	823 Zook Drive - N/S Zook W/O Graynold Ave.		LACFD	LACFD	2008	1689011 WA-II-24, 95		LACFD	LACFD	C.B. drains into Glendale BMP, cleaned out 3x/year
Yes	824 Idlewood Rd - E/S on Idlewood @ Zook		LACFD	LACFD	2008	1689012 WA-II-24, 96		LACFD	LACFD	C.B. drains into Glendale BMP, cleaned out 3x/year

Col. 1	Col. 2	Col. 3	Col. 4	Col. 5	Col. 6	Col. 7	Col. 8	Col. 9	Col. 10	Col. 11
FCD(s) Installed	FCD Location	Nearest Cross Street	FCD Owner	Maintained By	Installation Date	CB ID	CB Type	CB Owner	Maintained	Maintenance and other O&M comments
Yes	823 Idlewood Rd - W/S on Idlewood @ Zook		LACFD	LACFD	2008	1689013 WA-II-24, 97		LACFD	LACFD	C.B. drains into Glendale BMP, cleaned out 3x/year
Yes	823 Idlewood Rd - N/S on Zook Dr. W/O Idlewood Rd		LACFD	LACFD	2008	1689014 WA-II-24, 98		LACFD	LACFD	C.B. drains into Glendale BMP, cleaned out 3x/year
Yes		W/S virginia N/O Glenwood	LACFD	LACFD	2008	1689039 WA-II-38, 105		LACFD	LACFD	C.B. drains into Glendale BMP, cleaned out 3x/year
Yes		E/S virginia N/O Glenwood	LACFD	LACFD	2008	1689040 WA-II-38, 106		LACFD	LACFD	C.B. drains into Glendale BMP, cleaned out 3x/year
Yes		N/S Glenwood E/O Virginia	LACFD	LACFD	2008	1689402 WA-II-38, 107		LACFD	LACFD	C.B. drains into Glendale BMP, cleaned out 3x/year
Yes	727 Glenwood Rd - @ Virginia Ave N/E corner		LACFD	LACFD	2008	WA-II-38, 107a		LACFD	LACFD	C.B. drains into Glendale BMP, cleaned out 3x/year
Yes	700 Glenwood Rd - @ Midblock crosswalk S/S		LACFD	LACFD	2008	WA-II-38, 107b		LACFD	LACFD	C.B. drains into Glendale BMP, cleaned out 3x/year
Yes	651 Glenwood Rd - 123' West of CB 109, corner of Concord St.		LACFD	LACFD	2008	1689043 WA-II-38, 108		LACFD	LACFD	C.B. drains into Glendale BMP, cleaned out 3x/year
Yes	651 Glenwood Rd - N/S next to walk		LACFD	LACFD	2008	WA-II-38, 109		LACFD	LACFD	C.B. drains into Glendale BMP, cleaned out 3x/year
Yes	651 Glenwood Rd - @School St. N/W corner		LACFD	LACFD	2008	WA-II-38, 109a		LACFD	LACFD	C.B. drains into Glendale BMP, cleaned out 3x/year
Yes	700 Glenwood Rd - @ Concord S/W corner (crosswalk)		LACFD	LACFD	2008	1689044 WA-II-38, 110		LACFD	LACFD	C.B. drains into Glendale BMP, cleaned out 3x/year

Col. 1	Col. 2	Col. 3	Col. 4	Col. 5	Col. 6	Col. 7	Col. 8	Col. 9	Col. 10	Col. 11
FCD(s) Installed	FCD Location	Nearest Cross Street	FCD Owner	Maintained By	Installation Date	CB ID	CB Type	CB Owner	Maintained By	Maintenance and other O&M comments
Yes	637 Stocker St On Concord St. 40' from corner, E/S of street	E/S Concord N/O Stocker	LACFD	LACFD	2008	1689047 WA-II-38, 111		LACFD	LACFD	C.B. drains into Glendale BMP, cleaned out 3x/year
Yes	608 Glenwood Rd @ School St.		LACFD	LACFD	2008	1689048 WA-II-38, 112		LACFD	LACFD	C.B. drains into Glendale BMP, cleaned out 3x/year
Yes	560 Glenwood Rd @ Clement SDr		LACFD	LACFD	2008	1689049 WA-II-38, 113		LACFD	LACFD	C.B. drains into Glendale BMP, cleaned out 3x/year
Yes	559 Glenwood Rd On Clement Dr., N/E corner	E/S Clement N/O Glenwood	LACFD	LACFD	2008	1689050 WA-II-38, 114		LACFD	LACFD	C.B. drains into Glendale BMP, cleaned out 3x/year
Yes	601 Glenwood Rd On Clement Dr. N/W corner	W/S Clement N/O Glenwood	LACFD	LACFD	2008	1689051 WA-II-38, 115		LACFD	LACFD	C.B. drains into Glendale BMP, cleaned out 3x/year
Yes	605 Glenwood Rd On School St. N/E corner	E/S School N/O Glenwood	LACFD	LACFD	2008	1689053 WA-II-38, 116		LACFD	LACFD	C.B. drains into Glendale BMP, cleaned out 3x/year
Yes	School St On School St. N/W corner @ Glenwood Rd.		LACFD	LACFD	2008	1689503 WA-II-38, 117		LACFD	LACFD	C.B. drains into Glendale BMP, cleaned out 3x/year
Yes	School St in front of school lot (Basketball Court)	S/O Spencer	LACFD	LACFD	2008	1689054 WA-II-38, 118		LACFD	LACFD	C.B. drains into Glendale BMP, cleaned out 3x/year
Yes	552 Spencer St S/S of street	E/O School	LACFD	LACFD	2008	1689055 WA-II-38, 119		LACFD	LACFD	C.B. drains into Glendale BMP, cleaned out 3x/year
Yes	528 Spencer St S/S of street	W/O Pacific	LACFD	LACFD	2008	1689056 WA-II-38, 120		LACFD	LACFD	C.B. drains into Glendale BMP, cleaned out 3x/year
Yes	1341 Pacific Ave, N/W corner on Pacific Ave		LACFD	LACFD	2008	WA-II-38, 115a		LACFD	LACFD	C.B. drains into Glendale BMP, cleaned out 3x/year

Col. 1	Col. 2	Col. 3	Col. 4	Col. 5	Col. 6	Col. 7	Col. 8	Col. 9	Col. 10	Col. 11
FCD(s) Installed	FCD Location	Nearest Cross Street	FCD Owner	Maintained By	Installation Date	CB ID	СВ Туре	CB Owner	Maintained By	Maintenance and other O&M comments
Yes	School St in front of school lot (Tennis Court)		LACFD	LACFD	2008	1689057 WA-II-38, 121		LACFD	LACFD	C.B. drains into Glendale BMP, cleaned out 3x/year
Yes	School St just S/O intersection on School St., off of Olmstead Dr.	W/S School S/O Olmstesd	LACFD	LACFD	2008	1689058 WA-II-38, 122		LACFD	LACFD	C.B. drains into Glendale BMP, cleaned out 3x/year
Yes	700 Glenwood Rd - on Olmstead Dr. @ School St., S/W side of St.	S/S Olmstead W/O School	LACFD	LACFD	2008	1689059 WA-II-38, 123		LACFD	LACFD	C.B. drains into Glendale BMP, cleaned out 3x/year
Yes	700 Glenwood Rd - on Olmstead Dr. corner of School st., S/W	S/S Olmstead W/O School W/O 1689059	LACFD	LACFD	2008	1689060 WA-II-38, 124		LACFD	LACFD	C.B. drains into Glendale BMP, cleaned out 3x/year
Yes	553 Olmstead Dr N/S Olmstead Dr	N/O Olmstead W/O School	LACFD	LACFD	2008	1689061 WA-II-38, 125		LACFD	LACFD	C.B. drains into Glendale BMP, cleaned out 3x/year
Yes	1400 Pacific Ave N - on Pacific N/E corner @ Spencer St.	N/O Spencer	LACFD	LACFD	2008	WA-II-38, 126		LACFD	LACFD	C.B. drains into Glendale BMP, cleaned out 3x/year
Yes	1400 Pacific Ave N - on Spencer N/E corner @ Pacific Ave	N/S Spencer E/O Pacific	LACFD	LACFD	2008	WA-II-38, 127		LACFD	LACFD	C.B. drains into Glendale BMP, cleaned out 3x/year
Yes	1354 Pacific Ave N - on Spencer S/E corner @ Pacific Ave	S/S Spencer E/O Pacific	LACFD	LACFD	2008	WA-II-38, 128		LACFD	LACFD	C.B. drains into Glendale BMP, cleaned out 3x/year
Yes	460 Spencer St - S/E corner on Spencer @ Pacific Ave	N/S Glenwood E/O Pacific	LACFD	LACFD	2008	1744183 WA-II-38, 129		LACFD	LACFD	C.B. drains into Glendale BMP, cleaned out 3x/year
Yes	1301 Pacific Ave N - on Clement Dr. N/W corner @ Pacific Ave		LACFD	LACFD	2008	WA-II-38, 130		LACFD	LACFD	C.B. drains into Glendale BMP, cleaned out 3x/year
Yes	1301 Pacific Ave N - on Pacific N/W corner Glenwood Rd		LACFD	LACFD	2008	WA-II-38, 130a		LACFD	LACFD	C.B. drains into Glendale BMP, cleaned out 3x/year

Col. 1	Col. 2	Col. 3	Col. 4	Col. 5	Col. 6	Col. 7	Col. 8	Col. 9	Col. 10	Col. 11
FCD(s) Installed	FCD Location	Nearest Cross Street	FCD Owner	Maintained By	Installation Date	CB ID	CB Type	CB Owner	Maintained By	Maintenance and other O&M comments
Yes	1225 Pacific Ave N - on Glenwood Rd, S/W corner @ Pacific Ave	S/S Glenwood W/O Pacific	LACFD	LACFD	2008	WA-II-38, 131		LACFD	LACFD	C.B. drains into Glendale BMP, cleaned out 3x/year
Yes	1201 Pacific Ave N - on Pacific N/W corner	W/S Pacific N/O Stocker	LACFD	LACFD	2008	1744191 WA-II-38, 132		LACFD	LACFD	C.B. drains into Glendale BMP, cleaned out 3x/year
Yes	1208 Pacific Ave N - on Pacific ave N/E corner	E/S Pacific N/O Stocker	LACFD	LACFD	2008	WA-II-38, 133		LACFD	LACFD	C.B. drains into Glendale BMP, cleaned out 3x/year
Yes	1200 Pacific Ave N - on N/E corner	N/S Stocker W/O Pacific	LACFD	LACFD	2008	WA-II-38, 134		LACFD	LACFD	C.B. drains into Glendale BMP, cleaned out 3x/year
Yes	1165 Concord St - on Concord, W/S across from 1168 Concord (Schl)	N/O Kennilworth	LACFD	LACFD	2008	WA-II-38, 165		LACFD	LACFD	C.B. drains into Glendale BMP, cleaned out 3x/year
Yes	701 South St - on Concord N/W corner	W/S Concord N/O South	LACFD	LACFD	2008	1689033W A-II-38, 166		LACFD	LACFD	C.B. drains into Glendale BMP, cleaned out 3x/year
Yes	623 South St - on Concord, N/E corner South st	E/S Concord N/O South	LACFD	LACFD	2008	1689032 WA-II-38, 167		LACFD	LACFD	C.B. drains into Glendale BMP, cleaned out 3x/year
Yes	623 South St - on South St., N/E corner next to driveway	N/S South E/O Concord	LACFD	LACFD	2008	1689031 WA-II-38, 168		LACFD	LACFD	C.B. drains into Glendale BMP, cleaned out 3x/year
Yes	621 South St - on South St., N/E corner next to driveway		LACFD	LACFD	2008	WA-II-38, 168a		LACFD	LACFD	C.B. drains into Glendale BMP, cleaned out 3x/year
Yes	622 South St - on South St., S/S of street	E/S Concord	LACFD	LACFD	2008	1689030 WA-II-38, 169		LACFD	LACFD	C.B. drains into Glendale BMP, cleaned out 3x/year
Yes	1415 N Pacific Ave		LACFD	LACFD	2008	WA-II-38, 210		LACFD	LACFD	C.B. drains into Glendale BMP, cleaned out 3x/year

Col. 1	Col. 2	Col. 3	Col. 4	Col. 5	Col. 6	Col. 7	Col. 8	Col. 9	Col. 10	Col. 11
FCD(s) Installed	FCD Location	Nearest Cross Street	FCD Owner	Maintained By	Installation Date	CB ID	СВ Туре	CB Owner	Maintained By	Maintenance and other O&M comments
Yes	1415 N Pacific Ave - on Olmseed Rd, N/S of Pacific Ave		LACFD	LACFD	2008	WA-II-38, 211		LACFD	LACFD	C.B. drains into Glendale BMP, cleaned out 3x/year
Yes	1407 N Pacific Ave - on Olmseed Rd, S/S of Pacific Ave		LACFD	LACFD	2008	WA-II-38, 212		LACFD	LACFD	C.B. drains into Glendale BMP, cleaned out 3x/year
Yes	S/S Sycamore Ave. E/O. Agner Ave.	Agner	LACFD	LACFD	2012	1742088		LACFD	LACFD	At least once/year
Yes	N/S Sycamore Ave. E/O. Agner Ave.	Agner	LACFD	LACFD	2012	1742087		LACFD	LACFD	At least once/year
No	n/s cumberland e/o grandview		LACFD	LACFD	2013	1688235		LACFD	LACFD	At least once/year
No	n/s cumberland w/o cleveland		LACFD	LACFD	2013	1688236		LACFD	LACFD	At least once/year
Yes	s/s cumberland w/o cleveland	cleveland	LACFD	LACFD	2013	1688256		LACFD	LACFD	At least once/year
Yes	w/s cleveland n/o cumberland	cumberland	LACFD	LACFD	2013	1688238		LACFD	LACFD	At least once/year
Yes	w/s cleveland n/o cumberland	cumberland	LACFD	LACFD	2013	1688237		LACFD	LACFD	At least once/year
No	e/s cleveland n/o cumberland	cumberaInd	LACFD	LACFD	2013	1688239		LACFD	LACFD	At least once/year
No	n/s cumberland e/o cleveland	cumberland	LACFD	LACFD	2013	1688240		LACFD	LACFD	At least once/year
Yes	S/S Cumberland E/O Cleveland	Clevelamd	LACFD	LACFD	2013	1688241		LACFD	LACFD	At least once/year
Yes	w/s idlewood n/o cumberland	cumberland	LACFD	LACFD	2013	1688242		LACFD	LACFD	At least once/year
Yes	e/s idlewood n/o cumberland	cumberland	LACFD	LACFD	2013	1688243		LACFD	LACFD	At least once/year
Yes	n/s cumberland e/o idlewood	idlewood	LACFD	LACFD	2013	1688244		LACFD	LACFD	At least once/year
Yes	s/s cumberland e/o idlewood	idlewood	LACFD	LACFD	2013	1688245		LACFD	LACFD	At least once/year

Col. 1	Col. 2	Col. 3	Col. 4	Col. 5	Col. 6	Col. 7	Col. 8	Col. 9	Col. 10	Col. 11
FCD(s)	001.2	Nearest Cross	FCD	Maintained	Installation	001. 7	CB	001. 5	Maintained	Maintenance and other
Installed	FCD Location	Street	Owner	By	Date	CB ID	Туре	CB Owner	By	O&M comments
Yes	w/s ben lomond n/o cumberland	cumberland	LACFD	LACFD	2013	1688246		LACFD	LACFD	At least once/year
Yes	e/s ben lomond n/o cumberland	cumberland	LACFD	LACFD	2013	1688247		LACFD	LACFD	At least once/year
No	n/s cumberland e/o ben lomond		LACFD	LACFD	2013	1688248		LACFD	LACFD	At least once/year
No	s/s cumberland e/o ben lomond		LACFD	LACFD	2013	1688249		LACFD	LACFD	At least once/year
No	w/s ard eeven n/o cumberland		LACFD	LACFD	2013	1688250		LACFD	LACFD	At least once/year
Yes	S/S. Cumberland Rd. E/O. Ard Eevin Ave. Metal lid	Ard Eevin Ave.	LACFD	LACFD	2013	1688254		Glendale	LACFD	At least once/year
yes	N/S. Cumberland Rd. E/O. Ard Eevin Ave.	Ard Eevin Ave.	LACFD	LACFD	2013	1688253		LACFD	LACFD	At least once/year
Yes	600 N. Brand Blvd. E/S.		LACFD	LACFD	2012	1744346		LACFD	LACFD	At least once/year
Yes	500 N. Brand Blvd. E/S.		LACFD	LACFD	2012	1744317		LACFD	LACFD	At least once/year
yes	1025 N Brand		LACFD	LACFD	2013	1744321		LACFD	LACFD	At least once/year
No	1100 N. Brand Blvd. Located on Dryden St. E/O. Brand Blvd. N/S. of Dryden St.		LACFD	LACFD	2013	1744228		LACFD	LACFD	At least once/year
Yes	2027 Rimcrest Dr.		LACFD	LACFD	2013	1743183		LACFD	LACFD	At least once/year
No	2420 Verdugo Rd. N/O. Fern Ln.		LACFD	LACFD	2013	1798073		LACFD	LACFD	At least once/year
Yes	N/S. Linda Vista Rd. @ Chevy Chase Dr. Metal lid.	Chevy Chase Dr	LACFD	LACFD	2012	1798217		LACFD	LACFD	At least once/year
Yes	N/S. E. Glenoaks Blvd. W/O. golf course entrance. 4 grates.	W/O. golf course entrance	LACFD	LACFD	2012	1854110		LACFD	LACFD	At least once/year
Yes	N/S. E. Glenoaks Blvd. W/O. golf course entrance. 2 grate.	W/O. golf course entrance	LACFD	LACFD	2012	1799372		LACFD	LACFD	At least once/year
Yes	N/S. E. Glenoaks Blvd. W/O. golf course entrance. 1 grate.	W/O. golf course entrance	LACFD	LACFD	2012	1799369		LACFD	LACFD	At least once/year

Col. 1	Col. 2	Col. 3	Col. 4	Col. 5	Col. 6	Col. 7	Col. 8	Col. 9	Col. 10	Col. 11
FCD(s)		Nearest Cross	FCD	Maintained	Installation		СВ		Maintained	Maintenance and other
Installed	FCD Location	Street	Owner	Ву	Date	CB ID	Туре	CB Owner	Ву	O&M comments
	N/S. E. Glenoaks Blvd. W/O. golf course	W/O. golf course								
Yes	entrance. 4 grates. WEST OF Park entrance		LACFD	LACFD	2012	1799368		LACFD	LACFD	At least once/year
	N/S. E. Glenoaks Blvd. W/O. golf course	W/O. golf course								
Yes	entrance. 2 grate.	entrance	LACFD	LACFD	2012	1799366		LACFD	LACFD	At least once/year
Ma a	N/S. E. Glenoaks Blvd. W/O. golf course	W/O. golf course			0040	1799375		LACFD	LACFD	At least an as hear
Yes	entrance. 1 grate.	entrance	LACFD	LACFD	2012	1/993/5		LACED	LACED	At least once/year
Yes	N/S. E. Glenoaks Blvd. E/O. gate. 1 grate.	E/O. gate	LACFD	LACFD	2012	1799363		LACFD	LACFD	At least once/year
Yes	N/S E. Glenoaks E/O gate		LACFD	LACFD	2013	1799361		LACFD	LACFD	At least once/year
Yes	S/S. E. Glenoaks Blvd. E/O. gate. 1grate.	E/O. gate	LACFD	LACFD	2012	1799362		LACFD	LACFD	At least once/year
Yes	S/S. E. Glenoaks Blvd. E/O. gate. Metal lid.	E/O. gate	LACFD	LACFD	2012	1799364		LACFD	LACFD	At least once/year
Yes	S/S. E. Glenoaks Blvd. E/O. gate. 4 grates.	E/O. gate	LACFD	LACFD	2012	1799365		LACFD	LACFD	At least once/year
Yes	S/S. E. Glenoaks Blvd. E/O. gate 1 grate.	E/O. gate	LACFD	LACFD	2012	1799367		LACFD	LACFD	At least once/year
Yes	• •	E/O. gate	LACFD	LACFD	2012	1799373		LACFD	LACFD	At least once/year
	S/S. E. Glenoaks Blvd. W/O. ballfield	W/O. ballfield								
Yes	service entrance. 1 grate.	service entrance	LACFD	LACFD	2012	1799374		LACFD	LACFD	At least once/year
Yes	S/S. E. Glenoaks Blvd. E/O. ballfield parking lot entrance. 1 grate.	E/O. ballfield parking lot entrance		LACFD	2012	1799370		LACFD	LACFD	At least once/year
res	S/S. E. Glenoaks Blvd. E/O. ballfield	E/O. ballfield	LACED	LACED	2012	1199310		LACED	LACID	At least once/year
Yes	parking lot entrance. 2 grate	parking lot entrance	LACED	LACFD	2012	1799371		LACFD	LACFD	At least once/year
	entrance. Water flows from 040650. 2	W/O. golf course			2012					
Yes	grates.	entrance	LACFD	LACFD	2012	1854111		LACFD	LACFD	At least once/year
	S/S. E. Glenoaks Blvd. W/O. golf course	W/O. golf course								
Yes	entrance. 4 grates.	entrance	LACFD	LACFD	2012	1854107		LACFD	LACFD	At least once/year
Yes	2620 Sleepy Hollow Place S/S. E/O. Sleepy Hollow Dr. 2 grates	Sleepy Hollow Dr	LACFD	LACFD	2010	Asset (MMS)		LACFD	LACFD	At least once/year
Yes	300 N. Glendale Ave. 7 grates		LACFD	LACFD	2011	1744487		LACFD	LACFD	At least once/year

Col. 1	Col. 2	Col. 3	Col. 4	Col. 5	Col. 6	Col. 7	Col. 8	Col. 9	Col. 10	Col. 11
FCD(s)		Nearest Cross	FCD	Maintained	Installation		СВ	00.0	Maintained	Maintenance and other
Installed	FCD Location	Street	Owner	Ву	Date	CB ID	Туре	CB Owner	Ву	O&M comments
Yes	200 N Glendale Ave		Glendale	LACFD	2007	1744458		LACFD	LACFD	At least once/year
No	400 E Wilson N/S		LACFD	LACFD	2013	1745160		LACFD	LACFD	At least once/year
Yes	306 N Glendale Ave.		LACFD	LACFD	2013	0744461		LACFD	LACFD	At least once/year
Yes	600 E. Colorado		LACFD	LACFD	2011	1745043		LACFD	LACFD	At least once/year
	700 E. Wilson Ave. E/O Glendale Ave. Metal					1715110				
Yes	lid. 4 grates 700 E. Wilson Ave, E/O. Glendale Ave.	Glendale Ave	LACFD	LACFD	2010	1745142		LACFD	LACFD	At least once/year
Yes	Metal lid. 3 grates.	Glendale Ave	LACFD	LACFD	2012	1745143		LACFD	LACFD	At least once/year
	200 N. Glendale Ave. E/S.,N/O Wilson Ave.									
Yes	Metal lid	Wilson Ave	LACFD	LACFD	2012	1745612		LACFD	LACFD	At least once/year
No	E/S. Verdugo Rd. S/O. Harvard St. Metal lid.	Harvard	LACFD	LACFD	2013	1745640		LACFD	LACFD	At least once/year
Yes	S/S Colorado E/O Verdugo	Verdugo	LACFD	LACFD	2007	1800070		LACFD	LACFD	At least once/year
Yes	W/S Lincoln N/O Rockglen	Rockglen	LACFD	LACFD	2007	1800062		LACFD	LACFD	At least once/year
Yes	E/S. Adams St. N/O. Colorado Blvd. Metal lid.	Colorado Blvd	LACFD	LACFD	2012	1745613		LACFD	LACFD	At least once/year
No	W/S. Adams St. N/O. Colorado Blvd. Metal lid.	Colorado Blvd	LACFD	LACFD	2013	1745614		LACFD	LACFD	At least once/year
No	W/S. Verdugo Rd. N/O. Colorado Blvd. Metal lid.	Colorado Blvd	LACFD	LACFD	2013	1745641		LACFD	LACFD	At least once/year
					2013	11-00-11				
No	E/S Verdugo Rd N/O Colorado		LACFD	LACFD	2013	1800044		LACFD	LACFD	At least once/year
No	E/S. Verdugo Rd. N/O. Dixon St Metal lid.	Dixon	LACFD	LACFD	2013	1800045		LACFD	LACFD	At least once/year
No	W/S. Lincoln Ave. S/O Rockglen St. Concrete lid.	Rockglen	LACFD	LACFD	2013	1800061		LACFD	LACFD	At least once/year
No	E/S. Lincoln Ave. S/O Rockglen St. Concrete lid.	Rockglen	LACFD	LACFD	2013	1800060		LACFD	LACFD	At least once/year

Col. 1	Col. 2	Col. 3	Col. 4	Col. 5	Col. 6	Col. 7	Col. 8	Col. 9	Col. 10	Col. 11
	001.2	Nearest Cross	FCD	Maintained	Installation	001. 7	COI. 0	001. 9	Maintained	Maintenance and other
FCD(s) Installed	FCD Location	Street	Owner	By	Date	CB ID	Туре	CB Owner		O&M comments
mstalleu		Olleel	Owner	Бу	Date	CBID	туре	CD Owner	Бу	Odivi commenta
	E/S. Lincoln Ave. N/O Rockglen St. Metal									
Yes	lid.	Rockglen St	LACFD	LACFD	2012	1800063		LACFD	LACFD	At least once/year
	W/S. Verdugo Rd. S/O Acacia Ave.									
No	Concrete lid.	Acacia	LACFD	LACFD	2013	1800072		LACFD	LACFD	At least once/year
	S/S Windsor St. E/O Verdugo Rd.									
No	Concrete lid.	Verdugo	LACFD	LACFD	2013	1800051		LACFD	LACFD	At least once/year
	E/S Verdugo Rd. N/O Garfield St.									
No	Concrete lid.	Garfield	LACFD	LACFD	2013	1800053		LACFD	LACFD	At least once/year
	N/S. Garfield St. E/O Verdugo Rd.									
No	Concrete lid.	Verdugo	LACFD	LACFD	2013	1800071		LACFD	LACFD	At least once/year
	S/S Garfield St. E/O Verdugo Rd.									
No	Concrete lid.	Verdugo	LACFD	LACFD	2013	1800052		LACFD	LACFD	At least once/year
	W/S. Verdugo Rd. N/O Acacia Ave.									
No	Concrete lid.	Acacia	LACFD	LACFD	2013	1800056		LACFD	LACFD	At least once/year
	E/S Verdugo Rd. N/O Acacia Ave.									
No	Concrete lid.	Acacia	LACFD	LACFD	2013	1800054		LACFD	LACFD	At least once/year
	N/S. Acacia Ave. E/O Verdugo Rd.									
No	Concrete lid	Verdugo	LACFD	LACFD	2013	1800057		LACFD	LACFD	At least once/year
	S/S Acacia Ave. E/O Verdugo Rd									
No	Concrete lid.	Verdugo	LACFD	LACFD	2013	1800055		LACFD	LACFD	At least once/year
	E/S. Verdugo Rd. N/O Windsor St.									
No	Concrete lid.	Verdugo	LACFD	LACFD	2013	1800049		LACFD	LACFD	At least once/year
	N/S. Maple St. E/O Verdugo Rd. Concrete									
No	lid.	Verdugo	LACFD	LACFD	2013	1800004		LACFD	LACFD	At least once/year
Yes	S/S Acacia Ave. W/O Fischer St.	Fischer St.	LACFD	LACFD	2010	1745600		LACFD	LACFD	At least once/year
Yes	N/S Acacia Ave. E/O Fischer St.	Fischer St.	LACFD	LACFD	2010	1745597		LACFD	LACFD	At least once/year
	W/S Fischer St. N/O. Acacia Ave. Concrete									
Yes	lid.	Acacia Ave	LACFD	LACFD	2012	1745599		LACFD	LACFD	At least once/year
Yes	E/S Fischer St. N/O Acacia Ave.	Acacia	LACFD	LACFD	2010	1745598		LACFD	LACFD	At least once/year

					_		_			
Col. 1	Col. 2	Col. 3	Col. 4	Col. 5	Col. 6	Col. 7	Col. 8	Col. 9	Col. 10	Col. 11
FCD(s)		Nearest Cross	FCD	Maintained	Installation		CB		Maintained	Maintenance and other
Installed	FCD Location	Street	Owner	By	Date	CB ID	Туре	CB Owner	By	O&M comments
Ver		w/a pacifia			0040	ID # 0, drain # 275-437- D5 asset (mms)no.F O1000175			LACFD	At loost once (voor
Yes	525 W elk w/o pacific	w/o pacific	LACFD	LACFD	2012	01000175		LACFD	LACED	At least once/year
Notations:										
Form	Insert additional rows, as necessary									
	Indicate certified full capture device (FCD)									
Column 1:	installed									
	whether: WS - west side; ES - east side; NS									
Column 2:	- north side; SS - south side									
Column 3:	Name the nearest cross street location of the FCD									
	L.A. County Flood Control District; Ci - City;									
Column 4:	Ca - Caltrans; Pr - Private; Oth - Others									
Column 5:	Flood - L.A. County Flood Control District; Ci - City; Ca - Caltrans; Pr - Private; Oth -									
Column 6:	Provide the date when FCD was installed									
	Indicate County or City assigned catch basin									
Column 7:	(CB) identification (ID) numbers									
	Public Works Construction from Greenbook									
Column 8:	Committee, Public Works Standards, Inc.									
	L.A. County Flood Control District; Ci - City;									
Column 9:	Ca - Caltrans; Pr - Private; Oth - Others									
	Flood - L.A. County Flood Control District; Ci									
Column 10:	- City; Ca - Caltrans; Pr - Private; Oth -									
	(e.g. inspection & cleanout: 1x/3 mo., 1x/6									
Column 11:	mo., 1x Nov., 1x Jan., 1x Aug., etc.)									