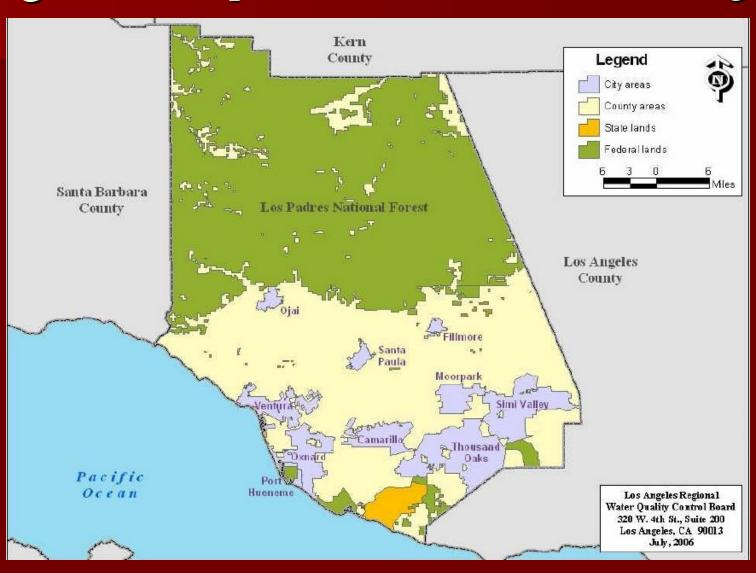
# Jurisdictional Concerns Figure 1- Proposed Area of Permit Coverage



## Proposed Area of Coverage Based on Both Fact *and* Fiction?

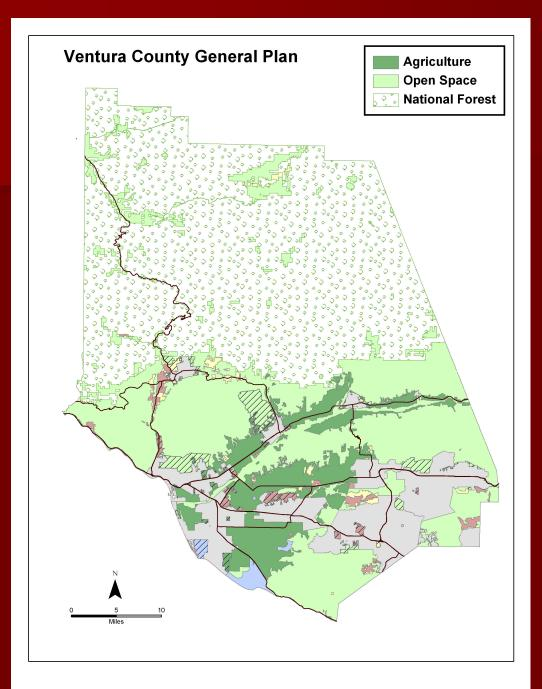
- True ... The Clean Water Act requires MS4s to be covered under an NPDES permit (MS4 Permit)
- True ... MS4 Permits target runoff from urban development for water quality controls
- True ... Ventura County has areas of urban development
- False ... Ventura County is mostly urban development or area undergoing urban development



- <u>Urban development</u> is *strictly limited* to cities and their "spheres of influence"
- Unincorporated areas are primarily:
  - National Forest
  - Agricultural
  - Open Space

### Unincorporated Ventura County's "open space"



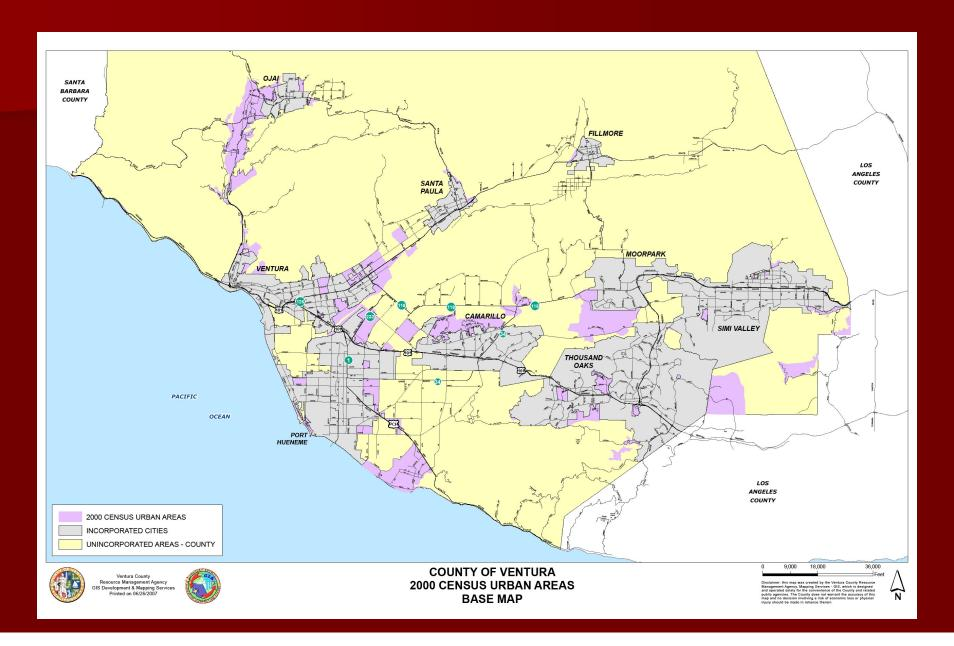


#### Green areas limited to:

- Agricultural areas
- National Forest
- Open Space



## 2000 U.S. Census – "Urban Areas"



## In Summary

- MS4 Permits target runoff from *urban development*
- Unincorporated Ventura County is primarily composed of Open Space, Agricultural area, or National Forest - not urban development
- We urge your Regional Board to direct staff to correct an apparent error in the draft permit -Please revise Figure 1 to remove all non-urbanized areas of unincorporated Ventura County from coverage under this urban stormwater permit!