Alamitos Bay/Los Cerritos Channel

Coordinated Integrated Monitoring Program

Submitted to:

California Regional Water Quality Control Board Los Angeles Region 320 West 4th Street, Suite 200 Los Angeles, CA 90013-2343

Submitted by:

Los Angeles County Flood Control District 900 S. Fremont Avenue Alhambra, CA 91803-1331 County of Los Angeles Department of Public Works 900 S. Fremont Avenue Alhambra, CA 91803-1331





Revised February 18, 2015

[This page intentionally left blank] Alamitos Bay/Los Cerritos Channel Coordinated Integrated Monitoring Program

Table of Contents

Section 1. Introduction	1
1.1 Background	1
1.2 Objective	1
1.3 Approach	1
1.4 AB/LCC Watershed Management Area	3
1.4.1 Los Cerritos Channel Freshwater Watershed	3
1.4.2 Los Cerritos Channel Estuary Watershed	4
1.4.3 Alamitos Bay Watershed	5
1.4.4 County Island	6
Section 2. Existing TMDLs and Monitoring Programs in the AB/LCC WMA	7
2.1 Los Cerritos Channel Metals TMDL	7
2.2 Dominguez Channel Toxics TMDL	7
2.3 Colorado Lagoon Toxics TMDL Monitoring Plan	8
2.4 Beneficial Uses	9
Section 3. Water Quality Priorities	10
3.1 Objective	10
Section 4. Receiving Water Monitoring	13
4.1 Objective	13
4.2 MS4 Receiving Water Site	13
4.3 TMDL Receiving Water Sites	16
4.3.1 Los Cerritos Channel Metals TMDL	16
4.3.2 DC Toxics TMDL	19
4.3.3 Colorado Lagoon Toxics TMDL	22
Section 5. Stormwater Outfall Monitoring	24
5.1 Objective	24
5.2 Approach	24
Section 6. Non-Stormwater Outfall Monitoring Program	25
6.1 Objective	25
6.2 Outfalls Within AB/LCC Group's Jurisdiction	25
6.3 Approach	28
6.3.1 Inventory of Outfalls	28

6.3.2	Field Screening of Outfalls	28
6.3.3	Determination of Further Assessment	28
6.3.4	Prioritization Schedule	28
6.3.5	Non-Stormwater Source Identification	29
6.3.6	Monitor	30
6.3.7	Reassessment	30
6.3.8	Inventory of MS4 Outfalls with Non-Stormwater Discharges	30
Section 7.	New/Redevelopment BMP Effectiveness Tracking System	31
7.1 O	Overview	31
Section 8.	Regional Studies	32
8.1 O	Overview	32
Section 9.	Optional Source Identification: County Island	33
9.1 O	Overview	33
Section 10.	Monitoring Program Overview	34
10.1 O	Overview	34
Section 11.	Reporting	37
11.1 M	Monitoring Reports	37
Section 12.	References	38

List of Abbreviations

AB/LCC Alamitos Bay/Los Cerritos Channel

BPA Basin Plan Amendment
BMP Best Management Practice

CIMP Coordinated Integrated Monitoring Program
CLTMP Colorado Lagoon TMDL Monitoring Plan

DEHP Bis(2-ethylhexyl) phthalate
DDT Dichlorodiphenyltrichloroethane
EPA Environmental Protection Agency
GIS Geographic Information System
HRU Hydrologic Response Unit

IC/ID Illicit Connections and Illicit Discharges
LACFCD Los Angeles County Flood Control District

LARWCQB Los Angeles Regional Water Quality Control Board

LCCWG Los Cerritos Channel Watershed Group

LID Low Impact Development MAL Municipal Action Level

MBAS Methylene Blue Active Substances

MCM Minimum Control Measure
MDL Minimum Detection Limit
MES Mass Emissions Station

MS4 Municipal Separate Storm Sewer System

MRP Monitoring and Reporting Program

N Nitrogen

NPDES National Pollutant Discharge Elimination System

NSW Non Stormwater

PCBs Polychlorinated Biphenyls

PIPP Public Information and Participation Program

QA/QC Quality Assurance/Quality Control
RAA Reasonable Assurance Analysis
RMC Regional Monitoring Coalition
RWL Receiving Water Limitations

SMC Southern California Stormwater Monitoring Coalition

TMDL Total Maximum Daily Load

TN Total Nitrogen
TP Total Phosphorus

USEPA United State Environmental Protection Agency

WLA Waste Load Allocation

WMA Watershed Management Area

WQBELs Water Quality Based Effluent Limitations

List of Tables

Table 1:	Beneficial Uses in AB/LCC WMA	9
Table 2:	Water Quality Priorities: Freshwater Portion of the Los Cerritos Channel	12
Table 3:	MS4 Receiving Water Monitoring Details	. 16
Table 4:	Category 2: LCC Metals TMDL Wet Weather WLAs	16
Table 5:	Category 2: LCC Metals TMDL Dry Weather WLA	. 16
Table 6:	Los Cerritos Metals TMDL Receiving Water Monitoring Details	17
Table 7:	Hydraulic Response Unit Comparison	. 19
Table 8:	Dominguez Channel Toxics TMDL Receiving Water Monitoring Details	20
Table 9:	Colorado Lagoon Metals TMDL Receiving Water Monitoring Details	22
Table 10	: Stormwater Outfall Monitoring Details	24
Table 11	: CIMP Group's Outfall Description and Photo	27
Table 12	: Non-Stormwater Outfall Monitoring Details	30
Table 13	: Summary of CIMP Monitoring	. 35

List of Figures

Figure 1:	Three Subwatersheds within Alamitos Bay Watershed Management Area	. 2
Figure 2:	Los Cerritos Channel Freshwater/Estuary Transition	. 4
Figure 3:	Los Cerritos Channel Estuary	. 5
Figure 4:	Colorado Lagoon	. 6
Figure 5:	Unincorporated County Island	. 6
Figure 6:	Los Cerritos Channel Watershed Group	11
Figure 7:	Stearns Street Mass Emission Station	14
Figure 8:	Stearns Street Mass Emission Station Location	15
Figure 9:	Palo Verde Drain: LCC Metals TMDL Receiving Water Site	17
Figure 10	: Palo Verde Drain: LCC Metals TMDL Receiving Water Site	18
Figure 11	: DC and Greater LA/LB Harbors Toxics TMDL Receiving Water Site	21
Figure 12	: Colorado Lagoon Metals TMDL Receiving Water Sites	23
Figure 13	: MS4 Outfalls in the CIMP Group's Jurisdiction	26
Figure 14	: MS4 Outfalls and Flow Direction in County Island	29
Figure 15	: County Island Specific Monitoring Approach	33
Figure 16	: CIMP Group's Monitoring Locations	34

Section 1. Introduction

1.1 BACKGROUND

The Alamitos Bay/Los Cerritos Channel (AB/LCC) Coordinated Integrated Monitoring Program (CIMP) is a collaborative effort between the County of Los Angeles (County) and the Los Angeles County Flood Control District (LACFCD). The geographic scope of the this CIMP includes a 95-acre County Island, the LACFCD infrastructure within that island, and the LACFCD infrastructure within the Los Cerritos Channel estuary and Alamitos Bay watersheds. The geographic area of this CIMP is shown in Figure 1. It is important to note that the 95-acre County Island is located within the separate Los Cerritos Channel Freshwater Watershed.

As shown in Figure 1, this CIMP Group, makes up a very small portion of the overall Watershed Management Area. This CIMP is being submitted to meet the Monitoring and Reporting Program requirements outlined in Attachment E of the National Pollutant Discharge Elimination System (NPDES) Municipal Separate Storm Sewer System (MS4) Permit No. R4-2012-0178 (Permit). The Permit was adopted on November 8, 2012 and became effective December 28, 2012.

1.2 OBJECTIVE

Section II of Attachment E of the Permit states the primary objectives of the Monitoring Program are to:

- Assess the chemical, physical, and biological impacts of discharges from the MS4 on receiving waters.
- Assess compliance with receiving water limitations and water quality-based effluent limitations (WQBELs) established to implement Total Maximum Daily Load (TMDL) wet weather and dry weather wasteload allocations (WLAs).
- Characterize pollutant loads in MS4 discharges.
- Identify sources of pollutants in MS4 discharges.
- Measure and improve the effectiveness of pollutant controls implemented under the Permit

1.3 APPROACH

This CIMP utilizes existing monitoring efforts that the County and LACFCD are participating in and proposes additional efforts to meet the objectives of the Permit. Additionally, this CIMP maximizes coordination opportunities with other CIMPs in the Watershed Management Area. Table 13 (page 35) of this CIMP identifies the County's and the LACFCD's monitoring requirements per the Permit, and lists the existing monitoring programs the County and LACFCD participate in.

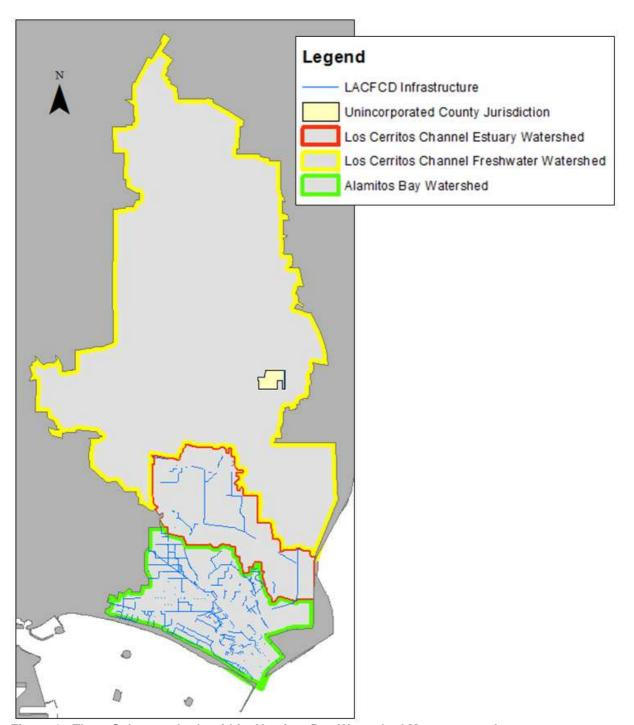


Figure 1: Three Subwatersheds within Alamitos Bay Watershed Management Area

1.4 AB/LCC WATERSHED MANAGEMENT AREA

The AB/LCC Watershed Management Area is located in southern Los Angeles County and has a drainage area of approximately 37.5 square miles. The AB/LCC Watershed Management Area encompasses the Los Cerritos Channel freshwater watershed (which includes all or portions of the Cities of Bellflower, Cerritos, Downey, Lakewood, Long Beach, Paramount and Signal Hill, and a 95-acre County Island), the Los Cerritos Channel estuary watershed (located in Long Beach) and the Alamitos Bay watershed (located in Long Beach). These watersheds and the areas covered in this CIMP are shown in Figure 1. It should be noted that within the Watershed Management Area there are multiple existing monitoring programs as well as parallel CIMP efforts. This CIMP Group has made significant efforts to coordinate with other programs in the Watershed Management Area.

This AB/LCC CIMP only includes the 95-acre County Island, the LACFCD infrastructure within that island, and the LACFCD infrastructure within the Los Cerritos Channel estuary watershed, and the Alamitos Bay watershed. It is important to note that the AB/LCC WMP has very limited jurisdiction in the overall Watershed Management Area since the County only has land use jurisdiction over the 95-acre County Island, and the LACFCD does not own or operate any municipal sanitary sewer systems, public streets, roads, or highways – the LACFCD only operates and maintains storm drains and other appurtenant drainage infrastructure. A detailed description of the LACFCD can be found in Attachment A.

1.4.1 Los Cerritos Channel Freshwater Watershed

The Los Cerritos Channel freshwater watershed has a total drainage area of approximately 27.7 square miles. The Los Cerritos Channel freshwater watershed drains to a concrete lined channel, which is operated and maintained by the LACFCD. Generally, the downstream limit of the freshwater watershed is considered to be just south of Atherton Street as shown in Figure 2. It should be noted that high tides could push tidal surges upstream of Atherton Street. The drainage area of the freshwater watershed is within the jurisdiction of the County, CALTRANS and several cities including Bellflower, Cerritos, Downey, Lakewood, Long Beach, Paramount and Signal Hill.



Figure 2: Los Cerritos Channel Freshwater/Estuary Transition

1.4.2 Los Cerritos Channel Estuary Watershed

The Los Cerritos Channel Estuary (Estuary) is approximately 1.5 miles long and extends from just south of Atherton St. to the Alamitos Bay. The Estuary is under tidal influence (Figure 3) and is characterized by a trapezoidal geometry with rip-rap sides and a natural bottom. The drainage area directly tributary to the Estuary is approximately 4.1 square miles. The Estuary is under the jurisdiction of the LACFCD while the drainage area consists entirely of the City of Long Beach and CALTRANS.



Figure 3: Los Cerritos Channel Estuary

1.4.3 Alamitos Bay Watershed

The Alamitos Bay Watershed has a total drainage area of approximately 5.7 square miles. This area includes the Colorado Lagoon which is situated at the northwestern end of Alamitos Bay. The Colorado Lagoon subwatershed is approximately 1.8 square miles. Alamitos Bay and Colorado Lagoon are hydraulically connected via an underground culvert that connects Colorado Lagoon to the Marine Stadium portion of Alamitos Bay. The Alamitos Bay watershed's drainage area is completely within the jurisdiction of the City of Long Beach and CALTRANS.



Figure 4: Colorado Lagoon

1.4.4 County Island

Within the AB/LCC Watershed Management Area is the County Island is known as the "North Long Beach Island". The County Island is landlocked within the City of Long Beach (Figure 5). The County Island is 95 acres (0.15 square miles) and is predominantly Single Family Residential Land Use.



Figure 5: Unincorporated County Island

Section 2. Existing TMDLs and Monitoring Programs in the AB/LCC WMA

Within the AB/LCC Watershed Management Area, there are 3 existing TMDLs which each require Monitoring and Reporting Programs.

2.1 LOS CERRITOS CHANNEL METALS TMDL

The Total Maximum Daily Load for Metals in Los Cerritos Channel (LCC Metals TMDL) was approved by the United States Environmental Protection Agency (USEPA) on March 17, 2010. The Metals TMDL was developed to address beneficial use impairments due to Copper, Zinc and Lead in the freshwater portion of the Los Cerritos Channel. The freshwater portion of Los Cerritos Channel has the existing beneficial use of Wildlife Habitat (WILD), the potential beneficial uses of Municipal and Domestic Supply (MUN), Water Contact Recreation (REC1) and the intermittent beneficial uses of Warm Freshwater Habitat (WARM), and Non-contact Water Recreation (REC2).

On June 6, 2013, the Los Angeles Regional Water Quality Control Board (LARWQCB) adopted a resolution which includes an Implementation Schedule for the LCC Metals TMDL. The Implementation Schedule states that MS4 permittees shall submit a coordinated monitoring plan, which includes compliance and receiving water monitoring by September 30, 2015. A monitoring plan submitted pursuant to the NPDES Permit may be used by permittees to satisfy the TMDL monitoring requirements. This CIMP Group, and the Los Cerritos Channel Watershed Group (LCCWG), are submitting CIMPs to satisfy the coordinated monitoring plan requirements of the LCC Metals TMDL. Details on this can be found in Section 3.1, 4 and 5.

2.2 DOMINGUEZ CHANNEL TOXICS TMDL

The Total Maximum Daily Load for Toxic Pollutants in Dominguez Channel and Greater Los Angeles and Long Beach Harbor Waters (DC Toxics TMDL) was adopted by the LARWQCB on May 5, 2011. The DC Toxics TMDL became effective on March 23, 2012. The goal of the TMDL is to protect and restore fish tissue, water and sediment quality in Dominguez Channel and Greater Los Angeles and Long Beach Harbor waters by remediating contaminated sediment and controlling the sediment loading and accumulation of contaminated sediment in the Harbors.

The County and the LACFCD are both listed as responsible parties for the Greater Harbors waterbody. The DC Toxics TMDL states that

"The Greater Los Angeles and Long Beach Harbors responsible parties are each individually responsible for conducting water, sediment, and fish tissue monitoring. However, they are encouraged to collaborate or coordinate their efforts to avoid duplication and reduce associated costs" (DC Toxics TMDL, Basin Plan Amendment pg. 27).

Accordingly, both County and LACFCD are participating in the Greater Harbors Regional Monitoring Coalition (RMC). More information can be found in Section 4.3.2.

As recognized by the footnote in Attachment K-7 of the Permit, the County and the LACFCD have entered into an Amended Consent Decree with the United States and the State of California, including the LARWQCB, pursuant to which the LARWQCB has released the County and the LACFCD from responsibility for Toxic pollutants in the Dominguez Channel and the Greater

Harbors. Accordingly, no inference should be drawn from the submission of this CIMP or from any action or implementation taken pursuant to it that the County or the LACFCD is obligated to implement the DC Toxics TMDL, including this CIMP or any of the DC Toxics TMDL's other obligations or plans, or that the County or the LACFCD have waived any rights under the Amended Consent Decree.

2.3 COLORADO LAGOON TOXICS TMDL MONITORING PLAN

The Colorado Lagoon Organochlorine Pesticides, PCBs, Sediment Toxicity, PAHs, and Metals TMDL (Colorado Lagoon Toxics TMDL) was adopted by the LARWQCB on October 1, 2009. The Colorado Lagoon Toxics TMDL was developed to restore fish tissue and sediment in Colorado Lagoon by controlling the contaminated sediment loading and accumulation of contaminated sediment in the lagoon. The Colorado Lagoon has beneficial uses of Commercial and Sport Fishing (COMM), Wildlife Habitat (WILD), Shellfish Harvesting (SHELL), Water Contact Recreation (REC1), Non-Contact water recreation (REC2) and the potential use of Warm Freshwater Habitat (WARM).

On December 17, 2012 the LACFCD along the City of Long Beach and CALTRANS submitted the Final Colorado Lagoon TMDL Monitoring Plan (CLTMP). More information on this monitoring program can be found in Section 4.3.3.

2.4 BENEFICIAL USES

Beneficial uses for waterbodies in the AB/LCC Watershed Management Area are shown in Table 1.

Table 1: Beneficial Uses in AB/LCC WMA

Water Body	Beneficial Uses			
	Existing	Wildlife Habitat (WILD)		
Los Cerritos Channel Freshwater	Potential	Municipal and Domestic Supply (MUN) Water Contact Recreation (REC1)		
Segment	Intermittent	Warm Freshwater Habitat (WARM) Non-contact Water Recreation (REC2)		
Los Cerritos Channel Estuary	Existing	Industrial Service Supply (IND) Navigation (NAV) Commercial and Sport Fishing (COMM) Estuarine Habitat (EST) Marine Habitat (MAR) Wildlife Habitat (WILD) Rare, Threatened, or Endangered Species (RARE) Migration of Aquatic Organisms (MIGR) Spawning, Reproduction, and/or Early Development (SPWN) Shellfish Harvesting (SHELL) Water Contact Recreation (REC1) Non-Contact water recreation (REC2)		
Colorado Lagoon Existing		Commercial and Sport Fishing (COMM) Wildlife Habitat (WILD) Shellfish Harvesting (SHELL) Water Contact Recreation (REC1) Non-Contact water recreation (REC2)		
	Potential	Warm Freshwater Habitat (WARM)		
Marine Stadium	Existing	Water Contact Recreation (REC1) Non-Contact water recreation (REC2)		
Alamitos Bay	Existing	Water Contact Recreation (REC1) Non-Contact water recreation (REC2)		

Section 3. Water Quality Priorities

3.1 OBJECTIVE

Per Section V1.C.5 of the Permit, three categories of pollutants are identified to aid in the evaluation of existing water quality conditions. These classifications consist of:

- Category 1 (Highest Priority): Water body-pollutant combinations for which water quality-based effluent limitations and/or receiving water limitations are established in Part VI.E and Attachments L through R of the Permit.
- Category 2 (High Priority): Pollutants for which data indicate water quality impairment in the receiving water according to the State's Water Quality Control Policy for Developing California's Clean Water Act Section 303(d) List (State Listing Policy) and for which MS4 discharges may be causing or contributing to the impairment.
- Category 3 (Medium Priority): Pollutants for which there are insufficient data to indicate water quality impairment in the receiving water according to the State's Listing Policy, but which exceed applicable receiving water limitations contained in the Permit and for which MS4 discharges may be causing or contributing to the exceedance"

This CIMP Group is coordinating portions of its monitoring efforts, where feasible, with the Los Cerritos Channel Watershed Group (LCCWG). The LCCWG consists of the cities of Bellflower, Cerritos, Downey, Lakewood, Long Beach, Paramount and Signal Hill. Additionally, the LCCWG contains the LACFCD's infrastructure within these cities' jurisdictions. See Figure 6 for the geographical boundaries of the LCCWG.

The LACFCD does not have jurisdiction of the land uses that create the pollutants of concern in the Alamitos Bay, Colorado Lagoon and Los Cerritos Channel Estuary watersheds. These areas are under the jurisdiction of the City of Long Beach and will be addressed under Long Beach's WMP/CIMP which will be submitted in March 2015. Accordingly, Water Quality Priorities for the Alamitos Bay, Colorado Lagoon and Los Cerritos Channel Estuary will be addressed in Long Beach's WMP. Through adaptive management, the LACFCD will review Long Beach's WMP and consider on a case-by-case basis opportunities for collaboration on future projects.

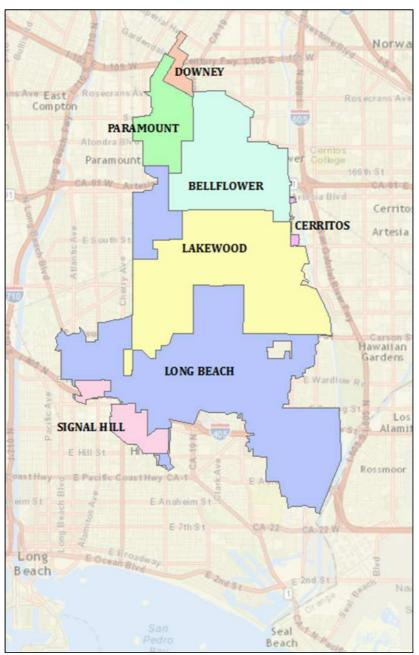


Figure 6: Los Cerritos Channel Watershed Group

For consistency with the LCCWG, this CIMP Group has identified Low Priority Pollutants. These pollutants fall below the requirements of Category 3; however there has been at least one exceedance of these pollutants within the past 10 years. Consistent with the requirements of the Permit, existing TMDLs and the 303(d) list were used to determine Category 1 and 2 pollutants. Historic monitoring data collected from the Stearns Street Station (Figure 7 and Figure 8) was used to determine Category 3 and low priority pollutants. Table 2 lists the pollutants of concern for the freshwater portion of the Los Cerritos Channel. A detailed analysis of these pollutants of concern and their priority category can be found in this Group's WMP.

Table 2: Water Quality Priorities: Freshwater Portion of the Los Cerritos Channel

Waterbody	Category 1 (Highest Priority)		Category 2 (High Priority)	Category 3 (Medium	Low Priority
	Pollutant	TMDL	Pollutants	Priority) Pollutants	Pollutants
	Copper (wet and dry)	LCC Metals	Ammonia	MBAS	Cadmium (wet)
Freshwater Portion of Los Cerritos Channel	Lead	LCC Metals/DC Toxics	Bis(2-ethylhexyl) phthalate (DEHP)	Enterococcus	Chlorpyrifos (wet)
	Zinc	LCC Metals/DC Toxics	Coliform Bacteria		Chromium (wet)
	DDT (fish tissue)	DC Toxics	Trash		Diazinon (wet and dry)
	PCBs (fish tissue)	DC Toxics	рН		Dissolved Silver (wet)
	Chlordane (fish tissue)	DC Toxics			
	PAHs (sediment)	DC Toxics			
	Toxicity (sediment)	DC Toxics			

Section 4. Receiving Water Monitoring

This CIMP Group is providing a representative monitoring program which should characterize its discharge into the affected receiving waters. In order to provide efficiencies in monitoring costs and avoid duplicative efforts, receiving water monitoring will be conducted in coordination with other monitoring efforts.

4.1 OBJECTIVE

Per Section II.E.1, Attachment E. of the Permit, the objective of receiving water monitoring includes:

- Determine whether the receiving water limitations are being achieved,
- Assess trends in pollutant concentrations over time, or during specified conditions,
- Determine whether the designated beneficial uses are fully supported as determined by water chemistry, as well as aquatic toxicity and bioassessment monitoring.

This CIMP distinguishes two types of receiving water monitoring, MS4 Receiving Water Sites and TMDL Receiving Water Sites (TMDL Sites).

4.2 MS4 RECEIVING WATER SITE

This CIMP Group will coordinate with the LCCWG to use the existing mass emission station at the Stearns Street crossing of Los Cerritos Channel as the MS4 Receiving Water Site. The City of Long Beach has maintained this mass emission station since 2000. Upon implementation of the LCCWG and the AB/LCC Group's CIMPs, the City of Long Beach will coordinate with other agencies for the operation and maintenance of the Stearns Street Site. Monitoring will be conducted by the LCCWG and the County and LACFCD will cost share with the LCCWG. A Memorandum of Agreement is currently under development.

Additionally, the LCCWG will conduct the Toxicity Monitoring program required by Section XII of Attachment E of the Permit. The LACFCD and County will cost share on this effort. Should the results of the toxicity monitoring be inconclusive, there may be the necessity for Toxicity Monitoring of the County Island. If needed, this CIMP Group will follow the protocols and methods established by the LCCWG.



Figure 7: Stearns Street Mass Emission Station

The Stearns Street site is an ideal location as it assesses the overall health of the Los Cerritos Channel freshwater watershed. Additionally, since this is an existing site, implementation of monitoring at this site is expected to begin once CIMPs are approved by the LARWQCB.

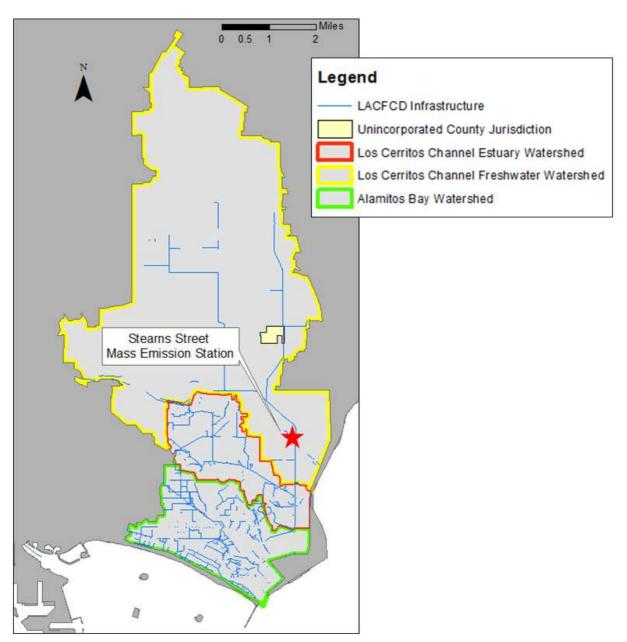


Figure 8: Stearns Street Mass Emission Station Location

Details on constituents, methods and frequency of sampling to be conducted at the Stearns Street site can be found in the *Coordinated Integrated Monitoring Plan for the Los Cerritos Channel Watershed Monitoring Group*.

Table 3: MS4 Receiving Water Monitoring Details

Permit Monitoring Program Elements:	Locations	Additional Information
Receiving Water Monitoring	Stearns Street Mass Emission Site	See Coordinated Integrated Monitoring Plan for the Los Cerritos Channel Watershed Monitoring Group

4.3 TMDL RECEIVING WATER SITES

There are three existing TMDLs in the AB/LCC Watershed Management Area for which receiving water monitoring is required. This CIMP Group will utilize existing monitoring programs and coordinate with parallel CIMP efforts where feasible. This CIMP Group may propose new monitoring locations based on results of the receiving water monitoring program through an adaptive process. The adaptive process is outlined in Figure 14.

4.3.1 Los Cerritos Channel Metals TMDL

The LCC Metals TMDL provides WLAs for both wet and dry weather expressed as flow/volumes multiplied by applicable numeric concentration targets and daily pollutant loading thresholds, respectively. Table 4 and Table 5 summarize those WLAs. It is important to note that the LCC Metals TMDL is only applicable to the Los Cerritos Channel freshwater watershed (Figure 1).

Table 4: Category 2: LCC Metals TMDL Wet Weather WLAs

Constituent	WLA Daily Maximum (g/day)
Copper	4.709 x 10 ⁻⁶ x daily storm volume (L)
Lead	26.852 x 10 ⁻⁶ x daily storm volume (L)
Zinc	46.027 x 10 ⁻⁶ x daily storm volume (L)

Table 5: Category 2: LCC Metals TMDL Dry Weather WLA

Constituent	WLA Daily Maximum (g/day)
Copper	67.2

This CIMP Group will collaborate its monitoring efforts with the LCCWG to determine the impact of Project 9 Unit 2 Line E (Palo Verde Drain) on the Los Cerritos Channel. Together, these groups will to monitor at the mouth of the Palo Verde Drain, upstream of any backwater effects from the Los Cerritos Channel. The discharge at this site also includes runoff from Cities of Cerritos, Lakewood and Long Beach. Accordingly, monitoring results at this location will be a representative of the cumulative contribution from all of these jurisdictions. The monitoring in the Palo Verde Drain will be conducted by the LCCWG. A photo and the location of this site are shown in Figures 9 and 10, respectively. The County and LACFCD will cost share for their

share of monitoring costs. Details on constituents, methods and frequency of sampling can be found in the *Coordinated Integrated Monitoring Plan for the Los Cerritos Channel Watershed Monitoring Group*.



Figure 9: Palo Verde Drain: LCC Metals TMDL Receiving Water Site

Figure 9 shows the channel configuration looking upstream towards Spring Street. At this location, Palo Verde Drain is a 24-foot by 8-foot rectangular concrete storm drain built in the early 1960s. The storm drain was constructed and is maintained by the LACFCD.

Table 6: Los Cerritos Metals TMDL Receiving Water Monitoring Details

Permit Monitoring Program Elements:	Locations	Additional Information
Los Cerritos Metals TMDL	Palo Verde Drain Site/ Stearns Street Mass Emission Site	See Coordinated Integrated Monitoring Plan for the Los Cerritos Channel Watershed Monitoring Group

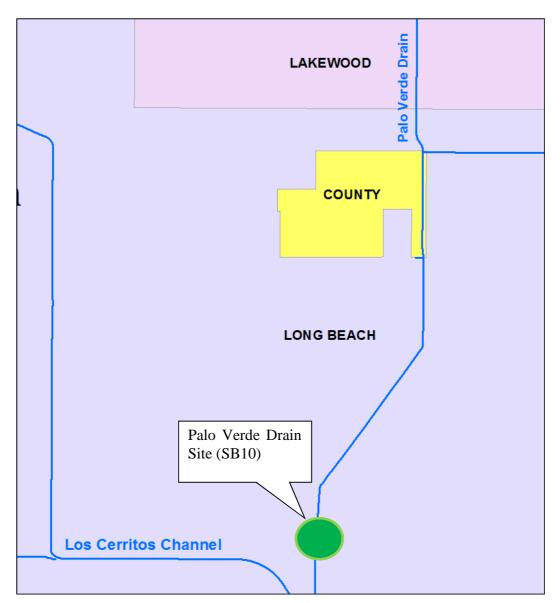


Figure 10: Palo Verde Drain: LCC Metals TMDL Receiving Water Site

The Palo Verde Drain subwatershed is approximately 5.3 square miles consisting of various land uses. The County Island makes up 2.8% of the Palo Verde Drain subwatershed. Table 5 shows the Hydrologic Response Units (HRU) for the Palo Verde Drain subwatershed and the County Island. The HRU is a combination of land use, soil hydrologic group and slope. The comparison in Table 5 shows that HRU breakdown of the County Island is very similar to that of the Palo Verde Drain subwatershed. Therefore, data obtained from the Palo Verde Drain Site will provide an indication of the County Island's contribution to the receiving water.

Table 7: Hydraulic Response Unit Comparison

	Palo Verde Drain Subwatershed		County Island	
	Area [Acres] Percentage		Area [Acres]	Percentage
High Density Single Family Residential	1623.6	48.3%	63.2	67.0%
Secondary Roads	836.4	24.9%	25.2	26.7%
Institutional	242.2	7.2%	4.0	4.2%
Commercial	162.8	4.8%	2.0	2.1%
Multifamily Residential	235.9	7.0%		
Low Density Single Family Residential Moderate Slope	119.1	3.5%		
Agriculture	60.6	1.8%		
Industrial	43.6	1.3%		
Transportation 34.4		1.0%		
Low Density Single Family Residential Steep Slope	7 7 1 1 X			
Vacant	1.0	0.0%		

4.3.2 DC Toxics TMDL

The DC Toxics TMDL states:

"The Greater Los Angeles and Long Beach Harbors responsible parties are each individually responsible for conducting water, sediment, and fish tissue monitoring. However, they are encouraged to collaborate or coordinate their efforts to avoid duplication and reduce associated costs. Dischargers interested in coordinated compliance monitoring shall submit a coordinated monitoring plan" (BPA pg. 27).

Accordingly, the County and LACFCD are participants in the Greater Harbors RMC. The Greater Harbors RMC has prepared a comprehensive sampling and analysis program for the Greater Harbors which includes monitoring at 22 locations (Figure 11). For additional details, see the Coordinated Compliance Monitoring and Reporting Plan (CCMRP), Incorporating Quality Assurance Project Plan Components, Greater Los Angeles and Long Beach Harbor

Waters submitted to the LARWQCB on February 25, 2014. The County and LACFCD's participation includes cost sharing the preparation and implementation of the CCMRP.

Table 8: Dominguez Channel Toxics TMDL Receiving Water Monitoring Details

Permit Monitoring Program Elements:	Locations	Additional Information
Dominguez Channel Toxics TMDL	East San Pedro Bay Sites	See the Coordinated Compliance Monitoring and Reporting Plan, Incorporating Quality Assurance Project Plan Components, Greater Los Angeles and Long Beach Harbor Waters submitted to the LARWQCB on February 25, 2014.



Figure 11: DC and Greater LA/LB Harbors Toxics TMDL Receiving Water Site

4.3.3 Colorado Lagoon Toxics TMDL

On December 17, 2012, the LACFCD along with the City of Long Beach and CALTRANS, submitted the Final Colorado Lagoon TMDL Monitoring Plan (CLTMP). The LACFCD and Long Beach have prepared a Memorandum of Agreement to cost share the preparation and implementation of the CLTMP. The goals of the CLTMP are:

- Determine compliance with organochlorine pesticides, PCBs, metals, and PAHs waste load and load allocations, and, when appropriate, request delisting of Colorado Lagoon from the 303(d) list of impaired water bodies.
- Monitor the effectiveness of implementation actions proposed by the responsible agencies on water and sediment quality, including potential impacts of redirecting discharges from the Termino Avenue Drain and from cleaning the culvert between Marine Stadium and Colorado Lagoon.
- Monitor contaminants in Lagoon sediments and determine if additional implementation actions are necessary to achieve the TMDL, and
- Implement the CLTMP in a manner consistent with other TMDL implementation plans and regulatory actions within the Colorado Lagoon watershed.

Monitoring per the approved CLTMP began in July 2013. The monitoring locations are shown in Figure 12. For more information, see the Final Colorado Lagoon TMDL Monitoring Plan (CLTMP) prepared for the City of Long Beach, LACFCD, CALTRANS dated December 17, 2012.

Table 9: Colorado Lagoon Metals TMDL Receiving Water Monitoring Details

Permit Monitoring Program Elements:	Locations	Additional Information
Colorado Lagoon Metals TMDL	Colorado Lagoon and Marine Stadium	See Final Colorado Lagoon TMDL Monitoring Plan (CLTMP) dated December 17, 2012



Figure 12: Colorado Lagoon Metals TMDL Receiving Water Sites

Section 5. Stormwater Outfall Monitoring

5.1 OBJECTIVE

Per Section II.E.2, Attachment E of the Permit the objective of stormwater outfall monitoring includes:

- Determine the quality of a Permittee's discharge relative to municipal action levels, as described in Attachment G of the Permit,
- Determine whether a Permittee's discharge is in compliance with applicable storm water WQBELs derived from TMDL WLAs,
- Determine whether a Permittee's discharge causes or contributes to an exceedance of receiving water limitations"

5.2 APPROACH

To meet the stormwater outfall monitoring requirements, this CIMP group will collaborate with the LCCWG. The LCCWG's CIMP proposes a "watershed segmentation approach" which monitors the major tributaries into the freshwater portion of the Los Cerritos Channel. Due to the unique characteristics of the Los Cerritos Channel Freshwater Watershed, assessing the contributions from major tributaries will efficiently direct a source investigation to determine the sources of pollutants in the watershed. The watershed segmentation approach combines elements of receiving water monitoring and stormwater outfall monitoring.

The Palo Verde Drain is a major tributary to the Los Cerritos Channel. Therefore, a monitoring location at the mouth of the Palo Verde Drain will adequately determine the quality of the subwatershed's discharge into the downstream receiving water. Accordingly, the previously identified site in the Palo Verde Drain Site (SB10) will serve as the stormwater outfall monitoring location for the AB/LCC Group. The monitoring in the Palo Verde Drain will be conducted by the LCCWG. The County and LACFCD will cost share for their proportion of monitoring costs. Details on constituents, methods and frequency of sampling can be found in the *Coordinated Integrated Monitoring Plan for the Los Cerritos Channel Watershed Monitoring Group*. A detailed description of the Palo Verde Drain Site can be found in Section 4.3.1 of this CIMP.

Table 10: Stormwater Outfall Monitoring Details

Permit Monitoring Program Elements:	Locations	Additional Information	
Stormwater Outfall	Palo Verde Drain	See Coordinated Integrated Monitoring Plan for the Los	
Monitoring	Site	Cerritos Channel Watershed Monitoring Group	

Section 6. Non-Stormwater Outfall Monitoring Program

6.1 OBJECTIVE

Per Attachment E of the MS4 Permit, the objective of non-stormwater outfall based monitoring is:

- Determine whether a Permittee's discharge is in compliance with applicable nonstormwater WQBELs derived from TMDL WLAs
- Determine whether a Permittee's discharge exceeds non-stormwater action levels, as described in Attachment G of the Permit
- Determine whether a Permittee's discharge contributes to or causes an exceedance of receiving water limitations,
- Assist a Permittee in identifying illicit discharges as described in Part VI.D.10 of the Permit.

6.2 OUTFALLS WITHIN AB/LCC GROUP'S JURISDICTION

Within the CIMP Group's jurisdiction, there are a total of 4 MS4 outfalls (Figure 13). These outfalls were initially identified utilizing available GIS databases and as-built drawings. A field check was then done to verify the location and size of the outfalls. A detailed description and photos of the four outfalls within the Group's jurisdiction is shown in Table 6. It should be noted that LCLE-035 and LCLE-041 primarily serve other jurisdiction's land areas and very little of this CIMP Group's jurisdiction drains to these outfalls.

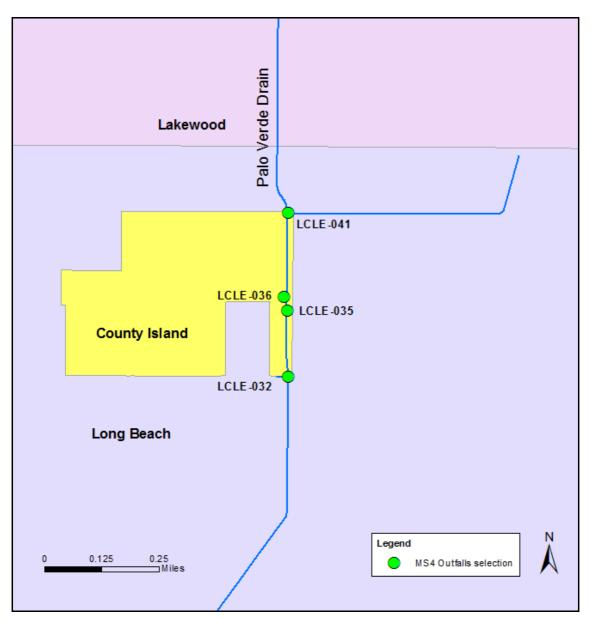


Figure 13: MS4 Outfalls in the CIMP Group's Jurisdiction

Table 11: CIMP Group's Outfall Description and Photo

Outfall	Outfall Dimensions	Picture	Spring Quarter		Fall Quarter	Winter Quarter
ID Number			Screening 1 (April 7, 2014)	Screening 2 (April 17, 2014)	(Dec. 9, 2014)	(Jan. 6, 2014)
LCLE- 032	27 inch Circular Concrete Pipe		No Flow	No Flow	No Flow	No Flow
LCLE- 035	35 inch x 22 inch Arch Corrugated Metal Pipe Drain	R76	No Flow	No Flow	No Flow	No Flow
LCLE- 036	56 inch Circular Concrete Pipe	PV27	No Flow	Trickle	No Flow	No Flow
LCLE- 041	Two 72 x 47 inch Rectangular Concrete Outfalls		No Flow	No Flow	No Flow	Flow between Garden Hose and fire hydrant entering from Long Beach.

6.3 APPROACH

Non-stormwater screening and potential monitoring is being conducted by this CIMP group. Table 6 shows the screenings conducted to date. The following methodology is used to meet the objectives of non-stormwater based monitoring program. For the purpose of this CIMP, the Group is screening all outfalls in its jurisdiction. This CIMP Group has identified significant dry weather flow as:

- 1) Flow which is greater than a garden hose originating from the County Island
- 2) Flow that is seen at least 2 out of the 4 seasonal screening events.

6.3.1 Inventory of Outfalls

This CIMP Group has conducted an outfall inventory based on channel as-builts and available GIS databases. The inventory noted all outfalls greater than 12 inches in diameter. For this CIMP, major outfalls are defined as those 36 inches or greater. However, this CIMP group will screen all outfalls in its jurisdiction. In early 2014, the outfalls were verified in a field visit. Within the CIMP Group's jurisdiction there are 4 outfalls (Table 11).

6.3.2 Field Screening of Outfalls

The CIMP Group has conducted screenings over three seasons for the outfalls within its jurisdiction. The field screening program consists of observing each outfall during each season. The outfalls are visited at a minimum of three days after a rain event. The screenings are conducted during normal business hours. During the screening, the CIMP Group completes the Outfall Screening Form (Appendix B) and appropriate photos are taken. Each screening visually documents whether there is flow or if there is no flow leaving the outfalls. If there is flow, the source of the flow is identified or the flow is followed back to the County's boundary.

6.3.3 Determination of Further Assessment

After screenings for the four seasons are conducted, the CIMP Group will determine which outfalls require no further assessment. No further assessment is determined if after the screenings during 4 seasons, 2 of the seasonal screening show the outfalls:

- do not have flow
- do not have flow originating from the County Island
- do not have known significant non-stormwater discharge
- observed discharges were determined to be exempt

6.3.4 Prioritization Schedule

If any of the outfalls exhibit significant non-stormwater discharge originating from the County Island, the CIMP Group will prioritize the outfalls for further source investigations. As all of the outfalls discharge to the same waterbody, prioritization will identify the outfalls with the highest visually observed flow to be investigated first. The schedule will ensure that 25% of the outfalls with significant non-stormwater discharges will be investigated by December 28, 2015 and 100% of outfalls with significant non-stormwater discharges will be completed by December 28, 2017.

6.3.5 Non-Stormwater Source Identification

If any outfalls are determined to have significant non-stormwater discharges, a source investigation will be conducted including:

- following the dry weather flows upstream into the conveyance system until source is found or it is determined discharge is coming from a jurisdiction outside of the County Island
- researching if the flows are NPDES permitted, categorically exempt or natural flows
- field inspecting the drain for Illicit Connections/Illicit Discharges and eliminating the source
- reviewing land use and City jurisdiction information



Figure 14: MS4 Outfalls and Flow Direction in County Island

Figure 14 identifies the outfalls in the County Island and shows the direction of flow on each street in the County Island. Should significant flow enter the County's jurisdiction, the CIMP Group will notify that neighboring jurisdiction via telephone and email communication.

6.3.6 Monitor

If outfalls with significant non-stormwater discharge remain unaddressed after a source investigation, monitoring will be done to meet the following objectives:

- Determine whether the discharge is in compliance with applicable non-stormwater WQBELs
- Determine whether the quality of the discharge exceeds non-stormwater action levels described in Attachment G of the Permit
- Determine whether the discharge causes or contributes to the exceedance of Receiving Water Limitations.

The CIMP Group would conduct the non-stormwater outfall monitoring quarterly. These dry weather events would be coordinated with downstream LCC Metals monitoring events to determine the whether the non-stormwater discharges are causing or contributing to an observed exceedance of water quality objectives in the receiving water.

6.3.7 Reassessment

Monitoring under the non-stormwater program will cease if monitoring data shows that discharges to do not exceed respective water quality standards for TMDL or 303(d) constituents. Updates to the non-stormwater monitoring program will be included in 2017 Annual Report or earlier if changes in the program are determined to be needed.

Consistent with Attachment E, Section IX.B.2 of the Permit, this CIMP group will conduct one re-assessment of its non-stormwater outfall screening prior to December 2017.

6.3.8 Inventory of MS4 Outfalls with Non-Stormwater Discharges

The CIMP Group will maintain a database documenting items identified in Part IX.D.2 of the Permit. The database will be completed after the Summer screening and submitted in the 2015 Annual Report. The subject database will be updated with the results of future screenings.

Table 12: Non-Stormwater Outfall Monitoring Details

Permit Monitoring Program Elements:	Locations	Additional Information
Non-Stormwater Outfall Monitoring Program	N/A: Screening shows no monitoring required	Screening and potential monitoring covered under this CIMP.

Section 7. New/Redevelopment BMP Effectiveness Tracking System

7.1 OVERVIEW

The County has developed mechanisms for tracking new development/re-development projects that have been conditioned for post-construction BMPs pursuant to Section VI.D.7 of the Permit. Additionally, mechanisms have been developed for tracking the effectiveness of BMPs pursuant to Permit Attachment E.X. The tracked information includes:

General Information

- Project Name and Developer Name
- Project Location and Map
- Documentation of issuance of requirements to the developer
- Date of Certification of Occupancy

On-Site BMP Sizing Information

- 85th percentile storm event (inches per 24 hours)
- 95th percentile storm event (inches per 24 hours)
- Project design storm (inches per 24 hours)
- Project design volume (gallons or millions of gallons per day)
- Percent of design storm volume to be retained on site
- Other design criteria required to meet hydromodification requirements for projects that directly drain to natural water bodies
- One-year, one-hour storm intensity as depicted on the most recently issued isohyetal map published by the Los Angeles County Hydrologist for flow-through BMPs

Off-Site BMP Information

- Location and maps of off-site mitigation, groundwater replenishment, or retrofit sites
- Design volume for water quality mitigation treatment BMPs
- Percent of design storm volume to be infiltrated at an off-site mitigation or groundwater replenishment project site
- Percent of design storm volume to be retained or treated with biofiltration at an offsite retrofit project

Section 8. Regional Studies

8.1 OVERVIEW

The LACFCD will continue to participate in the Regional Watershed Monitoring Program (Biosassessment Program) being managed by the Southern California Stormwater Monitoring Coalition (SMC). The LACFCD will contribute necessary resources to implement the bioassement monitoring requrement of the MS4 permit on behalf of all permitees in Los Angeles County during the current permit cycle. Initiated in 2008, the SMC's Regional Bioassement Program is designed to run over a five-year cycle. Monitoring under the first cycle concluded in 2013, with reporting of findings and additional special studies planned to occur in 2014. SMC, including LACFCD, is currently working on designing the bioassessment monitoring program for the next five-year cycle, which is scheduled to run from 2015 to 2019.

Section 9. Optional Source Identification: County Island

9.1 OVERVIEW

The County Island's stormwater quality will be primarily indicated based on results at the Palo Verde Drain TMDL site. The County plans to implement this CIMP per the schedule presented in Figure 15. This schedule is dependent upon approval of this Group's CIMP and the LCCWG's CIMP by the LARWQCB.

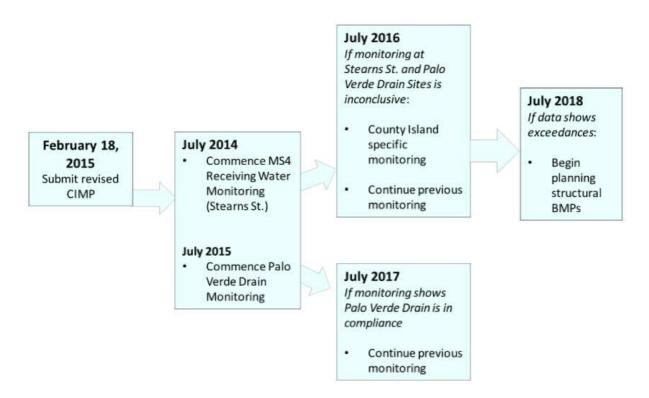


Figure 15: County Island Specific Monitoring Approach

If after one year of monitoring at the Palo Verde Drain Site, monitoring results show exceedances for Category 1 or Category 2 pollutants, the CIMP Group will implement a monitoring approach specific to the County Island. If necessary, details of this approach will be submitted to the LARWQCB prior to implementation. Details on the implementation of BMPs can be found in this Group's WMP.

Section 10. Monitoring Program Overview

10.1 OVERVIEW

This CIMP Group will utilize existing monitoring efforts in the AB/LCC Watershed Management Area and propose additional efforts to meet the objectives of the Permit. Additionally, this CIMP maximizes coordination opportunities with other CIMPs in the Watershed Management Area. The Permit requires that implementation of the CIMP begin 90 days after approval from the LARWQCB. It should be noted that implementation of this CIMP has already commenced with the Non-Stormwater Outfall Monitoring Program.

Table 13 summarizes the monitoring efforts that the CIMP Group is implementing or participating in. Additionally, Figure 16 identifies all proposed monitoring locations in the CIMP. It should be noted that there are additional Greater Harbors RMC (DC Toxics TMDL) sites outside of the limits of this map.

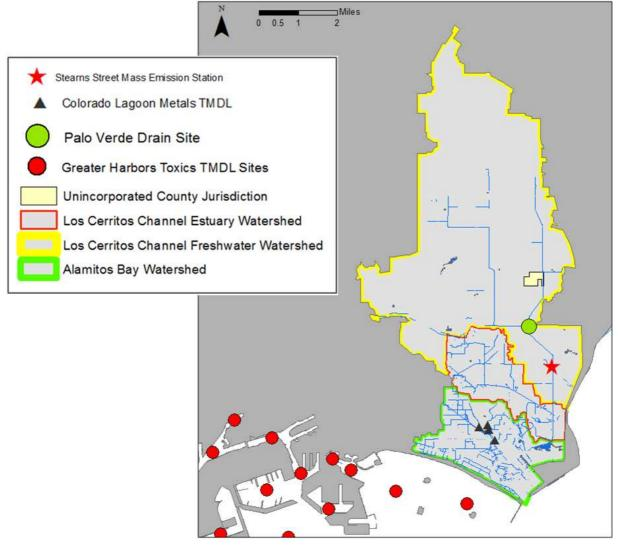


Figure 16: CIMP Group's Monitoring Locations

34

Table 13: Summary of CIMP Monitoring

Permit Monitoring Program Elements:			Locations	Additional Information
	LACFCD	County		
Receiving Water Monitoring	Х	Х	Stearns Street Mass Emission Site	Addressed through Coordinated Integrated Monitoring Plan for the Los Cerritos Channel Watershed Management Group
Stormwater Outfall Monitoring	Х	Х	Palo Verde Drain Site	Addressed through Coordinated Integrated Monitoring Plan for the Los Cerritos Channel Watershed Management Group
Non-Stormwater Outfall Monitoring Program	Х	Х	N/A: Screening shows no monitoring required	Addressed through Section 6 of this CIMP
Los Cerritos Metals TMDL	Х	х	Palo Verde Drain Site/ Stearns Street Mass Emission Site	Addressed through Coordinated Integrated Monitoring Plan for the Los Cerritos Channel Watershed Monitoring Group
Dominguez Channel Toxics TMDL	х	х	East San Pedro Bay Sites	Addressed through the Coordinated Compliance Monitoring and Reporting Plan, Incorporating Quality Assurance Project Plan Components, Greater Los Angeles and Long Beach Harbor Waters submitted to the LARWQCB on February 25, 2014.
Colorado Lagoon Metals TMDL	Х		Colorado Lagoon and Marine Stadium	Addressed through Final Colorado Lagoon TMDL Monitoring Plan (CLTMP) dated December 17, 2012

Section 11. Reporting

11.1 MONITORING REPORTS

Monitoring results for this Group's CIMP will be reported semi-annually to the LARWCB. On December 15th of each year an annual report will be submitted to the LARWCQB summarizing the monitoring through June 30th.

As outlined in Part XVI.A of the Monitoring and Reporting Plan (MRP), the annual reporting process is intended to provide the LARWQCB with summary information to allow for the assessment of:

- The Permittee's Participation in one or more Watershed Management Programs.
- The impact of each Permittee's stormwater and NSW discharges on the receiving water.
- Each Permittee's compliance with Receiving Water Limitations (RWLs), numeric WQBELs, and NSW action levels.
- The effectiveness of each Permittee's control measures in reducing discharges of pollutants from the MS4 to receiving waters.
- Whether the quality of MS4 discharges and the health of receiving waters is improving, staying the same, or declining as a result of watershed management program efforts, and/or TMDL implementation measures, or other minimum control measures (MCMs).
- Whether changes in water quality can be attributed to pollutant controls imposed on new development, re-development, or retrofit projects.
- The Municipal Action Level (MAL) Assessment Report and identification of those subwatersheds with running averages of twenty percent or greater exceedance of the MALs (per page G-17 of Attachment G of the permit).

This CIMP Group will work collaboratively with the LCCWG on reporting.

Section 12. References

Los Angeles Regional Water Quality Control Board, "Final Waste Discharge Requirements for Municipal Separate Storm Sewer System (MS4) Discharges within the Coastal Watersheds of Los Angeles County, Except Those Discharges Originating from the City of Long Beach MS4 (posted December 5, 2012)". Final Order R4-2012-0175,

http://www.waterboards.ca.gov/losangeles/water_issues/programs/stormwater/municipal/index.s http://www.waterboards.ca.gov/losangeles/water_issues/programs/stormwater/municipal/index.s http://www.waterboards.ca.gov/losangeles/water_issues/programs/stormwater/municipal/index.s

State of California Water Resources Control Board. "2010 Integrated Report (Clean Water Act Section 303(d) List" April 2010,

http://www.waterboards.ca.gov/water_issues/programs/tmdl/integrated2010.shtml. (January 2014)

Los Angeles Regional Water Quality Control Board, "Total Maximum Daily Load for Toxic Pollutants in Dominguez Channel and Greater Los Angeles and Long Beach Harbor Waters". Resolution No. R11-008, Effective Date: March 23, 2012,

http://www.waterboards.ca.gov/losangeles/board_decisions/basin_plan_amendments/technical_d ocuments/bpa_66_R11-008_td.shtml (June 2013)

Anchor QEA, L.P., "Coordinated Compliance, Monitoring, and Reporting Plan Incorporating Quality Assurance Project Plan Components" June, 2013,

http://www.waterboards.ca.gov/losangeles/board_decisions/basin_plan_amendments/technical_documents/66_New/09232013/1aDraftCCMRP62413.pdf (January 2014)


United States Environmental Protection Agency, "Los Cerritos Channel Total Maximum Daily Loads for Metals". March 2010

Los Angeles Regional Water Quality Control Board, "Total Maximum Daily Load for Organochlorine (OC) Pesticides, Polychlorinated Biphenyls (PCBs), Sediment Toxicity, Polycyclic Aromatic Hydrocarbons (PAHs), and Metals for Colorado Lagoon". Resolution No. R09-05, Adopted Date: October 1, 2009,

http://www.waterboards.ca.gov/losangeles/board_decisions/basin_plan_amendments/technical_documents/bpa_65_R09-005_td.shtml (January 2014)

Kinnetic Laboratories, Inc., "Final Colorado Lagoon TMDL Monitoring Plan (CLTMP) Colorado Lagoon Organochlorine Pesticides, PCBs, Sediment Toxicity, PAHs, and Metals TMDL" December, 2012

Los Cerritos Channel Watershed G Cerritos Channel Watershed Monit	Group, "Coordinated Integrated toring Group" February 2015	Monitoring Plan for the Los
Alamitos Bay/Los Cerritos Channel	39	February 2015



APPENDIX A: LACFCD Background Information			

In 1915, the Los Angeles County Flood Control Act was adopted by the California State Legislature after a disastrous regional flood took a heavy toll on lives and property. The act established the LACFCD and empowered it to manage flood risk and conserve stormwater for groundwater recharge. In coordination with the United States Army Corps of Engineers the LACFCD developed and constructed a comprehensive system that provides for the regulation and control of flood waters through the use of reservoirs and flood channels. The system also controls debris, protects existing vegetal covers, collects surface storm water from streets, and replenishes groundwater with storm water and imported and recycled waters. The LACFCD covers the 2,753 square-mile portion of Los Angeles County south of the east-west projection of Avenue S, excluding Catalina Island. It is a special district governed by the County of Los Angeles Board of Supervisors, and its functions are carried out by the Los Angeles County Department of Public Works. The LACFCD service area is shown in **Figure A-1.**

By statute, the LACFCD has limited powers and purposes, which places constraints on the types of projects and activities which the LACFCD may fund. Unlike cities and counties, the LACFCD does not own or operate any municipal sanitary sewer systems, public streets, roads, or highways. The LACFCD operates and maintains storm drains and other appurtenant drainage infrastructure within its service area. The LACFCD has no planning, zoning, development permitting, or other land use authority within its service area. The permittees that have such land use authority are responsible under the Permit for inspecting and controlling pollutants from industrial and commercial facilities, development projects, and development construction sites. (Permit, Part II.E, p. 17.)

The MS4 Permit language clarifies the unique role of the LACFCD in storm water management programs: "[g]iven the LACFCD's limited land use authority, it is appropriate for the LACFCD to have a separate and uniquely-tailored storm water management program. Accordingly, the storm water management program minimum control measures imposed on the LACFCD in Part VI.D of this Order differ in some ways from the minimum control measures imposed on other Permittees. Namely, aside from its own properties and facilities, the LACFCD is not subject to the Industrial/Commercial Facilities Program, the Planning and Land Development Program, and the Development Construction Program. However, as a discharger of storm and non-stormwater, the LACFCD remains subject to the Public Information and Participation Program and the Illicit Connections and Illicit Discharges Elimination Program. Further, as the owner and operator of certain properties, facilities and infrastructure, the LACFCD remains subject to requirements of a Public Agency Activities Program." (Permit, Part II.F, p. 18.)

Consistent with the role and responsibilities of the LACFCD under the Permit, the WMPs and CIMPs reflect the opportunities that are available for the LACFCD to collaborate with permittees having land use authority over the subject watershed area. In some instances, the opportunities are minimal, however the LACFCD remains responsible for compliance with certain aspects of the MS4 permit as discussed above.

During the development of the CIMP, LACFCD infrastructure was evaluated for monitoring opportunities. The LACFCD will be collaborating with the groups for all of the monitoring.

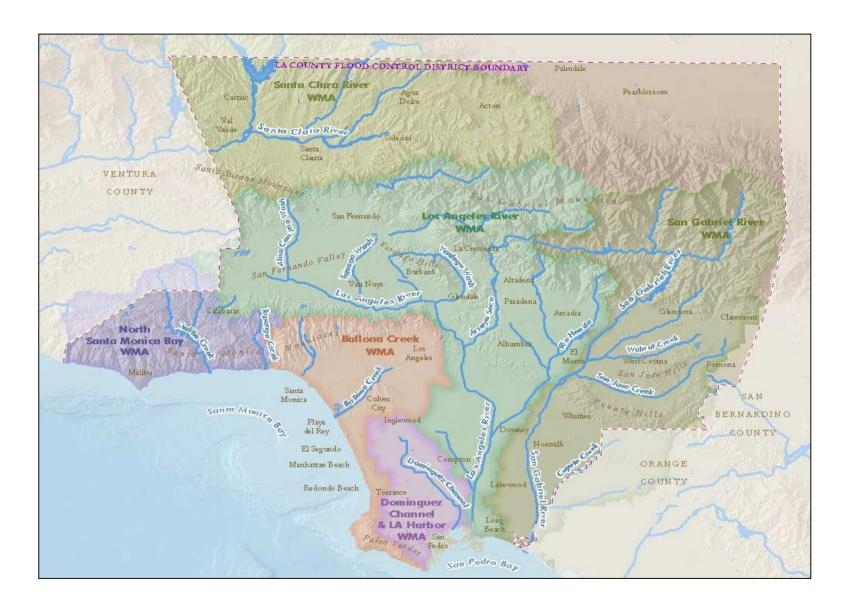


Figure A-1 Los Angeles County Flood Control District Service Area

APPENDIX B: Non-S	tormwater Outfall Sci	reening Form
lamitos Bay/Los Cerritos Channel	B-1	February 2015

NON	-STORMWATER OUT	FALL INSPECT	ION FORM
Name of Inspector:		Date:	[dry-weather months]
Outfall ID: [alpha-numeric]			ction Date(s):
Channel Stationing:	Outfall Long./Lat.:	Name of Receiv	ving Water Body:
Narrative Description of Location: [ne nearby, etc.]	earest cross streets, whether	outlet is on east or	west side of channel, notable landmarks
Diversion Structures Upstream or Do	wnstream:		
Outfall Dimensions:			
Photo IDs: [take photos of outfall and	downstream receiving water	1	
Discharge Characteristics:	Odor:		Receiving Water Characteristics:
Observed Flow Size:	☐ Yes		Conveyance:
☐ No Flow ☐ Trickle	☐ No Description:		☐ Concrete Channel☐ Trapezoidal
☐ Garden Hose			☐ Soft Bottom Channel
☐ Fire Hydrant	Color: [Recommende	d to use Color	☐ Armored Sides
	Wheel]		☐ Natural Creek
Estimate of Flow Rate:	□ None □ Yellow		☐ Pipe or Box
·	☐ Brown		
	□ Brown		Low Flow Channel:
Water Quality Meter:	□ Write		□ Yes
□ рн	□ Other:		□ No
☐ Temperature ☐ DO	u other.		Water Flow:
☐ Electrical Conductivity	Clarity:		Dry
LI Electrical Conductivity	☐ Clear		☐ Ponding
	□ Slightly Cloudy		☐ Flowing
	□ Opaque		☐ Tidal
	☐ Other:		1108
Weather:			
☐ Sunny ☐ Partly Clo	udy 🛮 Overcast	□Fog	
In Street Yearling Close By Yearling Close By Yearling Close By Yearling Close By Yearling Ye	'es	and if no provide :	ne outfall accessed? [ladder, manhole, etc. t accessible, describe why and suggestions on alternate access points, if any.]
Source ID: Known: Yes No	ID, if Known:	annt Nac Francisco	I E Multiple Sources - EU-transport Sources
□ IC/ID □ Conditionally Exempt Ess	ential LiConditionally Ex	empt Non-Essentia	I ☐ Multiple Sources ☐ Upstream Source
Comments:			