

#### MARINA DEL REY ENHANCED WATERSHED MANAGEMENT PROGRAM

TJ Moon July 12, 2018

### MARINA DEL REY

#### Watershed Overview



#### Four Subwatersheds

- 1. Harbor (Front & Back Basins)
- 2. Ballona Lagoon
- 3. Boone Olive Pump Plant
- 4. Oxford Basin

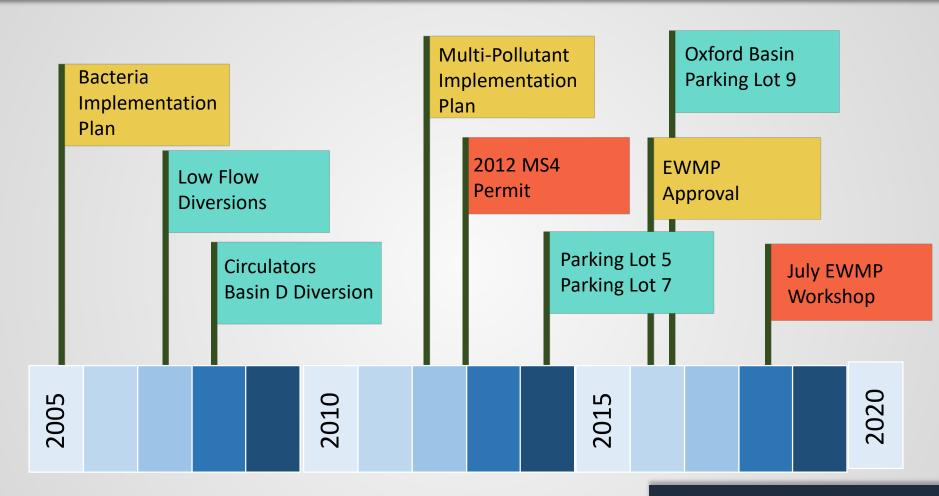
#### Tributary Area: 1409 acres

- City of LA 971 acres 69 %
- County 396 acres 28 %
- Culver City 42 acres 3 %



### MARINA DEL REY

Timeline History





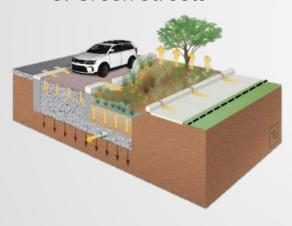
### WATERSHED CONTROL MEASURES

1. Non-Structural Measures





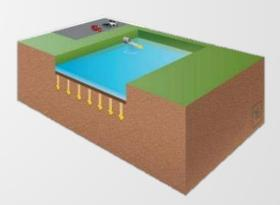
3. Green Streets



2. Low Impact Development



4. Regional Projects





## NON-STRUCTURAL MEASURES

#### Bacteria TMDL Efforts



❖ June 2015 – New Beach Signage



❖ June 2017 – Additional Bird Deterrents





March 2018 – Dye Tablet & Bird Feeding Ordinance

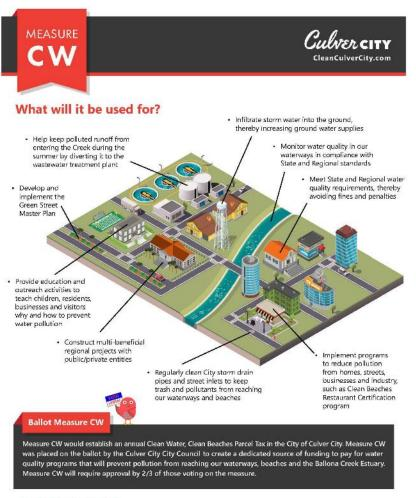


March 2018 – Dye Tablet Pilot Program



#### NON-STRUCTURAL MEASURES

#### Culver City – Measure CW



- Nov. 8, 2016, Culver City residents passed Measure CW (74% Yes)
- \$99/year for typical single family parcel
- \$69/year for unit for multi-dwelling residential
- \$1096/year/acre for non-residential land
- Expected to generate \$2.3M/year
- All funds will be used to reduce stormwater pollution


#### For Further Information:

Charles D. Herbertson, P.E. Director of Public Works/City Engineer (310) 253-5635 | charles.herbertson@culvercity.org

Jeff Muir Chief Financial Officer (310) 253-5865 | jeff.muir@culvercity.org



Parking Lot 5




Parking Lot 7



Parking Lot 9



Library Parking Lot




## **GREEN STREETS**

Green Street Master Plan



## **GREEN STREETS**

Mole Road Water Quality Catch Basins



### REGIONAL PROJECTS

Oxford Basin Multi-Use Enhancement Project



# REGIONAL PROJECTS

Washington Blvd Stormwater Capture Project



### MARINA DEL REY

#### ENHANCED WATERSHED MANAGEMENT PROGRAM

TJ Moon
County of Los Angeles
Department of Public Works

tmoon@dpw.lacounty.gov

