# CALIFORNIA REGIONAL WATER QUALITY CONTROL BOARD CENTRAL VALLEY REGION

ORDER NO. R5-2014-0088

WASTE DISCHARGE REQUIREMENTS
FOR
ORANGE AVENUE DISPOSAL, INC
ORANGE AVENUE LANDFILL
CLASS III LANDFILL
POST-CLOSURE MAINTENANCE
AND CORRECTIVE ACTION
FRESNO COUNTY

The California Regional Water Quality Control Board, Central Valley Region, (hereafter Central Valley Water Board) finds that:

- 1. Orange Avenue Disposal, Inc. (hereinafter Discharger), a California corporation, owns and maintains the Orange Avenue Landfill (facility) south of North Avenue, on the east side of Orange Avenue, within the City of Fresno, in NE1/4, SW1/4, Section 26, T14S, R20E, MDB&M, as shown in Attachment A, which is incorporated herein and made part of this Order by reference. The facility is a municipal solid waste (MSW) landfill regulated under authority given in Water Code section 13000 et seq.; California Code of Regulations, title 27 ("Title 27"), section 20005 et seq.; and 40 Code of Federal Regulations section 258 (a.k.a, "Subtitle D") in accordance with State Water Resources Control Board (State Water Board) Resolution 93-62.
- 2. The facility is on a 40-acre property at 3260 South Orange Avenue, Fresno. The facility contains one closed unlined 30-acre waste management unit (Unit). The existing permitted landfill area is shown in Attachment B, which is incorporated herein and made part of this Order by reference. The facility is comprised of Assessor's Parcel Number (APN) 330-220-04.
- 3. On 9 December 2011, the Discharger submitted an Engineering Feasibility and Corrective Action Program (EFS/CAP) for the landfill to establish a corrective action program (CAP). The EFS/CAP serves as an amendment to the report of waste discharge. The information in the EFS/CAP has been used in revising these waste discharge requirements (WDRs). The EFS/CAP contains the applicable information required in Title 27.
- 4. On 23 September 2010, the Central Valley Water Board adopted Order No. R5-2010-0110 in which the landfill waste management unit at the facility as classified as a Class III unit for the discharge of municipal solid waste. This Order continues to classify the landfill unit as a Class III unit in accordance with Title 27.

- 5. On-site facilities at the Orange Avenue Landfill include: a maintenance building, an active landfill gas extraction system, and a thermal oxidizing unit.
- 6. On 9 October 1991, the United States Environmental Protection Agency (USEPA) promulgated federal MSW regulations under the Resource Conservation and Recovery Act (RCRA), Subtitle D. These regulations are under 40 Code of Federal Regulations section 258, and are hereafter referred to as either "Subtitle D" in reference to the RCRA federal law that required the regulations or "40 C.F.R. section 258.XX". These regulations apply to all California Class II and Class III landfills that accept MSW. State Water Board Resolution 93-62 requires the Central Valley Water Board to implement in WDRs for MSW landfills the applicable provisions of the federal MSW regulations that are necessary to protect water quality, and in particular the containment provisions and the provisions that are either more stringent or that do not exist in Title 27.
- 7. This Order implements the applicable regulations for discharges of solid waste to land through Prohibitions, Specifications, Provisions, and monitoring and reporting requirements. Prohibitions, Specifications, and Provisions are listed in Sections A through I of these WDRs below, and in the Standard Provisions and Reporting Requirements (SPRRs) dated January 2012 which are part of this Order. Monitoring and reporting requirements are included in the Monitoring and Reporting Program (MRP) No. R5-2014-0088 and in the SPRRs. In general, requirements that are either in regulation or otherwise apply to all MSW landfills are considered to be "standard" and are therefore in the SPRRs. Any site-specific changes to a requirement in the SPRRs are included in the applicable section (A through I) of these WDRs, and the requirement in the WDRs supersedes the requirement in the SPRRs.
- 8. Title 27 contains regulatory standards for discharges of solid waste promulgated by the State Water Board and the California Department of Resources Recovery and Recycling (CalRecycle). In certain instances, this Order cites CalRecycle regulatory sections. Title 27, section 20012 allows the Central Valley Water Board to cite CalRecycle regulations from Title 27 where necessary to protect water quality provided it does not duplicate or conflict with actions taken by the Local Enforcement Agency in charge of implementing CalRecycle's regulations.

#### SITE DESCRIPTION

9. The waste management facility is located in the central portion of the San Joaquin Valley within the southern portion of the Great Valley geomorphic province of California. The Great Valley is a nearly flat northwest to southeast trending structural basin spanning approximately 450 miles from the Cascade Mountains in the north to the Tehachapi Mountains in the south, and 50 miles wide from the Coast Ranges in the west to the Sierra Nevada in the east. The Great Valley has been filled with a sequence of alluvium of Pliocene to Holocene age that overlies sedimentary rocks of Cretaceous to Tertiary

- age. These sedimentary units, in turn, overlie a crystalline basement of Paleozoic and Mesozoic metamorphic and igneous rocks. Sediments containing fresh groundwater in the San Joaquin Valley are largely unconsolidated silts and sands derived from river channel, flood plain, and alluvial fan deposits of Pliocene to Recent age.
- 10. Agricultural lands and industrial developments are located to the north and west perimeter of the facility, and includes a 9-acre flood control basin near the northwest corner of the property. Land directly adjacent to the eastern and southern property boundaries of the facility are zoned and used as industrial property. Property further to the south is used for agricultural purposes.
- 11. There are approximately 40 municipal, domestic, industrial, or agricultural groundwater supply wells within one mile of the facility.
- 12. The measured hydraulic conductivity of the native soils underlying the landfill unit ranges between  $1.0 \times 10^{-2}$  and  $2.5 \times 10^{-6}$  centimeters per second (cm/s).
- 13. Based on a site-specific seismic analysis, the controlling maximum probable earthquake (MPE) for the site using historic seismic activity within 100 kilometers of the unit is a moment of magnitude 6.5. The closest fault that has exhibited historic activity is an unnamed fault near Coalinga, approximately 80 kilometers southwest of the facility. An earthquake occurred on this fault in 1983 with a magnitude of 6.5 on the Richter scale. Other faults in the general vicinity of the Unit that have had recent seismic activity may also influence the character of the MPW for the Unit. The MPE for the Unit yields a horizontal ground acceleration of 0.08g.
- 14. The facility receives an average of 10.9 inches of precipitation per year as measured at the Fresno WSO AP Weather Station (No. 043257). The mean pan evaporation is 66 inches per year as measured at the Parlier Station.
- 15. The 100-year, 24-hour precipitation event for the facility is estimated to be 3.43 inches, based on the National Oceanic and Atmospheric Administration, National Weather Service of Hydrologic Development Website.
- 16. The waste management facility is not within a 100-year flood plain based on the Federal Emergency Management Agency's (FEMA) Flood Insurance Rate Map, Community-Panel Number 060048 0035 D.
- 17. The storm water retention basin is located immediately northwest of the landfill as shown on Attachment B. The basin will retain storm water during the rainy season and is normally dry during the summer months.

# WASTE AND UNIT CLASSIFICATION

- 18. The Discharger previously disposed of municipal solid wastes, which are defined in §20164 of Title 27. Waste discharge at the site began as a burn and burry facility in 1917 and ceased on 26 June 2007.
- 19. The site characteristics where the Unit is located (see Finding No. 12) do not meet the siting criteria for a new Class III landfill contained in §20260(a) and (b)(1) of Title 27. As such, the site is not suitable for operating new Units or lateral expansions of existing Units for the discharge and containment of wastes as described in Finding No. 18, without the construction of additional waste containment features in accordance with §20260(b)(2) of Title 27 and State Water Resources Control Board Resolution No. 93-62.

# SURFACE WATER AND GROUNDWATER CONDITIONS

- 20. The Water Quality Control Plan for the Tulare Lake Basin, Second Edition (hereafter Basin Plan), designates beneficial uses, establishes water quality objectives, and contains implementation plans and policies for all waters of the Basin.
- 21. Surface drainage from the site is normally to the southwest toward the Fresno Slough. However, runoff in areas surrounding the landfill is collected in a nearby stormwater retention basin maintained by the Fresno Metropolitan Flood Control District, in the Fresno Hydrologic Area (551.30) of the San Joaquin Hydrologic Basin.
- 22. The designated beneficial uses of Valley Floor Waters, as specified in the Basin Plan, are agricultural supply; industrial service supply; industrial process supply; water contact recreation; non-contact water recreation; warm fresh water habitat; wildlife habitat; rare, threatened, or endangered species; and groundwater recharge.
- 23. The first encountered groundwater ranges from about 70 feet to 75 feet below the native ground surface. Groundwater elevations range from about 210 feet MSL to 215 feet MSL. The groundwater is unconfined. The depth to groundwater fluctuates seasonally as much as 12 feet.
- 24. Monitoring data indicate background groundwater quality for first encountered groundwater has electrical conductivity (EC) ranging between 890 and 1,445 micromhos/cm, with total dissolved solids (TDS) ranging between 600 and 950 milligrams per liter (mg/L).
- 25. The direction of groundwater flow is generally toward the northwest. The direction of groundwater flow varies seasonally and periodically flows toward the west-northwest. The estimated average groundwater gradient is approximately 0.003 feet per foot. The estimated average groundwater velocity is 100 feet per year.

26. The facility is in Detailed Analysis Unit (DAU) 233 of the Tulare Lake Basin Plan. The designated beneficial uses of the groundwater, as specified in the Basin Plan, are domestic and municipal water supply, agricultural supply, industrial service supply, industrial process supply, water contact recreation, and non-contact water recreation.

#### GROUNDWATER AND UNSATURATED ZONE MONITORING

- 27. The existing groundwater monitoring network for the landfill unit consists of background monitoring wells CMT-1 and point of compliance monitoring wells CMT-2, CMT-3, and CMT-4. Evaluation and corrective action monitoring wells consist of CMT-5, CMT-6, and CMT-7, shown on Attachment B. The methane monitoring network consists of 10 perimeter landfill gas monitoring wells. As stated in the Sampling and Analysis Plan dated December 2010, the "middle" probe of gas monitoring wells GW-1 through GW-3 and GW-7 are utilized for the performance of the unsaturated zone monitoring, also shown on Attachment B.
- 28. The Discharger's detection monitoring program for groundwater at the landfill satisfies the requirements contained in Title 27.
- 29. Volatile organic compounds (VOCs) are often detected in a release from a MSW landfill and are often associated with releases of landfill gas rather than leachate. Since volatile organic compounds are not naturally occurring and thus have no background value, they are not amenable to the statistical analysis procedures contained in Title 27 for the determination of a release of wastes from a landfill unit. Title 27, sections 20415(e)(8) and (9) allows the use of a non-statistical evaluation of monitoring data that will provide the best assurance of the earliest possible detection of a release from a landfill unit in accordance with Title 27, sections 20415(b)(1)(B)2.-4. However, Title 27 does not specify a specific method for non-statistical evaluation of monitoring data.
- 30. The Central Valley Water Board may specify a non-statistical data analysis method pursuant to Title 27, section 20080(a)(1). Water Code section 13360(a)(1) allows the Central Valley Water Board to specify requirements to protect groundwater or surface waters from leakage from a solid waste site, which includes a method to provide the best assurance of determining the earliest possible detection of a release.
- 31. In order to provide the best assurance of the earliest possible detection of a release of non-naturally occurring waste constituents from a landfill unit, the SPRRs specify a non-statistical method for the evaluation of monitoring data for non-naturally occurring compounds. The specified non-statistical method for evaluation of monitoring data provides two criteria (or triggers) for making the determination that there has been a release of non-naturally occurring waste constituents from a landfill unit. The presence of two non-naturally occurring waste constituents above their respective method detection limit (MDL), or one non-naturally occurring waste constituent detected above its practical quantitation limit (PQL) [a.k.a, laboratory reporting limit (RL)], indicates that a release of

waste from a Unit has occurred. Following an indication of a release, verification testing must be conducted to determine whether there has been a release from the landfill unit or the detection was a false detection. The detection of two non-naturally occurring waste constituents above the MDL as a trigger is appropriate due to the higher risk of false-positive analytical results and the corresponding increase in sampling and analytical expenses from the use of one non-naturally occurring waste constituent above its MDL as a trigger.

- 32. For a naturally occurring constituent of concern, the Title 27 requires concentration limits for each constituent of concern be determined as follows:
  - a. By calculation in accordance with a statistical method pursuant to Title 27, section 20415(e)(8); or
  - b. By an alternate statistical method meeting the requirements of Title 27, section 20415(e)(8)(E).
- 33. The Discharger submitted a December 2010 Water Quality Protection Standard (WQPS) report proposing statistical data analysis methods to calculate concentration limits for each monitored constituent in accordance with Title 27. The WQPS report proposed to use Interwell data analysis to calculate concentration limits for the monitored constituents. The WQPS and approved data evaluation methods are included in MRP No. R5-2014-0088.

## **GROUNDWATER DEGRADATION AND CORRECTIVE ACTION**

- 34. Volatile organic compounds (VOCs) that are not naturally occurring have been detected in groundwater along the point of compliance. The VOCs consistently detected in groundwater are carbon tetrachloride, chloroform, 1,1-dichloroethane (1,1-DCA), cis-1,2-dichloroethene (cis-1,2-DCE), tetrachloroethylene (PCE), trichloroethylene (TCE), and trichlorofluoromethane.
- 35. The Discharger submitted the Phase 3 Evaluation Monitoring Program Report on 15 September 2011. The nature of the release was demonstrated to be volatile organic compounds that originated from landfill gas. The extent of the release plume is about 3,600 feet to the northwest of the Unit. The vertical extent is above the depths of 100 to 110 feet below ground surface.
- 36. On 9 December 2011, the Discharger submitted an EFS/CAP in accordance with Section 20425(c) of Title 27. The EFS/CAP concluded that the most technically and economically feasible corrective action alternative is monitored natural attenuation with landfill gas extraction as a source control. The facility is currently implementing corrective action.

# LANDFILL CLOSURE

- 37. The Discharger completed construction of an engineered alternative (evapotranspirative (ET)) final cover system in December 2012. The ET cover design was consistent with the performance goals of the prescriptive standard and affords at least equivalent protection against water quality impairment. The final cover consisted of a five-foot thick soil layer placed above the existing one foot of interim cover for a total cover of six-feet. Approval of the final cover CQA Report was by letter dated 12 December 2012.
- 38. Construction of an active landfill gas extraction system was completed in April 2011. The system has been continuously operated since its installation.

# LANDFILL POST-CLOSURE MAINTENANCE

- 39. The Discharger submitted a 2 November 2009 *Preliminary Closure and Postclosure Maintenance Plan* and a 12 April 2010 Addendum for closure and post-closure maintenance of the unit. The plan includes inspection, maintenance, and monitoring of the landfill during the post-closure maintenance period, and includes a post-closure maintenance cost estimate for the entire facility. Inspection and maintenance will include the condition of the final cover, drainage features, groundwater monitoring wells, unsaturated zone monitoring points, access roads, landfill gas system, and site security. The plan will be implemented for a minimum period of 30 years or until the waste no longer poses a threat to environmental quality, whichever is greater.
- 40. Once every five years during the post-closure maintenance period, iso-settlement maps will be prepared to determine the amount of differential settlement occurring over the previous five years, pursuant to Title 27, section 21090(e)(2).
- 41. The completed final cover will be monitored for performance and for damage or defects by visual inspection and by monitoring surface emissions pursuant to California Code of Regulations, Title 17, Section 21090(a)(4)(A). Defects will be repaired and tested for adequacy based on the closure Construction Quality Assurance Plan.

## FINANCIAL ASSURANCES

- 42. Title 27, sections 21840 and 22211 require a cost estimate for landfill post-closure maintenance. The *Final Closure and Post Closure Maintenance Plan* includes a cost estimate for landfill post-closure maintenance. This Order requires that the Discharger maintain financial assurance with CalRecycle in at least the amount of the post-closure maintenance cost estimate adjusted annually for inflation.
- 43. Title 27, section 22221 requires a cost estimate for corrective action of all known or reasonably foreseeable releases. This Order requires that the Discharger maintain financial assurance with the CalRecycle in at least the amount of the corrective action cost estimate adjusted annually for inflation.

# **CEQA AND OTHER CONSIDERATIONS**

44. The action to revise waste discharge requirements for this existing facility is exempt from the provisions of the California Environmental Quality Act (CEQA), Public Resource Code Section 21000, et seq., and the CEQA guidelines, in accordance with Title 12, Section 15301.

# 45. This order implements:

- a. The Water Quality Control Plan for the Tulare Lake Basin, Second Edition;
- b. The prescriptive standards and performance goals of California Code of Regulations, title 27, section 20005 et seq., effective 18 July 1997, and subsequent revisions;
- c. State Water Board Resolution 93-62, *Policy for Regulation of Discharges of Municipal Solid Waste*, adopted 17 June 1993, and revised on 21 July 2005.
- d. The applicable provisions of Title 40 C.F.R. section 258 "Subtitle D" federal regulations as required by State Water Board Resolution 93-62.
- 46. Based on the threat and complexity of the discharge, the facility is determined to be classified 2B as defined below:
  - a. Category 2 threat to water quality, defined as, "Those discharges of waste that could impair the designated beneficial uses of the receiving water, cause short-term violations of water quality objectives, cause secondary drinking water standards to be violated, or cause a nuisance."
  - b. Category B complexity, defined as, "Any discharger not included in Category A that has physical, chemical, or biological treatment systems (except for septic systems with subsurface disposal), or any Class 2 or Class 3 waste management units."
- 47. Water Code section 13267(b) provides that: "In conducting an investigation specified in subdivision (a), the Regional Board may require that any person who has discharged, discharges, or is suspected of having discharge or discharging, or who proposed to discharge within its region, or any citizen or domiciliary, or political agency or entity of this state who had discharged, discharges, or is suspected of having discharged or discharging, or who proposed to discharge waste outside of its region that could affect the quality of the waters of the state within its region shall furnish, under penalty of perjury, technical or monitoring program reports which the board requires. The burden, including costs of these reports, shall bear a reasonable relationship to the need for the reports and the benefits to be obtained from the reports.
- 48. The technical reports required by this Order and the attached "Monitoring and Reporting Program No. R5-2014-0088" are necessary to assure compliance with these waste

discharge requirements. The Discharger owns and operates the facility that discharges the waste subject to this Order.

#### PROCEDURAL REQUIREMENTS

- 49. All local agencies with jurisdiction to regulate land use, solid waste disposal, air pollution, and to protect public health have approved the use of this site for the discharges of waste to land stated herein.
- 50. The Central Valley Water Board notified the Discharger and interested agencies and persons of its intent to prescribe waste discharge requirements for this discharge, and has provided them with an opportunity for a public hearing and an opportunity to submit their written views and recommendations.
- 51. The Central Valley Water Board, in a public meeting, heard and considered all comments pertaining to the discharge.

IT IS HEREBY ORDERED, pursuant to California Water Code sections 13263 and 13267, that Order No. R5-2010-0110 is rescinded except for purposes of enforcement, and that Orange Avenue Disposal, Inc., its agents, successors, and assigns, in order to meet the provisions of Division 7 of the California Water Code and the regulations adopted thereunder, shall comply with the following:

## A. PROHIBITIONS

- 1. The discharge of any additional waste at this facility is prohibited.
- 2. The Discharger shall comply with all Standard Prohibitions listed in Section C of the Standard Provisions and Reporting Requirements (SPRRs) dated January 2012.

# **B. DISCHARGE SPECIFICATIONS**

- 1. The Discharger shall, in a timely manner, remove and relocate any wastes discharged at this facility in violation of this Order. If the Discharger is unable to remove and relocate the waste, the Discharger shall submit a report to the Central Valley Water Board explaining how the discharge occurred, why the waste cannot be removed, and any updates to the waste acceptance program necessary to prevent re-occurrence. If the waste is a hazardous waste, the Discharger shall immediately notify the Department of Toxic Substances Control.
- 2. The Discharger shall comply with all Standard Discharge Specifications listed in Section D of the SPRRs dated January 2012.

# C. FACILITY SPECIFICATIONS

1. The Discharger shall comply with all Standard Facility Specifications listed in Section E of the SPRRs dated January 2012.

## D. CONSTRUCTION SPECIFICATIONS

- 1. The Discharger shall not proceed with construction until the construction plans, specifications, and all applicable construction quality assurance plans have been approved.
- 2. The Discharger shall comply with all Standard Construction Specifications listed in Section F of the SPRRs dated January 2012.
- 3. The Discharger shall comply with all Storm Water Provisions listed in Section L of the SPRRs dated January 2012.

# E. CLOSURE AND POST-CLOSURE MAINTENANCE SPECIFICATIONS

- 1. The Discharger has installed an active landfill gas extraction system for the closed landfill unit during landfill closure. Landfill gas shall be extracted from the closed landfill unit until such time that the landfill gas is no longer a threat to water quality as documented by the Discharger and approved by the Executive Officer.
- The Discharger shall comply with all Standard Closure and Post-Closure
   Specifications listed in Section G and all Standard Construction Specifications that are
   applicable to closure in Section F of the SPRRs dated January 2012.

#### F. FINANCIAL ASSURANCE SPECIFICATIONS

- 1. The Discharger shall obtain and maintain assurances of financial responsibility with CalRecycle for post-closure maintenance for the landfill as described in Finding 42, adjusted for inflation annually. A report regarding financial assurances for closure and post-closure maintenance shall be submitted to the Central Valley Water Board by 30 June of each year. This may be the same report that is submitted to CalRecycle for this purpose. If CalRecycle determines that either the amount of coverage or the mechanism is inadequate, then within 90 days of notification, the Discharger shall submit an acceptable mechanism to CalRecycle and the Central Valley Water Board for at least the amount of the approved cost estimate.
- 2. The Discharger shall obtain and maintain assurances of financial responsibility with CalRecycle for initiating and completing corrective action for all known or reasonably foreseeable releases from the landfill as described in Finding 43. A report regarding financial assurances for corrective action shall be submitted to the Central Valley Water Board by 30 June of each year. This may be the same report that is submitted

to CalRecycle for this purpose. If CalRecycle determines that either the amount of coverage or the mechanism is inadequate, then within 90 days of notification, the Discharger shall submit an acceptable mechanism to CalRecycle and the Central Valley Water Board for at least the amount of the approved cost estimate.

3. The Discharger shall comply with all Standard Financial Assurance Specifications listed in Section H of the SPRRs dated January 2012.

#### G. MONITORING SPECIFICATIONS

- 1. The Discharger shall comply with the detection monitoring program provisions of Title 27 for groundwater, surface water, and the unsaturated zone in accordance with Monitoring and Reporting Program (MRP) No. R5-2014-0088 and the Standard Monitoring Specifications listed in Section I of the SPRRs dated January 2012.
- The Discharger shall, for any landfill unit in a corrective action monitoring program, comply with the corrective action monitoring program provisions of Title 27, MRP No. R5-2014-0088, and the Standard Monitoring Specifications listed in Section I of SPRRs dated January 2012.
- 3. The Discharger shall comply with the Water Quality Protection Standard as specified in this Order, MRP No. R5-2014-0088, and the SPRRs dated January 2012.
- 4. The concentrations of the constituents of concern in waters passing the Point of Compliance (defined pursuant to Title 27, section 20164 as a vertical surface located at the hydraulically downgradient limit of the landfill unit that extends through the uppermost aquifer underlying the unit) shall not exceed the concentration limits established pursuant to MRP No. R5-2014-0088.
- For each monitoring event, the Discharger shall determine whether the landfill is in compliance with the Water Quality Protection Standard using procedures specified in MRP No. R5-2014-0088 and the Standard Monitoring Specifications in Section I of the SPRRs dated January 2012.
- 6. The Discharger shall comply with all Standard Monitoring Specifications and Response to a Release specifications listed in Sections I and J of the SPRRs dated January 2012.

#### H. CORRECTIVE ACTION SPECIFICATIONS

1. The Discharger shall implement a corrective action program pursuant to Section 20430 of Title 27 to remediate the release of waste constituents from the Unit and to ensure compliance with the WQPS. Corrective action shall be performed in accordance with a corrective action plan approved by the Executive Officer.

- 2. The Discharger shall operate and maintain a groundwater corrective action monitoring system for the purpose of monitoring the nature and extent of the release and the progress of corrective action. Sample collection and analysis shall coincide with Groundwater Detection Monitoring A.1 of MRP R5-2014-0088.
- 3. Corrective action measures may be terminated when the Discharger demonstrates to the satisfaction of the RWQCB that the concentrations of all COCs are reduced to levels below their respective concentration limits throughout the entire zone affected by the release.
- 4. After suspending the corrective action measures, the Discharger shall demonstrate that the concentration of each constituent in each sample from each monitoring point remained at or below its concentration limit for at least three consecutive years, beginning immediately after the suspension of corrective action measures.
- Upon completion of corrective action, the Discharger shall certify, in writing, that corrective action has been completed in compliance with Title 27 and the WDRs. The certification shall be signed by a California Registered Civil Engineer or Professional Geologist.
- 6. If either the Discharger or the Executive Officer determines that the corrective action program is not adequate (i.e. does not satisfy the provisions of Section 20430 of Title 27), the Discharger shall, within 90 days of making the determination, or of receiving written notification from the Central Valley Water Board of such determination, submit an amended RWD to make appropriate changes to the program. The amended RWD shall include the following:
  - a. A discussion as to why existing corrective action measures have been ineffective or insufficient.
  - b. A revised evaluation monitoring plan if necessary to further assess the nature and extent of the release.
  - c. A discussion of corrective action needs and options.
  - d. Proposed additional corrective action measures, as necessary, for:
    - 1) Source control,
    - 2) Groundwater cleanup, and/or
    - 3) Landfill gas control.
  - e. A plan to monitor the progress of corrective action measures consistent with MRP R5-2014-0088.

- f. Cost estimates for implementing additional corrective action, including monitoring.
- g. An implementation schedule.

#### I. PROVISIONS

- 1. The Discharger shall maintain a copy of this Order at the facility, including the MRP No. R5-2014-0088 and the SPRRs dated January 2012 which are part of this Order, and make it available at all times to facility maintenance personnel, who shall be familiar with its contents, and to regulatory agency personnel.
- 2. The Discharger shall comply with all applicable provisions of Title 27 and Subtitle D that are not specifically referred to in this Order.
- 3. The Discharger shall comply with MRP No. R5-2014-0088, which is incorporated into and made part of this Order by reference.
- 4. The Discharger shall comply with the applicable portions of the Standard Provisions and Reporting Requirements for Waste Discharge Requirements for Nonhazardous Solid Waste Discharges Regulated by Subtitle D and/or Title 27 (SPRRs), dated January 2012, which are attached hereto and made part of this Order by reference.
- 5. If there is any conflicting or contradictory language between the WDRs, the MRP, or the SPRRs, then language in the WDRs shall supersede either the MRP or the SPRRs, and language in the MRP shall supersede the SPRRs.
- 6. All reports required by this Order shall be submitted pursuant to Water Code section 13267.
- 7. The Discharger shall complete the tasks contained in these waste discharge requirements in accordance with the following time schedule:

<u>Task</u> <u>Compliance Date</u>

## A. Financial Assurance Review

 Annual Review of Financial Assurance for closure and post-closure maintenance (see Financial Assurance Specification F.1)

30 June each year

 Annual Review of Financial Assurance for initiating and completing corrective action. (see Financial Assurance Specification F.2) 30 June each year

8. The Discharger shall comply with all General Provisions listed in Section K of the SPRRs dated January 2012.

Any person aggrieved by this action of the Central Valley Water Board may petition the State Water Board to review the action in accordance with Water Code section 13320 and California Code of Regulations, title 23, sections 2050 and following. The State Water Board must receive the petition by 5:00 p.m., 30 days after the date that this Order becomes final, except that if the thirtieth day following the date that this Order becomes final falls on a Saturday, Sunday, or state holiday, the petition must be received by the State Water Board by 5:00 p.m. on the next business day. Copies of the law and regulations applicable to filing petitions may be found on the Internet at:

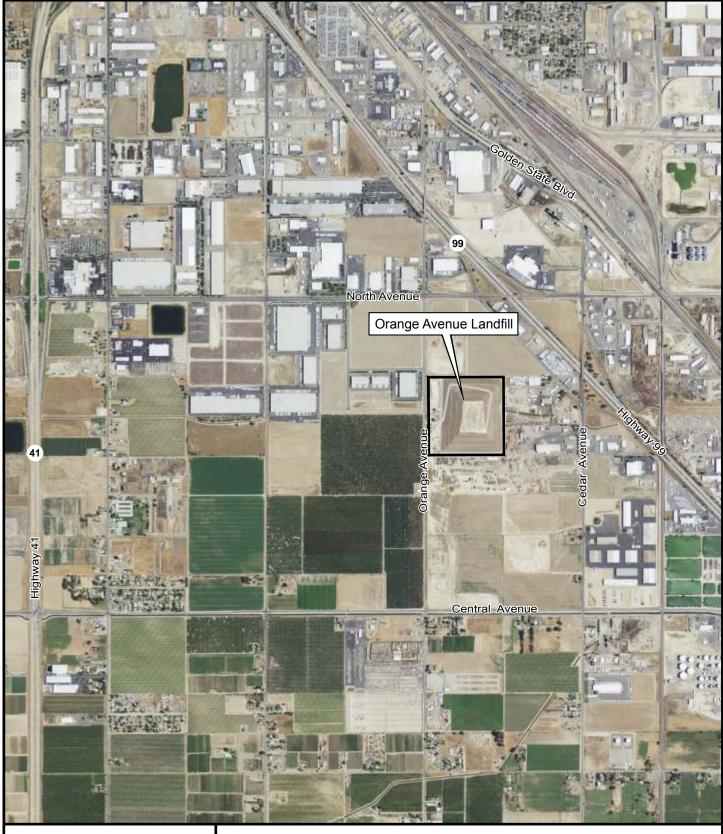
http://www.waterboards.ca.gov/public\_notices/petitions/water\_quality

or will be provided upon request.

I, PAMELA C. CREEDON, Executive Officer, do hereby certify that the foregoing is a full, true, and correct copy of an Order adopted by the California Regional Water Quality Control Board, Central Valley Region, on 6 June 2014.


Original signed by:

PAMELA C. CREEDON, Executive Officer



Map Source:

United States Department of Agriculture, NAIP 2012 Sections 26, T14S, R20E, MDB&M



# **LOCATION MAP**

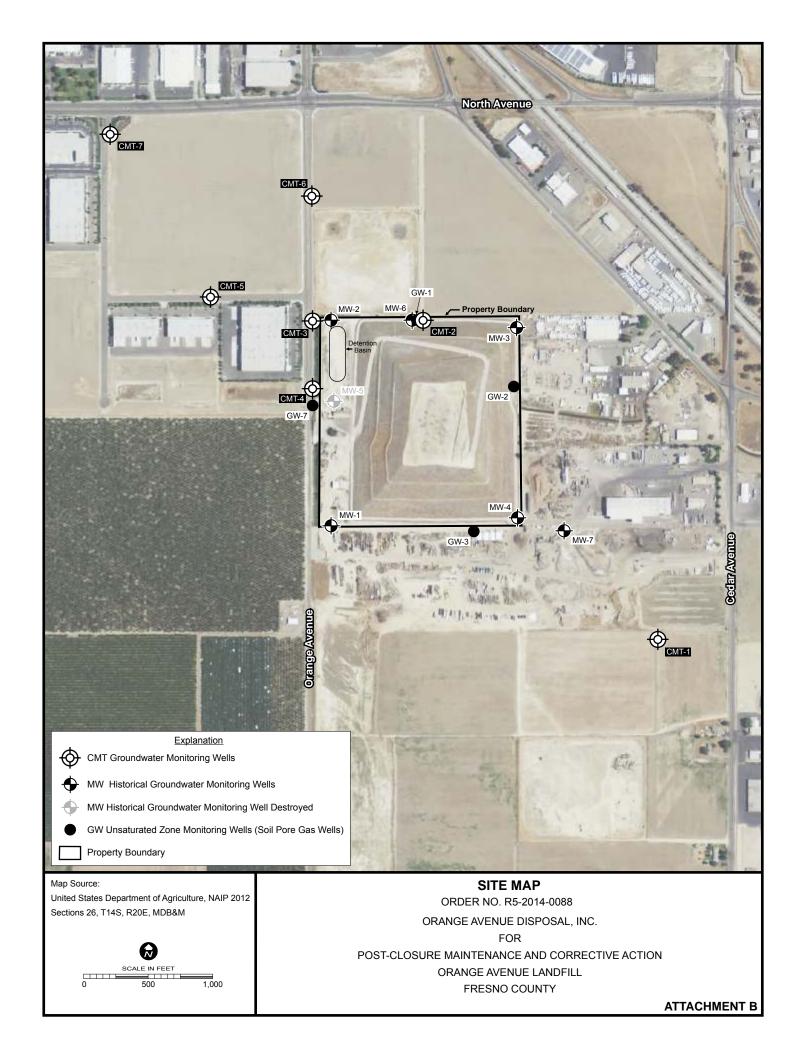
ORDER NO. R5-2014-0088

ORANGE AVENUE DISPOSAL, INC.

FOR

POST-CLOSURE MAINTENANCE AND CORRECTIVE ACTION
ORANGE AVENUE LANDFILL
FRESNO COUNTY

ATTACHMENT A



# CALIFORNIA REGIONAL WATER QUALITY CONTROL BOARD CENTRAL VALLEY REGION

MONITORING AND REPORTING PROGRAM NO. R5-2014-0088
FOR
ORANGE AVENUE DISPOSAL, INC
ORANGE AVENUE LANDFILL
CLASS III LANDFILL
POST-CLOSURE MAINTENANCE
AND CORRECTIVE ACTION
FRESNO COUNTY

This monitoring and reporting program (MRP) is issued pursuant to California Water Code Section 13267 and incorporates requirements for groundwater, and unsaturated zone monitoring and reporting; facility monitoring, maintenance, and reporting; and financial assurances reporting contained in California Code of Regulations, title 27, Section 20005, et seq. (hereafter Title 27), Waste Discharge Requirements (WDRs) Order No. R5-2014-0088, and the Standard Provisions and Reporting Requirements (SPRRs) dated January 2012. Compliance with this MRP is ordered by the WDRs and the Discharger shall not implement any changes to this MRP unless a revised MRP is issued by the Central Valley Water Board or the Executive Officer.

## A. MONITORING

The Discharger shall comply with the detection monitoring program provisions of Title 27 for groundwater, and the unsaturated zone in accordance with Standard Monitoring Specifications in Section I of the SPRRs and the Monitoring Specifications in Section G of the WDRs. All monitoring shall be conducted in accordance with the approved December 2010 Sample Collection and Analysis Plan, which includes quality assurance/quality control standards.

All compliance monitoring wells established for the detection monitoring program shall constitute the monitoring points for the groundwater Water Quality Protection Standard. All detection monitoring program groundwater monitoring wells, unsaturated zone monitoring devices and leachate monitoring points shall be sampled and analyzed for monitoring parameters and constituents of concern (COCs) as indicated and listed in Tables I through V.

The Discharger may use alternative analytical test methods, including new USEPA approved methods, provided the methods have method detection limits equal to or lower than the analytical methods specified in this Monitoring and Reporting Program, and are identified in the approved Sample Collection and Analysis Plan.

The monitoring program of this MRP includes:

<u>Section</u>	Monitoring Program
A.1	Groundwater Monitoring
A.2	Unsaturated Zone Monitoring
A.3	Leachate Seep Monitoring
A.4	Facility Monitoring
A.5	Corrective Action Monitoring

# 1. Groundwater Monitoring

The Discharger shall operate and maintain a groundwater detection monitoring system that complies with the applicable provisions of Title 27, Sections 20415 and 20420. The detection monitoring system shall be certified by a California-licensed professional civil engineer or geologist as meeting the requirements of Title 27. The current groundwater detection monitoring system meets the applicable requirements of Title 27. The Discharger shall revise the groundwater detection monitoring system (after review and approval by Central Valley Water Board staff) as needed each time a new landfill cell or module is constructed.

The current groundwater monitoring network shall consist of the following:

<u>Well</u>	<u>Depth</u>	<u>Status</u>
CMT-1	Shallow, Intermediate, Deep	Background
CMT-2	Shallow, Intermediate, Deep	Detection/Corrective Action
CMT-3	Shallow, Intermediate, Deep	Detection/Corrective Action
CMT-4	Shallow, Intermediate, Deep	Detection/Corrective Action
CMT-5	Shallow, Intermediate, Deep	Corrective Action
CMT-6	Shallow, Intermediate, Deep	Corrective Action
CMT-7	Shallow, Intermediate, Deep	Corrective Action

Each groundwater monitoring well location consists of continuous multi-channel tubing monitoring at three discrete depth intervals (channels): shallow (75 feet), intermediate (85 feet), and deep (120 feet).

Groundwater samples shall be collected from the background wells, detection monitoring wells, corrective action monitoring wells, and any additional wells added as part of the approved groundwater monitoring system. For the detection monitoring program, CMT-1 will be tested for all parameters listed in Table I at all channels where sufficient groundwater is available for sampling. For CMT-2 through CMT-4 all parameters listed in Table I will be sampled only at the shallowest channel at each well location with sufficient groundwater available for sampling.

For corrective action monitoring, the deepest channel at CMT-2 through CMT-4 will be sampled for all monitoring parameters listed in Table I except chloride, carbonate, bicarbonate, calcium, magnesium, and potassium. CMT-5 through CMT-7 will be sampled for all monitoring parameters listed in Table I except chloride, carbonate, bicarbonate, calcium, magnesium, and potassium at all channels where sufficient groundwater is available for sampling.

The collected samples shall be analyzed for the parameters and constituents listed in Table I in accordance with the specified methods and frequencies. The Discharger shall collect, preserve, and transport groundwater samples in accordance with the approved Sample Collection and Analysis Plan.

**Once per quarter**, the Discharger shall measure the groundwater elevation in each well, determine groundwater flow direction, and estimate groundwater flow rates in the uppermost aquifer and in any zones of perched water and in any additional portions of the zone of saturation monitored. The results shall be reported semiannually, including the times of expected highest and lowest elevations of the water levels in the wells, pursuant to Title 27, Section 20415(e)(15).

Samples collected for the COC monitoring specified in Table I shall be collected and analyzed in accordance with the methods listed in Table V every five years. Five-year COCs were last monitored in 2013 and shall be monitored again in **2018**. The results shall be reported in the Annual Monitoring Report for the year in which the samples were collected.

# 2. Unsaturated Zone Monitoring

The Discharger shall operate and maintain an unsaturated zone detection monitoring system that complies with the applicable provisions of Title 27, Sections 20415 and 20420. The current unsaturated zone detection monitoring system meets the applicable requirements of Title 27.

The current unsaturated zone monitoring network shall consist of:

Mon Pt.	<u>Status</u>
GW-1	Detection/Corrective Action, Soil-Pore Gas
GW-2	Detection/Corrective Action, Soil-Pore Gas
GW-3	Detection/Corrective Action, Soil-Pore Gas
GW-7	Detection/Corrective Action, Soil-Pore Gas

As stated in the Sampling and Analysis Plan dated December 2010, the "middle" probe of each gas monitoring well (GW-1 through GW-3 and GW-7) is utilized for the performance of the unsaturated zone monitoring.

The Discharger shall collect, preserve, and transport samples in accordance with the quality assurance/quality control standards contained in the approved Sample Collection and Analysis Plan.

Monitoring results for the unsaturated zone shall be included in monitoring reports and shall include an evaluation of potential impacts of the facility on the unsaturated zone and compliance with the Water Quality Protection Standard.

# 3. Leachate Seep Monitoring

Leachate that seeps to the surface from a landfill unit shall be sampled and analyzed for the Field and Monitoring Parameters listed in Table III upon detection. The quantity of leachate shall be estimated and reported as Leachate Flow Rate (in gallons/day). Reporting for leachate seeps shall be conducted as required in Section B.3 of this MRP, below.

# 4. Facility Monitoring

# a. Annual Facility Inspection

Annually, prior to the anticipated rainy season, but no later than **30 September**, the Discharger shall conduct an inspection of the facility. The inspection shall assess repair and maintenance needed for drainage control systems, cover systems, and groundwater monitoring wells; and shall assess preparedness for winter conditions (including but not limited to erosion and sedimentation control). The Discharger shall take photos of any problems areas before and after repairs. Any necessary construction, maintenance, or repairs shall be completed by **31 October**. Annual facility inspection reporting shall be submitted as required in Section B.4 of this MRP.

# b. **Major Storm Events**

The Discharger shall inspect all precipitation, diversion, and drainage facilities and all landfill side slopes for damage **within 7 days** following major storm events capable of causing damage or significant erosion. The Discharger shall take photos of any problems areas before and after repairs. Necessary repairs shall be completed **within 30 days** of the inspection. Notification and reporting requirements for major storm events shall be conducted as required in Section B.5 of this MRP.

# c. Five-Year Iso-Settlement Survey for Closed Units

For closed landfill units, the Discharger shall conduct a five-year iso-settlement survey and produce an iso-settlement map accurately depicting the estimated total change in elevation of each portion of the final cover's low-hydraulic-conductivity layer. For each portion of the landfill, this map shall show the total lowering of the surface elevation of the final cover, relative to the baseline topographic map [Title 27, Section 21090(e)(1 & 2)]. Reporting shall be in accordance with Section B.6 of this MRP. Final closure of the unit was completed in 2012, which included a survey of the final cover. Therefore, the next iso-settlement survey shall be conducted in **2017**.

#### d. Standard Observations

The Discharger shall conduct Standard Observations at the landfill in accordance with this section of the MRP. Standard observations shall be conducted in accordance with the following schedule:

Landfill Unit Type	<u>Frequency</u>	<u>Season</u>
Active	Weekly	Wet: 1 October to 30 April
Active	Monthly	Dry: 1 May to 30 September
Inactive/Closed	Monthly	Wet: 1 October to 30 April
Inactive/Closed	Quarterly	Dry: 1 May to 30 September

The Standard Observations shall include:

- 1) For the landfill units:
  - a) Evidence of ponded water at any point on the landfill outside of any contact storm water/leachate diversions structures on the active face (show affected area on map); and
  - b) Evidence of erosion and/or of day-lighted refuse.
- 2) Along the perimeter of the landfill units:
  - a) Evidence of leachate seeps, estimated size of affected area, and flow rate (show affected area on map); and
  - b) Evidence of erosion and/or of day-lighted refuse.
- 3) For receiving waters:
  - a) Floating and suspended materials of waste origin presence or absence, source, and size of affected area; and
  - b) Discoloration and turbidity description of color, source, and size of affected area.

Results of Standard Observations shall be submitted in the semiannual monitoring reports required in Section B.1 of this MRP.

# 5. Corrective Action Monitoring

The Discharger shall conduct corrective action monitoring to demonstrate the effectiveness of corrective action in accordance with Title 27, Section 20430 and this MRP. Groundwater monitoring wells and unsaturated zone monitoring points that are in a corrective action monitoring program shall be monitored in accordance with the groundwater and unsaturated zone monitoring requirements in parts A.1 and A.2 of this MRP.

Corrective Action monitoring data analysis shall include the following:

#### a. Nature and Extent

 Comparisons with concentration limit to identify any new or previously undetected constituents at a monitoring point.

# b. Effectiveness of Corrective Action

- Preparation of time series plots for representative waste constituents.
- 2) Trend analysis for each waste constituent.
- 3) The need for additional corrective action measures and/or monitoring points.

The results of the above analysis, including a narrative discussion, shall be included in each semiannual report and summarized in the Annual Report, as specified under reporting Section B below. The semiannual monitoring reports shall also include a discussion of the progress of corrective action toward returning to compliance with the Water Quality Protection Standard, as specified in Section 20430(h) of Title 27.

# B. REPORTING

The Discharger shall submit the following reports in accordance with the required schedule:

# **Reporting Schedule**

Section	Report Semiannual Monitoring Report	End of Reporting Period	<u>Due Date</u>
B.1		30 June, 31 December	31 July, 31 January
B.2	Annual Monitoring Report	31 December	31 January

Section B.3	Report Seep Reporting	End of Reporting Period Continuous	Due Date Immediately & 7 Days
B.4	Annual Facility Inspection Report	31 October	15 November
B.5	Major Storm Event Reporting	Continuous	7 days from damage discovery
B.6	Survey and Iso- Settlement Map for Closed Landfills	Every Five Years	At Closure Completion and Every Five Years
B.7	Financial Assurances Report	31 December	30 June

# **Reporting Requirements**

The Discharger shall submit monitoring reports **semiannually** with the data and information as required in this Monitoring and Reporting Program and as required in WDRs Order No. R5-2014-0088 and the Standard Provisions and Reporting Requirements (particularly Section I: "Standard Monitoring Specifications" and Section J: "Response to a Release"). In reporting the monitoring data required by this program, the Discharger shall arrange the data in tabular form so that the date, the constituents, the concentrations, and the units are readily discernible. The data shall be summarized in such a manner so as to illustrate clearly the compliance with waste discharge requirements or the lack thereof. Data shall also be submitted in a digital format, such as a computer disk.

Field and laboratory tests shall be reported in each monitoring report. Semiannual and annual monitoring reports shall be submitted to the Central Valley Water Board in accordance with the above schedule for the calendar period in which samples were taken or observations made. In addition, the Discharger shall enter all monitoring data and monitoring reports into the online Geotracker database as required by Division 3 of Title 27.

The results of **all monitoring** conducted at the site shall be reported to the Central Valley Water Board in accordance with the reporting schedule above for the calendar period in which samples were taken or observations made.

The Discharger shall retain records of all monitoring information, including all calibration and maintenance records, all original strip chart recordings of continuous monitoring instrumentation, copies of all reports required by this Order, and records of all data used to complete the application for this Order. Records shall be maintained

throughout the life of the facility including the post-closure period. Such records shall be legible and shall show the following for each sample:

- Sample identification and the monitoring point or background monitoring point from which it was taken, along with the identity of the individual who obtained the sample;
- b) Date, time, and manner of sampling;
- c) Date and time that analyses were started and completed, and the name of the personnel and laboratory performing each analysis;
- d) Complete procedure used, including method of preserving the sample, and the identity and volumes of reagents used;
- e) Calculation of results; and
- f) Results of analyses, and the MDL and PQL for each analysis. All peaks shall be reported.

# **Required Reports**

- Semiannual Monitoring Report: Monitoring reports shall be submitted semiannually and are due on 31 July and 31 January. Each semiannual monitoring report shall contain at least the following:
  - a) For each groundwater monitoring point addressed by the report, a description of:
    - 1) The time of water level measurement;
    - The type of pump or other device used for purging and the elevation of the pump intake relative to the elevation of the screened interval;
    - 3) The method of purging used to stabilize water in the well bore before the sample is taken including the pumping rate; the equipment and methods used to monitor field pH, temperature, and conductivity during purging; results of pH, temperature, conductivity, and turbidity testing; and the method of disposing of the purge water;
    - 4) The type of pump or other device used for sampling, if different than the pump or device used for purging; and
    - 5) A statement that the sampling procedure was conducted in accordance with the approved Sample Collection and Analysis Plan.
  - b) A map or aerial photograph showing the locations of observation stations, monitoring points, and background monitoring points.

- c) The estimated quarterly groundwater flow rate and direction in the uppermost aquifer, in any zones of perched water, and in any additional zone of saturation monitored based upon water level elevations taken prior to the collection of the water quality data submitted in the report [Title 27, Section 20415(e)(15)].
- d) Cumulative tabulated monitoring data for all monitoring points and constituents for groundwater, unsaturated zone, and leachate. Concentrations below the laboratory reporting limit shall not be reported as "ND" unless the reporting limit is also given in the table. Otherwise they shall be reported "<" the reporting limit (e.g., <0.10). Units shall be as required in Tables I through III unless specific justification is given to report in other units. Refer to the SPRRs Section I "Standard Monitoring Specifications" for requirements regarding MDLs and PQLs.
- e) Laboratory statements of results of all analyses evaluating compliance with requirements.
- f) An evaluation of the concentration of each monitoring parameter (or 5-year COC when five year COC sampling is conducted) as compared to the current concentration limits, and the results of any required verification testing for constituents exceeding a concentration limit. Report any actions taken under Section J: Response to a Release for verified exceedances of a concentration limit.
- g) A summary of all Standard Observations for the reporting period required in Section A.4.d of this MRP.
- h) A summary of inspection, leak search, and repair of final covers on any closed landfill units in accordance with an approved final post-closure maintenance plan as required by Standard Closure and Post-Closure Maintenance Specifications G.26 through G.29 of the SPRRs.
- 2. Annual Monitoring Report: The Discharger shall submit an Annual Monitoring Report to the Central Valley Water Board by 31 January covering the reporting period of the previous monitoring year. If desired, the Annual Monitoring Report may be combined with the second semiannual report, but if so, shall clearly state that it is both a semi-annual and annual monitoring report in its title. Each Annual Monitoring Report shall contain the following information:
  - a) All monitoring parameters shall be graphed to show historical trends at each monitoring point and background monitoring point, for all samples taken within at least the previous five calendar years. If a 5-year COC event was performed, than these parameters shall also be graphically presented. Each such graph shall plot the concentration of one or more constituents for the period of record for a given monitoring point or background monitoring point, at a scale appropriate to show trends or variations in water quality. The graphs shall plot each datum, rather than plotting mean values. Graphical analysis of monitoring data may be used to provide significant evidence of a release.

- An evaluation of the monitoring parameters with regards to the cation/anion balance, and a graphical presentation using a Stiff diagram, a Piper graph, or a Schoeller plot.
- c) All historical monitoring data for which there are detectable results, including data for the previous year, shall be submitted in tabular form in a digital file format such as a computer disk. The Central Valley Water Board regards the submittal of data in hard copy and in digital format as "...the form necessary for..." statistical analysis [Title 27, Section 20420(h)], that facilitates periodic review by the Central Valley Water Board.
- d) Hydrographs of each well showing the elevation of groundwater with respect to the elevations of the top and bottom of the screened interval and the elevation of the pump intake. Hydrographs of each well shall be prepared quarterly and submitted annually.
- e) A comprehensive discussion of the compliance record, and the result of any corrective actions taken or planned which may be needed to bring the Discharger into full compliance with the waste discharge requirements.
- f) A written summary of the monitoring results, indicating any changes made or observed since the previous Annual Monitoring Report.
- Updated concentration limits for each monitoring parameter at each monitoring well based on the new data set.
- h) A comprehensive discussion of any Corrective Action Program required by this MRP under Section A.5.
- 3. Seep Reporting: The Discharger shall report by telephone any seepage from the disposal area immediately after it is discovered. A written report shall be filed with the Central Valley Water Board within seven days, containing at least the following information:
  - a) A map showing the location(s) of seepage;
  - b) An estimate of the flow rate;
  - A description of the nature of the discharge (e.g., all pertinent observations and analyses);
  - d) Verification that samples have been submitted for analyses of the Field Parameters and Monitoring Parameters listed in Table III of this MRP, and an estimated date that the results will be submitted to the Central Valley Water Board; and
  - e) Corrective measures underway or proposed, and corresponding time schedule.
- 4. **Annual Facility Inspection Reporting:** By **15 November** of each year, the Discharger shall submit a report describing the results of the inspection and the

repair measures implemented, preparations for winter, and include photographs of any problem areas and the repairs. Refer to Section A.4.a of this MRP, above.

- 5. Major Storm Event Reporting: Following major storm events capable of causing damage or significant erosion, the Discharger immediately shall notify Central Valley Water Board staff of any damage or significant erosion upon discovery and report subsequent repairs within 14 days of completion of the repairs, including photographs of the problem and the repairs. Refer to Section A.4.b of this MRP, above.
- 6. **Survey and Iso-Settlement Map for Closed Landfills:** The Discharger shall conduct a survey and submit an iso-settlement map for each closed area of the landfill every five years pursuant to Title 27, Section 21090(e). Refer to Section A.4.c of this MRP, above.
- 7. Financial Assurances Report: By 30 June of each year, the Discharger shall submit a copy of the annual financial assurances report due to CalRecycle that updates the financial assurances for closure, post-closure maintenance, and corrective action. Refer to Financial Assurances Specifications F.1 through F.3 of the WDRs.

## C. WATER QUALITY PROTECTION STANDARD AND COMPLIANCE PERIOD

# 1. Water Quality Protection Standard Report

For each waste management unit, the Water Quality Protection Standard shall consist of all COCs, the concentration limit for each constituent of concern, the verification retesting procedure to confirm measurably significant evidence of a release, the point of compliance, and all water quality monitoring points for each monitored medium.

The Water Quality Protection Standard for naturally occurring waste constituents consists of the COCs, the concentration limits, and the point of compliance and all monitoring points. Any proposed changes to the Water Quality Protection Standard other than annual update of the concentration limits shall be submitted in a report for review and approval.

# The report shall:

- a. Identify all distinct bodies of surface (if applicable) and ground water that could be affected in the event of a release from a waste management unit or portion of a unit. This list shall include at least the uppermost aquifer and any permanent or ephemeral zones of perched groundwater underlying the facility.
- b. Include a map showing the monitoring points and background monitoring points for the surface water monitoring program (if

- applicable), groundwater monitoring program and the unsaturated zone monitoring program. The map shall include the point of compliance in accordance with Title 27, Section 20405.
- c. Evaluate the perennial direction(s) of groundwater movement within the uppermost groundwater zone(s).
- d. Include a proposed statistical method for calculating concentration limits for monitoring parameters and constituents of concern that are detected in 10% or greater of the background data (naturally-occurring constituents) using a statistical procedure from Title 27, Section 20415(e)(8)(A-D)] or Section 20415(e)(8)(E).
- e. Include a retesting procedure to confirm or deny measurably significant evidence of a release pursuant to Title 27, Section 20415(e)(8)(E) and Section 20420(j)(1-3).

The Water Quality Protection Standard shall be certified by a Californiaregistered civil engineer or geologist as meeting the requirements of Title 27. If subsequent sampling of the background monitoring point(s) indicates significant water quality changes due to either seasonal fluctuations or other reasons unrelated to waste management activities at the site, the Discharger may request modification of the Water Quality Protection Standard.

The Discharger proposed the methods for calculating concentration limits in the December 2010 *Water Quality Protection Standard Report*. The limits were calculated using an Interwell comparison of groundwater data based on two upgradient monitoring wells MW-4 and MW-7 that were in the historical groundwater monitoring network. Due to declining levels in groundwater, the groundwater monitoring network historically referred to with the MW acronym was replaced with continuous multi-channel tubing (CMT) monitoring wells currently referred to as CMT. CMT-1 is currently utilized as the background well.

The Water Quality Protection Standard shall be updated annually for each monitoring well using new and historical monitoring data.

# 2. Monitoring Parameters

Monitoring parameters are a select group of constituents that are monitored during each monitoring event that are the waste constituents, reaction products, hazardous constituents, and physical parameters that provide a reliable indication of a release from a waste management unit. The monitoring parameters for all waste management units are those listed in Tables I through IV for the specified monitored medium.

# 3. Constituents of Concern (COCs)

The COCs include a larger group of waste constituents, their reaction products, and hazardous constituents that are reasonably expected to be in or derived from waste contained in the waste management unit, and are required to be monitored every five years [Title 27, Sections 20395 and 20420(g)]. The COCs for all waste management units at the facility are those listed in Tables I through III for the specified monitored medium, and Table V. The Discharger shall monitor all COCs every five years, or more frequently as required in accordance with a Corrective Action Program. The last 5-year COC report was submitted to the Central Valley Water Board in the 2013 *Annual Monitoring Report*, and 5-year COCs are due to be monitored again in **2018**.

#### 4. Concentration Limits

For a naturally occurring constituent of concern, the concentration limit for each constituent of concern shall be determined as follows:

- a. By calculation in accordance with a statistical method pursuant to Title 27, Section 20415(e)(8); or
- b. By an alternate statistical method meeting the requirements of Title 27, Section 20415(e)(8)(E).

# 5. Retesting Procedures for Confirming Evidence of a Release

If monitoring results indicate measurably significant evidence of a release, as described in Standard Monitoring Specification I.45 of the SPRRs, then:

- a. For analytes that are detected in less than 10% of the background samples (such as non-naturally occurring constituents), the Discharger shall use the non-statistical retesting procedure required in Standard Monitoring Specification I.46 of the SPRRs.
- b. For analytes that are detected in 10% or greater of the background samples (naturally occurring constituents), the Discharger shall use one of the statistical retesting procedure as required in Standard Monitoring Specification I.47 of the SPRRs.

# 6. Point of Compliance

The point of compliance for the water standard at each waste management unit is a vertical surface located at the hydraulically downgradient limit of the Unit that extends through the uppermost aquifer underlying the unit.

# 7. Compliance Period

The compliance period for each waste management unit shall be the number of years equal to the active life of the unit plus the closure period. The compliance period is the minimum period during which the Discharger shall conduct a water quality monitoring program subsequent to a release from the waste management unit. The compliance period shall begin anew each time the Discharger initiates an evaluation monitoring program [Title 27, Section 20410].

# 8. Monitoring Points

A monitoring point is a well, device, or location specified in the waste discharge requirements, which monitoring is conducted and at which the water quality protection standard applies. The monitoring points for each monitored medium are listed in Section A of this MRP.

#### D. TRANSMITTAL LETTER FOR ALL REPORTS

A transmittal letter explaining the essential points shall accompany each report. At a minimum, the transmittal letter shall identify any violations found since the last report was submitted, and if the violations were corrected. If no violations have occurred since the last submittal, this shall be stated in the transmittal letter. The transmittal letter shall also state that a discussion of any violations found since the last report was submitted, and a description of the actions taken or planned for correcting those violations, including any references to previously submitted time schedules, is contained in the accompanying report. The transmittal letter shall contain a statement by the discharger, or the discharger's authorized agent, under penalty of perjury, that to the best of the signer's knowledge the report is true, accurate, and complete.

The Discharger shall implement the above monitoring program on the effective date of this Program.

	Original signed by:
Ordered by	<u>:</u>
	PAMELA C. CREEDON, Executive Officer
_	6 June 2014
·	(Date)

# TABLE I

# GROUNDWATER DETECTION AND CORRECTIVE ACTION MONITORING PROGRAM

<u>Parameter</u>	<u>Units</u>	Sampling <u>Frequency</u>	Reporting <u>Frequency</u>
Field Parameters			
Groundwater Elevation Temperature Electrical Conductivity pH Turbidity	Ft. & 100ths, M.S.L.  OF  umhos/cm  pH units  Turbidity units	Quarterly Semiannual Semiannual Semiannual Semiannual	Semiannual Semiannual Semiannual Semiannual Semiannual
Monitoring Parameters			
Total Dissolved Solids (TDS) Chloride <sup>3</sup> Carbonate <sup>3</sup> Bicarbonate <sup>3</sup> Nitrate - Nitrogen Sulfate Calcium <sup>3</sup> Magnesium <sup>3</sup> Potassium <sup>3</sup> Sodium Volatile Organic Compounds (USEPA Method 8260B, short list, s	mg/L <sup>1</sup> mg/L mg/L mg/L mg/L mg/L mg/L mg/L mg/L	Semiannual Semiannual Semiannual Semiannual Semiannual Semiannual Semiannual Semiannual Semiannual	Semiannual Semiannual Semiannual Semiannual Semiannual Semiannual Semiannual Semiannual Semiannual Semiannual
5-Year Constituents of Concern (see Table V)			

Total Organic Carbon Inorganics (dissolved)	mg/L ug/L	5 years 5 years		uary 2014 ery 5 years
Volatile Organic Compounds	ug/L	5 years	therea	fter
(USEPA Method 8260B, extended	d list)			
Semi-Volatile Organic Compounds (USEPA Method 8270D)	ug/L	5 years	()	()
Chlorophenoxy Herbicides	ug/L	5 years	"	69
(USEPA Method 8151A)				
Organophosphorus Compounds (USEPA Method 8141B)	ug/L	5 years	69	<i>(</i> )

Milligrams per liter Micrograms per liter

<sup>&</sup>lt;sup>3</sup> Parameter excluded from Corrective Action Monitoring

# TABLE II

# **UNSATURATED ZONE DETECTION MONITORING PROGRAM**

# SOIL-PORE GAS1

COLT ONE GAG	Sampling	Reporting	
<u>Parameter</u>	<u>Units</u>	<u>Frequency</u>	<u>Frequency</u>
Monitoring Parameters			
Volatile Organic Compounds (USEPA Method TO-14)	ug/cm <sup>3</sup>	Annual	Annual
Methane	%	Semiannual	Semiannual

Soil-pore gas samples collected from landfill gas probes are only subject to the VOC (USEPA Method TO-14) and methane sampling (not the other parameters listed for pan lysimeters).

# TABLE III LEACHATE SEEP MONITORING <sup>1</sup>

<u>Parameter</u>	<u>Units</u>	Sampling <u>Frequency</u>	Reporting <u>Frequency</u>	
Field Parameters				
Total Flow Flow Rate Electrical Conductivity pH	Gallons Gallons/Day umhos/cm pH units	Monthly Monthly Quarterly Quarterly	Semiannual Semiannual Semiannual Semiannual	
Monitoring Parameters				
Total Dissolved Solids (TDS) Chloride Carbonate Bicarbonate Nitrate - Nitrogen Sulfate Calcium Magnesium Potassium Sodium Volatile Organic Compounds (USEPA Method 8260B, short list, s	•	Annually Annually Annually Annually Annually Annually Annually Annually Annually	Annually	
Total Organic Carbon Inorganics (dissolved) Volatile Organic Compounds (USEPA Method 8260B, extended li Semi-Volatile Organic Compounds (USEPA Method 8270D) Chlorophenoxy Herbicides (USEPA Method 8151A) Organophosphorus Compounds (USEPA Method 8141B)	mg/L ug/L ug/L sst) ug/L ug/L ug/L	5 years	30 January 2014 and every 5 year thereafter	

Leachate seeps shall be sampled and analyzed for the Field and Monitoring Parameters in this table upon detection. The quantity of leachate shall be estimated and reported in gallons/day. Also, refer to Section B.3

# MONITORING PARAMETERS FOR DETECTION MONITORING

# **Surrogates for Metallic Constituents:**

pH
Total Dissolved Solids
Electrical Conductivity
Chloride
Sulfate
Nitrate nitrogen

# **Volatile Organic Compounds, short list:**

# **USEPA Method 8260B**

Acetone

Acrylonitrile

Benzene

Bromochloromethane

Bromodichloromethane

Bromoform (Tribromomethane)

Carbon disulfide

Carbon tetrachloride

Chlorobenzene

Chloroethane (Ethyl chloride)

Chloroform (Trichloromethane)

Dibromochloromethane (Chlorodibromomethane)

1,2-Dibromo-3-chloropropane (DBCP)

1,2-Dibromoethane (Ethylene dibromide; EDB)

o-Dichlorobenzene (1,2-Dichlorobenzene)

m-Dichlorobenzene (1,3-Dichlorobenzene)

p-Dichlorobenzene (1,4-Dichlorobenzene)

trans- I ,4-Dichloro-2-butene

Dichlorodifluoromethane (CFC-12)

1,1-Dichloroethane (Ethylidene chloride)

1,2-Dichloroethane (Ethylene dichloride)

1,1 -Dichloroethylene (1,1 -Dichloroethene; Vinylidene chloride)

cis- 1,2-Dichloroethylene (cis- 1,2-Dichloroethene)

trans-1,2-Dichloroethylene (trans-1,2-Dichloroethene)

1,2-Dichloropropane (Propylene dichloride)

cis- 1,3-Dichloropropene

trans- 1,3-Dichloropropene

Di-isopropylether (DIPE)

Ethanol

Ethyltertiary butyl ether

Ethylbenzene

2-Hexanone (Methyl butyl ketone)

Hexachlorobutadiene

Methyl bromide (Bromomethene)

Methyl chloride (Chloromethane)

MONITORING AND REPORTING PROGRAM NO. R5-2014-0088 ORANGE AVENUE DISPOSAL, INC. ORANGE AVENUE LANDFILL FRESNO COUNTY

# **TABLE IV**

# MONITORING PARAMETERS FOR DETECTION MONITORING

#### Continued

Methylene bromide (Dibromomethane)

Methylene chloride (Dichloromethane)

Methyl ethyl ketone (MEK: 2-Butanone) Methyl iodide (Iodomethane)

Methyl t-butyl ether

4-Methyl-2-pentanone (Methyl isobutylketone)

Naphthalene

Styrene

Tertiary amyl methyl ether

Tertiary butyl alcohol

1,1,1,2-Tetrachloroethane

1,1.2,2-Tetrachloroethane

Tetrachloroethylene (Tetrachloroethene; Perchloroethylene)

Toluene

1,2,4-Trichlorobenzene

1,1,1-Trichloroethane (Methylchloroform)

1,1,2-Trichloroethane

Trichloroethylene (Trichloroethene)

Trichlorofluoromethane (CFC- 11)

1,2,3-Trichloropropane

Vinyl acetate

Vinyl chloride

**Xylenes** 

# TABLE V 5-YEAR COCs & APPROVED USEPA ANALYTICAL METHODS

Inorganics (dissolved):	<b>USEPA Method</b>
Aluminum	6010
Antimony	7041
Barium	6010
Beryllium	6010
Cadmium	7131A
Chromium	6010
Cobalt	6010
Copper	6010
Silver	6010
Tin	6010
Vanadium	6010
Zinc	6010
Iron	6010
Manganese	6010
Arsenic	7062
Lead	7421
Mercury	7470A
Nickel	7521
Selenium	7742
Thallium	7841
Cyanide	9010C
Sulfide	9030B

# **Volatile Organic Compounds, extended list:**

# **USEPA Method 8260B**

Acetone

Acetonitrile (Methyl cyanide)

Acrolein

Acrylonitrile

Allyl chloride (3-Chloropropene)

Benzene

Bromochloromethane (Chlorobromomethane)

Bromodichloromethane (Dibromochloromethane)

Bromoform (Tribromomethane)

Carbon disulfide

Carbon tetrachloride

Chlorobenzene

Chloroethane (Ethyl chloride)

Chloroform (Trichloromethane)

Chloroprene

Dibromochloromethane (Chlorodibromomethane)

1,2-Dibromo-3-chloropropane (DBCP)

1,2-Dibromoethane (Ethylene dibromide; EDB)

o-Dichlorobenzene (1,2-Dichlorobenzene)

# 5-YEAR COCs & APPROVED USEPA ANALYTICAL METHODS

#### Continued

m-Dichlorobenzene (1,3-Dichlorobenzene)

p-Dichlorobenzene (1,4-Dichlorobenzene)

trans- 1,4-Dichloro-2-butene

Dichlorodifluoromethane (CFC 12)

1,1 -Dichloroethane (Ethylidene chloride)

1,2-Dichloroethane (Ethylene dichloride)

1,1 -Dichloroethylene (1, I-Dichloroethene; Vinylidene chloride)

cis- I ,2-Dichloroethylene (cis- 1,2-Dichloroethene)

trans- I ,2-Dichloroethylene (trans- 1,2-Dichloroethene)

1,2-Dichloropropane (Propylene dichloride)

1,3-Dichloropropane (Trimethylene dichloride)

2,2-Dichloropropane (Isopropylidene chloride)

1,1 -Dichloropropene

cis- 1,3-Dichloropropene

trans-I,3-Dichloropropene

Di-isopropylether (DIPE)

Ethanol

Ethyltertiary butyl ether

Ethylbenzene

Ethyl methacrylate

Hexachlorobutadiene

2-Hexanone (Methyl butyl ketone)

Isobutyl alcohol

Methacrylonitrile

Methyl bromide (Bromomethane)

Methyl chloride (Chloromethane)

Methyl ethyl ketone (MEK; 2-Butanone)

Methyl iodide (Iodomethane)

Methyl t-butyl ether

Methyl methacrylate

4-Methyl-2-pentanone (Methyl isobutyl ketone)

Methylene bromide (Dibromomethane)

Methylene chloride (Dichloromethane)

Naphthalene

Propionitrile (Ethyl cyanide)

Styrene

Tertiary amyl methyl ether

Tertiary butyl alcohol

1,1,1,2-Tetrachloroethane

1,1,2,2-Tetrachloroethane

Tetrachloroethylene (Tetrachloroethene; Perchloroethylene; PCE)

Toluene

1,2,4-Trichlorobenzene

1,1,1 -Trichloroethane (Methylchloroform)

1,1,2-Trichloroethane

Trichloroethylene (Trichloroethene; TCE)

# 5-YEAR COCs & APPROVED USEPA ANALYTICAL METHODS

#### Continued

Trichlorofluoromethane (CFC- 11) 1,2,3-Trichloropropane Vinyl acetate Vinyl chloride (Chloroethene) Xylene (total)

# **Semi-Volatile Organic Compounds:**

# USEPA Method 8270D - base, neutral, & acid extractables

Acenaphthene

Acenaphthylene

Acetophenone

2-Acetylaminofluorene (2-AAF)

Aldrin

4-Aminobiphenyl

Anthracene

Benzo[a]anthracene (Benzanthracene)

Benzo[b]fluoranthene

Benzo[k]fluoranthene

Benzo[g,h,i]perylene

Benzo[a]pyrene

Benzyl alcohol

Bis(2-ethylhexyl) phthalate

alpha-BHC

beta-BHC

delta-BHC

gamma-BHC (Lindane)

Bis(2-chloroethoxy)methane

Bis(2-chloroethyl) ether (Dichloroethyl ether)

Bis(2-chloro-1-methyethyl) ether (Bis(2-chloroisopropyl) ether; DCIP)

4-Bromophenyl phenyl ether

Butyl benzyl phthalate (Benzyl butyl phthalate)

Chlordane

p-Chloroaniline

Chlorobenzilate

p-Chloro-m-cresol (4-Chloro-3-methylphenol)

2-Chloronaphthalene

2-Chlorophenol

4-Chlorophenyl phenyl ether

Chrysene

o-Cresol (2-methylphenol)

m-Cresol (3-methylphenol)

p-Cresol (4-methylphenol)

4,4'-DDD

4,4'-DDE

4,4'-DDT

# 5-YEAR COCs & APPROVED USEPA ANALYTICAL METHODS

#### Continued

Diallate

Dibenz[a,h]anthracene

Dibenzofuran

Di-n-butyl phthalate

3,3'-Dichlorobenzidine

2,4-Dichlorophenol

2,6-Dichlorophenol

Dieldrin

Diethyl phthalate

p-(Dimethylamino)azobenzene

7,12-Dimethylbenz[a]anthracene

3,3'-Dimethylbenzidine

2,4-Dimehtylphenol (m-Xylenol)

Dimethyl phthalate

m-Dinitrobenzene

4,6-Dinitro-o-cresol (4,6-Dinitro-2-methylphenol)

2,4-Dinitrophenol

2.4-Dinitrotoluene

2,6-Dinitrotoluene

Di-n-octyl phthalate

Diphenylamine

Endosulfan I

Endosulfan II

Endosulfan sulfate

Endrin

Endrin aldehyde

Ethyl methanesulfonate

**Famphur** 

Fluoranthene

Fluorene

Heptachlor

Heptachlor epoxide

Hexachlorobenzene

Hexachlorocyclopentadiene

Hexachloroethane

Hexachloropropene

Indeno(1,2,3-c,d)pyrene

Isodrin

Isophorone

Isosafrole

Kepone

Methapyrilene

Methoxychlor

3-Methylcholanthrene

Methyl methanesulfonate

2-Methylnaphthalene

1,4-Naphthoquinone

# 5-YEAR COCs & APPROVED USEPA ANALYTICAL METHODS

# Continued

1-Naphthylamine

2-Naphthylamine

o-Nitroaniline (2-Nitroaniline)

m-Nitroaniline (3-Nitroaniline)

p-Nitroaniline (4-Nitroaniline)

Nitrobenzene

o-Nitrophenol (2-Nitrophenol)

p-Nitrophenol (4-Nitrophenol)

N-Nitrosodi-n-butylamine (Di-n-butylnitrosamine)

N-Nitrosodiethylamine (Diethylnitrosamine)

N-Nitrosodimethylamine (Dimethylnitrosamine)

N-Nitrosodiphenylamine (Diphenylnitrosamine)

N-Nitrosodipropylamine (N-Nitroso-N-dipropylamine; Di-n-propylnitrosamine)

N-Nitrosomethylethylamine (Methylethylnitrosamine)

N-Nitrosopiperidine

N-Nitrosospyrrolidine

5-Nitro-o-toluidine

Pentachlorobenzene

Pentachloronitrobenzene (PCNB)

Pentachlorophenol

Phenacetin

Phenanthrene

Phenol

p-Phenylenediamine

Polychlorinated biphenyls (PCBs; Aroclors)

Pronamide

Pyrene

Safrole

1,2,4,5-Tetrachlorobenzene

2,3,4,6-Tetrachlorophenol

o-Toluidine

Toxaphene

2,4,5-Trichlorophenol

0,0,0-Triethyl phosphorothioate

sym-Trinitrobenzene

# 5-YEAR COCs & APPROVED USEPA ANALYTICAL METHODS

#### Continued

# **Chlorophenoxy Herbicides:**

# **USEPA Method 8151A**

2,4-D (2,4-Dichlorophenoxyacetic acid)
Dinoseb (DNBP; 2-sec-Butyl-4,6-dinitrophenol)
Silvex (2,4,5-Trichlorophenoxypropionic acid; 2,4,5-TP)
2,4,5-T (2,4,5-Trichlorophenoxyacetic acid)

# **Organophosphorus Compounds:**

# **USEPA Method 8141B**

Atrazine

Chlorpyrifos

0,0-Diethyl 0-2-pyrazinyl phosphorothioate (Thionazin)

Diazinon

Dimethoate

Disulfoton

Methyl parathion (Parathion methyl)

Parathion

Phorate

Simazine

#### **INFORMATION SHEET**

ORDER R5-2014-0088
ORANGE AVENUE DISPOSAL, INC.
FOR POST-CLOSURE MAINTENANCE AND CORRECTIVE ACTION
ORANGE AVENUE LANDFILL
FRESNO COUNTY

The Orange Avenue Disposal, Inc. (hereinafter Discharger), a California corporation, owns and maintains the Orange Avenue Landfill (facility) south of North Avenue, on the east side of Orange Avenue, within the City of Fresno. The 40-acre facility contains one closed, unlined 30-acre waste management unit. The proposed Order revises the existing WDRs to provide for post-closure maintenance and corrective action.

The waste management facility is located in the central portion of the San Joaquin Valley within the southern portion of the Great Valley geomorphic province of California. The Great Valley is a nearly flat northwest to southeast trending structural basin spanning approximately 450 miles from the Cascade Mountains in the north to the Tehachapi Mountains in the south, and 50 miles wide from the Coast Ranges in the west to the Sierra Nevada in the east. The Great Valley has been filled with a sequence of alluvium of Pliocene to Holocene age that overlies sedimentary rocks of Cretaceous to Tertiary age. These sedimentary units, in turn, overlie a crystalline basement of Paleozoic and Mesozoic metamorphic and igneous rocks. Sediments containing fresh groundwater in the San Joaquin Valley are largely unconsolidated silts and sands derived from river channel, flood plain, and alluvial fan deposits of Pliocene to Recent age.

The depth to first encountered groundwater ranges about 70 feet to 75 feet below the native ground surface. Groundwater elevations range from about 210 feet MSL to 215 feet MSL. The groundwater is unconfined. The depth to groundwater fluctuates seasonally as much as 12 feet. Monitoring data indicate background groundwater quality for first encountered groundwater has electrical conductivity (EC) ranging between 890 and 1,445 micromhos/cm, with total dissolved solids (TDS) ranging between 600 and 950 milligrams per liter (mg/L). The direction of groundwater flow is generally toward the northwest. The direction of groundwater flow varies seasonally and periodically flows toward the west-northwest. The estimated average groundwater gradient is approximately 0.003 feet per foot. The estimated average groundwater velocity is 100 feet per year.

Volatile organic compounds (VOCs) that are not naturally occurring have been detected in groundwater along the point of compliance. The VOCs consistently detected in groundwater are carbon tetrachloride, chloroform, 1,1-dichloroethane (1,1-DCA), cis-1,2-dichloroethene (cis-1,2-DCE), tetrachloroethylene (PCE), trichloroethylene (TCE), and trichlorofluoromethane.

The Discharger submitted the Phase 3 Evaluation Monitoring Program Report on 15 September 2011. The nature of the release was demonstrated to be volatile organic compounds that originated from landfill gas. The extent of the release plume is about 3,060 feet to the northwest of the Unit. The vertical extent is above the depths of 100 to 110 feet below ground surface.

The Discharger completed an Engineering Feasibility Study in accordance with Section 20425(c) of Title 27. The Engineering Feasibility Study concluded that the most technically and economically feasible corrective action alternative is monitored natural attenuation with landfill gas extraction as a source control.

INFORMATION SHEET ORDER R5-2014-0088 ORANGE AVENUE DISPOSAL, INC. ORANGE AVENUE LANDFILL FRESNO COUNTY

The Discharger completed construction of an engineered alternative (evapotranspirative (ET)) final cover system in December 2012. The ET cover design was consistent with the performance goals of the prescriptive standard and affords at least equivalent protection against water quality impairment. The final cover consisted of a five-foot thick soil layer placed above the existing one foot of interim cover for a total cover of six-feet.

The action to revise waste discharge requirements for this existing facility is exempt from the provisions of the California Environmental Quality Act (CEQA), Public Resource Code section 21000, et seq., and the CEQA guidelines, in accordance with Title 14, Section 15301. This order requires full containment of wastes and does not permit degradation of surface water or groundwater. Further antidegradation analysis is therefore not needed. The discharge is consistent with the antidegradation provisions of State Water Resources Board Resolution 68-16.