CALIFORNIA REGIONAL WATER QUALITY CONTROL BOARD SAN DIEGO REGION

2375 Northside Drive, Suite.100, San Diego, CA 92108 Phone (619) 516-1990 • Fax (619) 516-1994 http://www.waterboards.ca.gov/sandiego/

Amendment No. 2 to Clean Water Act Section 401 Water Quality Certification No. 11C-118

PROJECT:

Sorrento Valley Double Track Project

Certification Number 11C-118

WDID: 9000002404

APPLICANT: San Diego Association of Governments

401 B Street Suite 800

San Diego, CA 92101-1905

Reg. Meas. ID: 381869 Place ID: 772336

Party ID: 524619 Person ID: 524620

On January 14, 2013, Clean Water Act Section 401 Water Quality Certification No. 11C-118 (Certification) was issued to the San Diego Association of Governments (Applicant) for the Sorrento Valley Double Track Project (Project). On July 18, 2014, the Certification was amended for the first time (Amendment No. 1) to allow the removal of contaminated sediment from the planned construction areas.

By letter dated November 14, 2014, the Applicant requested the Certification be amended a second time to allow for temporary impacts from the construction of a previously unplanned site access point. In addition, the Applicant proposed to minimize the total permitted temporary impacts of the Project for a reduction of 0.047 acre.

Based on the Applicant's request, the California Regional Water Quality Control Board, San Diego Region (San Diego Water Board) is amending the Certification. Except as modified or superseded by the Certification modifications set forth below, all of the findings, provisions, and other requirements of Certification No. 11C-118 remain in full force and effect. The following changes are made to Certification No. 11C-118 and are shown in underline/strikeout format to indicate added and removed language:

1. Page 3, PROJECT DESCRIPTION is modified as follows:

Project impacts and mitigation are summarized in the following table:

December 5, 2012 Amended on July 18, 2014 Amended on January 14, 2015

| Impacts and Mitigation: | Acreage of impacts: | Linear feet of impacts: |
|--|--------------------------|------------------------------------|
| Permanent Impacts to non- wetland waters of the U.S. and State | 0.150 acre | 220 linear feet |
| Temporary Impacts to non- wetland waters of the U.S. and State | 0.180 acre 0.186 acre | 290 linear feet 265 linear feet |
| Permanent Impacts to wetland waters of the U.S. and State | 0.100 acre | 720 linear feet |
| Temporary Impacts to wetland waters of the U.S. and State | 1.580 acre 1.527 acre | 3,720 linear feet |
| Mitigation: offsite establishment of wetlands | 1.010 acre | 950 linear feet |
| Mitigation: onsite revegetation of temporarily impacted areas | 1.760 acre | 4,010 linear feet |
| Mitigation: onsite enhancement of riparian habitat | 0.270 acre | 690 linear feet |

2. Page 11, Section V.A, ADDITIONAL CONDITIONS: IMPACTS AND COMPENSATORY MITIGATION is replaced with the following:

Impacts to waters of the United State and/or State associated with the Project are:

- 1. Permanent impacts to wetland waters of the U.S. and State of no more than 0.100 acre and 720 linear feet.
- 2. Temporary impacts to wetland waters of the U.S. and State of no more than 1.580 acre 1.527 acre and 3,720 linear feet.
- 3. Permanent impacts to non-wetland waters of the U.S. and State of no more than 0.150 acre and 220-linear feet.
- 4. Temporary impacts to non-wetland waters of the U.S. and State of no more than 0.180 acre 0.186 acre and 290 linear feet 265 linear feet.

December 5, 2012 Amended on July 18, 2014 Amended on January 14, 2015

3. Page 14, ATTACHEMENT 1, PROJECT INORMATION is modified as follows:

| Impacted | Permanent impacts: |
|---------------|---|
| Wetlands and | Non-wetland waters – 0.150 acre, 220 linear feet. |
| Waters of the | Wetland waters – 0.100 acre, 720 linear feet. |
| United States | Temporary: |
| and State: | Non-wetland waters – 0.180 acre 0.186 acre, 290 linear feet |
| | 265 linear feet. |
| | Wetland waters – 1.580 acre1.527 acres, 3,720 linear |
| | feet. |

Notification: Any person aggrieved by this action of the San Diego Water Board may petition the State Water Resources Control Board (State Water Board) to review the action in accordance with the California Code of Regulations, title 23, sections 3867 and following. The State Water Board must receive the petition by 5:00 p.m., 30 days after the date of this Certification Amendment. Copies of the law and regulations applicable to filing petitions may be found on the Internet at:

http://www.waterboards.ca.gov/public_notices/petitions/water_quality or will be provided upon request

I, David W. Gibson, Executive Officer, do hereby certify the forgoing is a full, true, and correct copy of Amendment No. 2 to Certification No. 11C-118 issued on January 14, 2015.

David W. Gibson

Executive Officer

Regional Water Quality Control Board

14 Jan. 2015

Date



HDR ONE COMPANY | Many Solutions "

CALIFORNIA REGIONAL WATER QUALITY CONTROL BOARD SAN DIEGO REGION

2375 Northside Drive, Suite.100, San Diego, CA 92108 Phone (619) 516-1990 • Fax (619) 516-1994 http://www.waterboards.ca.gov/sandiego/

Amendment No. 1 to Clean Water Act Section 401 Water Quality Certification No. 11C-118

PROJECT: Sorrento Valley Double Track Project

Certification Number 11C-118

WDID: 9000002404

APPLICANT: San Diego Association of Governments

401 B Street Suite 800

San Diego, CA 92101-1905

Reg. Meas. ID: 381869 Place ID: 772336 Party ID: 524619 Person ID: 524620

On January 14, 2013, Clean Water Act Section 401 Water Quality Certification No. 11C-118 (Certification) was issued to the San Diego Association of Governments (Applicant) for the Sorrento Valley Double Track Project (Project). By letter dated June 16, 2014, the Applicant requested the Certification be amended to change the construction of 770 feet of drainage ditches from pervious to impervious bottoms, change the South Parking lot from impervious asphalt to Aqua Brick paving; and change the Bridge 248.7 abutment slope protection from buried articulated concrete block to buried riprap. The amendment request was made in response to the discovery of chlorinated solvent contaminated soil and ground water beneath the Project site. The proposed changes to the Project will allow for the management of contaminated soil, limit infiltration of surface water in the areas of contaminated soil, and reduce the potential spread of contaminated ground water. No additional jurisdictional impacts will occur as a result of the Project design changes.

Based on the Applicant's request and additional analysis, the California Regional Water Quality Control Board, San Diego Region (San Diego Water Board) is amending the Certification to change the proposed construction and post construction best management practices and update an outdated section of the Certification. Except as modified or superseded by the Certification modifications set forth below, all of the findings, provisions, and other requirements of Certification No. 11C-118 remain in full force and effect. The following changes are made to Certification No. 11C-118 and are shown in underline/strikeout format to indicate added and removed language:

Page 5, Section I. STANDARD CONDITIONS is replaced with the following:

Pursuant to section 3860 of title 23 of the California Code of Regulations, the following three standard conditions apply to all water quality certification actions:

A. This Certification action is subject to modification or revocation upon administrative or judicial review, including review and amendment pursuant to

section 13330 of the Water Code and chapter 28, article 6 (commencing with title 23, section 3867), of the California Code of Regulations.

- 2 -

- B. This Certification action is not intended and shall not be construed to apply to any discharge from any activity involving a hydroelectric facility and requiring a Federal Energy Regulatory Commission (FERC) license or an amendment to a FERC license unless the pertinent Certification application was filed pursuant to California Code of Regulations title 23, section 3855 subdivision (b), and that application specifically identified that a FERC license or amendment to a FERC license for a hydroelectric facility was being sought.
- C. This Certification action is conditioned upon total payment of any fee required under title 23, chapter 28 (commencing with section 3830) of California Code of Regulations and owed by the applicant.

Page 8, Section III.M ADDITIONAL CONDITIONS: CONSTRUCTION BEST MANAGEMENT PRACTICES is added as follows:

M. Any on-site reuse of contaminated soil or ground water for project construction is prohibited.

Page 9, Section IV.B ADDITIONAL CONDITIONS: POST-CONSTRUCTION BEST MANAGEMENT PRACTICES is modified as follows:

B. The Applicant must implement the post-construction BMPs as described in the Water Quality Technical Report Addendum #1, Sorrento Valley Double Track North & South Parking Lot Improvements, prepared by Project Design Consultants, and dated September 2012 July 1, 2014. Proposed BMPs include Low Impact Design, Source Control, and Treatment Control BMPs.

Project figures and exhibits are modified as follows:

Exhibit A: Post-Construction Bmp Site Plan And Drainage Management Areas dated 3/20/13 is replaced with Exhibit A: Post-Construction Bmp Site Plan And Drainage Management Areas dated 7/01/14.

Sorrento Valley Double Track Bridge 248.7 Replacement General Layout Sheet No. 1 of 36 is replaced with Sorrento Valley Double Track Bridge 248.7 Replacement General Layout Sheet No. 96 of 373.

Project figures and exhibits are added to the Certification as follows:

Figure A - Bridge 248.7 Buried Riprap Slope Protection.

<u>Sorrento Valley Double Track Grading and Drainage – Phase 1 Mt-1 Sta 191+00 to Sta 213+00</u> and <u>Sorrento Valley Double Track Grading And Drainage – Phase 2 Mt-1 Sta 191+00 To Sta 213+00</u>.

<u>Sorrento Valley Double Track Retaining Wall No.1 Plan and Profile Sta 218+75.00 To Sta 226+70.36.</u>

Sorrento Valley Double Track North & South Parking Lot Improvements Title Sheet.

Sorrento Valley Double Track North & South Parking Lot Improvements Notes and Abbreviations.

Sorrento Valley Double Track North & South Parking Lot Improvements Title Sheet.

Sorrento Valley Double Track North & South Parking Lot Improvements Water Notes.

Sorrento Valley Double Track North & South Parking Lot Improvements Parking Lot Sections and Details.

Sorrento Valley Double Track North & South Parking Lot Improvements Title Sheet.

Sorrento Valley Double Track North & South Parking Lot Improvements Plan and Profile (North Parking Lot) Sd Sta 10+00.00 To Sd Sta 16+50.00.

Sorrento Valley Double Track North & South Parking Lot Improvements Plan and Profile (North Parking Lot) Sd Sta 16+50.00 To Sd Sta 20+21.86.

Sorrento Valley Double Track North & South Parking Lot Improvements Grading and Improvement Plan (South Parking Lot) Sta 16+29.45 To Sta 28+93.97.

Sorrento Valley Double Track North & South Parking Lot Improvements Striping, Signage and Horizintal Control Plan (North Parking Lot).

Sorrento Valley Double Trackcross Sections Mt-1 Sta 186+00 To Sta 187+00.

Sorrento Valley Double Track Typical Sections Sheet 1 Of 4 and Sheet 2 Of 4.

Sorrento Valley Double Track Cross Sections Mt-1 Sta 186+00 To Sta 195+00, Mt-1 Sta 196+00 To Sta 204+00, Mt-1 Sta 205+00 To Sta 212+00, Mt-1 Sta 213+00 To Sta 219+00, Mt-1 Sta 220+00 To Sta 225+00, and Mt-1 Sta 226+00 To Sta 231+00.

Notification. Any person aggrieved by this action of the San Diego Water Board may petition the State Water Resources Control Board (State Water Board) to review the action in accordance with the California Code of Regulations, title 23, sections 3867 and following. The State Water Board must receive the petition by 5:00 p.m., 30 days after the date of this Certification Amendment. Copies of the law and regulations applicable to filing petitions may be found on the Internet at:

http://www.waterboards.ca.gov/public_notices/petitions/water_quality or will be provided upon request.

November 16, 2012 Amended on July 18, 2014

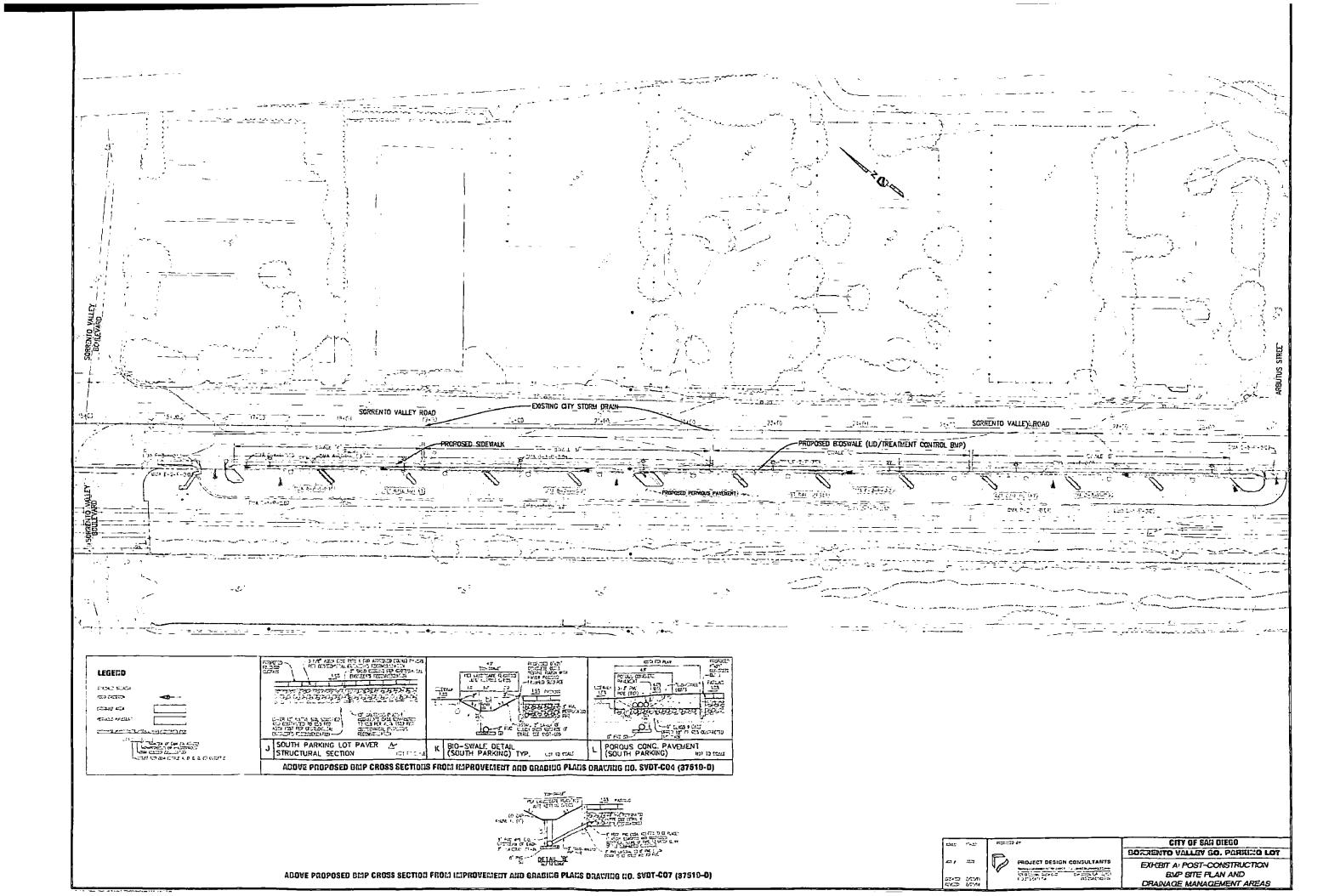
I, David W. Gibson, Executive Officer, do hereby certify the forgoing is a full, true, and correct copy of Amendment No. 1 to Certification No. 11C-118 issued on July 18, 2014.

for David W. Gibson

David W. Gibson Executive Officer

Regional Water Quality Control Board

18 July 2014



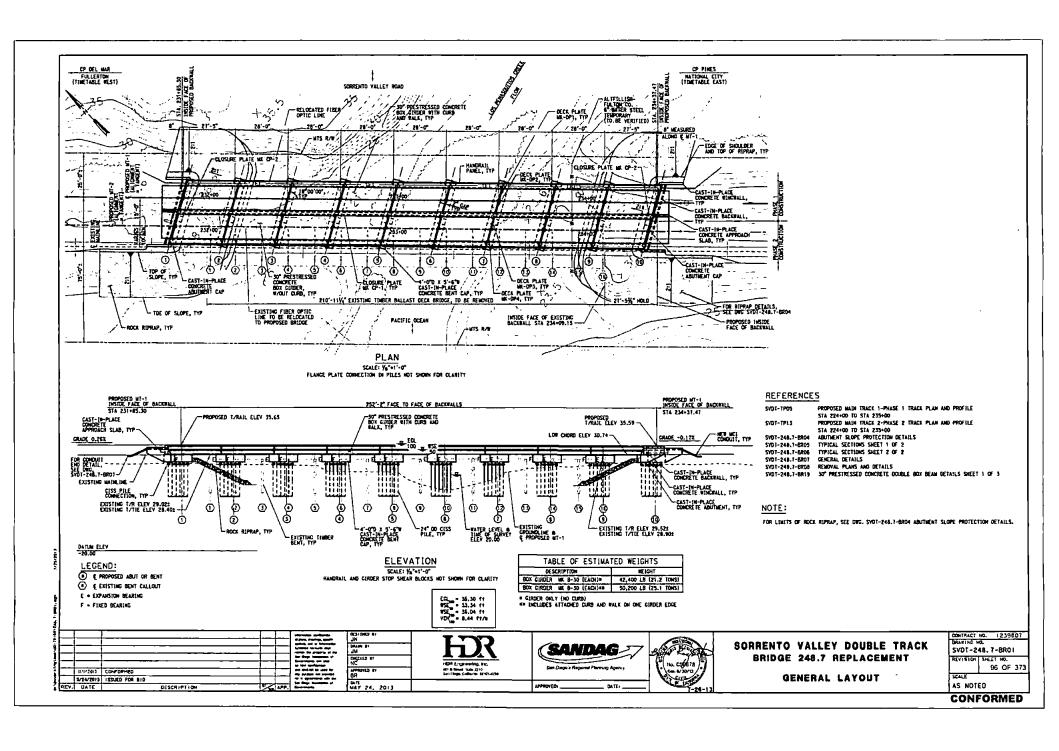
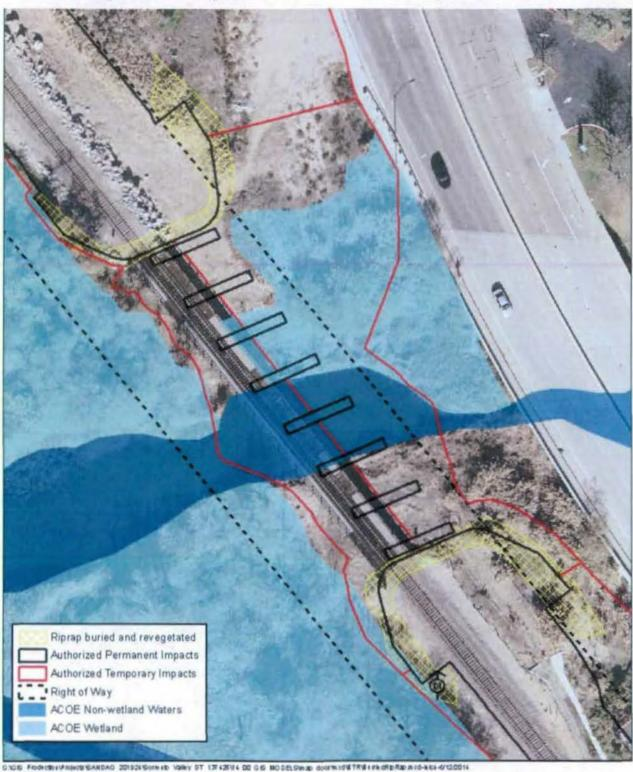
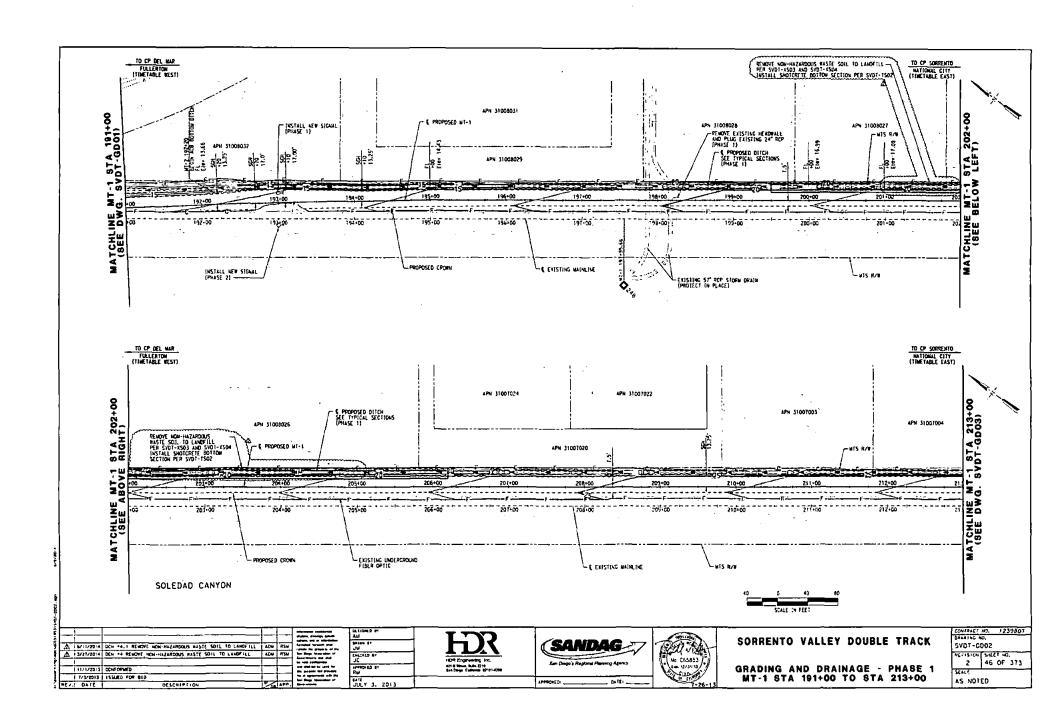
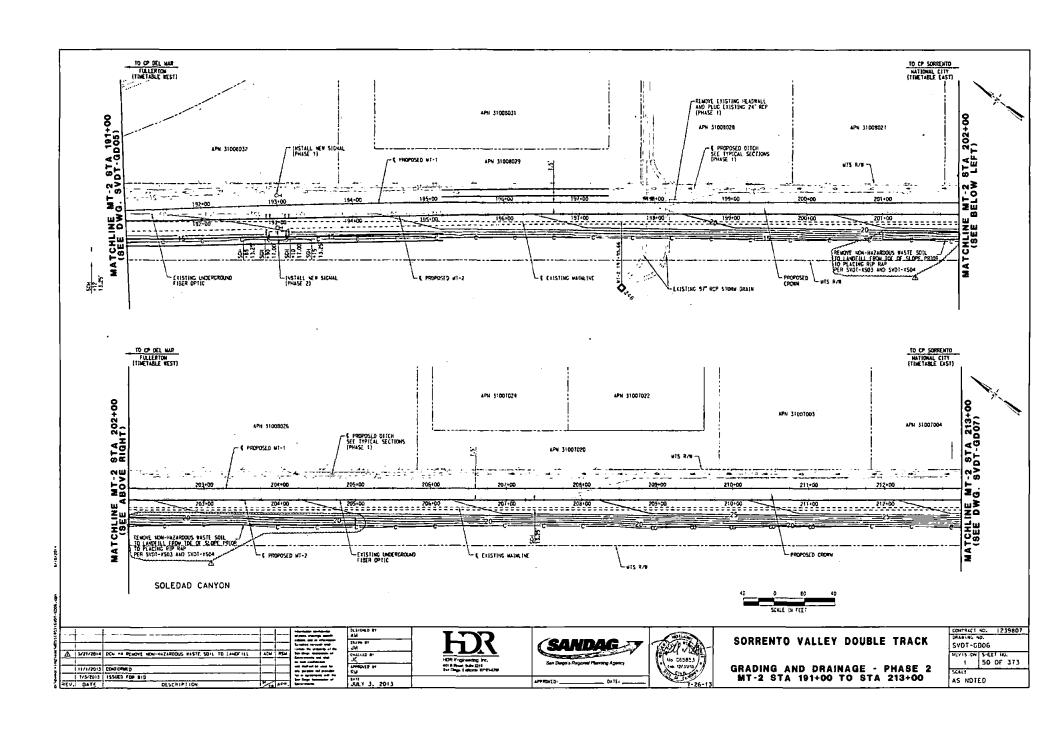
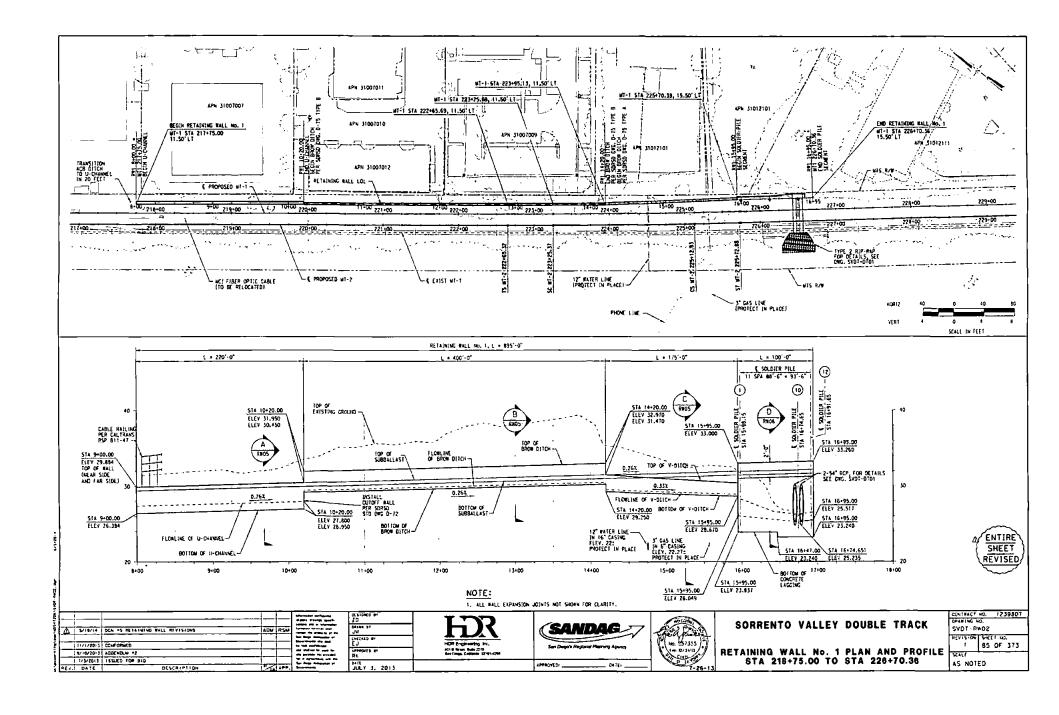


Figure A - Bridge 248.7 Buried Riprap Slope Protection









CIVIL GENERAL NOTE

THE DIGHEET PREPARING THESE PLANS WILL NOT BE RESPONSIBLE FOR, OR LUBBLE FOR, UNAVIDABRIZED CHANGES TO, OR USES OF, THESE PLANS, ALL CHANGES TO THESE PLANS MUST BE IN METING AND APPROVED BY THE PREPARED OF THESE PLANS.

SAN DIEGO ASSOCIATION OF GOVERNMENTS - SORRENTO VALLEY DOUBLE TRACK NORTH AND SOUTH PARKING IMPROVEMENTS

OWNER/APPLICANT

SAM DECCO ASSOCIATION OF CONFEMENTS 401 में प्राप्तरते प्रधार वर्ष (619) 629-1900

LEGAL DESCRIPTION

THOSE PORTIONS OF THE FORMER AT & SF RAKINAY LYING METHON PIREBLD LOTS 1329, 1357, AND 1359 AS SHOWN ON MAP

ACCESSOR'S PARCEL NUMBER

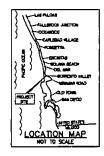
PROJECT LOCATION

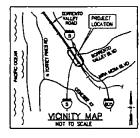
SURRENTO VALLEY STATION 1117D SORRENTO VALLEY ROAD SAN DECO. CA 92121

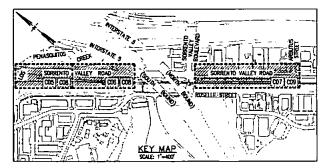
10

17

18







CITY SHEET DRAWING INDEX

| | V-14-11-11-11-11-11-11-11-11-11-11-11-11- | |
|-------|---|---|
| 1 | -con-1046 | TITLE SHEET |
| 2 | \$V01-002 | NOTES AND AGREEVATIONS |
| 3 | ,5v01-001 | WATER NOTES |
| 4 | ZVD1-004 | PARKING LOT SECTIONS AND DETAILS |
| 5 & 6 | SV01-005 & 008 | IMPROVEMENT PLAN AND PROFILE (NORTH PARKING LOT) SD STA 10+00.00 TO SD STA 20+21.85 |
| 7 | \$vo1-007 | GRADING AND IMPROVEMENT PLAN (SOUTH PARKING LDT) STA 15+29.45 TO STA 29+93.97 |

STREPING, SIGNACE AND HORIZONTAL CONTROL PLAN (NORTH PARKING LOT) STRIPING, SIGNACE, AND HORIZONTAL CONTROL PLAN (SOUTH PARKING (DT)

CRIMAMENTAL BRIGATION LEGEND AND NOTES

ORNAMENTAL IRRICATION PLAN 11 EVD1-202 12 4 13 SYDT-LOS & LD4...... ORNAMENTAL IRRIGATION DETAILS BVDT-LOS. ORNALIENTAL PLANTING LEGEND AND NOTES SVDT-LDB... CRNAMENTAL PLANTING PLAN 15

EVDT → D7... ORNAMENTAL PLANTING DETAILS TRAFFIC CONTROL HOTES AND LEGEND (SOUTH PARKING LOT) GVDT - TCOIL SV01-1002... _____ TRAFFIC CONTROL PLAN - PHASE 1 (SOUTH PARKING LOT) _____ TRAFFIC CONTROL PLAN - PHASE 2 (SOUTH PARKING LOT) SVDT-1003._

DECLARATION OF RESPONSIBLE CHARGE

I NEREBY DECLARE THAT I AM THE ENGINEER OF WORK FOR THIS PROJECT, THAT I NAVE DEFICISED RESPONSIBLE CHARGE OVER THE DESIGN OF THE PROJECT AS DEFINED IN SECTION 6703 OF THE BUSINESS AND PROFESSIONS CODE, AND THAT

I understand that the check of project drainics and specifications by sandag is compared to a rendby only and does not releve al., as digneer of word, of my responserings for project design.

GEFERRY M. SPETLOS . R.C.F. 47951 . FXP. 03-31-2018 DATE

TOPOCRAPHY

TOPOGRAPH'S SIGNE'S BASED UPON AN ARRAL SURVEY BY PROJECT DESIGN CINGLITANTS, IN ARX, 2008 AND SUPPLIENTED WITH A FIELD SURVEY OF ANNARY, 2010, ADDITIONAL EDITS WERE MADE IN MARCH, 2010 BASED UPON DESERVATIONS MADE DURBO

| (EFERENCE | SPECIFICATIONS |
|-----------|----------------|

1. SORRENTO VALLEY DOUBLE TRACK TECHNICAL SPECIFICATIONS - OP 1230807 (MAY 24, 2013)

2. STANDARD SPECIFICATIONS FOR PUBLIC MORKS CONSTRUCTION (CREENBOOK).

1 CITY OF SAN DEED STANDARD SPECIFICATIONS FOR PUBLIC WORKS

CONSTRUCTION (INVITEDOOK), 2010 EDITION
4. CALIFORNIA DEPARTMENT OF TRANSPORTATION MANUAL OF TRAFFIC CONTROL

CALFORNIA DEPARTMENT OF TRANSPORTATION U.S. CUSTOMARY STANDARD SPECIFICATIONS, 2012 EDITION

REFERENCE DRAWINGS

I. NOTO STANDARD DRAWNES.
2. CITY OF SAN DIEGO STANDARDS DRAWINGS FOR PUBLIC WORKS CONSTRUCTION. 2017 EDITION

3. CALFORNIA DEPARTMENT OF TRANSPORTATION, U.S. CUSTOMARY STANDARD

PLACS, 2010 CDTXDN 4. RECORD DWG: 13517-0, 18480-0, 18508-0, 20459-0, 22581-0, 23154-0, 24578-0, 24583-0.

DIGALERT



CALL REFORE YOURS 1-800-227-2600

48 HOURS NOTICE REQUIRED

BENCHMARK

THE BOND-MARK FOR THEIS PROJECT IS A FOUND BRASS PLUG SET IN THE TOP OF CURB OF THE MOST MORTHELSTERLY FOR AT THE INTERSECTION OF SORGENTO VALLEY BOLLEYARD AND ROSILLE STREET MESTERLY OF THE EXISTING RABINDAD TRADES.

BEHOHMARK HAS AN ELEVATION OF SECTI FEET. CITY OF SAN DEEDO VERTICAL DATAM = NGVO/ARSL BIDEX COORDONATES = N. 268950 - E. 1701530.

WORK TO BE DONE

THE IMPROVEMENTS CONSIST OF THE FOLLOWING WORK TO BE DONE ACCORDING TO THESE PLANS AND THE SPECIFICATIONS AND STANDARD DRAWINGS OF THE CITY OF SAN DECO.

DESCRIPTION

STANDARD SPECIFICATIONS: DOCUMENT NO.

(CREENSOOK), 2009 EDITION

STANDARD DRAWNCS:

CONSTRUCTION, 2012 EDITION

P(TS070)12-03

PTIS000110-1

CITY OF SAN DECCO STANGARD SPECIFICATIONS FOR PUBLIC WORKS CONSTRUCTION (WHTEBOOK) 2010 EDITION

CALETORNA DEPARTMENT OF TRANSPORTATION MARIAL OF LINGUISM TRAFFIC CONTROL DEVICES 2012 CURRON

STANDARD SPECIFICATIONS FOR PUBLIC HURKS CONSTRUCTION

CALFORNA DEPARTMENT OF TRANSPORTATION U.S. DUSTOMARY STANDARD SPECIFICATIONS, 2012 EDITION

CITY OF SAN DIETO STANGARD DRAWNCS FOR PUBLIC WORKS

CALFORNA DEPARTMENT OF TRANSPORTATION, U.S. CUSTOMARY STANDARD PLANS, 2010 EXTRON

HORIZONTAL CONTROL

N.C.T.D. CONTROL POINT 318 2 P BRASS CAP SET ON TOP OF CURB AT BESTERLY SIDE OF SORRENTO VALLEY ROAD AND OPPOSITE THE BUILDING AT 10505 SURRENTO VALLEY RD.

APPROXIMATELY 0.5 MILES SOUTH OF THE INTERSECTION WITH

SOPRENTO VALLEY BLVD.

SAPROVERENT NOT GRADUIC PLANS TOR SORRENTO VALLEY DOUBLE TRACK

PROPOSED 5" PVC (SCH-40) PERFORATED SUBORAIN PIPE - . - . -

STANDARD DECS.

SDC-150

| Cit | Y 01 | 4 H H H H H H H H H H H H H H H H H H H | | | |
|----------------------|------|---|-------------|---|--------------------|
| NI OTI GENERAL MARIE | | | | | *** <u>*/A</u> |
| K33974 | | Meane | | 2 | |
| (March 1974) | ¥ | | | | |
| | | | | | 1906-6250 |
| | | | | | |
| | | | $\neg \neg$ | | 200-1900 |
| 49-PALTO | | | | | CAMPORT COCCUMENTS |
| COMMAND ME CAND | | | | | 37519- 1 -D |

. ME COPUED.

WDID NO. 9-000002404

| | CONSTRUCTION CHANGE TABLE | | STREET DA | TA TABLE | ; | |
|---|--|---|--------------------|---------------|--------------|-------------------------|
| 7 | MALL TO SELECT S | STREET HAVE | (2.ASSF7CA BOW | ADT (NEHOLES) | ROHT-OF-WAY | SOTO PURCENTLE SPCED |
| | | SERRENTO VALLEY HIS (ARBUTUS - S.V. BLVD.) | 4 LANE URBAN MAJOR | 12,100 | er to izr ft | 488 |
| | | SORIDITO WILLEY BLVD. | 4 LANE URBAN MAJOR | £1.372 | 100 FT | 67 WH |
| 7 | | | | | | |

| | | - |
|--|---|----------------------------|
| | | of plant straing, specific |
| | | |
| | j | |
| | | |
| | | |

CHANCE DATE

| S. MULCAHY | | |
|------------|---|---|
| K. JOHNSON | D | , |
| D. REECE | ₩ | |
| G. SHIELDS | l | _ |
| MAIL | | |

HOJECT DESIGN CONSULTANTS





SORRENTO VALLEY DOUBLE TRACK NORTH & SOUTH PARKING LOT IMPROVEMEN

LEGEND DUSTING IMPROVEMENTS

MIS RICHT-OF-WAY

FORTING CIRRS & CUTTER EXISTING SECENALY EXISTING SIGN

DOSTING TREE

EXISTING OF FAHOUT

EXISTING CURB INLET

ENSTING BRANCACE PIPE

EXISTING SEVER MANHOLE

EXISTING MATER VALVE

EXISTING TELEPHONE UNE ...

EXISTING FIBER OPTIC LINE ... FIRSTING FLECTING LIME

DOSTING HANDHOLE

CRIMO AND OVERLAY 2" AC PAYOMENT.

PROPOSED "BO-SWALE"

PROPOSED PARKING LIGHT FUTURE/POLE ...

PROPOSED TYPE AA CLEANOUT

PROPOSED DRIVEWAY

PROPOSED 2% ADUA-ERRO TYPE 1 (OR APPROVED EQUAL).
PAVERS OVER 2° SAND RETEING OVER 10° CALERANS.

PROPOSED SIDEWALK 50G-158, 50G-158

PROPOSED PERVIOUS CONCRETE & TREE WELL

PROPOSED PARKING LIGHT FIXTURE ON EXISTING POLE.....

PROPOSED STREET LIGHT (TYPE 15 - 165# IND.)....

PROPOSED RIPRAP ENERGY DISSIPATOR 500-104

PROPOSED ESCORTION METERSDW-135, SDW-137

PROPOSED IRRICATION BACKFLOW ASSEMBLY SDW-155

PROPOSED MPROVEMENTS

PROPOSTO 6° CLISS

EXISTING SEVER LINE .

FOSTING WATER LINE

EXISTING CAS LINE . . .

EXISTING RALPOAD TRACKS ...

FXISTING PARKING LET LIGHT

DUSTING STREET LIGHT (TYPE 15 COBRA)

TITLE SHEET

| | DRAWING NO. | | | | | |
|-----|-------------|------------|--|--|--|--|
| VTS | SVDT-COI | | | | | |
| 413 | REVISOR | SHEET HO | | | | |
| | 1 | 133 OF 373 | | | | |
| | SCALE | | | | | |
| | AS NOT | ED | | | | |
| | | | | | | |

SYMBOL

_---

٥

: >

23

571/29OL

37.76

20000

3....

₩

ő

å

•

D

Ø

ប្រា

△ 1.4.2044 DON AN HORTH AND MOUNT PARGING UT REVISION & CITY REVIEW COMMUNES. FOC. 7.3.200 msuch For HD REV. DATE

CENERAL NOTES

- The approval of this plan or essuance of a periat by the accret in charge does not authorize the submoder and oner to volate any fideral, state or dit laws, occanance, redulations, or policies, molidor, but not united to, the fideral doancerd species act of 1973 and authorized thereto (18 uses section 1531 etc.)
- 2. THE CONTRACTOR SHALL BE RESPONSIBLE FOR SURVEY HOMBRENTS AND/OR MERCICAL COMPROL BODGMANCE WHO HAVE COSTRECTED ON DESTROYED BY CONSTRUCTION A LAW SURVEYOR MUST FEEL DLOCK RECEIVED. A LAW SURVEYOR SHALL HENDOCAL OR COMPOSITION MOMBRENTS FROM TO ANY EARTHMONE, IT DESTROYED, A LAW SURVEYOR SHALL REFLACE SOME MOMBRENTS WITH APPROPRIATE LOWERS OF DESTROYED, A LAW SURVEYOR SHALL REFLACE SOME MOMBRENTS WITH FLED A REQUEST OF THE PROFESSIONAL LAWS SURVEYOR ALL, FAMY WERKLAL CONTRACT OF THE SECOND OF DESTROYED HE COTT OF THE PROFESSION ANY WERE CALL CONTRACT OF THE RESPONSIBLE FOR THE COTT OF REPLACEMENT WERE RESPONSIBLE FOR THE COTT OF REPLACEMENT WERE RESPONSIBLE FOR THE COTT OF REPLACEMENT WERE RESPONSIBLE.
- MPORTANT NOTICE: SECTION 4216 OF THE CONFERMENT CODE REQUIRES A DIO ALERT DENTIFICATION MANDER DE CSUED BETORE A PICKUT TO EXCANAGE BAL DE VALID. FOR TOUR DIO ALERT LD. MANDER, CALL IMPERIESCANDE SERVICE LIBERT, TOLL FIRE BYL, THO BAYS BED'OLE TOLD DIC.
- 4. CONTRACTOR SHALL MAYERENT AN EROSON AND SEDIMENT CONTROL PROGRAM DURING THE PROJECT COUDING AND DE CONSTRUCTION ACTIVITIES. THE PRODUCE SCALL MEET ALL APPLICABLE REQUIREMENTS OF THE STATE WATER RESOURCE CONTROL BOARD AND THE CITY OF SAM DISCO-MINIORAD AND THE CITY OF SAM DIS
- "PUBLIC IMPROVEDING SELECT TO DESERTIDE OR DAMAGE." # REPAR OF REPLACEMENT OF SUCH PLANE IMPROVEDING IS REQUIRED, THE OWNER SHALL DRIVAN HE REQUIRED PROMISE FOR WORK IN THE PUBLIC ROOF-IOT-MAY, SATISFACTION TO THE PEDIGATE SCENOW AUTHORITY.
- 4. ALL EXISTING AND/OR PROPOSED PUBLIC UTLITY SYSTEM AND SERVICE FACILITIES SHALL BE INSTALLED UNDERSHOUND IN ACCORDANCE WITH SECTION 144.0240 OF THE MUNICIPAL CODE
- 7. FROR TO ANY DISTURBANCE TO THE SITE DISELECTING UTBUTY WARK-OUTS AND SURVEYING, THE CONTRACTOR SHALL MAKE ARRANGEMENTS FOR A PIE-CONSTRUCTION MEETING WITH THE AGENCY'S CONSTRUCCION INSPECTUR.
- 8. DEMATIDIES FROM THESE SIDIED PLANS WILL MOT BE ALLOWED UNILES: A DOISTRUCTION CHANGE IS APPROVED BY THE AGENCY OR THE CHANGE IS REQUIRED BY THE AGENCY'S CONSTRUCTION INSPECTION.
- 9. AS-DURLI ORANINGS MUST BE SUBMITTED TO THE AGENCY PROOR TO ACCEPTANCE OF THIS PROJECT BY THE AGENCY.
- 10. DE AREA WHICH IS DETNED AS A KIM GRUDING AREA AND WHICH IS NOT TO BE DISTURBED SHALL BE STAND PROBE TO STAINT OF THE ROKE, THE PROBET APPLICANT AND ALL OF THEIR REPRESENTATIONS OF CONSUCROUS SHALL COMPAY WITH THE RECORDING THE PROTECTION OF THIS AREA AS ROURDED BY ANY APPLICABLE ADDREY, STAINING OF THE OTT'S DRUDING PERMIT SHALL HOT RELIEVE THE APPLICANT OR ANY OF THEIR REPRESENTATIONS ON CONTINUEDS FROM COMPLYING WITH ANY STATE OR FEDERAL REQUESTED BY ACCIONS BUT NOT IMPED TO CARDONA RECOVAL WATER QUALITY CONTROL BOARD, CAUFORNA DEPARTMENT OF FOM AND CAME, COMPLIANCE MAY RECULOR CONTAINED FEDERAL OTHER AUTHORIZATIONS, OR COMPLIANCE WITH MANDATES OF ANY APPLICABLE STATE OR FEDERAL ACCION.

GRADING QUANTITIES

TOTAL AMOUNT OF SITE TO BE GRADED. AREA 1.15 AC. 8 OF TOTAL SITE $\frac{40.8}{2}$ amount of eat: $\frac{1,004}{2}$ case yates and magram depth of eat: $\frac{49}{2}$ feet. Amount of Fill: $\frac{39}{2}$ case yates and magram depth of Fill: $\frac{3}{2}$ feet.

MADELIN HEIGHT OF VERTICAL CUT: 43 FEET
AMOUNT OF IMPORT/EXPORT SOIL: 0/708 CUESC YARDS

QUANTITIES SYDW AND BASED UPON TENTATIVE MAP LEVEL CALCULATIONS AND ARE FOR ESTIMATION PURPOSES ONLY MAD DATE NOT TO BE USED TON FINAL PAY QUANTITY, QUANTITIES ARE GETMETICS. ONLY MAD DO NOT REFLIEST SHERMACK OR BALLONG FACIORS.

THIS PROJECT PROPOSES TO EXPORT APPRICIONATELY TOP LUGG VARIOS OF MATERIAL FROM THIS STEE, ALL EXPOSAL STEE DE APPROVAL OF THIS PROJECT DOES NOT ALLEAN EXPOSAL STEE DE APPROVAL OF THIS PROJECT DOES NOT ALLEAN EXCESSION AND SALE OF THE MATERIAL ALL SUCH ACTIONS. RECILIFIE A SEPARATE CONDITIONAL USE PERMIT.

GRADING AND GEOTECHNICAL SPECIFICATIONS

 ALL CAUDIG SVALL BE DOSE MOCIF COSTRIATION AND TESTING BY A QUALIFIED ONL DIGINETIC ON COTTONICAL DIGINETIA MO, IF BRUINERS, BOTH A CHAIRTED ONL DIGINETIA ON CONTROLACE WITH DIGINETIA AND AN DIGINETIAN COLOROTAL ALL CANDAG MIST BE PREFINDED IN ACCORDANCE WITH APPLICABLE CITY CORDINACE AND THE RECORDINGATIONS AND SECURICATIONS SETTIMENT IN THE BOLS REPORT OR GEOLOGICAL/GEOTEDINICAL INVESTIGATION ENTITLED.

· GEOTECHOCCAL EVALUATION, SCREEKTO VALLEY DOUBLE TRACK PROJECT, SAN DEDO, CALFORNIA

PREPARTO RY BAYTO & MODER RC DATED OCTOBER 8, 2012

OCTOBERHOLD EVALUATION ADDITIONAL PLANTAGE PRODUCTS, SAN ORDER A

- CULTIONAL DATE DECIDENT 20, 2013 REPURED BY: HAVE B MODE, NO.

 2. ALL FEL MATERIAL SHALL BE COMPACTED TO A MINEMAN OF DOX OF THE MARRIAM DIST OPENTY AS DETERMINED BY THE WOST RECENT VERSION OF A.S.L.A. D-1537 OH AN APPROVED ALLEDANTH'S STRUMBAND. BY MYPORT IF OF AN APPROVED ALLEDANTH STRUMBAND BY THE WOST RECENT PORTS OF THE MARRIAM DIST DOCUMENT AND EXCEPTION DESIGN OF ASSILLE D-1537 OH AN APPROVED ALLEDANTH'S STRUMBAND. BY THE WOST RECENT VERSION OF ASSILLE D-1537 OH AN APPROVED ALLEDANTH'S STRUMBAND.
- A T. DE COMPLETION OF DE CHARGE COPTAINING STRONG.

 ALT DE COMPLETION OF DE CHARGE COPTAINING STRONG STRONG ON RIS PLAN, AN AS-GRADE SOLS REPORT, OR IF FEMANDA AS-GRADE SOLS AND CEDUCICA, REPORT RIL ES PROPARED IN ACCESSANCE WITH THE WOLS TERROR TO THE OTTO STAND STRONG THE PROPERTY OF THE COPTO-PROPERTY THE PROPERTY OF THE COPTO-PROPERTY OF THE COPT
- THESE CRADING PLANS HAVE BEEN REVENED BY THE UNDERSIGNED AND FOLNO TO BE IN CONTRIBUTION OF THE RECOGNISH OF THIS PROJECT AND SCOTTAND IN THE RETURNED GETTED-MICAL REPORT(S) PROPARED FOR THIS PROJECT.

| | OE 2637 | 6-30-15 | G.E. | |
|-----------|---------|-----------------|-----------|------|
| SICNATURE | HUMBER | EXPERATION DATE | RCE OR GE | DATE |

11-30-13 1484 SIGNATURE MANESR EXPRADON DATE CF.G. DATE

MINYO & MOORE (658) 676-1000 COMPANY HAVE PHONE NO.

4. FOR SOIL FILE SEE CITY RECORD 5-324430

IMPORTANT NOTICE

SECTION 4215 OF THE COMPONENT CODE RECLARES A DIG ALERY CONTINUATION NUMBER BE ISSUED BOFORE A "PERMIT TO EXCLAVATE" BILL SE VALID.

FOR YOUR DIG ALERT I.D. NAMEER, CALL UNDERGROUND SERVICE ALERT: TOLL FREE BIL, TWO (2) WORKING DAYS BEFORE YOU DIG.

CONTRACTOR'S NOTE

UNAUTHORIZED CHANGES & USES:

THE ENGINEER PREPARING THESE PLANS WILL NOT BE RESPONSIBLE FOR, OR LIABLE FOR, LIMAUTHORIZED CHANGES TO OR USES OF RECE PLANS, ALL CHANGES TO THE PLANS MUST BE IN WRITING AND MUST BE APPROVED BY THE PREPARER OF THESE PLANS.

BE APPROVED BY THE PREPAREN OF THESE PLANES.

CONSTRUCTION CONTRACTION AGESTS THAT IN ACCORDANCE WITH GENERALLY ACCEPTED CONSTRUCTION
PRACTICES, CONSTRUCTION CONTRACTOR WILL BE RECORRED TO ASSUME SOLE AND COMPLETE.
RESPONSIBILITY FOR AUG. STEE CONDITIONES DESIGN. THE COURSE OF CONSTRUCTION OF THE PROJECT,
INCLIDENT SHAPETY OF ALL PRESIDES AND PROPERTY: THAT THIS RESERVED SHALL BE MADE TO
APPLY CONTRACTOR THAT PROSESS TO CETTION, INCLIDENT, WILLD CITY OF SAM OEDD AND SAM
CONTRACTOR THAT PROSESS TO CETTION, INCLIDENT AND CHILD CITY OF SAM OEDD AND SAM
WITH THE PROPEDMANCE OF MERS TO THE PROPERTY. CONTRACTOR LIBERTY ACCORDING THE SECTION
METHOD TO THE SAM DEED AND SAM DEED UNITED PORT DESTRICT PROPERTY.

California Council of CMI Engineers & Land Burveyors

ABBREVIATIONS

| | AC . | ASPHALT COMENT CONCRETE | HEEC: | NOT IN CONTRACT |
|-----|--------|---------------------------------|------------|---------------------------------------|
| | ADA | AMERICANS WITH DISABILITIES ACT | MCID | NORTH COLORTY TRANSF DISTRICT |
| | ALLN | ALLMONDA | OC. | DM CENTER |
| | BLDC | BUR DBIG | OHE | OVERHEAD SLECTISC |
| - 1 | ERC | BEARNO | PCC | PORTLAND CIDAENT CONCRETE |
| | Ew . | BACK OF BALK | PR | PROPOSED |
| - | CONT | CONTINUOUS | PSI | POUNDS PER SOLIARE MICH |
| | C | CONSTRUCTION JOINT | RCP | REINFORCED CONCRETE PIPE |
| | CONSTR | CONSTRUCTION | ERCP | ELLIPTICAL REMFORCED CONCRETE PIPE |
| | a. | CONTERLINE | RET | RETAINING |
| | co: | O.FANOLFI | RT | BOIT |
| | ĎĨ. | DUCTLE ROM | š' | SCAUTH |
| | OWC | DRAYONG | SANOAG | SAN DECO ASSOCIATION OF COVERBBENTS |
| | DWY | DRIVEWAY | 50650 | SAN DECO RECIONAL STANDARD DRAWNCD |
| | E | EAST | SCH | SOUTH |
| | inc. | ELECTRICAL | 90 | STORM DRAIN |
| | D.EV | ELEVATION | SDWA | SDEWALK |
| | ETC | ETCETERA | 22 | STARRESS STEEL |
| | ĒW | EDGE OF WALK | 57 | STREET |
| | ĐΧ | DOSTORE | STA | STATION |
| | FO | FRESH CRACE | \$1D | STANCIARO |
| | Ŕ | FLOW LINE | SIL | SIED |
| | TIN . | FND+ED | SIEPP | STORM WATER POLLUTION PREVENTION PLAN |
| | FS | FINESH SURFACE | STER | SENER |
| | CALY | GALYANIZED | TC . | TOP OF CURSI |
| | HOPE | HEAR DEVISITY POLYETHILING | ño. | TELEPHONE |
| | HOWL | HEADWALL | TW | TOP OF WALL |
| | HOR | HORIZONTAL | ne ne | TYPICAL |
| | MED | NATURNATION | IXXE | UNDER-GROUND ELECTRIC |
| | ECR. | FREATON | VC. | WIREPED CLAY |
| | MAX | MAKSKIM | VERT | VERTICAL |
| | NH. | MANAGLE | ¥/ | MTH. |
| | LOI | VOCIAN | W CP | WATER POLILITION CONTROL PLAN |
| | MOD | MODIFIED | 6 1 | EDIT |
| | MEN. | MAES PER HOUR | WITH. | KATOR |
| | MTS. | METROPOLIAN TRANST SYSTEM | WANT. | MEST, MONDY MIZZH |
| | N | MORTH | 17 1700 | EAT MAIN ST. 21 |

MPROVEMENT AND GRADING PLANS FOR:

SORRENTO VALLEY DOUBLE TRACK

NOTES AND ABBREVIATIONS

| Cit | T 07 8 | 10 to 2000/09 7.33 to 25430 | | | |
|-------------------|----------|--------------------------------|--------|------|-----------------|
| - Kartin | | KER N/A | | | |
| National Services | | ATT OF E | 1 0-1 | JV2. | |
| 99000 | RK. | | _ | | |
| | <u> </u> | | _ | | 1909-6738 |
| | | | | | 100-473 |
| | T-1- | | \neg | | 208-1999 |
| 0-613 | | | | | Land Contractor |
| COMMICTOR | | 37519- 2 -D | | | |

| c | _ | | | _ | _ | |
|---|------|----------|---|-----|------|---|
| ŝ | | | | l | | |
| è | | | | | | |
| ; | | | | _ | _ | |
| Ĭ | | | | | | - |
| ļ | | | | | | |
| ż | [A] | 6.8.2014 | DON AN HOUSE WAS SENTEN PARTICLE LOS REVISIONS & CITY REVIEW COMMENTS | PCC | × | |
| 2 | | F.3.20U | MISUED FOR BED | | | |
| 2 | REV. | DATE | DESCRIPTION | | APP. | |

MULCAHY JOHNSON REECE SHIELDS JLY 3. 2013

PROJECT DESIGN CONSULTANTS





SORRENTO VALLEY DOUBLE TRACK NORTH & SOUTH PARKING LOT IMPROVEMENTS

market, for ___

NOTES AND ABBREVIATIONS

COULTUVE 134 OF 373 AS NOTED

DEALERS NO

I, LOCATE MATER SERVICE RESCATION CONNECTIONS OUT OF DRIVEWAYS.

2. ALL CONSECTIONS TO EXISTING WATER WARD ARE TO SE DONE BY THE CITY'S ALL CONSECTIONS TO DISTRIC WATER MANDS ARE TO REPORT BY DECITY'S DEPARTMENT FOR PROOF FLYS BELL BE CHANGED. IT IS THE CONTRACTOR'S RESPONSEDLY TO DOWNSHIN HE WATER FET COST AND THE DATE OF THE WATER FET COST AND THE DATE OF THE WATER FET ON ALLEST HE THE MAST BE PAIL THE CONTRACTOR TO SOFT THE CONTRACTOR TO ALLEST HE FLY CONTRACTOR TO SOFT THE CONTRACTOR TO DOWNS THE CONTRACTOR MAND AT THE CONSECUTION FOR THE CONTRACTOR TO DOWNS THE CONTRACTOR MAND AT THE CONTRACTOR FOR THE CONTRACTOR TO DOWNS THE CONTRACTOR TH "STRAIGHT-AN" CONNECTION WITHOUT USING MORE THAN 10 LINEAL FEET OF

| | C031 | TYPE OF CONNECTION | [See] |
|------------|----------|-------------------------|------------------|
| ITEM NO.1: | \$254.00 | 2" WET TAP - IRRIGATION | |
| | | | $\neg \neg \neg$ |

THE CITY'S PUBLIC LITELTY DEPARTMENT HAS NOT FORMALLY REVENUED THE PLANS WHO ESTABLISHED THE COST FOR THE WATER CONDECTION ABOVE NOT THE CASTS.
THAT THIS FIT. WOULD BE VALID. ACCORDINGLY, THE CITY RESERVES THE RIGHT TO
AGUIST THIS FIT. WOULD SEE VALID. ACCORDINGLY, THE CITY RESERVES THE RIGHT TO
AGUIST THIS FIT. BY THE PER ITS CURRENT FIT. SOMEDIAL AT THE TIME THE WORK IS PERFURSION. THE CONTRACTOR SHALL COORDINATE WITH THE APPROPRIATE CITY STAFF FOR FINAL PAYMENT OF THIS FIE AND SCHEDILING CITY FORCES TO MAKE THE

CONTRACTOR TO SET SADDLE/TAPPING SLEVE AND CORPORATION STOP/TAPPING VALVE FOR ALL NET TAPS APPROVAL BY THE SAUTDONN COMMITTEE OF REQUERT FOR ALL NAMED PREMISE IS NOW LARCED, SUPEDION RODGE PERSON IS BETWEEN MOVEMBER I TAL APPR. 1 OF THE FOLLOWING TEAR, WHEN MATER DOLLAND IS SHOWN AS A STORY OF THE PROPERTY OF THE PROBLEMS IN THE PROPERTY OF THE PROPERTY OF THE PROPERTY OF THE PROBLEMS IN THE PROPERTY OF THE PROPERTY OF THE PROPERTY OF THE PROBLEMS IN THE PROPERTY OF THE PROPERTY OF THE PROPERTY OF THE PROBLEMS IN THE PROPERTY OF THE PROPERTY OF THE PROPERTY OF THE PROBLEMS IN THE PROPERTY OF THE PROPERTY OF THE PROPERTY OF THE PROBLEMS IN THE PROPERTY OF THE PROPERTY OF THE PROPERTY OF THE PROBLEMS IN THE PROPERTY OF THE PROPERTY OF THE PROPERTY OF THE PROBLEMS IN THE PROPERTY OF THE PROPERTY OF THE PROPERTY OF THE PROBLEMS IN THE PROPERTY OF THE PROPERTY OF THE PROPERTY OF THE PROBLEMS IN THE PROPERTY OF THE PROPERTY OF THE PROPERTY OF THE PROBLEMS IN THE PROPERTY OF THE PROPERTY OF THE PROPERTY OF THE PROBLEMS IN THE PROPERTY OF THE PROPERTY OF THE PROPERTY OF THE PROBLEMS IN THE PROPERTY OF THE PROPERTY OF THE PROPERTY OF THE PROBLEMS IN THE PROPERTY OF THE PROPERTY OF THE PROPERTY OF THE PROBLEMS IN THE PROPERTY OF THE PROPERTY OF THE PROPERTY OF THE PROBLEMS IN THE PROPERTY OF THE PROPERTY OF THE PROPERTY OF THE PROBLEMS IN THE PROPERTY OF THE PRO

- 3. PROVIDED BATER FOR THIS DEVILOPABNI IS DEPODENT UPON PROR CONSTRUCTION OF CORTAIN MATER FACURES IN PROVIDED A PROPERTY OF CORTAIN MATER FACURES IN PROVIDED AND PROVIDED REPORT OF THE PROPERTY OF THE THIS PROPERTY OF THE THIS PROPERTY OF THE STRUCK CORTAIN OF THE STRUC MYLARS FOR THIS DEVELOPMENT, THEIR DEVELOPMENTS WATER FACULTIES ARE
 DEPENDENT UPON THE COMPLETION AND ACCEPTANCE OF THE FOLLIDING
 APPROVED WATER FACULTIES: (SORRENTO VALLEY ROAD 12" WATER MAIN
- 4. ALL VALVES MILL BE FLANCID TO CROSSES AND TIESL ONLY CATE VALVES SHALL BE USED IN THE HYDRANT RESTALLABORS. ALL SWEED DUTLIE, AND CRAY CAST PRON PPL, HITMORY, VALVES AND APPARTEMANCES SHALL BE COATED WITH A CHELICITIC COATING: A LIQUID EPPOY COATING SYSTEM PUR AMICA C-210 AT 24
 NULS INDICADAL DRY FILM THICKNESS (MOFT), OR A COLD APPLIED. THREE PART SYSTEM PETROLEUM BAX TAPE PER ANNA G-217. OR A 100% POLYURETHAME COATING OF 24 MILS MOFT SUITABLE FOR BURSED USE.
- 5. ALL PROPOSED WATER FACULTY RETALLATIONS SHALL BE CONSTRUCTED WITH MATERIALS DARROWN'S LISTED IN THE WORST CARSON FROM O'F HE CITY O'F SAM DECO WATER STUTINGS DEPARTMENT APPROVED MATERIALS LIST AS PROTOSCOCO AN THE STANDARD SPECIFICATION FOR PROLE PROPOSIONISTICS, DECORPORATION, RECORD REVORMS WILLIES BUT IS NOT LIMITED TO THE REQUIREMENT FOR POLYMER CONCRETE WATER METER BOXES INSTEAD OF THE STANDARD PRICAST WATER WETER ROOFS
- 8. ALL HORIZONTAL AND VERTICAL SEPARATION DIMENSIONS SHOWN BETWEEN WATER AND SEMEN MANS SHALL BE MEASURED FROM THE MEARIST EDGE OF EACH PPELINE STATE OF CALFORNIA, DEPARTMENT OF MEALTH STRYCES, MASIC SEPARADON STANDARDS, INCOLAN SEPARATION DETRECT WATER AND STIER IANG SHALL BE 10 FOOT HORIZONTAL AND I FOOT VERTICAL
- 7. THE INSTALLATION OF ALL NEW WATER SERVICES MUST COMPLY WITH ALL CITY STANDARDS INCLUDING THE CITY OF SAN DIEDD SUPPLEMENT, 2010 UPDATE

GROUND WATER DISCHARGE NOTES

DESCRIPTION

E ALL CROCKED WATER EXTRACTION AND SWEAR MASTE DISCURROFS TO T. AL CHOUND WATER CHINACHIM AND SINGAN WASTE COSCIONALS TO SURFACE WATERS NOT RESULTARY TO THE SAN DEGO BAY ARE PROVINCIEND UNTIL IT CAN BE DEVIOUSTRATED THAT THE OWNER HAS APPLED AND OBTAINED AUTHORIZATION FROM THE STATE OF CALFORNIA MA AN OFFICIAL "DIROCLIEDIT LETTER" FROM THE REGIONAL MATER QUALITY CONTROL BOARD IN ACCORDANCE WITH THE LETTING, PROVISIONS AND CONDITIONS OF STATE ORDER NO RE-2008-0002 MPDES CACRIPOCO.

2. THE ESTIMATED MAXIMUM DESCHARGE RATES MUST NOT EXCEED THE LIMITS SET IN THE OFFICIAL "EMPOLLMENT LETTER" FROM THE RESIDUAL BOARD UNLESS PRIOR NOTIFICATION AND SUBSEQUENT AUTHORIZATION HAS BEEN OBTAINED, AND DISCHARGE OPERATIONS MODIFIED TO ACCOMMODATE THE MOREASED RATES.

MINIMUM POST-CONSTRUCTION MAINTENANCE PLAN

- AT THE COMPLETION OF THE WORK SHOWN, THE FOLLDWING PLAN SHALL BE FOLLOWED TO DISIRE WATER QUALITY CONTROL IS MAINTAINED FOR THE LIFE OF THE PROJECT!
- 1. STABILIZATION: ALL PLANTED SLOPES AND OTHER VEGETATED AREAS SHALL BE INSPECTED PRIOR TO OCTOBER 1 OF EACH TEAN AND AFTER MARKE RUNFALL EVENTS (WORE THAN IS MICH) AND REPARED AND REPLANTED AS MEEDED UNITE. A NOTICE OF TERMINATION (NOT) IS FILED.
- 2. STRUCTURAL PRACTICES: DESETING BASINS, DIVERSION DITCHES, DOMINGRAMS, BRETS, OUTLET PROTECTION MEASURES, AND OTHER PERSONNERS TO LET QUALITY AND SEDMENT AND ERROSON CRITICALS SHALL BE INSPECTED PROOF TO OCCORDE IST OF EACH TOLAN MON ATTER MADOR RAWFALL TOUTIS (DICER TOMAY), MYON, ETAPARS AND REPLACEMENTS SHALL MADE AS NEEDED AND RECORDED IN THE MAINTENANCE LOG IN PERPETUTY.
- 3. OPERATION AND MAINTENANCE, FUNDING, POST—CONSTRUCTION MANAGEMENT MEASURES ARE THE RESPONSIBILITY OF THE DEVELOPER UNTIL THE TRANSFER OF RESPECTIVE SITES TO HOME BUILDERS, MORNOUAL OWNERS, HOMEDWIRENS ASSOCIATIONS, SCHOOL DISTRICTS, OR LOCAL AGENCIES AND/OR CONFIDENTS AT THAT THE, THE NEW DIMERS SHALL ASSIANE RESPONSIBILITY FOR THEIR RESPECTIVE PORTIONS OF THE DEVELOPMENT.

PERMANENT POST-CONSTRUCTION BMP NOTES

- I, OPERATION AND MAINTENANCE SHALL BE SECURED BY AN EXECUTED AND RECORDED STORM MATER MAINTENANCE CONTROL MAINTENANCE ACREEMENT (SIMPCMA), OR ANDTHER MECHANISM APPROVED BY THE OWNER, THAT ASSURES ALL PERMANENT BUP'S WILL BE MAINTAINED IN PERPETUITY, POR THE LAND DEVELOPMENT MANUAL, STORM
- 2. PERMANENT POST CONSTRUCTION BMP DEVICES SHOWN ON PLAN SHALL HOT BE MOVED OR MODIFIED WITHOUT THE APPROVAL OF THE DIBBER AND THE INCIDIES OF MORE.

EROSION AND SEDIMENT CONTROL NOTES

TEMPORARY EROSON/SEDIMENT CONTROL, PROOF TO COMPLETION OF FINAL IMPROVEMENTS, SHALL BE PERFORMED BY THE

- 1. ALL REDUREDIENTS OF THE CITY OF SAN DEED "LAND DEVELOPMENT WANUAL STORM WATER STANDARDS" WAST BE INCORPORATED INTO THE DESCH AND CONSTRUCTION OF THE PROPOSED GRADING/IMPROVENIOUS CONSISTENT WITH THE APPROVED Storm water pollution previous plan (STIPPP) and/or water pollution control plan (Impor) for construction level BUP'S AND FOR PERMANENT POST CONSTRUCTION DISABILITY CONTROL PERMANENT BUP'S, THE WATER QUALITY SECONCAL REPORT (WOTR) IF APPLICABLE.
- 2. FOR STORM DRAIN HILET, PROVIDE A CRAYEL BAG SELT BASIN MMEDIATELY UPSTREAM. OF RELET AS INDICATED ON DETAILS.
- 3. FOR INLETS LOCATED AT SUMPS ASJACENT TO TOP OF SLOPES, DIE CONTRACTOR. SHALL CHSURE THAT MATER GRANGING TO THE SUMP IS DIRECTED BYTO THE MLET AND THAT A MOMENT OF 1.00 FREEDOARD EXISTS AND IS MANITARED ABOVE DIE TOP OF THE MLET. IF FINEBOARD IS NOT PROVIDED BY GRADING SHOWN ON THESE PLANS, THE CONTRACTOR SHALL PROVIDE IT WAS TEMPORARY MEASURES IE GRAVEL BAGS OR DIKES
- A. THE CONTRACTOR OR QUALIFIED PERSON SHALL BE RESPONSIBLE FOR CLEARUP OF SILT. AND NUO ON ABJACENT STREET(S) DUE
- IS THE CONTRACTOR OR QUALIFIED PERSON SHALL CHECK AND MAINTAIN ALL LINED AND LINUARD INTOHES AFTER EACH RAINFAIL.
- & THE CONTRACTOR SHALL REMOVE SILT AND DEBRIS AFTER EACH MAJOR RANFALL
- 7. COMPRENT AND WORKERS FOR EMERCINET WORK SHALL BE MADE AVAILABLE AT ALL TIMES. DURING THE RAWY SEASON, ALL RECESSANT MAINDAMS SHALL BE STOOGLED ON STE AT CONVENIENT LOCATIONS TO FADULTAIT RAPID CONSTRUCTION OF TRANSPORT OF EXECUTIVE WHICH IS MADICALLY.
- A DE CONTRACTOR SHALL RESTORE ALL EROSKIN/SEDMENT CONTROL DEVICES TO WORKING DESER TO THE SATISFACTION OF THE CHONEER OF RECORD AFTER EACH RUN-OFF PREDUCING RANFALL
- , g. the contractor shall install additional croscon/sedment control neasures as may be required by the encomedr of record due to uncompleted cracking operations or difference cricalistances, much hay ares.
- ID. THE CONTRACTOR SHALL BE RESPONSIBLE AND SHALL TAKE NEXESSARY PRECAUTIONS. TO PREVENT PUBLIC TRESPASS ONTO AREAS WERE SPECIALD MATERS CREATE A HAZARDOUS CONDITION.
- 11, ALL EROSON/SEDMENT CONTROL WEASJRES PROVIDED PER THE APPROVED CRADING PLAN. SHALL BE INCORPORATED HEREON.
 ALL EROSON/SEDMENT CONTROL FOR INTERNI CONDITIONS. SHALL BE DONE TO THE SATISFACTION OF THE COMER AND ENGINEER OF
- 12. GRADED APEAS ARCAND THE PROJECT PERMETER MAST DRAW AWAY FROM THE FACE OF THE SLOPE AT THE CONCLUSION OF EACH ROCKING DAY.
- 13. ALL REMOVABLE PROTECTIVE DEVICES SHOWN SHALL BE IN PLACE AT THE END OF EACH WORKING DAY WHEN RAIN IS IMMOBILE.
- . THE CONTRACTOR SHALL DIKY GRADE, INCLUDING CLEARING AND GRUBBING FOR THE AREAS FOR WHICH THE CONTRACTOR OR QUALIFIED PERSON CAN PROVIDE DROSON/SEDIMENT CONTROL MEASURES.
- 15. THE CONTRACTOR SHALL ARRANCE FOR WEEDLY MEETINGS DURING OCTOBER 1ST TO APRIL MITH FOR PROJECT TEAM (DENERAL CONTRACTOR, QUALIFIES PERSON, ESCISION CONTROL SUCCONTRACTOR & ANY, ENGMERY OF WORK, AND CHINCE/DEVELOPER) TO EVALUATE THE ACCOUNTY OF THE EROSCON/SEDANDIC CONTROL MEASURES AND OTHER RELATED CONSTRUCTION ACTIVITIES.

STREET LICHT NOTES

- I. CONTRACTOR ACTIVILING THE STREET LICHTHIN DISTRIBUTION STSTEM SHALL HISTOY RECOTY FRED DIGITALIN, AT (ISSE) ACTI-JOSO A MIRBOUN OF BRIEZ (3) BAIS TROOK TO STARTING OF WORK FOR APPROVAL OF SCHOOLT LOCATIONS AND RECOMPLIBERTS.
- IL CONTRACTOR SHALL NOWY THAT ALL EMET LINES ARE ACTIVISED AND SHALL NOTITY THE CITY FELD CHOMESE, AT (1906) 027–2200, A MANDALM OF FOUR (4) NEXES AFTER FAMA. DISCUSSED, SUSPECTION.
- A MATCHAL ELECTRIC CODE (MEX.) BASE COLOR COOKS SHALL HE USED FOR ELECTRIC HORSE.
- A THE MITTORISM PRINCE SHOULD SHOW ALL OF THE EXISTING MICH PROPOSED STREET LIGHTS, PLLL BOXES AND SERVICE PORTS IN THE MICHEST OF THE PROJECT AND.
- S STREET LANT SCHOOLS

| MOST VOIT | STATE MARK | WICHON REPORTS | STREET SEE | THE OF HOME | ACLE Dec |
|-----------|-------------------------|---------------------|-----------------|----------------------|-------------|
| 1 | SUMMERTED VALLEY ROLD | ALO SHE LASSIS" | 美37 塩灰 | TEST MOLETICN (N) | DIFF 13 |
| 2 | RUMENTO WILLEY ROAD | M/O 516, US70.68" | ESI AZ | 165W MOLICITION (NO | TAPE 19 |
| J | SCHOOLSETD VALLEY ROAD | #/0 S/E 141.E5 | E37 SE | HEST MOUCHEM (N) | TIPE IS |
| • | SCHOOL MATTER MOVE | \$/0 514L 274.95 | EST 90E | HASTE PROJECTION (N) | DEE 18 |
| 3 | SCHOOL VILLEY ROAD | \$/0 \$40, \$70.57 | #31 #X | HESTE MOURTHON (N) | DEE 13 |
| | SOMEOND WILLEY ROAD | 5/0 S16, 808.16 | बडा ऋर | INSTRUMENTAL (N) | THE IS |
| , | SOMEONTO WILLEY ROAD | 2/0 SIG BALE?" | 837 93 | HERR MOLICINES (N) | ner is |
| • | REPREDITO WILLEY ROAD | 1/0 S10, 79E.05 | most wife | MEST MOLECTION (N) | THIS IS |
| • | BONNESHTO WALLEY MOAD | 8/D 596, 811.65 | MEST MAK | HEST MOUCTON (NO | THE 13 |
| 10 | SCHOOL LITTING CLACKEDS | \$/0 DE 1,07107 | ब्दा अर | HEST MELLETICH (NC) | गसर ।३ |
| 11 | SCORPORTO VILLEY RISKS | \$/0 510, 1,125.62" | #257 SEXE | HESW RELICTION (NO | DIPE (3 |
| 12 | EDROCHTO WILLEY ROAD | \$/7 SNE (30E46' | ■E37 SRE | HEST PROUCTION OU | DEE 13 |

LOCATION SETTEMATE FOR HEL-SCOOK SITEST LEWIS APPROPRIATE DISTUNCE FROM CONTINUES OF MEASURE COCKES STREET I THE OF BORK HEW MICH LEGISLES (V), HIS RELOCATE (N)

- A CONTRACTOR DAME REPAIR AND/OR REPAIR ALL EXISTING EMPTY LIGHTS TO "AS ALLY" CONCERN AND TO THE SUBSECTION OF THE CITY DECREDE ALL DESTING LIGHTS SHALL BE MICEPED TO "FULL CUT OFF" AS REQUIRED FOR CITY DECREA
- A STREET LIGHT LIABOURES SHALL BE MEN PRESSURE SOOMS MAKEN (MPS) HETS B CESTRIBUTION AND FILL CUT-COT CONTROL COTTONS OF HE 35-MEE AMORDS OF ME PALLOMEN CONTROLING, LOR PRESSURE STOOMS WHEN THE STAND SHALL BE VISED HAVEN FOR 55-MEE AMORDS OF ME AMORDS HE STANDARD CUT COUNCE, 265-ME ADOPTED HAT AS LIFE AMORDS THE STANDARD THE STREAM TO
- B. STREET LIGHT STANDARDS SHALL BE OTHER TIPE IS STEEL, ANCHOR BASE CONDITION (ARI), OR DREET BURBL CONDITION (DR.), AND SHALL CONFIDENT OFF STANDARD DIMENS, 505–104.
- C. NO-ROCK EDEET LENTING SHALL BE SHALED IN ACCORDANCE WITH ME CITY OF SAM DEDO STREET DESCRI MANUAL, ST LIGHTNE SCHRON (LT), PC. IN AND CITY COUNCE POLICY 200-TB (ACOPTED NAT JC, TRICE, ANDREED JANUARY TO, 2000).
- DEPALLEMENT, AND SETUL OPHIGHTAL CHIEF LETTED FOR DO MAIL SE ROLLED SE A SPECIAL COURSE LEMPING ASSOCIATION CONTROL OF MAINTENANCE ASSOCIATION CONTROL OF SHALL SE CONTROL SE AN ALL ASSOCIATION FOR THE SETUL LEMPING ASSOCIATION FOR THE SETUL LEM
- IL ALL PRINCE EDICT LEND SHILL MAK SEPARAT SERVICE POINT AND SHILL NOT BE CONNECTED TO THE CITY CHICAGO.
- F. ANY PRINCE STREET LIGHTS SHOWN ON TRESE PLANS AND FOR INFORMATION ONLY, PROPOSED PRINCE STREET LIGHTS SHALL BE POSMITTED AND RESPONSE LINEAR A SEPARATE ELECTRICAL PRINCE.

KOTE: AND SALL CONTACT AND COORDINATE WITH THE CITY FEED DEGREER CONTROL TO SERVED AND THE CONTROL THE TEXT LIGHTS OF CONTROL TO CRETANDE A PROPOSEDATE CONDUCTIONS, AND POINT OF CONDUCTIONS, AND POINT OF CONDUCTIONS, AND POINT OF CONDUCTIONS, AND POINT OF CONDUCTIONS AND POINT OF CONTROL THE STREET, AND THEM AND LANT REPROVIEDING FOR CITY STANDARDS AND TO THE SATISFACTION OF THE CITY STANDARDS AND TO THE CONTROL THE CONTRO

IMPROVEMENT AND GRADING PLANS FOR

SORRENTO VALLEY DOUBLE TRACK

WATER NOTES

| CTT | Y OF | SAM DIEGO, CALE EAST SHOOT STATE SOT 3 of 18 cents | PO HINTA | | 1.55 M2 74430 |
|-----------|----------|--|-------------|----------|------------------------------|
| - FOR 617 | | | jax(| | tim R/A |
| NAME AND | | - Spinores | P-X | Marie 1 | |
| (100) | E | | | | |
| | ! | | ١ | ! | 1909-4759 W 11 STATE W 25 |
| | | | | | |
| | I | | 1 | | 258-1999 |
| 0-947 | | | 1 | I | Light Contract 10 |

--

18. FOR MORE METICATION ON BUTH TEMPORARY CONSTRUCTION AND PERMANENT POST CONSTRUCTION STORM MATER QUALITY

| <u>~~~</u> | <u>~~~~</u> | | J | |
|--------------------|----------------------------|----------|---|--|
| MULCAHY JOHNSON | PROJECT DESIGN CONSULTANTS | (SANDYB) | | |

APPROVED:

SORRENTO VALLEY DOUBLE TRACK NORTH & SOUTH PARKING LOT IMPROVEMENTS

WATER NOTES

SVDT-CO3 1 135 OF 373 SEALE AS NOTED

CONTRACT NO

37519- 3-D

| | | | | - |
|--------|--|-----|---|---|
| | | | | |
| | | | | |
| | | | | - |
| | | | | |
| 62014 | DON JA HERTH AND SOUTH PARSONS LEST MENCHAND & CITY REVER COMMENTS | FOC | | |
| 1 2013 | MENTO FOR BO | _ | _ | |

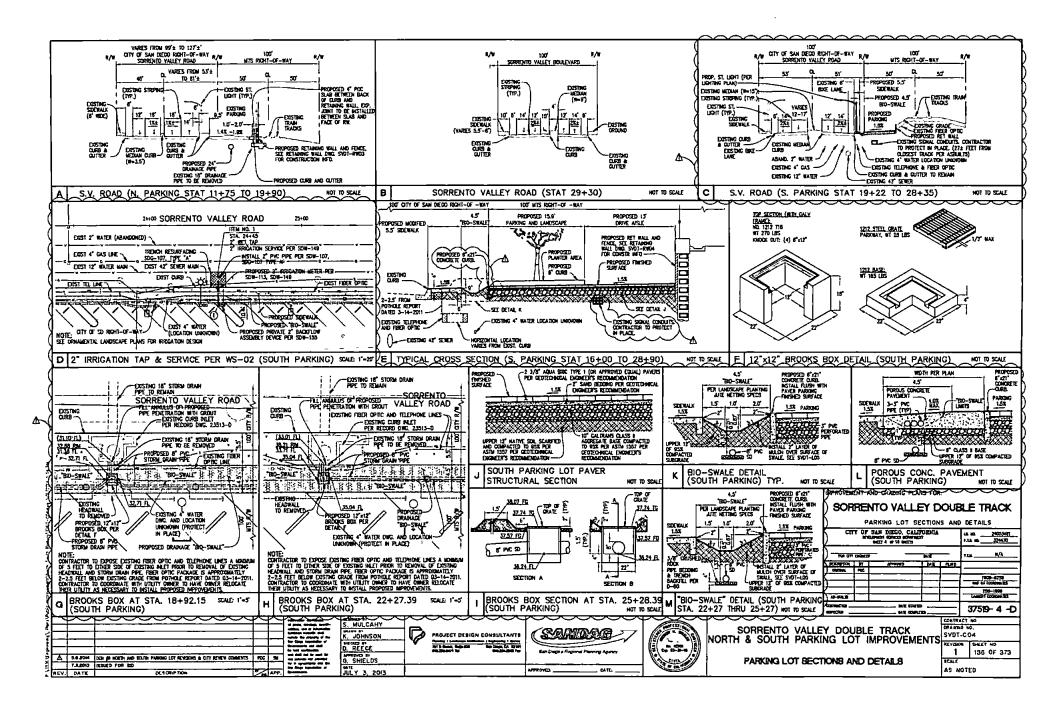
| | | S. MULCAHY |
|------|---|---------------------|
| 1 | | K. JOHNSON |
| ╁╌╁╌ | | D. REECE |
| FX S | ======================================= | G. SHIELDS |
| 1000 | | MIE JULY 3, 2013 |

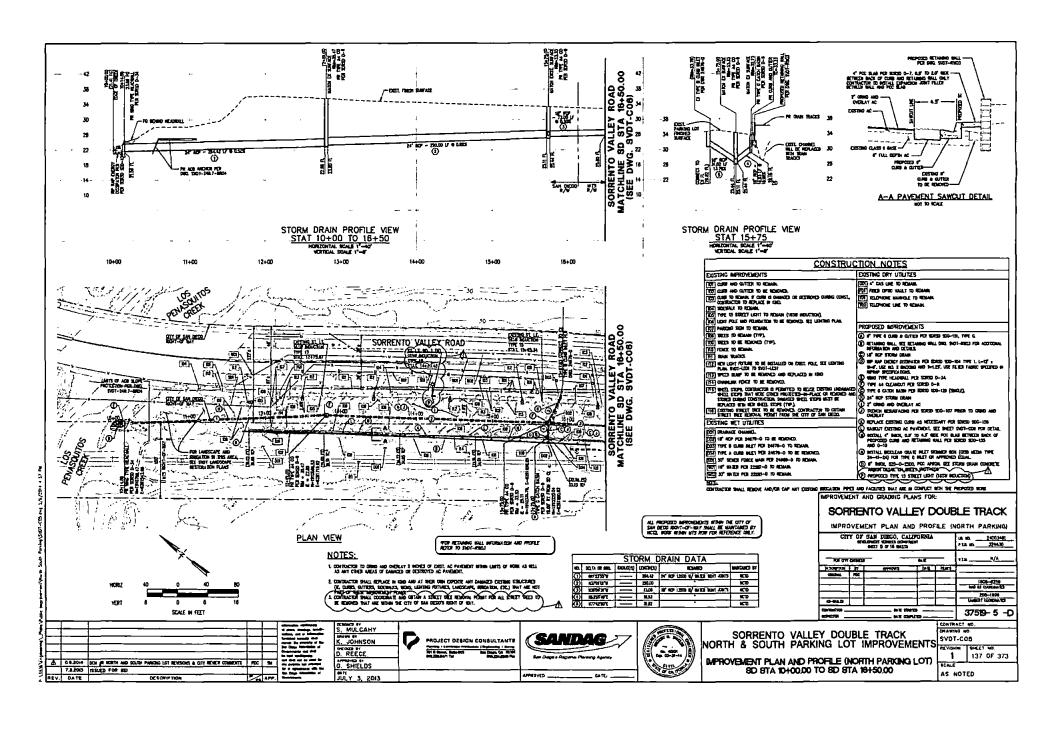
PROJECT DESIGN CONSULTANTS

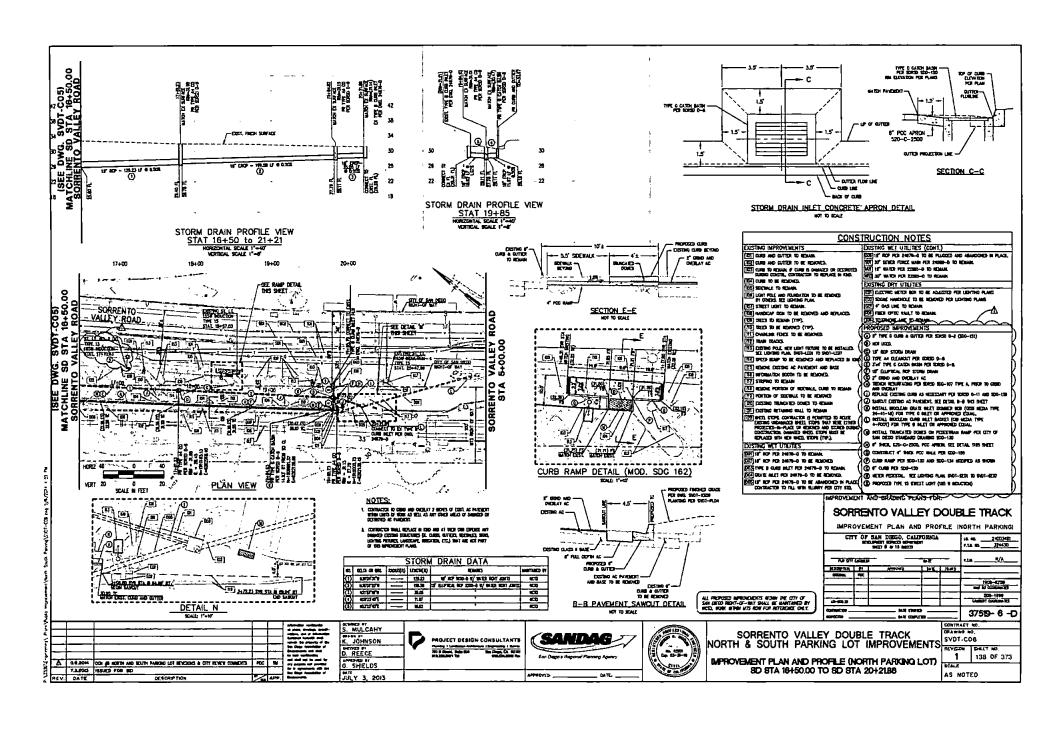


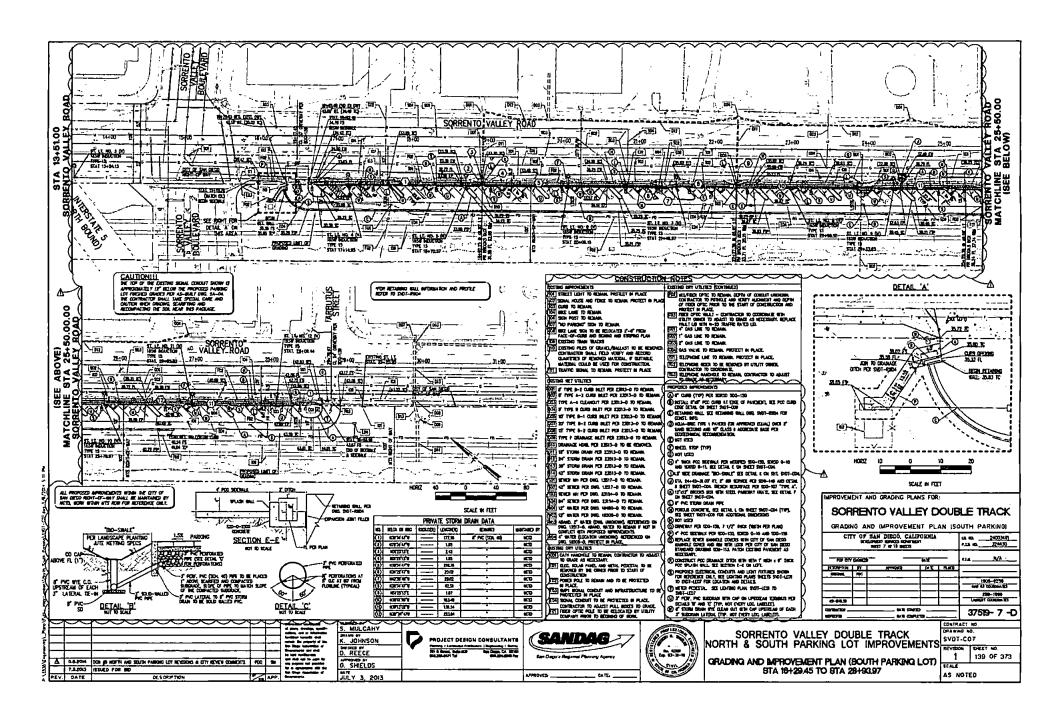
0.03 CATE

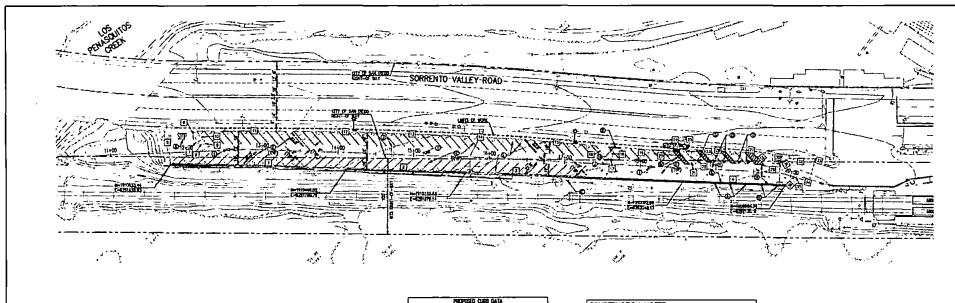
◮

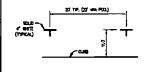




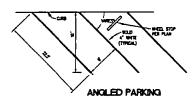








PARALLEL PARKING



TYPICAL PARKING STRIPING DETAILS

PARCING LOT STRENG SHALL BE PARALLEL TO STRENG OF ACAMERY SPACE.
 ANGE VARIES RETREIN EN DESRESS AND 49 DECRESS CLE TO ALCAMENT OF CARR.

| | | | PACPOSE | O CURS D | ÀYA | | | | |
|-----|--|-----------|---|-----------|--------------------------|--|--|--|--|
| | E | ROEL | remain) | 120001(1) | 101403 | | | | |
| П | | THE ST | 10728.00 | 723 | I, Last & Grass 9 studio | | | | |
| 团 | | | | 157.5 | | | | | |
| Ш | _ | SUN'T | | 1577) | | | | | |
| ψį | | स्यम् | 11000.00 | 120 | | | | | |
| | OTE: COMORTÉ FOI PROPOSTO CARCO SIVAL DE QUES ESD-O-2000 | | | | | | | | |
| ς, | ~~~~~~ | | | | | | | | |
| - 1 | L., | | | C CURE D | | | | | |
| | = | | C MONE | | REMARKS | | | | |
| | H | | | U.S. | | | | | |
| - 1 | Н | | 100 | | | | | | |
| | ш | 1000 | | - 44 | | | | | |
| | 垭 | 2411(4) | 18 | 611 | | | | | |
| | 딕 | | | 10,71 | | | | | |
| | 4 | 100 | += | 1 22 | | | | | |
| | Νŧ | D Str | | 1 60 | · | | | | |
| | 13 | | <u> </u> | 100.00 | | | | | |
| | 7 | LYDY | | 194 | | | | | |
| | 4 | 4000 | ᠳᠼ | | | | | | |
| | H | 200 | - 1 - 25 | 10 | | | | | |
| | 1 | 37/51 | = | MAIL | | | | | |
| | .1 | PINO | = | 19,78 | | | | | |
| | \mathcal{I}_{i} | -10/4 | 13 | 14 | | | | | |
| | R | PIRM | | - 12 | | | | | |
| | н | 1000 | 4= | 1 55 | | | | | |
| | ы | March 187 | | 14 | | | | | |
| - 1 | П | LEW OF |] | AH | | | | | |
| - 1 | Н | 4711 | 4= | 1111 | | | | | |
| | В | 2000 | += | 15 | | | | | |
| - 3 | М | -3220 | 4-16 | 1 100 | | | | | |
| - | Ш | | | 1 13 | | | | | |
| - 1 | Ш | | | | | | | | |
| - 1 | Ų. | THE WA | | 1-1/4 | | | | | |
| - 3 | ä | | 100 | | | | | | |
| - 1 | М | | | 139 | | | | | |
| | | | | | | | | | |

CONSTRUCTION NOTES

- (A) NETTAL 15 MINUTE PARROLD SEN MELNEYD ON MELALANAY POET PER SECTO SEN-45. (D) NETTALL BANDAD WAN POET, PARROLD SEN MELALANAY POET PER SECTO 10-48.
- (C) NOTAL MUNICIPALIZA PARIORS SON MOLARED ON FORCE.
- (5) GLOCKE COURSE PARTIES STALL FOR ENEX STA-417 (I) CHACCINAL PROFESSIO STALL FOR THYCOM PARCING SERVING DETAIL DRIS SHEET
- O PHINLE PHROSE STALL POR TOPICAL PARCHIC STRENG SELAL THE SHEET
- D SELVIT CHECK OND WHILL LOW IT REWARE SAMEDIC ZITTE
- (A) NETALL BATE CUES PART FOR SAIGNS WAN POOL PARCED STALLS (I) POTALL THREE IN SPITE WHEN PID CALTRAS STANDARD PAR AND
- (A) DETAIL WHILE STEPPED PART ONLY SPEED GARP.
- (C) BETTALL WATER STOP PROFESSION MARRIED PAR CALIFOLD STUDIED DIC. LONG
- © LEG WE WOODS WET RIDAR WALLS DID RAIE

 D. RELL RAIE EN WOODS WET RIDAR WALLS DID RELEASE HOW AND AN EAST OFFI CONTRICTOR OFFICE AND LOAD WILL BE WON'THE AN EAS AND THE CONTRICTOR OFFICE AND LOAD WALLES DID WON'T HE WAN

| EXISTING PARGI | G TABLE |
|-------------------|---------|
| HIDDE | 3 |
| DERM SUBI C |) |
| OR STATE BASE DAY | 1 |

1224

| PROPOSED PARKE | Ten o |
|-----------------|-------|
| INCL.V | 3 |
| S OFFE PARTY | |
| MAY NOO! PARCHE | - 3 |
| ENGINET. | 1 |
| | |

ALL PROPERTY IMPROVIDENTS REPRES THE CITY OF LAN DECCH RESIGNATION THAT SHALL HE WANTERED BY HCID, HOTEL WERE MYS ROW FOR REPORTED CALL.



IMPROVEMENT AND GRADING PLANS FOR:

SORRENTO VALLEY DOUBLE TRACK

STRIPING, SIGNAGE AND HORIZONTAL CONTROL PLAN

| ¢n | T 07 | HAN DIEGO, CA | ALIFOENIA PREM | | 14 ca 2403491 Fit ca 274430 |
|---------------|-------|--|-------------------|-------|--------------------------------|
| FGF 1817 | berg. | | W.F. | _ | NIMK/A |
| DUST SHE THAN | 7 | Spanners, Spanne | JAIL | TIME. | |
| GEC PARK | PK. | | | | |
| _ | | | | | 1005-6230 |
| | | | | | in it comments |
| | | | | | 200-1090 |
| 49-94.5 | | | | | Value (1000) |
| (3/34/TB | | MR ET | WID | | 37519- 8 -D |

| | | | 1 | 1 1 |
|------|----------|--|-----|------|
| | | | | |
| | | | | |
| | | | | |
| | | | | |
| Δ | 0.6.2014 | DON TO NOW, IN SOME SOUTH SANGOND FOR MEACHING IN CITY MEACH COMMENTS. | PC: | 7 |
| | 7.3.200 | HERWED FOR BED | | |
| REV. | DATE | DESCRIPTION | 72 | APP. |

| _ | |
|---|------------------------|
| | |
| | |
| - | |
| _ | |
| | Der Diese Ausenties af |
| _ | |
| - | |
| _ | |
| | |

| S. MULCAHY | |
|--------------|------------|
| K. JOHNSON |] [2 |
| D. REECE |] v |
| G. SHIELDS | 7 |
| JULY 3, 2013 | |

PROJECT DESION CONSULTANTS

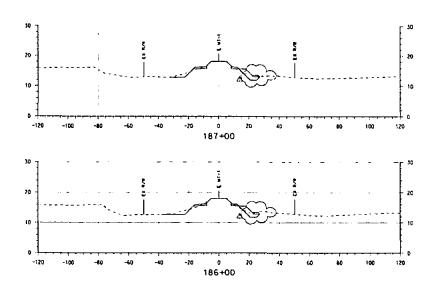


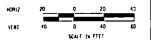


SORRENTO VALLEY DOUBLE TRACK NORTH & SOUTH PARKING LOT IMPROVEMENT:

STRIPING, SIGNAGE AND HORIZONTAL CONTROL PLAN (NORTH PARKING LOT)

| _ | | | | | | |
|----|-------------|------------|--|--|--|--|
| | CONTRACT | MD | | | | |
| | DRAWING NO. | | | | | |
| e | SVDT-CO | 98 | | | | |
| J | NE AREIGN | SHEET NO. | | | | |
| . | 1 | 140 OF 373 | | | | |
| ٠. | SCALE | | | | | |
| | AS NOTED | | | | | |
| | | | | | | |





| | 6/11/2014 | DCu +4.1 REMOVE MCH-HAZARDOUR WASTE SOIL TO LAMOFFILE | | | big-makes contained argum process grade common process pro- cessor between pro- recall the property of the feet they described for they described |
|------|-----------|---|----------|------|---|
| = | 1/3/2013 | CONFORMED 455UED FOR BID | \vdash | | |
| REV. | DATE | | 12 | APP. | - |

| | ELSIBRE OT |
|--|--------------------|
| | (mass (r) Us |
| | THETEER BH |
| | APPROVED BY RM |
| | JATE JAULY 3, 2013 |

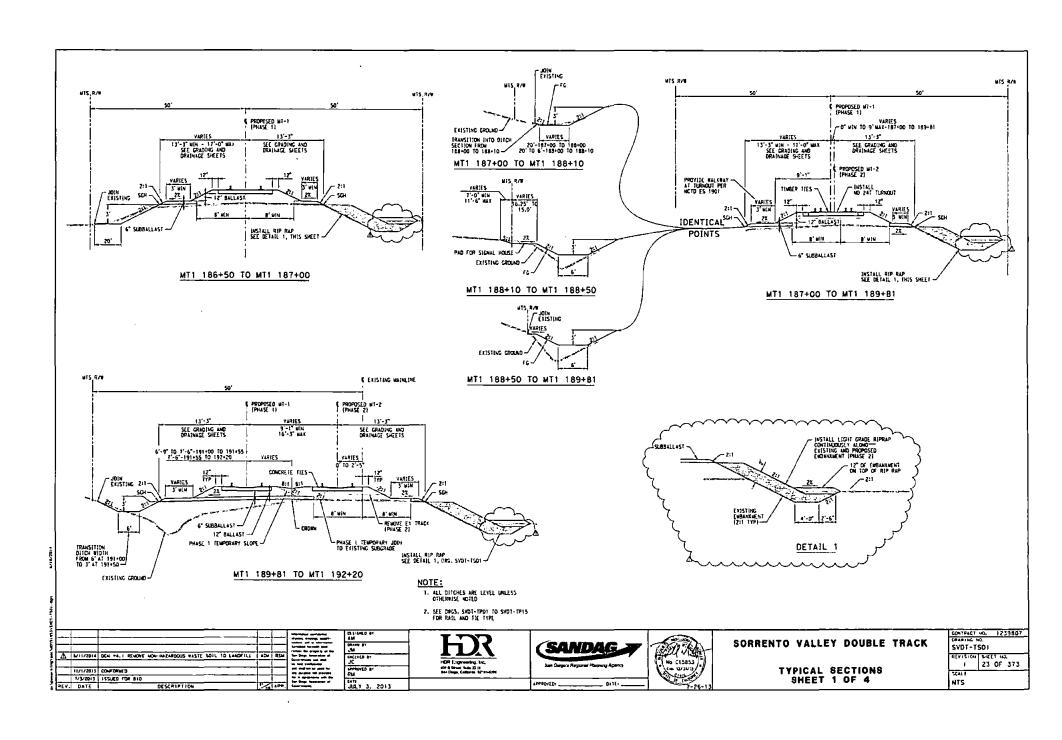


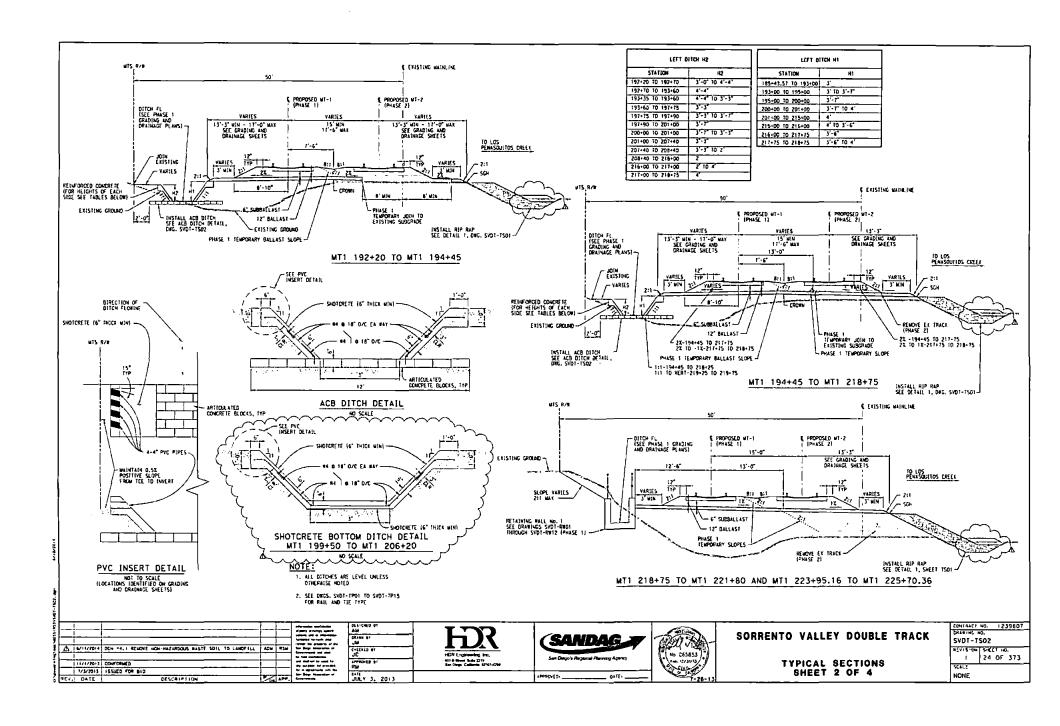
| No (65833) |
|------------|
| 7.76 |
| |

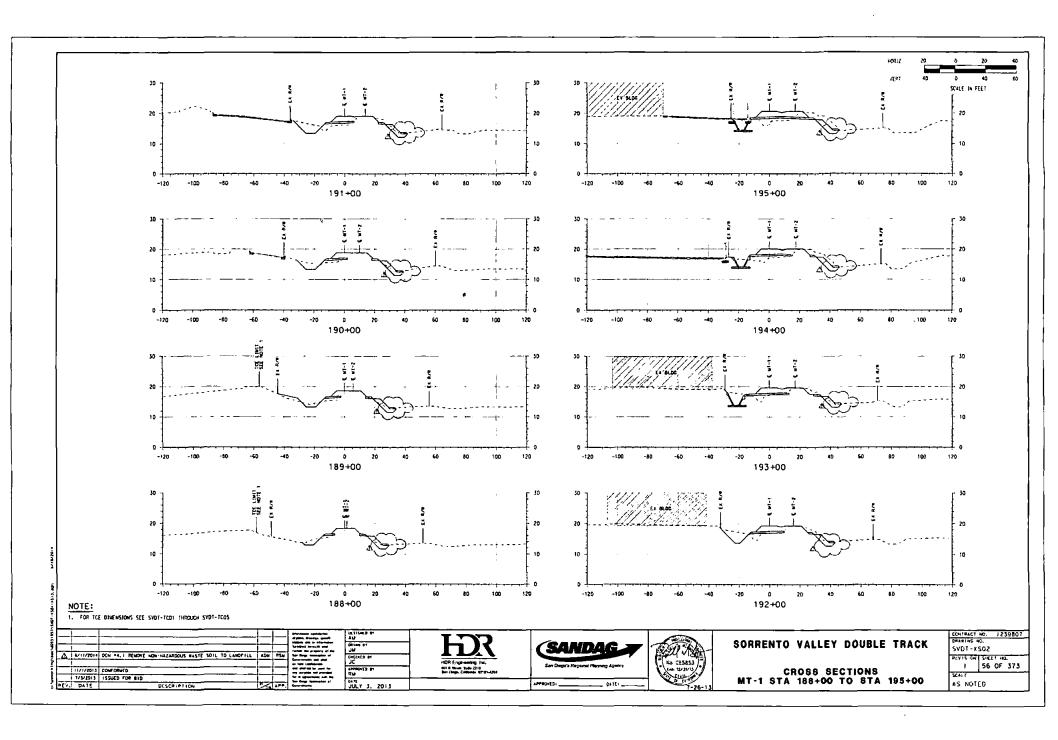
| SORRENTO | VALLEY | DOUBLE | TRACK |
|----------|--------|--------|-------|
| | | | |

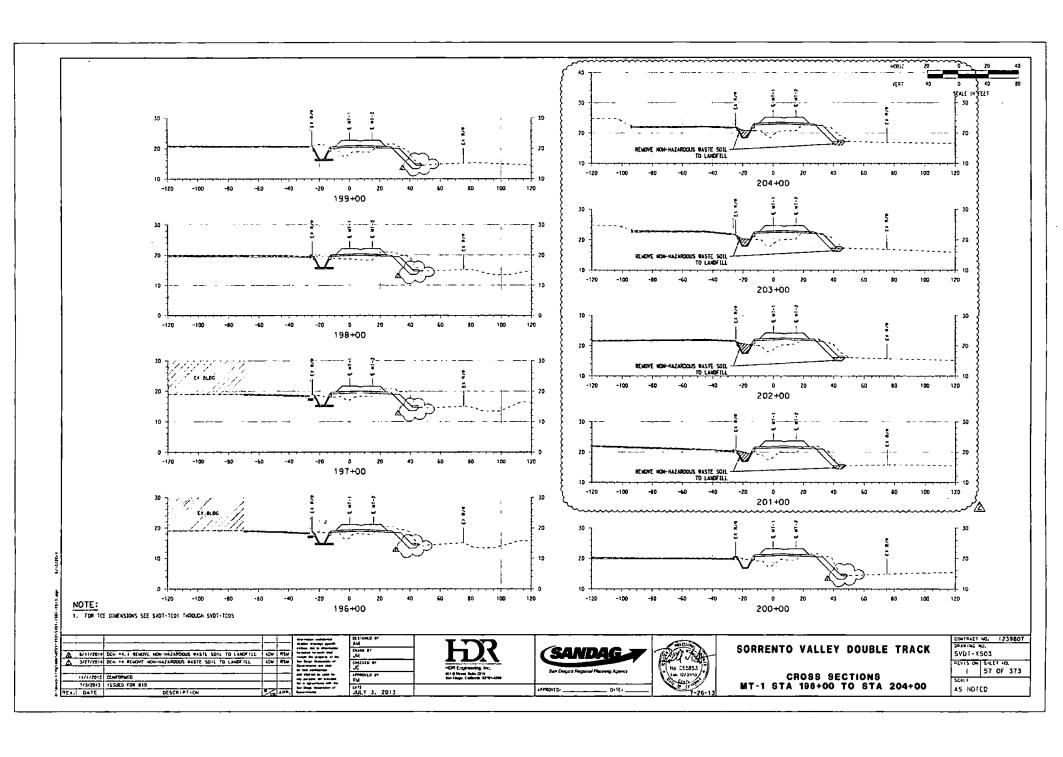
CROSS SECTIONS MT-1 STA 186+00 TO STA 187+00

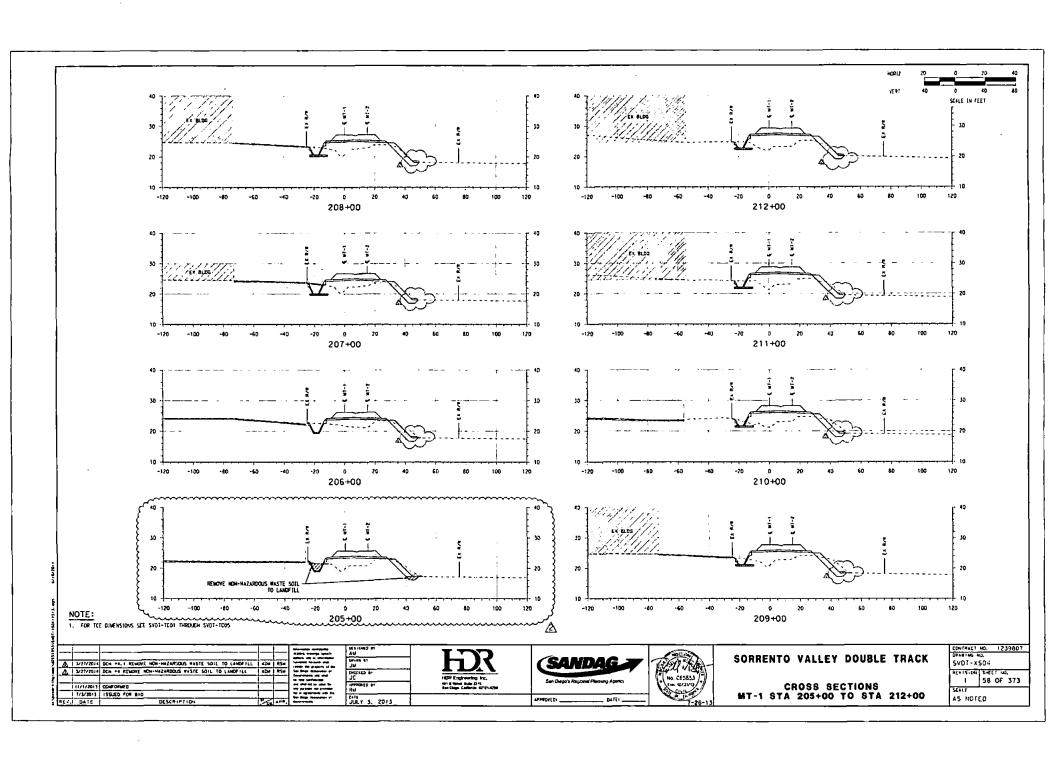
| COMPRECT | | 14. | 39807 |
|----------------|-------------|------|-------|
| OF A SHIP A 10 | 4 0. | | |
| ZAD1-X. | 50 I | | |
| HENIS CH SAL | | 1 14 | · |
| 1 | 65 | OΕ | 373 |

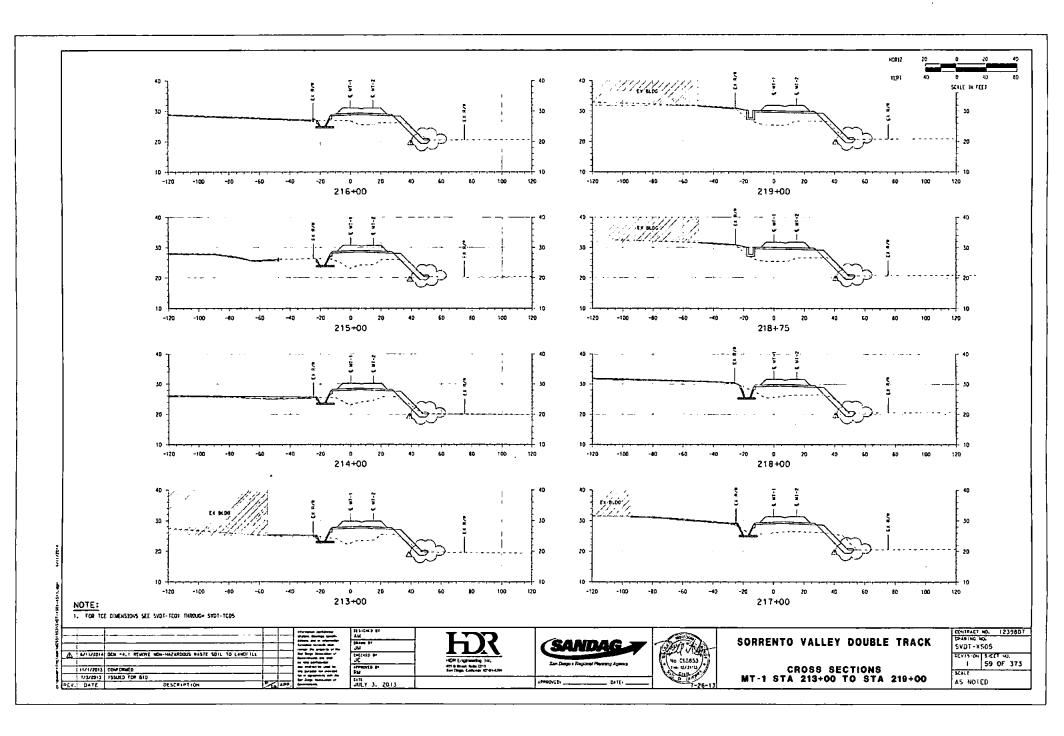


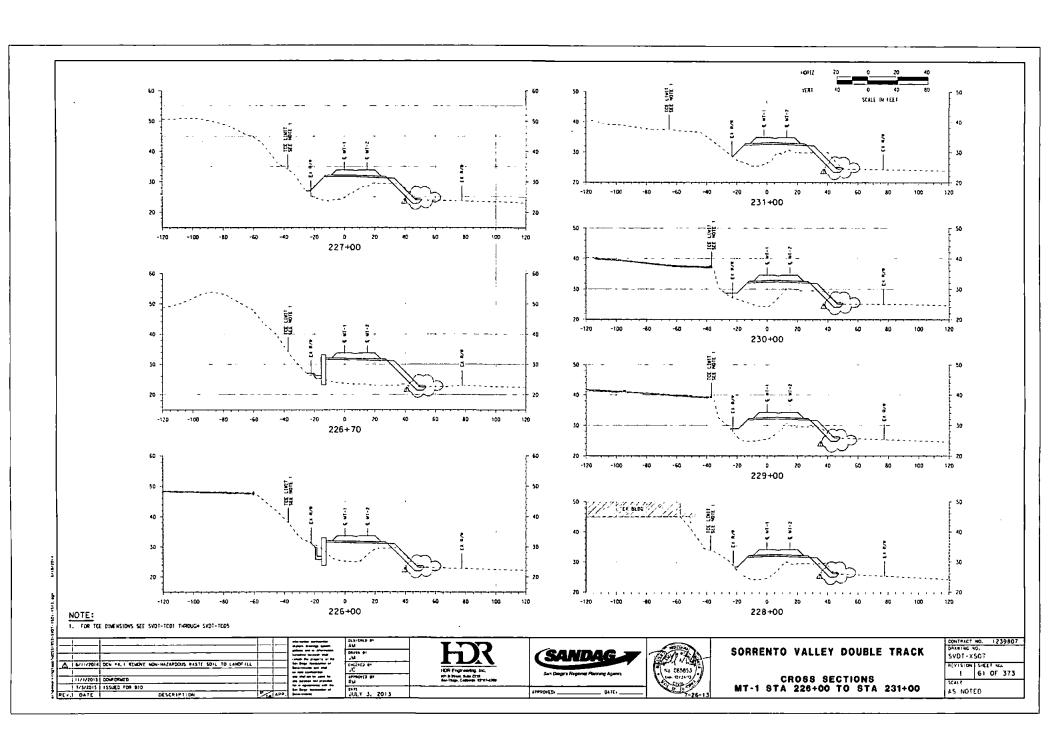


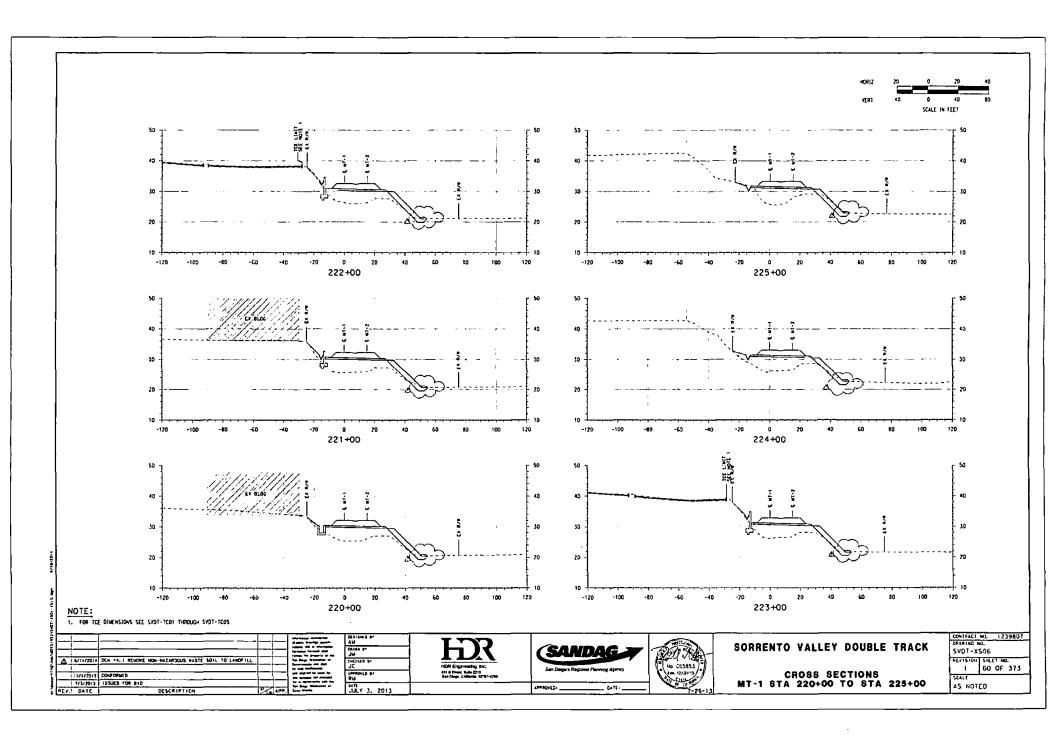
















California Regional Water Quality Control Board, San Diego Region

Action on Request for Clean Water Act Section 401 Water Quality Certification Waste Discharge Requirements for Discharge of Dredged and/or Fill Materials

PROJECT:

Sorrento Valley Double Track Project

Water Quality Certification No. 11C-118

WDID: 9 000002404

APPLICANT: San Diego Association of Governments

401 B Street Suite 800

San Diego, CA 92101

Reg. Meas. 382843 Place 775780 Party 39834 524620 Person

ACTION:

| ☐ Order for Low Impact Certification | ☐ Order for Denial of Certification |
|---|--|
| ☑ Order for Technically-conditioned, Programmatic Certification | . ☐ Waiver of Waste Discharge Requirements |
| ☐ Enrollment in SWRCB GWDR Order No. 2003-017 DWQ | ☐ Enrollment in Isolated Waters Order No. 2004-004 DWQ |

PROJECT DESCRIPTION:

The San Diego Association of Governments (SANDAG) proposes the Sorrento Valley Double Track Project (Project) to construct a second railroad track parallel to an existing track to reduce train traffic. The Project is located in Sorrento Valley, between Sorrento Valley Road and Soledad Canyon Creek, southeast of Los Penasquitos Lagoon, within the City of San Diego. The Project will consist of:

Recycled Paper

- 1) Track Embankment: A raised second track will be added 25 feet east of the existing track from Mile Post (MP) 247.8 to the Sorrento Valley Train Station (MP 248.9). The Project will modify the toe of the western embankment to expand the existing wetlands along Soledad Creek within the railroad Right-of-Way (ROW).
- 2) Retaining Walls: Three retaining walls will be constructed. One retaining wall is required along the second track, between Bridge 247.7 and Bridge 248.5, due to its close proximity to the private property located east of the railroad ROW. The proposed retaining wall will incorporate a channel for local drainage. The second retaining wall supports the existing station parking lot. The third retaining wall supports the track at the southerly parking lot.
- 3) Drainage: A drainage ditch east of the proposed track will be constructed to provide for conveyance of local storm water to Bridge 247.7.
- 4) Bridge 247.7: Bridge 247.7 will be demolished and replaced in-line (same location) with the existing track and will be slightly shortened.
- 5) Bridge 248.5: Bridge 248.5 will be demolished and replaced with a track placed on top of two 54 inch diameter reinforced concrete pipes (RCP) that will be buried under compacted fill. These pipes will be buried one foot under proposed grade, creating a "soft bottom" culvert. The drainage beneath the existing bridge serves only as an overflow mechanism for Los Peñasquitos Creek during substantial rain events.
- 6) Bridge 248.7: Bridge 248.7 will be demolished and replaced with a double track bridge above the current 5 to 10 year floodwater surface elevation east of the existing bridge. Bridge 248.7 will be built as a 252 foot-long bridge consisting of nine pre-stressed/pre-cast concrete double cell box girder spans spaced at 28 foot intervals.
- 7) Parking: Existing parking (66 spaces) will be relocated to the proposed new paved lot located south of Sorrento Valley Boulevard to accommodate passenger parking during construction. The new southern lot will include four (4) handicapped spaces and 79 regular spaces for a total of 83 parking spaces in the southern lot. One retaining wall will be constructed to retain the track embankment and allow enough space for parking. Upon completion of Project construction, the existing parking area will be repaired and the parking restriped.
- 8) Sorrento Valley Station Platforms: The current station platform length can only accommodate five car trains with one locomotive engine. The future demand forecasts the use of up to a ten car train that would require two locomotive engines. The proposed extension of the platform is a 200-foot extension to the north and approximately 500-feet to the south. This would increase the length of the existing 500 foot platform to 1200 feet.
- 9) Rail Protection and Soil Import: Rip-rap will be installed on the entire western slope of the existing and proposed track embankment to provide protection from regional storm water flows that have historically eroded this embankment. Buried rip-rap will also be installed on the

easterly side under the track ditch. All exposed riprap will be covered with soil and planted with native riparian or upland plants.

10) Signal House: The signal equipment required to operate the new turnout at 247.8 (Control Point TORREY) will be placed inside a new steel signal house across the designed ditch.

(More thorough project descriptions are located in Attachment 1.)

Project impacts and mitigation are summarized in the following table:

| Impacts and Mitigation: | Acreage of impacts: | Linear feet of impacts: |
|---|---------------------|-------------------------|
| Permanent Impacts to non-wetland waters of the U.S. and State | 0.15 acre | 220 linear feet |
| Temporary Impacts to non-wetland waters of the U.S. and State | 0.18 acre | 290 linear feet |
| Permanent Impacts to wetland waters of the U.S. and State | 0.10 acre | 720 linear feet |
| Temporary Impacts to wetland waters of the U.S. and State | 1.58 acre | 3,720 linear feet |
| Mitigation: offsite establishment of wetlands | 1.01 acre | 950 linear feet |
| Mitigation: onsite revegetation of temporarily impacted areas | 1.76 acre | 4,010 linear feet |
| Mitigation: onsite enhancement of riparian habitat | 0.27 acre | 690 linear feet |

TABLE OF CONTENTS

| STANDARD CONDITIONS: | 5 |
|--|---|
| I. ADDITIONAL CONDITIONS: GENERAL | 5 |
| II. ADDITIONAL CONDITIONS: CONSTRUCTION BEST MANAGEMENT PRACTICES | 7 |
| V. ADDITIONAL CONDITIONS: POST-CONSTRUCTION BEST MANAGEMEN PRACTICES | |
| /. ADDITIONAL CONDITIONS: IMPACTS AND COMPENSATORY MITIGATION1 | 1 |
| /I. MONITORING REQUIREMENTS:1 | 3 |
| /II. NOTIFICATION REQUIREMENTS:1 | 4 |
| /III. REPORTING REQUIREMENTS:1 | 6 |
| X. CEQA FINDINGS:1 | 8 |
| C. PUBLIC NOTIFICATION OF PROJECT APPLICATION:1 | 8 |
| (I. SAN DIEGO WATER BOARD CONTACT PERSON:1 | 9 |
| (II. WATER QUALITY CERTIFICATION:1 | 9 |

I. STANDARD CONDITIONS

The following three standard conditions apply to <u>all</u> Certification actions, except as noted under Condition C for denials:

- A. This Certification action is subject to modification or revocation upon administrative or judicial review, including review and amendment pursuant to section 13330 of the Water Code and section 3867 of Title 23 of the California Code of Regulations (23 CCR).
- B. This Certification action is not intended and must not be construed to apply to any discharge from any activity involving a hydroelectric facility requiring a Federal Energy Regulatory Commission (FERC) license or an amendment to a FERC license unless the pertinent Certification application was filed pursuant to 23 CCR subsection 3855(b) and the application specifically identified that a FERC license or amendment to a FERC license for a hydroelectric facility was being sought.
- C. The validity of any non-denial Certification action must be conditioned upon total payment of the full fee required under 23 CCR section 3833, unless otherwise stated in writing by the certifying agency.

II. ADDITIONAL CONDITIONS: GENERAL

- A. Water Quality Certification No. 11C-118 (Certification) is only valid if the project begins no later than 5 (five) years from the date of issuance. If the project has not begun within 5 years from the date of issuance, then this Certification shall expire 5 years from the date of issuance.
- B. The Applicant must, at all times, fully comply with the engineering plans, specifications and technical reports submitted to the California Regional Water Quality Control Board, San Diego Region (San Diego Water Board), to support this Certification and all subsequent submittals required as part of this Certification and as described in Attachment 1. The conditions within this Certification must supersede conflicting provisions within such plans submitted prior to the Certification action. Any modifications thereto, would require notification to the San Diego Water Board and reevaluation for individual Waste Discharge Requirements and/or Certification amendment.
- C. During construction, the Applicant must maintain a copy of this Certification at the project site. This Certification must be available at all times to site personnel and agencies.

- D. Upon presentation of credentials, the Applicant must permit the San Diego Water Board or its authorized representative(s) to:
 - 1. Enter onto project premises, including all areas on which wetland fill or wetland mitigation is located or in which records are kept.
 - 2. Access and/or copy any records required to be kept under the terms and conditions of this Certification.
 - 3. Inspect and photograph any treatment equipment, monitoring equipment, or monitoring method required by this Certification.
 - 4. Sample or monitor any discharge or surface water covered by this Certification.
- E. In the event of any violation or threatened violation of the conditions of this Certification, the violation or threatened violation must be subject to any remedies, penalties, process or sanctions as provided for under State law. For purposes of section 401(d) of the Clean Water Act, the applicability of any State law authorizing remedies, penalties, process or sanctions for the violation or threatened violation constitutes a limitation necessary to assure compliance with the water quality standards and other pertinent requirements incorporated into this Certification.
- F. In response to a suspected violation of any condition of this Certification, the San Diego Water Board may, pursuant to Water Code sections 13267 and 13383, require the holder of any permit or license subject to this Certification to investigate, monitor, and report information on the violation; provided that the burden, including costs of preparing the reports, bears a reasonable relationship to the need for and the benefits to be obtained from the reports.
- G. In response to any violation of the conditions of this Certification, or if the results of the project have unintended impacts to water quality, the San Diego Water Board may modify the conditions of this Certification as appropriate to ensure compliance.

III. ADDITIONAL CONDITIONS: CONSTRUCTION BEST MANAGEMENT PRACTICES

- A. Construction Best Management Practices (BMPs) must be implemented as described in the March 28, 2012 *Draft Stormwater Pollution Prevention Plan for Sorrento Valley Double Track (MP 247.7/249.0)*, prepared by HDR Engineering. Construction BMPs must include, but not be limited to:
 - 1. Sediment Control;
 - 2. Erosion Control;
 - 3. Material Delivery and Storage;
 - 4. Material Use:
 - 5. Stockpile Management;
 - 6. Spill Prevention and Control;
 - 7. Solid Waste Management;
 - 8. Hazardous Waste Management;
 - 9. Sanitary/Septic Waste Management;
 - 10. Storm Drain Inlet Protection:
 - 11. Water Conservation Practices;
 - 12. Dewatering Operations;
 - 13. Vehicle and Equipment Cleaning;
 - 14. Vehicle and Equipment Fueling:
 - 15. Vehicle and Equipment Maintenance;
 - 16. Concrete Waste and Curing Management; and
 - 17. Stabilized Construction Ingress/Egress.
- B. The Applicant must enroll in and comply with the requirements of State Water Resources Control Board Water Quality Order No. 2009-0009-DWQ, the NPDES General Permit for Storm Water Discharges Associated with Construction and Land Disturbance Activity.
- C. Prior to the start of the project, and annually thereafter, the Applicant must educate all personnel on the requirements in this Certification, pollution prevention measures, spill response, and BMP implementation and maintenance.
- D. The Applicant must, at all times, maintain appropriate types and sufficient quantities of materials on-site to contain any spill or inadvertent release of materials that may cause a condition of pollution or nuisance if the materials reach waters of the U.S. and/or State.
- E. The treatment, storage, and disposal of wastewater during the life of the project must be done in accordance with waste discharge requirements established by the San Diego Water Board pursuant to Water Code section 13260.

- F. Discharges of flow during construction or after completion must not cause downstream erosion or damage to properties or stream habitat.
- G. Water containing mud, silt, or other pollutants from equipment washing or other activities, must not be discharged to waters of the United States and/or the State or placed in locations that may be subjected to storm flows. Pollutants discharged to areas within a stream diversion area must be removed at the end of each work day or sooner if rain is predicted.
- H. All surface waters, including ponded waters, must be diverted away from areas undergoing grading, construction, excavation, vegetation removal, and/or any other activity which may result in a discharge to the receiving water. Diversion activities must not result in the degradation of beneficial uses or exceedance of water quality objectives of the receiving waters. Any temporary dam or other artificial obstruction constructed must only be built from materials such as clean gravel which will cause little or no siltation. Normal flows must be restored to the affected stream immediately upon completion of work at that location.
- I. All areas that will be left in a rough graded state must be stabilized no later than two weeks after completion of grading. The Applicant, land owners, and/or land managers are responsible for implementing and maintaining BMPs to prevent erosion of the rough graded areas. After completion of grading, all areas must be revegetated. The revegetation palette must not contain any plants listed on the California Invasive Plant Council Invasive Plant Inventory, which can be found online at http://www.cal-ipc.org/ip/inventory/weedlist.php.
- J. Except as authorized by this Certification, substances hazardous to aquatic life including, but not limited to, petroleum products, raw cement/concrete, asphalt, and coating materials, must be prevented from contaminating the soil and/or entering waters of the United States and/or State. BMPs must be implemented to prevent such discharges during each project activity involving hazardous materials.
- K. Removal of vegetation must occur by hand, mechanically, or using EPA approved herbicides deployed using applicable BMPs to prevent impacts to beneficial uses of waters of the State. Use of aquatic pesticides must be done in accordance with State Water Resources Control Board Water Quality Order No. 2004-0009-DWQ, Statewide General National Pollution Discharge Elimination System Permit for the Discharge of Aquatic Pesticides for Aquatic Weed Control in Waters of the United States, and any subsequent reissuance as applicable.
- L. If groundwater dewatering with discharge to surface water is necessary for project construction, the Applicant must comply with San Diego Water Board Order No. R9-2008-0002, General Waste Discharge Requirements for Discharges from Groundwater Extraction and Similar Discharges to Surface Waters Within the San Diego Region. These General Waste Discharge Requirements are accessible at: http://www.swrcb.ca.gov/rwqcb9/board_decisions/adopted_orders/2008/2008_0002.pdf

IV. ADDITIONAL CONDITIONS: POST-CONSTRUCTION BEST MANAGEMENT PRACTICES

- A. All storm drain inlet structures within the Project boundaries must be stamped and/or stenciled (or equivalent) with appropriate language prohibiting non-storm water discharges.
- B. The Applicant must implement the post-construction BMPs as described in the Water Quality Technical Report, Sorrento Valley Double Track North & South Parking Lot Improvements, prepared by Project Design Consultants, and dated September 2012. Proposed BMPs include Low Impact Design, Source Control, and Treatment Control BMPs.
 - 1. Low Impact Design BMPs must include: Minimization of impervious areas, minimization of directly connected impervious areas, pervious paving pockets surrounding landscape trees, and landscape topsoil improvements.
 - 2. Source Control BMPs must include: Efficient irrigation and landscape design, Integrated Pest Management, and storm drain inlet stenciling and signage.
 - 3. Treatment Control BMPs must include: Four vegetated swales capturing runoff from the new South Parking Lot, and three storm drain inlet inserts with forced, flow-through media filtration in the existing North Parking Lot.
- C. Post- construction BMPs must treat 100 percent of the added impervious surface and must be sized to comply with the following numeric sizing criteria:

1. Volume

Volume-based BMPs must be designed to mitigate (infiltrate, filter, or treat) either:

- a. The volume of runoff produced from a 24-hour 85th percentile storm event, as determined from the local historical rainfall record; or
- b. The volume of runoff, as determined from the local historical rainfall record, that achieves approximately the same reduction in pollutant loads and flows as achieved by mitigation of the 85th percentile 24-hour runoff event; or

2. Flow

Flow-based BMPs must be designed to mitigate (infiltrate, filter, or treat) either:

- a. The maximum flow rate of runoff produced from a rainfall intensity of 0.2 inch of rainfall per hour; or
- b. The maximum flow rate of runoff produced by the 85th percentile hourly rainfall intensity, as determined from the local historical rainfall record, multiplied by a factor of two; or
- c. The maximum flow rate of runoff, as determined from the local historical rainfall record, that achieves approximately the same reduction in pollutant loads and flows as achieved by mitigation of the 85th percentile hourly rainfall intensity multiplied by a factor of two.

- D. Post-construction BMPs must be installed and functional prior to occupancy and/or planned use of development areas.
- E. The Applicant or their designated party must inspect and maintain structural BMPs per the manufacturer's and industry specifications.
- F. The post-construction BMPs must be inspected prior to the commencement of the rainy season (October 1) and after every storm event exceeding 0.5 inches of precipitation.
- G. Records must be kept regarding inspections and maintenance of the post-construction BMPs.
- H. The Applicant assumes responsibility for the inspection and maintenance of all postconstruction structural BMPs until such responsibility is legally transferred to another entity.

V. ADDITIONAL CONDITIONS: IMPACTS AND COMPENSATORY MITIGATION

- A. Impacts to waters of the United State and/or State associated with the Project are:
 - 1. Permanent impacts to wetland waters of the U.S. and State of no more than 0.10 acre and 720 linear feet.
 - 2. Temporary impacts to wetland waters of the U.S. and State of no more than 1.58 acre and 3.720 linear feet.
 - 3. Permanent impacts to non-wetland waters of the U.S. and State of no more than 0.15 acre and 220-linear feet.
 - 4. Temporary impacts to non-wetland waters of the U.S. and State of no more than 0.18 acre and 290 linear feet.
- B. Mitigation for permanent and temporary project impacts to non-wetland and wetland waters of the U.S. and State must be implemented as described in the Sorrento Valley Double Track Draft Off-site Wetland Mitigation and Monitoring Plan, San Diego County, California, prepared by HDR Engineering, Inc., and dated August 2012, and the Conceptual Revegetation Plan for the Sorrento Valley Double Track, San Diego County, California, prepared by HDR Engineering, Inc., and dated August 2012.
- C. Compensatory mitigation must include the following:
 - 1. Onsite revegetation of alkali meadow marsh, coastal and valley freshwater marsh, southern arroyo willow riparian forest, and southern willow scrub totaling 1.76 acre, 4,010 linear feet, for temporary impacts to the same vegetation communities.
 - Offsite establishment of 1.01 acres, 950 linear feet, of wetlands as alkali meadow, coastal sage scrub, and southern willow scrub in the adjacent Torrey Pines State Park planned mitigation area.
 - 3. Onsite enhancement of 0.27 acre, 690 linear feet, of riparia in the form of Arundo donax (giant reed) removal.
- D. The construction of proposed mitigation must be concurrent with Project grading and completed no later than 9 months following the initial discharge of dredge or fill material into on-site waters. Delays in implementing mitigation must be compensated for by an increased mitigation implementation of 10 percent of the cumulative compensatory mitigation for each month of delay.
- E. The Applicant must restore all areas of temporary impacts and all other areas of temporary disturbance which could result in a discharge or a threatened discharge to waters of the U.S. and State. Restoration must include grading of disturbed areas to pre-project contours and revegetation with native species.

- F. Mitigation areas must be maintained free of perennial exotic plant species, in perpetuity, including, but not limited to, pampas grass, giant reed, tamarisk, sweet fennel, tree tobacco, castor bean, and pepper tree. Annual exotic plant species must not occupy more than 5 percent of the mitigation areas.
- G. San Diego Water Board acceptance of the final mitigation plan applies only to the Project described in this Certification and must not be construed as approval for other current or future projects that are planning to use additional acreage at the site for mitigation.
- H. Any maintenance activities that do not contribute to the success of the mitigation sites and enhancement of beneficial uses and ecological functions and services are prohibited. Maintenance activities are limited to the removal of trash and debris, removal of exotic plant species, replacement of dead native plant species and remedial measures deemed necessary for the success of the restoration program.
- If at any time during the implementation and establishment of the mitigation areas, and prior to verification of meeting success criteria, a catastrophic natural event (e.g., fire, flood) occurs and impacts the mitigation areas, the Applicant is responsible for repair and replanting of the damaged areas.
- J. For purposes of this Certification, establishment is defined as the creation of vegetated or unvegetated waters of the U.S. and/or State where the resource has never previously existed (e.g. conversion of nonnative grassland to a freshwater marsh). Restoration is divided into two activities, re-establishment and rehabilitation. Re-establishment is defined as the return of natural/historic functions to a site where vegetated or unvegetated waters of the U.S. and/or State previously existed (e.g., removal of fill material to restore a drainage). Rehabilitation is defined as the improvement of the general suite of functions of degraded vegetated or unvegetated waters of the U.S. and/or State (e.g., removal of a heavy infestation or monoculture of exotic plant species from jurisdictional areas and replacing with native species). Enhancement is defined as the improvement to one or two functions of existing vegetated or unvegetated waters of the U.S. and/or State (e.g., removal of small patches of exotic plant species from an area containing predominantly natural plant species). Preservation is defined as the acquisition and legal protection from future impacts in perpetuity of existing vegetated or unvegetated waters of the U.S. and/or State (e.g., conservation easement).
- K. Mitigation site monitoring must continue until the mitigation site has met the success criteria stated in the Sorrento Valley Double Track Draft Off-site Wetland Mitigation and Monitoring Plan, San Diego County, California, prepared by HDR Engineering, Inc., and dated August 2012, and the Conceptual Revegetation Plan for the Sorrento Valley Double Track, San Diego County, California, prepared by HDR Engineering, Inc., and dated August 2012, and until the San Diego Water Board agrees to cessation of mitigation site monitoring. The mitigation site must be maintained, in perpetuity, free of non-native and invasive plant species and in accordance with specified success criteria described in the mitigation plans.

VI. MONITORING REQUIREMENTS

A. Prior to construction initiation, the Applicant shall develop a monitoring plan that contains the following elements:

1. Benthic Macroinvertebrate Community Analysis

Bioassessment monitoring must be performed using the professional level non-point source protocol of the California Stream Bioassessment procedure¹ to assess effects of the Project impacts on the biological integrity of receiving water. At a minimum, bioassessment monitoring must be performed at three sites (assessment stations) in Los Peñasquitos Creek (as flow permits) prior to project initiation, and then on years three and five, during the established "index period" for the Los Peñasquitos Creek watershed. The first assessment station is the reference station, which must be located upstream of bridge 248.7 in a reference area; the second assessment station must be located at the furthest upstream location within the bridge 248.7 construction site; the third assessment station must be located immediately downstream of the bridge 248.7 construction site. The reference station upstream of the project discharge must be located and sampled concurrently with the second and third assessment stations. The results of the Benthic Macroinvertebrate Community Analysis must be submitted with the respective Annual Reports described in Section VIII of this Certification.

2. California Rapid Assessment Method

The Applicant must conduct a quantitative function-based assessment of the health of wetland and riparian habitats to establish baseline conditions, set success criteria, and assess mitigation site progress at the Torrey Pines State Park off-site mitigation area and the on-site enhancement areas. The California Rapid Assessment Method (CRAM)² must be used at the three assessment stations described in section VI.A.1 of this Certification, prior to the start of construction and then three and five years following construction completion and continuing until success criteria have been met. The results of the CRAM assessment must be submitted with the respective Annual Mitigation Monitoring Reports described in Section VIII of this Certification.

The San Diego Water Board may make revisions to the monitoring program at any time during the five year monitoring term, and may include a reduction or increase in

¹ Copies of the California Stream Bioassessment Procedure can be obtained at http://www.dfg.ca.gov/cabw/cabwhome.html. Additional Information on Stream bioassessment may be obtained at http://www.waterboards.ca.gov/rwqcb9/water_issues/programs/bioassessment/index.shtml

² Information on CRAM is available at the California Rapid Assessment Method homepage at http://www.cramwetlands.org/

the number of parameters to be monitored, locations monitored, the frequency of monitoring, or the number and size of samples collected.

Where procedures are not otherwise specified for the monitoring, sampling, and analysis, the quality assurance/quality control procedures must be conducted in accordance with the Surface Water-Ambient Monitoring Program (SWAMP) Quality Assurance Program Plan (QAPP)³ for the State of California's Surface Water Ambient Monitoring Program, adopted by the State Water Resources Control Board.

VII. NOTIFICATION REQUIREMENTS

- A. The Applicant must report to the San Diego Water Board any noncompliance that may endanger human health or the environment. Any information shall be provided orally within 24 hours from the time the Applicant becomes aware of the circumstances. A written submission shall also be provided within five (5) days of the time the Applicant becomes aware of the circumstances. The written submission shall contain a description of the incident and its cause, the period of the noncompliance including exact dates and times, and if the noncompliance has not been corrected, the anticipated time it is expected to continue; and steps taken or planned to reduce, eliminate, and prevent reoccurrence of the noncompliance. The San Diego Water Board may waive the above-required written report under this provision on a case-by-case basis if an oral report has been received within 24 hours.
- B. This Certification is not transferable in its entirety or in part to any person except after notice to the Executive Officer of the San Diego Water Board in accordance with the following terms.
 - 1. Transfer of Property Ownership: The Applicant must notify the San Diego Water Board of any change in ownership of the Project area. Notification of change in ownership must include, but not be limited to a statement that the Applicant has provided the purchaser with a copy of the Section 401 Water Quality Certification and that the purchaser understands and accepts the certification requirements and the obligation to implement them or be subject to liability for failure to do so. The seller and purchaser must sign and date the notification and provide such notification to the San Diego Water Board within 10 days of the transfer of ownership.

³ The Quality Assurance Program Plan is available on the State Water Board's SWAMP website at http://www.waterboards.ca.gov/water_issues/programs/swamp/docs/qapp/qaprp082209.pdf

- 2. Transfer of Mitigation Responsibility: Any notification of transfer of responsibilities to satisfy the mitigation requirements set forth in this Certification must include a signed statement from an authorized representative of the new party (transferee) demonstrating acceptance and understanding of the responsibility to comply with and fully satisfy the mitigation conditions and agreement that failure to comply with the mitigation conditions and associated requirements may subject the transferee to enforcement by the San Diego Water Board under Water Code section 13385, subdivision (a). Notification of transfer of responsibilities meeting the above conditions must be provided to the San Diego Water Board within 10 days of the transfer date.
- 3. Transfer of Post-Construction BMP Maintenance Responsibility: The Applicant assumes responsibility for the inspection and maintenance of all post-construction structural BMPs until such responsibility is legally transferred to another entity. At the time maintenance responsibility for post-construction BMPs is legally transferred, the Applicant must submit to the San Diego Water Board a copy of such documentation and must provide the transferee with a copy of a long-term BMP maintenance plan that complies with manufacturer specifications. Notification of transfer of responsibilities meeting the above conditions must be provided to the San Diego Water Board within 10 days of the transfer date.

Upon properly noticed transfers of responsibility, the transferee assumes responsibility for compliance with this Certification and references in this Certification to the Applicant will be interpreted to refer to the transferee as appropriate. Transfer of responsibility does not necessarily relieve the Applicant of this Certification in the event that a transferee fails to comply.

C. Prior to the start of construction, the Applicant must provide the San Diego Water Board a draft preservation mechanism (e.g. deed restriction, conservation easement, etc.) that will protect all mitigation areas and their buffers in perpetuity. Within one year of the start of construction, the Applicant must submit proof of a completed preservation mechanism that will protect all mitigation areas and their buffers in perpetuity. The conservation easement, deed restriction, or other legal limitation on the mitigation property must be adequate to demonstrate that the site will be maintained without future development or encroachment on the site which could otherwise reduce the functions and values of the site for the variety of beneficial uses of waters of the United States that it supports. The legal limitation must prohibit, without exception, all residential, commercial, industrial, institutional, and transportation development, and any other infrastructure development that would not maintain or enhance the wetland and streambed functions and values of the site. The preservation mechanism must clearly prohibit activities that would result in soil disturbance or vegetation removal, other than the removal of non-native vegetation. Other infrastructure development to be prohibited includes, but is not limited to, additional utility lines, maintenance roads, and areas of maintained landscaping for recreation.

Recycled Paper

D. The Applicant must notify the San Diego Water Board in writing at least 5 days prior to the commencement of dredge, fill, and discharge activities.

VIII. REPORTING REQUIREMENTS

- A. Annual Project Completion Progress Reports. The Applicant must submit annual Project Completion progress reports describing the status of Project construction and compliance with all requirements of this Certification to the San Diego Water Board on December 1 of each year following the issuance of this Certification until the project has reached completion. The Applicant must also submit a Final Project Completion Report to the San Diego Water Board within 30 days of Project completion. The reports must include, but not be limited to, the following information:
 - 1. Date of construction initiation.
 - 2. Projected or actual date of construction completion.
 - 3. Status of post-construction BMPs installation and implementation.
 - 4. A description of all incidents of non-compliance and its cause, the period of the noncompliance including exact dates and times, and if the noncompliance has not been corrected, the anticipated time it is expected to continue; and steps taken or planned to reduce, eliminate, and prevent reoccurrence of the noncompliance.
 - 5. Final Project Completion Report: As-built drawings no larger than 11"X17", photo documentation of implemented post-construction BMPs. Photo documentation must be conducted in accordance with guidelines posted at http://www.waterboards.ca.gov/sandiego/water_issues/programs/401_certification/docs/StreamPhotoDocSOP.pdf. In addition, photo documentation must include Global Positioning System (GPS) coordinates for each of the photo points referenced.
- B. Annual Mitigation Monitoring Reports. Mitigation monitoring reports must be submitted annually until mitigation has met success criteria established in the Sorrento Valley Double Track Off-Site Wetland Mitigation and Monitoring Plan, San Diego County, California (HDR Engineering, August 2012) and been deemed successful by the San Diego Water Board. Annual monitoring reports must be submitted prior to December 1 of each year. Monitoring reports must include, but not be limited to, the following:
 - 1. Names, qualifications, and affiliations of the persons contributing to the report.
 - 2. Date of initiation of mitigation installation and date mitigation installation was completed.
 - 3. Mitigation as-builts, including topography maps and planting locations.
 - 4. Tables presenting the raw data collected in the field as well as analyses of the physical and biological data.
 - 5. Topographic complexity characteristics at each mitigation site.
 - 6. Upstream and downstream habitat and hydrologic connectivity.
 - 7. Source of hydrology.
 - 8. Width of native vegetation buffer around the entire mitigation site.

- 9. Qualitative and quantitative comparisons of current mitigation conditions with preconstruction conditions and previous mitigation monitoring results.
- 10. Stream photo documentation, including all areas of permanent and temporary impact, prior to and after project construction, and mitigation areas, prior to and after implementation. Photo documentation must be conducted in accordance with guidelines posted at http://www.waterboards.ca.gov/sandiego/water-issues/programs/401-certification/docs/StreamPhotoDocSOP.pdf. In addition, photo documentation must include Geographic Positioning System (GPS) coordinates for each of the photo points referenced.
- 11. A Survey report documenting boundaries of mitigation area(s), including Geographic Information System (GIS) shape files (polygons) of the impact and mitigation areas (Two GPS readings (points) must be taken on each line of the polygon and the polygon must have a minimum of 10 points). GIS metadata must also be submitted.
- C. All information requested in this Certification is pursuant to Water Code section 13267. Civil liability may be administratively imposed by the San Diego Water Board for failure to furnish requested information pursuant to Water Code section 13268.
- D. The Applicant shall submit both one complete electronic copy (on CD or other appropriate media) and one complete paper copy of all reports required under this Certification including notifications, technical reports, and monitoring reports. All correspondence and documents submitted to the San Diego Water Board must include the following identification numbers in the header or subject line: 775780:mporter Certification No. 11C-118. The preferred electronic format for each report submission is PDF format that is Optical Character Recognition (OCR) capable.
- E. All applications, reports, or information submitted to the San Diego Water Board must be signed and certified as follows:
 - 1. For a corporation, by a responsible corporate officer of at least the level of vice president.
 - 2. For a partnership or sole proprietorship, by a general partner or proprietor, respectively.
 - 3. For a municipality, or a state, federal, or other public agency, by either a principal executive officer or ranking elected official.
 - 4. A duly authorized representative may sign applications, reports, or information if:
 - a. The authorization is made in writing by a person described above.
 - b. The authorization specifies either an individual or position having responsibility for the overall operation of the regulated activity.
 - c. The written authorization is submitted to the San Diego Water Board Executive Officer.

F. All applications, reports, or information submitted to the San Diego Water Board must be signed and certified as follows:

"I certify under penalty of law that I have personally examined and am familiar with the information submitted in this document and all attachments and that, based on my inquiry of those individuals immediately responsible for obtaining the information, I believe that the information is true, accurate, and complete. I am aware that there are significant penalties for submitting false information, including the possibility of fine and imprisonment."

G. The Applicant must submit reports required under this Certification, or other information required by the San Diego Water Board, to:

Executive Officer
California Regional Water Quality Control Board
San Diego Region
Attn: 401 Certification No. 11C-118; 775780:mporter
9174 Sky Park Court, Suite 100
San Diego, California 92101

IX. CEQA FINDINGS

The federal Surface Transportation Board has jurisdiction over rail projects related to interstate commerce and has concluded that, under title 49 United States Code §10501(b), state and local agencies are preempted from requiring permits or other approvals for interstate railroads' maintenance, use or upgrading of facilities, including construction of a passing track, where such railroads are subject to the jurisdiction of the Surface Transportation Board (See, Surface Transportation Board Docket No. 34111, North San Diego County Transit Development Board—Petition for Declaratory Order, Aug. 19, 2002). The San Diego Water Board concurs that it is preempted from requiring environmental permits, including compliance with the California Environmental Quality Act (Pub. Res. Code section 21100 et seq.) and finds that this project is not subject to the California Environmental Quality Act. In addition, this project would also be statutorily exempt from CEQA were it applicable, pursuant to CEQA Guideline section 15275(a), which exempts from CEQA projects for "institution or increase of passenger or commuter service on rail lines . . . ".

X. PUBLIC NOTIFICATION OF PROJECT APPLICATION

On January 12, 2012, receipt of the project application was posted on the San Diego Water Board web site to serve as appropriate notification to the public. No public comments were received.

XI. SAN DIEGO WATER BOARD CONTACT PERSON

Mike Porter, Engineering Geologist California Regional Water Quality Control Board San Diego Region 9174 Sky Park Court, Suite 100 San Diego, CA 92101

Telephone: 858-467-2726

Email: mporter@waterboards.ca.gov

XIII. WATER QUALITY CERTIFICATION

I hereby certify that the proposed discharge from the **Sorrento Valley Double Track Project** (Certification No. 11C-118) will comply with the applicable provisions of sections 301 ("Effluent Limitations"), 302 ("Water Quality Related Effluent Limitations"), 303 ("Water Quality Standards and Implementation Plans"), 306 ("National Standards of Performance"), and 307 ("Toxic and Pretreatment Effluent Standards") of the Clean Water Act.

Except insofar as may be modified by any preceding conditions, all Certification actions are contingent on (a) the discharge being limited to, and all proposed mitigation being completed in strict compliance with, the applicants' project description and/or on the attached project Information Sheet, and (b) on compliance with all applicable requirements of the Water Quality Control Plan for the San Diego Basin Region (9) (Basin Plan).

I, David W. Gibson, Executive Officer, do hereby certify the forgoing is a full, true, and correct copy of Certification No. 11C-118 issued on January 14, 2013.

DAVID W. GIBSON

Executive Officer

Regional Water Quality Control Board

Attachments:

- 1. Project Information
- 2. Distribution List
- 3. Location Map(s)
- 4. Site and Mitigation Figures(s)

ATTACHMENT 1 PROJECT INFORMATION

Applicant:

Mr. Rob Rundle

Principal Regional Planner

San Diego Association of Governments

Department of Public Works Environmental Services Unit

401 B Street Suite 800

San Diego, CA 92101
Telephone: 619-699-6949
Fax: 619-699-4888
Email: rru@sandag.org

Applicant's

Mr. Erich Lathers

Representative:

President

BRG Consulting, Inc.

304 Ivy Street

San Diego, CA 92101 Telephone: 619-298-7127 Fax: 619-298-0146 Email: erich@brginc.net

Project Name:

Sorrento Valley Double Track Project

Project Location:

The proposed project is located in Sorrento Valley, between Sorrento Valley Road and Soledad Canyon Creek, southeast of Los Penasquitos Lagoon, within the City of San Diego, midcoastal San Diego County, California. The center of the project is located approximately at latitude 32°54' north and longitude -117°

13' east.

Type of Project:

Railway improvements.

Project Need and Description:

The San Diego Association of Governments (SANDAG) has proposed to construct a 6336 feet long second railroad track parallel to an existing track to reduce train traffic.

The proposed project will consist of:

- 1) Track Embankment: A raised second track will be added 25 feet east of the existing track from Mile Post (MP) 247.8 to the Sorrento Valley Train Station (MP 248.9). The project will modify the toe of the western embankment to expand the existing wetlands along Soledad Creek within the railroad Right-of-Way (ROW).
- 2) Retaining Walls: One retaining wall is required along the second track, between Bridge 247.7 and Bridge 248.5, due to its close proximity to the private property located east of the railroad ROW. The proposed retaining wall will incorporate a channel for local drainage. The second retaining wall supports the existing station parking lot. The third retaining wall supports the track at the southerly parking lot.
- 3) Drainage: A drainage ditch east of the proposed track will provide for conveyance of local storm water to Bridge 247.7. This ditch will consist of two sections that offer the minimum armoring necessary to accommodate predicted storm water velocities. One section will have 1:1 concrete side slopes with an articulated concrete block (ACB) bottom. The second section will have 2:1 earthen side slopes with an earthen bottom. There is one cross culvert proposed to alleviate the water flow in the ditch during greater storm events.
- 4) Bridge 247.7: The bridge was built in the early 1940s and was converted from its original open deck design to its current 154 foot-long wooden ballast deck pile trestle design. The bridge spans flows from two storm drain outfalls, not a creek. The bridge will be replaced in-line (same location) with the existing track and will be slightly shortened. The proposed design shortens the bridge by 28 feet on the south abutment end because of two major waterlines that cross under the first two spans.
- 5) Bridge 248.5: The bridge was built in the early 1940s and was also converted from an open deck design to an 84 foot-long wooden ballast deck pile trestle. The existing bridge is significantly oversized for the flows that it receives today. The bridge was sized for large flows from Los Penasquitos Creek that

no longer exist due to upper watershed development and the rerouting of runoff to other areas. The bridge will be demolished
and replaced with track placed on top of two 54 inch diameter
reinforced concrete pipes (RCP) that will be buried under
compacted fill. These pipes will be buried one foot under
proposed grade, creating a "soft bottom" culvert. The existing
drainage beneath the bridge serves only as an overflow
mechanism for Los Peñasquitos Creek during substantial rain
events. The second track will raise the track above the 50 year
floodwater surface elevation through a portion of the project area.

- 6) Bridge 248.7: This bridge was built in the early 1940s, is a 210 foot-long wooden open deck pile trestle that spans Los Penasquitos Creek, and will be replaced with a double track bridge above the current 5 to 10 year floodwater surface elevation east of the existing bridge. Due to the 5 foot raise in track alignment, Bridge 248.7 must be built off-line (to the east) to maintain rail operations on the existing track during construction. Bridge 248.7 will be built as a 252 foot-long bridge consisting of nine pre-stressed/pre-cast concrete double cell box girder spans that are spaced at 28 foot intervals.
- 7) Parking: Relocation of existing parking (66 spaces) to a proposed new paved lot located south of Sorrento Valley Boulevard to accommodate passenger parking during construction. The new southern lot will include four (4) handicapped spaces and 79 regular spaces for a total of 83 parking spaces in the southern lot. One retaining wall is required to retain the track embankment and allow enough space for parking. Upon completion of project construction, the existing parking area will be repaired and the parking restriped, for a total of 183 parking spaces (95 regular and 5 handicapped spaces at Sorrento Valley Station and 79 regular and 4 handicapped spaces at the parking lot south of Sorrento Valley Boulevard). The parking lot will also include new lighting (directed away from native habitat to the greatest extent possible), landscaping and electric vehicle charging stations.
- 8) Sorrento Valley Station Platforms: The current station platform length can only accommodate five car trains with one locomotive engine. The future demand forecasts the use of up to a ten car train that would require two locomotive engines. The proposed extension of the platform is a 200-foot extension to the north and approximately 500-feet to the south. This would increase the length of the existing 500 foot platform to 1200 feet. California Public Utilities Commission (CPUC) has requested pedestrian

gates to be installed at both pedestrian crossings. The addition of the pedestrian gates requires expansion of the sidewalks directly adjacent to the crossings. In addition to the platform extension, traffic striping of the intersection of Sorrento Valley Boulevard and Sorrento Valley Road will be refreshed to accommodate pedestrian traffic due to the new parking lots and platform extensions.

- 9) Rail Protection and Soil Import: Installation of rip-rap on the entire western slope of the existing and proposed track embankment to provide protection of regional storm water flows that have historically eroded this embankment. Soil will be imported to raise the existing track and to add another track. To accomplish this, 32,612 cubic yards of soil will be required to construct the new embankment and an additional 5,992 tons of rip rap will be used to protect the embankment. Buried rip-rap will also be installed on the easterly side under the track ditch. All exposed riprap will be covered with soil and planted with native riparian or upland plants.
- 10) Signal House: The signal equipment required to operate the new turnout at 247.8 (Control Point TORREY) will be placed inside a new steel signal house across the designed ditch.

Federal Agency/Permit:

- U.S. Army Corps of Engineers §404, Nationwide Permits 14, Ms. Meris Bantilan-Smith, San Diego Field Office.
- U.S. Fish and Wildlife Service, Endangered Species Act Consultation, Ms. Janet Struckrath.

Other Required Regulatory Approvals:

California Department Coastal Commission, Federal Coastal Consistency Certification, Mr. Larry Simon.

State Historic Preservation Office, National Historic Preservation Act § 106, Mr. John Killeen.

California
Environmental Quality
Act (CEQA)
Compliance:

The federal Surface Transportation Board has jurisdiction over rail projects related to interstate commerce and has concluded that, under title 49 United States Code §10501(b), state and local agencies are preempted from requiring permits or other approvals for interstate railroads' maintenance, use or upgrading of facilities, including construction of a passing track, where such railroads are subject to the jurisdiction of the Surface Transportation Board. (See, Surface Transportation Board Docket No. 34111, North San Diego County Transit Development Board—Petition for Declaratory Order, Aug. 19, 2002.) The San Diego Water Board concurs that it is preempted from requiring environmental permits, including compliance with the California Environmental Quality Act (Pub. Res. Code section 21100 et seg.) and finds that this project is not subject to the California Environmental Quality Act. In addition, this project would also be statutorily exempt from CEQA were it applicable, pursuant to CEQA Guideline section 15275(a), which exempts from CEQA projects for "institution or increase of passenger or commuter service on rail lines . . . "

Receiving Waters:

Los Peñasquitos and Soledad Canyon Creeks; Peñasquitos hydrologic unit, Miramar Reservoir hydrologic area (906.10).

Impacted Wetlands and Waters of the United States and State: Permanent impacts:

Non-wetland waters – 0.15 acre, 220 linear feet. Wetland waters – 0.10 acre, 720 linear feet.

Temporary:

Non-wetland waters – 0.18 acre, 290 linear feet. Wetland waters – 1.58 acre, 3,720 linear feet.

Impacted Waters for CDFG jurisdiction only:

The project is not subject to CDFG jurisdiction.

Dredge Volume:

None.

Related Projects Implemented/to be Implemented by the Applicant(s): Certification No. 10C-088 - Sorrento to Miramar Double Track Project - Phase I.

Recycled Paper

Compensatory Mitigation:

Compensatory mitigation will include the following:

Onsite revegetation of Alkali meadow marsh, Coastal and Valley freshwater marsh, Southern arroyo willow riparian forest, and Southern willow scrub totaling 1.76 acre, 4,010 linear feet, for temporary impacts to the same vegetation communities.

Offsite establishment of 1.01 acres, 950 linear feet, of wetlands as Alkali meadow, Coastal Sage Scrub, and Southern willow scrub in the adjacent Torrey Pines State Park planned mitigation area.

Onsite enhancement of 0.27 acre, 690 linear feet, of riparia in the form of Arundo donax (Giant reed) removal.

Best Management Practices (BMPs):

Construction BMPs are described in the *Draft Pollution Prevention Plan for Sorrento Valley Double Track (MP 247.7/249.0)*, prepared by HDR Engineering, Inc., and dated March 28, 2012. Proposed BMPs include:

- Sediment Control
- Erosion Control
- Material Delivery and Storage
- Material Use
- Stockpile Management
- Spill Prevention and Control
- Solid Waste Management
- Hazardous Waste Management
- Sanitary/Septic Waste Management
- Storm Drain Inlet Protection
- Water Conservation Practices
- Dewatering Operations
- Vehicle and Equipment Cleaning
- Vehicle and Equipment Fueling
- Vehicle and Equipment Maintenance
- Stabilized Construction Ingress/Egress
- Wind Erosion Control .

Post-construction BMPs are described in the Water Quality Technical Report, Sorrento Valley Double Track North & South Parking Lot Improvements, prepared by Project Design Consultants, and dated September 2012. Proposed BMPs

include Low Impact Design, Source Control, and Treatment Control BMPs.

Low Impact Design BMPs will include:

- Minimization of impervious areas.
- Minimization of directly connected impervious areas
- Pervious paving pockets surrounding landscape trees.
- Landscape topsoil improvements.

Source Control BMPs will include:

- Efficient irrigation and landscape design.
- Integrated Pest Management.
- Storm drain inlet stenciling and signage.

Treatment Control BMPs will include:

- Four vegetated swales capturing runoff from the new South Parking Lot.
- Three storm drain Inlet Inserts with forced, flow-through media filtration in the existing North Parking Lot.

Public Notice:

On January 12, 2012, receipt of the project application was posted on the San Diego Water Board web site to serve as appropriate notification to the public. No comments were received.

Fees:

Total Due: \$32,161.00

Total Paid: \$940.00 (Check No. 00834363) Total Paid: \$31,221.00 (Check No. 00835936)

CIWQS:

Regulatory Measure ID: 382843

Place ID: 775780 39834 Party ID: 524620

Person ID:

WDID 9 000002404

Recycled Paper

ATTACHMENT 2 DISTRIBUTION LIST

Ms. Meris Bantilan-Smith
U.S. Army Corps of Engineers
San Diego Field Office
meris.bantilan-smith@usace.army.mil

Mr. Eric Raffini
Wetlands Regulatory Office
U.S. Environmental Protection Agency, Region 9
R9-WTR8-Mailbox@epa.gov

State Water Resources Control Board Division of Water Quality 401 Water Quality Certification and Wetlands Unit Stateboard401@waterboards.ca.gov

U.S. Department of the Interior Fish and Wildlife Service 6010 Hidden Valley Road Carlsbad, CA 92011

Mr. Erich Lathers President BRG Consulting, Inc. erich@brginc.net

Certification No. 11C-118

ATTACHMENT 3

LOCATION MAPS

SAN DIEGO ASSOCIATION OF GOVERNMENTS PROJECT PLANS FOR THE SORRENTO VALLEY DOUBLE TRACK

GENERAL NOTES

- 1. FOR ALL EMERGENCIES AFFECTING THE TRACK AND TRAIN SAFETY, CALL NOTO'S 24 HOUR SECURITY OFFICE AT (760)
- 2. ALL PERSONNEL ENTERING THE RAILROAD RIGHT-OF-WAY SHALL COMPLY WITH NORTH COUNTY TRANSET DISTRICT (NCTO) REQUIREMENTS. FAILURE TO COMPLY WILL BE CROUNDS FOR TERMINATION OF MORK AND REVOCATION OF THE RIGHT-OF-ENTRY
- 3. WIS DWNS RIGHT-OF-WAY WITHIN THE PROJECT LIMITS. NCTD CONTROLS THE TRAIN OPERATIONS, ANTRAK AND BISE OPERATE TRAINS THROUGH RIGHT-OF-WAY.
- 4. PRIOR TO THE START OF CONSTRUCTION AND AT THE CONTRACTOR'S EXPENSE, ALL PERSONNEL INCLUDING SUBCONTRACTORS AND THIRD PARTIES SHALL COMPLETE NOTO'S CONTRACTOR SAFETY TRAINING COURSE, CONTACT ED SINGER AT (760) 966-6556 TO ARRANGE TRAINING, ALL PERSONNEL SHALL HAVE THE NCTD SAFETY STICKER AFFIXED TO THEIR HARD HAT.
- 5. THE CONTRACTOR SHALL ADHERE TO ALL REQUIREMENTS SET FORTH BY NCTDAN'S FOR JOINT ROE PERMIT, PROJECT PLANS AND SPECIFICATIONS, AND THE JOB SITE NOTO FLACMAN / EMPLOYEE-IN-CHARGE (EIC). THE NOTO FLAGMAN/EIC HAS SOLE RESPONSIBILITY TO PROTECT THE RAILROAD INFRASTRUCTURE AND OPERATIONS AT ALL TIMES. THE CONTRACTOR SHALL FOLLOW THE FLAGMAN/EIC'S DIRECTION.
- 6. NO WORK SHALL BE PERFORMED WITHIN THE RAILBOAD RIGHT-OF-WAY WITHOUT A RIGHT-OF-ENTRY PERMIT, FLAG REQUESTS SUBMITTED TO ED SINGER, NCTD, AND A NCTD FLADMAN PRESENT DIRING ALL CONSTRUCTION AND RELATED ACTIVITIES.
- T. THE CONTRACTOR SHALL COMPLY WITH ALL ENVIRONMENTAL AND THIRD PARTY PERMITS AS REQUIRED BY THE WORK.

- B. THE CONTRACTOR SHALL MAKE THE NECESSARY ARRANGEMENTS FOR FACH FOR PAPENT OPERATOR TO HAVE CONSTANT AND DIRECT RADIO CONTACT WITH THEIR FOREMAN. THE FOREMAN WILL IN TURN HAVE CONSTANT AND DIRECT CONTACT WITH THE NCTO FLASMAN/EIC.
- 9. THE CONTRACTOR SHALL HAVE THE PERMITTED STAMPED SET OF PLANS ON-SITE. WORK WILL BE TERMINATED BY NOTO SHOULD NO STAMPED PLANS BE ON-SITE.
- 10. THE CONTRACTOR SHALL CONTACT BOTD AT 17601 NEE-ESSE AR HOURS IN ADVANCE FOR ANY INSPECTIONS REQUIRED IN THE JOINT NETDAMES BOY PERMIT.
- 11. THE MOVEMENT OF TRAINS IS IMPREDICTABLE. TRAINS MAY APPROACH THE JOB SITE IN ANY DIRECTION, AT ANY SPEED, AT ANY TIME, AND MAY STOP AND OCCUPY THE TRACK WITHIN THE CONTRACTOR'S WORK ZONE FOR AN UNDETERMINED PERIOD OF TIME.
- 12. ABSOLUTE NORK WINDOWS SHALL BE ESTABLISHED PER THE TECHNICAL SPECIFICATIONS.
- 13. NO PERSONNEL SHALL CROSS ANY TRACK WITHOUT THE APPROVAL FROM THE NOTO FLADMAN,
- 14. CHLY THE NCTO FLAGMAN IS PERMITTED TO PERFORM FLAGGING OPERATIONS WITHIN THE RAILROAD RIGHT-OF-WAY.
- 15. CONTRACTOR SHALL MAINTAIN SAFE PUBLIC ACCESS ALONG ACCESS HOUTES THAT ARE USED BY THE CONTRACTOR.
- 16. CONTRACTOR IS RESPONSIBLE FOR SECURING THE WORK SITE AND STORAGE AREAS TO PROTECT THEMSELVES AND PUBLIC AGAINST THEFT OR VANDALISM.

IMPORTANT NOTICE

SECTION 4216/4217 OF THE COVERNMENT CODE REQUIRES A DIG ALERT IDENTIFICATION NUMBER BE ISSUED BEFORE A "PERMIT TO EXCAVATE" WILL BE VALID. FOR YOUR DIG ALERT L.D. NUMBER CALL UNDERGROUND SERVICE ALERT TOLL FREE 1-800-422-4133 TWO WORKING DAYS BEFORE YOU DIG. ALSO, NOTIFY NOTO FOR SIGNALING MARK-DUTS.

SAN CLEMENTE SAN ONOFRE STUART MESA FALLBROOK JUNCTION OCEANSIDE CARLSBAD VILLAGE PROJECT LOCATION. CARLSBAD POINSETTIA ENCINITAS SOLANA BEACH PACIFIC. DEL MAR OCEAN SORRENTO OLD TOWN SAN DIEGO VICINITY MAP NO SCALE

RAILROAD EMERGENCY 24-HOUR CONTACT NO. 760-966-6700

CONFORMED XXXX

90% SUBMITTAL NOT FOR CONSTRUCTION

(TIMETABLE EAST)

SORRENTO 805 PROJECT LOCATION

SOLEDAD

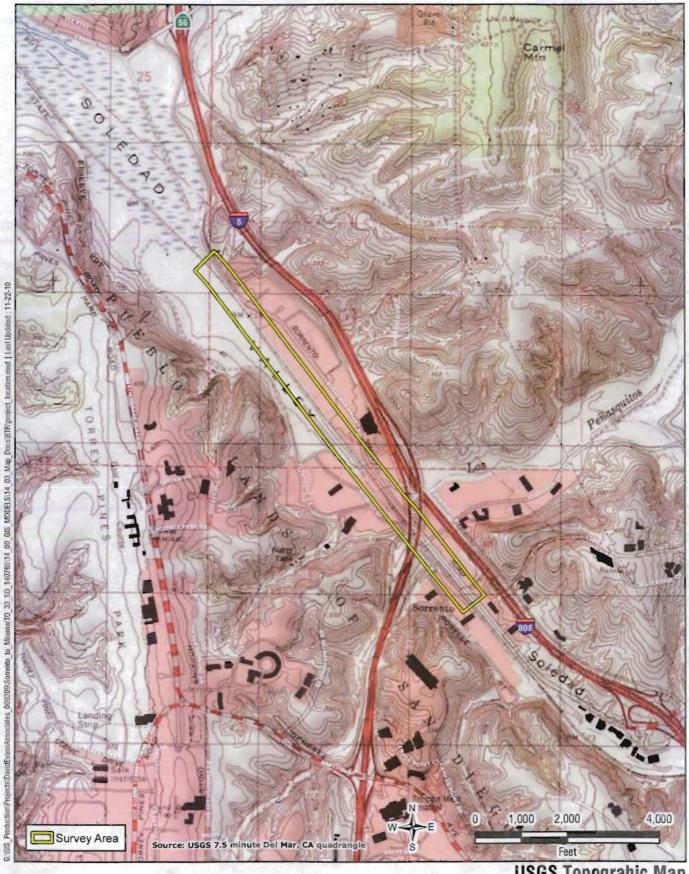
LOCATION MAP NO SCALE

TO CP DEL MAR COMMENT ... E EXISTING MT-2 Y MI 1-5 JOS PENESOUTOS DIEEN

SORRENTO VALLEY DOUBLE TRACK

TITLE SHEET

SVDT-TLOI X OF XX AS NOTED



ONE COMPANY | Many Solutions =

USGS Topograhic Map
FIGURE 2
SANDAG | Sorrento Valley Double Track | BTR



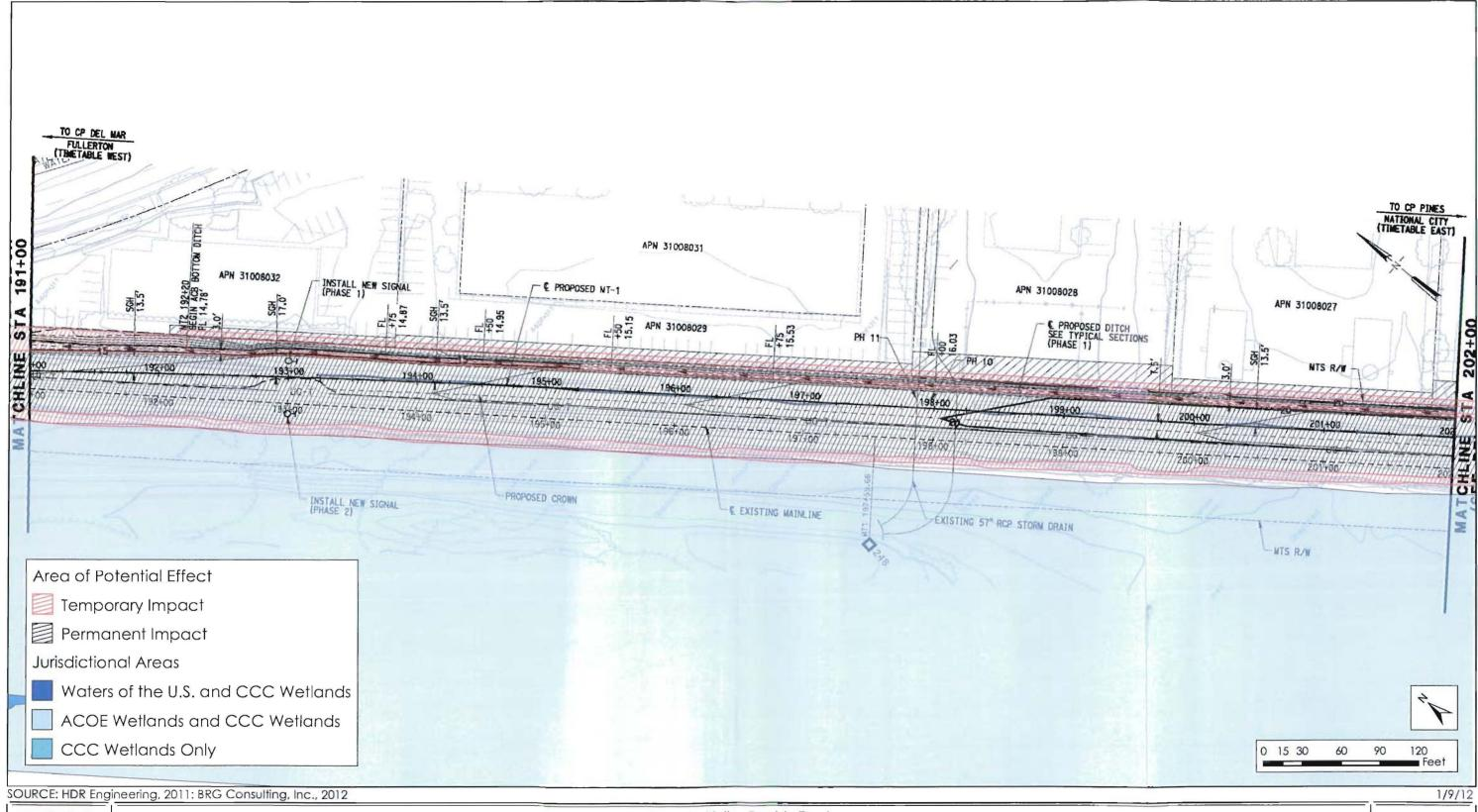
ONE COMPANY | Many Solutions "

Regional and Vicinity Map FIGURE 1
SANDAG | Sorrento Valley Double Track | BTR

Certification No. 11C-118

ATTACHMENT 4

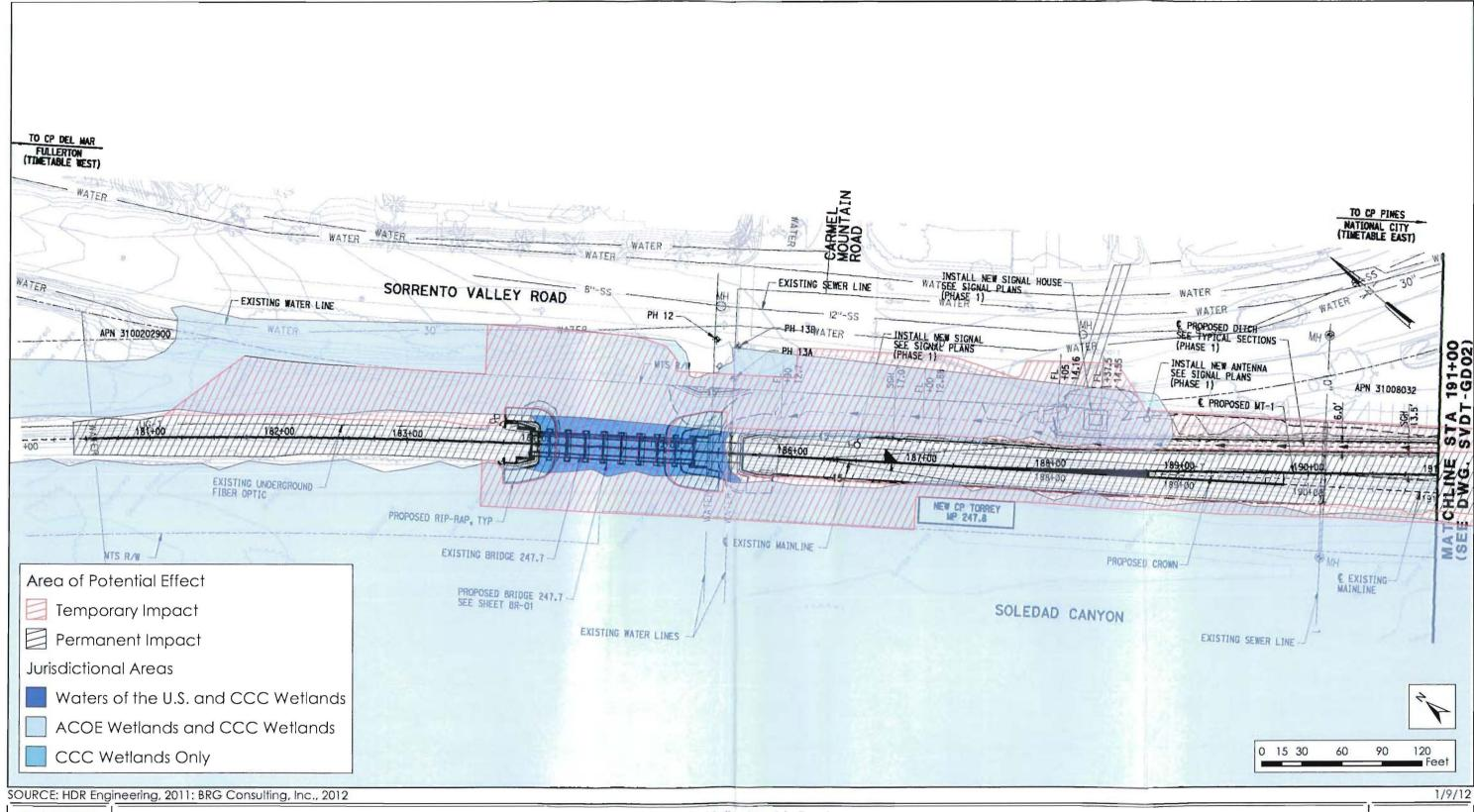
SITE FIGURES



Sorrento Valley Double Track

Impact Areas and CCC Jurisdictional Areas with Grading and Drainage Plans

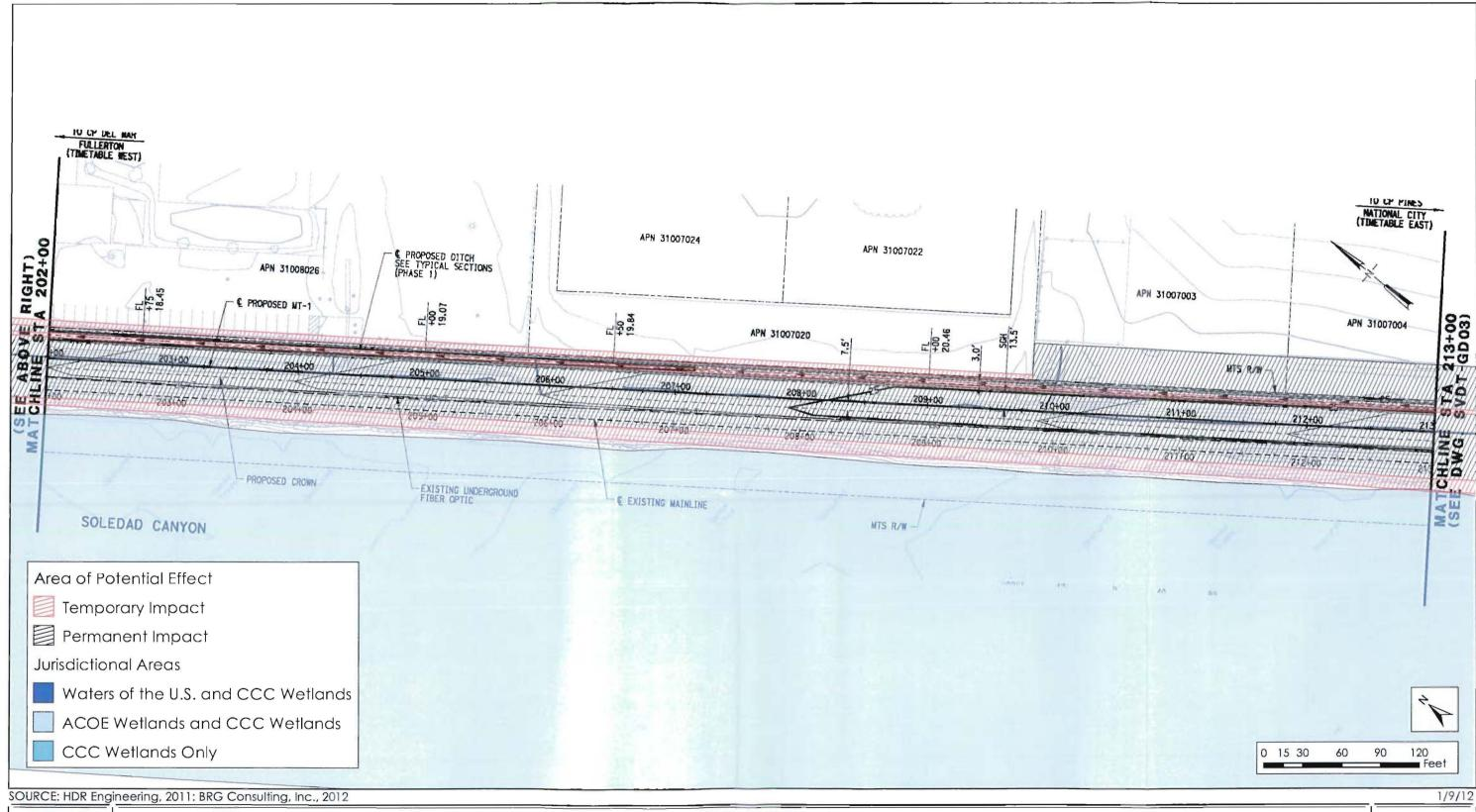
STA 191 to STA 202



Sorrento Valley Double Track

Impact Areas and CCC Jurisdictional Areas with Grading and Drainage Plans

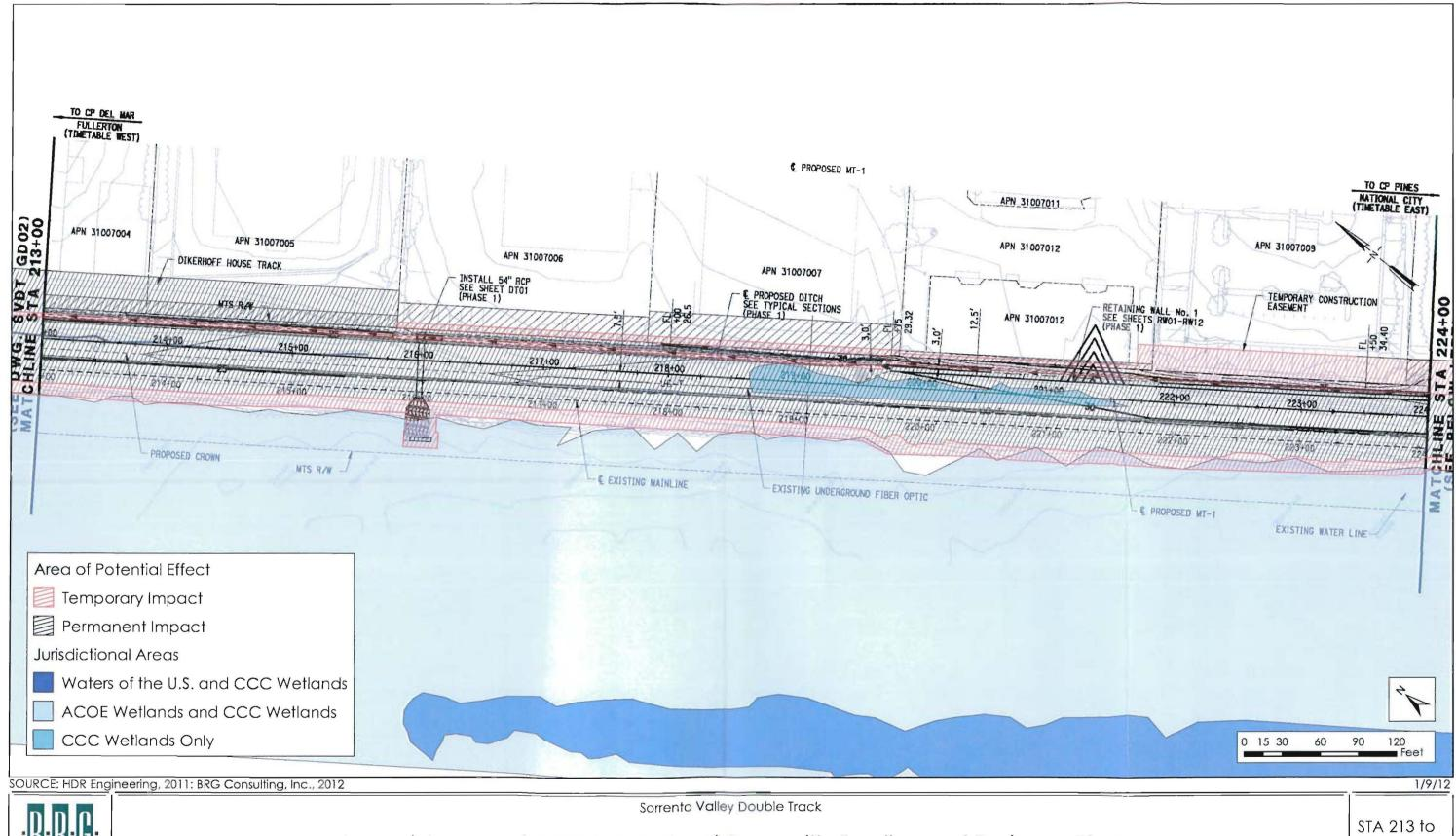
STA 180 to STA 191



Sorrento Valley Double Track

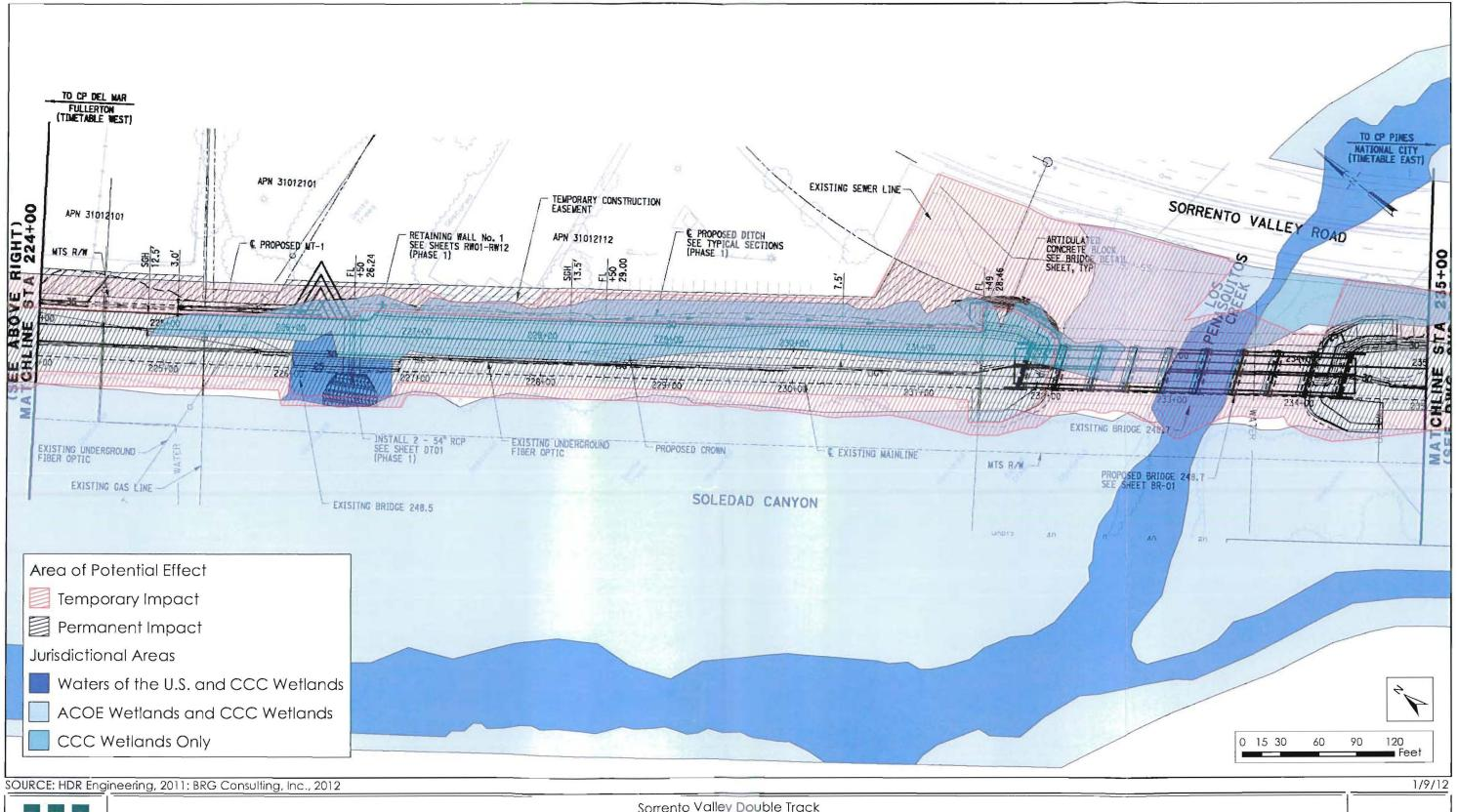
Impact Areas and CCC Jurisdictional Areas with Grading and Drainage Plans

STA 202 to STA 213



Impact Areas and CCC Jurisdictional Areas with Grading and Drainage Plans

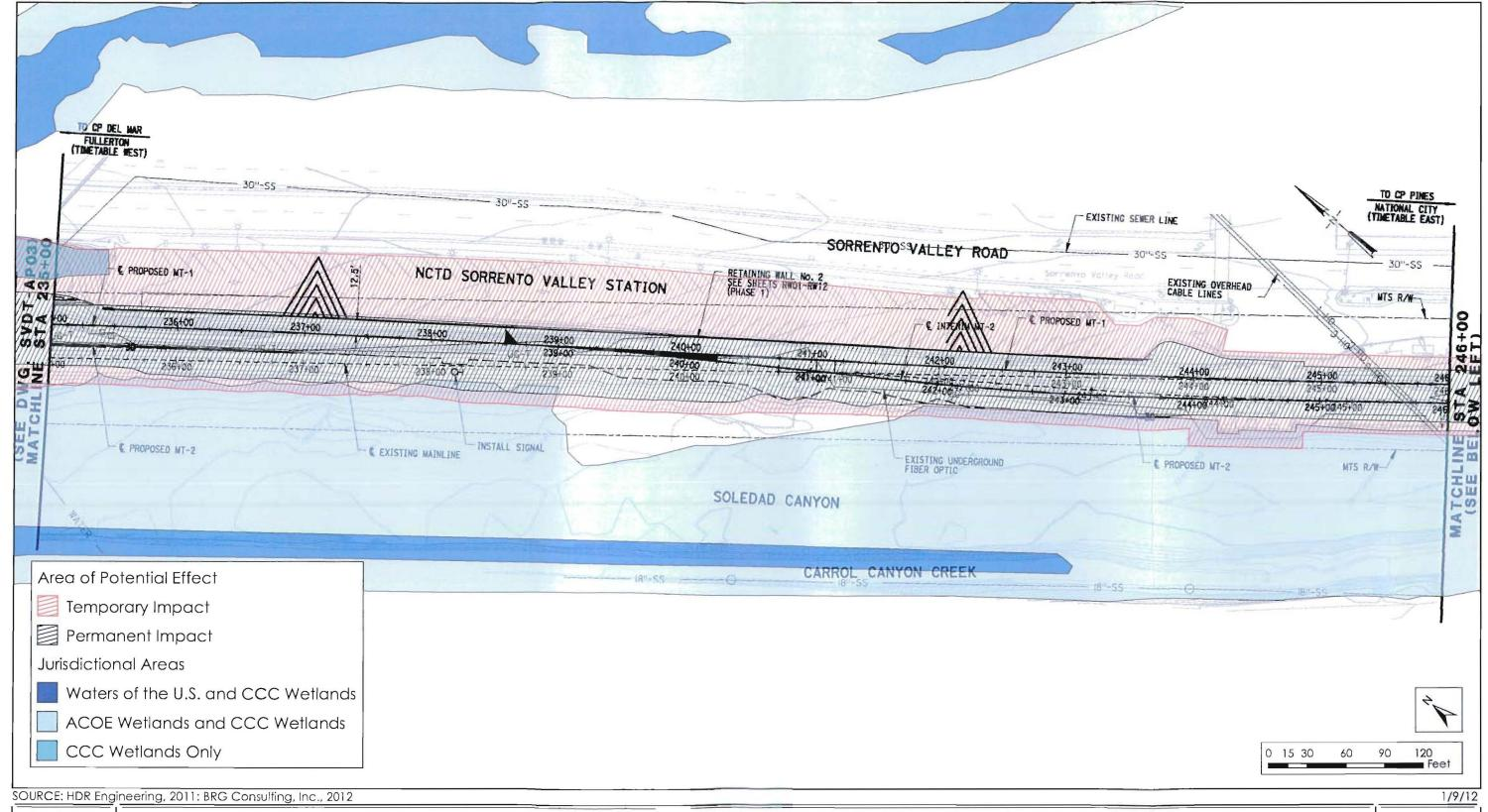
STA 213 to STA 224



Sorrento Valley Double Track

Impact Areas and CCC Jurisdictional Areas with Grading and Drainage Plans

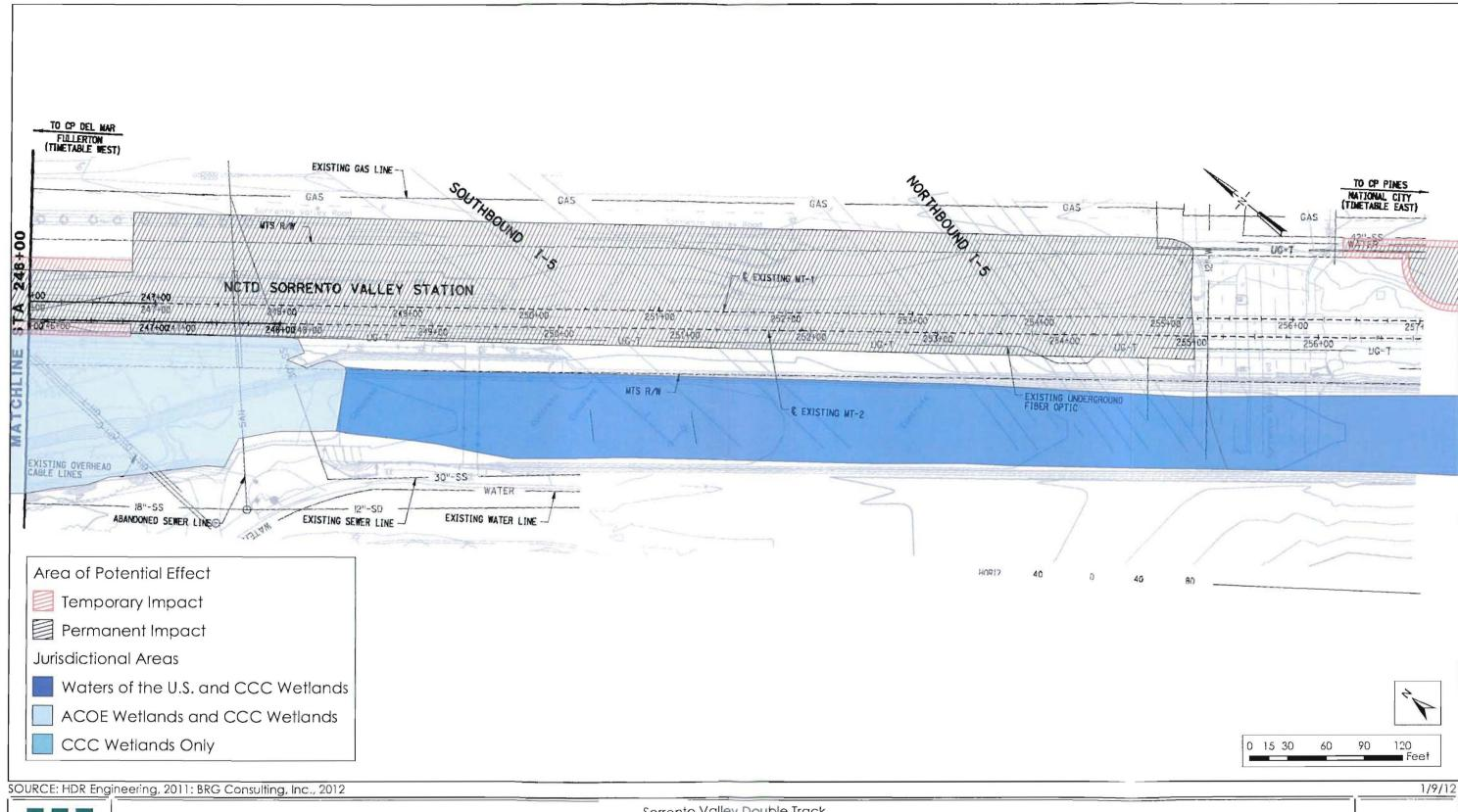
STA 224 to STA 235



Sorrento Valley Double Track

Impact Areas and CCC Jurisdictional Areas with Grading and Drainage Plans

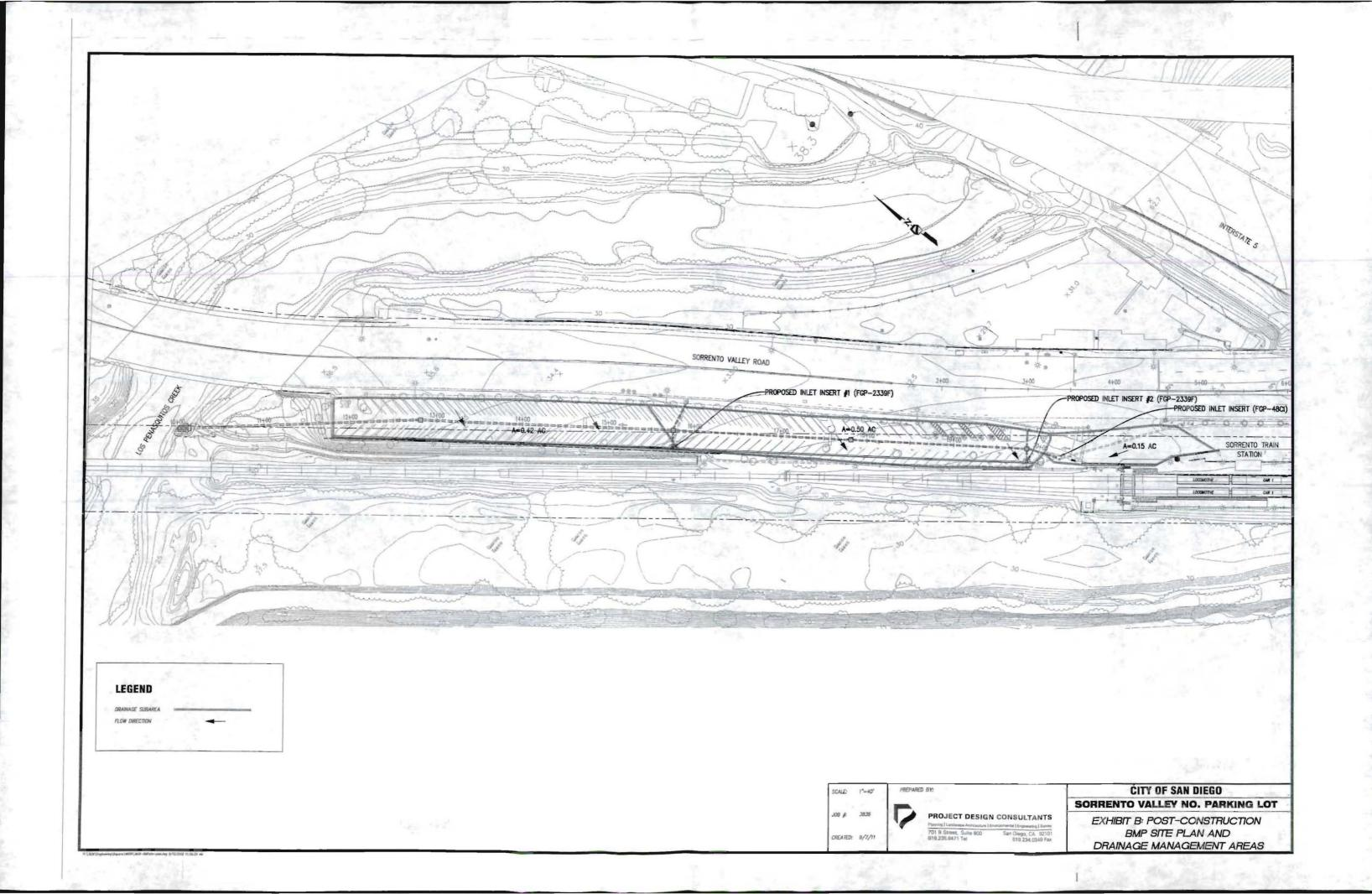
STA 235 to STA 246

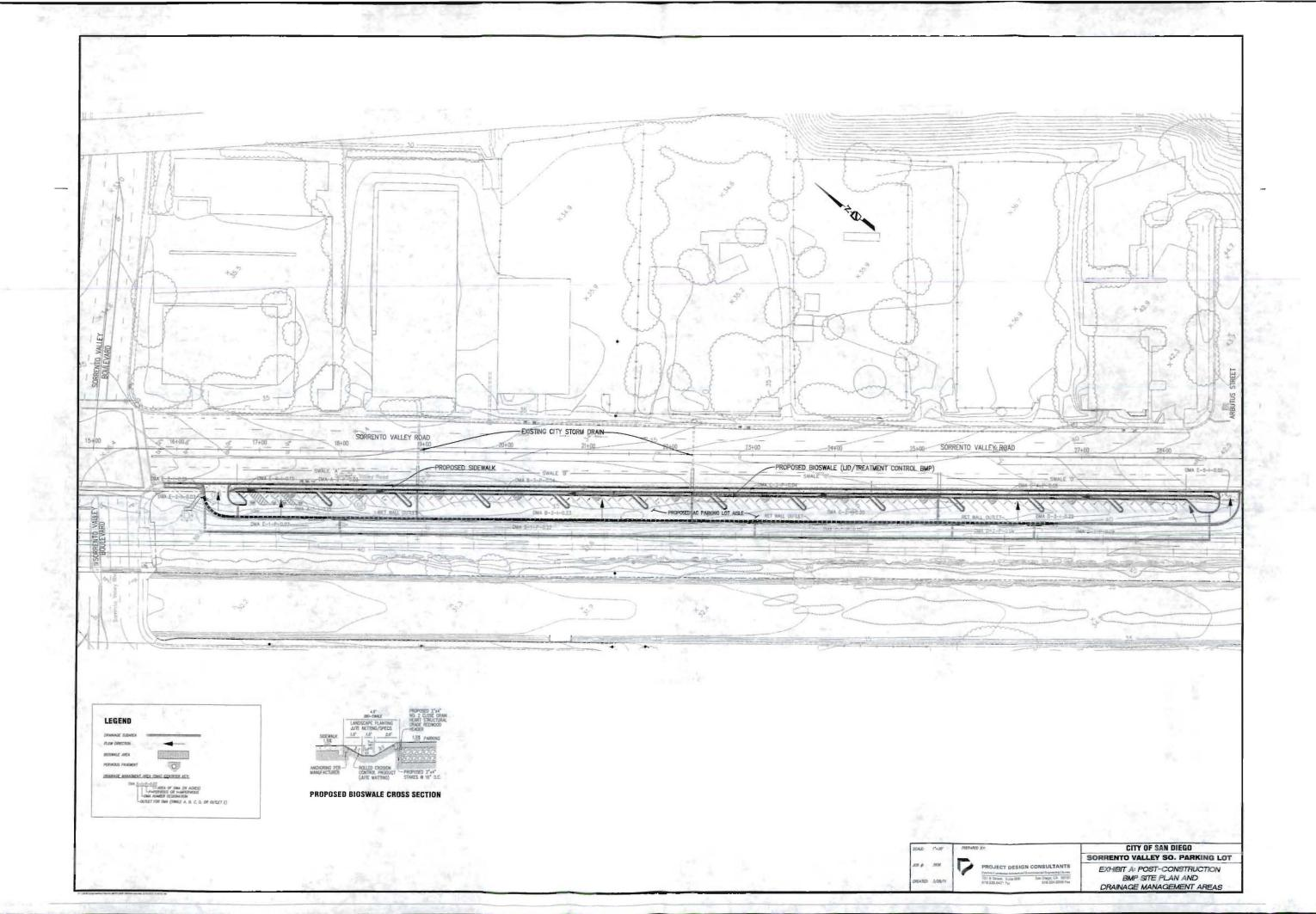


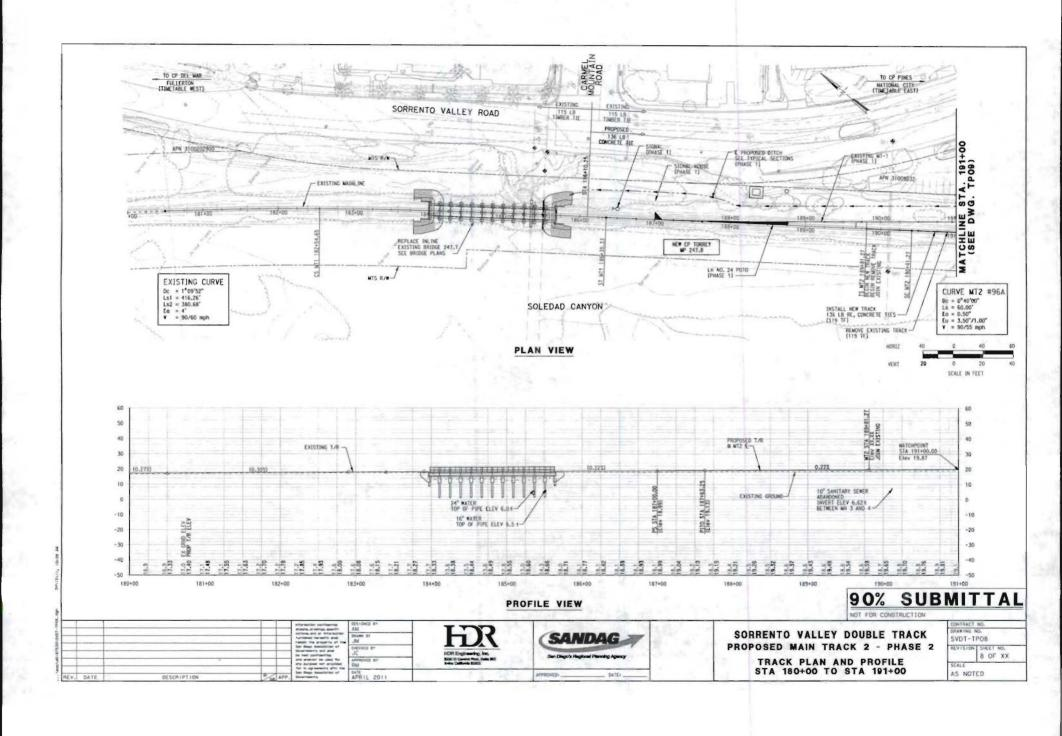
Sorrento Valley Double Track

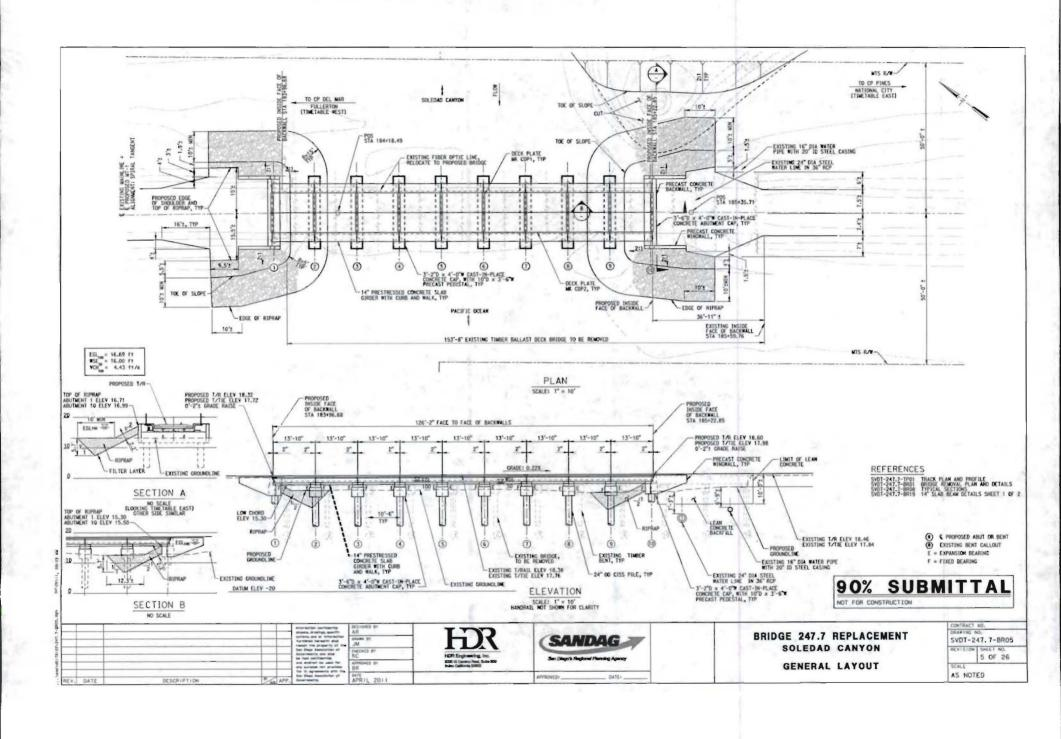
Impact Areas and CCC Jurisdictional Areas with Grading and Drainage Plans

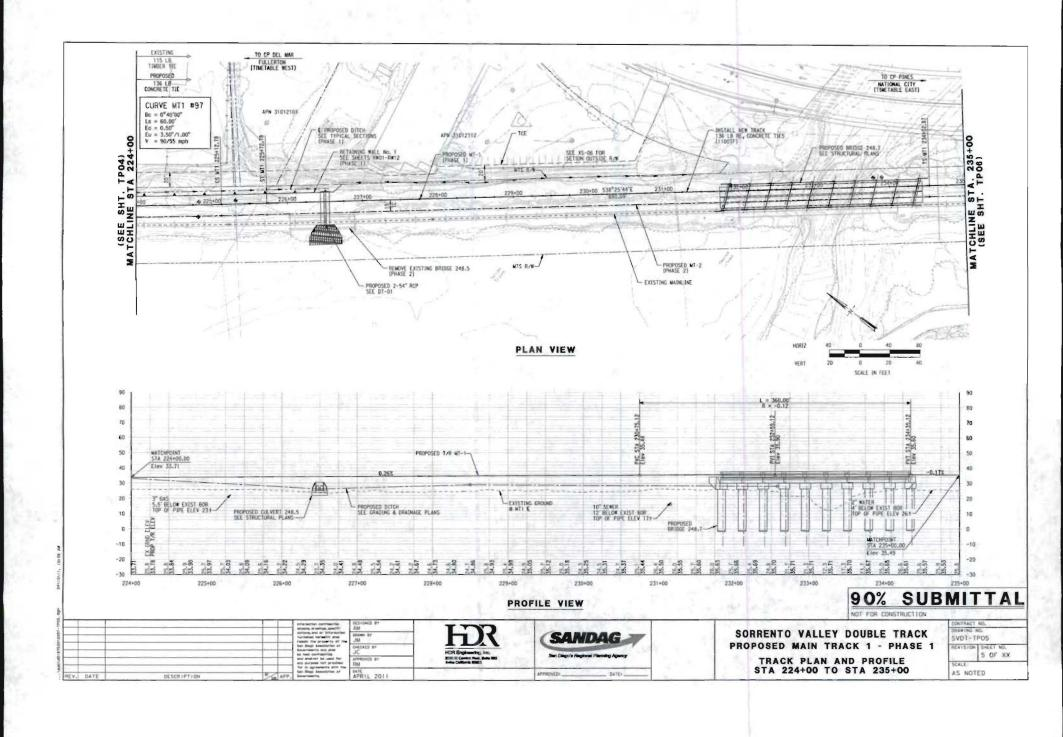
STA 246 to STA 257

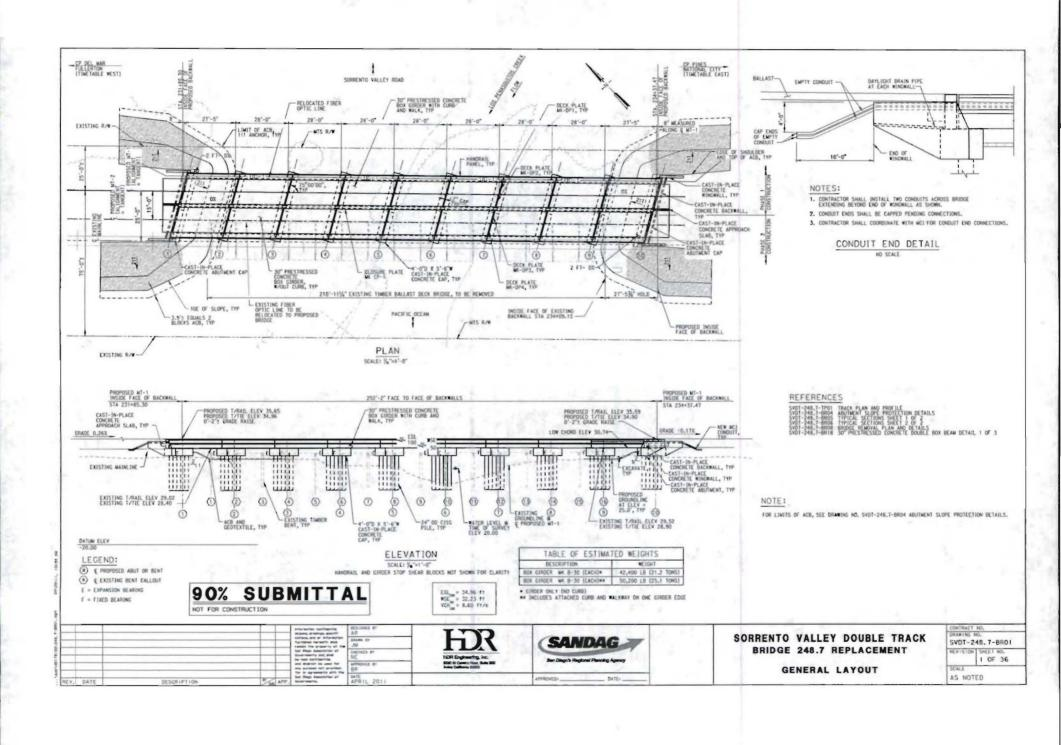


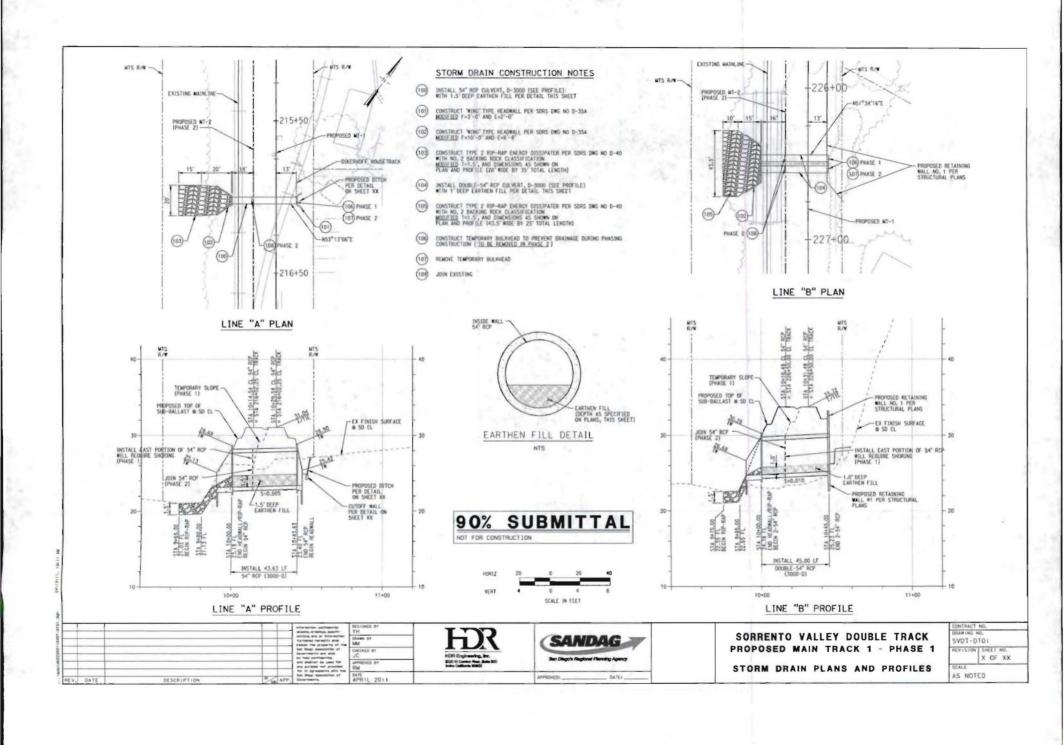






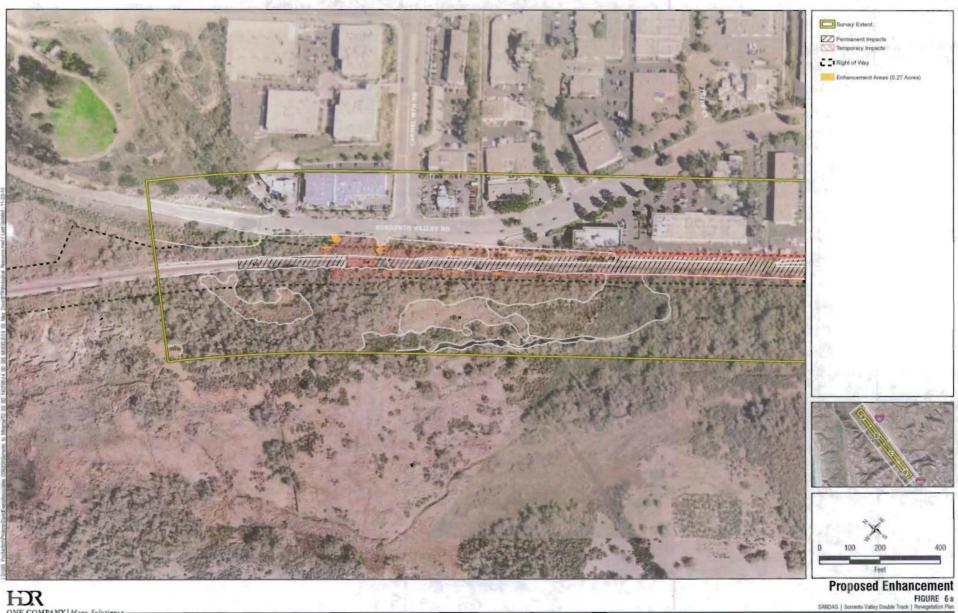







ATTACHMENT 5

MITIGATION FIGURES



ONE COMPANY | Many Solutions -



ONE COMPANY | Many Solutions -



ONE COMPANY | Many Solutions -





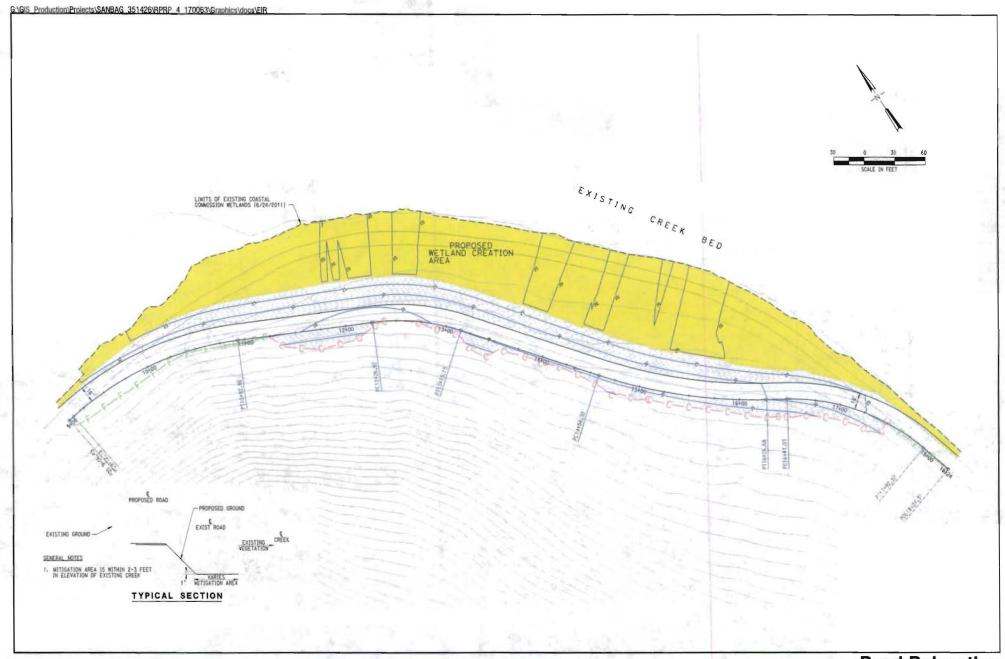


FR ONE COMPANY | Many Solutions = ___



ONE COMPANY | Many Salutions -









ER
ONE COMPANY | Many Solutions *

Torrey Pines State Park off-site mitigation area

SANDAG | Sorrento Valley Double Track | Conceptual Wetland Mitigation and Monitoring Plan

