CALIFORNIA REGIONAL WATER QUALITY CONTROL BOARD SAN DIEGO REGION

CLEANUP AND ABATEMENT ORDER NO. R9-2022-0007

AN ORDER DIRECTING LOCKHEED MARTIN CORPORATION TO CLEAN UP OR ABATE THE EFFECTS OF WASTE DISCHARGED FROM THE FORMER TOW BASIN AND FORMER MARINE TERMINAL AND RAILWAY FACILITIES AT 3380 NORTH HARBOR DRIVE AND 1160 HARBOR ISLAND DRIVE TO THE EAST BASIN OF HARBOR ISLAND IN SAN DIEGO BAY, SAN DIEGO, CALIFORNIA

The California Regional Water Quality Control Board, San Diego Region (San Diego Water Board), finds that:

- 1. Legal and Regulatory Authority. This Order conforms to and implements (1) policies and requirements of the Porter-Cologne Water Quality Control Act (division 7 of the California Water Code (Water Code), commencing with section 13000) including sections 13267 and 13304; (2) applicable state and federal regulations; (3) all applicable provisions of statewide Water Quality Control Plans adopted by the State Water Resources Control Board (State Water Board) and the Water Quality Control Plan for the San Diego Basin (Basin Plan)¹ adopted by the San Diego Water Board, including beneficial uses, water guality objectives, and implementation plans; (4) State Water Board policies and regulations, including Resolution No. 68-16, Statement of Policy with Respect to Maintaining High Quality of Waters in California (Resolution No. 68-16), Resolution No. 92-49, Policies and Procedures for Investigation and Cleanup and Abatement of Discharges under Water Code Section 13304 (Resolution 92-49), and the Water Quality Control Plan for Enclosed Bays and Estuaries of California – Sediment Quality Provisions (Sediment Quality Provisions)²; and (5) relevant standards, criteria, and advisories adopted by other state and federal agencies.
- 2. Statewide Enclosed Bays and Estuaries Plan Amendments. The State Water Board adopted the Water Quality Control Plan for Enclosed Bays and Estuaries of California (Bays and Estuaries Plan) on May 16, 1974. Water Code section 13393 requires the State Water Board to develop Sediment Quality Objectives (SQOs) for toxic pollutants for California's enclosed bays and estuaries. Amendments to the Bays and Estuaries Plan, including the Sediment Quality Provisions, and SQOs are described in further detail below.

¹<u>https://www.waterboards.ca.gov/sandiego/water_issues/programs/basin_plan/docs/R9</u> <u>Basin_Plan.pdf</u>

²https://www.waterboards.ca.gov/water_issues/programs/bptcp/docs/sediment/sed_qual_ _provs.pdf

- a. **Amendments to the Bays and Estuaries Plan.** The following describes significant amendments and resolutions to the Bays and Estuaries Plan adopted by the State Water Board:
 - i. The State Water Board adopted Resolution No. 2008-0070, Adoption of a Water Quality Control Plan for Enclosed Bays and Estuaries – Part 1 Sediment Quality (Sediment Quality Plan), on September 16, 2008. The U.S. Environmental Protection Agency (EPA) approved the Sediment Quality Plan on August 25, 2009. The Sediment Quality Plan includes narrative SQOs to protect benthic communities from direct exposure to toxic pollutants and protect human health from exposure to contaminants in seafood that bioaccumulate into tissue and sediment. The Sediment Quality Plan also includes an implementation program for the narrative SQOs.
 - ii. The State Water Board adopted Resolution No. 2011-0017, Amendments to the Water Quality Control Plan for Enclosed Bays and Estuaries – Part 1 Sediment Quality, on April 6, 2011. The amended Sediment Quality Plan consists of a narrative SQO protecting wildlife and resident finfish from pollutants in sediments. The Office of Administrative Law (OAL) approved the narrative SQO on June 8, 2011, and submitted the narrative SQO to EPA on September 28, 2011.
 - iii. The State Water Board adopted Resolution No. 2018-0028, Adoption of Amendments to the Water Quality Control Plan for Enclosed Bays and Estuaries: Sediment Quality Provisions, and the Staff Report Including the Substitute Environmental Documentation, on June 5, 2018, which approved amendments to the Sediment Quality Plan – Sediment Quality Provisions . OAL and EPA approved the Sediment Quality Provisions on November 14, 2018, and March 19, 2019, respectively, which took immediate effect for the purposes of the Clean Water Act (CWA). The Sediment Quality Provisions provide a more prescriptive framework to address human health and exposure to contaminants in seafood. The tools, indicators, and framework described in the Sediment Quality Provisions, together with the previously adopted provisions of the Bays and Estuaries Plan, are planned for future incorporation into the Water Quality Control Plan for Inland Surface Waters and Enclosed Bays and Estuaries Plan, upon adoption by the State Water Board.
 - iv. By specific language, Chapter III.A.1.b of the Sediment Quality Provisions does not exempt ongoing sediment cleanups from complying with the SQOs.³

³ Chapter III.A.1.b of the Sediment Quality Provisions provides exemptions to the supersession provisions for existing sediment cleanup sites where a site assessment was completed and submitted to the Regional Water Quality Control Board by February

- b. Sediment Quality Provisions. The Sediment Quality Provisions integrate chemical and biological measures to determine if sediment-dependent biota are protected or degraded as a result of exposure to toxic pollutants⁴ in sediment in order to protect benthic⁵ communities in enclosed bays⁶ and estuaries,⁷ human health, wildlife, and resident finfish. The Sediment Quality Provisions include (1) the narrative SQOs as listed below, (2) identification of the beneficial uses that these SQOs are intended to protect, and (3) a program of implementation for each SQO.
- c. **Sediment Quality Objectives.** The Sediment Quality Provisions contain the narrative SQOs that protect the beneficial uses designated for San Diego Bay as further described in Finding 9. The narrative SQOs include the following protections:
 - i. Aquatic Life Benthic Community Protection. Pollutants shall not be present in sediments in quantities that, alone or in combination, are toxic to benthic communities in bays and estuaries of California. This narrative objective shall be implemented using the integration of multiple lines of

⁵ Benthic: Living on or in bottom of the ocean, bays, and estuaries, or in the streambed. ⁶ Enclosed bays: Indentations along the coast that enclose an area of oceanic water within distinct headlands or harbor works. Enclosed bays include all bays where the narrowest distance between headlands or outermost harbor works is less than 75 percent of the greatest dimension of the enclosed portion of the bay. This definition includes, but is not limited to: Humboldt Bay, Bodega Harbor, Tomales Bay, Drakes Estero, San Francisco Bay, Morro Bay, Los Angeles Harbor, Upper and Lower Newport Bay, Mission Bay, and San Diego Bay.

⁷ Estuaries: Waters at the mouths of streams that serve as mixing zones for fresh and ocean waters during a major portion of the year. Mouths of streams that are temporarily separated from the ocean by sandbars shall be considered as estuaries. Estuarine waters will generally be considered to extend from a bay or the open ocean to the upstream limit of tidal action but may be considered to extend seaward if significant mixing of fresh and salt water occurs in the open coastal waters. The waters described by this definition include, but are not limited to, the Sacramento-San Joaquin Delta as defined by Section 12220 of the Water Code, Suisun Bay, Carquinez Strait downstream to Carquinez Bridge, and appropriate areas of the Smith, Klamath, Mad, Eel, Noyo, and Russian Rivers. Mixing zones are a limited zone within a receiving water that is allocated for mixing with a wastewater discharge where water quality criteria can be exceeded without causing adverse effects to the overall water body.

^{19, 2008.} Because LMC completed its site assessment in June 2012, it is not exempt from complying with the Sediment Quality Provisions.

⁴ Pollutants: Defined in section 502(6) of the Clean Water Act as "dredged spoil, solid waste, incinerator residue, filter backwash, sewage, garbage, sewage sludge, munitions, chemical wastes, biological materials, radioactive materials, heat, wrecked or discarded equipment, rock, sand, cellar dirt and industrial, municipal, and agricultural waste discharged into water."

evidence (MLOE) as described in Chapter IV.A.1 of the Sediment Quality Provisions .

- ii. **Human Health.** Pollutants shall not be present in sediments at levels that will bioaccumulate in aquatic life to levels that are harmful to human health in bays and estuaries of California. This narrative objective shall be implemented as described in Chapter IV.A.2 of the Sediment Quality Provisions .
- iii. **Wildlife and Resident Finfish.** Pollutants shall not be present in sediments at levels that alone or in combination are toxic to wildlife and resident finfish by direct exposure or that bioaccumulate in aquatic life at levels that are harmful to wildlife or resident finfish by indirect exposure in bays and estuaries of California. This narrative objective shall be implemented as described in Chapter IV.A.3 of the Sediment Quality Provisions .
- 3. Geographic Extent of the Site. As shown on Figure 1, the geographic extent of the site (Site) addressed in this Cleanup and Abatement Order (CAO) is the western portion of the East Basin of Harbor Island in the northern portion of San Diego Bay. The Site comprises the nearshore and offshore areas shown on Figure 1. The Site is defined by the spatial (vertical and lateral) and temporal distribution of marine sediment(s) in the East Basin of Harbor Island that are impacted by discharges of waste at chemical concentrations that threaten the beneficial uses for San Diego Bay listed below in Finding 9 and in Table 2-3 of the Basin Plan.

Cleanup and Abatement Order No. R9-2022-0007

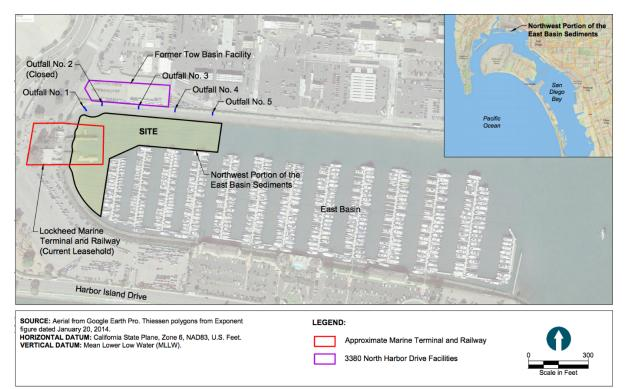


Figure 1. Site Location in the Northwest Portion of the East Basin of Harbor Island

- 5. Persons Responsible for the Waste Discharges. General Dynamics Corporation (GD), Lockheed Martin Corporation (LMC), Rohr Marine Inc. (RMI), and the San Diego Unified Port District (Port District) (collectively, Dischargers) are responsible for discharges of wastes to sediments in the East Basin of Harbor Island in San Diego Bay. Various waste constituents originated at facilities owned and/or operated by these parties and were discharged directly or transported to the East Basin of Harbor Island, where they cause or threaten to cause a condition of pollution and an increased health risk to human consumers of fish.⁸ Pursuant to the terms of a settlement agreement reached by the Dischargers in a separate lawsuit concerning the Site, the San Diego Water Board is only issuing this CAO to LMC. The Board reserves the right to name any additional parties, including any of the parties listed under this section, and to amend and/or reissue this CAO for any reason. This includes, but is not limited to, a scenario in which the work set forth in this CAO is not adequately performed or completed by LMC, in which case the Board reserves the right to amend this CAO and reissue it to all Dischargers. The following list further describes the ownership and operations conducted by the Dischargers:
 - a. **General Dynamics Corporation.** The Tow Basin Facility was an onshore facility adjacent to the northern boundary of the Site. GD and its subsidiary (Convair) operated the Tow Basin Facility from its inception in 1954 until 1970. The Tow Basin Facility consisted of a building and an open-top concrete water tank within the building, used by Electric Boat, a division of Convair, to test and develop hull designs for deep submersible vehicles and seaplanes. The Tow Basin Facility was demolished in 2004.
 - b. Lockheed Martin Corporation. LMC and its various entities operated at the Tow Basin Facility from 1970 until 1983 and from 1986 to 1991. In 1970, LMC purchased the Tow Basin Facility and sublet the property from Convair. LMC continued to use the Tow Basin Facility to test hull designs until 1983. LMC leased the Tow Basin Facility from the Port District from 1986 to 1991, at which time ownership of the Tow Basin Facility reverted to the Port District.

The Marine Terminal and Railway facility (Railway Facility) consists of the onshore structure adjacent to the western boundary of the Site and the pier and railway structures extending offshore into the Site (see current leasehold on Figure 1). The Port District owns the Railway Facility and leased the facility to various LMC entities since 1966. Lockheed Aircraft Company began leasing the Railway Facility in April 1966.

A deep submergence vehicle owned by Lockheed Missiles and Space Company began operating from the Railway Facility in 1969. In 1971, the lease was assigned to Lockheed Missiles and Space Company. From 1971 through 2009 deep submergence vehicle and deep submergence rescue vehicle maintenance operations were conducted at the Railway Facility. In 1981, the deep submergence rescue vehicle maintenance operations were conducted at the

⁸ The Port District bears responsibility as a Discharger because it leased the facilities to the parties that owned and/or operated at the Site where waste constituents originated and were discharged directly or transported to the East Basin of Harbor Island.

Railway Facility. In December 1983, LMC assigned the leases for the Railway Facility to Lockheed Advanced Marine Systems. In June 1989, Lockheed Missiles and Space Company assigned the leases for the Railway Facility to Lockheed Engineering and Sciences Company. In June 2010, LMC assigned Railway Facility operations and the lease obligations to a division of LMC. LMC renewed the lease for five consecutive five-year options beginning in 1990 and ending in 2015. Decommissioning of the Railway Facility is being planned as part of the Port District's Landside Demolition and Waterside Demolition phases as indicated in its Environmental Impact Report.⁹

- c. **RMI.** In 1983 RMI purchased the Tow Basin Facility from LMC and leased the associated parcel from the Port District. RMI conducted similar industrial operations to those of LMC until 1986.
- d. **Port District/Port of San Diego.** In 1986 the Port District took ownership of the Tow Basin Facility when RMI relinquished the structures due to bankruptcy.
- 6. **Unauthorized Discharge of Wastes.** The Site comprises the area of the East Basin of Harbor Island where marine sediment has been contaminated by discharges from the former Tow Basin Facility and the Railway Facility. The area of the two former facilities was submerged tideland until 1941 at which time the area was reclaimed by placement of hydraulic fill material (Figure 1).

Five outfalls are located along the north shoreline of the East Basin of Harbor Island that discharged wastes to the Site (Figure 1). A 48-inch-diameter reinforced concrete pipe (RCP) storm drain outfall (Outfall No. 1) is located in the northwest corner of the basin and drains the adjacent hotel parking lot and part of an airport parking lot. A 30-inch-diameter RCP closed outfall (Outfall No. 2) is located east of the 48-inch-diameter pipe that is on the former Tow Basin Facility. Another active RCP 30-inch-diameter outfall drains the Harbor Police site and adjacent parking lot (Outfall No. 3). A portion of Outfall No. 3 within the former Tow Basin Facility was partially replaced and the remainder of the line and catch basins were cleaned as part of site demolition activities.

The following describes the use and discharge of chemicals of concern from the former Tow Basin Facility and the Railway Facility:

a. Former Tow Basin Facility (3380 North Harbor Drive). The former Tow Basin Facility parcel is approximately 61,630 square feet in area and included a 13,000-square-foot building. The area was the site of a variety of industrial facilities. An open-top concrete water tank within the building was used to test various hull designs of boats, submersible vehicles, and seaplanes. A steep seawall is located on the south side of the former Tow Basin Facility parcel sloping southerly to the Site. Discharges of polychlorinated biphenyls (PCBs), metals, and other pollutant wastes to San Diego Bay throughout the years

⁹ Harris & Associates. 2020. Final Environmental Impact Report: Lockheed Martin Harbor Island Facilities Demolition and Sediment Remediation Project. October.

resulted in the accumulation of contaminants in Site sediments. Paint samples from the open-top concrete water tank surfaces from the former Tow Basin Facility, inside and out, were reported to contain approximately 3 to 6 percent PCBs (Aroclor 1254).¹⁰ PCBs were also detected in the paint that was hydroblasted from the structure at the former Tow Basin Facility.

Multiple sediment investigations have been conducted at the Site adjacent to the former Tow Basin Facility and the Railway Facility. The sampling results indicate that PCBs are present in Site sediments, with the highest concentrations of PCBs located closest to the former Tow Basin Facility outfalls (Outfalls Nos. 1 and 2; Figure 1). In September 2010, sediment samples were collected from five stations within the Site (Figure 2). Sediment toxicity, chemistry, and benthic infauna samples collected from the Site were analyzed, and the results integrated using the benthic triad method in the Sediment Quality Plan¹¹ to determine whether the benthic community was adversely impacted by exposure to wastes discharged to the sediment. The benthic communities at two of the five stations were determined to be *Likely Impacted* due to exposure to wastes, and one station was determined to be *Possibly Impacted*.¹²

¹⁰ CH2M Hill. 1998. PCB Investigation, San Diego Tow Basin. Prepared for Lockheed Martin Missiles and Space, General Dynamics, and San Diego Unified Port District. January.

¹¹<u>https://www.waterboards.ca.gov/water_issues/programs/bptcp/docs/sediment/sed_qlty_part1.pdf</u>

¹² Haley & Aldrich, Inc. 2011. Report on Sediment Quality Objectives Sampling, Former Tow Basin, East Basin of San Diego Bay, San Diego, California. March 10.



Figure 2. Locations of Sediment Sample Stations within the Former Tow Basin Site in the East Basin of Harbor Island

b. Former Railway Facility (1160 Harbor Island Drive). The Railway Facility consists of a laboratory building (constructed 1965-1966) and a pier and railway that extended into the western portion of the East Basin of Harbor Island. The Railway Facility was the site of a variety of maintenance and industrial activities. Historical use of mercury and other hazardous materials within the laboratory building could have resulted in a release of these materials to the drains within the building. A transformer existed adjacent to the laboratory building that could have leaked fluids containing PCBs. Various wastes, including mercury, waste and mixed oil, halogenated solvents, oxygenated solvents, and organic solids with halogens, were reported to be stored at several locations at the Railway Facility including the pier, as well as inside and outside of the laboratory building.

Pursuant to San Diego Water Board Investigative Order No. R9-2011-0026 (2011 IO), sediments at three stations in the vicinity of the Railway Facility were sampled and analyzed, and the results integrated using the benthic triad method of the Sediment Quality Plan (Figure 3). The benthic communities at each of the three sediment stations were classified as *Likely Impacted* due to exposure to wastes. Based on soil, groundwater, catch basin, building material, and sediment sampling results, the San Diego Water Board determined the chemicals of concern at the Site to be divalent metals, mercury, and PCBs.¹³

¹³ San Diego Water Board. 2014. Comments on Site Assessment Report for Lockheed Marine Terminal and Railway. February 13.

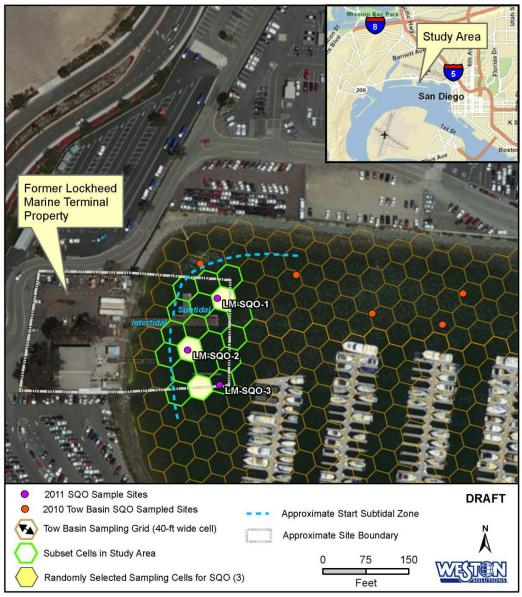


Figure 3. Locations of Sediment Sample Stations within the Former Lockheed Marine Terminal Site in the East Basin of Harbor Island

- 7. **Regulatory History 2011 through 2016.** A summary of the regulatory history from 2011 to 2016 is below:
 - a. June 2011. The San Diego Water Board issued the 2011 IO to LMC pursuant to Water Code section 13267 on June 6, 2011. The 2011 IO was issued to LMC based on the results of the sediment sampling and analysis reported in 2009.¹⁴
 - b. September 2011. LMC submitted to the San Diego Water Board a Site Assessment Work Plan for the sampling and analysis of onshore soil and groundwater and offshore sediments, as required by the 2011 IO.
 - c. February 2012. LMC submitted to the San Diego Water Board a revised Site Assessment Work Plan.
 - d. June 2012. LMC requested the San Diego Water Board amend the 2011 IO to name the Port District as a discharger. LMC also requested that an amended 2011 IO require the investigation of Outfall No. 1 and dischargers to this outfall. In November 2012, the San Diego Water Board declined LMC's request.
 - e. June 2012. LMC submitted to the San Diego Water Board the final Site Assessment Report.
 - f. November 2012-2013. LMC and GD submitted to the San Diego Water Board a Stressor Identification Work Plan and Draft Stressor Identification Report. San Diego Water Board staff provided comments on the Draft Stressor Identification Report; however, no response was submitted to the Board by LMC or GD.
 - g. February 2014. San Diego Water Board staff provided comments to LMC on the Site Assessment Report requiring (1) further evaluation to determine if groundwater pollution was reaching surface water, (2) a stressor identification or a proposal for remediation of sediment pollution, and (3) human health and ecological risk assessments.
 - h. June 2014. LMC submitted to the San Diego Water Board a Groundwater Investigation Work Plan to address the groundwater contamination.
 - i. October 2014. LMC and GD submitted to the San Diego Water Board a Draft Remedial Action Plan.
 - j. May 2015. LMC and GD submitted to the San Diego Water Board an Analysis of Copper and Zinc Distribution in Site Sediments.
 - k. July 2015. LMC installed three groundwater monitoring wells as part of the Groundwater Investigation Work Plan.
 - I. March 2016. LMC submitted to the San Diego Water Board a Groundwater Investigation Report.

¹⁴ Haley & Aldrich, Inc. 2009. Technical Memorandum – East Basin Evaluation of Data Distribution and Identification of Former Tow Basin COPCs, San Diego, CA. July 9.

- m. June 2016. LMC submitted to the San Diego Water Board a conceptual site model for mercury behavior.
- n. July 2016. LMC completed the onshore portion of the investigation by submitting the Well Decommissioning Report.
- o. July 2016. The Port District submitted its own sediment chemistry sampling report to supplement the data collected from the adjacent Sunroad Resort Marina in 2011 to the San Diego Water Board. Six of the samples collected and analyzed in the report included samples located within the Site boundaries.
- 8. 2017 Cleanup and Abatement Order. Release of a draft version of CAO No. R9-2017-0021, An Order Directing Lockheed Martin Corporation to Clean Up and Abate the Effects of Waste Discharged from the Former Tow Basin and Former Marine Terminal and Railway Facilities at 3380 North Harbor Drive and 1160 Harbor Island Drive to the East Basin of San Diego Bay, San Diego, California (2017 CAO), resulted in litigation and subsequent mediation amongst the Dischargers in 2016. The San Diego Water Board was not a party to the Dischargers' mediation, but was consulted on the expectations for implementation of the 2017 CAO by the Dischargers and the mediator. As an acknowledgement of the Dischargers' mediation process, the Board did not issue the 2017 CAO until the settlement agreement between the Dischargers was finalized. Under the terms of the settlement agreement, LMC agreed to be solely responsible for current and future response costs and the implementation and completion of the remedial action plan under the 2017 CAO. Consistent with these terms, the San Diego Water Board issued the 2017 CAO to only LMC on April 4, 2017.¹⁵ The 2017 CAO required a Feasibility Study, Remedial Action Plan, Cleanup and Abatement Verification Report, Post-Remedial Monitoring, and Quarterly Progress Reports.

The following describes the submittals from LMC under the 2017 CAO and recent correspondence between LMC and the San Diego Water Board:

a. Initial Submittals under 2017 CAO. LMC submitted a Feasibility Study and Post-Remedial Monitoring Plan to the San Diego Water Board on June 29, 2017. At the request of the Board, LMC submitted revised figures on August 3, 2017. Board staff reviewed the Feasibility Study and Post-Remedial Monitoring Plan and provided comments to LMC on October 27, 2017. From October 27, 2017, through November 8, 2019, a series of formal communications between Board staff and LMC took place regarding the adequacy of the submittals and the requirements for technical modifications.

¹⁵ This Order is similarly issued only to LMC as the San Diego Water Board is not aware that terms of the settlement agreement, in which LMC agreed to be solely responsible for current and future response costs and implementation and completion of remedial work at the Site, have changed.

- b. Discussions Regarding SQO Requirements from November 2019 to Present. The following list describes the more recent correspondence between LMC and the San Diego Water Board regarding the Sediment Quality Provisions requirements and the legal events that occurred from 2019 to present:
 - i. On November 8, 2019, San Diego Water Board staff issued a letter requiring LMC to revise its Post-Remedial Monitoring Plan to incorporate sample collection and analysis for the evaluation of SQOs pursuant to the requirements of the 2017 CAO.
 - ii. LMC's response to the November 8, 2019, letter and a December 4, 2019, teleconference with San Diego Water Board staff was a proposal to submit the Feasibility Study separately from the Post-Remedial Monitoring Plan to allow for further discussion regarding the scope and approach for the Post-Remedial Monitoring Plan.
 - iii. Board staff approved LMC's proposal to submit the Feasibility Study separate from the Post-Remedial Monitoring Plan in a letter dated January 14, 2020.
 - iv. LMC submitted a revised Feasibility Study on January 17, 2020.
 - v. The Office of Enforcement issued a letter to LMC on March 10, 2020, following a teleconference discussion on February 5, 2020. The letter responded to LMC's request for a legal discussion regarding the applicability of the Sediment Quality Provisions and reiterated the requirement for a revised Post-Remedial Monitoring Plan that complied with amendments to the Sediment Quality Provisions.
 - vi. The San Diego Water Board denied LMC's April 8, 2020, Request for Hearing and Determination on the applicability of Sediment Quality Provisions in a letter to DLA Piper, LMC's counsel, on June 23, 2020, stating that the Sediment Quality Provisions apply to the Site.
 - vii. Following dismissal of a petition for review of the June 23, 2020, determination, LMC filed a Petition for Writ of Mandate and Request for Stay in San Diego County Superior Court on November 20, 2020.
 - viii. Technical meetings between LMC and San Diego Water Board staff failed to resolve the dispute regarding Sediment Quality Provisions applicability and LMC's request that the Board accept a Post-Remedial Monitoring Plan that does not comply with the Sediment Quality Provisions. Thereafter, the San Diego Water Board elected to rescind the 2017 CAO, in part, to facilitate development of a new CAO that more explicitly describes the applicability of Sediment Quality Provisions to the Site.
- 9. **Beneficial Uses.** Table 2-3 of the Basin Plan and Table 1 of the Sediment Quality Provisions designate the following beneficial uses applicable to the Site that are impacted or have the potential to be impacted by wastes discharged to the San Diego Bay and Bay sediments:

Table 1. Deficial Uses and Target Receptors of San Diego Bay					
Beneficial Uses	Target Receptor(s)				
Commercial and Sport Fishing	Human Health				
Shellfish Harvesting	Human Health				
Estuarine Habitat	Benthic Community, Wildlife, Finfish				
Marine Habitat	Benthic Community, Wildlife, Finfish				
Wildlife Habitat	Wildlife				
Rare, Threatened, or Endangered Species	Wildlife, Finfish				
Preservation of Biological Habitats of Special Significance	Wildlife, Finfish				
Spawning, Reproduction, and/or Early Development	Finfish				

Table 1. Beneficial Uses and Target Receptors of San Diego Bay

10. Evaluation of Previously Proposed Risk Assessments. Following the technical meetings described in Finding 7, LMC submitted proposed screening-level risk assessment work plans to the San Diego Water Board for review and evaluation. The proposed assessments were intended to provide an approach to fulfill the Human Health SQO and the Wildlife and Resident Finfish SQO under the 2017 CAO. Staff from the Board's Monitoring and Research Unit, with subject matter expertise in marine biology, evaluated the proposed risk assessments for suitability. The following is a summary of their evaluation:

"The proposal is not consistent with the SQOs, which were recently revised to address pollutants in aquatic-dependent wildlife, as well as human health. It also does not provide any assurance that the resulting tissue concentrations would be protective of human health for recreational or subsistence anglers. The proposal uses a single benthic bivalve and a biota-to-sediment bioaccumulation factor (BSAF) to extrapolate potential impacts to aquatic-dependent wildlife and human health. The use of a single benthic bivalve is not appropriate as it only represents a single trophic pathway for contamination entering the food web. In addition, the BSAF number selected is much lower than those prescribed in the SQOs and is not consistent with more recent San Diego Bay-specific values calculated specifically for species targeted for recreational and subsistence consumption. Furthermore, the PCB threshold selected for human consumption criteria (63) parts per billion [ppb]) is higher than the SQO threshold (21 ppb), and in fact would be above the California Office of Environmental Health Hazard Assessment (OEHHA) advisory tissue threshold for consuming one meal per week for recreational anglers (42 ppb). The same issues apply for mercury as a pollutant of concern, and there should be a consideration of the combined effects of mercury and PCBs on aquatic-dependent wildlife and human health. Lastly, the proposed cleanup level of 84 ppb¹⁶ for PCBs would not meet the SQO Tier I screening threshold for any species in the SQOs, even using the SQO BSAF with highest total organic carbon (TOC) and lowest trophic level screening. This

¹⁶ CAO No. R9-2017-0021 (2017 CAO) established a PCB cleanup level of 84 parts per billion. The 2017 CAO was rescinded on May 14, 2021.

lowest trophic level BSAF is 1.2, which for 84 ppb would result in a tissue level above the SQO threshold and trigger its own Tier II screening."

11. **Presence of Wastes at the Site.** The Summary of Sediment Chemistry Data for the East Basin (Summary Report),¹⁷ prepared by Windward Environmental LLC for the Port District, summarizes the results from sediment samples collected by the Dischargers in the East Basin of Harbor Island in 2007 and from 2010 to 2016. The Summary Report assesses the nature, extent, and magnitude of contaminants in surface sediments and subsurface core sediments from within and outside of the Site. Surface sediment samples were collected from within the Site in 2010 and 2011 from a depth interval of 0 to 5 centimeters (cm). Subsurface sediment core samples were collected from within the Site during the 2007 investigation from depth intervals of 0.5 foot to 1.5 feet and 1.0 foot to 5.5 feet. The Discharger collected additional subsurface sediment core samples from within the Site during the 2010 to 2016 investigation from depth intervals of 0.5 foot to 6.5 foot to 1.0 foot to 6.5 feet.

Surface sediment samples and sediment core samples were analyzed for PCBs and metals. The analytical results confirm the presence of wastes in the sediment at the Site, as shown in Tables 2, 3, and 4.

Constituent	Depth Interval	Unit ^a	Detection Frequency	Percent Detected	Minimum Value		Mean Value ^b
Total PCBs [°]	0 to 5 cm	µg/kg	8/8	100	43	420	210
Mercury	0 to 5 cm	mg/kg	8/8	100	0.133	1.66 J	0.694

Table 2. Summary Statistics for Surface Sediment Chemistry, 2010-2011

Notes:

a – Dry weight unit

b – Mean of detected concentrations

c – Sum of 18 polychlorinated biphenyl (PCB) congeners (8, 18, 28, 44, 52, 66, 101, 105, 118, 128, 138, 153, 170, 180, 187, 195, 206, 209) using a correction factor¹⁸ of 1.72, from Tetra Tech (2012)¹⁹

cm – centimeter

J – estimated concentration

µg/kg – micrograms per kilogram

mg/kg – milligrams per kilogram

Table 3. Summary	/ Statistics	for Sedimen	t Core	Chemistry,	2007
------------------	--------------	-------------	--------	------------	------

Constituent	Depth Interval	Unit ^a	Detection Frequency		Minimum Value		Mean Value ^b
Total PCBs ^c	0 to 0.5 ft	µg/kg	21/21	100	77	818	355

¹⁷ Windward Environmental. 2016. Summary of Sediment Chemistry Data for the East Harbor Basin. July 28.

¹⁸ Southern California Coastal Water Research Project. 2009. Sediment Quality Assessment Draft Technical Support Manual – Technical Report 582. May.

¹⁹ Tetra Tech. 2012. Site Assessment Report – Lockheed Marine Terminal and Railway, San Diego, California. July 28.

	1			1	1		r – – – – – – – – – – – – – – – – – – –
Mercury	0 to 0.5 ft	mg/kg	21/21	100	0.116 J	0.932	0.41
Total PCBs ^c	0.5 to 1.5 ft	µg/kg	17/17	100	15	764	244
Mercury	0.5 to 1.5 ft	mg/kg	17/17	100	0.012 J	1.07	0.30
Total PCBs ^c	1.5 to 2.5 ft	µg/kg	11/17	65	9	891	206
Mercury	1.5 to 2.5 ft	mg/kg	15/17	88	0.005 J	0.846	0.1
Total PCBs ^c	2.5 to 3.5 ft	µg/kg	10/17	59	6	362	67
Mercury	2.5 to 3.5 ft	mg/kg	15/17	88	0.002 J	0.319	0.049
Total PCBs ^c	3.5 to 4.5 ft	µg/kg	4/8	50	5	221	66
Mercury	3.5 to 4.5 ft	mg/kg	7/8	87	0.002 J	0.086	0.031
Total PCBs ^c	4.5 to 5.5 ft	µg/kg	2/8	25	11	15	13
Mercury	4.5 to 5.5 ft	mg/kg	5/8	63	0.004 J	0.098	0.029

Notes:

a – Dry weight unit

b-Mean of detected concentrations

c – Sum of 19 polychlorinated biphenyl (PCB) congeners (44, 87, 99, 105, 110, 118, 128, 138, 149, 151, 153, 156, 170, 177, 180, 183, 187, 194, 206) using a correction factor of 1.82, from Haley & Aldrich (2009)²⁰ (2011)²¹

ft – foot or feet

J – estimated concentration

µg/kg – micrograms per kilogram

mg/kg – milligrams per kilogram

²⁰ Haley & Aldrich. 2009. East Basin Evaluation of Data Distribution and Identification of Former Tow Basin COPCs – San Diego, California. July 9.

²¹ Haley & Aldrich. 2011. Report on Sediment Quality Objectives Sampling – Former Tow Basin, East Basin of San Diego Bay. March 10.

	Depth		Detection	Percent	Minimum	Maximum	Mean
Constituent	Interval	Unit ^a	Frequency	Detected	Value	Value	Value ^b
Total PCBs ^c	0 to 0.5 ft	µg/kg	6/6	100	42.9	704	344
Total PCBs ^d	0 to 0.5 ft	µg/kg	7/7	100	18.85	206.91	71.41
Mercury	0 to 0.5 ft	mg/kg	13/13	100	0.0913	13 J	2
Total PCBs ^c	0.5 to 1 ft	µg/kg	6/6	100	87.8	996	446
Total PCBs ^d	0.5 to 1 ft	µg/kg	NA	-	-	-	-
Mercury	0.5 to 1 ft	mg/kg	6/6	100	0.148	0.598	0.355
Total PCBs ^c	1 to 2 ft	µg/kg	6/6	100	12.1	1,343	515
Total PCBs ^d	1 to 2 ft	µg/kg	7/7	100	52.01	284.9	126.9
Mercury	1 to 2 ft	mg/kg	13/13	100	0.0440	2.51 J	0.62
Total PCBs ^c	2 to 3 ft	µg/kg	5/6	83	7.2	635	223
Total PCBs ^d	2 to 3 ft	µg/kg	7/7	100	1.2	438.07	134.1
Mercury	2 to 3 ft	mg/kg	10/13	77	0.026	1.215	0.38
Total PCBs ^c	3 to 4 ft	µg/kg	2/6	33	79.6	132	106
Total PCBs ^d	3 to 4 ft	µg/kg	5/5	100	0.33	187.32	91.3
Mercury	3 to 4 ft	mg/kg	6/11	54	0.0833	0.507 J	0.281
Total PCBs ^c	4 to 5 ft	µg/kg	3/3	100	7.4	245	89
Total PCBs ^d	4 to 5 ft	µg/kg	2/2	100	17.23	103.175	60.20
Mercury	4 to 5 ft	mg/kg	3/5	60	0.015	1.14	0.47
Total PCBs ^c	5 to 6 ft	µg/kg	1/2	50	-	3.30	-
Total PCBs ^d	5 to 6 ft	µg/kg	1/1	100	-	-	40.39
Mercury	5 to 6 ft	mg/kg	1/3	33	-	0.1255	-

Table 4. Summary Statistics for Sediment Core Chemistry, 2010-2016

Notes: a – Dry weight unit

b – Mean of detected concentrations

c – Sum of 59 polychlorinated biphenyl (PCB) congeners (3, 5, 8, 15, 18, 27, 28, 29, 31, 37, 44, 49, 52, 60, 66, 70, 74, 77, 81, 87, 95, 97, 99, 101, 105, 110, 114, 118, 119, 123, 126, 128, 132, 137, 138, 141, 149, 151, 153, 156, 157, 158, 167, 168, 169, 170, 174, 177, 180, 183, 184, 187, 189, 194, 200, 201, 203, 206, 209), from Amec Foster Wheeler (2016)²²

d – Sum of 18 polychlorinated biphenyl (PCB) congeners (8, 18, 28, 44, 52, 66, 101, 105, 118, 128, 138, 153, 170, 180, 187, 195, 206, 209) using a correction factor of 1.72, from Tetra Tech (2012)

ft – foot or feet

J – estimated concentration

µg/kg – micrograms per kilogram

mg/kg – milligrams per kilogram

²² Amec Foster Wheeler Environment & Infrastructure. 2016. Final Report, Harbor Island East Basin Sediment Chemistry Sampling and Analysis Study – San Diego Bay, San Diego, California. July.

NA – not analyzed

12. Potential Threat to Aquatic Life – Benthic Community. Guidelines to evaluate the potential for adverse biological effects on the benthic community by a given chemical include the two toxicity levels of *Effects Range-Low concentration* (ERL) and *Effects Range-Median concentration* (ERM).²³ At concentrations below the ERL, observation of an adverse effect on the benthic community is likely to be uncommon. At concentrations greater than the ERL, but below the ERM, it is possible that adverse effects would occur. At concentrations greater than the ERMs are useful as screening levels pending the appropriate collection and analysis of MLOE for the assessment of risk to aquatic life. The surface sediment and sediment core samples within the Site with concentrations above ERLs and ERMs are shown in Tables 5, 6, and 7. The presence of these constituents at concentrations above the ERLs and ERMs in sediments of the East Basin of Harbor Island create or threaten to create a condition of pollution in waters of the state.

Additionally, as stated in Finding 6, five of the eight sediment quality triad-sampling stations at the Site were categorized as having sediment pollutant levels "likely" to adversely affect the health of the benthic community, and one triad station was classified as "possible." These results are based on the measures of sediment chemistry, toxicity, and benthic community structure at the Site.

Constituent	Depth Interval	Detection Frequency	Number of Detections Above ERL (but less than ERM)	Number of Detections Above ERM
Total PCBs	0 to 5 cm	8/8	4	4
Mercury	0 to 5 cm	8/8	3	3

Table 5.	Sediment	Screening	l evel Exe	ceedances	2010-2011
	ocument	Corcorning			

Notes:

cm – centimeter

ERL – Effects Range-Low

ERM – Effects Range-Median

PCBs – polychlorinated biphenyls

²³<u>https://www.waterboards.ca.gov/water_issues/programs/tmdl/records/region_9/2008/r</u> ef2796.pdf

Constituent	Depth Interval	Detection Frequency	Number of Detections Above ERL (but less than ERM)	Number of Detections Above ERM
Total PCBs	0 to 0.5 ft	21/21	3	18
Mercury	0 to 0.5 ft	21/21	14	2
Total PCBs	0.5 to 1.5 ft	17/17	6	10
Mercury	0.5 to 1.5 ft	17/17	11	1
Total PCBs	1.5 to 2.5 ft	11/17	6	3
Mercury	1.5 to 2.5 ft	15/17	2	1
Total PCBs	2.5 to 3.5 ft	10/17	3	1
Mercury	2.5 to 3.5 ft	15/17	2	0
Total PCBs	3.5 to 4.5 ft	4/8	1	1
Mercury	3.5 to 4.5 ft	7/8	0	0
Total PCBs	4.5 to 5.5 ft	2/8	0	0
Mercury	4.5 to 5.5 ft	5/8	0	0

 Table 6. Sediment Screening Level Exceedances, 2007

Notes:

ERL – Effects Range-Low

ERM – Effects Range-Median

ft – foot or feet

PCBs – polychlorinated biphenyls

Constituent	Depth Interval	Detection Frequency	Number of Detections Above ERL (but less than ERM)	Number of Detections Above ERM
Total PCBs	0 to 0.5 ft	13/13	7	5
Mercury	0 to 0.5 ft	13/13	8	4
Total PCBs	0.5 to 1 ft	6/6	2	4
Mercury	0.5 to 1 ft	13/13	5	0
Total PCBs	1 to 2 ft	13/13	6	6
Mercury	1 to 2 ft	13/13	8	3
Total PCBs	2 to 3 ft	12/13	2	4
Mercury	2 to 3 ft	10/13	2	3
Total PCBs	3 to 4 ft	7/11	5	1
Mercury	3 to 4 ft	6/11	5	0
Total PCBs	4 to 5 ft	5/5	1	1
Mercury	4 to 5 ft	3/5	1	1
Total PCBs	5 to 6 ft	2/3	1	0
Mercury	5 to 6 ft	1/3	0	0

 Table 7. Sediment Screening Level Exceedances, 2010-2016

Notes:

ERL – Effects Range-Low

ERM – Effects Range-Median

ft – foot or feet

PCBs – polychlorinated biphenyls

- 13. **Potential Threat to Human Health.** Chapter IV.A.2 of the Sediment Quality Provisions prescribes the methods and procedures to interpret the narrative objective to protect human consumers of locally caught sportfish. The tools and associated framework address the following two components of the SQO requirement to protect human consumers:
 - a. Assess if pollutant concentrations in sportfish are an unacceptable chemical exposure to human consumers; and
 - b. Assess if sediment contamination at a site is a significant contributor to sportfish contamination.

The assessment framework consists of three tiers. Tier 1 is an optional screening assessment to address if contaminants in sediments at a site are a potential chemical exposure that warrants further evaluation. Tier 2 is a complete site assessment to assess sediment quality relative to the SQO protecting human consumers of locally caught sportfish. Tier 3 is a more complex and site-specific assessment intended to supplement the Tier 2 evaluation.

Tier 1 requires fewer data relative to Tiers 2 and 3. Tier 2 requires site-specific information and data including sediment and sportfish tissue chemistry, sediment organic carbon, water column contaminant concentrations, and percent lipid in tissue. The data are used to calculate average chemical exposure from consumption and the probability distribution of linkage between contaminants in sediment and sportfish. In Tier 3, greater flexibility is provided to address unique site conditions, confounding factors, and other chemical exposure factors. Tier 3 may be employed only after meeting the conditions described in Chapter IV.A.2.e.2 of the Sediment Quality Provisions.

LMC must perform a Tier 2 and Tier 3 evaluation of the Site based on the results of the Tier 1 screening evaluation. As shown in Table 8, the 95% upper confidence limit (UCL) of the mean concentration for PCBs in surface sediments within the East Basin of Harbor Island is above the PCB sediment screening thresholds for all fish guilds. These exceedances pose potential unacceptable chemical exposure risks that warrant cleanup or abatement of PCBs in Site sediments.

The 2014 and 2016 Integrated Report²⁴ lists San Diego Bay as impaired for PCBs in fish tissue. The listing is based on all fish tissue samples from the Bay exceeding OEHHA's screening value of 20 nanograms per gram. Further, OEHHA published a health advisory and guidelines for fish consumption from San Diego Bay in 2018 warning consumers of unhealthy levels of PCBs and mercury in fish tissue from San Diego Bay.²⁵ Mercury discharged from the Railway Facility and PCBs discharged

²⁴ 2014 and 2016 Integrated Report (Clean Water Act Section 303(d) List/305(b) Report).<u>https://www.waterboards.ca.gov/water_issues/programs/tmdl/integrated2014_2</u> 016.shtml

²⁵ Office of Environmental Health Hazard Assessment. 2018. Health Advisory and Guidelines for Eating Fish from San Diego Bay (San Diego County). July. Available at: <u>https://oehha.ca.gov/media/downloads/advisories/sandiegoreport073118.pdf</u>

from both the Railway Facility and the former Tow Basin Facility to the East Basin of Harbor Island are contributing to the elevated levels of these pollutants in San Diego Bay fish tissue.

Fish Guild	Mean Total Organic Carbon ²⁷ (% dw)	BSAF ²⁸	95% UCL ²⁹ of Mean Surface Sediment Concentration (μg/kg dw)	Sediment Screening Threshold ³⁰ (μg/kg dw)
Piscivore	0.970	11.6	352	1.81
Benthic with Piscivory	0.970	14.3	352	1.47
Benthic with Piscivory (White Catfish Only)	0.970	18.6	352	1.13
Benthic and Pelagic with Piscivory	0.970	13.1	352	1.60
Benthic without Piscivory	0.970	16.0	352	1.31
Benthic and Pelagic without Piscivory	0.970	5.30	352	3.96
Benthic with Herbivory	0.970	9.80	352	2.14
Benthic and Pelagic with Herbivory	0.970	2.90	352	7.24
Pelagic with Benthic Herbivory	0.970	5.60	352	3.75

Table 8.	Tier 1 Human Health Screening Evaluation for Total PCBs (µg/kg dw)
	in Surface Sediment (0 to 0.5 feet) ²⁶

Notes:

BSAF - biota sediment accumulation factor

µg/kg dw – micrograms per kilogram dry weight

PCBs – polychlorinated biphenyls

²⁶ Summary statistics for Table 8 incorporates 42 surface sediment samples with a mean value of 352 μ g/kg. Eight samples are from 0- to 5-cm depth as presented in Table 2, 21 samples from 0- to 0.5-ft as presented in Table 3, and 13 samples from 0- to 0.5-ft as presented in Table 4.

²⁷ Arithmetic mean of total organic carbon (TOC) of 0.970 percent from 34 samples analyzed for TOC. Eight samples are from 0- to 5-cm depth from Tetra Tech (2012), 21 samples are from 0- to 0.5-ft from Haley & Aldrich (2009, 2011), and seven samples are from 0- to 0.5-ft from Tetra Tech (2012).

²⁸ BSAF is derived from Table 17 of the Sediment Quality Provisions using a TOC of 1 percent and is defined as the wet weight chemical concentration divided by dry weight chemical concentration in sediment.

²⁹ Calculated using EPA ProUCL Version 5.1.

 30 Calculated by dividing the Tier 1 Tissue Screening Threshold for total PCBs (21 µg/kg wet weight per Table 16 of the Sediment Quality Provisions) by the BSAF. BSAF derived using TOC of 1 percent.

% dw – percent dry weight 95% UCL – 95 percent upper confidence limit

14. Potential Threat to Wildlife and Resident Finfish. Bioaccumulation is the result of uptake and retention of a chemical by an aquatic organism from the surrounding water, food, and sediment.³¹ Trace metals and organic chemicals can accumulate in fish tissue from exposure to these pollutants in the water column, sediment, and prey tissue.³² Organisms that ingest sediments may accumulate contaminants that are desorbed by the digestive processes in the gut, and indirect contaminant exposure results from the consumption of contaminated prey by fish and other wildlife. Contaminants such as PCBs have an affinity for tissue lipids and, as a result, contaminants may accumulate at higher trophic levels to concentrations capable of causing unacceptable risks to human consumers and biota.³³ As stated in Finding 13, concentrations of mercury and PCBs in several species of fish in San Diego Bay have already been identified by OEHHA as a potential threat to human health. These concentrations are likely attributed to the mercury and PCBs found in sediments within the Site, which can also have an adverse impact on the benthic community and wildlife. Findings from the Assessment of Bioaccumulation in San Diego Bay indicate that mercury in aquatic biota may pose some risk of adverse effects on avian species that forage on benthic invertebrates and on small-bodied avian species that forage on pelagic fish, while both PCBs and mercury in fish tissue presents the greatest potential risk to human health.³⁴

The maximum PCB concentration of 818 micrograms per kilogram (μ g/kg) in Site surface sediments (Table 3, Depth Interval: 0 to 0.5 feet), and the maximum mercury concentration of 13,000 μ g/kg (Table 4, Depth Interval: 0 to 0.5 feet), exceed the associated sediment screening levels for several of the ecological receptors potentially exposed to contaminants from sediment in San Diego Bay as presented in Table 9, from Zeeman (2004).³⁵

³¹ Mackay, D. and Fraser, A. 2000. Bioaccumulation of Persistent Organic Chemicals: Mechanisms and Models. Environmental Pollution 110:375-391.

³² State Water Resources Control Board. 2018. Staff Report Including Substitute Environmental Documentation for Amendments to the Water Quality Control Plan for Enclosed Bays and Estuaries – Part 1 Sediment Quality (Sediment Quality Provisions). June 5.

³³ Ibid.

 ³⁴ Southern California Coastal Water Research Project. 2016. Assessment of Bioaccumulation in San Diego Bay – SCCWRP Technical Report 953. December.
 ³⁵ Zeeman, C.Q.T. 2004. Ecological Risk-Based Screening Levels for Contaminants in Sediments of San Diego Bay, Technical Memorandum CFWO-EC-TM-04-01. U.S. Fish and Wildlife Service, Carlsbad Fish and Wildlife Office, Carlsbad, CA. December 8.

Receptor Category	Receptor	Screening Level Basis	Mercury	PCB ^a Homologs	PCB ^a Aroclors	PCB ^a Congeners
Benthic	Invertebrates	TEL ^b	130	22	-	-
Benthic	Vegetation	LCV °	59,000	240	-	-
Fish	Fish	NOEC ^d	<120 ^e	90 ^f	150 ^f	80 ^f
Bottom- feeding birds	Scoter	TRV-L ^g	210	310 ^f	320 ^f	310 ^f
Consumers of small fish	Grebe	TRV-L ^g	170	25 ^f	42 ^f	21 ^f
Consumers of small fish	Tern	TRV-L ^g	50	7 ^f	13 ^f	6 ^f
Consumers of small fish	Skimmer	TRV-L ^g	100	14 ^f	24 ^f	12 ^f
Consumers of medium- sized fish	Pelican	TRV-L ^g	160	22 ^f	38 ^f	19 ^f
Consumers of medium- sized fish	Sea lion	TRV-L ^g	460	310 ^f	520 ^f	260 ^f
Herbivores	Wigeon	TRV-L ^g	-	3,620	3,880	3,460
Herbivores	Turtle	TRV-L ^g	-	6,380	6,840	6,100

Table 9. Sediment Screening Levels for Ecological Receptors Exposed to Contaminants from Sediment in San Diego Bay³⁶

Notes:

a – PCB concentrations were quantified three different ways (as homologs, Aroclors, and congeners), producing different BSAFs. Results obtained by all three approaches shown for reference.

- b TEL: Threshold Effect Level (µg/kg sediment)
- c LCV: lowest chronic value for contaminants in water ($\mu g/L$)
- d –NOEC: No Observed Effect Concentration in fish tissue (μ g/kg), dry weight
- e No NOEC available. Screening level based on Lowest Observed Effect Concentration (μg/kg fish tissue, dry weight).
- f Screening levels calculated using total organic carbon normalized accumulation factors. The screening values are for sediment with 1 percent total organic carbon.
- g TRV-L: Toxic Reference Value-Low (µg/kg-day)

³⁶ Zeeman, C.Q.T. 2004. Ecological Risk-Based Screening Levels for Contaminants in Sediments of San Diego Bay, Technical Memorandum CFWO-EC-TM-04-01. U.S. Fish and Wildlife Service, Carlsbad Fish and Wildlife Office, Carlsbad, CA. December 8.

- 15. **Condition of Pollution.** The concentrations of pollutants in the sediments of the Site are at levels that alter the quality of waters of the state. The pollutants unreasonably affect waters designated for beneficial uses and have an impact on human health and the benthic community and may have an impact on aquatic-dependent wildlife, thus creating a condition of pollution and an increased health risk to human consumers of fish.
- 16. Basis for Cleanup and Abatement Order. Water Code section 13304 authorizes the San Diego Water Board to require cleanup and/or abatement of the effects of pollution caused by discharges of wastes. Water Code section 13304 requires a person to clean up waste or abate the effects of the waste discharge if so ordered by a regional water board in the event there has been a discharge in violation of waste discharge requirements, or if a person has caused or permitted waste to be discharged or deposited where it is, or probably will be, discharged into the waters of the state and creates or threatens to create a condition of pollution. Therefore, based on the findings in this CAO, the Board is authorized to order the Dischargers identified in Finding 5 to clean up and/or abate the effects of the waste discharged at the Site. This CAO is being issued to replace the 2017 CAO. The rescission of the 2017 CAO was based on LMC's failure to submit a Post-Remedial Monitoring Plan that complied with the Sediment Quality Provisions. As described in Finding 7 the early 2021 technical meetings failed to resolve the concerns of Board staff regarding the requirements for implementing a Post-Remedial Monitoring Plan in compliance with the Sediment Quality Provisions. As a result of the impasse, and because Board staff did not find LMC's proposed screening-level risk assessments to be in compliance with the law, as described in Finding 10, the Board rescinded the 2017 CAO and issues this CAO as its replacement. The Directives of this CAO reflect the requirements of the Sediment Quality Provisions more explicitly than its predecessor.

As summarized in Finding 2, the regulations in place at the time of the 2017 CAO issuance included narrative SQOs to protect benthic communities, human health, and wildlife and resident finfish, and a program of implementation for the narrative SQOs. The June 5, 2018, adoption of the Sediment Quality Provisions provides a more prescriptive framework and implementation program to address human health and exposure to contaminants in seafood. This includes tools to assess health risk to human consumers of seafood and methods to evaluate the linkage to contaminants in sediments.

The SQOs and the analytical framework of the Sediment Quality Provisions are based on scientific information, including chemical concentration data, bioassays, and established modeling procedures, and the objectives as implemented will provide adequate protection for the most sensitive aquatic organisms. In addition, SQOs for the protection of human health from contaminants in seafood are based on a health risk assessment. The health risk assessment used for development of the SQOs evaluates and quantifies the potential human exposure to a pollutant that bioaccumulates in edible fish, shellfish, or wildlife. Health risk assessments include an analysis of both individual and population-wide health risks associated with anticipated levels of human exposure, including potential synergistic effects of toxic pollutants and impacts on sensitive populations. The Sediment Quality Provisions include an implementation program to achieve the SQOs, which describes actions to be taken to achieve the objectives and monitoring to determine compliance with the objectives. The Bays and Estuaries Plan and its Sediment Quality Provisions contain scientifically defensible SQOs for bays and estuaries, which can be consistently applied statewide to assess sediment quality, regulate waste discharges that may impact sediment quality, and provide the basis for appropriate remediation activities, where necessary, and should result in improved sediment quality. This CAO includes a directive requiring SQO assessments as a component of post-remedial monitoring to verify the chosen remedial solution is effective in protecting the designated beneficial uses.

17. **Basis for Requiring Technical and Monitoring Reports.** Water Code section 13267 authorizes the San Diego Water Board to require any person who has discharged, discharges, or is suspected of having discharged or is discharging, or who proposes to discharge waste within the region, to furnish technical and/or monitoring reports as the Board may specify, provided that the burden, including costs, of these reports bears a reasonable relationship to the need for the reports and the benefits to be obtained from the reports.

Technical and post-remedial monitoring reports are needed to provide information to the San Diego Water Board regarding (a) the determination of background sediment concentrations for chemicals of concern, (b) appropriate cleanup or abatement measures, and (c) verification that the remedial action is successful in protecting the designated beneficial uses. The reports will describe appropriate cleanup or abatement measures for the Site and provide technical information to determine if those cleanup and abatement measures have brought the Site into compliance with applicable water and sediment quality standards. Based on the nature and possible consequences of the discharges, the burden of providing the required reports, including the costs, bears a reasonable relationship to the need for the reports, and the benefits to be obtained from the reports.

The estimated total cost associated with the implementation of the directives included in this CAO range from \$3.6 million(M) to \$14M and are summarized in Tables 10A, 10B, and 10C. Some of the required work has been completed in response to the 2017 CAO. The costs presented in Tables 10A, 10B, and 10C below represent the required work that is not complete and is required to comply with Sediment Quality Provisions and develop acceptable background sediment cleanup levels in compliance with Resolution 92-49.³⁷

³⁷ Resolution No. 92-49 requires that dischargers clean up or abate the effects of discharges in a manner that attains background water and/or sediment quality or the best water and/or sediment quality that is reasonable if background quality cannot be restored due to economic or technologic infeasibility. Resolution No. 92-49 is further described in Finding 18.

Approach A – Clean Up to Background Sediment Cleanup Levels			
Task	Estimated Cost Range		
Background Sediment Cleanup Level Determination	\$105K to \$230K		
Background Analysis Report	\$30K to \$75K		
Interim Feasibility Study	\$30K to \$75K		
Final Feasibility Study	\$30K to \$75K		
Draft and Final Remedial Action Plans	\$30K to \$75K		
Cleanup	\$2.4M to \$5.0M		
Cleanup Verification Report	\$30K to \$75K		
Draft and Final Post-Remedial Monitoring Plans	\$30K to \$75K		
Post-Remedial Monitoring Implementation	\$765K to \$1.0M		
Post-Remedial Monitoring Reports	\$100K to \$190K		
Quarterly Progress Reports	\$30K to \$75K		
Estimated Total	\$3.6M to \$7.0M		

Table 10A. Estimated ^a Costs for Implementing Cleanup and Abatement Order

 Approach A – Clean Up to Background Sediment Cleanup Levels

Notes:

a – The San Diego Water Board developed these cost estimates using information gathered from parties and agencies complying with other investigative and cleanup orders in the San Diego Bay, as well as communications with the Southern California Coastal Water Research Project.

 Table 10B. Estimated Costs for Implementing Cleanup and Abatement Order Approach

 B – Develop and Clean Up to Alternative Sediment Cleanup Levels

Task	Estimated Cost Range
Background Sediment Cleanup Level Determination	\$105K to \$230K
Background Analysis Report	\$30K to \$75K
Interim Feasibility Study	\$30K to \$75K
Alternative Sediment Cleanup Levels Work Plan	\$30K to \$75K
Alternative Sediment Cleanup Level Assessment	\$30K to \$75K
Final Feasibility Study	\$30K to \$75K
Draft and Final Remedial Action Plans	\$30K to \$75K
Cleanup	\$2.4M to \$5.0M
Cleanup Verification Report	\$30K to \$75K
Draft and Final Post-Remedial Monitoring Plans	\$30K to \$75K
Post-Remedial Monitoring Implementation	\$765K to \$1.0M
Post-Remedial Monitoring Reports	\$100K to \$190K
Quarterly Progress Reports	\$30K to \$75K
Estimated Total	\$3.7M to \$7.2M

Notes:

a – The San Diego Water Board developed these cost estimates using information gathered from parties and agencies complying with other investigative and cleanup orders in the San Diego Bay, as well as communications with the Southern California Coastal Water Research Project.

C – Remove All Contaminated Sediments		
Task	Estimated Cost Range	
Draft and Final Remedial Action Plans	\$30K to \$75K	
Cleanup	\$9M to \$14M	
Cleanup Verification Report	\$30K to \$75K	
Estimated Total	\$9M to \$14M	

 Table 10C. Estimated Costs for Implementing Cleanup and Abatement Order Approach

 C – Remove All Contaminated Sediments

Notes:

a – The San Diego Water Board developed these cost estimates using information gathered from parties and agencies complying with other investigative and cleanup orders in the San Diego Bay, as well as communications with the Southern California Coastal Water Research Project.

18. **Cleanup Levels.** Resolution No. 92-49, *Policies and Procedures for Investigation and Cleanup and Abatement of Discharges Under California Water Code Section 13304*, sets forth policies and procedures for the investigation and cleanup and abatement of a discharge of waste, and requires that cleanup levels be consistent with Resolution No. 68-16. Resolution No. 92-49 applies to the cleanup and/or abatement of the effects of waste discharges at the Site.

Resolution No. 92-49 requires dischargers to clean up or abate the effects of discharges in a manner that promotes the attainment of background water and/or sediment quality, or the best water and/or sediment quality that is reasonable if background quality cannot be restored, considering all demands being made and to be made on those waters and the total values involved, beneficial and detrimental, economic and social, tangible and intangible. Any alternative cleanup levels greater than background concentrations must: (1) be consistent with the maximum benefit to the people of the state; (2) not unreasonably affect present and anticipated beneficial use of waters of the state; and (3) not result in water quality less than that prescribed in the Basin Plan and applicable Water Quality Control Plans and Policies of the State Water Board. Therefore, any alternative sediment cleanup levels greater than background must be protective of the beneficial uses designated for San Diego Bay as presented in Finding 8, which is determined by compliance with the narrative SQOs described in Finding 2.

19. California Environmental Quality Act Compliance. Issuance of this CAO is an enforcement action taken by a regulatory agency and is categorically exempt from the provisions of the California Environmental Quality Act (CEQA) pursuant to section 15321(a)(2), chapter 3, title 14 of the California Code of Regulations (Cal. Code Regs). This action is also exempt from the provisions of CEQA pursuant to section 15061(b)(3), chapter 3, title 14, of the Cal. Code Regs., because it can be seen with certainty that there is no possibility the activities undertaken to comply with this CAO will have a significant effect on the environment.

The San Diego Water Board has reviewed the existing CEQA documents, including the approved Environmental Impact Report (EIR), which was prepared in consideration of work required under the 2017 CAO. Further analysis with regards to CEQA may not be needed. If, however, the San Diego Water Board later determines that work proposed in the Remedial Action Plan may have a significant effect on the environment other than what was described in the EIR, the San Diego Water Board will consider appropriate actions in conjunction with the lead agency in compliance with CEQA.

- 20. **Public Notice.** The San Diego Water Board has notified all known interested persons and the public of its intent to adopt this CAO and has provided them with an opportunity to submit written comments and recommendations.
- 21. **Qualified Professionals.** LMC's reliance on qualified professionals promotes proper planning, implementation, and long-term cost-effectiveness of investigations and remediation. Professionals should be qualified, licensed where applicable, and competent and proficient in the fields pertinent to the required activities. California Business and Professions Code sections 6735, 7835, and 7835.1 require that engineering and geologic evaluations and judgments be performed by or under direction of licensed professionals.
- 22. **Cost Recovery.** Pursuant to Water Code section 13304(c), and consistent with other statutory and regulatory requirements, including but not limited to Water Code section 13365, the San Diego Water Board is entitled to, and will seek reimbursement for, all reasonable costs actually incurred by the Board to investigate unauthorized discharges of waste and to oversee cleanup of such waste, abatement of the effects thereof, or other remedial action, required by this CAO or subsequent orders.

IT IS HEREBY ORDERED that, pursuant to Water Code sections 13267 and 13304, LMC must comply with the following directives:

- A. **CLEAN UP OR ABATE THE EFFECTS OF PCB AND MERCURY DISCHARGES.** PCBs and mercury are the contaminants of concern (COCs) present in Site sediments. LMC must take all corrective actions necessary to clean up or abate COC concentrations in Site sediments to background concentrations or to alternative cleanup levels that meet the narrative SQOs for benthic community protection, human health, and wildlife and resident finfish protection in the Sediment Quality Provisions, and the toxicity water quality objective in the Basin Plan for the protection of aquatic-dependent wildlife. Alternatively, LMC may choose to remove all contaminated sediments from the Site area until only natural Bay formation remains. LMC must implement one of the following cleanup or abatement approaches to fulfill the requirements of this Order:
 - 1. Approach A Clean Up to Background Sediment Cleanup Levels
 - 2. Approach B Clean Up to Alternative Sediment Cleanup Levels
 - 3. Approach C Remove All Contaminated Sediments

B. DETERMINATION OF BACKGROUND SEDIMENT CLEANUP LEVELS. For the development and implementation of Approach A and Approach B, LMC must conduct a Background Analysis to determine background sediment cleanup levels for mercury in Site sediments. The Background Analysis may either be submitted as a standalone report or can be integrated with the Interim and Final Feasibility Studies. As PCBs do not naturally occur, natural background concentrations of total PCBs should be zero (0) or not detected (ND), so determination of a background cleanup level for total PCBs is not necessary. Whether LMC chooses to prepare a stand-alone Background Analysis or integrate it with the Interim and Final Feasibility Studies, LMC must conduct the analysis and submit the Background Analysis no later than 60 calendar days after adoption of this CAO. The background sediment cleanup levels for mercury in Site sediments must lead to attainment of background water quality and sediment quality.

The determination of background sediment cleanup levels must consider the following:

- 1. Development of criteria to guide the selection of reference station sampling areas. Reference stations are samples taken from background reference areas for comparison with samples collected at the Site.
- 2. Sediment from reference stations must be free from sources of COCs from the Site or other nearby cleanup sites.
- 3. The number of reference sampling stations must be sufficient to provide a statistically robust estimate of the mean, median, upper percentiles and 95% confidence intervals.

- 4. Development of an appropriate sampling design for the purposes of obtaining samples that are unbiased, independent, and representative of background sediment concentrations.
- 5. Statistical methods and the process for evaluation must be thoroughly documented.
- 6. Outliers in the dataset must be identified by an appropriate statistical outlier test, scientifically reviewed, and their disposition (i.e., true or false outlier) decided.³⁸
- C. FEASIBILITY STUDY. For Approach A and Approach B, LMC must prepare an Interim Feasibility Study and a Final Feasibility Study to evaluate cleanup alternatives capable of attaining either approved background sediment concentrations or alternative sediment cleanup levels protective of the beneficial uses designated for San Diego Bay. The Interim Feasibility Study must evaluate the technologic and economic feasibility of cleanup to the approved background sediment concentrations. Based on the results of the Interim Feasibility Study, LMC must submit either a Final Feasibility Study that evaluates the remedial alternatives and cost to clean up to approved background sediment concentrations, or an Alternative Sediment Cleanup Levels Work Plan. The Alternative Sediment Cleanup Levels Work Plan is required if the Interim Feasibility Study determines that is not feasible to clean up to background sediment concentrations. LMC must submit a Final Feasibility Study once alternative sediment cleanup levels are approved by the Board in an Alternative Sediment Cleanup Levels Assessment. Outlines of Approach A and Approach B are below:
 - Approach A Clean Up to Background Sediment Cleanup Levels: Based on the background sediment cleanup levels determined either in an approved Background Analysis Report or provided as part of the Interim Feasibility Study, LMC must submit an Interim Feasibility Study that includes, but is not limited to, the following:
 - a. An evaluation of the technologic and economic feasibility of cleaning up Site sediments to background sediment concentrations.
 - b. LMC must submit the Interim Feasibility Study to the San Diego Water Board for review and evaluation no later than 60 calendar days after adoption of this CAO. If the results of the approved Interim Feasibility Study determine it is not feasible to clean up to background sediment concentrations, LMC must propose alternative sediment cleanup levels using the Site-Specific Sediment Management Guidelines as described in Approach B, before submitting the Final Feasibility Study. Figure 4 presents a process/flow chart that guides the user from Directive B through Directive C. Following the San Diego Water Board's review and evaluation of the Interim Feasibility Study, the Final

³⁸ U.S. EPA. 2006. Data Quality Assessment: Statistical Methods for Practitioners EPA QA/G-9S. February. Available at: <u>https://www.epa.gov/sites/default/files/2015-08/documents/g9s-final.pdf</u>

Feasibility Study must include, but will not be limited to, the following remaining requirements:

- i. An evaluation of remedial alternatives capable of effectively cleaning up sediment to background sediment concentrations.
- ii. An evaluation of the cost and effectiveness of each alternative for the remediation of the waste constituents to attain a level of sediment cleanup that results in attainment of background sediment quality.
- iii. A recommended remedial alternative(s) for the cleanup and/or abatement of wastes discharged. The recommended alternative(s) must be capable of achieving the proposed background sediment concentrations for all waste constituents at all monitoring points and throughout the zone affected by the waste constituents.
- c. LMC must submit the Final Feasibility Study to the San Diego Water Board for review and evaluation no later than **45 calendar days after the Board approves the Interim Feasibility Study**. The deliverables timetable under Approach A is shown below in Table 11:

Approach A Deliverables	Timing (Calendar Days)	Timed From	Initiating Criteria
Interim Feasibility Study	60	Within 60 days of CAO adoption	
Final Feasibility Study	45	Board approval of Interim Feasibility Study	Interim Feasibility Study determination: technologically and/or economically feasible to clean up to background sediment concentrations

Table 11. Deliverables and Timetable for Approach A

- 2. Approach B Clean Up to Alternative Sediment Cleanup Levels: If the results of the approved Interim Feasibility Study determine it is not feasible to clean up to background sediment concentrations, LMC must develop and propose alternative sediment cleanup levels less stringent than background that comply with State Water Board Resolution No. 92-49 and the Sediment Quality Provisions. As stated in Finding 18, any alternative sediment cleanup levels greater than background must be protective of the beneficial uses designated for San Diego Bay, and compliant with the narrative SQOs. At a minimum, the alternative sediment cleanup levels must be developed in compliance with the Sediment Management Guidelines in Chapter IV.A.4.h of the Sediment Quality Provisions for the protection of Aquatic Life Benthic Community and Human Health.
 - a. LMC must submit an Alternative Sediment Cleanup Levels Work Plan to the San Diego Water Board for review and evaluation **no later than 60 calendar**

days after the Board's approval of the Interim Feasibility Study. The Alternative Sediment Cleanup Levels Assessment must be submitted **no later** than 60 calendar days after the Board's approval of the Alternative Sediment Cleanup Levels Work Plan. Figure 4 presents a process/flow chart that guides the user from Directive B through Directive C. As in Approach A (Directives C.1.b-C.2.d), the Final Feasibility Study submitted under Approach B must include, but will not be limited to, the following remaining requirements:

- i. An evaluation of remedial alternatives capable of effectively cleaning up to alternative sediment cleanup levels.
- ii. An evaluation of the cost and effectiveness of each alternative for the remediation of the waste constituents to attain a level of sediment cleanup that results in attainment of the alternative sediment quality.
- iii. A recommended remedial alternative(s) for the cleanup and/or abatement of wastes discharged. The recommended alternative(s) must be capable of achieving the proposed alternative sediment cleanup levels for all waste constituents at all monitoring points and throughout the zone affected by the waste constituents.
- b. A Final Feasibility Study must be submitted no later than 30 calendar days after the San Diego Water Board's approval of the Alternative Sediment Cleanup Levels Assessment. The deliverables timetable under Approach B is shown below in Table 12:

Approach B Deliverables	Timing (Calendar Days)	Timed From	Initiating Critoria
Alternative Sediment Cleanup Levels Work Plan	60	Board approval of Interim Feasibility Study	Initiating Criteria Interim Feasibility Study determination: technologically and/or economically infeasible to clean up to background sediment concentrations
Alternative Sediment Cleanup Level Assessment	60	Board approval of Alternative Sediment Cleanup Levels Work Plan	
Final Feasibility Study	30	Board approval of Alternative Sediment Cleanup Levels Assessment	

Table 12. Deliverables and Timetable for Approach B

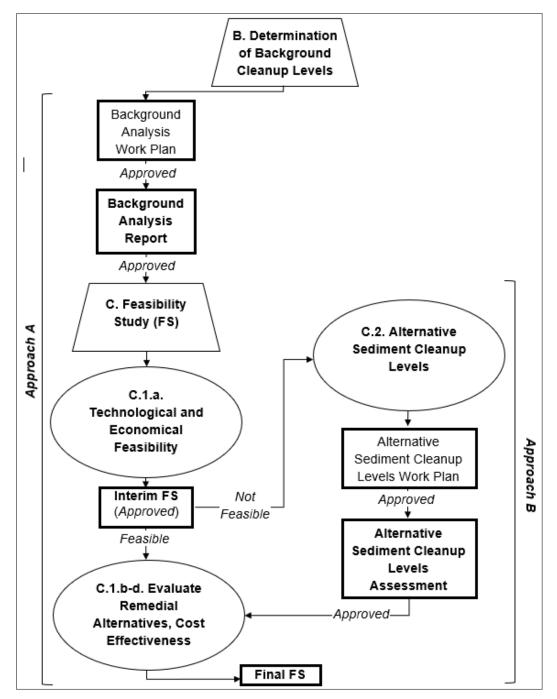


Figure 4. Flow Chart for Directives B and C of this CAO. The Background Analysis may also be integrated with the Interim and Final Feasibility Studies.

D. REMEDIAL ACTION PLAN AND IMPLEMENTATION.

 Remedial Action Plan. For Approach A and Approach B, LMC must prepare and submit a Draft Remedial Action Plan (RAP) to the San Diego Water Board for review and evaluation no later than 60 calendar days after Board approval of the Final Feasibility Study. The Final RAP must be submitted no later than 45 days after receipt of San Diego Water Board comments on the Draft RAP.

For **Approach C**, LMC must prepare and submit a RAP to the San Diego Water Board for review and evaluation no later than **90 calendar days after LMC notifies the San Diego Water Board in writing that Approach C is the preferred approach to comply with the requirements of this Order**.

The RAP must describe the activities needed to clean up or abate PCB and mercury discharges at the Site to approved cleanup levels (i.e., background sediment concentrations, alternative sediment cleanup levels, or removal of all contaminated sediments) that comply with the Sediment Quality Provisions and that have been approved by the Board. At a minimum, the RAP must contain the following information:

- a. **Site Summary.** A brief description of the Site and Site history. A site map showing the location of buildings, roads, property boundaries, remedial equipment locations, staging areas, boundaries of remedial activities, and other information pertinent to the remedial action.
- b. **Remedial Activities Summary.** A work plan for any Pre-Remedial Studies or for the collection of any data needed to optimize the remedial design. A detailed description of the remedial activities selected to attain approved cleanup levels for total PCBs and mercury.
- c. **Health and Safety Plan.** A Health and Safety Plan that includes employee training requirements, a list of personal protective equipment for each task, medical surveillance requirements, standard operating procedures, and contingency plans.
- d. **Community Relations Plan.** A Community Relations Plan to inform the public about:
 - i. Activities related to the final remedial design.
 - ii. The schedule for the remedial action.
 - iii. The activities expected to occur during construction and remediation.
 - iv. Provisions for responding to emergency releases and spills during remediation.
 - v. Any potential inconveniences such as excess traffic and noise that may affect the community during the remedial action.

- e. **Quality Assurance Project Plan.** A Quality Assurance Project Plan (QAPP) that describes the project objectives and organization, functional activities, and quality assurance/quality control (QA/QC) protocols as they relate to the remedial action.
- f. **Sampling and Analysis Plan.** A Sampling and Analysis Plan (SAP) that defines:
 - i. Sample and data collection methods to be used for the project.
 - ii. A description of the media and parameters to be monitored or sampled during the remedial action including confirmation (z-layer) sampling.
 - iii. A description of the analytical methods to be used and an appropriate reference for each.
- g. **Evaluation of Environmental Impacts.** If the existing approved EIR is modified by the lead agency based on the selected remedy outlined in the RAP, an evaluation of the potential environmental impacts of implementing the RAP based on the environmental factors in the CEQA checklist in title 14 of the California Code of Regulations (CEQA Guidelines) must be conducted. The evaluation must identify levels of significance for environmental impacts and propose mitigation to lessen environmental impacts to less than significant levels.
- h. **Waste Management Plan.** A description of the plans for management, treatment, storage, and disposal of all wastes generated by the remedial action.
- i. **Design Criteria Report.** A Design Criteria Report that defines in detail the technical parameters upon which the remedial design will be based. Specifically, the Design Criteria Report must include preliminary design assumptions and parameters, including:
 - i. Waste characterization.
 - ii. Volume and types of each medium requiring removal or containment.
 - iii. Removal or containment schemes and rates.
 - iv. Required qualities of waste streams (e.g., input and output rates to stockpiles, influent and effluent qualities of any liquid waste streams such as dredge spoil return water, and potential air emissions).
 - v. Performance standards.
 - vi. Compliance with applicable local, state, and federal regulations.
 - vii. Technical factors of importance to the design, construction, and implementation of the selected remedy including use of currently accepted environmental control measures, constructability of the design, and use of currently acceptable construction practices and techniques.

- j. **Equipment, Services, and Utilities Summary.** A list of any elements or components of the selected remedial action that will require custom fabrication or long lead time for procurement. The list must state the basis for such need and the recognized sources of such procurement.
- k. **Regulatory Permits and Approvals Summary.** A list of required federal, state, and local permits and approvals needed to conduct the remedial action.
- I. **Remediation Monitoring Plan.** The Discharger must implement the mitigation monitoring related to RAP implementation as described in the approved EIR.
- m. **Remediation Schedule.** A schedule detailing the sequence of events and activities, and the timeframe for each event and activity based on the shortest practicable time required to complete each activity. All proposed timeframes and completion dates are subject to review and revision by the San Diego Water Board. Active remedial work must be completed outside of the least tern nesting season (typically April 1 through September 30). If, upon permit approval (e.g., CWA sections 401, 404), work cannot be completed due to the least tern nesting season, corrective actions must be completed, either (1) within one month following the end of the current nesting season, or (2) within the number of days following the nesting season that remained for completion upon onset of the nesting season, whichever is greater.
- 2. RAP Implementation. LMC must begin implementation of the RAP 60 calendar days after San Diego Water Board approval of the RAP, unless otherwise directed in writing by the Board. LMC must carry out the activities in the RAP according to the schedule in the RAP as long as active remedial work can be completed outside of the least tern nesting season (typically April 1 through September 30). Before beginning RAP implementation activities, LMC must notify the Board of the intention to begin cleanup in compliance with Directive J.7. LMC must comply with any conditions set by the Board, including modifications to cleanup activities, mitigation of adverse consequences from cleanup activities, or suspension of cleanup activities when directed to do so.
- E. CLEANUP AND ABATEMENT COMPLETION VERIFICATION. LMC must verify through the submission of a Cleanup and Abatement Completion Report that all RAP activities for the Site, previously approved by the San Diego Water Board, have been completed. LMC must notify the Board by email when the last remedial event or activity has occurred and ensure the Cleanup and Abatement Completion Report is received within 90 calendar days after completion of the last remedial event or activity on the Remediation Schedule in the RAP. The Board will review and evaluate the information provided in the Cleanup and Abatement Completion Report to determine if the project is complete.
- F. **POST-REMEDIAL MONITORING.** For Approach A and Approach B, post-remedial monitoring must be performed to demonstrate, based on sound technical analysis, that the cleanup levels in the approved RAP have been achieved, and post-remedial

sediment quality is protective of beneficial uses in compliance with the SQOs. Postremedial monitoring will consist of the following components:

 Post-Remedial Monitoring Plan. LMC must prepare and submit a Draft Post-Remedial Monitoring Plan (PRMP) to the San Diego Water Board for review and evaluation within 60 calendar days after the Board approves the Final Feasibility Study. LMC can include the PRMP as part of the RAP. The PRMP must verify that the remedial action is performing as intended, and any remaining COC concentrations in the sediments will not adversely affect San Diego Bay beneficial uses. The Final PRMP must be submitted no later than 90 days after receipt of San Diego Water Board comments on the Draft PRMP.

The PRMP must include the following elements:

- Quality Assurance Project Plan. A QAPP describing the project objectives and organization, functional activities, and QA/QC protocols for post-remedial monitoring.
- b. **Sampling and Analysis Plan.** A SAP defining (i) sample and data collection methods to be used for the post-remedial monitoring, (ii) a description of the media and parameters to be monitored or sampled, and (iii) a description of the analytical methods to be used and an appropriate reference for each.

The SAP must include the following assessments, sampling activities, and monitoring components:

- i. Aquatic Life Benthic Community Protection Assessment. The methods and procedures described in Chapter IV.A.1 of the Sediment Quality Provisions must be used to implement the narrative SQO described in Chapter III.A.2.a. The assessment of sediment quality will consist of the measurement and integration of three lines of evidence (LOE) as presented in Chapters IV.A.1.a through IV.A.1.h of the Sediment Quality Provisions.
- ii. **Human Health Assessments.** A Tier 1 Human Health Assessment, and potential Tier 2 and Tier 3 assessments, dependent upon Tier 1 findings, must be conducted pursuant to the methods and procedures described in Chapter IV.A.2.d of the Sediment Quality Provisions. The assessment(s) must include tissue obtained from the primary and secondary species representing the dietary guilds listed in Appendix A-6 of the Sediment Quality Provisions. Secondary species can only be used as surrogate if the primary species cannot be obtained from the site.

Otolith analysis must be conducted for fish aging prior to compositing the fish for tissue analysis.³⁹ The composites recommended for tissue contaminant concentration in Table 18 of the Sediment Quality Provisions must be grouped based on fish age and only for dietary guilds that include piscivores (excludes sharks and rays). Determining the age of fish sampled is necessary to evaluate data used in the human health SQO

³⁹ Otolith analysis for fish aging is not required under the Sediment Quality Provisions.

assessment. Otolith analysis may be completed by the LMC, or the fish may be provided to the San Diego Water Board for analysis to be completed.

- iii. Wildlife and Resident Finfish Assessment. Similar to the human health goal defined in Chapter IV.A.4.h.2 of the Sediment Quality Provisions, the goal of the wildlife and resident finfish assessment is to determine if the sediment contaminant concentration will result in acceptable risk levels for tissue contamination in fish, prey fish, and invertebrates. For this reason, the San Diego Water Board is requiring LMC to conduct an ecological risk assessment ^{40, 41} to comply with the wildlife and resident fish assessment pursuant to Chapter IV.A.3 of the Sediment Quality Provisions. A draft ecological risk assessment must be included in the Draft PRMP so the Board may provide the assessment to USFWS for review and comment. LMC must address and incorporate USFWS comments, as appropriate, in the final ecological risk assessment included in the Final PRMP. When conducting the ecological risk assessment, the policies and procedures from the following sources must be considered:
 - OEHHA
 - Department of Toxic Substances Control
 - California Department of Fish and Wildlife
 - EPA
 - National Oceanographic Atmospheric Administration
 - U.S. Fish and Wildlife Service (USFWS)

When threatened or endangered species are present in enclosed bays and estuaries, the Water Boards will consult with state and/or federal Resource Trustee agencies to ensure that these species are adequately protected.

- iv. Bulk Sediment Chemistry Sampling. LMC must sample surface sediments at the site for delineation for grain size, total organic carbon, total PCBs, total mercury, and total solids in year 1 and year 2. LMC must propose to collect a number of samples that is representative of site conditions.
- v. **Northwest Corner Intertidal Zone Sampling.** LMC must collect two surface samples from sediments and any material placed near Outfall No. 1 in the intertidal zone of the northwest corner of the site for the purposes of grain size analysis, benthic community enumeration, and shorebird foraging habitat protection in years 2 and 5.

 ⁴⁰ U.S. EPA. 1997. Ecological Risk Assessment Guidance for Superfund: Process for Designing and Conducting Ecological Risk Assessments – Interim Final. June 5.
 ⁴¹ U.S. EPA. 1998. Guidelines for Ecological Risk Assessment EPA/630/R-95/002F. May 14. Available at: <u>https://www.epa.gov/sites/production/files/2014-11/documents/eco_risk_assessment1998.pdf</u>

- vi. Northwest Corner Intertidal Zone Physical Monitoring. LMC must conduct physical monitoring of the northwest corner that includes low-tide photo-documentation and bathymetric survey(s) across the site area in years 2 and 5.
- c. Activities Completion Schedule. A schedule detailing the sequence of and timeframe for each activity based on the time reasonably required to complete each activity.
- 2. Post-Remedial Monitoring Plan Implementation. LMC must implement the PRMP (Directive F.1) in compliance with the Activities Completion Schedule contained in the Post-Remedial Monitoring Plan unless otherwise directed in writing by the San Diego Water Board. Before beginning field activities, LMC must notify the Board of the intention to begin field activities in compliance with Directive J.7. LMC must comply with any conditions set by the Board, including modifications to sample collection methods and monitoring procedures, when directed to do so.
- Post-Remedial Monitoring Reports. LMC must submit Post-Remedial Monitoring Reports to the San Diego Water Board for review and evaluation beginning 1 year, 2 years, 5 years, and up to 10 years after submittal of the Cleanup and Abatement Completion Report. The Reports must contain, but will not be limited to, the following information:
 - a. An evaluation, interpretation, and tabulation of monitoring data including interpretations and conclusions regarding the potential presence and chemical characteristics of any newly deposited sediment within the cleanup areas, and interpretations and conclusions regarding the health and recovery of the benthic communities.
 - b. A site map showing the locations, type, and number of samples.
 - c. An analysis of whether the remedial goals described below have been attained:
 - i. **Remedial Goals in Year 1 and Year 2.** Evaluate the following remedial goal has been attained in year 1 and verify results in year 2:
 - Bulk sediment chemistry analytical results for total PCBs and mercury in surface sediment are at or below the approved cleanup levels.

LMC must submit a **Year 1 Post-Remedial Monitoring Report** describing the results of the bulk surface sediment chemistry sampling.

- ii. **Remedial Goals Starting in Year 2.** Evaluate the following remedial goals have been attained in year 2:
 - Categorical results from the station level assessment for Aquatic Life Benthic Community Protection SQO using MLOE indicates Site sediments are Unimpacted or Likely Unimpacted in terms of the potential for chemically mediated effects and the severity of those effects.

- Categorical results from the Tier 1 site assessment, and the potential Tier 2 and Tier 3 site assessments, for the Human Health SQO indicates Site sediments are *Unimpacted* or *Likely Unimpacted* in terms of chemical exposure and site sediment linkage.
- The risk characterization phase of the ecological risk assessment resulting from the exposure profile and stressor-response profile for the Aquatic-dependent Wildlife SQO indicates no adverse ecological effects are present.
- Results from surface sampling at the northwest corner of the Site for sediment grain size and benthic community enumeration indicate recovery of the benthic community for shorebird foraging.
- Results and observations from physical monitoring of the northwest corner intertidal zone indicate that any placed material has remained in place and deposition of finer-grained material exists above the placed material.
- Results from bathymetric surveys conducted across the site area and the northwest corner intertidal zone indicate post-remedial surface is stable.

LMC must submit a **Year 2 Post-Remedial Monitoring Report** describing the results and observations of the second bulk surface sediment chemistry sampling event, northwest corner sampling, SQO assessments, and physical monitoring.

- iii. **Remedial Goals in Year 5.** Evaluate the following remedial goals listed below have been attained or maintained in year 5:
 - Categorical results from the station-level assessment for Aquatic Life Benthic Community Protection SQO using MLOE indicates Site sediments are *Unimpacted* or *Likely Unimpacted* in terms of the potential for chemically mediated effects and the severity of those effects.
 - Categorical results from the Tier 1 site assessment, and potential Tier 2 and Tier 3 site assessments, for the Human Health SQO indicates Site sediments are *Unimpacted* or *Likely Unimpacted* in terms of chemical exposure and site sediment linkage.
 - The risk characterization phase of the ecological risk assessment resulting from the exposure profile and stressor-response profile for the Aquatic-dependent Wildlife SQO indicates no adverse ecological effects are present.
 - Results from surface sampling at the northwest corner of the Site for sediment grain size and benthic community enumeration indicate recovery of the benthic community for shorebird foraging.

- Results and observations from physical monitoring of the northwest corner indicate that any placed material has remained in place and deposition of finer-grained material exists above the placed material.
- Results from bathymetric surveys conducted across the site area and the northwest corner indicate post-remedial surface is stable.

LMC must submit a **Year 5 Post-Remedial Monitoring Report** describing the results and observations for any sampling, assessment, or monitoring parameter that was not attained in year 2. Any remedial goal not attained by year 5 requires LMC to prepare an Exceedance Investigation and Characterization Study and Report as outlined below in Directive F.5.

- iv. Remedial Goals in Year 10 (if goals were not met in year 5).
 LMC must submit a Year 10 Post-Remedial Monitoring Report describing the results and observations for any sampling, assessment, or monitoring parameter that required implementation of a remedy as recommended by the Exceedance Investigation and Characterization Report (Directive F.4.) Remedial goals not attained by year 10 will require a reassessment of the Site.
- 4. Exceedance Investigation and Characterization. Post-remedial monitoring may indicate exceedance of one or more of the post-remedial goals. In that event, LMC must prepare an Exceedance Investigation and Characterization Study to determine the cause(s) of the exceedance. The Exceedance Investigation and Characterization Study must be submitted for review and evaluation by the San Diego Water Board within 45 calendar days of the discovery of the exceedance, or as otherwise directed by the Board. There are several lines of investigation that may be pursued, individually or in combination, depending on the type, scope, and scale of the exceedance(s) and site-specific conditions. The following approaches may be considered and implemented for the investigation and characterization effort:
 - a. Identification of the specific subarea(s) that caused the exceedance(s) using surrounding post-remedial monitoring data and historical data as appropriate.
 - b. Evaluation of changes in site conditions as a result of disturbances since the previous sampling event from spills, major storm events, construction activities, newly discovered pollutant sources, or other causes.

If the exceedances result in adverse effects to the beneficial uses of San Diego Bay, the Exceedance Investigation and Characterization Report must include a recommended approach, or combination of approaches, for addressing the exceedance(s) by additional sampling of the affected area, re-dredging, natural recovery, or other appropriate method.

The Exceedance Investigation and Characterization Report will be due within 90 calendar days after the Board approves the Exceedance Investigation and Characterization Study, or as otherwise directed by the Board. Timing for implementation of corrective actions will be determined by the Board based on the recommended approach and proposed remedies.

- G. **QUARTERLY PROGRESS REPORTS.** LMC must prepare and provide written quarterly progress reports that:
 - 1. Describe the actions taken toward achieving compliance with this CAO during the previous quarter.
 - 2. Include all results of sampling and tests, and all other verified or validated data received or generated by or on behalf of LMC during the previous quarter in the implementation of the remedial actions required by this CAO.
 - 3. Evaluate and interpret monitoring data and make conclusions regarding the potential presence and chemical characteristics of any newly deposited sediment within the cleanup areas.
 - 4. Evaluate whether the approved cleanup levels have been attained.
 - 5. Show the locations, type, and number of samples on a site map.
 - 6. Describe all activities, including data collection and other field activities, that are scheduled for the next two quarters, and provide all additional information related to the progress of work, including but not limited to a graphical depiction of the progress of the remedial actions.
 - 7. Identify any modifications to the RAP, PRMP, or work plan(s) (i.e., Background Analysis, Alternative Sediment Cleanup Levels) that LMC has submitted to the San Diego Water Board or that have been approved by the Board during the previous quarter.
 - Include information regarding all delays encountered or anticipated that may affect the future schedule for completion of the events and activities in the RAP, and a description of all efforts made to mitigate those delays or anticipated delays.

LMC must submit the quarterly progress reports to the Board for review and evaluation by the **15th day of March**, **June**, **September**, **and December** of each year following the adoption of this CAO. Submission of these progress reports will continue until the Board determines that no further action is required by LMC.

- H. **VIOLATION REPORTS.** If LMC violates any requirement of this CAO, it must notify the San Diego Water Board's Site Cleanup Program manager by telephone and email as soon as practicable once LMC has knowledge of the violation. The Board may, depending on the violation's severity, require LMC to submit a separate technical report addressing the violation within five working days of notification. In addition, a violation may subject LMC to a future enforcement action.
- I. **REPORTS AND WORK PLANS.** LMC must prepare and submit all required plans and reports described in this CAO to the San Diego Water Board for review and evaluation. The Board will make all documents submitted in compliance with this CAO available to the public via Geotracker.

J. PROVISIONS.

- 1. Waste Management. LMC must properly manage, store, treat, and dispose of contaminated marine sediment and associated wastes in compliance with applicable federal, state, and local laws and regulations. The storage, handling, treatment, or disposal of contaminated marine sediment and associated waste must not create conditions of pollution, contamination, or nuisance as defined in Water Code section 13050. LMC must, as required by the San Diego Water Board, obtain or apply for waste discharge requirements or a conditional waiver of waste discharge requirements for the removal of waste from the immediate place of release and discharge of the waste (a) to land for treatment, storage, or disposal or (b) to waters of the state. No waste discharge requirements or conditional waiver of waste discharge requirements will be required for disposal of marine sediment and associated waste in a landfill regulated under existing waste discharge requirements.
- 2. **Preliminary Information.** LMC may present data, preliminary interpretations, and preliminary conclusions to the San Diego Water Board as they become available, rather than withholding this information until a final report is prepared. This type of ongoing reporting is encouraged to facilitate and expedite Board approval of reports required by this CAO.
- 3. **Laboratory Qualifications.** All samples must be analyzed by California statecertified laboratories using methods approved by an appropriate authority (e.g., EPA or ASTM International) for the type of analysis to be performed. All laboratories must maintain QA/QC records for San Diego Water Board review.
- 4. **Laboratory Analytical Reports.** Any report presenting new analytical data must include the complete laboratory analytical report(s). The laboratory analytical report(s) must be signed by the laboratory director and contain:
 - a. Complete sample analytical reports.
 - b. Complete laboratory QA/QC reports.
 - c. A discussion of the sample and QA/QC data.
 - d. A transmittal letter indicating whether or not all the analytical work was supervised by the director of the laboratory, and contain the following statement:

"All samples were analyzed by a California state-certified laboratory using methods and procedures approved by an appropriate authority (e.g., EPA or ASTM International) for the types of analyses performed."

5. **Analytical Methods.** Specific methods of analysis must be identified in the technical and monitoring reports. For example, if the Dischargers propose to use methods or test procedures other than those included in the most current version of EPA's "Test Methods for Evaluating Solid Waste: Physical/Chemical Methods,

SW-486" or Code of Federal Regulations, title 40, part 136, "Guidelines Establishing Test Procedures for the Analysis of Pollutants," or other than those approved by ASTM International, the exact methodology must be submitted for review and must be approved by the San Diego Water Board prior to use.

- 6. **Duty to Operate and Maintain.** LMC must properly operate and maintain all facilities and systems of treatment, control, storage, disposal, and monitoring (and related appurtenances) that are installed or used by LMC to achieve compliance with this CAO. Proper operation and maintenance also include adequate laboratory controls and appropriate quality assurance procedures. This provision requires the operation of back-up or auxiliary facilities, which would be installed by LMC only when the operation is necessary to achieve compliance the conditions of this CAO.
- Field Work Notice. LMC must give the San Diego Water Board advance notice of 14 days of all field work or field activities to be performed by LMC pursuant to this CAO.
- 8. **Duty to Use Registered Professionals.** LMC must provide documentation that written deliverables required under this CAO are prepared under the direction of appropriately qualified professionals. California Business and Professions Code sections 6735, 7835, and 7835.1 require that engineering and geologic evaluations and judgments be performed by or under the direction of licensed professionals. A statement of qualifications and license numbers of the responsible lead professionals and all professionals making significant and/or substantive contributions must be included in all plans and reports submitted by LMC. The lead professional performing engineering and geologic evaluations and judgments must sign and affix their license stamp to all technical reports, plans, or documents submitted to the San Diego Water Board.
- 9. **Corporate Signatory Requirements.** All reports required under this CAO must be signed and certified by a responsible corporate officer of LMC described in paragraph (a) of this provision or by a duly authorized representative of that person as described in paragraph (b) of this provision.
 - a. **Responsible Corporate Officer(s).** For the purposes of this provision, a responsible corporate officer means:
 - i. A president, secretary, treasurer, or vice president of the corporation in charge of a principal business function, or any other person who performs similar policy or decision-making functions for the corporation.
 - ii. The manager of one or more manufacturing, production, or operating facilities, provided the manager is authorized to make management decisions that govern the operation of the regulated facility including having the explicit or implicit duty of making major capital investment recommendations, and initiating and directing other comprehensive measures to assure long-term environmental compliance with

environmental laws and regulations; the manager can ensure that the necessary systems are established or actions taken to gather complete and accurate information for permit application requirements; and where authority to sign documents has been assigned or delegated to the manager in compliance with corporate procedures.

- b. **Duly Authorized Representative.** A person is a duly authorized representative only if:
 - i. The authorization is made in writing by a person described in paragraph (a) of this provision.
 - ii. The authorization specifies either an individual or a position having responsibility for the overall operation of the regulated facility or activity such as the position of plant manager, operator of a well or a well field, superintendent, position of equivalent responsibility, or an individual (a duly authorized representative may thus be either a named individual or any individual occupying a named position).
 - iii. The written authorization is submitted to the San Diego Water Board.
- c. **Changes to Authorization.** If an authorization under paragraph (b) of this provision is no longer accurate because a different individual or position has responsibility for the overall operation of the facility or for any activity, a new authorization satisfying the requirements of paragraph (b) of this provision must be submitted to the San Diego Water Board prior to or together with any reports or information to be signed by an authorized representative.
- d. **Penalty of Perjury Statement.** All reports must be signed by LMC's corporate officer or its duly authorized representative, and must include the following statement by the official, under penalty of perjury, that the report is true and correct to the best of the official's knowledge:

"I certify under penalty of law that this document and all attachments were prepared under my direction or supervision in accordance with a system designed to assure that qualified personnel properly gather and evaluate the information submitted. Based on my inquiry of the person or persons who manage the system, or those persons directly responsible for gathering the information, the information submitted is, to the best of my knowledge and belief, true, accurate, and complete. I am aware that there are significant penalties for submitting false information, including the possibility of fine and imprisonment for knowing violations."

- 10. **Duty to Submit Other Information.** When LMC becomes aware that they failed to submit any relevant facts in any submittal required under this CAO, or submitted incorrect information in any such report, LMC must promptly submit in writing such facts or information to the San Diego Water Board.
- 11. **Document Submittals.** All documents prepared in compliance with this CAO must be submitted to the San Diego Water Board via the Geotracker database. The Board may also request hard copies and/or electronic copies on a compact

disc (CD), universal serial bus (USB), or other appropriate media, including email. The following lists the type and/or format of required document submittals:

a. **Geotracker Database.** LMC must submit all documents electronically to the Geotracker database located at: <u>https://geotracker.waterboards.ca.gov/esi</u>

Electronic Reporting Regulations require electronic submission of any report or data required by a regulatory agency from a cleanup site after July 1, 2005. The electronic data must be uploaded on or prior to the regulatory due dates set forth in this CAO or addenda thereto. Upon receipt of the documents, the San Diego Water Board will use the email date and time to determine compliance with the regulatory due dates specified in this CAO. Note the following regarding email document submittals:

i. <u>Addressee</u>. All documents must include the following addressee information on the cover letter and/or document title page unless otherwise directed by the Executive Officer:

Executive Officer California Regional Water Quality Control Board San Diego Region 2375 Northside Drive, Suite 100 San Diego, California 92018-2700 ATTN: Sasha Smirensky

- ii. <u>Geotracker Global ID</u>. All documents submitted to the San Diego Water Board must include the following Geotracker Global ID in the header or subject line: **T1000002642**.
- iii. <u>Document Size</u>. Documents larger than 400 megabytes (MB) must be divided into separate files at logical places to keep the file sizes under 400 MB.

To comply with these requirements, LMC must upload all documents, including the following minimum information, to the Geotracker database:

- i. Laboratory Analytical Data. Analytical data (including geochemical data) for all sediment samples in Electronic Deliverable Format (EDF).
- ii. Laboratory Analytical Data. Analytical data (including geochemical data) for all sediment samples in Electronic Deliverable Format (EDF).
- iii. Site Map. The site map must be a stand-alone document and can be submitted in various electronic formats. An updated site map may be uploaded at any time.
- b. CEDEN Database. LMC must submit study data in the appropriate format for upload into the California Environmental Data Exchange Network (CEDEN), or an alternative state database if directed by the Executive Officer. The CEDEN website (<u>http://www.ceden.org/</u>) provides information on procedures for submitting data for upload into CEDEN.

c. **San Diego Water Board Database.** LMC must submit study data in the following comma separated value (.csv) format for upload into the Board's database:

Station			Data			Analyte Concen- tration	Minimum Detection Limit	
ID	Latitude	Latitude	Source	Date	Analyte	(unit)	(unit)	Identifiers
Text Field	Double/ Number Field	Double/ Number Field	Text Field	Date Field	Text Field	Double/ Number Field	Double/ Number Field	Text Field
	Decimal Degrees WGS84	Decimal Degrees WGS84		MM/ DD/ YYYY				
e.g. "S01" for surface samples, "S01 (0-1ft)" for sub- surface samples, "S01- DUP" for duplicate samples	e.g., 32.6872	e.g., -117.1279	e.g., CAO R9- 2022- 0007	e.g., 01/01/ 2022				

d. **Email.** If requested by the San Diego Water Board, LMC must also submit a complete copy (in a text-searchable PDF file) of all documents including signed transmittal letters, professional certifications, and all data presented in the documents to <u>sandiego@waterboards.ca.gov</u>

Upon receipt of the documents, the Board will use the email date and time to determine compliance with the regulatory due dates specified in this CAO.

- 2. **Amendment.** This CAO in no way limits the authority of the San Diego Water Board to institute additional enforcement actions or to require additional investigation and cleanup consistent with the California Water Code. The San Diego Water Board may revise this CAO as additional information becomes available.
- 3. Time Extensions. If, for any reason, LMC is unable to perform any activity or submit any documentation in compliance with requirements in this CAO, including the RAP, or in compliance with associated implementation schedules, including the RAP implementation schedule, LMC may request, in writing, an extension of time. The written extension request must include justification for the delay and a proposed extension date. The request must be received by the San Diego Water Board at least 15 days in advance of the deadline sought to be extended. An extension may be granted for good cause, in which case this CAO will be accordingly amended.
- 4. **Public Information.** Information gathered by LMC and relevant to this CAO is considered public information and can be shared with the public, on its own, or in combination with relevant studies.

K. NOTIFICATIONS.

- Cost Recovery. Upon receipt of invoices, and in compliance with instructions therein, LMC must reimburse the San Diego Water Board for all reasonable costs incurred by the Board to investigate discharge of waste and to oversee cleanup of such waste, abatement of the effects thereof, or other remedial action required by this CAO and consistent with the estimation of work, including the cost to prepare CEQA documents. LMC is enrolled in a reimbursement program managed by the State Water Board for the discharge addressed by this CAO, and reimbursement must be made pursuant to the procedures established in that program.
- 2. All Applicable Permits. This CAO does not relieve LMC of the responsibility to obtain permits or other entitlements to perform necessary remedial activities. This includes, but is not limited to, actions that are subject to local, State, and/or federal discretionary review and permitting.
- 3. **Enforcement Discretion.** The San Diego Water Board reserves its right to take any enforcement action authorized by law for violations of the terms and conditions of this CAO.

- 4. Enforcement Notification. Failure to comply with requirements of this CAO may subject LMC to further enforcement action, including but not limited to, administrative enforcement orders requiring LMC to cease and desist, and imposition of administrative civil liability pursuant to Water Code sections 13268 and 13350. Failure to comply may also result in referral to the State Attorney General for injunctive relief and/or referral to the District Attorney for criminal prosecution.
- 5. Requesting Administrative Review by the State Water Board. Any person affected by this action of the San Diego Water Board may petition the State Water Board to review the action in accordance with Water Code section 13320 and Cal. Code Regs. title 23, section 2050. The petition must be received by the State Water Board, Office of Chief Counsel, within 30 calendar days of this CAO adoption. Copies of the law and regulations applicable to filing petitions will be provided upon request.

IT IS HEREBY ORDERED that CAO No. R9-2022-0007 is effective upon the date of signature.

I, Jeremy Haas, pursuant to delegated authority under Resolution No. R9-2005-0271, do hereby certify that the foregoing is a full, true, and correct copy of an order adopted by the California Regional Water Quality Control Board, San Diego Region, on August 10, 2022.

Jeremy Haas CHIEF, HEALTHY WATERS BRANCH This page left intentionally blank

Directive	Document	Due Date (calendar days)		
В	Background Analysis Report	Within 60 days of CAO adoption		
C.1	Interim Feasibility Study	Within 60 days of CAO adoption		
C.1	Final Feasibility Study	Within 45 days of Board approval of Interim Feasibility Study, or within 30 days of Board approval of Alternative Sediment Cleanup Levels Assessment		
C.2	Alternative Sediment Cleanup Levels Work Plan	Within 60 days of Board approval of Interim Feasibility Study		
C.2	Alternative Sediment Cleanup Level Assessment	Within 60 days of Board approval of Alternative Sediment Cleanup Levels Work Plan		
D.1	Draft Remedial Action Plan	Within 60 days of Board approval of the Final Feasibility Study		
D.1	Final Remedial Action Plan	Within 45 days of Board comments on the Draft Remedial Action Plan		
D.2	Remedial Action Plan Implementation	Within 60 days of Board approval of Final Remedial Action Plan as long as active remedial work can be completed outside of the least tern nesting season (typically April 1 through September 30). If, upon permit approval, work cannot be completed due to the least tern nesting season, corrective actions must be completed (1) within one month following the end of the current nesting season, or (2) within the number of days that remained for such completion upon onset of the nesting season, whichever is greater.		
E	Cleanup and Abatement Completion Report	Within 90 days of completion of last remedial event or activity		

Summary of Required Submittals and Due Dates

(continuou)						
Directive	Document	Due Date (calendar days)				
F.1	Draft Post-Remedial Monitoring Plan	Within 60 days of Board approval of the Final Feasibility Study				
F.1	Final Post-Remedial Monitoring Plan	Within 90 days of Board comments on the Draft Post-Remedial Monitoring Plan				
F.3	Post-Remedial Monitoring Plan Implementation	1 year, 2 years, 5 years, and possibly 10 years after submittal of the Cleanup and Abatement Completion Report				
F.4	Post-Remedial Monitoring Reports	1 year, 2 years, 5 years, and possibly 10 years after submittal of the Cleanup and Abatement Completion Report				
F.5	Exceedance Investigation and Characterization Study	Within 45 days of the discovery of the exceedance in year 5, if applicable				
F.5	Exceedance Investigation and Characterization Report	Within 90 days of Board approval of the Exceedance Investigation and Characterization Report, if applicable				
G	Quarterly Progress Reports	March 15, June 15, September 15, and December 15 of each year following completion of remediation				

Summary of Required Submittals and Due Dates (Continued)