



California Regional Water Quality Control Board, San Diego Region

June 25, 2014

Certified Mail – Return Receipt Requested Article Number: 7011 0470 0002 8952 6062

Mr. Thomas Duffy Environmental Planning Manager County of San Diego Department of Public Works Environmental Services Unit 5510 Overland Avenue, Suite 410 San Diego, CA 92123-1237

In reply/refer to: mporter:760239

Subject: Amendment No. 3 to Clean Water Act Section 401 Water Quality Certification No. 10C-114 for the Woodside Avenue Drainage Improvement Project

Mr. Duffy:

Enclosed find Amendment No. 3 to Clean Water Act Section 401 Water Quality Certification No. 10C-114 (Amendment) issued by the California Regional Water Quality Control Board, San Diego Region (San Diego Water Board) in response to an amendment request submitted by the County of San Diego for the Woodside Avenue Drainage Improvement Project (Project). The Certification Amendment shows changes in redline/strikeout format to indicate added and removed language. Water Quality Certification No. 10C-114 and Amendments 1 and 2 thereto are enclosed for your reference.

Failure to comply with this Certification Amendment may subject the County of San Diego to enforcement actions by the San Diego Water Board including administrative enforcement orders requiring the County of San Diego to cease and desist from violations or to clean up waste and abate existing or threatened conditions of pollution or nuisance; administrative civil liability in amounts of up to \$10,000 per day per violation; referral to the State Attorney General for injunctive relief; and, referral to the District Attorney for criminal prosecution.

In the subject line of any response, please include reference number morter:760239. For questions or comments, please contact Mike Porter by telephone at (619) 521-3967 or by email at mike.porter@waterboards.ca.gov.

Respectfully,

new w. 10

DAVID W. GIBSON Executive Officer

HENRY ABARBANEL, CHAIR DAVID GIBSON, EXECUTIVE OFFICER

2375 Northside Drive, Suite 100, San Diego, CA 92108 | (619) 516-1900 | www.waterboards.ca.gov/sandiego



Enclosure:

Clean Water Act Section 401 Water Quality Certification No. 10C-114 for the Woodside Avenue Drainage Improvement Project

Amendment No. 1 to Clean Water Act Section 401 Water Quality Certification No. 10C-114 for the Woodside Avenue Drainage Improvement Project

Amendment No. 2 to Clean Water Act Section 401 Water Quality Certification No. 10C-114 for the Woodside Avenue Drainage Improvement Project

Amendment No. 3 to Clean Water Act Section 401 Water Quality Certification No. 10C-114 for the Woodside Avenue Drainage Improvement Project

DWG:jgs:db:kd:mgp

CC:

U.S. Army Corps of Engineers, Regulatory Branch San Diego Field Office Ms. Meris Bantilan-Smith meris.bantilan-smith@usace.army.mil

California Department of Fish and Game South Coast Region Habitat Conservation Planning – South Ms. Kelly Fisher kfisher@dfw.ca.gov

U.S. EPA, OWOW, Region 9 R9-WTR8-Mailbox@epa.gov

State Water Resources Control Board Division of Water Quality 401 Water Quality Certification and Wetlands Unit Stateboard401@waterboards.ca.gov

Tech Staff Info & Use		
Certification No.	10C-114	
Party ID	11763	
File No.	None	
WDID	9 000002202	
NPDES No.	None	
Regulatory ID	377112	
Place ID	760239	
Person ID	525512	
Inspection ID	None	
	1	

CALIFORNIA REGIONAL WATER QUALITY CONTROL BOARD SAN DIEGO REGION

2375 Northside Drive, Suite.100, San Diego, CA 92108 Phone (619) 516-1990 + Fax (619) 516-1994 http://www.waterboards.ca.gov/sandiego/

Amendment No. 3 to Clean Water Act Section 401 Water Quality Certification No. 10C-114

PROJECT: Woodside Avenue Drainage Improvement Project Certification Number 10C-114 WDID: 9000002202

APPLICANT: County of San Diego Department of Public Works Environmental Services Unit 5510 Overland Avenue Suite 410 San Diego, CA 92123-1237 Reg. Meas. ID: 377112 Place ID: 760239 Party ID: 11763 Person ID: 525512

On October 28, 2011, Clean Water Act Section 401 Water Quality Certification No. 10C-114 (Certification) was issued to the County of San Diego for the Woodside Avenue Drainage Improvement Project (Project). Certification Amendment No. 1, issued on March 15, 2012, permitted additional temporary impacts. Certification Amendment No. 2, issued on April 29, 2013, permitted additional temporary and permanent impacts and required additional mitigation.

By letter dated February 19, 2014, the County of San Diego requested the Certification be amended to modify requirements for the Benthic Macroinvertebrate Community Analysis. Based on the County of San Diego's request and additional analysis, the California Regional Water Quality Control Board, San Diego Region (San Diego Water Board) is amending the Certification. The modifications to the Certification, shown below in redline/strikeout format, are hereby effective and enforceable requirements of the Certification. Except as modified or superseded by the Certification modifications set forth below, all of the findings, provisions and other requirements of Certification No. 10C-114, as previously modified by Amendment Nos. 1 and 2 referenced above, remain in full force and effect.

Page 4, Section I. Standard Conditions, is replaced with the following:

Pursuant to section 3860 of title 23 of the California Code of Regulations, the following three standard conditions apply to all water quality certification actions:

- A. <u>This Certification action is subject to modification or revocation upon</u> <u>administrative or judicial review, including review and amendment pursuant to</u> <u>section 13330 of the Water Code and chapter 28, article 6 (commencing with title</u> <u>23, section 3867), of the California Code of Regulations.</u>
- B. <u>This Certification action is not intended and shall not be construed to apply to any discharge from any activity involving a hydroelectric facility and requiring a</u>

October 28, 2011 Amended on March 15, 2012 Amended on April 29, 2013 Amended on June 25, 2014

Federal Energy Regulatory Commission (FERC) license or an amendment to a FERC license unless the pertinent Certification application was filed pursuant to California Code of Regulations title 23, section 3855 subdivision (b), and that application specifically identified that a FERC license or amendment to a FERC license for a hydroelectric facility was being sought.

C. <u>This Certification action is conditioned upon total payment of any fee required under title 23, chapter 28 (commencing with section 3830) of California Code of Regulations and owed by the applicant.</u>

Pages 10-13, Section V.A, Monitoring Requirements, is modified as follows:

A. Bioassessment -

Bioassessment monitoring must be performed using the professional level nonpoint source protocol of the California Stream Bioassessment procedure¹ to assess effects of the project mitigation on the biological integrity of the receiving waters. At a minimum, bioassessment monitoring must be performed at two sites (assessment stations) on Dulzura Creek (as flow permits) concurrent with the installation of mitigation, and then on years three and five following mitigation installation, during the established "index period" for the Dulzura Creek watershed. The first assessment station is the reference station, which must be located in Dulzura Creek in a reference area within the Lawrence and Barbara Daley Preserve (Preserve); and the second assessment station must be located within the mitigation site. The reference station must be located and sampled concurrently with the mitigation site station.

The Benthic Macroinvertebrate Community Analysis performed at the Preserve may be used for current and future certified projects performing compensatory mitigation at the Preserve on a case-by-case basis and as approved by the San Diego Water Board.

The County of San Diego must conduct bioassessment monitoring, as described in this section, to assess effects on the biological integrity of onsite and Dulzura Creek mitigation sites. Bioassessment shall include: 1) the collection and reporting of specified instream biological data, and 2) the collection and reporting of specified instream physical and habitat data.

¹ Electronic copies of the California Stream Bioassessment Procedure can be obtained at <u>http://www.dfg.ca.gov/abl/Field/csbpwforms.asp</u>. Additional Information regarding stream bioassessment may be obtained at <u>http://www.waterboards.ca.gov/rwqcb9/water_issues/programs/bioassessment/index.shtml</u>

October 28, 2011 Amended on March 15, 2012 Amended on April 29, 2013 Amended on June 25, 2014

Site Locations and Frequency

Macroinvertebrate samples shall be collected once per calendar year at the onsite and Dulzura Creek mitigation sites. Sampling areas must be located upstream, within, and downstream of the mitigation areas.

Index Period

Macroinvertebrate sampling shall be conducted between April 1st and October 1st. Sampling should be conducted when water is present and preferably flowing.

Field Methods for Macroinvertebrate Collections

In collecting macroinvertebrate samples, the County of San Diego shall use the "Reachwide Benthos (Multihabitat) Procedure" specified in Standard Operating Procedures for Collecting Benthic Macroinvertebrate Samples and Associated Physical and Chemical Data for Ambient Bioassessments in California (Ode 2007, available at: http://www.swrcb.ca.gov/swamp/docs/phab_sopr6.pdf).

Habitat Assessment Methods

The County of San Diego shall conduct, concurrently with all required macroinvertebrate collections, the "Full" suite of physical/habitat characterization measurements as specified in Standard Operating Procedures for Collecting Benthic Macroinvertebrate Samples and Associated Physical and Chemical Data for Ambient Bioassessments in California (Ode 2007), and as summarized in the Surface Water Ambient Monitoring Program's Stream Habitat Characterization Form — Full Version.

Laboratory Methods

Macroinvertebrates shall be identified and classified according to the Standard Taxonomic Effort (STE) Level II of the Southwestern Association of Freshwater Invertebrate Taxonomists (SAFIT; requirements for Level I and Level II taxonomic effort, and are located at: <u>http://www.safit.org/ste.html</u>) and using a fixed-count of 600 organisms per sample.

Quality Assurance

The County of San Diego shall have and follow a quality assurance (QA) plan that covers the required bioassessment monitoring. The QA plan shall include, or be supplemented to include, a specific requirement for external QA checks (i.e., verification of taxonomic identifications and correction of data where errors are identified). External QA checks shall be performed on one of the discharger's macroinvertebrate samples collected per calendar year, or ten percent of the

October 28, 2011 Amended on March 15, 2012 Amended on April 29, 2013 Amended on June 25, 2014

samples per year (whichever is greater). QA samples shall be randomly selected. The external QA checks shall be paid for by the discharger, and performed by the California Department of Fish and Game's Aquatic Bioassessment Laboratory. An alternate laboratory with equivalent or better expertise and performance may be used if approved in writing by Water Board staff.

Sample Preservation and Archiving

The original sample material shall be stored in 70 percent ethanol and retained by the discharger until: 1) all QA analyses specified herein and in the relevant QA plan are completed; and 2) any data corrections and/or re-analyses recommended by the external QA laboratory have been implemented. The remaining subsampled material shall be stored in 70 percent ethanol and retained until completeness checks have been performed according to the relevant QA plan. The identified organisms shall be stored in 70 percent ethanol, in separate glass vials for each final ID taxon. (For example, a sample with 45 identified taxa would be archived in a minimum of 45 vials, each containing all individuals of the identified taxon.) Each of the vials containing identified organisms shall be labeled with taxonomic information (i.e., taxon name, organism count) and collection information (i.e., site name/site code, waterbody name, date collected, and method of collection). The identified organisms shall be archived (i.e., retained) by the discharger for a period of not less than three years from the date that all QA steps are completed, and shall be checked at least once per year and "topped off" with ethanol to prevent desiccation. The identified organisms shall be relinquished to the Water Board upon request by any Water Board staff.

Definitions: The "<u>original sample material</u>" is that material (i.e., macroinvertebrates, organic material, gravel, etc.) remaining after the subsample has been removed for identification. The "<u>remaining subsampled material</u>" is that material (e.g., organic material, gravel, etc.) that remains after the organisms to be identified have been removed from the subsample for identification. (Generally, no macroinvertebrates are present in the remaining subsampled material, but this needs to be verified via QA completeness checks.) The "<u>identified organisms</u>" are those organisms within the subsample that are specifically identified and counted.

Data Submittal

The macroinvertebrate results (i.e., taxonomic identifications consistent with the specified SAFIT STEs, and number of organisms within each taxa) shall be submitted to the Water Board in electronic format. The Water Board's Surface Water Ambient Monitoring Program (SWAMP) is currently developing standardized formats for reporting bioassessment data. All bioassessment data collected after those formats become available shall be submitted using the SWAMP formats. Until those formats are available, the biological data shall be submitted in MS-Excel (or equivalent) format. The physical/habitat data shall be

County of San Diego Woodside Avenue Drainage Improvement Project Amendment No. 3 to Certification No. 10C-114 October 28, 2011 Amended on March 15, 2012 Amended on April 29, 2013 Amended on June 25, 2014

reported using the standard format titled SWAMP Stream Habitat Characterization Form — Full Version.

Invasive Species Prevention

In conducting the required bioassessment monitoring, the discharger and its consultants shall take precautions to prevent the introduction or spread of aquatic invasive species. At minimum, the discharger and its consultants shall follow the recommendations of the California Department of Fish and Game to minimize the introduction or spread of the New Zealand mudsnail.

The results of the <u>Benthic Macroinvertebrate Community Analysis</u> Bioassessment must be submitted each year with the <u>respective</u> Mitigation Monitoring Reports described in section VII of the Certification.

Page 16, Reporting Requirements Section VII.B.12 is added as follows:

12. The results of the Benthic Macroinvertebrate Community Analysis monitoring required under section V.A of this Certification.

Page 16, Reporting Requirements Section VII.B.13 is added as follows:

 The results of the CRAM assessment required under section V.B of this Certification.

Notification. Any person aggrieved by this action of the San Diego Water Board may petition the State Water Board to review the action in accordance with California Code of Regulations, title 23, sections 3867 and following. The State Water Board must receive the petition by 5:00 p.m., 30 days after the date of this Certification Amendment. Copies of the law and regulations applicable to filing petitions may be found on the Internet at: http://www.waterboards.ca.gov/public_notices/petitions/water_quality or will be provided upon request.

I, David W. Gibson, Executive Officer, do hereby certify the forgoing is a full, true, and correct copy of Amendment No.3 to Certification No. 10C-114 issued on June 25, 2014.

David W. Gibson Executive Officer Regional Water Quality Control Board

25 June 2014 Date



California Regional Water Quality Control Board

San Diego Region

Over 50 Years Serving San Diego, Orange, and Riverside Counties Recipient of the 2004 Environmental Award for Outstanding Achievement from USEPA



Edmund G. Brown Jr. Governor

Linda S. Adams Acting Secretary for Environmental Protection

9174 Sky Park Court, Suite 100, San Diego, California 92123-4353 (858) 467-2952 • Fax (858) 571-6972 http:// www.waterboards.ca.gov/sandiego

October 28, 2011

In reply refer to: 760239: mporter

Mr. Tom Duffy Department of Public Works County of San Diego 5469 Kearny Villa Road Suite 305 San Diego, CA 92123

Dear Mr. Duffy:

SUBJECT: Clean Water Act Section 401 Water Quality Certification No. 10C-114 for the Woodside Avenue Drainage Improvement Project

Enclosed is the Clean Water Act Section 401 Water Quality Certification for discharges to Waters of the U.S. and acknowledgment of enrollment under State Water Resources Control Board Order No. 2003-017-DWQ for the Woodside Avenue Drainage Improvement Project (Project). A description of the project and project location can be found in the project information sheet, location map, and site maps which are included as Attachments 1 through 6.

Any petition for reconsideration of this Certification must be filed with the State Water Resources Control Board within 30 days of certification action (23 CCR § 3867). If no petition is received, it will be assumed that you have accepted and will comply with all the conditions of this Certification.

Failure to comply with all conditions of this Certification may subject you to enforcement actions by the California Regional Water Quality Control Board, San Diego Region (San Diego Water Board), including administrative enforcement orders requiring you to cease and desist from violations, or to clean up waste and abate existing or threatened conditions of pollution or nuisance; administrative civil liability in amounts of up to \$10,000 per day per violation; referral to the State Attorney General for injunctive relief; and, referral to the District Attorney for criminal prosecution.

California Environmental Protection Agency

Tom Duffy 401 Certification 10C-114 Page 2 of 2

In the subject line of any response, please include the requested "**In reply refer to:**" information located in the heading of this letter. For questions pertaining to the subject matter, please contact Mike Porter at 858-467-2726 or mporter@waterboards.ca.gov.

Respectfully,

Nem W. C

DAVID W. GIBSON Executive Officer

Enclosures:

Clean Water Act Section 401 Water Quality Certification No. 10C-114 for Woodside Avenue Drainage Improvement Project, with six attachments

E-copies: Refer to Attachment 2 of Certification 10C-114 for the Distribution List.

Tech Staff In	fo & Use
File No.	10C-114
WDID	9000002202
Reg. Measure ID	377112
Place ID	760239
Party ID	525090
Person ID	52551 2
	•



California Regional Water Quality Control Board



Edmund G. Brown Jr.

Governor

Matthew Rodriquez Secretary for Environmental Protection San Diego Region

Over 50 Years Serving San Diego, Orange, and Riverside Counties Recipient of the 2004 Environmental Award for Outstanding Achievement from USEPA

> 9174 Sky Park Court, Suite 100, San Diego, California 92123-4340 (858) 467-2952 • Fax (858) 571-6972 http:// www.waterboards.ca.gov/sandiego

Action on Request for Clean Water Act Section 401 Water Quality Certification and Waste Discharge Requirements for Discharge of Dredged and/or Fill Materials

PROJECT: Woodside Avenue Drainage Improvement Project Water Quality Certification No. 10C-114

APPLICANT: Mr. Tom Duffy Environmental Planning Manager Department of Public Works County of San Diego 5469 Kearny Villa Road Suite 305 San Diego, CA 92123

WDID	9000002202
Reg. Meas.	377112
Place	760239
Party	525090
Person	525512

ACTION:

Order for Low Impact Certification	Order for Denial of Certification
 ☑ Order for Technically-conditioned,	Waiver of Waste Discharge
Programmatic Certification	Requirements
☑ Enrollment in SWRCB GWDR	Enrollment in Isolated Waters Order
Order No. 2003-017 DWQ	No. 2004-004 DWQ

PROJECT DESCRIPTION:

The proposed project is the replacement of approximately 1,800-feet of an existing, partially underground storm water drainage system parallel to Woodside Avenue with an upgraded underground drainage system and construction of two 14-foot by 5-foot box culverts that would transport water under State Route 67 for a distance of approximately 340-feet. Dewatering may be required if groundwater is encountered during construction.

California Environmental Protection Agency

The energy challenge facing California is real. Every Californian needs to take immediate action to reduce energy consumption. For a list of simple ways you can reduce demand and cut your energy costs, see our Web-site at http://www.swrcb.ca.gov. Recycled Paper

Certification No. 10C-114

The project would result in permanent impacts to 0.07-acre (125-linear feet) of jurisdictional wetlands, resulting from the placement of the underground box culverts north of Woodside Avenue. The proposed project would also result in temporary impacts to 0.08-acre (74-linear feet) of jurisdictional wetlands, as a result of construction activities. This temporary impact would affect the water quality basin south of Woodside Avenue.

Mitigation will consist of onsite and offsite mitigation. Onsite mitigation will be the establishment of 0.07-acre (35-linear feet) of Freshwater marsh. Offsite mitigation will be the restoration (rehabilitation) and enhancement of 0.21-acre (75-linear feet) of Southern willow scrub within Dulzura Creek at the Lawrence and Barbara Daley Preserve. All temporary impacts will be regraded and reseeded (or planted) to restore original functions.

Certification No. 10C-114

.

TABLE OF CONTENTS

I. STANDARD CONDITIONS:	4
II. ADDITIONAL CONDITIONS: GENERAL	
III. ADDITIONAL CONDITIONS: CONSTRUCTION BEST MANAGEMENT	
PRACTICES	5
IV. ADDITIONAL CONDITIONS: IMPACTS AND COMPENSATORY	
MITIGATION	8
V. MONITORING REQUIREMENTS	
VI. NOTIFICATION REQUIREMENTS:	. 13
VII. REPORTING REQUIREMENTS:	. 15
VIII. CEQA FINDINGS:	
IX. PUBLIC NOTIFICATION OF PROJECT APPLICATION:	
X. SAN DIEGO WATER BOARD CONTACT PERSON:	
XI. WATER QUALITY CERTIFICATION:	

I. STANDARD CONDITIONS:

The following three standard conditions apply to <u>all</u> Certification actions, except as noted under Condition 3 for denials.

- A. This Certification action is subject to modification or revocation upon administrative or judicial review, including review and amendment pursuant to section 13330 of the California Water Code and section 3867 of Title 23 of the California Code of Regulations (23 CCR).
- B. This Certification action is not intended and must not be construed to apply to any discharge from any activity involving a hydroelectric facility requiring a Federal Energy Regulatory Commission (FERC) license or an amendment to a FERC license unless the pertinent Certification application was filed pursuant to 23 CCR subsection 3855(b) and the application specifically identified that a FERC license or amendment to a FERC license for a hydroelectric facility was being sought.
- C. The validity of any non-denial Certification action must be conditioned upon total payment of the full fee required under 23 CCR section 3833, unless otherwise stated in writing by the certifying agency.

II. ADDITIONAL CONDITIONS: GENERAL

- A. Water Quality Certification No. 10C-114 (Certification) is only valid if the project begins no later than 5 (five) years from the date of issuance. If the project has not begun within 5 years from the date of issuance, then this Certification expires.
- B. The County of San Diego must comply with the requirements of State Water Resources Control Board Water Quality Order No. 2003-0017-DWQ, Statewide General Waste Discharge Requirements for Discharges of Dredged or Fill Material that have Received State Water Quality Certification. These General Waste Discharge Requirements are accessible at: <u>http://www.waterboards.ca.gov/water_issues/programs/cwa401/docs/gene</u>

ralorders/go wdr401regulated projects.pdf.

C. The County of San Diego must, at all times, fully comply with the engineering plans, specifications and technical reports submitted to the San Diego Water Board, to support this Certification and all subsequent submittals required as part of this Certification and as described in Attachment 1. The conditions within this Certification must supersede

conflicting provisions within such plans submitted as part of this Certification action.

- D. The County of San Diego must permit the San Diego Water Board or its authorized representative at all times, upon presentation of credentials:
 - 1. Entry onto project premises, including all areas on which wetland fill or wetland mitigation is located or in which records are kept.
 - 2. Access to copy any records required to be kept under the terms and conditions of this Certification.
 - 3. Inspection of any treatment equipment, monitoring equipment, or monitoring method required by this Certification.
 - 4. Sampling of any discharge or surface water covered by this Order.
- E. In the event of any violation or threatened violation of the conditions of this Certification, the violation or threatened violation must be subject to any remedies, penalties, process or sanctions as provided for under State law. For purposes of section 401(d) of the Clean Water Act, the applicability of any State law authorizing remedies, penalties, process or sanctions for the violation or threatened violation constitutes a limitation necessary to assure compliance with the water quality standards and other pertinent requirements incorporated into this Certification.
- F. In response to a suspected violation of any condition of this Certification, the San Diego Water Board may require the holder of any permit or license subject to this Certification to furnish, under penalty of perjury, any technical or monitoring reports the San Diego Water Board deems appropriate, provided that the burden, including costs, of the reports must bear a reasonable relationship to the need for the reports and the benefits to be obtained from the reports.
- G. In response to any violation of the conditions of this Certification, the San Diego Water Board may add to or modify the conditions of this Certification as appropriate to ensure compliance.

III. ADDITIONAL CONDITIONS: CONSTRUCTION BEST MANAGEMENT PRACTICES

A. Construction Best Management Practices as described in the December 10, 2010 application and the <u>Woodside Avenue Flood Control</u> <u>Improvements, Conceptual Water Pollution Control Notes & Details, RBF</u>

Woodside Avenue Drainage Improvement Project

Consulting, October 12, 2011 must be implemented. Proposed BMPs must include, but not be limited to:

- 1. Catch basin and inlet protection.
- 2. Headwall outlet protection.
- 3. Silt fencing.
- 4. Fiber rolls.
- 5. Gravel bag berms.
- 6. Erosion control stabilizing emulsion.
- 7. Concrete washout area.
- 8. Stabilized construction entrance/exit.
- 9. Spill prevention and control.
- 10. Street sweeping and vacuuming.
- B. Prior to the start of the project, and annually thereafter, the County of San Diego must educate all personnel on the requirements in this Certification, pollution prevention measures, spill response, and Best Management Practices BMPs implementation and maintenance.
- C. The County of San Diego must, at all times, maintain appropriate types and sufficient quantities of materials on-site to contain any spill or inadvertent release of materials that may cause a condition of pollution or nuisance if the materials reach waters of the United States and/or State.
- D. The treatment, storage, and disposal of wastewater during the life of the project must be done in accordance with waste discharge requirements established by the San Diego Water Board pursuant to CWC § 13260.
- E. Discharges of concentrated flow during construction or after completion must not cause downstream erosion or damage to properties or stream habitat.
- F. Water containing mud, silt, or other pollutants from equipment washing or other activities, must not be discharged to waters of the United States and/or the State or placed in locations that may be subjected to storm flows. Pollutants discharged to areas within a stream diversion area must be removed at the end of each work day or sooner if rain is predicted.
- G. All surface waters, including ponded waters, must be diverted away from areas undergoing grading, construction, excavation, vegetation removal, and/or any other activity which may result in a discharge to the receiving water. Diversion activities must not result in the degradation of beneficial uses or exceedance of water quality objectives of the receiving waters. Any temporary dam or other artificial obstruction constructed must only be built from materials such as clean gravel which will cause little or no

siltation. Normal flows must be restored to the affected stream immediately upon completion of work at that location.

- H. All areas that will be left in a rough graded state must be stabilized no later than two weeks after completion of grading. The County of San Diego, land owners, and/or land managers are responsible for implementing and maintaining BMPs to prevent erosion of the rough graded areas. After completion of grading, all areas must be revegetated with native species appropriate for the area. The revegetation palette must not contain any plants listed on the California Invasive Plant Council Invasive Plant Inventory, which can be found online at <u>http://www.calipc.org/ip/inventory/weedlist.php</u>.
- Substances hazardous to aquatic life including, but not limited to, petroleum products, raw cement/concrete (except as authorized by this Certification), asphalt, and coating materials, must be prevented from contaminating the soil and/or entering waters of the United States and/or State. BMPs must be implemented to prevent such discharges during each project activity involving hazardous materials.
- J. Removal of vegetation must occur by hand, mechanically, or using EPA approved herbicides deployed using applicable BMPs to prevent impacts to Beneficial Uses of waters of the State. Use of aquatic pesticides must be done in accordance with State Water Resources Control Board Water Quality Order No. 2004-0009-DWQ, and any subsequent reissuance as applicable. Removal of vegetation must occur outside of the avian nesting season (March 15 to August 31).
- K. If groundwater dewatering with discharge to surface water is necessary for project construction, the County of San Diego must comply with San Diego Water Board Order No. R9-2008-0002, General Waste Discharge Requirements for Discharges from Groundwater Extraction and Similar Discharges to Surface Waters Within the San Diego Region. These General Waste Discharge Requirements are accessible at: <u>http://www.swrcb.ca.gov/rwqcb9/board_decisions/adopted_orders/2008/2</u> 008_0002.pdf
- L. During construction, the County of San Diego must maintain a copy of this Certification at the project site so as to be available at all times to site personnel and agencies.

IV. ADDITIONAL CONDITIONS:

COMPENSATORY MITIGATION

- A. Impacts to waters and wetlands of the U.S. and State are limited to:
 - 1. Permanent Impacts (San Diego hydrologic unit) -Wetlands 0.07-acre, 125-linear feet
 - 2. Temporary Impacts (San Diego hydrologic unit) -Wetlands 0.08-acre, 74-linear feet
- B. Mitigation for non-avoidable impacts shall be implemented as described in the Comprehensive Wetland Conceptual Mitigation Plan, prepared by AMEC Earth & Environmental, Inc., and dated October 14, 2011. Mitigation must include:
 - 1. Onsite establishment of 0.07-acre (35-linear feet) of Freshwater marsh.
 - 2. All temporary impacts will be regraded and reseeded (or planted) to restore original functions.
 - 3. Offsite mitigation will be the combined restoration (rehabilitation) and enhancement of 0.21-acre (75-linear feet) of Southern willow scrub within Dulzura Creek at the Lawrence and Barbara Daley Preserve.
- C. The construction of proposed mitigation must be concurrent with project grading and completed no later than 9 months following the initial discharge of dredge or fill material into on-site waters. Delays in implementing mitigation must be compensated for by an increased mitigation implementation of 10 percent of the cumulative compensatory mitigation for each month of delay.
- D. The County of San Diego must restore all areas of temporary impacts and all other areas of temporary disturbance which could result in a discharge or a threatened discharge to waters of the United States/State. Restoration must include grading of disturbed areas to pre-project contours and revegetation with native species. County of San Diego must implement all necessary BMPs to control erosion and runoff from areas associated with this project.
- E. The County of San Diego must salvage leaf litter, coarse woody debris, and upper soil horizons from impacted jurisdictional water sites that are relatively free of invasive exotic species for use in on-site mitigation areas.

- F. The County of San Diego must also salvage large cuttings from appropriate tree species if they exist at the impact site and use them as pole plantings at the mitigation site.
- G. The mitigation sites must be designed, constructed, and maintained in perpetuity to meet the following conditions:
 - Most of the channel through the mitigation sites are characterized by equilibrium conditions, with no evidence of severe aggradation or degradation;
 - 2. As viewed along cross-sections, the channel and buffer have a variety of slopes, or elevations, that are characterized by different moisture gradients. Each sub-slope contains physical patch types or features that contribute to irregularity in height, edges, or surface and to complex topography overall; and
 - 3. The mitigation sites have a well-developed plant community characterized by a high degree of horizontal and vertical interspersion among plant zones and layers.
- H. Throughout the mitigation monitoring program mitigation areas must be maintained free of perennial exotic plant species including, but not limited to, pampas grass, giant reed, tamarisk, sweet fennel, tree tobacco, castor bean, and pepper tree. Annual exotic plant species must not occupy more than 5 percent of the on-site or off-site mitigation areas.
- Any maintenance activities that do not contribute to the success of the mitigation sites and enhancement of beneficial uses and ecological functions and services are prohibited. Maintenance activities are limited to the removal of trash and debris, removal of exotic plant species, replacement of dead native plant species and remedial measures deemed necessary for the success of the restoration program.
- J. If at any time during the implementation and establishment of the mitigation areas, and prior to verification of meeting success criteria, a catastrophic natural event (e.g., fire, flood) occurs and impacts the mitigation areas, the County of San Diego is responsible for repair and replanting of the damaged areas.
- K. For the purpose of determining mitigation credit for the removal of exotic/invasive plant species, only the actual area occupied by exotic/invasive plant species must be quantified to comply with mitigation requirements.

- L. For purposes of this Certification, establishment is defined as the creation of vegetated or unvegetated waters of the United States/State where the resource has never previously existed (e.g. conversion of nonnative grassland to a freshwater marsh). Restoration is divided into two activities, re-establishment and rehabilitation. Re-establishment is defined as the return of natural/historic functions to a site where vegetated or unvegetated waters of the United States/State previously existed (e.g., removal of fill material to restore a drainage). Rehabilitation is defined as the improvement of the general suite of functions of degraded vegetated or unvegetated waters of the United States/State (e.g., removal of a heavy infestation or monoculture of exotic plant species from jurisdictional areas and replacing with native species). Enhancement is defined as the improvement to one or two functions of existing vegetated or unvegetated waters of the United States/State (e.g., removal of small patches of exotic plant species from an area containing predominantly natural plant species). Preservation is defined as the acquisition and legal protection from future impacts in perpetuity of existing vegetated or unvegetated waters of the United States/State (e.g., conservation easement).
- M. Mitigation site maintenance and monitoring must continue until the mitigation sites have met the success criteria stated in the mitigation plan. The mitigation sites must be maintained free of non-native and invasive plant species in perpetuity, as proposed.

V. MONITORING REQUIREMENTS:

A. Bioassessment -

The County of San Diego must conduct bioassessment monitoring, as described in this section, to assess effects on the biological integrity of onsite and Dulzura Creek mitigation sites. Bioassessment shall include: 1) the collection and reporting of specified instream biological data, and 2) the collection and reporting of specified instream physical and habitat data.

Site Locations and Frequency

Macroinvertebrate samples shall be collected once per calendar year at the onsite and Dulzura Creek mitigation sites. Sampling areas must be located upstream, within, and downstream of the mitigation areas.

Woodside Avenue Drainage Improvement Project

Index Period

Macroinvertebrate sampling shall be conducted between April 1st and October 1st. Sampling should be conducted when water is present and preferably flowing.

Field Methods for Macroinvertebrate Collections

In collecting macroinvertebrate samples, the County of San Diego shall use the "Reachwide Benthos (Multihabitat) Procedure" specified in Standard Operating Procedures for Collecting Benthic Macroinvertebrate Samples and Associated Physical and Chemical Data for Ambient Bioassessments in California (Ode 2007, available at: <u>http://www.swrcb.ca.gov/swamp/docs/phab_sopr6.pdf</u>).

Habitat Assessment Methods

The County of San Diego shall conduct, concurrently with all required macroinvertebrate collections, the "Full" suite of physical/habitat characterization measurements as specified in Standard Operating Procedures for Collecting Benthic Macroinvertebrate Samples and Associated Physical and Chemical Data for Ambient Bioassessments in California (Ode 2007), and as summarized in the Surface Water Ambient Monitoring Program's Stream Habitat Characterization Form — Full Version.

Laboratory Methods

Macroinvertebrates shall be identified and classified according to the Standard Taxonomic Effort (STE) Level II of the Southwestern Association of Freshwater Invertebrate Taxonomists (SAFIT; requirements for Level I and Level II taxonomic effort, and are located at: <u>http://www.safit.org/ste.html</u>) and using a fixed-count of 600 organisms per sample.

Quality Assurance

The County of San Diego shall have and follow a quality assurance (QA) plan that covers the required bioassessment monitoring. The QA plan shall include, or be supplemented to include, a specific requirement for external QA checks (i.e., verification of taxonomic identifications and correction of data where errors are identified). External QA checks shall be performed on one of the discharger's macroinvertebrate samples collected per calendar year, or ten percent of the samples per year (whichever is greater). QA samples shall be randomly selected. The external QA checks shall be paid for by the discharger, and performed by

Certification No. 10C-114

the California Department of Fish and Game's Aquatic Bioassessment Laboratory. An alternate laboratory with equivalent or better expertise and performance may be used if approved in writing by Water Board staff.

Sample Preservation and Archiving

The original sample material shall be stored in 70 percent ethanol and retained by the discharger until: 1) all QA analyses specified herein and in the relevant QA plan are completed; and 2) any data corrections and/or re-analyses recommended by the external QA laboratory have been implemented. The remaining subsampled material shall be stored in 70 percent ethanol and retained until completeness checks have been performed according to the relevant QA plan. The identified organisms shall be stored in 70 percent ethanol, in separate glass vials for each final ID taxon. (For example, a sample with 45 identified taxa would be archived in a minimum of 45 vials, each containing all individuals of the identified taxon.) Each of the vials containing identified organisms shall be labeled with taxonomic information (i.e., taxon name, organism count) and collection information (i.e., site name/site code, waterbody name, date collected, and method of collection). The identified organisms shall be archived (i.e., retained) by the discharger for a period of not less than three years from the date that all QA steps are completed, and shall be checked at least once per year and "topped off" with ethanol to prevent desiccation. The identified organisms shall be relinquished to the Water Board upon request by any Water Board staff.

Definitions: The "<u>original sample material</u>" is that material (i.e., macroinvertebrates, organic material, gravel, etc.) remaining after the subsample has been removed for identification. The "<u>remaining</u> <u>subsampled material</u>" is that material (e.g., organic material, gravel, etc.) that remains after the organisms to be identified have been removed from the subsample for identification. (Generally, no macroinvertebrates are present in the remaining subsampled material, but this needs to be verified via QA completeness checks.) The "<u>identified organisms</u>" are those organisms within the subsample that are specifically identified and counted.

Data Submittal

The macroinvertebrate results (i.e., taxonomic identifications consistent with the specified SAFIT STEs, and number of organisms within each taxa) shall be submitted to the Water Board in electronic format. The Water Board's Surface Water Ambient Monitoring Program (SWAMP) is currently developing standardized formats for reporting bioassessment data. All bioassessment data collected after those formats become available shall be submitted using the SWAMP formats. Until those formats are available, the biological data shall be submitted in MS-Excel

(or equivalent) format. The physical/habitat data shall be reported using the standard format titled SWAMP Stream Habitat Characterization Form — Full Version.

Invasive Species Prevention

In conducting the required bioassessment monitoring, the discharger and its consultants shall take precautions to prevent the introduction or spread of aquatic invasive species. At minimum, the discharger and its consultants shall follow the recommendations of the California Department of Fish and Game to minimize the introduction or spread of the New Zealand mudsnail.

The results of the Bioassessment must be submitted **each year with the Mitigation Monitoring Reports.**

B. California Rapid Assessment Method -

The County of San Diego must conduct a quantitative, function-based assessment of the health of wetland and riparian habitats in the impact areas and all mitigation areas using the California Rapid Assessment Method (CRAM)¹ at the three assessment stations described above (in section V.A., 'Benthic Macroinvertebrate Community Analysis). Monitoring must occur prior to impacts and for at least three consecutive years after impacts. The results of the CRAM assessment must be submitted **each year with the Mitigation Monitoring Reports.**

VI. NOTIFICATION REQUIREMENTS:

- A. The County of San Diego must notify the San Diego Water Board within 24 hours of any unauthorized discharge, including hazardous or toxic materials, to waters of the United States and/or State; measures that were implemented to stop and contain the discharge; measures implemented to clean-up the discharge; the volume and type of materials discharged and recovered; and additional best management practices (BMPs) or other measures that will be implemented to prevent future discharges.
- B. This Certification is not transferable in its entirety or in part to any person or organization except after notice to the Executive Officer of the San Diego Water Board in accordance with the following terms.

¹ Information on CRAM is available at the California Rapid Assessment Method homepage at http://www.cramwetlands.org/

- 1. Transfer of Property Ownership: the County of San Diego must notify the San Diego Water Board of any change in ownership of the project area. Notification of change in ownership must include, but not be limited to, a statement that the County of San Diego has provided the purchaser with a copy of the Section 401 Water Quality Certification and that the purchaser understands and accepts the certification requirements and the obligation to implement them or be subject to liability for failure to do so; the seller and purchaser must sign and date the notification and provide such notification to the Executive Officer of the San Diego Water Board within **10 days** of the transfer of ownership.
- 2. Transfer of Mitigation Responsibility: Any notification of transfer of responsibilities to satisfy the mitigation requirements set forth in this Certification must include a signed statement from an authorized representative of the new party (transferee) demonstrating acceptance and understanding of the responsibility to comply with and fully satisfy the mitigation conditions and agreement that failure to comply with the mitigation conditions and associated requirements may subject the transferee to enforcement by the San Diego Water Board under Water Code section 13385, subdivision (a). Upon properly noticed transfers of responsibility, the transferee assumes responsibility for compliance with this Certification and references in this Certification to the County of San Diego will be interpreted to refer to the transferee as appropriate. Transfer of responsibility does not necessarily relieve the County of San Diego of this Certification in the event that a transferee fails to comply. The County of San Diego must provide such notification to the Executive Officer of the San Diego Water Board within **10 days** of the transfer of mitigation responsibility.
- C. Prior to the start of construction, the County of San Diego must provide the San Diego Water Board a draft preservation mechanism (e.g. deed restriction, conservation easement, etc.) that will protect all mitigation areas and their buffers in perpetuity. Within one year of the start of construction, the County of San Diego must submit proof of a completed preservation mechanism that will protect all mitigation areas and their buffers in perpetuity. The conservation easement, deed restriction, or other legal limitation on the mitigation property must be adequate to demonstrate that the site will be maintained without future development or encroachment on the site which could otherwise reduce the functions and values of the site for the variety of beneficial uses of waters of the United States that it supports. The legal limitation must prohibit, without exception, all residential, commercial, industrial, institutional, and transportation development, and any other infrastructure development that would not maintain or enhance the wetland and streambed functions and

> values of the site. The preservation mechanism must clearly prohibit activities that would result in soil disturbance or vegetation removal, other than the removal of non-native vegetation. Other infrastructure development to be prohibited includes, but is not limited to, additional utility lines, maintenance roads, and areas of maintained landscaping for recreation

VII. REPORTING REQUIREMENTS:

- A. The County of San Diego must submit annual progress reports describing status of compliance with all requirements of this Certification to the San Diego Water Board prior to August 1 of each year following the issuance of this Certification until the project has reached completion. The County of San Diego must submit a Final Project Annual Report to the San Diego Water Board prior to August 1 following completion of the project. The reports must include the following:
 - 1. Date of construction initiation.
 - 2. Projected date of construction completion.
 - 3. Status of BMPs for the project.
 - 4. Final Project Report: As-built drawings no larger than 11"X17", GPS readings, and photodocumentation of post-construction BMPs.
- B. Mitigation monitoring reports must be submitted annually until mitigation has been deemed successful. Annual monitoring reports must be submitted prior to **December 1** of each year. Monitoring reports must include, but not be limited to, the following:
 - Names, qualifications, and affiliations of the persons contributing to the report;
 - Date of initiation of mitigation installation and date mitigation installation was completed.
 - 3. Mitigation as-builts, including topography maps and planting locations.
 - 4. Tables presenting the raw data collected in the field as well as analyses of the physical and biological data;
 - 5. Topographic complexity characteristics at each mitigation site;
 - 6. Upstream and downstream habitat and hydrologic connectivity;

Certification No. 10C-114

7. Source of hydrology;

- 8. Width of native vegetation buffer around the entire mitigation site;
- Qualitative and quantitative comparisons of current mitigation conditions with pre-construction conditions and previous mitigation monitoring results, including evaluation of success criteria.
- 10. Stream Photodocumentation, including all areas of permanent and temporary impact, prior to and after project construction, and mitigation areas, including all areas of permanent and temporary impact, prior to and after project construction. Photo documentation must be conducted in accordance with guidelines posted at http://www.waterboards.ca.gov/sandiego/water_issues/programs/401_certification/docs/StreamPhotoDocSOP.pdf. In addition, photo documentation must include Geographic Positioning System (GPS) coordinates for each of the photo points referenced.
- 11. A Survey report documenting boundaries of mitigation area, including Geographic Information System (GIS) shape files (polygons) of the impact and mitigation areas (Two GPS readings (points) must be taken on each line of the polygon and the polygon must have a minimum of 10 points). GIS metadata must also be submitted.
- C. All information requested in this Certification is pursuant to California Water Code (CWC) section 13267. Civil liability may be administratively imposed by the San Diego Water Board for failure to furnish requested information pursuant to CWC section 13268.
- D. All reports and information submitted to the San Diego Water Board must be submitted in both hardcopy and electronic format. The preferred electronic format for each report submission is one file in PDF format that is also Optical Character Recognition (OCR) capable.
- E. All applications, reports, or information submitted to the San Diego Water Board must be signed and certified as follows:
 - 1. For a corporation, by a responsible corporate officer of at least the level of vice president.
 - 2. For a partnership or sole proprietorship, by a general partner or proprietor, respectively.
 - 3. For a municipality, or a state, federal, or other public agency, by either a principal executive officer or ranking elected official.

Woodside Avenue Drainage Improvement Project

- 4. A duly authorized representative may sign applications, reports, or information if:
 - a. The authorization is made in writing by a person described above.
 - b. The authorization specifies either an individual or position having responsibility for the overall operation of the regulated activity.
 - c. The written authorization is submitted to the San Diego Water Board Executive Officer.
- F. All applications, reports, or information submitted to the San Diego Water Board must be signed and certified as follows:

"I certify under penalty of law that I have personally examined and am familiar with the information submitted in this document and all attachments and that, based on my inquiry of those individuals immediately responsible for obtaining the information, I believe that the information is true, accurate, and complete. I am aware that there are significant penalties for submitting false information, including the possibility of fine and imprisonment."

G. The County of San Diego must submit reports required under this Certification, or other information required by the San Diego Water Board, to:

> Executive Officer California Regional Water Quality Control Board San Diego Region Attn: 401 Certification; Project No. 10C-114 9174 Sky Park Court, Suite 100 San Diego, California 92123

VIII. CEQA FINDINGS:

- A. The County of San Diego is the lead agency under the California Environmental Quality Act (Public Resources Code section 21000, et seq., (CEQA)), and issued the <u>Mitigated Negative Declaration</u>, <u>Woodside</u> <u>Avenue Improvement Project</u>, State Clearing House No. 2008121078, on January 30, 2009.
- B. The San Diego Water Board has reviewed the lead agency's Mitigated Negative Declaration and finds that the project as proposed will not have a significant effect on the environment if compensatory mitigation is accomplished as conditioned in this Certification.

IX. PUBLIC NOTIFICATION OF PROJECT APPLICATION:

A. On January 5, 2011, receipt of the project application was posted on the San Diego Water Board web site to serve as appropriate notification to the public. No public comments were received.

X. SAN DIEGO WATER BOARD CONTACT PERSON:

Mike Porter, Engineering Geologist California Regional Water Quality Control Board, San Diego Region 9174 Sky Park Court, Suite 100 San Diego, CA 92123 Telephone: 858-467-2726 Email: mporter@waterboards.ca.gov

Certification No. 10C-114

XI. WATER QUALITY CERTIFICATION:

I hereby certify that the proposed discharge from the **Woodside Avenue Improvement Project** (Certification No. 10C-114) will comply with the applicable provisions of sections 301 ("Effluent Limitations"), 302 ("Water Quality Related Effluent Limitations"), 303 ("Water Quality Standards and Implementation Plans"), 306 ("National Standards of Performance"), and 307 ("Toxic and Pretreatment Effluent Standards") of the Clean Water Act. This discharge is also regulated under State Water Board Order No. 2003-0017-DWQ, "*Statewide General Waste Discharge Requirements for Dredged or Fill Discharges that have Received State Water Quality Certification (General WDRs)*," which requires compliance with all conditions of this Water Quality Certification. Please note that enrollment under Order No. 2003-017-DWQ is conditional and, should new information come to our attention that indicates a water quality problem, the San Diego Water Board may issue individual waste discharge requirements at that time.

Except insofar as may be modified by any preceding conditions, all Certification actions are contingent on (a) the discharge being limited and all proposed mitigation being completed in strict compliance with the applicants' project description and/or on the attached Project Information Sheet, and (b) on compliance with all applicable requirements of the Water Quality Control Plan for the San Diego Basin Region (9) (Basin Plan).

IW.

DAVID W. GIBSON Executive Officer Regional Water Quality Control Board

10-28-2011 Date

Attachments:

- Project Information
 Distribution List
- 3. Location Map(s)
- 4. Site Figures(s)
- 5. Mitigation Figures(s)
- 6. Required Reports and Notifications Checklist

Woodside Avenue Drainage Improvement Project

ATTACHMENT 1 PROJECT INFORMATION

Applicant:Mr. Tom Duffy
Environmental Planning Manager
Department of Public Works
County of San Diego
5469 Kearny Villa Road
Suite 305
San Diego, CA 92123
Telephone: 858-874-4039
Fax:858-874-4043
Email:

None

Applicant Representatives:

Project Name: Woodside Avenue Drainage Improvement Project

Project Location: The proposed project is located parallel to and under Woodside Avenue, between Winter Gardens Boulevard and Riverview Avenue, and under SR-67 within the unincorporated community of Lakeside, San Diego County, California. The project is located approximately at latitude 32° 51' 17.1" north and longitude -116° 56' 0.9" east.

Type of Project: Storm water collection system improvements.

Project Description: The proposed project is the replacement of approximately 1,800-feet of an existing, partially underground storm water drainage system parallel to Woodside Avenue with an upgraded underground drainage system and construction of two, 14-feet by 5-feet box culverts that would transport water under State Route 67 for a distance of approximately 340 feet.

The project would result in permanent impacts to 0.07 acre of jurisdictional wetlands, resulting from the placement of the underground box culverts. This impact would affect a small wetland north of Woodside Avenue. The proposed project would also result in temporary impacts to 0.08 acre of

Certification No. 10C-114

jurisdictional wetlands, as a result of construction activities. This impact would affect the water quality basin south of Woodside Avenue. Dewatering may be required if groundwater is encountered during construction.

FederalU.S. Army Corps of Engineers §404, Nationwide Permits 33Agency/Permit:and 43 Permit, Ms. Meris Bantilan-Smith.

Other RequiredCalifornia Department of Fish and Game (CDFG) § 1602Regulatory Approvals:Streambed Alteration Agreement, Ms. Kelly Fisher.

CaliforniaMitigated Negative Declaration, Woodside AvenueEnvironmental QualityImprovement Project, County of San Diego, State ClearingAct (CEQA)House No. 2008121078, January 30, 2009.Compliance:Compliance

Receiving Waters: One unnamed tributary (wetland) to the San Diego River. San Diego hydrologic unit, Lower San Diego hydrologic area, Los Coches hydrologic subarea (907.14).

Impacted Waters and	Permanent -		
Wetlands of the	Wetlands	0.07-acre, 125-linear feet	
United States and			
State:	Temporary	-	
	Wetlands	0.08-acre, 74- linear feet	

Dredge Volume: None proposed.

Related Projects None disclosed. Implemented/to be Implemented by the Applicant(s):

21

Improvement Project Compensatory Proposed mitigation for non-avoidable impacts include: Mitigation: 1. Onsite reestablishment of 0.07-acre (35-linear feet) of Freshwater marsh. 2. Offsite mitigation will be the combined restoration (rehabilitation) and enhancement of 0.21-acre (75linear feet) of Southern willow scrub within Dulzura Creek at the Lawrence and Barbara Daley Preserve. Construction BMPs as described in the December 10, 2010 Best Management Practices (BMPs): application and the Woodside Avenue Flood Control Improvements, Conceptual Water Pollution Control Notes & Details, RBF Consulting, October 12, 2011 must be implemented. Proposed BMPs must include, but not be limited to: Catch basin and inlet protection. ٠ Headwall outlet protection. • Silt fencina. Fiber rolls. Gravel bag berms. Erosion control stabilizing emulsion. Concrete washout area. Stabilized construction entrance/exit. Spill prevention and control. Street sweeping and vacuuming. On January 5, 2011, receipt of the project application was **Public Notice:** posted on the San Diego Water Board web site to serve as appropriate notification to the public. No public comments were received. Total Due: \$640.00 Fees: Total Paid: \$640.00 (Check No. 3358820) Regulatory Measure ID: 377112 CIWQS: Place ID: 760239 Party ID: 525090 Person ID: 525512 WDID 9 000002202

Woodside Avenue Drainage

Woodside Avenue Drainage Improvement Project

ATTACHMENT 2 DISTRIBUTION LIST

Ms. Meris Bantilan-Smith U.S. Army Corps of Engineers San Diego Field Office 6010 Hidden Valley Road Suite 105 Carlsbad, CA 92011 meris.bantilan-smith@usace.army.mil

Ms. Kelly Fisher California Department of Fish and Game South Coast Region Habitat Conservation Planning – North 4949 Viewridge Avenue San Diego, CA 92123 DBradford@dfg.ca.gov

Mr. Eric Raffini Wetlands Regulatory Office U.S. Environmental Protection Agency, Region 9 75 Hawthorne Street San Francisco, CA 94105 R9-WTR8-Mailbox@epa.gov

State Water Resources Control Board Division of Water Quality 401 Water Quality Certification and Wetlands Unit P.O. Box 100 Sacramento, CA 95812-0100 Stateboard401@waterboards.ca.gov

U.S. Department of the Interior Fish and Wildlife Service 6010 Hidden Valley Road Carlsbad, CA 92011

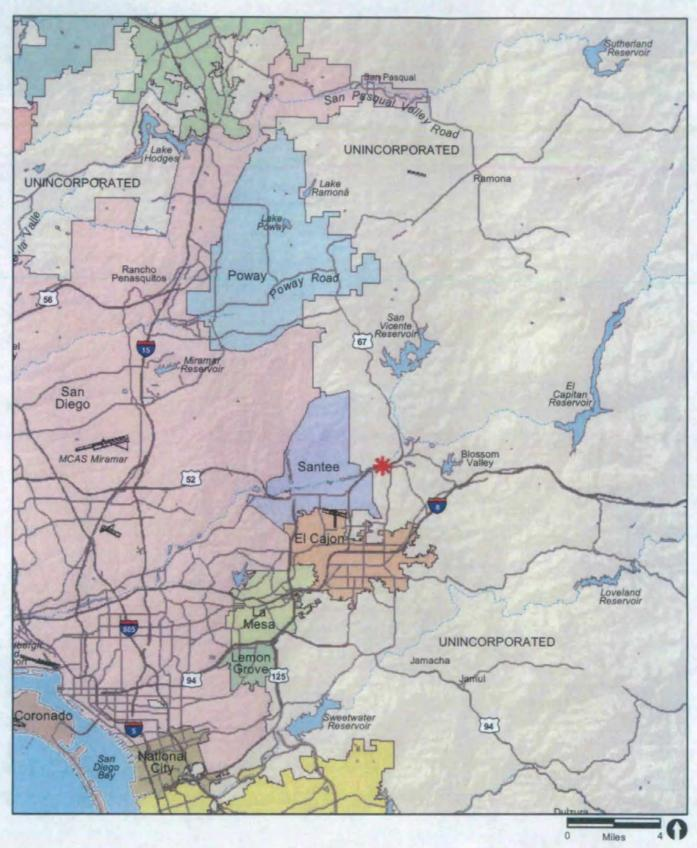
ATTACHMENT 3

. .

•

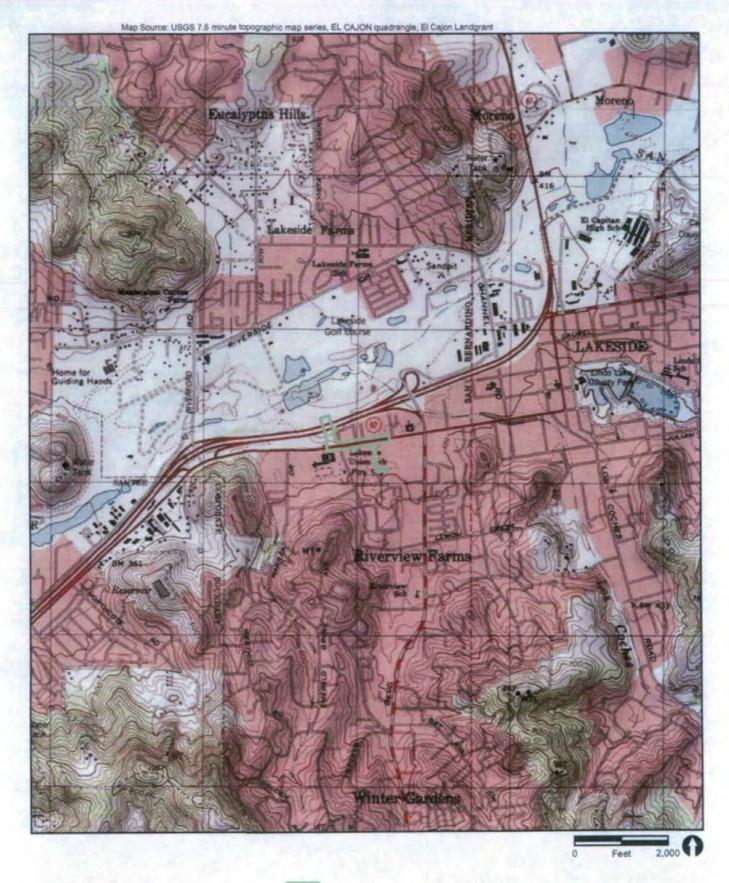
.

1



* Project Location


RECON M:UOBS4160811common_gisilig1.mxd 11/1/2010 FIGURE 1 Regional Location



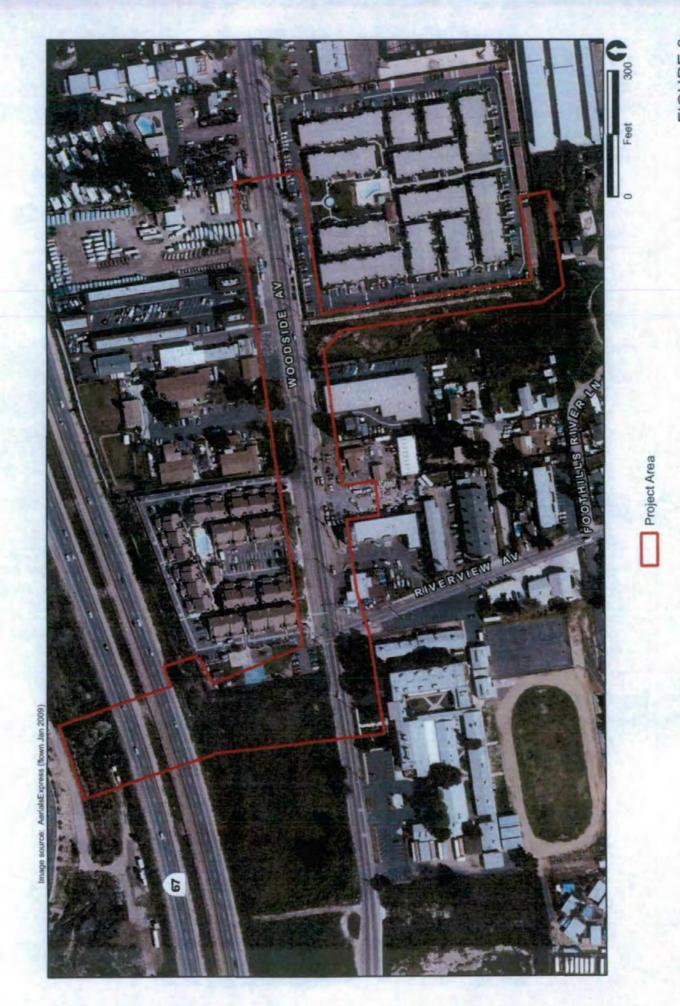
Project Area

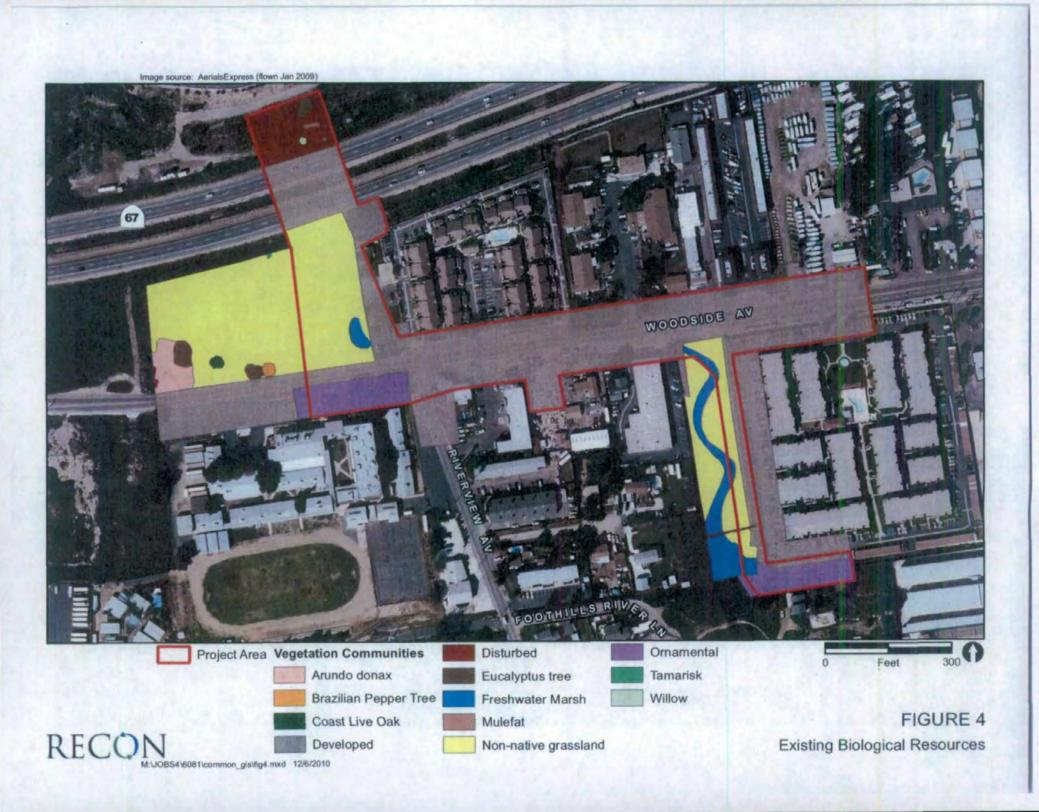
RECON

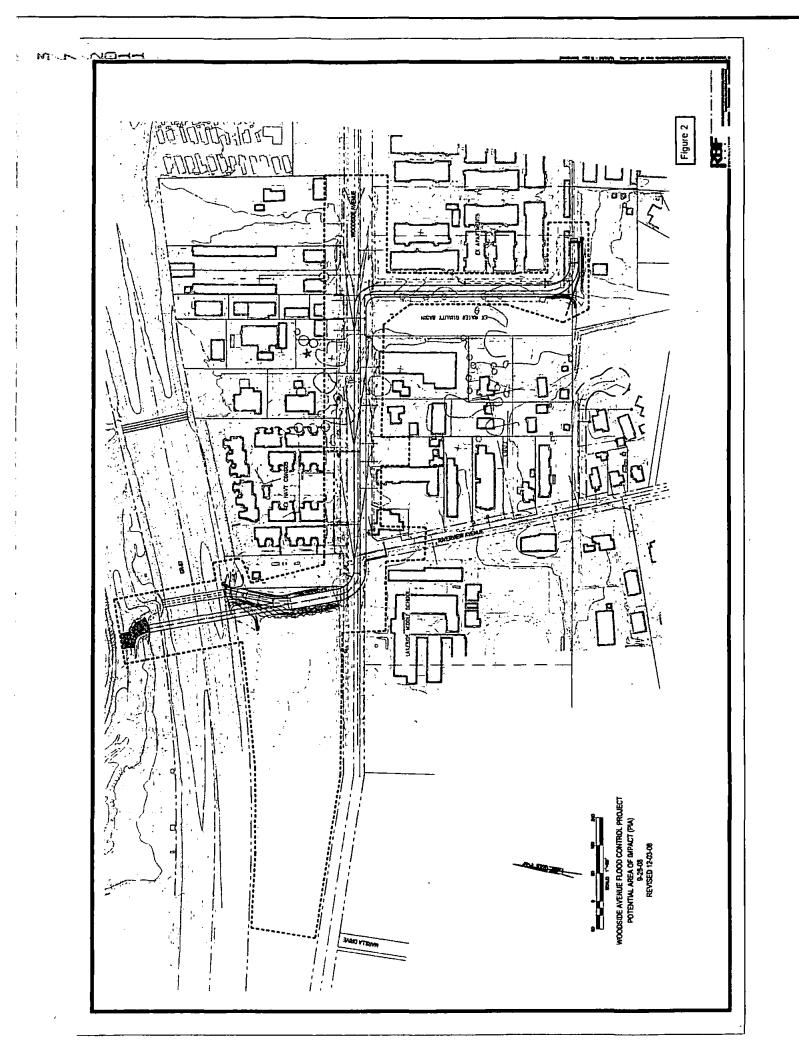
FIGURE 2 Project Location on USGS Map



RECON MIJOBS4160811common_gisting3.mid 12/8/2010





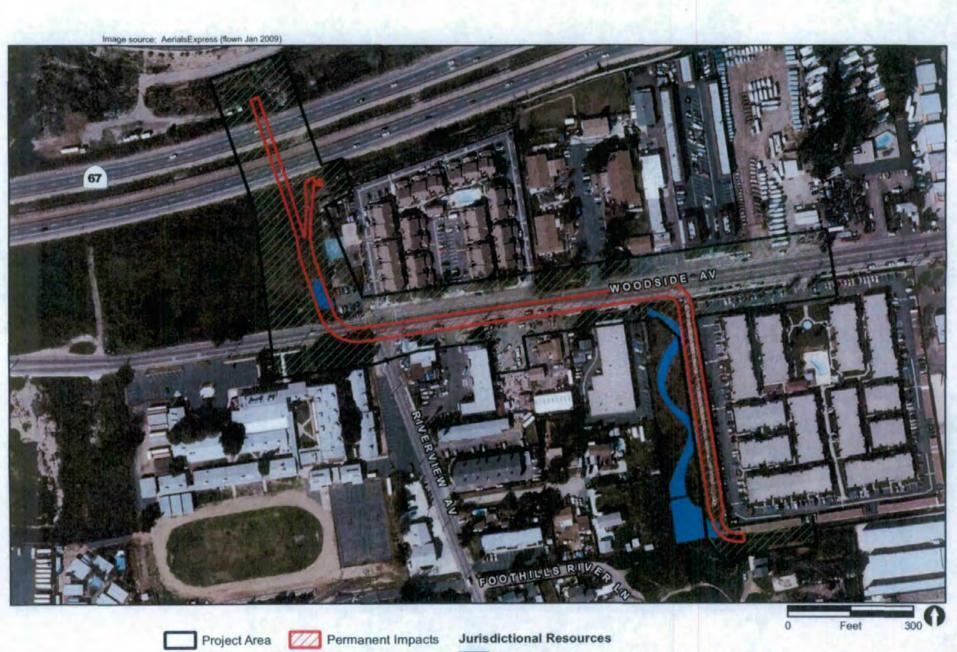




USACE Wetland, CDFG and RWQCB Jurisdictional

FIGURE 5 Jurisdictional Resources

RECON M:JOBS4\6081\common_gistlig5.mxd 12/6/2010

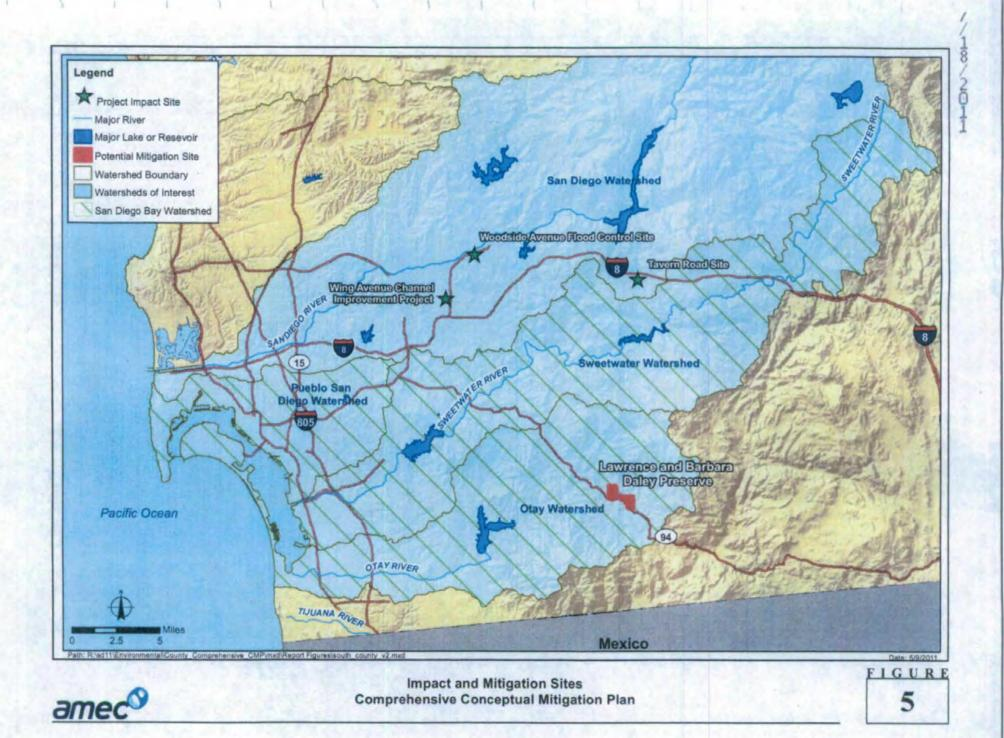


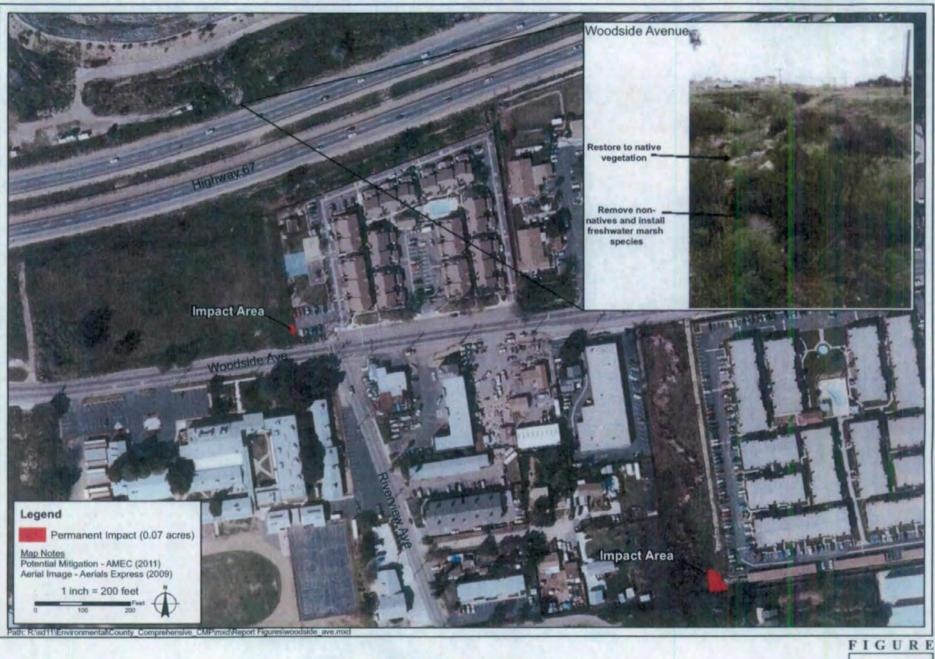
Temporary Impacts

USACE Wetland, CDFG and RWQCB Jurisdictional

FIGURE 6 Impacts to Jurisdictional Resources

RECON M:UOBS4\6081\common_gis\fig6.mxd 12/6/2010





amec

Woodside Avenue Drainage County Comprehensive Mitigation Project

4

County of San Diego, Department of Public Works Comprehensive Wetland Conceptual Mitigation Plan San Diego, California 14 October 2011



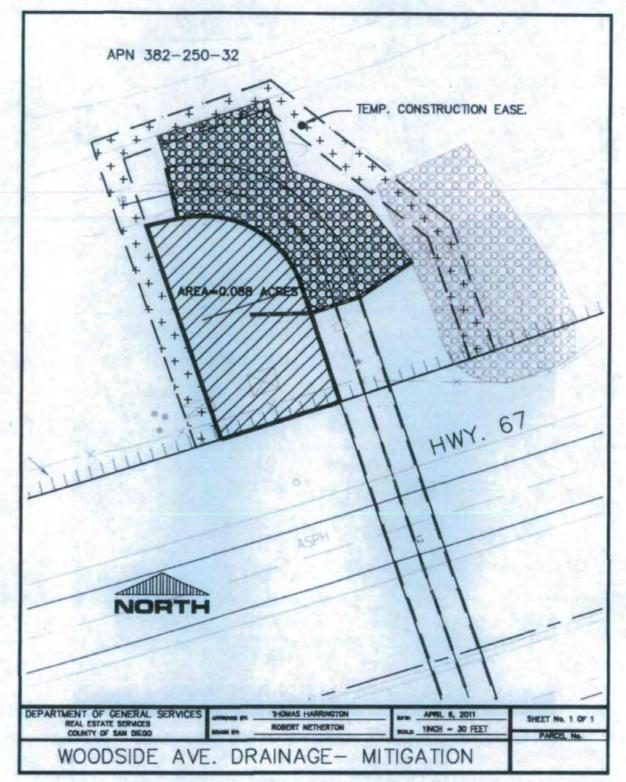



Figure 5. Location of Restoration Area North of SR-67 in Temporary Impact Area.



Certification No. 10C-114

ATTACHMENT 6

REQUIRED REPORTS AND NOTIFICATIONS CHECKLIST

17 m 4 .

Attachment 6

Checklist of Required Reports and Notifications

Required Notifications: 401 Certification No. 10C-114

Notification Requirement	Required Notification Period	Required Condition(s) To Be Met	Date Received
Unauthorized Discharge	Within 24 Hours of Discharge	VI.A	
Transfer of Responsibilities	Within 10 Days of Transfer	VI.B.	
Mitigation Preservation Mechanism	Prior to construction commencement; Final within 1 year _	VI.C	

5.5

، ۱۰۳

Required Reports and Submittals: 401 Certification No. 10C-037

Required Report	Due Date	Required Condition(s) To Be Met	Date Received
Benthic Macroinvertebrate Report	Submit with Annual Mitigation Monitoring Report	V.A.	
California Rapid Assessment Report	Submit with Annual Mitigation Monitoring Report	V.B.	
Annual Project Report	August 1 st , Annually	VII.A	
Final Annual Project Report	August 1 st After Project Completion	VII.A	
Annual Mitigation Monitoring Report	Prior to December 1 annually	VII.B.	



California Regional Water Quality Control Board

San Diego Region

Over 50 Years Serving San Diego, Orange, and Riverside Counties Recipient of the 2004 Environmental Award for Outstanding Achievement from USEPA



Edmund G. Brown Jr.

Governor

Matthew Rodriquez Secretary for Environmental Protection

9174 Sky Park Court, Suite 100, San Diego, California 92123-4353 (858) 467-2952 • Fax (858) 571-6972 http:// www.waterboards.ca.gov/sandiego

March 15, 2012

Certified Mail – Return Receipt Requested Article Number: 7011 0470 0002 8961 5162

Mr. Thomas Duffy Department of Public Works County of San Diego 5469 Kearny Villa Road Suite 305 San Diego, CA 92123 In reply refer to: 760239: mporter

Dear Mr. Duffy:

SUBJECT: Amendment No. 1 to Clean Water Act Section 401 Water Quality Certification No. 10C-114 for the Woodside Avenue Drainage Improvement Project

By letter dated February 21, 2012, the County of San Diego requested modification of the Woodside Avenue Drainage Improvement Project Certification, number 10C-114 (Certification). The California Regional Water Quality Control Board, San Diego Region San Diego Water Board) has reviewed both the request and the Woodside Avenue Drainage Improvement Project file and determined that the proposed modification to the original Certification is reasonable and appropriate. As a result, the Certification for the Woodside Avenue Drainage Improvement Project has been amended to reflect the proposed modification. The amended Certification with the changes shown in redline strikeout is attached.

Any petition for reconsideration of this amended Certification amendment must be filed with the State Water Resources Control Board within 30 days of certification action (23 CCR § 3867). If no petition is received, it will be assumed that the County of San Diego has accepted and will comply with all conditions of the amended Certification. Failure to comply with all conditions of this amended Certification may result in enforcement actions against the County of San Diego.

In the subject line of any response, please include the requested "**In reply refer to:**" information located in the heading of this letter. For questions pertaining to the subject matter, please contact Mike Porter at 858-467-2726 or mporter@waterboards.ca.gov.

California Environmental Protection Agency

Thomas Duffy 401 Certification 10C-114 Page 2 of 2

March 15, 2012 AMENDMENT NO.1

Respectfully DW. GIBSON

Executive Officer

E-copies:

Ms. Meris Bantilan-Smith U.S. Army Corps of Engineers San Diego Field Office meris.bantilan-smith@usace.army.mil

Ms. Kelly Fisher California Department of Fish and Game South Coast Region Habitat Conservation Planning – North kfisher@dfg.ca.gov

Mr. Eric Raffini Wetlands Regulatory Office U.S. Environmental Protection Agency, Region 9 R9-WTR8-Mailbox@epa.gov

State Water Resources Control Board Division of Water Quality 401 Water Quality Certification and Wetlands Unit Stateboard401@waterboards.ca.gov

Tech Staff Ir	nfo & Use
File No.	10C-114
WDID	9000002202
Reg. Measure ID	377112
Place ID	760239
Party ID	525090
Person ID	525512



California Regional Water Quality Control Board



Edmund G. Brown Jr.

Governor

San Diego Region

Over 50 Years Serving San Diego, Orange, and Riverside Counties Recipient of the 2004 Environmental Award for Outstanding Achievement from USEPA

Matthew Rodriquez Secretary for Environmental Protection

9174 Sky Park Court, Suite 100, San Diego, California 92123-4340 (858) 467-2952 • Fax (858) 571-6972 http:// www.waterboards.ca.gov/sandiego

Action on Request for Clean Water Act Section 401 Water Quality Certification and Waste Discharge Requirements for Discharge of Dredged and/or Fill Materials AMENDMENT NO. 1

PROJECT: Woodside Avenue Drainage Improvement Project Water Quality Certification No. 10C-114

APPLICANT: Mr. Tom Duffy Environmental Planning Manager Department of Public Works County of San Diego 5469 Kearny Villa Road Suite 305 San Diego, CA 92123

900002202
377112
760239
525090
525512

ACTION:

□ Order for Low Impact Certification	□ Order for Denial of Certification
☑ Order for Technically-conditioned,	Waiver of Waste Discharge
Programmatic Certification	Requirements
☑ Enrollment in SWRCB GWDR	Enrollment in Isolated Waters Order
Order No. 2003-017 DWQ	No. 2004-004 DWQ

PROJECT DESCRIPTION:

The proposed project is the replacement of approximately 1,800-feet of an existing, partially underground storm water drainage system parallel to Woodside Avenue with an upgraded underground drainage system and construction of two 14-foot by 5-foot box culverts that would transport water under State Route 67 for a distance of approximately 340-feet. Dewatering may be required if groundwater is encountered during construction.

California Environmental Protection Agency

The energy challenge facing California is real. Every Californian needs to take immediate action to reduce energy consumption. For a list of simple ways you can reduce demand and cut your energy costs, see our Web-site at http://www.swrcb.ca.gov. Recycled Paper

ഷ

Certification No. 10C-114 AMENDMENT NO. 1

The project would result in permanent impacts to 0.07-acre (125-linear feet) of jurisdictional wetlands, resulting from the placement of the underground box culverts north of Woodside Avenue. The proposed project would also result in temporary impacts to 0.08-acre 0.17-acre (74-linear feet) of jurisdictional wetlands, as a result of construction activities. This temporary impact would affect the water quality basin south of Woodside Avenue.

Mitigation will consist of onsite and offsite mitigation. Onsite mitigation will be the establishment of 0.07-acre (35-linear feet) of Freshwater marsh. Offsite mitigation will be the restoration (rehabilitation) and enhancement of 0.21-acre (75-linear feet) of Southern willow scrub within Dulzura Creek at the Lawrence and Barbara Daley Preserve. All temporary impacts will be regraded and reseeded (or planted) to restore original functions.

2

Certification No. 10C-114 AMENDMENT NO. 1

۰.

TABLE OF CONTENTS

I. STANDARD CONDITIONS:	4
II. ADDITIONAL CONDITIONS: GENERAL	4
III. ADDITIONAL CONDITIONS: CONSTRUCTION BEST MANAGEMENT	
PRACTICES	5
IV. ADDITIONAL CONDITIONS: IMPACTS AND COMPENSATORY	
MITIGATION	
V. MONITORING REQUIREMENTS:	10
VI. NOTIFICATION REQUIREMENTS:	13
VII. REPORTING REQUIREMENTS:	
VIII. CEQA FINDINGS:	17
IX. PUBLIC NOTIFICATION OF PROJECT APPLICATION:	18
X. SAN DIEGO WATER BOARD CONTACT PERSON:	18
XI. WATER QUALITY CERTIFICATION:	19

Certification No. 10C-114 AMENDMENT NO. 1

I. STANDARD CONDITIONS:

The following three standard conditions apply to all Certification actions, except as noted under Condition 3 for denials.

- A. This Certification action is subject to modification or revocation upon administrative or judicial review, including review and amendment pursuant to section 13330 of the California Water Code and section 3867 of Title 23 of the California Code of Regulations (23 CCR).
- B. This Certification action is not intended and must not be construed to apply to any discharge from any activity involving a hydroelectric facility requiring a Federal Energy Regulatory Commission (FERC) license or an amendment to a FERC license unless the pertinent Certification application was filed pursuant to 23 CCR subsection 3855(b) and the application specifically identified that a FERC license or amendment to a FERC license for a hydroelectric facility was being sought.
- C. The validity of any non-denial Certification action must be conditioned upon total payment of the full fee required under 23 CCR section 3833, unless otherwise stated in writing by the certifying agency.

II. ADDITIONAL CONDITIONS: GENERAL

- A. Water Quality Certification No. 10C-114 (Certification) is only valid if the project begins no later than 5 (five) years from the date of issuance. If the project has not begun within 5 years from the date of issuance, then this Certification expires.
- B. The County of San Diego must comply with the requirements of State Water Resources Control Board Water Quality Order No. 2003-0017-DWQ, Statewide General Waste Discharge Requirements for Discharges of Dredged or Fill Material that have Received State Water Quality Certification. These General Waste Discharge Requirements are accessible at:

http://www.waterboards.ca.gov/water_issues/programs/cwa401/docs/gene ralorders/go_wdr401regulated_projects.pdf.

C. The County of San Diego must, at all times, fully comply with the engineering plans, specifications and technical reports submitted to the San Diego Water Board, to support this Certification and all subsequent submittals required as part of this Certification and as described in Attachment 1. The conditions within this Certification must supersede

Certification No. 10C-114 AMENDMENT NO. 1

conflicting provisions within such plans submitted as part of this Certification action.

- D. The County of San Diego must permit the San Diego Water Board or its authorized representative at all times, upon presentation of credentials:
 - 1. Entry onto project premises, including all areas on which wetland fill or wetland mitigation is located or in which records are kept.
 - 2. Access to copy any records required to be kept under the terms and conditions of this Certification.
 - 3. Inspection of any treatment equipment, monitoring equipment, or monitoring method required by this Certification.
 - 4. Sampling of any discharge or surface water covered by this Order.
- E. In the event of any violation or threatened violation of the conditions of this Certification, the violation or threatened violation must be subject to any remedies, penalties, process or sanctions as provided for under State law. For purposes of section 401(d) of the Clean Water Act, the applicability of any State law authorizing remedies, penalties, process or sanctions for the violation or threatened violation constitutes a limitation necessary to assure compliance with the water quality standards and other pertinent requirements incorporated into this Certification.
- F. In response to a suspected violation of any condition of this Certification, the San Diego Water Board may require the holder of any permit or license subject to this Certification to furnish, under penalty of perjury, any technical or monitoring reports the San Diego Water Board deems appropriate, provided that the burden, including costs, of the reports must bear a reasonable relationship to the need for the reports and the benefits to be obtained from the reports.
- G. In response to any violation of the conditions of this Certification, the San Diego Water Board may add to or modify the conditions of this Certification as appropriate to ensure compliance.

III. ADDITIONAL CONDITIONS: CONSTRUCTION BEST MANAGEMENT PRACTICES

A. Construction Best Management Practices as described in the December 10, 2010 application and the *Woodside Avenue Flood Control Improvements, Conceptual Water Pollution Control Notes & Details,* RBF

Certification No. 10C-114 AMENDMENT NO. 1

Consulting, October 12, 2011 must be implemented. Proposed BMPs must include, but not be limited to:

- 1. Catch basin and inlet protection.
- 2. Headwall outlet protection.
- 3. Silt fencing.
- 4. Fiber rolls.
- 5. Gravel bag berms.
- 6. Erosion control stabilizing emulsion.
- 7. Concrete washout area.
- 8. Stabilized construction entrance/exit.
- 9. Spill prevention and control.
- 10. Street sweeping and vacuuming.
- B. Prior to the start of the project, and annually thereafter, the County of San Diego must educate all personnel on the requirements in this Certification, pollution prevention measures, spill response, and Best Management Practices BMPs implementation and maintenance.
- C. The County of San Diego must, at all times, maintain appropriate types and sufficient quantities of materials on-site to contain any spill or inadvertent release of materials that may cause a condition of pollution or nuisance if the materials reach waters of the United States and/or State.
- D. The treatment, storage, and disposal of wastewater during the life of the project must be done in accordance with waste discharge requirements established by the San Diego Water Board pursuant to CWC § 13260.
- E. Discharges of concentrated flow during construction or after completion must not cause downstream erosion or damage to properties or stream habitat.
- F. Water containing mud, silt, or other pollutants from equipment washing or other activities, must not be discharged to waters of the United States and/or the State or placed in locations that may be subjected to storm flows. Pollutants discharged to areas within a stream diversion area must be removed at the end of each work day or sooner if rain is predicted.
- G. All surface waters, including ponded waters, must be diverted away from areas undergoing grading, construction, excavation, vegetation removal, and/or any other activity which may result in a discharge to the receiving water. Diversion activities must not result in the degradation of beneficial uses or exceedance of water quality objectives of the receiving waters. Any temporary dam or other artificial obstruction constructed must only be built from materials such as clean gravel which will cause little or no

Certification No. 10C-114 AMENDMENT NO. 1

siltation. Normal flows must be restored to the affected stream immediately upon completion of work at that location.

- H. All areas that will be left in a rough graded state must be stabilized no later than two weeks after completion of grading. The County of San Diego, land owners, and/or land managers are responsible for implementing and maintaining BMPs to prevent erosion of the rough graded areas. After completion of grading, all areas must be revegetated with native species appropriate for the area. The revegetation palette must not contain any plants listed on the California Invasive Plant Council Invasive Plant Inventory, which can be found online at <u>http://www.calipc.org/ip/inventory/weedlist.php</u>.
- Substances hazardous to aquatic life including, but not limited to, petroleum products, raw cement/concrete (except as authorized by this Certification), asphalt, and coating materials, must be prevented from contaminating the soil and/or entering waters of the United States and/or State. BMPs must be implemented to prevent such discharges during each project activity involving hazardous materials.
- J. Removal of vegetation must occur by hand, mechanically, or using EPA approved herbicides deployed using applicable BMPs to prevent impacts to Beneficial Uses of waters of the State. Use of aquatic pesticides must be done in accordance with State Water Resources Control Board Water Quality Order No. 2004-0009-DWQ, and any subsequent reissuance as applicable. Removal of vegetation must occur outside of the avian nesting season (March 15 to August 31).
- K. If groundwater dewatering with discharge to surface water is necessary for project construction, the County of San Diego must comply with San Diego Water Board Order No. R9-2008-0002, General Waste Discharge Requirements for Discharges from Groundwater Extraction and Similar Discharges to Surface Waters Within the San Diego Region. These General Waste Discharge Requirements are accessible at: <u>http://www.swrcb.ca.gov/rwqcb9/board_decisions/adopted_orders/2008/2</u> 008_0002.pdf
- L. During construction, the County of San Diego must maintain a copy of this Certification at the project site so as to be available at all times to site personnel and agencies.

Certification No. 10C-114 AMENDMENT NO. 1

IV. ADDITIONAL CONDITIONS:

COMPENSATORY MITIGATION

A. Impacts to waters and wetlands of the U.S. and State are limited to:

- 1. Permanent Impacts (San Diego hydrologic unit) -Wetlands 0.07-acre, 125-linear feet
- 2. Temporary Impacts (San Diego hydrologic unit) -Wetlands 0.08-acre, 74-linear-feet Wetlands 0.17-acre, 74-linear feet
- B. Mitigation for non-avoidable impacts shall be implemented as described in the Comprehensive Wetland Conceptual Mitigation Plan, prepared by AMEC Earth & Environmental, Inc., and dated October 14, 2011. Mitigation must include:
 - 1. Onsite establishment of 0.07-acre (35-linear feet) of Freshwater marsh.
 - 2. All temporary impacts will be regraded and reseeded (or planted) to restore original functions.
 - 3. Offsite mitigation will be the combined restoration (rehabilitation) and enhancement of 0.21-acre (75-linear feet) of Southern willow scrub within Dulzura Creek at the Lawrence and Barbara Daley Preserve.
- C. The construction of proposed mitigation must be concurrent with project grading and completed no later than 9 months following the initial discharge of dredge or fill material into on-site waters. Delays in implementing mitigation must be compensated for by an increased mitigation implementation of 10 percent of the cumulative compensatory mitigation for each month of delay.
- D. The County of San Diego must restore all areas of temporary impacts and all other areas of temporary disturbance which could result in a discharge or a threatened discharge to waters of the United States/State. Restoration must include grading of disturbed areas to pre-project contours and revegetation with native species. County of San Diego must implement all necessary BMPs to control erosion and runoff from areas associated with this project.
- E. The County of San Diego must salvage leaf litter, coarse woody debris, and upper soil horizons from impacted jurisdictional water sites that are relatively free of invasive exotic species for use in on-site mitigation areas.

Certification No. 10C-114 AMENDMENT NO. 1

- F. The County of San Diego must also salvage large cuttings from appropriate tree species if they exist at the impact site and use them as pole plantings at the mitigation site.
- G. The mitigation sites must be designed, constructed, and maintained in perpetuity to meet the following conditions:
 - 1. Most of the channel through the mitigation sites are characterized by equilibrium conditions, with no evidence of severe aggradation or degradation;
 - 2. As viewed along cross-sections, the channel and buffer have a variety of slopes, or elevations, that are characterized by different moisture gradients. Each sub-slope contains physical patch types or features that contribute to irregularity in height, edges, or surface and to complex topography overall; and
 - 3. The mitigation sites have a well-developed plant community characterized by a high degree of horizontal and vertical interspersion among plant zones and layers.
- H. Throughout the mitigation monitoring program mitigation areas must be maintained free of perennial exotic plant species including, but not limited to, pampas grass, giant reed, tamarisk, sweet fennel, tree tobacco, castor bean, and pepper tree. Annual exotic plant species must not occupy more than 5 percent of the on-site or off-site mitigation areas.
- Any maintenance activities that do not contribute to the success of the mitigation sites and enhancement of beneficial uses and ecological functions and services are prohibited. Maintenance activities are limited to the removal of trash and debris, removal of exotic plant species, replacement of dead native plant species and remedial measures deemed necessary for the success of the restoration program.
- J. If at any time during the implementation and establishment of the mitigation areas, and prior to verification of meeting success criteria, a catastrophic natural event (e.g., fire, flood) occurs and impacts the mitigation areas, the County of San Diego is responsible for repair and replanting of the damaged areas.
- K. For the purpose of determining mitigation credit for the removal of exotic/invasive plant species, only the actual area occupied by exotic/invasive plant species must be quantified to comply with mitigation requirements.

9

Certification No. 10C-114 AMENDMENT NO. 1

- L. For purposes of this Certification, establishment is defined as the creation of vegetated or unvegetated waters of the United States/State where the resource has never previously existed (e.g. conversion of nonnative grassland to a freshwater marsh). Restoration is divided into two activities, re-establishment and rehabilitation. Re-establishment is defined as the return of natural/historic functions to a site where vegetated or unvegetated waters of the United States/State previously existed (e.g., removal of fill material to restore a drainage). Rehabilitation is defined as the improvement of the general suite of functions of degraded vegetated or unvegetated waters of the United States/State (e.g., removal of a heavy infestation or monoculture of exotic plant species from jurisdictional areas and replacing with native species). Enhancement is defined as the improvement to one or two functions of existing vegetated or unvegetated waters of the United States/State (e.g., removal of small patches of exotic plant species from an area containing predominantly natural plant species). Preservation is defined as the acquisition and legal protection from future impacts in perpetuity of existing vegetated or unvegetated waters of the United States/State (e.g., conservation easement).
- M. Mitigation site maintenance and monitoring must continue until the mitigation sites have met the success criteria stated in the mitigation plan. The mitigation sites must be maintained free of non-native and invasive plant species in perpetuity, as proposed.

V. MONITORING REQUIREMENTS:

A. Bioassessment -

The County of San Diego must conduct bioassessment monitoring, as described in this section, to assess effects on the biological integrity of onsite and Dulzura Creek mitigation sites. Bioassessment shall include: 1) the collection and reporting of specified instream biological data, and 2) the collection and reporting of specified instream physical and habitat data.

Site Locations and Frequency -

Macroinvertebrate samples shall be collected once per calendar year at the onsite and Dulzura Creek mitigation sites. Sampling areas must be located upstream, within, and downstream of the mitigation areas.

Index Period -

Macroinvertebrate sampling shall be conducted between April 1st and October 1st. Sampling should be conducted when water is present and preferably flowing.

Field Methods for Macroinvertebrate Collections -

In collecting macroinvertebrate samples, the County of San Diego shall use the "Reachwide Benthos (Multihabitat) Procedure" specified in Standard Operating Procedures for Collecting Benthic Macroinvertebrate Samples and Associated Physical and Chemical Data for Ambient Bioassessments in California (Ode 2007, available at: http://www.swrcb.ca.gov/swamp/docs/phab_sopr6.pdf).

Habitat Assessment Methods -

The County of San Diego shall conduct, concurrently with all required macroinvertebrate collections, the "Full" suite of physical/habitat characterization measurements as specified in Standard Operating Procedures for Collecting Benthic Macroinvertebrate Samples and Associated Physical and Chemical Data for Ambient Bioassessments in California (Ode 2007), and as summarized in the Surface Water Ambient Monitoring Program's Stream Habitat Characterization Form — Full Version.

Laboratory Methods -

Macroinvertebrates shall be identified and classified according to the Standard Taxonomic Effort (STE) Level II of the Southwestern Association of Freshwater Invertebrate Taxonomists (SAFIT; requirements for Level I and Level II taxonomic effort, and are located at:

<u>http://www.safit.org/ste.html</u>) and using a fixed-count of 600 organisms per sample.

Quality Assurance -

The County of San Diego shall have and follow a quality assurance (QA) plan that covers the required bioassessment monitoring. The QA plan shall include, or be supplemented to include, a specific requirement for external QA checks (i.e., verification of taxonomic identifications and correction of data where errors are identified). External QA checks shall be performed on one of the discharger's macroinvertebrate samples collected per calendar year, or ten percent of the samples per year (whichever is greater). QA samples shall be randomly selected. The external QA checks shall be paid for by the discharger, and performed by

Certification No. 10C-114 AMENDMENT NO. 1

the California Department of Fish and Game's Aquatic Bioassessment Laboratory. An alternate laboratory with equivalent or better expertise and performance may be used if approved in writing by Water Board staff.

Sample Preservation and Archiving -

The original sample material shall be stored in 70 percent ethanol and retained by the discharger until: 1) all QA analyses specified herein and in the relevant QA plan are completed; and 2) any data corrections and/or re-analyses recommended by the external QA laboratory have been implemented. The remaining subsampled material shall be stored in 70 percent ethanol and retained until completeness checks have been performed according to the relevant QA plan. The identified organisms shall be stored in 70 percent ethanol, in separate glass vials for each final ID taxon. (For example, a sample with 45 identified taxa would be archived in a minimum of 45 vials, each containing all individuals of the identified taxon.) Each of the vials containing identified organisms shall be labeled with taxonomic information (i.e., taxon name, organism count) and collection information (i.e., site name/site code, waterbody name, date collected, and method of collection). The identified organisms shall be archived (i.e., retained) by the discharger for a period of not less than three years from the date that all QA steps are completed, and shall be checked at least once per year and "topped off" with ethanol to prevent desiccation. The identified organisms shall be relinguished to the Water Board upon request by any Water Board staff.

Definitions: The "original sample material" is that material (i.e., macroinvertebrates, organic material, gravel, etc.) remaining after the subsample has been removed for identification. The "remaining subsampled material" is that material (e.g., organic material, gravel, etc.) that remains after the organisms to be identified have been removed from the subsample for identification. (Generally, no macroinvertebrates are present in the remaining subsampled material, but this needs to be verified via QA completeness checks.) The "identified organisms" are those organisms within the subsample that are specifically identified and counted.

Data Submittal -

The macroinvertebrate results (i.e., taxonomic identifications consistent with the specified SAFIT STEs, and number of organisms within each taxa) shall be submitted to the Water Board in electronic format. The Water Board's Surface Water Ambient Monitoring Program (SWAMP) is currently developing standardized formats for reporting bioassessment data. All bioassessment data collected after those formats become available shall be submitted using the SWAMP formats. Until those

Certification No. 10C-114 AMENDMENT NO. 1

formats are available, the biological data shall be submitted in MS-Excel (or equivalent) format. The physical/habitat data shall be reported using the standard format titled SWAMP Stream Habitat Characterization Form — Full Version.

Invasive Species Prevention -

In conducting the required bioassessment monitoring, the discharger and its consultants shall take precautions to prevent the introduction or spread of aquatic invasive species. At minimum, the discharger and its consultants shall follow the recommendations of the California Department of Fish and Game to minimize the introduction or spread of the New Zealand mudsnail.

The results of the Bioassessment must be submitted each year with the Mitigation Monitoring Reports.

B. California Rapid Assessment Method -

The County of San Diego must conduct a quantitative, function-based assessment of the health of wetland and riparian habitats in the impact areas and all mitigation areas using the California Rapid Assessment Method (CRAM)¹ at the three assessment stations described above (in section V.A., 'Benthic Macroinvertebrate Community Analysis). Monitoring must occur prior to impacts and for at least three consecutive years after impacts. The results of the CRAM assessment must be submitted each year with the Mitigation Monitoring Reports.

VI. NOTIFICATION REQUIREMENTS:

- A. The County of San Diego must notify the San Diego Water Board within 24 hours of any unauthorized discharge, including hazardous or toxic materials, to waters of the United States and/or State; measures that were implemented to stop and contain the discharge; measures implemented to clean-up the discharge; the volume and type of materials discharged and recovered; and additional best management practices (BMPs) or other measures that will be implemented to prevent future discharges.
- B. This Certification is not transferable in its entirety or in part to any person or organization except after notice to the Executive Officer of the San Diego Water Board in accordance with the following terms.

¹ Information on CRAM is available at the California Rapid Assessment Method homepage at http://www.cramwetlands.org/

Certification No. 10C-114 AMENDMENT NO. 1

- Transfer of Property Ownership: the County of San Diego must notify the San Diego Water Board of any change in ownership of the project area. Notification of change in ownership must include, but not be limited to, a statement that the County of San Diego has provided the purchaser with a copy of the Section 401 Water Quality Certification and that the purchaser understands and accepts the certification requirements and the obligation to implement them or be subject to liability for failure to do so; the seller and purchaser must sign and date the notification and provide such notification to the Executive Officer of the San Diego Water Board within **10 days** of the transfer of ownership.
- 2. Transfer of Mitigation Responsibility: Any notification of transfer of responsibilities to satisfy the mitigation requirements set forth in this Certification must include a signed statement from an authorized representative of the new party (transferee) demonstrating acceptance and understanding of the responsibility to comply with and fully satisfy the mitigation conditions and agreement that failure to comply with the mitigation conditions and associated requirements may subject the transferee to enforcement by the San Diego Water Board under Water Code section 13385, subdivision (a). Upon properly noticed transfers of responsibility, the transferee assumes responsibility for compliance with this Certification and references in this Certification to the County of San Diego will be interpreted to refer to the transferee as appropriate. Transfer of responsibility does not necessarily relieve the County of San Diego of this Certification in the event that a transferee fails to comply. The County of San Diego must provide such notification to the Executive Officer of the San Diego Water Board within 10 days of the transfer of mitigation responsibility.
- C. Prior to the start of construction, the County of San Diego must provide the San Diego Water Board a draft preservation mechanism (e.g. deed restriction, conservation easement, etc.) that will protect all mitigation areas and their buffers in perpetuity. Within one year of the start of construction, the County of San Diego must submit proof of a completed preservation mechanism that will protect all mitigation areas and their buffers in perpetuity. The conservation easement, deed restriction, or other legal limitation on the mitigation property must be adequate to demonstrate that the site will be maintained without future development or encroachment on the site which could otherwise reduce the functions and values of the site for the variety of beneficial uses of waters of the United States that it supports. The legal limitation must prohibit, without exception, all residential, commercial, industrial, institutional, and transportation development, and any other infrastructure development that would not maintain or enhance the wetland and streambed functions and

Certification No. 10C-114 AMENDMENT NO. 1

values of the site. The preservation mechanism must clearly prohibit activities that would result in soil disturbance or vegetation removal, other than the removal of non-native vegetation. Other infrastructure development to be prohibited includes, but is not limited to, additional utility lines, maintenance roads, and areas of maintained landscaping for recreation

VII. REPORTING REQUIREMENTS:

- A. The County of San Diego must submit annual progress reports describing status of compliance with all requirements of this Certification to the San Diego Water Board prior to August 1 of each year following the issuance of this Certification until the project has reached completion. The County of San Diego must submit a Final Project Annual Report to the San Diego Water Board prior to August 1 following completion of the project. The reports must include the following:
 - 1. Date of construction initiation.
 - 2. Projected date of construction completion.
 - 3. Status of BMPs for the project.
 - 4. Final Project Report: As-built drawings no larger than 11"X17", GPS readings, and photodocumentation of post-construction BMPs.
- B. Mitigation monitoring reports must be submitted annually until mitigation has been deemed successful. Annual monitoring reports must be submitted prior to **December 1** of each year. Monitoring reports must include, but not be limited to, the following:
 - Names, qualifications, and affiliations of the persons contributing to the report;
 - 2. Date of initiation of mitigation installation and date mitigation installation was completed.
 - 3. Mitigation as-builts, including topography maps and planting locations.
 - 4. Tables presenting the raw data collected in the field as well as analyses of the physical and biological data;
 - 5. Topographic complexity characteristics at each mitigation site;
 - 6. Upstream and downstream habitat and hydrologic connectivity;

Certification No. 10C-114 AMENDMENT NO. 1

- 7. Source of hydrology;
- 8. Width of native vegetation buffer around the entire mitigation site;
- Qualitative and quantitative comparisons of current mitigation conditions with pre-construction conditions and previous mitigation monitoring results, including evaluation of success criteria.
- 10. Stream Photodocumentation, including all areas of permanent and temporary impact, prior to and after project construction, and mitigation areas, including all areas of permanent and temporary impact, prior to and after project construction. Photo documentation must be conducted in accordance with guidelines posted at http://www.waterboards.ca.gov/sandiego/water_issues/programs/401_certification/docs/StreamPhotoDocSOP.pdf. In addition, photo documentation must include Geographic Positioning System (GPS) coordinates for each of the photo points referenced.
- 11. A Survey report documenting boundaries of mitigation area, including Geographic Information System (GIS) shape files (polygons) of the impact and mitigation areas (Two GPS readings (points) must be taken on each line of the polygon and the polygon must have a minimum of 10 points). GIS metadata must also be submitted.
- C. All information requested in this Certification is pursuant to California Water Code (CWC) section 13267. Civil liability may be administratively imposed by the San Diego Water Board for failure to furnish requested information pursuant to CWC section 13268.
- D. All reports and information submitted to the San Diego Water Board must be submitted in both hardcopy and electronic format. The preferred electronic format for each report submission is one file in PDF format that is also Optical Character Recognition (OCR) capable.
- E. All applications, reports, or information submitted to the San Diego Water Board must be signed and certified as follows:
 - 1. For a corporation, by a responsible corporate officer of at least the level of vice president.
 - 2. For a partnership or sole proprietorship, by a general partner or proprietor, respectively.
 - 3. For a municipality, or a state, federal, or other public agency, by either a principal executive officer or ranking elected official.

Certification No. 10C-114 AMENDMENT NO. 1

- 4. A duly authorized representative may sign applications, reports, or information if:
 - a. The authorization is made in writing by a person described above.
 - b. The authorization specifies either an individual or position having responsibility for the overall operation of the regulated activity.
 - c. The written authorization is submitted to the San Diego Water Board Executive Officer.
- F. All applications, reports, or information submitted to the San Diego Water Board must be signed and certified as follows:

"I certify under penalty of law that I have personally examined and am familiar with the information submitted in this document and all attachments and that, based on my inquiry of those individuals immediately responsible for obtaining the information, I believe that the information is true, accurate, and complete. I am aware that there are significant penalties for submitting false information, including the possibility of fine and imprisonment."

G. The County of San Diego must submit reports required under this Certification, or other information required by the San Diego Water Board, to:

> Executive Officer California Regional Water Quality Control Board San Diego Region Attn: 401 Certification; Project No. 10C-114 9174 Sky Park Court, Suite 100 San Diego, California 92123

VIII. CEQA FINDINGS:

- A. The County of San Diego is the lead agency under the California Environmental Quality Act (Public Resources Code section 21000, et seq., (CEQA)), and issued the Mitigated Negative Declaration, Woodside Avenue Improvement Project, State Clearing House No. 2008121078, on January 30, 2009.
- B. The San Diego Water Board has reviewed the lead agency's Mitigated Negative Declaration and finds that the project as proposed will not have a significant effect on the environment if compensatory mitigation is accomplished as conditioned in this Certification.

Certification No. 10C-114 AMENDMENT NO. 1

IX. PUBLIC NOTIFICATION OF PROJECT APPLICATION:

A. On January 5, 2011, receipt of the project application was posted on the San Diego Water Board web site to serve as appropriate notification to the public. No public comments were received.

X. SAN DIEGO WATER BOARD CONTACT PERSON:

Mike Porter, Engineering Geologist California Regional Water Quality Control Board, San Diego Region 9174 Sky Park Court, Suite 100 San Diego, CA 92123 Telephone: 858-467-2726 Email: mporter@waterboards.ca.gov

Certification No. 10C-114 AMENDMENT NO. 1

XI. WATER QUALITY CERTIFICATION:

I hereby certify that the proposed discharge from the **Woodside Avenue Improvement Project** (Certification No. 10C-114) will comply with the applicable provisions of sections 301 ("Effluent Limitations"), 302 ("Water Quality Related Effluent Limitations"), 303 ("Water Quality Standards and Implementation Plans"), 306 ("National Standards of Performance"), and 307 ("Toxic and Pretreatment Effluent Standards") of the Clean Water Act. This discharge is also regulated under State Water Board Order No. 2003-0017-DWQ, "*Statewide General Waste Discharge Requirements for Dredged or Fill Discharges that have Received State Water Quality Certification (General WDRs)*," which requires compliance with all conditions of this Water Quality Certification. Please note that enrollment under Order No. 2003-017-DWQ is conditional and, should new information come to our attention that indicates a water quality problem, the San Diego Water Board may issue individual waste discharge requirements at that time.

Except insofar as may be modified by any preceding conditions, all Certification actions are contingent on (a) the discharge being limited and all proposed mitigation being completed in strict compliance with the applicants' project description and/or on the attached Project Information Sheet, and (b) on compliance with all applicable requirements of the Water Quality Control Plan for the San Diego Basin Region (9) (Basin Plan).

wor W. 1

DAVID W. GIBSON Executive Officer Regional Water Quality Control Board

15 March 2012 Date

Attachments:

- 1. Project Information
- 2. Distribution List
- 3. Location Map(s)
- 4. Site Figures(s)
- 5. Mitigation Figures(s)

6. Required Reports and Notifications Checklist

Certification No. 10C-114 AMENDMENT NO. 1

ATTACHMENT 1 PROJECT INFORMATION

Mr. Tom Duffy Applicant: Environmental Planning Manager Department of Public Works County of San Diego 5469 Kearny Villa Road Suite 305 San Diego, CA 92123 Telephone: 858-874-4039 858-874-4043 Fax: Email: Thomas. Duffy@sdcounty.ca.gov Applicant None **Representatives:** Woodside Avenue Drainage Improvement Project Project Name: **Project Location:** The proposed project is located parallel to and under Woodside Avenue, between Winter Gardens Boulevard and Riverview Avenue, and under SR-67 within the unincorporated community of Lakeside. San Diego County, California. The project is located approximately at latitude 32° 51' 17.1" north and longitude -116° 56' 0.9" east. Type of Project: Storm water collection system improvements. **Project Description:** The proposed project is the replacement of approximately 1,800-feet of an existing, partially underground storm water drainage system parallel to Woodside Avenue with an upgraded underground drainage system and construction of two, 14-feet by 5-feet box culverts that would transport water under State Route 67 for a distance of approximately 340 feet. The project would result in permanent impacts to 0.07 acre of jurisdictional wetlands, resulting from the placement of the underground box culverts. This impact would affect a small wetland north of Woodside Avenue. The proposed project would also result in temporary impacts to 0.08 acre 0.17 acre

Certification No. 10C-114 AMENDMENT NO. 1

of jurisdictional wetlands, as a result of construction activities. This impact would affect the water quality basin south of Woodside Avenue. Dewatering may be required if groundwater is encountered during construction.

Federal Agency/Permit: U.S. Army Corps of Engineers §404, Nationwide Permits 33 and 43 Permit, Ms. Meris Bantilan-Smith.

Other Required	California Department of Fish and Game (CDFG) § 1602
Regulatory Approvals:	Streambed Alteration Agreement, Ms. Kelly Fisher.

California	Mitigated Negative Declaration, Woodside Avenue
Environmental Quality	Improvement Project, County of San Diego, State Clearing
Act (CEQA)	House No. 2008121078, January 30, 2009.
Compliance:	

Receiving Waters:

One unnamed tributary (wetland) to the San Diego River. San Diego hydrologic unit, Lower San Diego hydrologic area, Los Coches hydrologic subarea (907.14).

Impacted Waters and Wetlands of the	Permanent Wetlands	0.07-acre, 125-linear feet
United States and		
State:	Temporary	-
	Wetlands-	0:08-acre, 74-linear feet
	Wetlands	0.17-acre, 74- linear feet

Dredge Volume:

None proposed.

Related Projects Implemented/to be Implemented by the Applicant(s): None disclosed.

Certification No. 10C-114 AMENDMENT NO. 1

Compensatory Mitigation: Proposed mitigation for non-avoidable impacts include:

1. Onsite reestablishment of 0.07-acre (35-linear feet) of Freshwater marsh.

 Offsite mitigation will be the combined restoration (rehabilitation) and enhancement of 0.21-acre (75linear feet) of Southern willow scrub within Dulzura Creek at the Lawrence and Barbara Daley Preserve.

Best Management Practices (BMPs):

Construction BMPs as described in the December 10, 2010 application and the *Woodside Avenue Flood Control Improvements, Conceptual Water Pollution Control Notes & Details,* RBF Consulting, October 12, 2011 must be implemented. Proposed BMPs must include, but not be limited to:

- Catch basin and inlet protection.
- Headwall outlet protection.
- Silt fencing.
- Fiber rolls.
- Gravel bag berms.
- Erosion control stabilizing emulsion.
- Concrete washout area.
- Stabilized construction entrance/exit.
- Spill prevention and control.
- Street sweeping and vacuuming.

Public Notice:

On January 5, 2011, receipt of the project application was posted on the San Diego Water Board web site to serve as appropriate notification to the public. No public comments were received.

On February 28, 2012, receipt of the amendment request was posted on the San Diego Water Board web site to serve as appropriate notification to the public. No public comments were received.

Certification No. 10C-114 AMENDMENT NO. 1

Fees:

Total Due: \$640.00 Total Paid: \$640.00 (Check No. 3358820)

CIWQS:

 Regulatory Measure ID:
 377112

 Place ID:
 760239

 Party ID:
 525090

 Person ID:
 525512

Certification No. 10C-114 AMENDMENT NO. 1

ATTACHMENT 2 DISTRIBUTION LIST

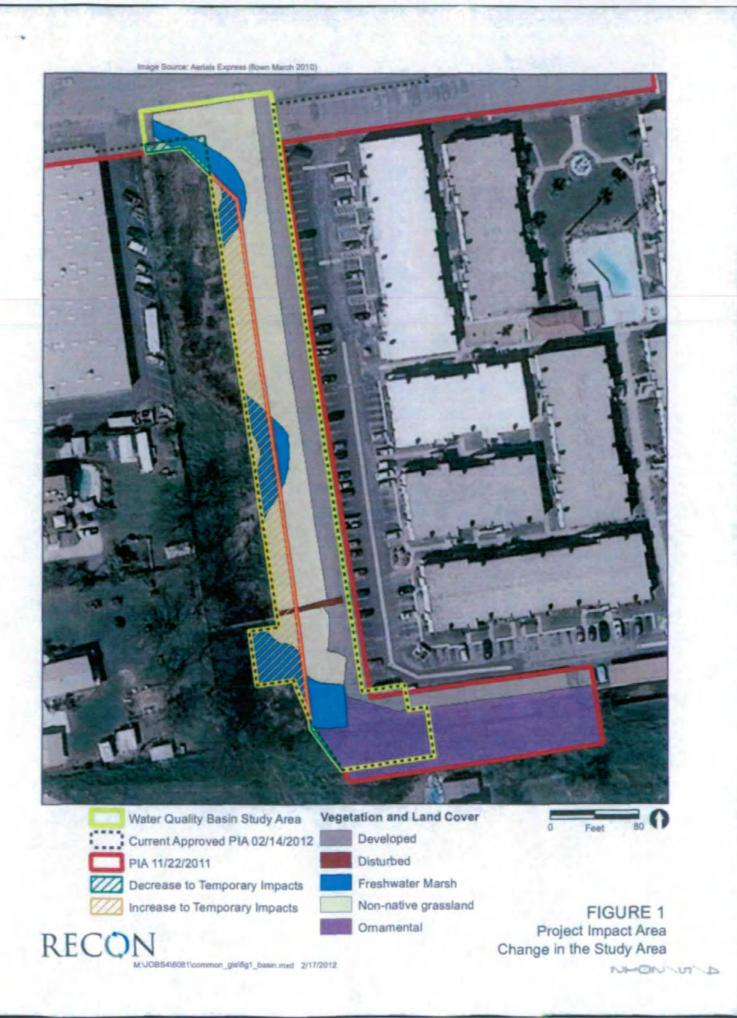
Ms. Meris Bantilan-Smith U.S. Army Corps of Engineers San Diego Field Office 6010 Hidden Valley Road Suite 105 Carlsbad, CA 92011 meris.bantilan-smith@usace.army.mil

Ms. Kelly Fisher California Department of Fish and Game South Coast Region Habitat Conservation Planning – North 4949 Viewridge Avenue San Diego, CA 92123 DBradford@dfg.ca.gov

Mr. Eric Raffini Wetlands Regulatory Office U.S. Environmental Protection Agency, Region 9 75 Hawthome Street San Francisco, CA 94105 R9-WTR8-Mailbox@epa.gov

State Water Resources Control Board Division of Water Quality 401 Water Quality Certification and Wetlands Unit P.O. Box 100 Sacramento, CA 95812-0100 Stateboard401@waterboards.ca.gov

U.S. Department of the Interior Fish and Wildlife Service 6010 Hidden Valley Road Carlsbad, CA 92011







California Regional Water Quality Control Board, San Diego Region

April 29, 2013

In reply refer to: 525090:mporter

Mr. Tom Duffy Environmental Planning Manager Department of Public Works Environmental Services Unit (MS 0385) County of San Diego 5510 Overland Drive San Diego, CA 92123

Subject: Amendment No. 2 to Water Quality Certification 10C-114 for the Woodside Avenue Drainage Improvement Project

Mr. Duffy:

You will find enclosed Amendment No. 2 to Clean Water Act Section 401 Water Quality Certification No. 10C-114 (Certification Amendment) for the Woodside Avenue Drainage Improvement Project (Project). The Certification Amendment shows changes in redline/strikeout format to indicate added and removed language. Water Quality Certification No. 10C-114 has also been enclosed for your reference.

On October 28, 2011, the original Certification was issued to the County of San Diego for the Project. On March 15, 2012, Amendment No. 1 to the Certification was issued to the County of San Diego. By letter dated February 25, 2012, the County of San Diego requested an amendment to Water Quality Certification No. 10C-114 to update the Project impacts and mitigation. The California Regional Water Quality Control Board, San Diego Region is issuing Amendment No. 2 to the Certification in accordance with the request.

Any petition for reconsideration of this amended Certification must be filed with the State Water Resources Control Board (State Water Board) within 30 days of certification action (23 CCR § 3867). If a petition is not filed with the State Water Board within 30 days, the County of San Diego will have accepted the changes to Certification No. 10C-114 and must comply with all the certification conditions. Failure to comply with all conditions of this certification and the amendment may result in enforcement actions against the County of San Diego.

County of San Diego -2 -Woodside Avenue Drainage Improvement Project Certification No. 10C-114, Amendment No. 2

April 29, 2013

In the subject line of any response, please include the reference number 525090:mporter. For questions or comments, please contact Mr. Mike Porter telephone at 858–467-2726, or by email at mporter@waterboards.ca.gov.

Respectfully,

DAVID W. GIBSON Executive Officer Regional Water Quality Control Board

DWG:jgs:db:kd:mgp

Enclosures:

Amendment No. 2 to Clean Water Act Section 401 Water Quality Certification No.10C-114 with five figures.

Amendment No. 1 to Clean Water Act Section 401 Water Quality Certification No.10C-114 with one figure.

Clean Water Action Section 401 Water Quality Certification No. 10C-114 for the Woodside Avenue Drainage Improvement Project with six attachments.

cc: (via email)

Ms Meris Bantilan-Smith U.S. Army Corps of Engineers Regulatory Division San Diego Field Office Courtney.m.stevens@usace.army.mil

Ms. Malia Durand County of San Diego Department of Public Works Malia.Durand@sdcounty.ca.gov

State Water Resources Control Board Division of Water Quality 401 Water Quality Certification and Wetlands Unit Stateboard401@waterboards.ca.gov

> TOMAS MORALES, CHAIR | DAVID GIBSON, EXECUTIVE OFFICER 9174 Sky Park Court, Suite 100, San Diego, CA 92123 | (858) 467-2952 | www.waterboards.ca.gov/sandiego Ø Recycled Paper

April 29, 2013

County of San Diego - 3 -Woodside Avenue Drainage Improvement Project Certification No. 10C-114, Amendment No. 2

U.S. EPA, OWOW, Region 9 75 Hawthorne St. San Francisco, CA 94105 R9-WTR8-Mailbox@epa.gov

Tech Staff In	nfo & Use
File No.	10C-114
WDID	9 0000002202
Reg. Measure ID	377112
Place ID	525090
Party ID	11763

. . .

TOMAS MORALES, CHAIR | DAVID GIBSON, EXECUTIVE OFFICER

9174 Sky Park Court, Suite 100, San Diego, CA 92123 | (858) 487-2952 | www.waterboards.ca.gov/sandiego





California Regional Water Quality Control Board, San Diego Region

Amendment No. 2 to Clean Water Act Section 401 Water Quality Certification No. 10C-114

PROJECT: Woodside Avenue Drainage Improvement Project Water Quality Certification No. 10C-114

- APPLICANT: Mr. Tom Duffy Environmental Planning Manager Department of Public Works Environmental Services Unit MS 0385 County of San Diego 5510 Overland Drive Suite 305 San Diego, CA 92123
- WDID
 9 000002202

 CIWQS:
 9

 Party No.
 11763

 Place No.
 525090

 Reg. M. No.
 377112

The following changes have been made to Clean Water Act Section 401 Water Quality Certification No. 10C-114, Woodside Avenue Drainage Improvement Project. Changes below are shown in redline/strikeout format to indicate added and removed language.

1. Page 2, PROJECT DESCRIPTION has been modified as follows:

The project would result in permanent impacts to 0.07 acre 0.24-acre (125-linear feet) of jurisdictional wetlands, resulting from the placement of the underground box culverts north of Woodside Avenue. The proposed project would also result in temporary impacts to 0.08 acre 0.53 acre (74-linear feet) of jurisdictional wetlands, as a result of construction activities. This temporary impact would affect the water quality basin south of Woodside Avenue.

Mitigation will consist of onsite and offsite mitigation. Onsite mitigation will be the establishment of 0.07 acre (35 linear feet) 0.24-acre (~500-linear feet) of Freshwater marsh. Offsite mitigation will be the restoration (rehabilitation) and enhancement of 0.21-acre (75 linear feet) 0.48-acre (300-linear feet) of Southern willow scrub within Dulzura Creek at the Lawrence and Barbara Daley Preserve. All temporary impacts will be regraded and reseeded (or planted) to restore original functions.

TOMAS MORALES, CHAIR DAVID GIBSON, EXECUTIVE OFFICER

9174 Sky Park Court, Suite 100, San Diego, CA 92123-4353 | (858) 467-2952 | www.waterboards.ca.gov/sandlego

County of San Diego - 2 -Woodside Avenue Drainage Improvement Project Certification No. 10C-114, Amendment No. 2 April 29, 2013

Page 8, ADDITIONAL CONDITIONS: COMPENSATORY MITIGATION has been modified as follows:

A. Impacts to waters and wetlands of the U.S. and State are limited to:

- Permanent Impacts (San Diego hydrologic unit) -Wetlands 0.07-acre 0.24-acre, 125-linear feet
- Temporary Impacts (San Diego hydrologic unit) -Wetlands 0.08-acre 0.53-acre, 74- linear feet
- B. Mitigation for non-avoidable impacts shall be implemented as described in the Comprehensive Wetland Conceptual Mitigation Plan, prepared by AMEC Earth & Environmental, Inc., On-site Conceptual Restoration Plan for Wetland Impacts Associated with the Woodside Avenue Drainage Improvement Project, Lakeside, California, dated October 14, 2011 April 1, 2013, and prepared by RECON: and the Conceptual Off-site Wetland Mitigation Plan, Woodside Avenue Flood Control Project, Lakeside, San Diego County, California, dated April 2013, and prepared by RECON. Mitigation must include:
 - Onsite establishment of 0.07 acre (35-linear feet) 0.24-acre (~500-linear feet) of Freshwater marsh.
 - All temporary impacts will be regraded and reseeded (or planted) to restore original functions.
 - Offsite mitigation will be the combined restoration (rehabilitation) and enhancement of 0.21 acre (75 linear feet) 0.48-acre (300-linear feet) of Southern willow scrub within Dulzura Creek at the Lawrence and Barbara Daley Preserve.

Pages 22-23, ATTACHMENT 1, PROJECT INFORMATION has been modified as follows:

Impacted Waters and Wetlands of the	Permanent - Wetlands 0.07-acre 0.24-acre, 125-linear feet
United States and	
State:	Temporary - Wetlands 0.08-acre 0.53-acre, 74- linear feet

TOMAS MORALES, CHAIR DAVID GIBSON, EXECUTIVE OFFICER

9174 Sky Park Court, Suite 100, San Diego, CA 92123-4353 | (858) 467-2952 | www.waterboards.ca.gov/sandlego

C Recycled Paper

- 3 -

April 29, 2013

County of San Diego Woodside Avenue Drainage Improvement Project Certification No. 10C-114, Amendment No. 2

Compensatory Mitigation: Proposed mitigation for non-avoidable impacts include:

- Onsite reestablishment of 0.07 acre (35 linear feet) 0.24-acre (~500-linear feet) of Freshwater marsh.
- Offsite mitigation will be the combined restoration (rehabilitation) and enhancement of 0.21 acre (75linear feet) 0.48-acre (300-linear feet) of Southern willow scrub within Dulzura Creek at the Lawrence and Barbara Daley Preserve.

I, David W. Gibson, Executive Officer, do hereby certify the forgoing is a full, true, and correct copy of Amendment No. 2 to Certification No. 10C-114 issued on April 29, 2013.

David W. Gibson Executive Officer Regional Water Quality Control Board

Attachments: Figures (5).


TOMAS MORALES, CHAIR | DAVID GIBSON, EXECUTIVE OFFICER

9174 Sky Park Court, Suite 100, San Diego, CA 92123-4353 | (858) 467-2962 | www.waterboards.ca.gov/sandlego

C Recycled Paper

4/29/2013







Additional Enhancement/Re-establishment Area

FIGURE 5

Additional Enhancement/Re-establishment Areas for the Woodside Avenue Drainage Improvement Project

RECON

