



#### California Regional Water Quality Control Board, San Diego Region

December 10, 2012

Lloyd Foster Golden Rain Foundation of Laguna Hills P.O. Box 2220 Laguna Hills, CA 92654 Certified Mail – Return Receipt Requested Article Number: 7011 0470 0002 8961 5803

In reply refer to / attn: 781251:dbradford

SUBJECT: CLEAN WATER ACT SECTION 401 WATER QUALITY CERTIFICATION NO. 12C-038; ALISO CREEK TRAIL REPAIR PROJECT

Mr. Foster:

Enclosed find Clean Water Act Section 401 Water Quality Certification 12C-038 (Certification) for discharges to waters of the United States/State and acknowledgment of enrollment under State Water Resources Control Board Order No. 2003-017-DWQ for the Aliso Creek Trail Repair Project (Project). A description of the Project can be found in the Project information sheet, location map, and site maps which are included as Attachments 1 through 4.

Any petition for reconsideration of this Certification must be filed with the State Water Resources Control Board within 30 days of certification action (23 CCR § 3867). If no petition is received, it will be assumed that you have accepted and will comply with all the conditions of this Certification.

Failure to comply with all conditions of this Certification may subject you to enforcement actions by the California Regional Water Quality Control Board, San Diego Region (San Diego Water Board), including administrative enforcement orders requiring you to cease and desist from violations, or to clean up waste and abate existing or threatened conditions of pollution or nuisance; administrative civil liability in amounts of up to \$10,000 per day per violation; referral to the State Attorney General for injunctive relief; and, referral to the District Attorney for criminal prosecution.

In the subject line of any response, please include the reference number 781251:dbradford. For questions or comments, please contact Darren Bradford by phone at (858) 637-7137 or by email at dbradford@waterboards.ca.gov.

Respectfully,

DAVID W. GIBSON

**Executive Officer** 

San Diego Water Board

mond w. K

DG:js:db:kd:dlb

#### Enclosure:

Clean Water Act Section 401 Water Quality Certification No. 12C-038 for Aliso Creek Trail Repair Project, with 4 attachments.

E-copies: Refer to Attachment 2 of Certification 12C-038 for Distribution List.

Tech Staff Info	& Use
File No.	12C-038
WDID	9000002461
Reg. Measure ID	385073
Place ID	781251
Party ID	533801
Person ID	533802







#### California Regional Water Quality Control Board, San Diego Region

Action on Request for Clean Water Act Section 401 Water Quality Certification and Waste Discharge Requirements for Discharge of Dredged and/or Fill Materials

PROJECT: Aliso Creek Trail Repair Project

Certification Number 12C-038, WDID: 9000002461

APPLICANT: Mr. Lloyd Foster (Agent)

Golden Rain Foundation of Laguna Hills (Applicant)

P.O. Box 2220

Laguna Hills, CA 92654

CIWQS

Reg. Meas. ID: 385073 Place ID: 781251

Party ID: 533801 Person ID: 533802

#### ACTION:

☐ Order for Low Impact Certification	☐ Order for Denial of Certification
☑ Order for Technically-conditioned Certification	☐ Waiver of Waste Discharge Requirements
☑ Enrollment in SWRCB GWDR Order No. 2003-017 DWQ	☐ Enrollment in Isolated Waters Order No. 2004-004 DWQ

#### PROJECT DESCRIPTION

The Aliso Creek Trail Repair Project (Project) consists of relocating and replacing an existing seasonal pedestrian bridge that spanned the low flow channel within Aliso Creek. The seasonal pedestrian bridge was damaged in a recent storm event. The bridge will be replaced with a double 3-foot high by 12-foot wide reinforced concrete box (RCB) supported by wing walls. The RCB crossing has been designed so that a storm event greater than a one-year storm event will overtop the crossing. The creek slopes and bridge undercrossing will be stabilized with ¼ ton rip rap. A 7-foot wide by 325-foot long concrete walkway will join the existing concrete walkway approximately 100 feet north and 80 feet south of the bridge. An Americans with Disabilities Act (ADA) ramp and railing will be constructed north of the bridge due to the steep grade.

In addition to the seasonal pedestrian bridge, an approximately 140-foot reach of asphalt concrete (AC) service road adjacent to Aliso Creek was damaged in a recent storm event. The road will be repaired to the width (16-feet wide) that previously existed. Ungrouted rock riprap (1/4 ton) will be placed adjacent to the road along the streambanks extending 3 feet below the

Golden Rain Foundation of Laguna Hills, Aliso Creek Trail Repair Project Certification No. 12C-038 - 2 -

invert elevation (bottom) of the creek. A 2-foot by 2-foot section of riprap embankment will be grouted where an existing pipe discharges into the creek. Riprap along the banks will be buried with native soil, re-contoured to a 4:1 slope and vegetated with native riparian species. Rip-rap will not be visible once the willows grow during the first season. No loss of surface water or low flow channel area shall occur.

The project will result in temporary impacts to 0.04-acre (280 linear feet) of non-wetland waters of the United States and/or State and permanent impacts to 0.06-acre (280 linear feet) of unvegetated perennial non-wetland waters of the United States and/or State.

Compensatory mitigation must include on-site establishment of a minimum of 0.026-acre of streambed (linear feet), establishment of 0.075 acre (280 linear feet) of riparian habitat along the newly constructed streambanks, and enhancement of 0.048-acre of existing streambed through the establishment of native riparian habitat. All mitigation sites and their buffers will be conserved and maintained in perpetuity. This provides a ratio of 2.48:1 (area mitigated:area impacted) for permanent impacts and a 1:1 ratio for temporary impacts. The proposed mitigation will adequately compensate for the functions lost and the time needed to establish the lost functions once success criteria are met.

#### **TABLE OF CONTENTS**

I. STANDARD CONDITIONS	4
II. ADDITIONAL CONDITIONS: GENERAL	4
III. ADDITIONAL CONDITIONS: CONSTRUCTION BEST MANAGEMENT PRACTICES	5
IV. ADDITIONAL CONDITIONS: POST-CONSTRUCTION BEST MANAGEMENT PRACTICES	7
V. ADDITIONAL CONDITIONS: COMPENSATORY MITIGATION	7
VI. MONITORING REQUIREMENTS	9
VII. NOTIFICATION REQUIREMENTS	9
VIII. REPORTING REQUIREMENTS	
IX. CEQA FINDINGS	14
X. PUBLIC NOTIFICATION OF PROJECT APPLICATION	14
XI. SAN DIEGO WATER BOARD CONTACT PERSON	14

#### I. STANDARD CONDITIONS

The following three standard conditions apply to <u>all</u> Certification actions, except as noted under Condition 3 for denials:

- A. This Certification action is subject to modification or revocation upon administrative or judicial review, including review and amendment pursuant to section 13330 of the California Water Code and section 3867 of Title 23 of the California Code of Regulations (23 CCR).
- B. This Certification action is not intended and must not be construed to apply to any discharge from any activity involving a hydroelectric facility requiring a Federal Energy Regulatory Commission (FERC) license or an amendment to a FERC license unless the pertinent Certification application was filed pursuant to 23 CCR subsection 3855(b) and the application specifically identified that a FERC license or amendment to a FERC license for a hydroelectric facility was being sought.
- C. The validity of any non-denial Certification action must be conditioned upon total payment of the full fee required under 23 CCR section 3833, unless otherwise stated in writing by the certifying agency.

#### II. ADDITIONAL CONDITIONS: GENERAL

- A. Water Quality Certification No. 12C-038 (Certification) is only valid if the project begins no later than 5 (five) years from the date of issuance. If the project has not begun within 5 years from the date of issuance, then this Certification shall expire 5 years from the date of issuance.
- B. The Golden Rain Foundation of Laguna Hills (Applicant) must comply with the requirements of State Water Resources Control Board Water Quality Order No. 2003-0017-DWQ, Statewide General Waste Discharge Requirements for Discharges of Dredged or Fill Material that have Received State Water Quality Certification. These General Waste Discharge Requirements are accessible at: <a href="http://www.waterboards.ca.gov/water-issues/programs/cwa401/docs/generalorders/gowdr401regulated-projects.pdf">http://www.waterboards.ca.gov/water-issues/programs/cwa401/docs/generalorders/gowdr401regulated-projects.pdf</a>.
- C. The Applicant must, at all times, fully comply with the engineering plans, specifications and technical reports submitted to the California Regional Water Quality Control Board, San Diego Region (San Diego Water Board), to support this Certification and all subsequent submittals required as part of this Certification and as described herein. The conditions within this Certification must supersede conflicting provisions within such plans submitted as part of this Certification action. Any modifications thereto, would require notification to the San Diego Water Board and reevaluation for individual Waste Discharge Requirements and/or Certification amendment.

- D. During construction, the Applicant must maintain a copy of this Certification at the project site. This Certification must be available at all times to site personnel and agencies.
- E. Upon presentation of credentials, the Applicant must permit the San Diego Water Board or its authorized representative(s) to:
  - Enter onto project premises, including all areas on which wetland fill or wetland mitigation is located or in which records are kept.
  - Access and/or copy any records required to be kept under the terms and conditions of this Certification.
  - Inspect any treatment equipment, monitoring equipment, or monitoring method required by this Certification.
  - 4. Sample any discharge or surface water covered by this Certification.
- F. In the event of any violation or threatened violation of the conditions of this Certification, the violation or threatened violation must be subject to any remedies, penalties, process or sanctions as provided for under State law. For purposes of section 401(d) of the Clean Water Act (CWA), the applicability of any State law authorizing remedies, penalties, process or sanctions for the violation or threatened violation constitutes a limitation necessary to assure compliance with the water quality standards and other pertinent requirements incorporated into this Certification.
- G. In response to a suspected violation of any condition of this Certification, the San Diego Water Board may, pursuant to California Water Code (CWC) sections 13267 and 13383, require the holder of any permit or license subject to this Certification to investigate, monitor, and report information on the violation. The only restriction is that the burden, including costs of preparing the reports, must bear a reasonable relationship to the need for and the benefits to be obtained from the reports.
- H. In response to any violation of the conditions of this Certification, or if the results of the Project have unintended impacts to water quality, the San Diego Water Board may modify the conditions of this Certification as appropriate to ensure compliance.

# III. ADDITIONAL CONDITIONS: CONSTRUCTION BEST MANAGEMENT PRACTICES

A. Prior to the start of the Project, and annually thereafter, the Applicant must educate all personnel on the requirements in this Certification, pollution prevention measures, spill response measures, and Best Management Practices (BMPs) implementation and maintenance.

- B. The Applicant must, at all times, maintain appropriate types and sufficient quantities of materials on-site to contain any spill or inadvertent release of materials that may cause a condition of pollution or nuisance if the materials reach waters of the United States and/or State.
- C. The treatment, storage, and disposal of wastewater during the life of the project must be done in accordance with waste discharge requirements established by the San Diego Water Board pursuant to CWC section 13260.
- D. Discharges of concentrated flow during construction or after completion must not cause downstream erosion or damage to properties or stream habitat.
- E. Water containing mud, silt, or other pollutants from equipment washing or other activities, must not be discharged to waters of the United States and/or State or placed in locations that may be subjected to storm flows. Pollutants discharged to areas within a stream diversion area must be removed at the end of each work day or sooner if rain is predicted.
- F. All surface waters, including ponded waters, must be diverted away from areas undergoing grading, construction, excavation, vegetation removal, and/or any other activity which may result in a discharge to the receiving water. Diversion activities must not result in the degradation of beneficial uses or exceedance of water quality objectives of the receiving waters. Any temporary dam or other artificial obstruction constructed must only be built from materials such as clean gravel which will cause little or no siltation. Normal flows must be restored to the affected stream immediately upon completion of work at that location.
- G. All areas that have 14 or more days of inactivity must be stabilized within 14 days of the last activity. The Applicant is responsible for implementing and maintaining BMPs to prevent erosion of the rough graded areas. After completion of grading, all areas must be revegetated with native species appropriate for the area. The revegetation palette must not contain any plants listed on the California Invasive Plant Council Invasive Plant Inventory, which can be found online at <a href="http://www.cal-ipc.org/ip/inventory/weedlist.php">http://www.cal-ipc.org/ip/inventory/weedlist.php</a>.
- H. Substances hazardous to aquatic life including, but not limited to, petroleum products, raw cement/concrete, asphalt, and coating materials, must be prevented from contaminating the soil and/or entering waters of the United States and/or State. BMPs must be implemented to prevent such discharges during each project activity involving hazardous materials.

I. Removal of vegetation must occur by hand, mechanically, or using United States Environmental Protection Agency (USEPA) approved herbicides deployed using applicable BMPs to prevent impacts to beneficial uses of waters of the United States and/or State. Use of aquatic pesticides must be done in accordance with State Water Resources Control Board Water Quality Order No. 2004-0009-DWQ, the Statewide General National Pollution Discharge Elimination System Permit for the Discharge of Aquatic Weed Control in Waters of the United States, and any subsequent reissuance as applicable.

# IV. ADDITIONAL CONDITIONS: POST-CONSTRUCTION BEST MANAGEMENT PRACTICES

- A. The Applicant shall not allow post-construction discharges to cause onsite or offsite downstream erosion, and/or damage to properties or damage to stream habitats from the project site.
- B. The Applicant must eliminate illicit discharges and prevent all nuisance flows from the development area from entering the receiving waters.

#### V. ADDITIONAL CONDITIONS: COMPENSATORY MITIGATION

- A. Unavoidable impacts to Aliso Creek within the San Juan Watershed are limited to:
  - Permanent Impacts 0.06-acre (280 linear feet) non-wetland waters of the United States and/or State.
  - Temporary Impacts 0.04 acre (280 linear feet) non-wetland waters of the United States and/or State.
- B. Compensatory mitigation must include on-site establishment of a minimum of 0.026-acre (280 linear feet) of streambed, establishment of 0.075 acre (280 linear feet) of riparian habitat along the constructed streambanks, and enhancement of 0.048-acre of existing streambed through the establishment of native riparian habitat. All mitigation sites and their buffers will be conserved and maintained in perpetuity.
- C. The Applicant must restore all areas of temporary impacts and all other areas of temporary disturbance which could result in a discharge or a threatened discharge to waters of the United States and/or State. Restoration must include grading of disturbed areas to pre-project contours and revegetation with native species. The Applicant must implement all necessary BMPs to control erosion and runoff from areas associated with this Project.

- D. The mitigation sites must be designed, constructed, and maintained, in perpetuity, in conformance with the following conditions:
  - Most of the channels through the mitigation sites are characterized by equilibrium conditions, with no evidence of severe aggradation or degradation;
  - As viewed along cross-sections, the channel and buffer have a variety of slopes, or elevations, that are characterized by different moisture gradients. Each sub-slope contains physical patch types or features that contribute to irregularity in height, edges, or surface and to complex topography overall; and
  - 3. The mitigation sites have a well-developed plant community characterized by a high degree of horizontal and vertical interspersion among plant zones and layers.
- E. The construction of proposed mitigation must be concurrent with project grading and completed no later than 9 months following the initial discharge of dredge or fill material into on-site waters. Delays in implementing mitigation must be compensated by an increased mitigation implementation of 10 percent of the cumulative compensatory mitigation for each month of delay.
- F. The Applicant must salvage leaf litter, coarse woody debris, and upper soil horizons from impacted jurisdictional water sites that are relatively free of invasive exotic species for use in on-site mitigation areas.
- G. Mitigation shall be considered acceptable once it has met the predetermined success criteria for the mitigation site, and must be maintained, in perpetuity, in a manner that consistently meets the final success criteria identified.
- H. Mitigation sites must be maintained, in perpetuity, free of perennial exotic plant species including, but not limited to, pampas grass, giant reed, tamarisk, sweet fennel, tree tobacco, castor bean, and pepper tree. Annual exotic plant species must not occupy more than 5 percent of the mitigation sites.
- I. Any maintenance activities that do not contribute to the success of the mitigation site and enhancement of beneficial uses and ecological functions and services are prohibited. Maintenance activities are limited to the removal of trash and debris, removal of exotic plant species, replacement of dead native plant species, and remedial measures deemed necessary for the success of the restoration program.
- J. If at any time during the implementation and establishment of the mitigation area(s), and prior to verification of meeting success criteria, a catastrophic natural event (e.g., fire, flood) occurs and impacts the mitigation area, the Applicant is responsible for repair and replanting of the damaged area(s).

K. For purposes of this Certification, establishment is defined as the creation of vegetated or unvegetated waters of the United States/State where the resource has never previously existed (e.g. conversion of nonnative grassland to a freshwater marsh). Restoration is divided into two activities, re-establishment and rehabilitation. Reestablishment is defined as the return of natural/historic functions to a site where vegetated or unvegetated waters of the United States/State previously existed (e.g., removal of fill material to restore a drainage). Rehabilitation is defined as the improvement of the general suite of functions of degraded vegetated or unvegetated waters of the United States/State (e.g., removal of a heavy infestation or monoculture of exotic plant species from jurisdictional areas and replacing with native species). Enhancement is defined as the improvement to one or two functions of existing vegetated or unvegetated waters of the United States/State (e.g., removal of small patches of exotic plant species from an area containing predominantly natural plant species). Preservation is defined as the acquisition and legal protection from future impacts in perpetuity of existing vegetated or unvegetated waters of the United States/State (e.g., conservation easement).

#### VI. MONITORING REQUIREMENTS

#### A. California Rapid Assessment Method

The California Rapid Assessment Method (CRAM) must be utilized at the impact and mitigation site(s) prior to impacts to establish pre-project baseline conditions. In addition, CRAM must be utilized at the mitigation site(s) following completion of the mitigation site construction at years 3 and 5 and continuing until success criteria have been met. The results of the CRAM assessment must be submitted each year with the Annual Monitoring Reports and data must be uploaded into eCRAM (http://www.cramwetlands.org).

#### VII. NOTIFICATION REQUIREMENTS

A. The Applicant shall report any noncompliance which may endanger health or the environment. Any such information shall be provided orally to the San Diego Water Board within 24 hours from the time the discharger becomes aware of the circumstances. A written submission shall also be provided within five days of the time the discharger becomes aware of the circumstances. The written submission shall contain a description of the noncompliance and its cause; the period of noncompliance, including exact dates and times, and if the noncompliance has not been corrected; the anticipated time it is expected to continue; and steps taken or planned to reduce, eliminate, and prevent recurrence of the noncompliance. The San Diego Water Board, or an authorized representative, may waive the written report on a case-by-case basis if the oral report has been received within 24 hours.

- B. This Certification is not transferable in its entirety or in part to any person or organization except after notice to the San Diego Water Board in accordance with the following terms.
  - 1. Transfer of Property Ownership: The Applicant must notify the San Diego Water Board of any change in ownership of the project area. Notification of change in ownership must include, but not be limited to, a statement that the Applicant has provided the purchaser with a copy of the Section 401 Water Quality Certification and that the purchaser understands and accepts the certification requirements and the obligation to implement them or be subject to liability for failure to do so; the seller and purchaser must sign and date the notification and provide such notification to the San Diego Water Board within 10 days of the transfer of ownership.
  - 2. Transfer of Mitigation Responsibility: Any notification of transfer of responsibilities to satisfy the mitigation requirements set forth in this Certification must include a signed statement from an authorized representative of the new party (transferee) demonstrating acceptance and understanding of the responsibility to comply with and fully satisfy the mitigation conditions and agreement that failure to comply with the mitigation conditions and associated requirements may subject the transferee to enforcement by the San Diego Water Board under Water Code section 13385, subdivision (a). Notification of transfer of responsibilities meeting the above conditions must be provided to the San Diego Water Board within 10 days of the transfer date.
  - 3. Transfer of Post-Construction BMP Maintenance Responsibility: The Applicant assumes responsibility for the inspection and maintenance of all post-construction structural BMPs until such responsibility is legally transferred to another entity. At the time maintenance responsibility for post-construction BMPs is legally transferred the Applicant must submit to the San Diego Water Board a copy of such documentation and must provide the transferee with a copy of a long-term BMP maintenance plan that complies with manufacturer specifications. The Applicant must provide such notification to the San Diego Water Board within 10 days of the transfer of BMP maintenance responsibility.

Upon properly noticed transfers of responsibility, the transferee assumes responsibility for compliance with this Certification and references in this Certification to the Applicant will be interpreted to refer to the transferee as appropriate. Transfer of responsibility does not necessarily relieve the Applicant of this Certification in the event that a transferee fails to comply.

C. Within six months of the start of construction, the Applicant must provide the San Diego Water Board a draft preservation mechanism (e.g. deed restriction, conservation easement, etc.) that will protect all mitigation sites and their buffers in perpetuity. Within one year of the start of construction, the Applicant must submit proof of a completed preservation mechanism that will protect all mitigation sites and their buffers

in perpetuity. The conservation easement, deed restriction, or other legal limitation on the mitigation property must be adequate to demonstrate that the site will be maintained without future development or encroachment on the site which could otherwise reduce the functions and values of the site for the variety of beneficial uses of waters of the United States that it supports. The legal limitation must prohibit, without exception, all residential, commercial, industrial, institutional, and transportation development, and any other infrastructure development that would not maintain or enhance the wetland and streambed functions and values of the site. The preservation mechanism must clearly prohibit activities that would result in soil disturbance or vegetation removal, other than the removal of non-native vegetation. Other infrastructure development to be prohibited includes, but is not limited to, additional utility lines, maintenance roads, and areas of maintained landscaping for recreation.

D. The Applicant must notify the San Diego Water Board in writing at least 5 days prior to the actual commencement of dredge, fill, and discharge activities.

#### VIII. REPORTING REQUIREMENTS

- A. Within 45 days of the start of construction, the Applicant must provide a Habitat Mitigation and Monitoring Plan (HMMP) for the compensatory mitigation to the San Diego Water Board for review and approval. At a minimum, the HMMP shall include the following information:
  - A description of the physical conditions of the restoration site, including water resources and habitat types, and a map that identifies the location of the site;
  - A plan for the preparation of the habitat restoration site, including the removal of nonnative plant species, non-wetland/riparian plant species, and grading;
  - 3. A local California native plant palette;
  - 4. A planting plan, including monitoring and maintenance measures and a timeline;
  - 5. An irrigation plan;
  - Procedures to ensure that nonnative plants are not introduced or allowed to sustain within the restoration site and a nonnative plant removal plan; and
  - Success criteria with contingency measures.
- B. The Applicant must submit Geographic Information System (GIS) shape files of the impact and mitigation sites within 30 days of project impacts and the mitigation sites within 30 days of mitigation installation. All impact and mitigation sites shape files must be polygons. Two GPS readings (points) must be taken on each line of the polygon and the polygon must have a minimum of 10 points. GIS metadata must also be submitted.

- C. The Applicant must submit annual progress reports describing status of compliance with all requirements of this Certification to the San Diego Water Board prior to **January 1** of each year following the issuance of this Certification until the project has reached completion. The Applicant must submit a Final Project Annual Report to the San Diego Water Board prior to **January 1** following completion of the project. The reports must include the following:
  - Date of construction initiation.
  - 2. Date of construction completion.
  - Status of BMPs for the project.
  - 4. Final Project Report: Photo documentation of implemented post-construction BMPs. Photo documentation must be conducted in accordance with guidelines posted at <a href="http://www.waterboards.ca.gov/sandiego/water issues/programs/401">http://www.waterboards.ca.gov/sandiego/water issues/programs/401</a> <a href="mailto:certification/docs/StreamPhotoDocSOP.pdf">certification/docs/StreamPhotoDocSOP.pdf</a>. In addition, photo documentation must include Global Positioning System (GPS) coordinates for each of the photo points referenced.
- D. Mitigation monitoring reports must be submitted annually until mitigation has been deemed successful. Annual monitoring reports must be submitted prior to **January 1** of each year. Monitoring reports must include, but not be limited to, the following:
  - Names, qualifications, and affiliations of the persons contributing to the report;
  - Date of initiation of mitigation installation and date mitigation installation was completed.
  - 3. Mitigation as-builts, including topography maps and planting locations.
  - Tables presenting the raw data collected in the field as well as analyses of the physical and biological data;
  - 5. Topographic complexity characteristics at each mitigation site;
  - 6. Upstream and downstream habitat and hydrologic connectivity;
  - 7. Source of hydrology;
  - 8. Width of native vegetation buffer around the entire mitigation site;
  - Qualitative and quantitative comparisons of current mitigation conditions with preconstruction conditions and previous mitigation monitoring results; and

- 10. Stream photo documentation, including all areas of permanent and temporary impact, prior to and after project construction, and mitigation sites, including all areas of permanent and temporary impact, prior to and after project construction. Photo documentation must be conducted in accordance with guidelines posted at <a href="http://www.waterboards.ca.gov/sandiego/water-issues/programs/401 certification/docs/StreamPhotoDocSOP.pdf">http://www.waterboards.ca.gov/sandiego/water-issues/programs/401 certification/docs/StreamPhotoDocSOP.pdf</a>. In addition, photo documentation must include Geographic Positioning System (GPS) coordinates for each of the photo points referenced.
- E. The submittal of information under this Certification is required pursuant to CWC section 13267 and 13283. Civil liability may be administratively imposed by the San Diego Water Board for failure to furnish requested information pursuant to CWC section 13268 or 13385.
- F. All reports and information submitted to the San Diego Water Board must be submitted in both hardcopy and electronic format. The preferred electronic format for each report submission is one file in PDF format that is also Optical Character Recognition (OCR) capable.
- G. All applications, reports, or information submitted to the San Diego Water Board must be signed and certified as follows:
  - For a corporation, by a responsible corporate officer of at least the level of vice president.
  - 2. For a partnership or sole proprietorship, by a general partner or proprietor, respectively.
  - 3. For a municipality, or a state, federal, or other public agency, by either a principal executive officer or ranking elected official.
  - 4. A duly authorized representative may sign applications, reports, or information if:
    - a. The authorization is made in writing by a person described above.
    - The authorization specifies either an individual or position having responsibility for the overall operation of the regulated activity.
    - The written authorization is submitted to the San Diego Water Board Executive Officer.
- H. All applications, reports, or information submitted to the San Diego Water Board must be signed and certified as follows:

"I certify under penalty of law that I have personally examined and am familiar with the information submitted in this document and all attachments and that, based on my inquiry of those individuals immediately responsible for obtaining the information, I believe that the information is true, accurate, and complete. I am aware that there are significant penalties for submitting false information, including the possibility of fine and imprisonment."

 The Applicant must submit reports required under this Certification, or other information required by the San Diego Water Board, to:

Executive Officer
California Regional Water Quality Control Board
San Diego Region
Attn: 401 Certification; Project No. 10C-038
9174 Sky Park Court, Suite 100
San Diego, California 92123

#### IX. CEQA FINDINGS

- A. City of Laguna Woods is the lead agency under the California Environmental Quality Act (Public Resources Code section 21000, et seq., (CEQA)), and filed a Notice of Determination for the Negative Declaration titled ND12-02 Aliso Creek on APN 621-101-05, State Clearing House No. 2012109016, October 11, 2012.
- B. The San Diego Water Board has reviewed the lead agency's Negative Declaration and finds that the project as proposed will not have a significant effect on the environment if compensatory mitigation is accomplished as conditioned in this Certification.

#### X. PUBLIC NOTIFICATION OF PROJECT APPLICATION

A. On May 11, 2012, receipt of the project application was posted on the San Diego Water Board web site to serve as appropriate notification to the public. No public comments were received.

#### XI. SAN DIEGO WATER BOARD CONTACT PERSON

Darren Bradford, Environmental Scientist California Regional Water Quality Control Board, San Diego Region 9174 Sky Park Court, Suite 100 San Diego, CA 92123 Telephone: 858-637-7137

Email: DBradford@waterboards.ca.gov

#### XII. WATER QUALITY CERTIFICATION

I hereby certify that the proposed discharge from the Aliso Creek Trail Repair Project (Certification Project No. 12C-038) will comply with the applicable provisions of sections 301 ("Effluent Limitations"), 302 ("Water Quality Related Effluent Limitations"), 303 ("Water Quality Standards and Implementation Plans"), 306 ("National Standards of Performance"), and 307 ("Toxic and Pretreatment Effluent Standards") of the Clean Water Act. This discharge is also regulated under State Water Board Order No. 2003-0017-DWQ, "Statewide General Waste Discharge Requirements for Dredged or Fill Discharges that have Received State Water Quality Certification (General WDRs)," which requires compliance with all conditions of this Water Quality Certification. Please note that enrollment under Order No. 2003-017-DWQ is conditional and, should new information come to our attention that indicates a water quality problem, the San Diego Water Board may issue individual waste discharge requirements at that time.

Except insofar as may be modified by any preceding conditions, all Certification actions are contingent on (a) the discharge being limited to, and all proposed mitigation being completed in strict compliance with, the applicants' project description and/or the description on the attached Project Information Sheet, and (b) on compliance with all applicable requirements of the Water Quality Control Plan for the San Diego Basin Region (9) (Basin Plan).

I, David W. Gibson, Executive Officer, do hereby certify the forgoing is a full, true, and correct copy of Certification No. 12C-038 issued on December 10, 2012.

DAVID W. GIBSON

**Executive Officer** 

San Diego Water Board

12/10/12

b.

Attachments:

- 1. Project Information
- 2. Distribution List
- 3. Location Maps
- 4. Project Site Plans
- 5. Mitigation Map

### ATTACHMENT 1 PROJECT INFORMATION

Applicant:

Mr. Lloyd Foster (Agent)

Golden Rain Foundation of Laguna Hills (Applicant)

P.O. Box 2220

Laguna Hills, CA 92654 Telephone: 949-597-4617 Email: tim.huval@pcm-inc.org

Applicant

RBF Consulting

Representatives:

Attention: Richard Beck 14725 Irvine Parkway Irvine, CA 92618-2027 Telephone: 949-855-3687 Email: rbeck@rbf.com

**Project Name:** 

Aliso Creek Trail Repair Project

Project Location:

The proposed project is located within Laguna Woods Village along Aliso Creek, upstream of Avenida Sevilla Road crossing in the City of Laguna Woods, Orange County, California. The project center reading is located at latitude 33.60007 and

longitude -117.70750.

Type of Project:

Pedestrian bridge and service road reconstruction.

**Project Description:** 

The Aliso Creek Trail Repair Project (Project) consists of relocating and replacing an existing seasonal pedestrian bridge that spanned the low flow channel within Aliso Creek. The seasonal pedestrian bridge was damaged in a recent storm event. The bridge will be replaced with a double 3-foot high by 12-foot wide reinforced concrete box (RCB) supported by wing walls. The RCB crossing has been designed so that a storm event greater than a one-year storm event will overtop the crossing. The creek slopes and bridge undercrossing will be stabilized with ¼ ton rip rap. A 7-foot wide by 325-foot long concrete walkway will join the existing concrete walkway approximately 100 feet north and 80 feet south of the bridge.

An ADA ramp and railing will be constructed north of the bridge due to the steep grade.

In addition to the seasonal pedestrian bridge, an approximately 140 foot reach of asphalt concrete (AC) service road adjacent to Aliso Creek was damaged in a recent storm event. The road will be repaired to the width (16-feet wide) that previously existed. Ungrouted rock riprap (1/4 ton) will be placed adjacent to the road along the streambanks extending 3 feet below the invert elevation (bottom) of the creek. A 2-foot by 2-foot section of riprap embankment will be grouted where an existing pipe discharges into the creek. Riprap along the banks will be buried with native soil, re-contoured to a 4:1 slope and vegetated with native riparian species. Riprap will not be visible once the willows grow during the first season. No loss of surface water or low flow channel area shall occur.

Federal

Agency/Permit:

U.S. Army Corps of Engineers §404, Individual Permit,

Mr. Jason Lambert.

Other Required

Regulatory Approvals:

California Department of Fish and Game (CDFG) § 1602

Streambed Alteration Agreement, Mr. Kevin Hupf.

California

Environmental Quality Act (CEQA) Compliance: Negative Declaration, ND12-02 Aliso Creek Pedestrian Bridge and Service Road Reconstruction, City of Laguna Woods, State Clearing House No. 2012109016, October 11, 2012.

Receiving Waters:

Aliso Creek. San Juan hydrologic unit, Laguna hydrologic

area, Aliso hydrologic sub area.

Impacted Wetlands of the United States and

State:

Permanent -

Wetlands None

Streambed 0.06-acre, 280-linear feet

Temporary -

Wetlands None

Streambed 0.04-acre, 280-linear feet

Dredge Volume:

None

Related Projects Implemented/to be Implemented by the Applicant(s):

None

Compensatory Mitigation: Compensatory mitigation must include on-site establishment of a minimum of 0.026-acre (280 linear feet) of streambed, establishment of 0.075 acre (280 linear feet) of riparian habitat along the newly constructed streambanks, and enhancement of 0.048-acre of existing streambed through the establishment of native riparian habitat. All mitigation sites and their buffers will be conserved and maintained in perpetuity. This provides a ratio of 2.48:1 (area mitigated:area impacted) for permanent impacts and a 1:1 ratio for temporary impacts.

Best Management Practices (BMPs): BMPs must include, but not be limited to:

- · Silt fencing.
- Fiber rolls.
- Gravel bag berms.
- Erosion control stabilizing emulsion.
- Spill prevention and control.

Public Notice:

On May 11, 2012, receipt of the project application was posted on the San Diego Water Board web site to serve as appropriate notification to the public. No public comments were received.

Fees:

Total Due: \$0.00

Paid: \$3,831.0 (Check No. 111213) Paid: \$2,399.00 (Check No. 196432)

CIWQS:

Regulatory Measure ID: 385073

Place ID: 781251

Party ID: 533801 Person ID: 533802

WDID 900002461

### ATTACHMENT 2 DISTRIBUTION LIST

Mr. Jason Lambert U.S. Army Corps of Engineers Regulatory Branch Jason.p.lambert@usace.army.mil

Mr. Kevin Hupf California Department of Fish and Game khupf@dfg.ca.gov

U.S. EPA, OWOW, Region 9 75 Hawthorne St., San Francisco, CA 94105 R9-WTR8-Mailbox@epa.gov

State Water Resources Control Board
Division of Water Quality
401 Water Quality Certification and Wetlands Unit
P.O. Box 100
Sacramento, CA 95812-0100
Stateboard401@waterboards.ca.gov

Richard Beck RBF Consulting rbeck@rbf.com Golden Rain Foundation of Laguna Hills Aliso Creek Trail Repair Project Certification No. 12C-038

December 10, 2012

ATTACHMENT 3
PROJECT LOCATION









ALISO CREEK AT LAGUNA VILLAGE TRAIL REPAIR

Regional Vicinity







ALISO CREEK AT LAGUNA VILLAGE TRAIL REPAIR

**Site Vicinity** 

Golden Rain Foundation of Laguna Hills Aliso Creek Trail Repair Project Certification No. 12C-038

December 10, 2012

ATTACHMENT 4
SITE MAP



ALISO CREEK - UPSTREAM OF AVENIDA SEVILLA

**JULY 2012** 

EMERGENCY SERVICE ROAD RESTORATION

PEDESTRIAN BRIDGE REPLACEMENT

THE CITY OF LAGUNA WOODS

CONSTRUCTION PLANS

# VICINITY MAP

# **GRADING NOTES**

In City of Loques Weeds Grading and Econotists Color.
The Country of Country Microby and Econopsisal Standard Disordings Standard Standard Disording Family
The Unitern Building Color That is executivation (Steen Book).

All commits physicisms that come in contact with the on-with sale shall be constru-lipe 5 at (5) and comment unless deserted encouragely by addition-content lasts consulted by the personnel engineer and reported in the profittional sets report.

The well base exciton abull be composted to a minimum of SSX of mostrum density. Mostrum and field density to be determined in accordance with ASTN D1557—91 Modified.

test cost" (jusht bloder) shall be applied between parament injure, and an existing meant to be reserviced at a rate of 0.10 gal/hep.of. the face cost shall be a type 20 cost

TITLE SHEET

PLAN INDEX

**LOCATION MAP** 

KEY MAP

RIDGE PLAN

memoral Statistic returnsmeakulisms abod to automitted to the City for approval prive to autom or Grouph system resease. The recommensations automitted by the optimizational oldiness abod to become on "Y value analysis of the after authopics hashe and crieffs, belows proved by the City of Largouse Resolut. All responsed stangers and the boards in a relation IT 2. (2.0) For provide areasy) and a millioner IT. of 2.0.3 (for threader steps) and abod to supplied to exercisions with the Country of Sepany EUA, for all resources (2.0) instances.

PAVING NOTES

GRADING NOTES CONT.

Coard sale must go to a lagor dump alto or be a parmitted alto approved by the City Greatry Engineer.

of exhaus, berdigs, and other finished purhoss shall be finished to with two buts of the threshold. "emission is required from the adjound property sensor attenues sort is proposed stress the property day.

4, mak ar construction instead that may be inputed or drapped within the public of very during the transportation of each instead or explained; associated with the shall be steamed or removed staffy and on deemed measurery by the grading.

EROSION CONTROL NOTES

sponskie person)

SLOPE PROTECTION EXTENSION (OPTIONAL)

DETAILS RCB DETAILS

ROSION CONTROL PLAN

ACCESS ROAD AND CROSS SECTIONS SERVICE ROAD PLAN

949-412-4467 (34-ht, phone na.) ndershiped chill englisse sell rankes arration control work

- old requirements conflict on any subject mother, the City Engineer entative will delermine which special requirement and/or code will
- The permittee or his open shall neight the inspection Dislaton when the proling opention is ready for each of the following important State to the proposite meeting check list for impossible meeting (finder (648) 329-3741)
- Program. Shan the permittee is ready to begin each, but not less than two days before any clearing or grading is started.

# 1. The Sanch, Sultress Key 2. Over-accordin 1. Out & S 4. Subdists (Sultress)

Nule 403, AF Quality Control Management District, must be Implemented during that to any construction which involves hazardous conditions, the contractor shall disk driate a journal from the Distator of Cosuppliant Softly and Health (DOSI).

ion shall be shooted—using oit—a—lone or on opproved equal or

1. Pre-build 2. Completton of Draken Control

- Fills what he compacted throughout to SGX of the maximum density as determined by ASTM DISST-ST Societies certified by the preferenced angleser.
- Areas to receive IIII shall be properly prepared and approved by the City Digities or his representative and gestechnised engines prior to plocking of III.
- solethy tits shall be approved by the postestivited engineer and City Engineer his representative before any additional title are added.

Of A person shall time every resourcide precoulies to present shalls pollutation matter from being depended upon public resolvence and bestude, for our and firstled it, the present of a portionalis mother from equipment prior to movement on person storage costs which such motherist has been depended. () A person shad not noise or office pollutation metter to exceed 100 principarus per cabics mater when planning on the difference statement quarte and determined as the difference statement quarte and determined amplies codeciant on high values exemples at the property line for a minimum of the inverse codeciant on high values exemples at the property line for a minimum of the inverse.

l person shall take every removable precoulten to rebeliate fugitive dust embasions from reading, secondales, grading, chartely of land and sold waste disposal operations. person and set own or all the statement of highler deal from any brought, after, the control of the house which is the first the presence of auch deal control or deal of the statement of auch deal or control or served the specify do set file architecto server. (One in apply to the discussion and the first reads, "One control of the statement of the control of the statement of t

After a relations, dit all out debit abid to removed then shock berns and leading brains. Any ground steps surface protection measures demograf during a relations abid day to increasingly reported.

udby permits elf net be hausel eithout an approved ensalun control plan. Ensalun nitrol shall be implemented during the natry season (October 53 through April 15). 24 hour goard shall be posted on the alto whenever the depth of water is only device counts two feet.

ment of devices to reduce arraign displays must be aboun on the

I removable protective devices above abull be in piace of the and of each working day han the five-day rule probability forecost exceeds 40 parcent.

shall not be moved or modified efficial the approval of the City inspector.

cools) over the emispericy with shall be coolable of all three deltay the righty section easily millered what the condition on the and stockplated of communit bootlene to their right construction of immyourly declare or to report any demandel emission control mores when right to immigrant.

- taking of ascess material shall be approved by the City Engineer prior to
- All trench bookfile shall be leafed and approved by the afte periodicitod engineer per the Greatest and Europetter Code.
- The exact location of the existence shall be naveyed in the field for the and grain, and the location shall be shown on the As-field place.
- All cut stopes abull be investigated both during and offer grading by an engineering pensigat to determine if any single stability problem which. Shade exception distinct any pensigation for potential geological forestimate or potential geological forestimate, the engineering pensigate shad recommend secessory treatment to the City Digities for approprial.

extraction activities and court only between the Norse of 200 cm., and Dask, marked the Court of the Court of

ens of this rule shall not apply to opticalized speedilens

to approved of profitsy permit, design engineer shall extent drowing on DM reaCAD over the to the CDN, Molecum Intermetion that all he required are: Beautings; Left Lines, Out-Claims, Streen Drowns and Building Footprints.
[949] 309-3741 for designs.

- of composition report and approved from this particulated anglesse shall contain the field tenting performed. The method of shallestly the impliese simplestly, settler cost, notice gaps, or also ying shall be an notice for each test. Sufficient maximum determinations and be performed to write the occurring of the notember desertly used by the field indication.
- institution of Hemometheum (i.e. the covere of cliffing that responsibility, the old employer. The protections applied, the colorisation groups of the facility protect, their distributions and the approved gradity plate, the distributions and the approved gradity plate, the distributions and the approved protection for the colorisation of the c
- The design call despines that provide writes approved that the grading operation is in complicate with the approved plans, appositionalizes and applicates codes of completion of the grading specifies.

The certificity shall coordinate any larse changes or delines with the City of Lagues Woods. They present and appropriate braffic control devices shall be used an needed to miletimize construction colodity interference with utilitie braffic.

controller shall be responsible for lengthy equipment materialised in proper has to present a soot from reducing light transmission from the advant about set by more than 10th light more than 3 reductes per hour, and use has early fast as required by SCAGAD regulation.

lister metten 17-523.5 at the Iwath and Sefety Cels, building and constitution controctors <u>521.100,500,5</u> to obtain a parent from DOSE pelv to commencing construction of treatment exceptions which are the feet deep or desper and into which a person is required to descend

- All ability delegy covers at the project after and continue to function, repeately ability attentions and opposed projects encount and improvy delegate produces must be used only private finitely projective ability to grading projects and to use and it provides object projects and also the grading project. In all deleting states of understand and its brade fibits in any damage dat to provide purplet. In all deleting states of understand positions,
- Phar to that approved, the dealign shill engineer what contify to the City Engineer the number of cubic parts of cut, "It, Import, or seport moved during the grading operation

REVISIONS







CHARLES TODOS NO. ON DAY

CONTROL A SOM ACTO AT IN THAT IS THE MATERIAL MATERIAL PARTY CANAL OF THAT CHARLES MAD LOCAL THAT IN THAT WAS RESOURCED. TOTTOM AS PARTISED BY ME COUNT O' SMARLE

CONTRACTOR SHALL BE RESPONSIBLE FOR OBTAHONS, ALL REQUESTS FEMALS PROFE TO CHAMBINESMENT OF GRADING GYENATIONS.

THE MEDICATION THAT THE GRADMEN CONTINUENTS MOTIFY THE PREVAIL ROWSELS BY CALLING AT LEAST 48 HARRES REPORT CONTINUENTS OF RECEIVED AT LEAST 48 HARRES REPORT CONTINUENTS OF RECEIVE AND ARREST THAT THE GRADE THAT THE CONTINUENT TO THE COTY OF LOUGHA MOCOCOLINGY WITH THE COTY OF LOUGHA MOCOCINE CONTINUENTS OF THE COTY OF LOUGHA MOCOCINE AND ARREST AND ARREST OF THE COTY OF LOUGHAMMENTS.

RELOCATION OF REMOVAL OF ANY EXISTING UTILITIES SHALL BE PERFORMED BY THE RESPECTIVE UTILITY OFMERS, AT THE EXPENSE OF THE OTHY OF LAGANA WOOD HE CHRISTICS AND CONTROL OF ANY INSCRIPTIONS UNTIL STANCES OF ANY INSCRIPTION OF ANY INSC

PRIVATE ENGINEERS NOTICE TO CONTRACTOR(S)

THE COMPLIANCE WE

DUDON'S DON THADDLY

N/A

HE GRADING CONTRACTOR SHALL SATISTY HINSELF AS TO THE GRADING HANTEY AS SHOWN ON THES PLAN AS PART OF HIS BID.

DEVAILED THE WAY CHARLE AS CAN.

OF FORM DELY/FORMOUS NO THE TANK OF THE TANK

THE ACREAGE THE ACRES

CITY OF LAGUNA WOODS TITLE SHEET

This set of gloss is questionally must be legal on the job of oil limes and its jumpful to make any designs or distribution of some which contains a distribution of some which is the contained from the Oily of Lapson Books Community Considerated Computers. The attempts of the job on a specification 2014, 1917 in And to jumpful or he are disposed of the adoption of any provisions of oily Oily Confederate or State Lake.

OTY OF LABOUR MODES

ACCEQUITO PREVENTION NOTE:

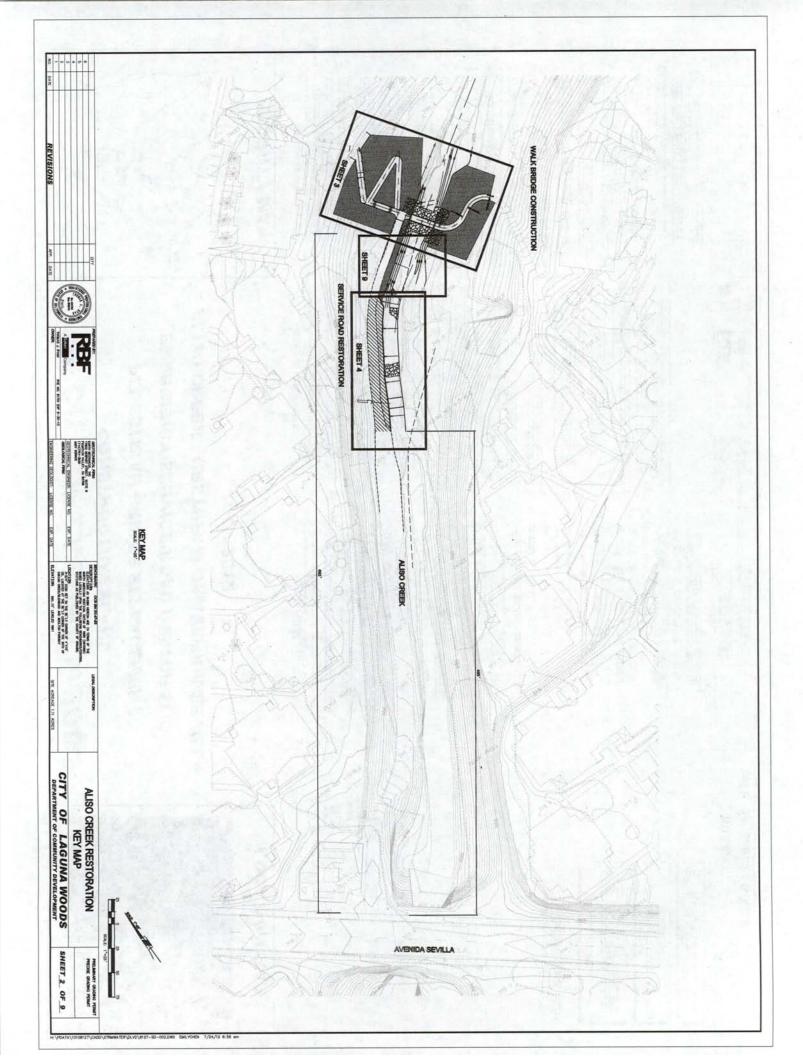
LIMING RACING OFFICIALS NO PROF TO CONTRACTION OF
PERMANENT DEMANDE STRUCTURES, THE CONTRACTION MEL PROVINCE
TRAPPORATY DEMANDE STRUCTURES AND CONTRACT TO PRECENT
WATER PROM POSSORY.

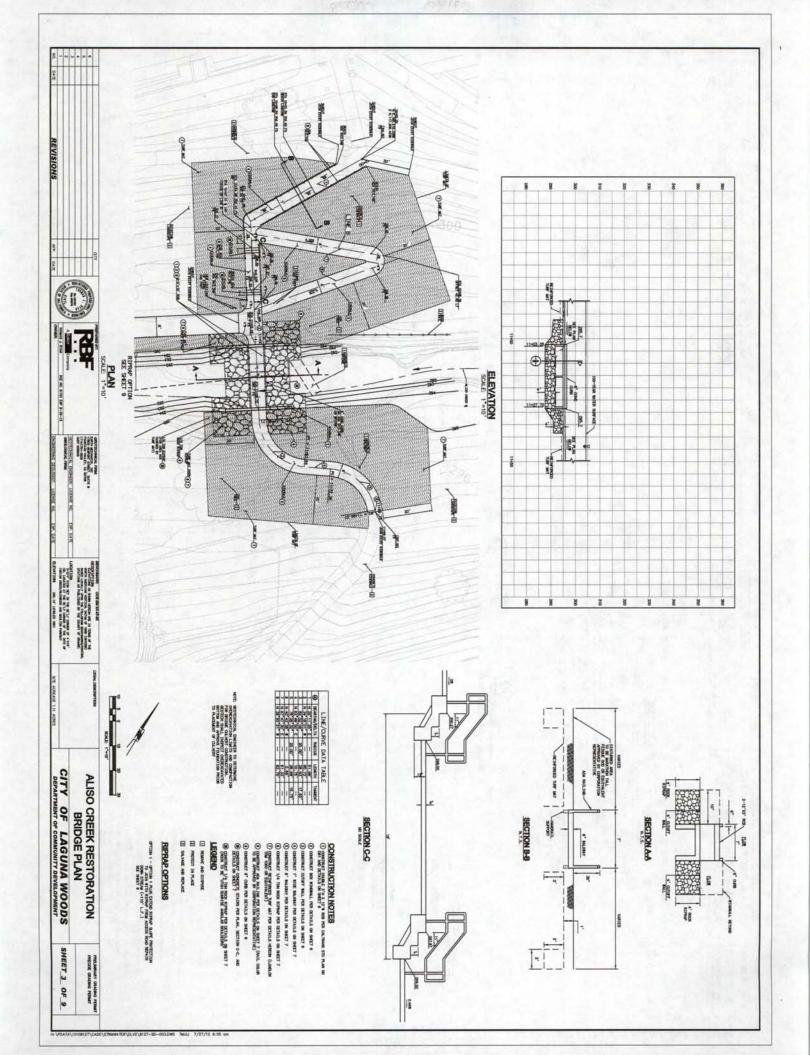
APRICATE ACTOR ACT

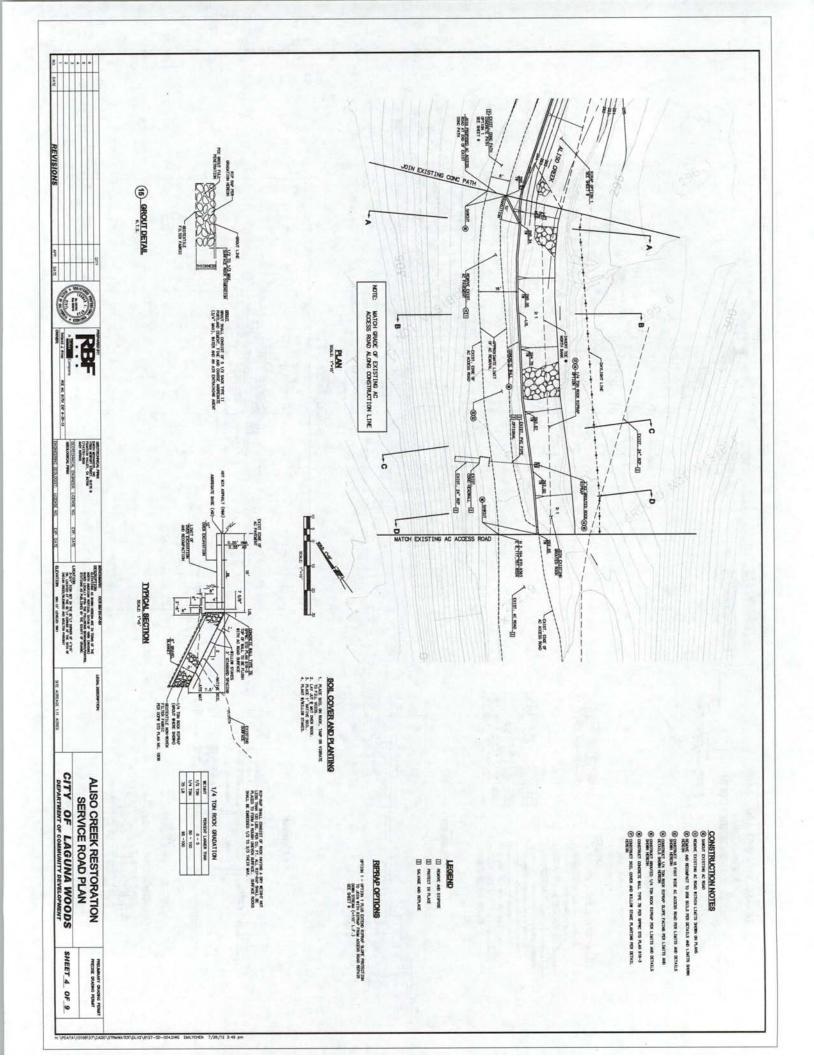
the next sale of the factors of the control of the

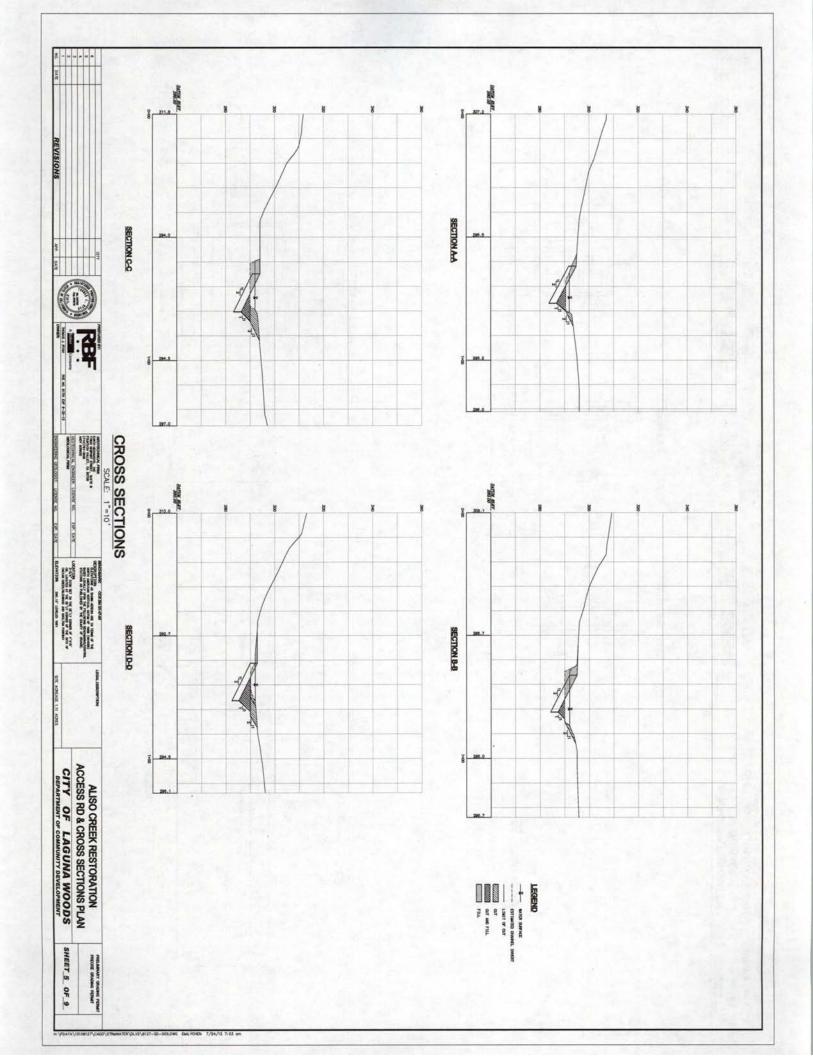
ACTIONS OF COMPANY CAST CALLES NOW ORIGINAM THEN MEXICAL DISTRIBUTIONS OF THE THE SHOPE OF THE STATE OF THE SHOPE OF THE STATE OF THE SHOPE OF THE STATE OF THE SHOPE OF THE S

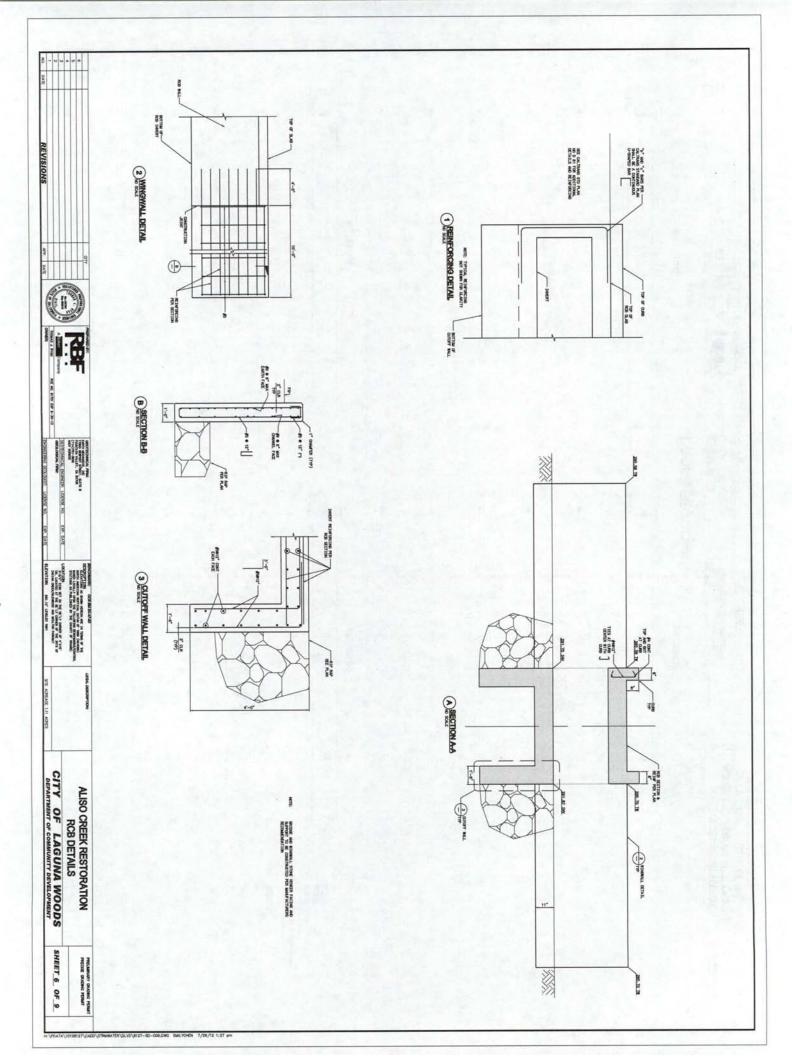
SHEET 1 OF 9

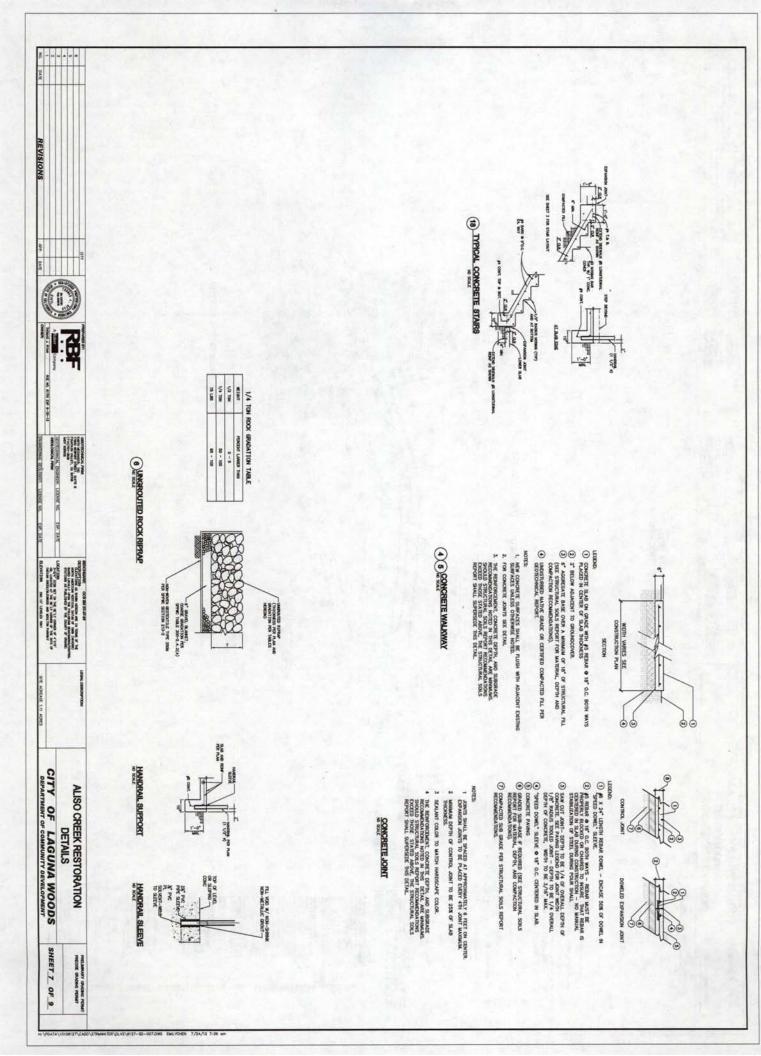


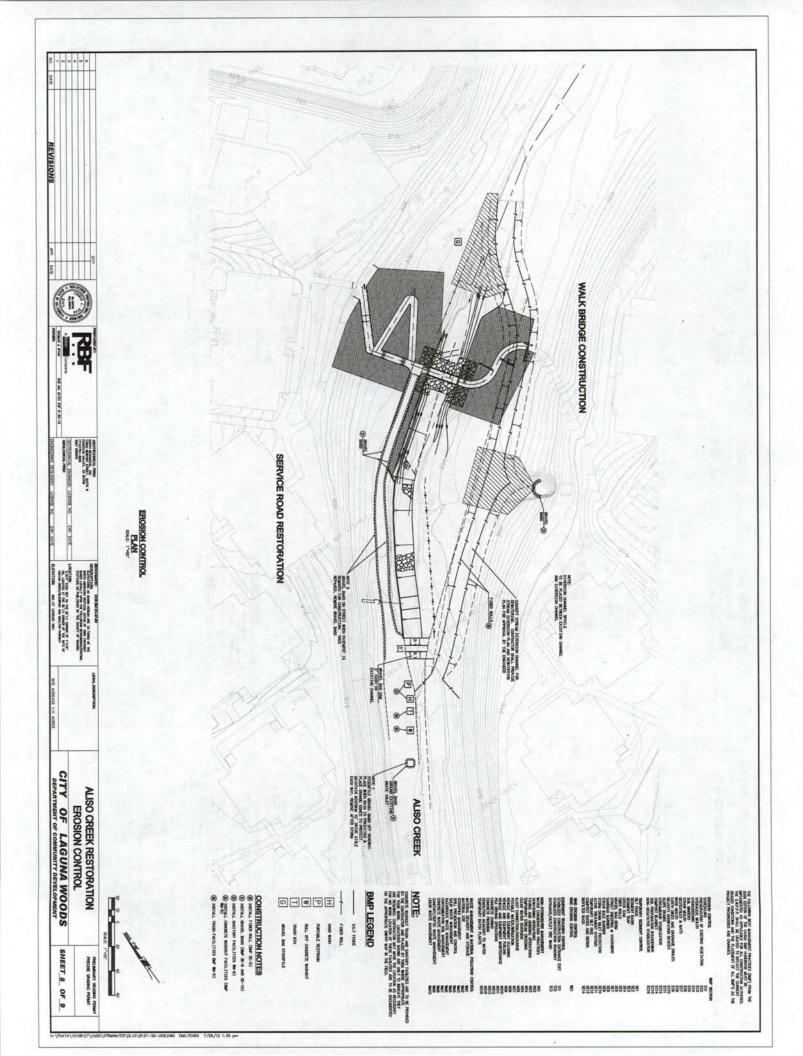


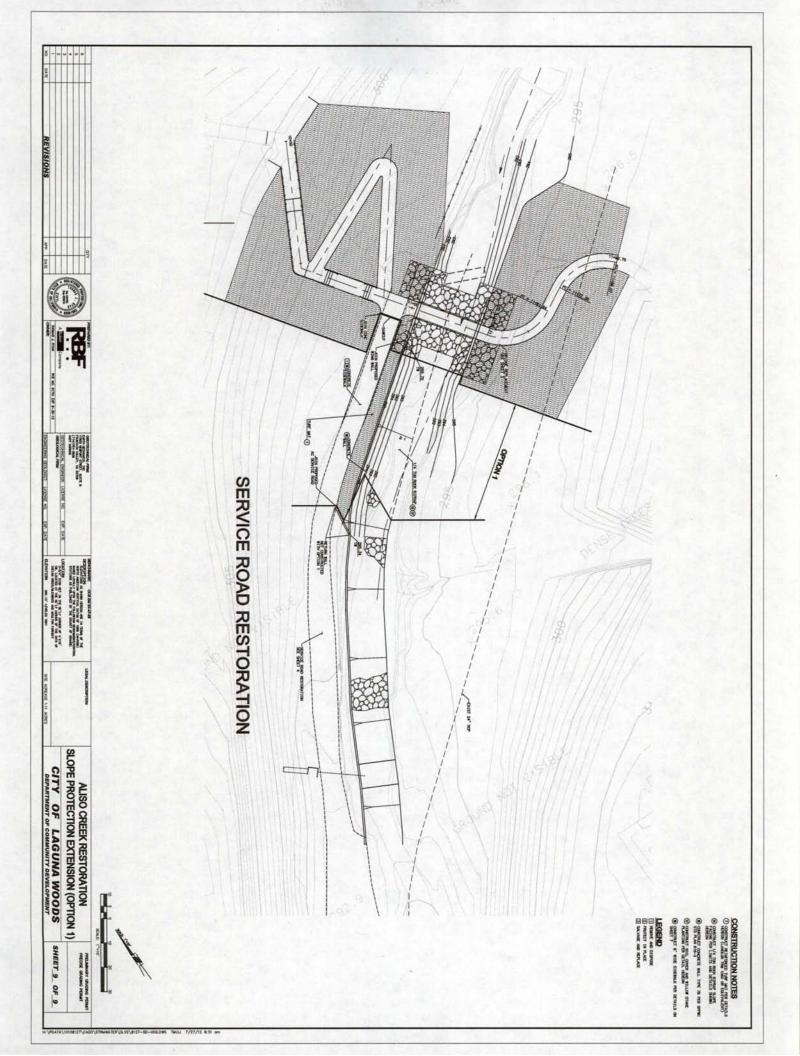













# ATTACHMENT 5 MITIGATION MAP







ALISO CREEK TRAIL REPAIR PROJECT HABITAT MITIGATION AND MONITORING PLAN

Conceptual Planting Layout