# CALIFORNIA REGIONAL WATER QUALITY CONTROL BOARD SAN DIEGO REGION

2375 Northside Drive, Suite.100, San Diego, CA 92108 Phone (619) 516-1990 • Fax (619) 516-1994 http://www.waterboards.ca.gov/sandiego/

Amendment No. 1 to Clean Water Act Section 401 Water Quality Certification No. R9-2016-0199

PROJECT: Benton Road French Valley Project

Certification Number R9-2016-0199

APPLICANT: Canadian Pacific Land, LLC; and

Strack Farms Land, LLC

3161 Michelson Drive, Suite 425

Irvine, CA 92612

Reg. Meas. ID: 409314 Place ID: 828367 Party ID: 559428 Person ID: 559432

WDID: 9000003104

On February 9, 2017, Clean Water Act Section 401 Water Quality Certification No. R9-2016-0199 (Certification) was issued to Canadian Pacific Land, LLC and Strack Farms (Applicant) for the Benton Road French Valley Project (Project).

By letter dated November 9, 2017, L&L Environmental, Inc., on behalf of the Applicant, requested the Certification be amended to allow more time to complete a draft preservation mechanism that will protect the mitigation areas.

Based on the Applicant's request, the California Regional Water Quality Control Board, San Diego Region (San Diego Water Board) is amending the Certification to allow more time to complete a draft preservation mechanism. Except as modified or superseded by the Certification modifications set forth below, all of the findings, provisions and other requirements of Certification No. R9-2016-0199 remain in full force and effect. The following changes are made to Certification No. R9-2016-0199 and are shown in underline/strikeout format to indicate added and removed language:

## Page 3, GENERAL CONDITION V.1 is modified as follows:

Mitigation Site(s) Preservation Mechanism. Within 90 days from the issuance of this Certification start of Project construction, the Applicant must provide the San Diego Water Board with a draft preservation mechanism (e.g. deed restriction, conservation easement, etc.) that will protect all mitigation areas and their buffers in perpetuity. Within one year of the start of Project construction, the Applicant must submit proof of a completed final preservation mechanism that will protect all mitigation areas and their buffers in perpetuity. The conservation easement, deed restriction, or other legal limitation on the mitigation properties must be adequate to demonstrate that the sites will be maintained without future development or encroachment on the sites which could otherwise reduce the functions and values of the sites for the variety of beneficial uses of waters of the United States and/ or State that it supports. The legal

Canadian Pacific Land, LLC and Strack Farms Benton Road French Valley Certification No. R9-2016-0199

February 9, 2017 Amended on January 4, 2018

limitation must prohibit, without exception, all residential, commercial, industrial, institutional, and transportation development, and any other infrastructure development that would not maintain or enhance the wetland and streambed functions and values of the sites. The preservation mechanism must clearly prohibit activities that would result in soil disturbance or vegetation removal, other than the removal of non-native vegetation. Other infrastructure development to be prohibited includes, but is not limited to, additional utility lines, maintenance roads, and areas of maintained landscaping for recreation.

**Notification:** Any person aggrieved by this action of the San Diego Water Board may petition the State Water Resources Control Board (State Water Board) to review the action in accordance with the California Code of Regulations, title 23, sections 3867 and following. The State Water Board must receive the petition by 5:00 p.m., 30 days after the date of this Certification Amendment. Copies of the law and regulations applicable to filing petitions may be found on the Internet at:

http://www.waterboards.ca.gov/public notices/petitions/water quality or will be provided upon request.

I, David W. Gibson, Executive Officer, do hereby certify the forgoing is a full, true, and correct copy of Amendment No. 1 to Certification No. R9-2016-0199 issued on January 4, 2018.

DAVID W. GIBSON

**Executive Officer** 

San Diego Water Board

# CALIFORNIA REGIONAL WATER QUALITY CONTROL BOARD SAN DIEGO REGION

2375 Northside Drive, Suite.100, San Diego, CA 92108 Phone (619) 516-1990 • Fax (619) 516-1994 http://www.waterboards.ca.gov/sandiego/

Clean Water Act Section 401 Water Quality Certification and Waste Discharge Requirements for Discharge of Dredged and/or Fill Materials

**PROJECT:** Benton Road French Valley

**Certification Number R9-2016-0199** 

WDID: 9000003104

APPLICANT: Canadian Pacific Land, LLC; and

Strack Farms Land, LLC

3161 Michelson Drive, Suite 425

**Irvine, CA 92612** 

Reg. Meas. ID: 409314 Place ID: 828367 Party ID: 559428 Person ID: 559432

### ACTION:

☐ Order for Low Impact Certification	☐ Order for Denial of Certification
☑ Order for Technically-conditioned Certification	☐ Enrollment in Isolated Waters Order No. 2004-004-DWQ
☑ Enrollment in SWRCB GWDR Order No. 2003-017-DWQ	

### PROJECT DESCRIPTION

An application dated September 7, 2016 was submitted by Canadian Pacific Land, LLC and Strack Farms Land, LLC (hereinafter Applicant), for Water Quality Certification pursuant to section 401 of the Clean Water Act (United States Code (USC) Title 33, section 1341) for the proposed Benton Road French Valley Project (Project). The California Regional Water Quality Control Board, San Diego Region (San Diego Water Board) deemed the application to be complete on January 13, 2017. The Applicant proposes to discharge dredged or fill material to waters of the United States and/or State associated with construction activity at the Project site.

The Project is located within the French Valley area just west of Lake Skinner, Riverside County, California, south of Benton Road, approximately 680 feet west of the intersection of Benton Road and Pourroy Road. The Project center reading is located at latitude 33.58903 and longitude -117.10416. The Applicant has paid all required application fees for this Certification in the amount of \$1,733.00. On an annual basis, the Applicant shall also pay all active discharge fees and post discharge monitoring fees, as appropriate <sup>1</sup>. On January 13,

<sup>&</sup>lt;sup>1</sup> The Applicant shall pay an annual active discharge fee each fiscal year or portion of a fiscal year during which discharges occur until the regional water board or the State Water Resources Control Board (State Water Board) issues a Notice of Completion of Discharges Letter to the discharger. Dischargers shall pay an annual post-discharge monitoring fee each fiscal year or portion of a fiscal year commencing with the first fiscal year following the fiscal year in which the regional water board (footnote continued on next page)

Canadian Pacific Land, LLC; and Strack Farms Land, LLC Benton Road French Valley Certification No. R9-2016-0199 - 2 -

2017, the San Diego Water Board provided public notice of the Project application pursuant to California Code of Regulations, title 23, section 3858 by posting information describing the Project on the San Diego Water Board's web site and providing a period of twenty-one days for public review and comment. No comments were received.

The Applicant proposes construction of 34 single family residences, one basin, one park, and supporting streets and infrastructure on approximately 20.03 acres.

The Project will convert approximately 6.1 acres of pervious ground cover to impervious surfaces. Runoff leaving the developed Project area would be significantly greater in volume, velocity, peak flow rate, and duration than pre-development runoff from the same area without mitigation. Post-construction best management practices (BMPs) to manage and control the effects of these runoff increases will consist of landscaped areas and natural areas, marked inlets, refuse areas, and a bio-retention basin. These BMPs will be designed, constructed, and maintained to meet Riverside County Low Impact Development (LID) Capture Volume and hydromodification treatment requirements.

The Project application includes a description of the design objective, operation, and degree of treatment expected to be attained from equipment, facilities, or activities (including construction and post-construction BMPs) to treat waste and reduce runoff or other effluents which may be discharged. Compliance with the Certification conditions will help ensure that construction and post-construction discharges from the Project will not cause on-site or off-site downstream erosion, damage to downstream properties, or otherwise damage stream habitats in violation of water quality standards in the *Water Quality Control Plan for the San Diego Basin (9)* (Basin Plan).

Project construction will permanently impact 0.102 acre (214 linear feet) of streambed waters of the United States and/or State. The Applicant reports that the Project purpose cannot be practically accomplished in a manner which would avoid or result in less adverse impacts to aquatic resources considering all potential practicable alternatives, such as the potential for alternate available locations, designs, reductions in size, configuration or density.

The Applicant reports that compensatory mitigation for the permanent loss of 0.102 acre (214 linear feet) of jurisdictional waters will be achieved through the establishment of 0.102 acre (214 linear feet) of waters of the United States and/or State and through the purchase of 0.204 acre of vernal pool preservation credits from the Barry Jones Mitigation Bank. All waters of the United States and/or State receiving temporary discharges of fill material will be restored upon removal of the fill. Mitigation for discharges of fill material to waters of the United States and/or State will be completed by the Applicant onsite located in the French hydrologic sub-area (HSA 902.33) at a minimum compensation ratio of 1:1 (area mitigated:area impacted), and at the

Certification No. R9-2016-0199

Barry Jones Mitigation Bank located in the Gertrudis hydrologic sub-area (HSA 902.42) at a minimum conservation ratio of 2:1 (area mitigated: area impacted).

Detailed written specifications and work descriptions for the compensatory mitigation project including, but not limited to, the geographic boundaries of the project, timing, sequence, monitoring, maintenance, ecological success performance standards and provisions for longterm management and protection of the mitigation areas are described in the Habitat Mitigation and Monitoring Plan for the Benton Residential Project, County of Riverside, California (Mitigation Plan), dated December 2016. San Diego Water Board acceptance of the Mitigation Plan applies only to the Project described in this Certification and must not be construed as approval for other current or future projects that are planning to use additional acreage at the site for mitigation. The Mitigation Plan is incorporated in this Certification by reference as if set forth herein. The Mitigation Plan provides for implementation of compensatory mitigation which offsets adverse water quality impacts attributed to the Project in a manner that protects and restores the abundance, types and conditions of aquatic resources and supports their beneficial uses. Implementation of the Mitigation Plan will reduce significant environmental impacts to resources within the San Diego Water Board's purview to a less than significant level. Based on all of these considerations, the Mitigation Plan will adequately compensate for the loss of beneficial uses and habitat within waters of the United States and/or State attributable to the Project.

Additional Project details are provided in Attachments 1 through 4 of this Certification.

## **TABLE OF CONTENTS**

l.	STANDARD CONDITIONS	5
II.	GENERAL CONDITIONS	5
III.	CONSTRUCTION BEST MANAGEMENT PRACTICES	
IV.	POST-CONSTRUCTION BEST MANAGEMENT PRACTICES	10
٧.	PROJECT IMPACTS AND COMPENSATORY MITIGATION	11
VI.	MONITORING AND REPORTING REQUIREMENTS	14
VII.	NOTIFICATION REQUIREMENTS	19
VIII.	CALIFORNIA ENVIRONMENTAL QUALITY ACT COMPLIANCE	21
IX.	SAN DIEGO WATER BOARD CONTACT PERSON	21
Χ.	WATER QUALITY CERTIFICATION	22

## **Attachments:**

- 1. Definitions
- Project Location Maps
   Project Site Plans
   Mitigation Figures

### I. STANDARD CONDITIONS

Pursuant to section 3860 of title 23 of the California Code of Regulations, the following three standard conditions apply to all water quality certification actions:

- A. This Certification action is subject to modification or revocation upon administrative or judicial review, including review and amendment pursuant to section 13330 of the Water Code and chapter 28, article 6 (commencing with title 23, section 3867), of the California Code of Regulations.
- B. This Certification action is not intended and shall not be construed to apply to any discharge from any activity involving a hydroelectric facility and requiring a Federal Energy Regulatory Commission (FERC) license or an amendment to a FERC license unless the pertinent Certification application was filed pursuant to California Code of Regulations title 23, section 3855 subdivision (b), and that application specifically identified that a FERC license or amendment to a FERC license for a hydroelectric facility was being sought.
- C. This Certification action is conditioned upon total payment of any fee required under title 23, chapter 28 (commencing with section 3830) of California Code of Regulations and owed by the applicant.

### II. GENERAL CONDITIONS

- A. **Term of Certification**. Water Quality Certification No. R9-2016-0199 (Certification) shall expire upon a) the expiration or retraction of the Clean Water Act section 404 (33 USC Title 33, section1344) permit issued by the U.S. Army Corps of Engineers for this Project, or b) five (5) years from the date of issuance of this Certification, whichever occurs first.
- B. **Duty to Comply.** The Applicant must comply with all conditions and requirements of this Certification. Any Certification noncompliance constitutes a violation of the Water Code and is grounds for enforcement action or Certification termination, revocation and reissuance, or modification.
- C. General Waste Discharge Requirements. The requirements of this Certification are enforceable through Water Quality Order No. 2003-0017-DWQ, Statewide General Waste Discharge Requirements for Discharges of Dredged or Fill Material that have Received State Water Quality Certification (Water Quality Order No. 2003-0017-DWQ). This provision shall apply irrespective of whether a) the federal permit for which the Certification was obtained is subsequently retracted or is expired, or b) the Certification is expired. Water Quality Order No. 2003-0017-DWQ is accessible at:

http://www.waterboards.ca.gov/water\_issues/programs/cwa401/docs/generalorders/gowdr401regulated\_projects.pdf.

- D. **Project Conformance with Application.** All water quality protection measures and BMPs described in the application and supplemental information for water quality certification are incorporated by reference into this Certification as if fully stated herein. Notwithstanding any more specific conditions in this Certification, the Applicant shall construct, implement and comply with all water quality protection measures and BMPs described in the application and supplemental information. The conditions within this Certification shall supersede conflicting provisions within the application and supplemental information submitted as part of this Certification action.
- E. **Project Conformance with Water Quality Control Plans or Policies**. Notwithstanding any more specific conditions in this Certification, the Project shall be constructed in a manner consistent with the Basin Plan and any other applicable water quality control plans or policies adopted or approved pursuant to the Porter Cologne Water Quality Act (Division 7, commencing with Water Code Section 13000) or section 303 of the Clean Water Act (33 USC section 1313). The Basin Plan is accessible at:

http://www.waterboards.ca.gov/sandiego/water\_issues/programs/basin\_plan/index.shtml

- F. **Project Modification**. The Applicant must submit any changes to the Project, including Project operation, which would have a significant or material effect on the findings, conclusions, or conditions of this Certification, to the San Diego Water Board for prior review and written approval. If the San Diego Water Board is not notified of a significant change to the Project, it will be considered a violation of this Certification.
- G. **Certification Distribution Posting**. During Project construction, the Applicant must maintain a copy of this Certification at the Project site. This Certification must be available at all times to site personnel and agencies. A copy of this Certification shall also be provided to any contractor or subcontractor performing construction work, and the copy shall remain in their possession at the Project site.
- H. **Inspection and Entry**. The Applicant must allow the San Diego Water Board or the State Water Resources Control Board, and/or their authorized representative(s) (including an authorized contractor acting as their representative), upon the presentation of credentials and other documents as may be required under law, to:
  - 1. Enter upon the Project or Compensatory Mitigation site(s) premises where a regulated facility or activity is located or conducted, or where records must be kept under the conditions of this Certification;
  - 2. Have access to and copy, at reasonable times, any records that must be kept under the conditions of this Certification;
  - Inspect, at reasonable times, any facilities, equipment (including monitoring and control equipment), practices, or operations regulated or required under this Certification; and

- 4. Sample or monitor, at reasonable times, for the purposes of assuring Certification compliance, or as otherwise authorized by the Clean Water Act or Water Code, any substances or parameters at any location.
- I. Enforcement Notification. In the event of any violation or threatened violation of the conditions of this Certification, the violation or threatened violation shall be subject to any remedies, penalties, process or sanctions as provided for under State law. For purposes of section 401(d) of the Clean Water Act, the applicability of any State law authorizing remedies, penalties, process or sanctions for the violation or threatened violation constitutes a limitation necessary to assure compliance with the water quality standards and other pertinent requirements incorporated into this Certification.
- J. **Certification Actions**. This Certification may be modified, revoked and reissued, or terminated for cause including but not limited to the following:
  - 1. Violation of any term or condition of this Certification;
  - 2. Monitoring results indicate that continued Project activities could violate water quality objectives or impair the beneficial uses of Warm Springs Creek or its tributaries;
  - 3. Obtaining this Certification by misrepresentation or failure to disclose fully all relevant facts:
  - 4. A change in any condition that requires either a temporary or permanent reduction or elimination of the authorized discharge; and
  - 5. Incorporation of any new or revised water quality standards and implementation plans adopted or approved pursuant to the Porter-Cologne Water Quality Control Act or section 303 of the Clean Water Act.

The filing of a request by the Applicant for modification, revocation and reissuance, or termination, or a notification of planned changes or anticipated noncompliance does not stay any Certification condition.

- K. **Duty to Provide Information**. The Applicant shall furnish to the San Diego Water Board, within a reasonable time, any information which the San Diego Water Board may request to determine whether cause exists for modifying, revoking and reissuing, or terminating this Certification or to determine compliance with this Certification.
- L. **Property Rights**. This Certification does not convey any property rights of any sort, or any exclusive privilege.
- M. **Petitions**. Any person aggrieved by this action of the San Diego Water Board may petition the State Water Resources Control Board (State Water Board) to review the action in accordance with the California Code of Regulations, title 23, sections 3867 and following. The State Water Board must receive the petition by 5:00 p.m., 30 days after the date of this Certification. Copies of the law and regulations applicable to filing

petitions may be found on the Internet at: <a href="http://www.waterboards.ca.gov/public\_notices/petitions/water\_quality">http://www.waterboards.ca.gov/public\_notices/petitions/water\_quality</a> or will be provided upon request.

### III. CONSTRUCTION BEST MANAGEMENT PRACTICES

- A. **Approvals to Commence Construction**. The Applicant shall not commence Project construction until all necessary federal, State, and local approvals are obtained.
- B. **Personnel Education.** Prior to the start of the Project, and annually thereafter, the Applicant must educate all personnel on the requirements in this Certification, pollution prevention measures, spill response measures, and BMP implementation and maintenance measures.
- C. **Spill Containment Materials.** The Applicant must, at all times, maintain appropriate types and sufficient quantities of materials on-site to contain any spill or inadvertent release of materials that may cause a condition of pollution or nuisance if the materials reach waters of the United States and/or State.
- D. General Construction Storm Water Permit. Prior to start of Project construction, the Applicant must, as applicable, obtain coverage under, and comply with, the requirements of State Water Resources Control Board Water Quality Order No. 2009-0009-DWQ, the General Permit for Storm Water Discharges Associated with Construction and Land Disturbance Activity, (General Construction Storm Water Permit) and any reissuance. If Project construction activities do not require coverage under the General Construction Storm Water Permit, the Applicant must develop and implement a runoff management plan (or equivalent construction BMP plan) to prevent the discharge of sediment and other pollutants during construction activities.
- E. Waste Management. The Applicant must properly manage, store, treat, and dispose of wastes in accordance with applicable federal, state, and local laws and regulations. Waste management shall be implemented to avoid or minimize exposure of wastes to precipitation or storm water runoff. The storage, handling, treatment, or disposal of waste shall not create conditions of pollution, contamination or nuisance as defined in Water Code section 13050. Upon Project completion, all Project generated debris, building materials, excess material, waste, and trash shall be removed from the Project site(s) for disposal at an authorized landfill or other disposal site in compliance with federal, state and local laws and regulations.
- F. **Waste Management**. Except for a discharge permitted under this Certification, the dumping, deposition, or discharge of trash, rubbish, unset cement or asphalt, concrete, grout, damaged concrete or asphalt, concrete or asphalt spoils, wash water, organic or earthen material, steel, sawdust or other construction debris waste from Project activities directly into waters of the United States and or State, or adjacent to such waters in any manner which may permit its being transported into the waters, is prohibited.

- G. Downstream Erosion. Discharges of concentrated flow during construction or after Project completion must not cause downstream erosion or damage to properties or stream habitat.
- H. Construction Equipment. All equipment must be washed prior to transport to the Project site and must be free of sediment, debris, and foreign matter. All equipment used in direct contact with surface water shall be steam cleaned prior to use. All equipment using gas, oil, hydraulic fluid, or other petroleum products shall be inspected for leaks prior to use and shall be monitored for leakage. Stationary equipment (e.g., motors, pumps, generator, etc.) shall be positioned over drip pans or other types of containment.
- I. Process Water. Water containing mud, silt, or other pollutants from equipment washing or other activities, must not be discharged to waters of the United States and/or State or placed in locations that may be subjected to storm water runoff flows. Pollutants discharged to areas within a stream diversion must be removed at the end of each work day or sooner if rain is predicted.
- J. Surface Water Diversion. All surface waters, including ponded waters, must be diverted away from areas of active grading, construction, excavation, vegetation removal, and/or any other activity which may result in a discharge to the receiving water. Diversion activities must not result in the degradation of beneficial uses or exceedance of the receiving water quality objectives. Any temporary dam or other artificial obstruction constructed must only be built from materials such as clean gravel which will cause little or no siltation. Normal flows must be restored to the affected stream immediately upon completion of work at that location.
- K. Re-vegetation and Stabilization. All areas that have 14 or more days of inactivity must be stabilized within 14 days of the last activity. The Applicant shall implement and maintain BMPs to prevent erosion of the rough graded areas. After completion of grading, all areas must be re-vegetated with native species appropriate for the area. The re-vegetation palette must not contain any plants listed on the California Invasive Plant Council Invasive Plant Inventory, which can be accessed at <a href="http://www.cal-ipc.org/ip/inventory/">http://www.cal-ipc.org/ip/inventory/</a>.
- L. Hazardous Materials. Except as authorized by this Certification, substances hazardous to aquatic life including, but not limited to, petroleum products, unused cement/concrete, asphalt, and coating materials, must be prevented from contaminating the soil and/or entering waters of the United States and/or State. BMPs must be implemented to prevent such discharges during each Project activity involving hazardous materials.
- M. **Vegetation Removal.** Removal of vegetation must occur by hand, mechanically, or through application of United States Environmental Protection Agency (USEPA) approved herbicides deployed using applicable BMPs to minimize adverse effects to beneficial uses of waters of the United States and/or State. Discharges related to the application of aquatic pesticides within waters of the United States must be done in

Canadian Pacific Land, LLC; and Strack Farms Land, LLC Benton Road French Valley Certification No. R9-2016-0199

compliance with State Water Resources Control Board Water Quality Order No. 2004-0009-DWQ, the *Statewide General National Pollution Discharge Elimination System Permit for the Discharge of Aquatic Weed Control in Waters of the United States,* and any subsequent reissuance as applicable.

- N. **Limits of Disturbance.** The Applicant shall clearly define the limits of Project disturbance to waters of the United States and/or State using highly visible markers such as flag markers, construction fencing, or silt barriers prior to commencement of Project construction activities within those areas.
- O. On-site Qualified Biologist. The Applicant shall designate an on-site qualified biologist to monitor Project construction activities within or adjacent to waters of the United States and/or State to ensure compliance with the Certification requirements. The biologist shall be given the authority to stop all work on-site if a violation of this Certification occurs or has the potential to occur. Records and field notes of the biologist's activities shall be kept on-site and made available for review upon request by the San Diego Water Board.
- P. **Beneficial Use Protection**. The Applicant must take all necessary measures to protect the beneficial uses of waters of Warm Springs Creek or its tributaries. This Certification requires compliance with all applicable requirements of the Basin Plan. If at any time, an unauthorized discharge to surface waters (including rivers or streams) occurs or monitoring indicates that the Project is violating, or threatens to violate, water quality objectives, the associated Project activities shall cease immediately and the San Diego Water Board shall be notified in accordance with Notification Requirement VII.A of this Certification. Associated Project activities may not resume without approval from the San Diego Water Board.
- Q. **Groundwater Dewatering.** If groundwater dewatering is required for the Project, the Applicant shall enroll in and comply with the requirements of San Diego Water Board Order No. R9-2015-0013 NPDES No. CAG919003, *General Waste Discharge Requirements For Groundwater Extraction Discharges to Surface Waters within the San Diego Region* or its successor permit.

### IV. POST-CONSTRUCTION BEST MANAGEMENT PRACTICES

- A. **Post-Construction Discharges.** The Applicant shall not allow post-construction discharges from the Project site to cause or contribute to on-site or off-site erosion or damage to properties or stream habitats.
- B. **Storm Drain Inlets.** All storm drain inlet structures within the Project boundaries must be stamped or stenciled (or equivalent) with appropriate language prohibiting non-storm water discharges.
- C. **Post-Construction BMP Design.** The Project must be designed to comply with the most current Standard Storm Water Mitigation and Hydromodification Plans for Riverside County. Post-construction BMPs are described in the *Project Specific Water Quality Management Plan For: Benton Road French Valley* (WQMP).

Strack Farms Land, LLC Benton Road French Valley Certification No. R9-2016-0199

- D. Post-Construction BMP Implementation. All post-construction BMPs must be constructed, functional, and implemented prior to completion of Project construction, occupancy, and/or planned use, and maintained in perpetuity. The post construction BMPs must include those described in the WQMP, dated October 30, 2014, prepared on behalf of the Applicant by KWC Engineers; or any subsequent version of the WQMP approved by Riverside County.
- E. Post-Construction BMP Maintenance. The post construction BMPs must be designed, constructed, and maintained in accordance with the most recent California Storm Water Quality Association (CASQA)<sup>2</sup> guidance. The Applicant shall:
  - 1. No less than two times per year, assess the performance of the BMPs to ensure protection of the receiving waters and identify any necessary corrective measures;
  - Perform inspections of BMPs, at the beginning of the wet season no later than October 1 and the end of the wet season no later than April 1, for standing water, slope stability, sediment accumulation, trash and debris, and presence of burrows;
  - 3. Regularly perform preventative maintenance of BMPs, including removal of accumulated trash and debris, as needed to ensure proper functioning of the BMPs:
  - 4. Identify and promptly repair damage to BMPs; and
  - 5. Maintain a log documenting all BMP inspections and maintenance activities. The log shall be made available to the San Diego Water Board upon request.
- F. Bridge, Crossing, and Culvert Design. Bridges, culverts, dip crossings, or other stream crossing structures shall be designed and installed so they will not cause scouring of the stream bed and/or erosion of the banks in the vicinity of the Project. Storm drain lines/culverts and other stream crossing structures shall be designed and maintained to accommodate at least a 100-year, 24-hour storm event, including associated bedload and debris, with a similar average velocity as upstream and downstream sections. Bottoms of temporary culverts shall be placed at stream channel grade and bottoms of permanent culverts shall be open bottom or embedded and backfilled below the grade of the stream greater than or equal to a depth of 1 foot.

#### V. PROJECT IMPACTS AND COMPENSATORY MITIGATION

A. **Project Impact Avoidance and Minimization**. The Project must avoid and minimize adverse impacts to waters of the United States and/or State to the maximum extent practicable.

<sup>&</sup>lt;sup>2</sup> California Storm Water Quality Association (California Storm Water BMP Handbook, New Development and Redevelopment 2003), available on-line at: <a href="http://www.cabmphandbooks.org/">http://www.cabmphandbooks.org/</a> [Accessed on January 15, 2012]

Certification No. R9-2016-0199

B. **Project Impacts and Compensatory Mitigation.** Unavoidable Project impacts to Warm Springs Creek and its unnamed tributaries within the Santa Margarita Watershed must not exceed the type and magnitude of impacts described in the table below. At a minimum, compensatory mitigation required to offset unavoidable temporary and permanent Project impacts to waters of the United States and/or State must be achieved as described in the table below:

	Impacts (acres)	Impacts (linear ft.)	Mitigation for Impacts (acres)	Mitigation Ratio (area mitigated :area impacted)	Mitigation for Impacts (linear ft.)	Mitigation Ratio (linear feet mitigated :linear feet impacted)
Permanent Impacts						
Stream	1 0 102	214	0.102 Establishment <sup>1</sup>	1:1	214	1:1
Channel			0.204 Preservation <sup>2</sup>	2:1	NA <sup>3</sup>	NA
Temporary Impacts <sup>4</sup>						

- 1. Streambed establishment onsite.
- 2. Vernal pool preservation at the Barry Jones Mitigation Bank.
- 3. The amount of mitigation credits purchased is not reported in terms of linear feet of mitigation.
- 4. No waters of the United States and/or State shall receive temporary discharges of fill associated with the Project.
  - C. Compensatory Mitigation Plan Implementation. The Applicant must fully and completely implement the Mitigation Plan; any deviations from, or revisions to, the Mitigation Plan must be pre-approved by the San Diego Water Board.
  - D. **Performance Standards.** Compensatory mitigation required under this Certification shall be considered achieved once it has met the ecological success performance standards contained in the Mitigation Plan (Section 6.0, page 30) to the satisfaction of the San Diego Water Board.
  - E. **Compensatory Mitigation Site Design.** The compensatory mitigation site(s) shall be designed to be self-sustaining once performance standards have been achieved. This includes minimization of active engineering features (e.g., pumps) and appropriate siting to ensure that natural hydrology and landscape context support long-term sustainability in conformance with the following conditions:
    - 1. Most of the channels through the mitigation sites shall be characterized by equilibrium conditions, with no evidence of severe aggradation or degradation;

Canadian Pacific Land, LLC; and Strack Farms Land, LLC Benton Road French Valley Certification No. R9-2016-0199

- As viewed along cross-sections, the channel and buffer area(s) shall have a variety
  of slopes, or elevations, that are characterized by different moisture gradients. Each
  sub-slope shall contain physical patch types or features that contribute to irregularity
  in height, edges, or surface and to complex topography overall; and
- 3. The mitigation sites shall have a well-developed plant community characterized by a high degree of horizontal and vertical interspersion among plant zones and layers.
- F. **Temporary Project Impact Areas.** The Applicant must restore all areas of temporary impacts and all other areas of temporary disturbance which could result in a discharge or a threatened discharge of pollutants to waters of the United States and/or State. Restoration must include grading of disturbed areas to pre-project contours and revegetation with native species. The Applicant must implement all necessary BMPs to control erosion and runoff from areas associated with the Project.
- G. Long-Term Management and Maintenance. The compensatory mitigation site(s) must be managed, protected, and maintained, in perpetuity, in conformance with the long-term management plan and the final ecological success performance standards identified in the Mitigation Plan. The aquatic habitats, riparian areas, buffers and uplands that comprise the mitigation site(s) must be protected in perpetuity from landuse and maintenance activities that may threaten water quality or beneficial uses within the mitigation area(s) in a manner consistent with the following requirements:
  - Any maintenance activities on the mitigation site(s) that do not contribute to the success of the mitigation site(s) and enhancement of beneficial uses and ecological functions and services are prohibited;
  - Maintenance activities must be limited to the removal of trash and debris, removal of exotic plant species, replacement of dead native plant species, and remedial measures deemed necessary for the success of the compensatory mitigation project;
  - 3. The Mitigation site(s) must be maintained, in perpetuity, free of perennial exotic plant species including, but not limited to, pampas grass, giant reed, tamarisk, sweet fennel, tree tobacco, castor bean, and pepper tree. Annual exotic plant species must not occupy more than 5 percent of the mitigation site(s); and
  - 4. If at any time a catastrophic natural event (e.g., fire, flood) causes damage(s) to the mitigation site(s) or other deficiencies in the compensatory mitigation project, the Applicant must take prompt and appropriate action to repair the damage(s) including replanting the affected area(s) and address any other deficiencies. The San Diego Water Board may require additional monitoring by the Applicant to assess how the compensatory mitigation site(s) or project is responding to a catastrophic natural event.

Canadian Pacific Land, LLC; and Strack Farms Land, LLC Benton Road French Valley Certification No. R9-2016-0199

- H. **Timing of Mitigation Site Construction.** The construction of proposed mitigation must be concurrent with project grading and completed no later than 9 months following the start of Project construction. Delays in implementing mitigation must be compensated for by an increased mitigation implementation of 10% of the cumulative compensatory mitigation for each month of delay.
- I. Mitigation Site(s) Preservation Mechanism. Within 90 days from the issuance of this Certification, the Applicant must provide the San Diego Water Board with a draft preservation mechanism (e.g. deed restriction, conservation easement, etc.) that will protect all mitigation areas and their buffers in perpetuity. Within one year of the start of Project construction, the Applicant must submit proof of a completed final preservation mechanism that will protect all mitigation areas and their buffers in perpetuity. The conservation easement, deed restriction, or other legal limitation on the mitigation properties must be adequate to demonstrate that the sites will be maintained without future development or encroachment on the sites which could otherwise reduce the functions and values of the sites for the variety of beneficial uses of waters of the United States and/ or State that it supports. The legal limitation must prohibit, without exception, all residential, commercial, industrial, institutional, and transportation development, and any other infrastructure development that would not maintain or enhance the wetland and streambed functions and values of the sites. The preservation mechanism must clearly prohibit activities that would result in soil disturbance or vegetation removal, other than the removal of non-native vegetation. Other infrastructure development to be prohibited includes, but is not limited to, additional utility lines, maintenance roads, and areas of maintained landscaping for recreation.

### VI. MONITORING AND REPORTING REQUIREMENTS

- A. **Representative Monitoring**. Samples and measurements taken for the purpose of monitoring under this Certification shall be representative of the monitored activity.
- B. **Monitoring Reports**. Monitoring results shall be reported to the San Diego Water Board at the intervals specified in section VI of this Certification.
- C. Monitoring and Reporting Revisions. The San Diego Water Board may make revisions to the monitoring program at any time during the term of this Certification and may reduce or increase the number of parameters to be monitored, locations monitored, the frequency of monitoring, or the number and size of samples collected.
- D. **Records of Monitoring Information.** Records of monitoring information shall include:
  - 1. The date, exact place, and time of sampling or measurements;
  - The individual(s) who performed the sampling or measurements;
  - 3. The date(s) analyses were performed;
  - 4. The individual(s) who performed the analyses;

- 5. The analytical techniques or methods used; and
- 6. The results of such analyses.
- E. California Rapid Assessment Method. California Rapid Assessment Method (CRAM)<sup>3</sup> monitoring must be performed to assess the current and potential ecological conditions (ecological integrity) of the impact site and proposed compensatory mitigation site(s). These conditions reflect the overall level of ecological function of an aquatic resource. Prior to initiating Project construction, the Applicant shall develop a monitoring plan to implement California Rapid Assessment Method (CRAM) monitoring. The Applicant must conduct a quantitative function-based assessment of the health of streambed habitat to establish pre-project baseline conditions, set CRAM success criteria, and assess the mitigation site(s) progress towards meeting the success criteria. CRAM monitoring must be conducted prior to the start of Project construction authorized under this Certification and annually following construction completion for a period of 5 years. The annual CRAM monitoring results shall be submitted with the Annual Project Progress Report. An evaluation, interpretation, and tabulation of all CRAM assessment data shall be submitted with the Final Project Completion Report.
- F. **Discharge Commencement Notification**. The Applicant must notify the San Diego Water Board in writing **at least 5 days prior to** the start of Project construction.
- G. **Geographic Information System Data.** The Applicant must submit Geographic Information System (GIS) shape files of the Project impact sites within 30 days of the start of project construction and GIS shape files of the Project mitigation sites within 30 days of mitigation installation. All impact and mitigation site shape files must be polygons. Two GPS readings (points) must be taken on each line of the polygon and the polygon must have a minimum of 10 points. GIS metadata must also be submitted.
- H. **Annual Project Progress Reports.** The Applicant must submit annual Project progress reports describing status of BMP implementation, compensatory mitigation, and compliance with all requirements of this Certification to the San Diego Water Board prior to **March 1** of each year following the issuance of this Certification, until the Project has reached completion. The Annual Project Progress Reports must contain compensatory mitigation monitoring information sufficient to demonstrate how the compensatory mitigation project is progressing towards accomplishing its objectives and meeting its performance standards. Annual Project Progress Reports must be submitted even if Project construction has not begun. The monitoring period for each Annual Project Progress Report shall be January 1<sup>st</sup> through December 31<sup>st</sup> of each year. Annual Project Progress Reports must include, at a minimum, the following:
  - 1. **Project Status and Compliance Reporting.** The Annual Project Progress Report must include the following Project status and compliance information:

3

<sup>&</sup>lt;sup>3</sup> The most recent versions of the California Rapid Assessment Method (CRAM) for Wetlands and additional information regarding CRAM can be accessed at <a href="http://www.cramwetlands.org/">http://www.cramwetlands.org/</a>

Canadian Pacific Land, LLC; and Strack Farms Land, LLC Benton Road French Valley Certification No. R9-2016-0199

- a. The names, qualifications, and affiliations of the persons contributing to the report;
- The status, progress, and anticipated schedule for completion of Project construction activities including the installation and operational status of best management practices project features for erosion and storm water quality treatment;
- c. A description of Project construction delays encountered or anticipated that may affect the schedule for construction completion; and
- d. A description of each incident of noncompliance during the annual monitoring period and its cause, the period of the noncompliance including exact dates and times, and if the noncompliance has not been corrected, the anticipated time it is expected to continue; and the steps taken or planned to reduce, eliminate, and prevent reoccurrence of the noncompliance.
- 2. Compensatory Mitigation Monitoring Reporting. Mitigation monitoring information must be submitted as part of the Annual Project Progress Report for a period of not less than five years, sufficient to demonstrate that the compensatory mitigation project has accomplished its objectives and met ecological success performance standards contained in the Mitigation Plan. Following Project implementation the San Diego Water Board may reduce or waive compensatory mitigation monitoring requirements upon a determination that performance standards have been achieved. Conversely the San Diego Water Board may extend the monitoring period beyond five years upon a determination that the performance standards have not been met or the compensatory mitigation project is not on track to meet them. The Annual Project Progress Report must include the following compensatory mitigation monitoring information:
  - a. Names, qualifications, and affiliations of the persons contributing to the report;
  - An evaluation, interpretation, and tabulation of the parameters being monitored, including the results of the Mitigation Plan monitoring program, and all quantitative and qualitative data collected in the field;
  - c. A description of the following mitigation site(s) characteristics:
    - i. Detritus cover:
    - ii. General topographic complexity;
    - iii. General upstream and downstream habitat and hydrologic connectivity; and
    - iv. Source of hydrology
  - d. Monitoring data interpretations and conclusions as to how the compensatory mitigation project(s) is progressing towards meeting performance standards and whether the performance standards have been met;

- e. A description of the progress toward implementing a plan to manage the compensatory mitigation project after performance standards have been achieved to ensure the long term sustainability of the resource in perpetuity, including a discussion of long term financing mechanisms, the party responsible for long term management, and a timetable for future steps;
- f. Qualitative and quantitative comparisons of current mitigation conditions with preconstruction conditions and previous mitigation monitoring results;
- g. Stream photo documentation, including all areas of permanent and temporary impact, prior to and after mitigation site construction. Photo documentation must be conducted in accordance with guidelines posted at <a href="http://www.waterboards.ca.gov/sandiego/water\_issues/programs/401\_certification/docs/401c/401PhotoDocRB9V713.pdf">http://www.waterboards.ca.gov/sandiego/water\_issues/programs/401\_certification/docs/401c/401PhotoDocRB9V713.pdf</a>. In addition, photo documentation must include Geographic Positioning System (GPS) coordinates for each of the photo points referenced;
- h. A qualitative comparison to adjacent preserved streambed areas;
- i. The results of the California Rapid Assessment Method (CRAM) monitoring required under section VI.E of this Certification;
- j. As-built drawings of the compensatory mitigation project site(s), no bigger than 11"X17"; and
- k. A survey report documenting boundaries of the compensatory mitigation site(s).
- I. Final Project Completion Report. The Applicant must submit a Final Project Completion Report to the San Diego Water Board within 30 days of completion of the Project. The final report must include the following information:
  - 1. Date of construction initiation;
  - 2. Date of construction completion;
  - 3. BMP installation and operational status for the Project;
  - 4. As-built drawings of the Project, no bigger than 11"X17";
  - 5. Photo documentation of implemented post-construction BMPs and all areas of permanent and temporary impacts, prior to and after project construction. Photo documentation must be conducted in accordance with guidelines posted at <a href="http://www.waterboards.ca.gov/sandiego/water\_issues/programs/401\_certification/docs/StreamPhotoDocSOP.pdf">http://www.waterboards.ca.gov/sandiego/water\_issues/programs/401\_certification/docs/StreamPhotoDocSOP.pdf</a>. In addition, photo documentation must include Global Positioning System (GPS) coordinates for each of the photo points referenced; and

Strack Farms Land, LLC Benton Road French Valley Certification No. R9-2016-0199

- 6. An evaluation, interpretation, and tabulation of all California Rapid Assessment Method (CRAM) assessment data collected throughout the term of Project construction in accordance with section VI.E of this Certification.
- J. Reporting Authority. The submittal of information required under this Certification, or in response to a suspected violation of any condition of this Certification, is required pursuant to Water Code section 13267 and 13383. Civil liability may be administratively imposed by the San Diego Water Board for failure to submit information pursuant to Water Code sections 13268 or 13385.
- K. Electronic Document Submittal. The Applicant must submit all reports and information required under this Certification in electronic format via e-mail to <a href="mailto-sanDiego@waterboards.ca.gov">SanDiego@waterboards.ca.gov</a>. Documents over 50 megabytes will not be accepted via e-mail and must be placed on a disc and delivered to:

California Regional Water Quality Control Board San Diego Region Attn: 401 Certification No. R9-2016-0199:828367:dbradford 2375 Northside Drive, Suite 100 San Diego, California 92108

Each electronic document must be submitted as a single file, in Portable Document Format (PDF), and converted to text searchable format using Optical Character Recognition (OCR). All electronic documents must include scanned copies of all signature pages; electronic signatures will not be accepted. Electronic documents submitted to the San Diego Water Board must include the following identification numbers in the header or subject line: Certification No. R9-2016-0199: 828367:dbradford.

- L. **Document Signatory Requirements**. All applications, reports, or information submitted to the San Diego Water Board must be signed as follows:
  - 1. For a corporation, by a responsible corporate officer of at least the level of vice president.
  - 2. For a partnership or sole proprietorship, by a general partner or proprietor, respectively.
  - 3. For a municipality, or a state, federal, or other public agency, by either a principal executive officer or ranking elected official.
  - 4. A duly authorized representative may sign applications, reports, or information if:
    - a. The authorization is made in writing by a person described above.
    - b. The authorization specifies either an individual or position having responsibility for the overall operation of the regulated activity.

Strack Farms Land, LLC; and Strack Farms Land, LLC Benton Road French Valley Certification No. R9-2016-0199

c. The written authorization is submitted to the San Diego Water Board Executive Officer.

If such authorization is no longer accurate because a different individual or position has responsibility for the overall operation of the Project, a new authorization satisfying the above requirements must be submitted to the San Diego Water Board prior to or together with any reports, information, or applications, to be signed by an authorized representative.

M. **Document Certification Requirements**. All applications, reports, or information submitted to the San Diego Water Board must be certified as follows:

"I certify under penalty of law that I have personally examined and am familiar with the information submitted in this document and all attachments and that, based on my inquiry of those individuals immediately responsible for obtaining the information, I believe that the information is true, accurate, and complete. I am aware that there are significant penalties for submitting false information, including the possibility of fine and imprisonment."

### VII. NOTIFICATION REQUIREMENTS

- A. **Twenty Four Hour Non-Compliance Reporting.** The Applicant shall report any noncompliance which may endanger health or the environment. Any such information shall be provided orally to the San Diego Water Board within **24 hours** from the time the Applicant becomes aware of the circumstances. A written submission shall also be provided within five days of the time the Applicant becomes aware of the circumstances. The written submission shall contain a description of the noncompliance and its cause; the period of noncompliance, including exact dates and times, and if the noncompliance has not been corrected; the anticipated time it is expected to continue; and steps taken or planned to reduce, eliminate, and prevent recurrence of the noncompliance. The San Diego Water Board, or an authorized representative, may waive the written report on a case-by-case basis if the oral report has been received within 24 hours.
- B. Hazardous Substance Discharge. Except as provided in Water Code section 13271(b), any person who, without regard to intent or negligence, causes or permits any hazardous substance or sewage to be discharged in or on any waters of the State, shall as soon as (a) that person has knowledge of the discharge, (b) notification is possible, and (c) notification can be provided without substantially impeding cleanup or other emergency measures, immediately notify the County of Orange, in accordance with California Health and Safety Code section 5411.5 and the California Office of Emergency Services of the discharge in accordance with the spill reporting provision of the State toxic disaster contingency plan adopted pursuant to Government Code Title 2, Division 1, Chapter 7, Article 3.7 (commencing with section 8574.17), and immediately notify the State Water Board or the San Diego Water Board of the discharge. This provision does not require reporting of any discharge of less than a reportable quantity as provided for under subdivisions (f) and (g) of section 13271 of the Water Code unless the Applicant is in violation of a Basin Plan prohibition.

Canadian Pacific Land, LLC; and Strack Farms Land, LLC Benton Road French Valley Certification No. R9-2016-0199

- C. Oil or Petroleum Product Discharge. Except as provided in Water Code section 13272(b), any person who without regard to intent or negligence, causes or permits any oil or petroleum product to be discharged in or on any waters of the State, or discharged or deposited where it is, or probably will be, discharged in or on any waters of the State, shall, as soon as (a) such person has knowledge of the discharge, (b) notification is possible, and (c) notification can be provided without substantially impeding cleanup or other emergency measures, immediately notify the California Office of Emergency Services of the discharge in accordance with the spill reporting provision of the State oil spill contingency plan adopted pursuant to Government Code Title 2, Division 1, Chapter 7, Article 3.7 (commencing with section 8574.1). This requirement does not require reporting of any discharge of less than 42 gallons unless the discharge is also required to be reported pursuant to Clean Water Act section 311, or the discharge is in violation of a Basin Plan prohibition.
- D. **Anticipated Noncompliance**. The Applicant shall give advance notice to the San Diego Water Board of any planned changes in the Project or the Compensatory Mitigation project which may result in noncompliance with Certification conditions or requirements.
- E. **Transfers.** This Certification is not transferable in its entirety or in part to any person or organization except after notice to the San Diego Water Board in accordance with the following terms:
  - 1. Transfer of Property Ownership: The Applicant must notify the San Diego Water Board of any change in ownership of the Project area. Notification of change in ownership must include, but not be limited to, a statement that the Applicant has provided the purchaser with a copy of the Section 401 Water Quality Certification and that the purchaser understands and accepts the certification requirements and the obligation to implement them or be subject to liability for failure to do so; the seller and purchaser must sign and date the notification and provide such notification to the San Diego Water Board within 10 days of the transfer of ownership.
  - 2. Transfer of Mitigation Responsibility: Any notification of transfer of responsibilities to satisfy the mitigation requirements set forth in this Certification must include a signed statement from an authorized representative of the new party (transferee) demonstrating acceptance and understanding of the responsibility to comply with and fully satisfy the mitigation conditions and agreement that failure to comply with the mitigation conditions and associated requirements may subject the transferee to enforcement by the San Diego Water Board under Water Code section 13385, subdivision (a). Notification of transfer of responsibilities meeting the above conditions must be provided to the San Diego Water Board within 10 days of the transfer date.
  - 3. **Transfer of Post-Construction BMP Maintenance Responsibility:** The Applicant assumes responsibility for the inspection and maintenance of all post-construction structural BMPs until such responsibility is legally transferred to another entity. At the time maintenance responsibility for post-construction BMPs is legally transferred

Certification No. R9-2016-0199

the Applicant must submit to the San Diego Water Board a copy of such documentation and must provide the transferee with a copy of a long-term BMP maintenance plan that complies with manufacturer specifications. The Applicant must provide such notification to the San Diego Water Board within **10 days** of the transfer of BMP maintenance responsibility.

Upon properly noticed transfers of responsibility, the transferee assumes responsibility for compliance with this Certification and references in this Certification to the Applicant will be interpreted to refer to the transferee as appropriate. Transfer of responsibility does not necessarily relieve the Applicant of responsibility for compliance with this Certification in the event that a transferee fails to comply.

### VIII. CALIFORNIA ENVIRONMENTAL QUALITY ACT COMPLIANCE

- A. The County of Riverside is the Lead Agency under the California Environmental Quality Act (CEQA) (Public Resources Code section 21000, et seq.) section 21067, and CEQA Guidelines (California Code of Regulations, title 14, section 15000 et seq.) section 15367, and has filed a Notice of Determination dated June 1, 1982 for the Final Environmental Impact Report (FEIR) titled Environmental Impact Report for the Dutch Retirement Community. The Lead Agency has determined the Project will have a significant effect on the environment and mitigation measures were made a condition of the Project.
- B. The San Diego Water Board is a Responsible Agency under CEQA (Public Resources Code section 21069; CEQA Guidelines section 15381). The San Diego Water Board has considered the Lead Agency's FEIR and finds that the Project as proposed will have a significant effect on resources within the San Diego Water Board's purview.
- C. The San Diego Water Board has required mitigation measures as a condition of this Certification to avoid or reduce the environmental effects of the Project to resources within the Board's purview to a less than significant level.
- D. As a Responsible Agency under CEQA, the San Diego Water Board will file a Notice of Determination in accordance with CEQA Guidelines section 15096 subdivision (i).

### IX. SAN DIEGO WATER BOARD CONTACT PERSON

Darren Bradford, Environmental Scientist

Telephone: (619) 521-3356

Email: darren.bradford@waterboards.ca.gov

## X. WATER QUALITY CERTIFICATION

I hereby certify that the proposed discharge from the **Benton Road French Valley** (Certification No. R9-2016-0199) will comply with the applicable provisions of sections 301 ("Effluent Limitations"), 302 ("Water Quality Related Effluent Limitations"), 303 ("Water Quality Standards and Implementation Plans"), 306 ("National Standards of Performance"), and 307 ("Toxic and Pretreatment Effluent Standards") of the Clean Water Act. This discharge is also regulated under State Water Board Order No. 2003-0017-DWQ, "Statewide General Waste Discharge Requirements for Dredged or Fill Discharges that have Received State Water Quality Certification (General WDRs)," which requires compliance with all conditions of this Water Quality Certification. Please note that enrollment under Order No. 2003-017-DWQ is conditional and, should new information come to our attention that indicates a water quality problem, the San Diego Water Board may issue individual waste discharge requirements at that time.

Except insofar as may be modified by any preceding conditions, all Certification actions are contingent on (a) the discharge being limited to, and all proposed mitigation being completed in strict compliance with, the applicants' Project description and/or the description in this Certification, and (b) compliance with all applicable requirements of the Basin Plan.

I, David W. Gibson, Executive Officer, do hereby certify the forgoing is a full, true, and correct copy of Certification No. R9-2016-0199 issued on February 9, 2017.

DAVID W. GIBSON

**Executive Officer** 

San Diego Water Board

9 February 2017

Date

#### **ATTACHMENT 1**

### **DEFINITIONS**

**Activity** - when used in reference to a permit means any action, undertaking, or project including, but not limited to, construction, operation, maintenance, repair, modification, and restoration which may result in any discharge to waters of the state.

**Buffer** - means an upland, wetland, and/or riparian area that protects and/or enhances aquatic resource functions associated with wetlands, rivers, streams, lakes, marine, and estuarine systems from disturbances associated with adjacent land uses.

California Rapid Assessment Method (CRAM) - is a wetland assessment method intended to provide a rapid, scientifically-defensible and repeatable assessment methodology to monitor status and trends in the conditions of wetlands for applications throughout the state. It can also be used to assess the performance of compensatory mitigation projects and restoration projects. CRAM provides an assessment of overall ecological condition in terms of four attributes: landscape context and buffer, hydrology, physical structure and biotic structure. CRAM also includes an assessment of key stressors that may be affecting wetland condition and a "field to PC" data management tool (eCRAM) to ensure consistency and quality of data produced with the method.

**Compensatory Mitigation Project** - means compensatory mitigation implemented by the Applicant as a requirement of this Certification (i.e., applicant -responsible mitigation), or by a mitigation bank or an in-lieu fee program.

**Discharge of dredged material** – means any addition of dredged material into, including redeposit of dredged material other than incidental fallback within, the waters of the United States and/or State.

**Discharge of fill material** – means the addition of fill material into waters of the United States and/or State.

**Dredged material** – means material that is excavated or dredged from waters of the United States and/or State.

**Ecological Success Performance Standards** – means observable or measurable physical (including hydrological), chemical, and/or biological attributes that are used to determine if a compensatory mitigation project meets its objectives.

**Enhancement** – means the manipulation of the physical, chemical, or biological characteristics of an aquatic resource to improve a specific aquatic resource function(s). Enhancement results in the gain of selected aquatic resource function(s), but may also lead to a decline in other aquatic resource function(s). Enhancement does not result in a gain in aquatic resource area.

**Establishment** – means the manipulation of the physical, chemical, or biological characteristics present to develop an aquatic resource that did not previously exist. Creation results in a gain in aquatic resource area.

**Fill material** – means any material used for the primary purpose of replacing an aquatic area with dry land or of changing the bottom elevation of a water body.

**Isolated wetland** – means a wetland with no surface water connection to other aquatic resources.

**Mitigation Bank** – means a site, or suite of sites, where resources (e.g., wetlands, streams, riparian areas) are restored, established, enhanced, and/or preserved for the purpose of providing mitigation for impacts authorized by this Certification.

**Preservation** - means the removal of a threat to, or preventing the decline of, aquatic resources by an action in or near those aquatic resources. This term includes activities commonly associated with the protection and maintenance of aquatic resources through the implementation of appropriate legal and physical mechanisms. Preservation does not result in a gain of aquatic resource area or functions.

**Re-establishment** - means the manipulation of the physical, chemical, or biological characteristics of a site with the goal of returning natural/ historic functions to a former aquatic resource. Re-establishment results in rebuilding a former aquatic resource and results in a gain in aquatic resource area and functions.

**Rehabilitation** - means the manipulation of the physical, chemical, or biological characteristics of a site with the goal of repairing natural/ historic functions to a degraded aquatic resource. Rehabilitation results in a gain in aquatic resource function, but does not result in a gain in aquatic resource area.

**Restoration** - means the manipulation of the physical, chemical, or biological characteristics of a site with the goal of returning natural/historic functions to a former or degraded aquatic resource. For the purpose of tracking net gains in aquatic resource area, restoration is divided into two categories: re-establishment and rehabilitation.

**Start of Project Construction** - For the purpose of this Certification, "start of Project construction" means to engage in a program of on-site construction, including site clearing, grading, dredging, landfilling, changing equipment, substituting equipment, or even moving the location of equipment specifically designed for a stationary source in preparation for the fabrication, erection or installation of the building components of the stationary source within waters of the United States and/or State.

**Uplands** - means non-wetland areas that lack any field-based indicators of wetlands or other aquatic conditions. Uplands are generally well-drained and occur above (i.e., up-slope) from nearby aquatic areas. Wetlands can, however, be entirely surrounded by uplands. For example, some natural seeps and constructed stock ponds lack aboveground hydrological connection to other aquatic areas. In the watershed context, uplands comprise the landscape matrix in which aquatic areas form. They are the primary sources of sediment, surface runoff, and associated chemicals that are deposited in aquatic areas or transported through them.

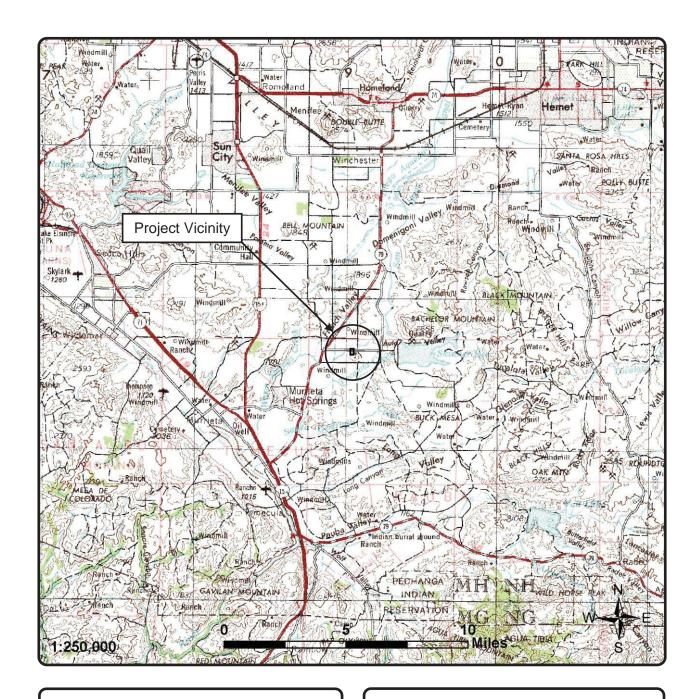
Water quality objectives and other appropriate requirements of state law – means the water quality objectives and beneficial uses as specified in the appropriate water quality control plan(s); the applicable provisions of sections 301, 302, 303, 306, and 307 of the Clean Water Act; and any other appropriate requirement of state law.

Canadian Pacific, LLC and Strack Farms Land, LLC Benton Road French Valley Project Certification No. R9-2016-0199

# ATTACHMENT 2 PROJECT LOCATION MAPS

Figure 1 – Project Vicinity Map Figure 2 – Project Location Map

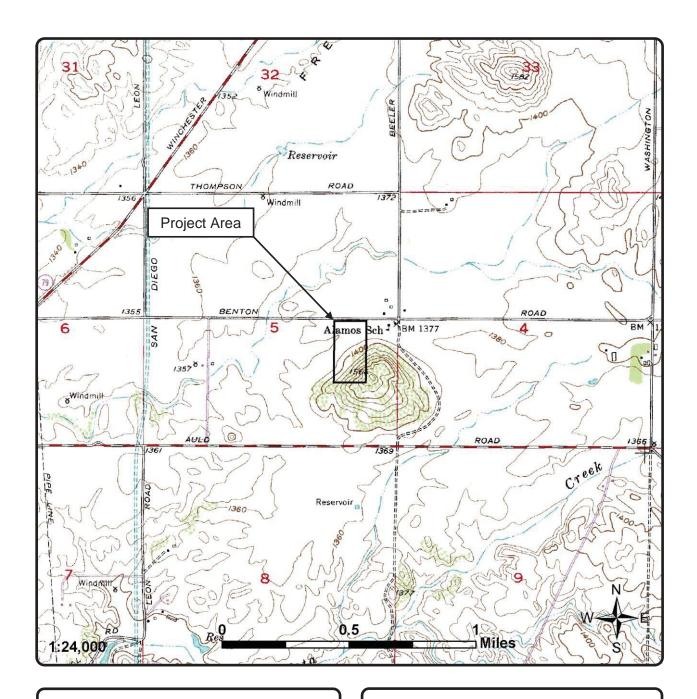
Figure 3 – Aerial Photograph



BIOLOGICAL AND CULTURAL INVESTIGATIONS AND MONITORING

RLCC-15-482 September 2015

# Figure 1 Project Vicinity Map




BIOLOGICAL AND CULTURAL INVESTIGATIONS AND MONITORING

RLCC-15-482 September 2015

# Figure 2

## **Project Location Map**

(USGS Bachelor Mountain [1991] quadrangle, Section 5, Township 7 South, Range 2 West)



BIOLOGICAL AND CULTURAL INVESTIGATIONS AND MONITORING

> RLCC-15-482 *June* 2016

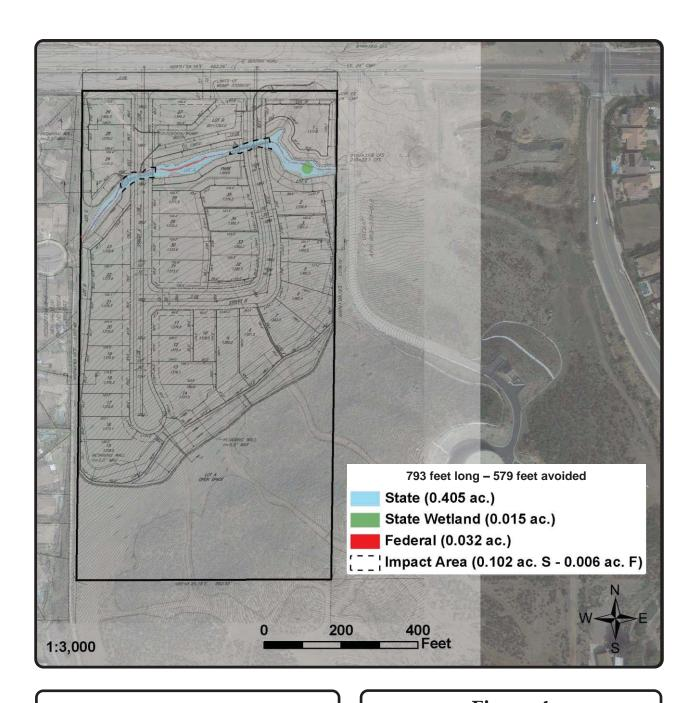
# Figure 3

# Aerial Photograph (Photo obtained from Google Earth, 2/9/2016)

Canadian Pacific, LLC and Strack Farms Land, LLC Benton Road French Valley Project Certification No. R9-2016-0199

# ATTACHMENT 3 PROJECT SITE PLANS

Figure 4 – Jurisdictional Areas and Development Plan Sheet 1 of 1 – Tentative Tract No. 32323 Streambed Crossing Map Streambed Crossing Cross Section Map



BIOLOGICAL AND CULTURAL INVESTIGATIONS AND MONITORING

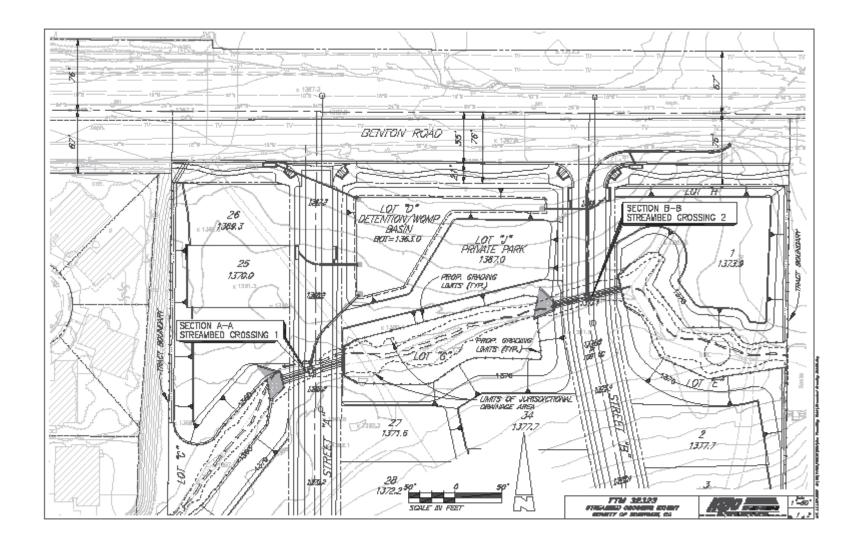
*RLCC-15-482 December 2016* 

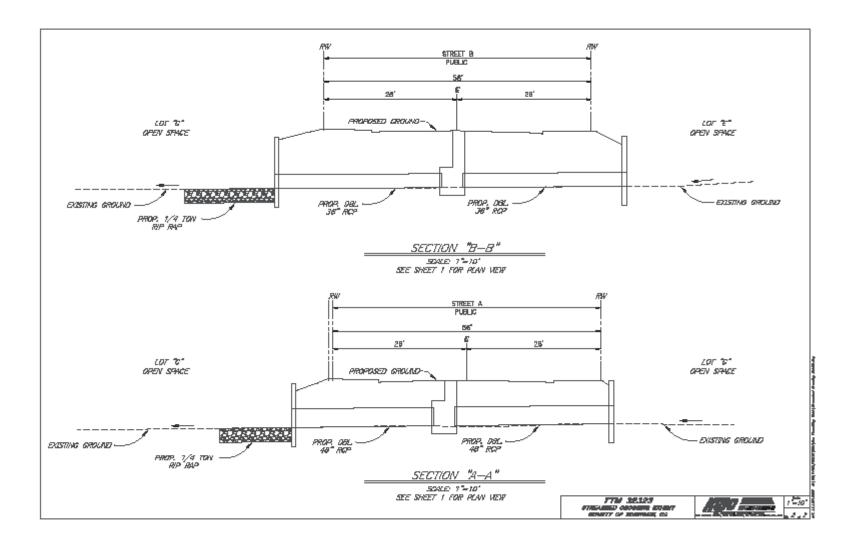
# Figure 4

# Jurisdictional Areas and Development Plan

(Photo obtained from Google Earth, 2/9/2016, Plan obtained from KWC Engineers, 6/2/2016)

### TENTATIVE TRACT NO. 32323 IN THE COUNTY OF RIVERSIDE, STATE OF CALIFORNIA LEGEND: ======= EASEMENT LINE RESIDENTIAL VA CANT EXIST. EASEMENT LINE TRACT NO. 30167 PM 26555 PROPOSED EASEMENT (SEE EASEMENT NOTES) MB 366/023 PMB 191/10 RETAINING WALL **ACCESS** PROJECT LOCATION EX. CURB & GUTTER 24"S — *N89°51'59.18*4"E— EX. WATER VICINITY MAP (1366.4)TC EX. TV CONDUIT (1365.9)FL FIRST FLUSH PIPE T.7.S., R.2.W. SEC. 5 NOT TO SCALE EX. OVERHEAD POWER LINE BUILDING SETBACK LINE STREET SLOPE LOT "D" DETENTION/WQMP GENERAL NOTES FINISHED SURFACE 1. PREPARED: AUGUST 2016 TOP OF CURB ...20.03 ACRES GROSS, 13.86 ACRES NET FLOWLINE ELEVATION 3. ALL LOT LINES AND DIMENSIONS ARE APPROXIMATE HIGH POINT SENSITIVE AREA AS IDENTIFIED H=2.5" MAX-4. ALL STREETS HEREON SHALL BE: PUBLIC LOW POINT PER PROJECT JD/BIOLOGICAL ALDER CT 5. THIS TRACT MAP INCLUDES THE ENTIRE CONTIGUOUS OWNERSHIP OF THE LAND DIVIDER GRADE BREAK DWELLING UNIT 6. THIS PROJECT IS WITHIN THE TEMECULA VALLEY UNIFIED SCHOOL DISTRICT. **ACRES** 7. THIS PROJECT IS NOT LOCATED WITHIN A FLOOD HAZARD AREA. CUBIC YARD ₹ Q100=65.6 CFS FEMA PANEL 06065C2730G. Q10=40.2 CFS 8. THIS PROJECT IS SUBJECT TO VERY LOW LIQUEFACTION POTENTIAL. THE PROJECT SITE IS NOT PROTECT IN PLACE LOCATED WITHIN ANY SPECIAL STUDIES ZONE OR SUBJECT TO OTHER GEOLOGIC HAZARD. 9. THIS PROJECT IS LOCATED WITHIN THE DUTCH VILLAGE SPECIFIC PLAN NO. 106. **DEVELOPER:** 10. THE FINAL DESIGN OF THIS PROJECT WILL CONSIDER AND COMPLY WITH RIVERSIDE COUNTY WOMP. RICHLAND COMMUNITIES, INC. 11. NO STRUCTURES ARE TO BE LOCATED WITHIN ANY EASEMENTS 3161 MICHELSON, SUITE 425 12. THERE ARE NO KNOWN EXISTING WELLS ON THE PROPERTY OR WITHIN 200 FEET OF 1377.7 IRVINE, CA 92612 THIS TENTATIVE TRACT MAP BOUNDARY. (949) 261-7010 13. ALL SLOPE ARE 2:1 UNLESS NOTED ON PLAN CONTACT: MIKE BYER 1378,2 1372.2 ASSESSOR'S PARCEL NUMBERS: ADJACENT LAND USE: OWNER: WEST: MDR MEDIUM DENSITY RESIDENTIAL 963-010-006-5 RICHLAND COMMUNITIES, INC. EAST AND SOUTH: VACANT 3161 MICHELSON, SUITE 425 IRVINE, CA 92612 LEGAL DESCRIPTION: PALO VERDE CT THOMAS BROS. MAP: (949) 261-7010 PARCEL 8 OF THE PARCEL MAP ON FILE IN BOOK 4, CONTACT: MIKE BYER EXISTING STORM DRAIN 2012 RIVERSIDE COUNTY PAGE 27 OF PARCEL MAPS EASEMENT PER TR. 28914 PAGE 929, GRID D1 RECORDS OF RIVERSIDE COUNTY, CALIFORNIA EX. 148" SD RAW EARTHWORK UTILITY NOTES: **ENGINEER:** PER TR. 28914 EASTERN MUNICIPAL WATER DISTRICT CUT: 85,270 C.Y. KWC ENGINEERS 1880 COMPTON AVENUE WATER: FILL: 80,950 C.Y. SEWER: EASTERN MUNICIPAL WATER DISTRICT CORONA, CA. 92881-3370 NET: 4,320 C.Y. SO. CALIFORNIA EDISON CO. POWER: *(951) 734–2130* TIME WARNER CONTACT: MIKE C. TAING, P.E. CABLE TV: PROJECT DENSITY PHONE: *VERIZON* TOTAL LOT: 34 SOUTHERN CALIFORNIA GAS CO. TRACT NO. 28914-1 TOTAL GROSS ACREAGE: 20.03 ACRES MB 304/026 DENSITY = 34 / 20.03 = 1.70 DU/AC EXISTING / PROPOSED ZONING: 1376.4 \$ 377.4 \$ 1378.2 HIGHWAY 79 POLICY CALCULATION EXISTING: NORTHERLY 7.1 ACRES: R-A-1 SOUTHERLY 12.9 ACRES: R-A-5 1375.4 7.1 AC x 1.0 DU/AC = 7.1 - 9% REDUCTION = 6 DU ALLOWED IN VLDR DESIGNATION PROPOSED: R-1 SINGLE FAMILY RESIDENTIAL 12.9 AC $\times$ 0.20 DU/AC = 2.6 - 9% REDUCTION = 2 DU ALLOWED IN RR DESIGNATION DENSITY TRANSFER FROM TRACT 31700 = 6 DU FLOWERING PLUM CT EXISTING / PROPOSED LAND USE: DENSITY TRANSFER FROM TRACT 33303 = 7 DU 21 DU / 20.03 AC = 1.04 DU/AC ALLOWED PER HIGHWAY 79 POLICY EXISTING: NORTHERLY 7.1 ACRES: VLDR 34 DU / 20.03 AC = 1.7 DU/AC PROPOSED DENSITY SOUTHERLY 12.9 ACRES: RR NOTE: PRIOR TO MAP RECORDATION, DEVELOPMENT SUBJECT TO HIGHWAY 79 POLICY PROPOSED: MDR MEDIUM DENSITY RESIDENTIAL AREA COMPLIANCE AND PAYMENT OF MITIGATION FEE FOR NUMBER OF UNITS EXCEEDING EX. V-DITCH-21 DU PER CALCULATION ABOVE. 1376,8 NUMBERED LOTS: LETTERED LOTS: NET LOT AREA USEABLE PAD AREA LAND USE SQ. FT. SQ. FT. OPEN SPACE/SLOPE 13,599 8,812 H.O.A. SLOPE 8,193 7,825 DETENTION/WOMP BASIN OPEN SPACE/SLOPE H.O.A. SLOI 14,317 H.O.A. SLOPE 14,591 H.O.A. SLOPI PRIVATE PARK LOT /"A" STREET LOTS: 6.74 AC OPEN SPACE STREET NAME | @ LENGTH | REMARKS 7,490 SCALE IN FEET 7,464 896 L.F. 662 L.F. BENTON HALF -LIMITS/OF/GRADING) TRACT BOUNDARY BOUNDARY 9,460 7,995 9,460 EXIST. LOT TRACT 28914 **OWNERSHIP** PRIVATE MAINTAINED 7.441 LOT 23 PAD=1370.0 PROP. SURFACE 10,534 RETAINING WALL <u>8,841</u> 7,718 8,841 H=2.5' MAX 7,791 34 7,470 MAXIMUM LOT AREA = N89°48'25.18"E||||662.58"| 14,591 MINIMUM LOT AREA = EX. SURFACE GRADED SWALE AT 1% MIN. SECTION A-A NTS EXISTING TRACT BOUNDARY TRACT BOUNDARY EXIST. LOT TRACT 28914 CONTINUOUS TRACT BOUNDARY P/L BOUNDARY VARIES LOT D PRIVATE MAINTAINED LOT WIDTH VARIES 20' VARIES CONTINUOUS LOT B OWNERSHIP LOT 18 PAD=1376.3 PRIVATE MAINTAINED BUILDING SETBACK LINE \* SETBACK FROM TOE OF EXIST. LOT TRACT 28914 EX. SURFACE-SLOPE (H)=V/2, 15' MAX. WARIES PER RIVERSIDE COUNTY PAD STANDARD. 28' 28' -GRADED SWALE 10' AT 1% MIN. 18' 18' EX. SURFACE MAX. PAD WIDTH= LOT WIDTH - 10' GRADED SWALE AT 1% MIN. -FLOWLINE, 1% MIN. MAX. PAD DEPTH= MIN. SLOPE (TYP.) SECTION B-B SECTION C-C TRACT BOUNDARY NTS NTS BUILDING SETBACK LINE WALK WALK 5' MAINT. 2.0% ACCESS TRACT P/L BOUNDARY ' INTERCEPTOR CURB LINE ←@ OF STREET *VACANT APN 958-060-011* EX. SURFACE LOT 4 PAD=1379.0 TYPICAL LOCAL STREET SECTION TYPICAL LOT DRAINAGE AND BUILDING SETBACK NTS NTS GRADED SWALE AT 1% MIN. BENCH EX. SURFACE "A" STREET SECTION E-E SECTION D-D NTS NTS PROP. EXIST. EXIST. PROPOSED DETENTION/WQMP BASIN R/W R/W*67' |* — 1' FREEBOARD TO TOP OF BASIN PER PLAN *55'* — INLET ELEV. 21' DETENTION VOLUME — -BOTT. OF BASIN PER PLAN REVISIONS Date **VARIES VARIES** WQMP VOLUME TTM 32323 ON—SITE STORM -SYSTEM VARIES 5' COUNTY OF RIVERSIDE 18" SOIL MEDIA PRIVATE STORM DRAIN — PREPARED FOR 2.0% RICHLAND COMMUNITIES 12" CLEAN GRAVEL 3161 MICHELSON, SUITE 425 IRVINE, CA 92612 EXIST. S GROUND —2" PEA GRAVEL 6" PERFORATED — -- IMPERMEABLE LAYER MEANDERING SIDEWALK P.V.C. AT 5' O.C., 949-261-7010 <sup>└</sup> STORM DRAIN SYSTEM S=0.5% MIN. PREPARED BY: SHEET PROPOSED BMP / BASIN DETAIL TYPICAL SECTION BENTON ROAD 1 OF 1 URBAN ARTERIAL (RESIDENTIAL) SHEETS

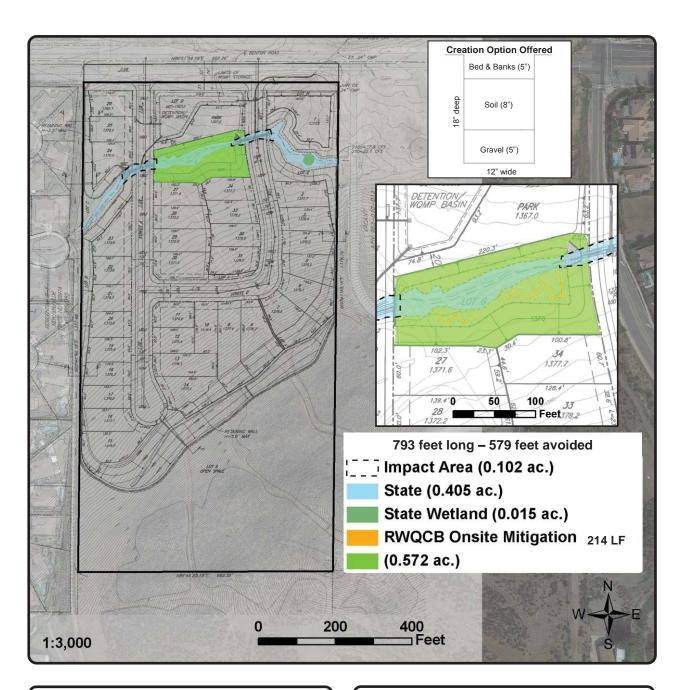




Canadian Pacific, LLC and Strack Farms Land, LLC Benton Road French Valley Project Certification No. R9-2016-0199

# ATTACHMENT 4 MITIGATION FIGURES

Figure 5b – Mitigation and Development Plan Figure 6 – Landscape Plan

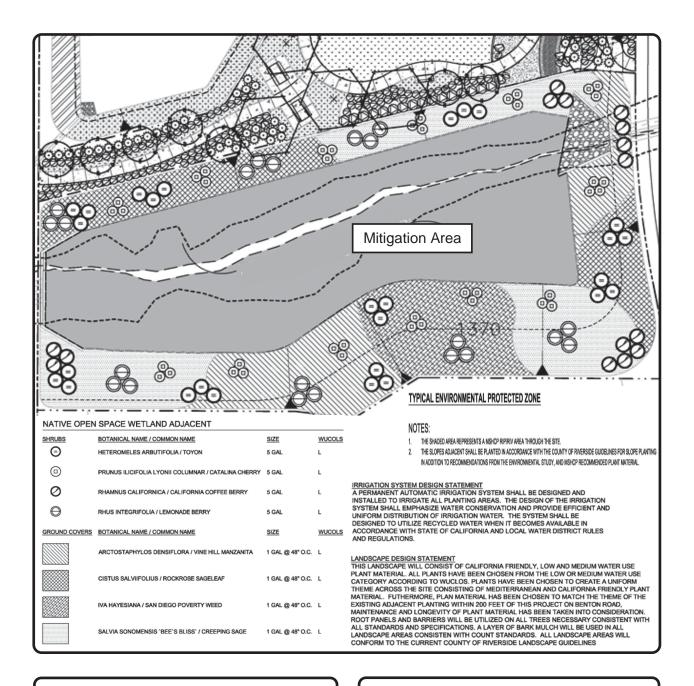


BIOLOGICAL AND CULTURAL INVESTIGATIONS AND MONITORING

RLCC-15-482 December 2016

# Figure 5b RWQCB Mitigation & Development Plan

(Photo obtained from Google Earth, 2/9/2016, Plan obtained from KWC Engineers, 6/7/2016)



BIOLOGICAL AND CULTURAL INVESTIGATIONS AND MONITORING

RLCC-15-482 December 2016

# Figure 6

# Landscape Plan

(Plan obtained from BLMA Landscape, 11/18/2016, Plan obtained from KWC Engineers, 6/7/2016)