CALIFORNIA REGIONAL WATER QUALITY CONTROL BOARD SAN DIEGO REGION

2375 Northside Drive, Suite.100, San Diego, CA 92108 Phone (619) 516-1990 • Fax (619) 516-1994 http://www.waterboards.ca.gov/sandiego/

Clean Water Act Section 401 Water Quality Certification and Waste Discharge Requirements for Discharge of Dredged and/or Fill Materials

PROJECT: Auburn Creek Channel Maintenance (MMP Maps 70

and 76) Project

Certification Number R9-2018-0076

WDID: 9 000003295

Reg. Meas. ID: 421039 Place ID: 846659 Party ID: 547569 Person ID: 554133

APPLICANT: City of San Diego

2781 Caminito Chollas, MS 44

San Diego, CA 92108

ACTION:

☐ Order for Low Impact Certification	☐ Order for Denial of Certification
☑ Order for Technically-conditioned Certification	☐ Enrollment in Isolated Waters Order No. 2004-004-DWQ
☑ Enrollment in SWRCB GWDR Order No. 2003-017-DWQ	

PROJECT DESCRIPTION

An application dated April 12, 2018 and amended on July 23, 2018 was submitted by City of San Diego (hereinafter Applicant), for Water Quality Certification pursuant to section 401 of the Clean Water Act (United States Code (USC) Title 33, section 1341) for the proposed Auburn Creek Channel Maintenance (MMP Maps 70 and 76) Project (Project). The California Regional Water Quality Control Board, San Diego Region (San Diego Water Board) deemed the application to be complete on August 22, 2018. The Applicant proposes to discharge dredged or fill material to waters of the United States and/or State associated with construction activity at the Project site. The Applicant has also applied for a Clean Water Act section 404 permit from the United States Army Corps of Engineers for the Project (USACE File No. SPL-2018-00276-SRR).

The Project is located within the City of San Diego, San Diego County, California in the channelized segments of Auburn Creek, south of Home Avenue, west of 46th Street, and east of Interstate 805 and immediately upstream of Fairmount Avenue (MMP Map 70, Reach 5) and south of Home Avenue, north and east of Spillman Drive, and west of Interstate 805 (MMP Map 76, Reach 1). The Project center readings are located at:

	Latitude	Longitude
Map 70 (Reach 5)	32.7288588	-117.09877
Map 76 (Reach 1)	32.723019	-117.105858

The Applicant has paid all required application and project fees for this Certification in the amount of \$2,256.00. On an annual basis, the Applicant shall also pay all active discharge fees and post discharge monitoring fees, as appropriate¹. On August 23, 2018, the San Diego Water Board provided public notice of the Project application pursuant to California Code of Regulations, title 23, section 3858 by posting information describing the Project on the San Diego Water Board's web site and providing a period of twenty-one days for public review and comment. No comments were received.

The Applicant proposes to perform channel maintenance activities within Reach 5 on Master Maintenance Program (MMP) Map 70 and Reach 1 on MMP Map 76 of Auburn Creek for the purpose of restoring their original design capacity and providing flood protection to property and for public safety. Channel maintenance involves removal of accumulated sediment and debris. The maintenance area includes 274 linear feet of unvegetated earthen-bottom channel with concrete banks (Map 70; up to 150 cubic yards of sediment) and 160 linear feet of unvegetated earthen-bottom channel (Map 76; up to 250 cubic yards of sediment).

Equipment involved in the maintenance will include a gradall, dozer, excavator, front-end loader, vactor, and dump truck. A 6-inch or smaller diversion pump will be placed at the upstream end of the maintenance area. Water will be pumped around the maintenance area in a pipe and discharged downstream of the maintenance area. Additional dewatering pump(s) may be used at various locations to remove ponded water prior to equipment entering the channel.

For Map 70, equipment will enter the channel via access areas located at 4333, 4355, and 4465-4467 Home Avenue through a paved commercial lot. For Map 76, equipment will enter the access area located at the rear of 4122 Spillman Dr. and an earthen ramp will be established to allow the dozer/front-end loader to enter the channel. The dozer and front-end loader will push material to the excavator/gradall, which will transfer the material to dump trucks for disposal at an authorized disposal site. The excavator will operate from the access/staging areas located along the northwest side of the channel. Additionally, street sweepers will sweep adjacent public rights-of-way and immediate truck loading sites nightly. Fueling will occur outside the channel, at least 150 feet from waters of the U.S./State. Upon completion of the maintenance, all temporary materials will be removed and equipment will be transported back to the City yard.

Project construction will permanently impact 0.17 acre (434 linear feet) of stream channel waters of the United States and/or State. The Applicant reports that the Project purpose cannot be practically accomplished in a manner which would avoid or result in less adverse impacts to aquatic resources considering all potential practicable alternatives, such as the potential for alternate available locations, designs, reductions in size, configuration or density. The stream channels will remain unvegetated earthen-bottom channels; therefore, compensatory mitigation is not required.

The work is expected to take approximately 17 days to complete. Additional Project details are provided in Attachments 2 and 3 of this Certification.

-

¹ Additional information regarding fees can be found electronically on the State Water Resources Control Board website at the following location: http://www.waterboards.ca.gov/water-issues/programs/cwa401/docs/dredgefillcalculator.xlsx

TABLE OF CONTENTS

I.	STANDARD CONDITIONS	4
II.	GENERAL CONDITIONS	4
III.	CONSTRUCTION BEST MANAGEMENT PRACTICES	7
IV.	PROJECT IMPACTS AND COMPENSATORY MITIGATION	9
٧.	MONITORING AND REPORTING REQUIREMENTS	10
VI.	NOTIFICATION REQUIREMENTS	14
VII.	CALIFORNIA ENVIRONMENTAL QUALITY ACT COMPLIANCE	16
VIII.	SAN DIEGO WATER BOARD CONTACT PERSON	16
IX.	WATER QUALITY CERTIFICATION	16

Attachments:

- 1. Definitions

- Project Location Maps
 Project Site Plans
 CEQA Mitigation Monitoring and Reporting Program

The San Diego Water Board has independently reviewed the record of the Project to analyze the extent and nature of proposed Project impacts to the water quality and beneficial uses of waters of the United States and/or State and associated compensatory mitigation required to offset impacts attributed to the Project. In accordance with this Certification, the Applicant may proceed with the Project under the following terms and conditions:

I. STANDARD CONDITIONS

Pursuant to section 3860 of title 23 of the California Code of Regulations, the following three standard conditions apply to <u>all</u> water quality certification actions:

- A. This Certification action is subject to modification or revocation upon administrative or judicial review, including review and amendment pursuant to section 13330 of the Water Code and chapter 28, article 6 (commencing with title 23, section 3867), of the California Code of Regulations.
- B. This Certification action is not intended and shall not be construed to apply to any discharge from any activity involving a hydroelectric facility and requiring a Federal Energy Regulatory Commission (FERC) license or an amendment to a FERC license unless the pertinent Certification application was filed pursuant to California Code of Regulations title 23, section 3855 subdivision (b), and that application specifically identified that a FERC license or amendment to a FERC license for a hydroelectric facility was being sought.
- C. This Certification action is conditioned upon total payment of any fee required under title 23, chapter 28 (commencing with section 3830) of California Code of Regulations and owed by the applicant.

II. GENERAL CONDITIONS

- A. **Term of Certification**. Water Quality Certification No. R9-2018-0076 (Certification) shall expire upon a) the expiration or retraction of the Clean Water Act section 404 (33 USC Title 33, section1344) permit issued by the U.S. Army Corps of Engineers for this Project, or b) five (5) years from the date of issuance of this Certification, whichever occurs first.
- B. **Duty to Comply.** The Applicant must comply with all conditions and requirements of this Certification. Any Certification noncompliance constitutes a violation of the Water Code and is grounds for enforcement action or Certification termination, revocation and reissuance, or modification.
- C. General Waste Discharge Requirements. The requirements of this Certification are enforceable through Water Quality Order No. 2003-0017-DWQ, Statewide General Waste Discharge Requirements for Discharges of Dredged or Fill Material that have Received State Water Quality Certification (Water Quality Order No. 2003-0017-DWQ). This provision shall apply irrespective of whether a) the federal permit for which the Certification was obtained is subsequently retracted or is expired, or b) the Certification is expired. Water Quality Order No. 2003-0017-DWQ is accessible at:

http://www.waterboards.ca.gov/water_issues/programs/cwa401/docs/generalorders/gowdr401regulated projects.pdf.

- D. **Project Conformance with Application.** All water quality protection measures and BMPs described in the application and supplemental information for water quality certification are incorporated by reference into this Certification as if fully stated herein. Notwithstanding any more specific conditions in this Certification, the Applicant shall construct, implement and comply with all water quality protection measures and BMPs described in the application and supplemental information. The conditions within this Certification shall supersede conflicting provisions within the application and supplemental information submitted as part of this Certification action.
- E. **Project Conformance with Water Quality Control Plans or Policies**. Notwithstanding any more specific conditions in this Certification, the Project shall be constructed in a manner consistent with the Basin Plan and any other applicable water quality control plans or policies adopted or approved pursuant to the Porter Cologne Water Quality Act (Division 7, commencing with Water Code Section 13000) or section 303 of the Clean Water Act (33 USC section 1313). The Basin Plan is accessible at:

http://www.waterboards.ca.gov/sandiego/water_issues/programs/basin_plan/index.shtml

- F. **Project Modification**. The Applicant must submit any changes to the Project, including Project operation, which would have a significant or material effect on the findings, conclusions, or conditions of this Certification, to the San Diego Water Board for prior review and written approval. If the San Diego Water Board is not notified of a significant change to the Project, it will be considered a violation of this Certification.
- G. **Certification Distribution Posting**. During Project construction, the Applicant must maintain a copy of this Certification at the Project site. This Certification must be available at all times to site personnel and agencies. A copy of this Certification shall also be provided to any contractor or subcontractor performing construction work, and the copy shall remain in their possession at the Project site.
- H. **Inspection and Entry**. The Applicant must allow the San Diego Water Board or the State Water Resources Control Board, and/or their authorized representative(s) (including an authorized contractor acting as their representative), upon the presentation of credentials and other documents as may be required under law, to:
 - Enter upon the Project or Compensatory Mitigation site(s) premises where a regulated facility or activity is located or conducted, or where records must be kept under the conditions of this Certification;
 - 2. Have access to and copy, at reasonable times, any records that must be kept under the conditions of this Certification;

Certification; and

- 3. Inspect, at reasonable times, any facilities, equipment (including monitoring and control equipment), practices, or operations regulated or required under this
- 4. Sample or monitor, at reasonable times, for the purposes of assuring Certification compliance, or as otherwise authorized by the Clean Water Act or Water Code, any substances or parameters at any location.
- I. Enforcement Notification. In the event of any violation or threatened violation of the conditions of this Certification, the violation or threatened violation shall be subject to any remedies, penalties, process or sanctions as provided for under State law. For purposes of section 401(d) of the Clean Water Act, the applicability of any State law authorizing remedies, penalties, process or sanctions for the violation or threatened violation constitutes a limitation necessary to assure compliance with the water quality standards and other pertinent requirements incorporated into this Certification.
- J. **Certification Actions**. This Certification may be modified, revoked and reissued, or terminated for cause including but not limited to the following:
 - 1. Violation of any term or condition of this Certification;
 - Monitoring results indicate that continued Project activities could violate water quality objectives or impair the beneficial uses of Auburn Creek, Chollas Creek, San Diego Bay, or their tributaries;
 - 3. Obtaining this Certification by misrepresentation or failure to disclose fully all relevant facts:
 - 4. A change in any condition that requires either a temporary or permanent reduction or elimination of the authorized discharge; and
 - 5. Incorporation of any new or revised water quality standards and implementation plans adopted or approved pursuant to the Porter-Cologne Water Quality Control Act or section 303 of the Clean Water Act.

The filing of a request by the Applicant for modification, revocation and reissuance, or termination, or a notification of planned changes or anticipated noncompliance does not stay any Certification condition.

- K. **Duty to Provide Information**. The Applicant shall furnish to the San Diego Water Board, within a reasonable time, any information which the San Diego Water Board may request to determine whether cause exists for modifying, revoking and reissuing, or terminating this Certification or to determine compliance with this Certification.
- L. **Property Rights**. This Certification does not convey any property rights of any sort, or any exclusive privilege.

M. Petitions. Any person aggrieved by this action of the San Diego Water Board may petition the State Water Resources Control Board (State Water Board) to review the action in accordance with the California Code of Regulations, title 23, sections 3867 and following. The State Water Board must receive the petition by 5:00 p.m., 30 days after the date of this Certification. Copies of the law and regulations applicable to filing petitions may be found on the Internet at: http://www.waterboards.ca.gov/public notices/petitions/water quality or will be provided upon request.

III. CONSTRUCTION BEST MANAGEMENT PRACTICES

- A. **Approvals to Commence Construction**. The Applicant shall not commence Project construction until all necessary federal, State, and local approvals are obtained.
- B. **Personnel Education.** Prior to the start of the Project, and annually thereafter, the Applicant must educate all personnel on the requirements in this Certification, pollution prevention measures, spill response measures, and BMP implementation and maintenance measures.
- C. **Spill Containment Materials.** The Applicant must, at all times, maintain appropriate types and sufficient quantities of materials on-site to contain any spill or inadvertent release of materials that may cause a condition of pollution or nuisance if the materials reach waters of the United States and/or State.
- D. General Construction Storm Water Permit. Prior to start of Project construction, the Applicant must, as applicable, obtain coverage under, and comply with, the requirements of State Water Resources Control Board Water Quality Order No. 2009-0009-DWQ, the General Permit for Storm Water Discharges Associated with Construction and Land Disturbance Activity, (General Construction Storm Water Permit) and any reissuance. If Project construction activities do not require coverage under the General Construction Storm Water Permit, the Applicant must develop and implement a runoff management plan (or equivalent construction BMP plan) to prevent the discharge of sediment and other pollutants during construction activities.
- E. **Waste Management.** The Applicant must properly manage, store, treat, and dispose of wastes in accordance with applicable federal, state, and local laws and regulations. Waste management shall be implemented to avoid or minimize exposure of wastes to precipitation or storm water runoff. The storage, handling, treatment, or disposal of waste shall not create conditions of pollution, contamination or nuisance as defined in Water Code section 13050. Upon Project completion, all Project generated debris, building materials, excess material, waste, and trash shall be removed from the Project site(s) for disposal at an authorized landfill or other disposal site in compliance with federal, state and local laws and regulations.

- F. Waste Management. Except for a discharge permitted under this Certification, the dumping, deposition, or discharge of trash, rubbish, unset cement or asphalt, concrete, grout, damaged concrete or asphalt, concrete or asphalt spoils, wash water, organic or earthen material, steel, sawdust or other construction debris waste from Project activities directly into waters of the United States and or State, or adjacent to such waters in any manner which may permit its being transported into the waters, is prohibited.
- G. Downstream Erosion. Discharges of concentrated flow during construction or after Project completion must not cause downstream erosion or damage to properties or stream habitat.
- H. **Construction Equipment**. All equipment must be washed prior to transport to the Project site and must be free of sediment, debris, and foreign matter. All equipment used in direct contact with surface water shall be steam cleaned prior to use. All equipment using gas, oil, hydraulic fluid, or other petroleum products shall be inspected for leaks prior to use and shall be monitored for leakage. Stationary equipment (e.g., motors, pumps, generator, etc.) shall be positioned over drip pans or other types of containment.
- I. Process Water. Water containing mud, silt, or other pollutants from equipment washing or other activities, must not be discharged to waters of the United States and/or State or placed in locations that may be subjected to storm water runoff flows. Pollutants discharged to areas within a stream diversion must be removed at the end of each work day or sooner if rain is predicted.
- J. Surface Water Diversion. All surface waters, including ponded waters, must be diverted away from areas of active grading, construction, excavation, vegetation removal, and/or any other activity which may result in a discharge to the receiving water. Diversion activities must not result in the degradation of beneficial uses or exceedance of the receiving water quality objectives. Any temporary dam or other artificial obstruction constructed must only be built from materials such as clean gravel which will cause little or no siltation. Normal flows must be restored to the affected stream immediately upon completion of work at that location.
- K. Re-vegetation and Stabilization. All areas that have 14 or more days of inactivity must be stabilized within 14 days of the last activity. The Applicant shall implement and maintain BMPs to prevent erosion of the rough graded areas. After completion of grading, all areas must be re-vegetated with native species appropriate for the area. The re-vegetation palette must not contain any plants listed on the California Invasive Plant Council Invasive Plant Inventory, which can be accessed at http://www.cal-ipc.org/ip/inventory/.

- L. Hazardous Materials. Except as authorized by this Certification, substances hazardous to aquatic life including, but not limited to, petroleum products, unused cement/concrete, asphalt, and coating materials, must be prevented from contaminating the soil and/or entering waters of the United States and/or State. BMPs must be implemented to prevent such discharges during each Project activity involving hazardous materials.
- M. Vegetation Removal. Removal of vegetation must occur by hand, mechanically, or through application of United States Environmental Protection Agency (USEPA) approved herbicides deployed using applicable BMPs to minimize adverse effects to beneficial uses of waters of the United States and/or State. Discharges related to the application of aquatic pesticides within waters of the United States must be done in compliance with State Water Resources Control Board Water Quality Order No. 2004-0009-DWQ, the Statewide General National Pollution Discharge Elimination System Permit for the Discharge of Aquatic Weed Control in Waters of the United States, and any subsequent reissuance as applicable.
- N. **Limits of Disturbance.** The Applicant shall clearly define the limits of Project disturbance to waters of the United States and/or State using highly visible markers such as flag markers, construction fencing, or silt barriers prior to commencement of Project construction activities within those areas.
- O. On-site Qualified Biologist. The Applicant shall designate an on-site qualified biologist to monitor Project construction activities within or adjacent to waters of the United States and/or State to ensure compliance with the Certification requirements. The biologist shall be given the authority to stop all work on-site if a violation of this Certification occurs or has the potential to occur. Records and field notes of the biologist's activities shall be kept on-site and made available for review upon request by the San Diego Water Board.
- P. Beneficial Use Protection. The Applicant must take all necessary measures to protect the beneficial uses of waters of Auburn Creek, Chollas Creek, San Diego Bay, or their tributaries. This Certification requires compliance with all applicable requirements of the Basin Plan. If at any time, an unauthorized discharge to surface waters (including rivers or streams) occurs or monitoring indicates that the Project is violating, or threatens to violate, water quality objectives, the associated Project activities shall cease immediately and the San Diego Water Board shall be notified in accordance with Notification Requirement VI.B of this Certification. Associated Project activities may not resume without approval from the San Diego Water Board.

IV. PROJECT IMPACTS AND COMPENSATORY MITIGATION

A. **Project Impact Avoidance and Minimization**. The Project must avoid and minimize adverse impacts to waters of the United States and/or State to the maximum extent practicable.

Certification No. R9-2018-0076

B. **Project Impacts and Compensatory Mitigation.** Unavoidable Project impacts to Auburn Creek within the Chollas Creek Watershed (within the Pueblo Hydrologic Unit) must not exceed the type and magnitude of impacts described in the table below. At a minimum, compensatory mitigation required to offset unavoidable temporary and permanent Project impacts to waters of the United States and/or State must be achieved as described in the table below:

	Impacts (acres)	Impacts (linear ft.)	Mitigation for Impacts (acres)	Mitigation Ratio (area mitigated :area impacted)	Mitigation for Impacts (linear ft.)	Mitigation Ratio (linear feet mitigated :linear feet impacted)
Permanent Impacts						
MMP Map 70 – Reach 5						
Unvegetated Stream Channel – Earthen- bottom Channel	0.11ª	274ª	NA	NA	NA	NA
MMP Map 76 – Reach 1		l		1		
Unvegetated Stream Channel – Earthen- bottom Channel	0.06 ^b	160 ^b	NA	NA	NA	NA

NA - Not applicable.

- a. Excavation of 150 cubic yards of trash, debris, and sediment from 0.11 acre of earthen-bottom stream channel within Reach 5 of Auburn Creek, a non-wetland water of the U.S. and/or State, to restore the design capacity of the channel for flood control purposes.
- b. Excavation of 250 cubic yards of trash, debris, and sediment from 0.11 acre of earthen-bottom stream channel within Reach 1 of Auburn Creek, a water of the U.S. and/or State, to restore design capacity of the channel for flood control purposes.
 - C. Temporary Project Impact Areas. The Applicant must restore all areas of temporary impacts and all other areas of temporary disturbance which could result in a discharge or a threatened discharge of pollutants to waters of the United States and/or State. Restoration must include grading of disturbed areas to pre-project contours and revegetation with native species. The Applicant must implement all necessary BMPs to control erosion and runoff from areas associated with the Project.

V. MONITORING AND REPORTING REQUIREMENTS

- A. **Representative Monitoring**. Samples and measurements taken for the purpose of monitoring under this Certification shall be representative of the monitored activity.
- B. **Monitoring Reports**. Monitoring results shall be reported to the San Diego Water Board at the intervals specified in section V of this Certification.

- C. **Monitoring and Reporting Revisions**. The San Diego Water Board may make revisions to the monitoring program at any time during the term of this Certification and may reduce or increase the number of parameters to be monitored, locations monitored, the frequency of monitoring, or the number and size of samples collected.
- D. **Records of Monitoring Information.** Records of monitoring information shall include:
 - 1. The date, exact place, and time of sampling or measurements;
 - 2. The individual(s) who performed the sampling or measurements;
 - 3. The date(s) analyses were performed;
 - 4. The individual(s) who performed the analyses;
 - 5. The analytical techniques or methods used; and
 - 6. The results of such analyses.
- E. **Geographic Information System Data.** The Applicant must submit Geographic Information System (GIS) shape files of the Project impact sites within 30 days of the start of project construction and GIS shape files of the Project mitigation sites within 30 days of mitigation installation. All impact and mitigation site shape files must be polygons. Two GPS readings (points) must be taken on each line of the polygon and the polygon must have a minimum of 10 points. GIS metadata must also be submitted.
- F. **Annual Project Progress Reports.** The Applicant must submit annual Project progress reports describing compliance with all requirements of this Certification to the San Diego Water Board prior to **March 1** of each year following the issuance of this Certification, until the Project has reached completion. Annual Project Progress Reports must be submitted even if Project construction has not begun. The monitoring period for each Annual Project Progress Report shall be January 1st through December 31st of each year. Annual Project Progress Reports must include, at a minimum, the following:
 - 1. **Project Status and Compliance Reporting.** The Annual Project Progress Report must include the following Project status and compliance information:
 - a. The names, qualifications, and affiliations of the persons contributing to the report;
 - The status, progress, and anticipated schedule for completion of Project construction activities including the installation and operational status of best management practices project features for erosion and storm water quality treatment;

- c. A description of Project construction delays encountered or anticipated that may affect the schedule for construction completion; and
- d. A description of each incident of noncompliance during the annual monitoring period and its cause, the period of the noncompliance including exact dates and times, and if the noncompliance has not been corrected, the anticipated time it is expected to continue; and the steps taken or planned to reduce, eliminate, and prevent reoccurrence of the noncompliance.
- G. **Final Project Completion Report.** The Applicant must submit a Final Project Completion Report to the San Diego Water Board **within 30 days of completion of the Project.** The final report must include the following information:
 - 1. Date of construction initiation;
 - 2. Date of construction completion;
 - 3. BMP installation and operational status for the Project;
 - 4. As-built drawings of the Project, no bigger than 11"X17"; and
 - 5. Photo documentation of implemented post-construction BMPs and all areas of permanent and temporary impacts, prior to and after project construction. Photo documentation must be conducted in accordance with guidelines posted at http://www.waterboards.ca.gov/sandiego/water_issues/programs/401_certification/docs/StreamPhotoDocSOP.pdf. In addition, photo documentation must include Global Positioning System (GPS) coordinates for each of the photo points referenced.
- H. Reporting Authority. The submittal of information required under this Certification, or in response to a suspected violation of any condition of this Certification, is required pursuant to Water Code section 13267 and 13383. Civil liability may be administratively imposed by the San Diego Water Board for failure to submit information pursuant to Water Code sections 13268 or 13385.
- I. Electronic Document Submittal. The Applicant must submit all reports and information required under this Certification in electronic format via e-mail to SanDiego@waterboards.ca.gov. Documents over 50 megabytes will not be accepted via e-mail and must be placed on a disc and delivered to:

California Regional Water Quality Control Board San Diego Region Attn: 401 Certification No. R9-2018-0076:846659:Ihonma 2375 Northside Drive, Suite 100 San Diego, California 92108 Each electronic document must be submitted as a single file, in Portable Document Format (PDF), and converted to text searchable format using Optical Character Recognition (OCR). All electronic documents must include scanned copies of all signature pages; electronic signatures will not be accepted. Electronic documents submitted to the San Diego Water Board must include the following identification numbers in the header or subject line: Certification No. R9-2018-0076:846659:lhonma.

- J. **Document Signatory Requirements**. All applications, reports, or information submitted to the San Diego Water Board must be signed as follows:
 - 1. For a corporation, by a responsible corporate officer of at least the level of vice president.
 - 2. For a partnership or sole proprietorship, by a general partner or proprietor, respectively.
 - 3. For a municipality, or a state, federal, or other public agency, by either a principal executive officer or ranking elected official.
 - 4. A duly authorized representative may sign applications, reports, or information if:
 - a. The authorization is made in writing by a person described above.
 - b. The authorization specifies either an individual or position having responsibility for the overall operation of the regulated activity.
 - c. The written authorization is submitted to the San Diego Water Board Executive Officer.

If such authorization is no longer accurate because a different individual or position has responsibility for the overall operation of the Project, a new authorization satisfying the above requirements must be submitted to the San Diego Water Board prior to or together with any reports, information, or applications, to be signed by an authorized representative.

K. **Document Certification Requirements**. All applications, reports, or information submitted to the San Diego Water Board must be certified as follows:

"I certify under penalty of law that I have personally examined and am familiar with the information submitted in this document and all attachments and that, based on my inquiry of those individuals immediately responsible for obtaining the information, I believe that the information is true, accurate, and complete. I am aware that there are significant penalties for submitting false information, including the possibility of fine and imprisonment."

Certification No. R9-2018-0076

VI. NOTIFICATION REQUIREMENTS

- A. **Discharge Commencement Notification**. The Applicant must notify the San Diego Water Board in writing **at least 5 days prior to** the start of Project construction.
- B. Twenty-Four Hour Non-Compliance Reporting. The Applicant shall report any noncompliance which may endanger health or the environment. Any such information shall be provided orally to the San Diego Water Board within 24 hours from the time the Applicant becomes aware of the circumstances. A written submission shall also be provided within five days of the time the Applicant becomes aware of the circumstances. The written submission shall contain a description of the noncompliance and its cause; the period of noncompliance, including exact dates and times, and if the noncompliance has not been corrected; the anticipated time it is expected to continue; and steps taken or planned to reduce, eliminate, and prevent recurrence of the noncompliance. The San Diego Water Board, or an authorized representative, may waive the written report on a case-by-case basis if the oral report has been received within 24 hours.
- C. Hazardous Substance Discharge. Except as provided in Water Code section 13271(b), any person who, without regard to intent or negligence, causes or permits any hazardous substance or sewage to be discharged in or on any waters of the State, shall as soon as (a) that person has knowledge of the discharge, (b) notification is possible, and (c) notification can be provided without substantially impeding cleanup or other emergency measures, immediately notify the County of San Diego, in accordance with California Health and Safety Code section 5411.5 and the California Office of Emergency Services of the discharge in accordance with the spill reporting provision of the State toxic disaster contingency plan adopted pursuant to Government Code Title 2, Division 1, Chapter 7, Article 3.7 (commencing with section 8574.17), and immediately notify the State Water Board or the San Diego Water Board of the discharge. This provision does not require reporting of any discharge of less than a reportable quantity as provided for under subdivisions (f) and (g) of section 13271 of the Water Code unless the Applicant is in violation of a Basin Plan prohibition.
- D. **Oil or Petroleum Product Discharge.** Except as provided in Water Code section 13272(b), any person who without regard to intent or negligence, causes or permits any oil or petroleum product to be discharged in or on any waters of the State, or discharged or deposited where it is, or probably will be, discharged in or on any waters of the State, shall, as soon as (a) such person has knowledge of the discharge, (b) notification is possible, and (c) notification can be provided without substantially impeding cleanup or other emergency measures, immediately notify the California Office of Emergency Services of the discharge in accordance with the spill reporting provision of the State oil spill contingency plan adopted pursuant to Government Code Title 2, Division 1, Chapter 7, Article 3.7 (commencing with section 8574.1). This requirement does not require reporting of any discharge of less than 42 gallons unless the discharge is also required to be reported pursuant to Clean Water Act section 311, or the discharge is in violation of a Basin Plan prohibition.

- E. **Anticipated Noncompliance**. The Applicant shall give advance notice to the San Diego Water Board of any planned changes in the Project or the Compensatory Mitigation project which may result in noncompliance with Certification conditions or requirements.
- F. **Transfers.** This Certification is not transferable in its entirety or in part to any person or organization except after notice to the San Diego Water Board in accordance with the following terms:
 - 1. **Transfer of Property Ownership:** The Applicant must notify the San Diego Water Board of any change in ownership of the Project area. Notification of change in ownership must include, but not be limited to, a statement that the Applicant has provided the purchaser with a copy of the Section 401 Water Quality Certification and that the purchaser understands and accepts the certification requirements and the obligation to implement them or be subject to liability for failure to do so; the seller and purchaser must sign and date the notification and provide such notification to the San Diego Water Board within 10 days of the transfer of ownership.
 - 2. Transfer of Mitigation Responsibility: Any notification of transfer of responsibilities to satisfy the mitigation requirements set forth in this Certification must include a signed statement from an authorized representative of the new party (transferee) demonstrating acceptance and understanding of the responsibility to comply with and fully satisfy the mitigation conditions and agreement that failure to comply with the mitigation conditions and associated requirements may subject the transferee to enforcement by the San Diego Water Board under Water Code section 13385, subdivision (a). Notification of transfer of responsibilities meeting the above conditions must be provided to the San Diego Water Board within 10 days of the transfer date.
 - 3. Transfer of Post-Construction BMP Maintenance Responsibility: The Applicant assumes responsibility for the inspection and maintenance of all post-construction structural BMPs until such responsibility is legally transferred to another entity. At the time maintenance responsibility for post-construction BMPs is legally transferred the Applicant must submit to the San Diego Water Board a copy of such documentation and must provide the transferee with a copy of a long-term BMP maintenance plan that complies with manufacturer specifications. The Applicant must provide such notification to the San Diego Water Board within 10 days of the transfer of BMP maintenance responsibility.

Upon properly noticed transfers of responsibility, the transferee assumes responsibility for compliance with this Certification and references in this Certification to the Applicant will be interpreted to refer to the transferee as appropriate. Transfer of responsibility does not necessarily relieve the Applicant of responsibility for compliance with this Certification in the event that a transferee fails to comply.

VII. CALIFORNIA ENVIRONMENTAL QUALITY ACT COMPLIANCE

- A. The City of San Diego is the Lead Agency under the California Environmental Quality Act (CEQA) (Public Resources Code section 21000, et seq.) section 21067, and CEQA Guidelines (California Code of Regulations, title 14, section 15000 et seq.) section 15367, and has filed a Notice of Determination dated October 28, 2011 for the Final Recirculated Program Environmental Impacts Report (PEIR) titled *Master Storm Water System Maintenance Program* (State Clearing House Number 2004101032). The Lead Agency has determined the Project will have a significant effect on the environment and mitigation measures were made a condition of the Project.
- B. The San Diego Water Board is a Responsible Agency under CEQA (Public Resources Code section 21069; CEQA Guidelines section 15381). The San Diego Water Board has considered the Lead Agency's PEIR and finds that the Project as proposed will have a significant effect on resources within the San Diego Water Board's purview.
- C. The San Diego Water Board has required mitigation measures as a condition of this Certification to avoid or reduce the environmental effects of the Project to resources within the Board's purview to a less than significant level.
- D. The Lead Agency has adopted a mitigation monitoring and reporting program pursuant to Public Resources Code section 21081.6 and CEQA Guidelines section 15097 to ensure that mitigation measures and revisions to the Project identified in the PEIR are implemented. The Mitigation Monitoring and Reporting Program (MMRP) is included and incorporated by reference in Attachment 4 to this Certification. The Applicant shall implement the Lead Agency's MMRP described in the PEIR, as it pertains to resources within the San Diego Water Board's purview. The San Diego Water Board has imposed additional MMRP requirements as specified in sections V and VI of this Certification.
- E. As a Responsible Agency under CEQA, the San Diego Water Board will file a Notice of Determination in accordance with CEQA Guidelines section 15096 subdivision (i).

VIII. SAN DIEGO WATER BOARD CONTACT PERSON

Lisa Honma, Environmental Scientist

Telephone: (619) 521-3367

Email: <u>Lisa.Honma@waterboards.ca.gov</u>

IX. WATER QUALITY CERTIFICATION

I hereby certify that the proposed discharge from the Auburn Creek Channel Maintenance (MMP Maps 70 and 76) Project (Certification No. R9-2018-0076) will comply with the applicable provisions of sections 301 ("Effluent Limitations"), 302 ("Water Quality Related Effluent Limitations"), 303 ("Water Quality Standards and Implementation Plans"), 306 ("National Standards of Performance"), and 307 ("Toxic and Pretreatment Effluent Standards") of the Clean Water Act. This discharge is also regulated under State Water Board Order No. 2003-0017-DWQ, "Statewide General Waste Discharge Requirements for Dredged or Fill Discharges that have Received State Water Quality Certification (General WDRs)," which requires compliance with all conditions of this Water Quality Certification.

Please note that enrollment under Order No. 2003-017-DWQ is conditional and, should new information come to our attention that indicates a water quality problem, the San Diego Water Board may issue individual waste discharge requirements at that time.

Except insofar as may be modified by any preceding conditions, all Certification actions are contingent on (a) the discharge being limited to, and all proposed mitigation being completed in strict compliance with, the applicants' Project description and/or the description in this Certification, and (b) compliance with all applicable requirements of the Basin Plan.

I, David W. Gibson, Executive Officer, do hereby certify the forgoing is a full, true, and correct copy of Certification No. R9-2018-0076 issued on September 14, 2018.

DAVID W. GIBSON

Executive Officer

San Diego Water Board

14 Sept. 2018

Date

ATTACHMENT 1 DEFINITIONS

Activity - when used in reference to a permit means any action, undertaking, or project including, but not limited to, construction, operation, maintenance, repair, modification, and restoration which may result in any discharge to waters of the state.

Buffer - means an upland, wetland, and/or riparian area that protects and/or enhances aquatic resource functions associated with wetlands, rivers, streams, lakes, marine, and estuarine systems from disturbances associated with adjacent land uses.

California Rapid Assessment Method (CRAM) - is a wetland assessment method intended to provide a rapid, scientifically-defensible and repeatable assessment methodology to monitor status and trends in the conditions of wetlands for applications throughout the state. It can also be used to assess the performance of compensatory mitigation projects and restoration projects. CRAM provides an assessment of overall ecological condition in terms of four attributes: landscape context and buffer, hydrology, physical structure and biotic structure. CRAM also includes an assessment of key stressors that may be affecting wetland condition and a "field to PC" data management tool (eCRAM) to ensure consistency and quality of data produced with the method.

Compensatory Mitigation Project - means compensatory mitigation implemented by the Applicant as a requirement of this Certification (i.e., applicant -responsible mitigation), or by a mitigation bank or an in-lieu fee program.

Discharge of dredged material – means any addition of dredged material into, including redeposit of dredged material other than incidental fallback within, the waters of the United States and/or State.

Discharge of fill material – means the addition of fill material into waters of the United States and/or State.

Dredged material – means material that is excavated or dredged from waters of the United States and/or State.

Ecological Success Performance Standards – means observable or measurable physical (including hydrological), chemical, and/or biological attributes that are used to determine if a compensatory mitigation project meets its objectives.

Enhancement – means the manipulation of the physical, chemical, or biological characteristics of an aquatic resource to improve a specific aquatic resource function(s). Enhancement results in the gain of selected aquatic resource function(s), but may also lead to a decline in other aquatic resource function(s). Enhancement does not result in a gain in aquatic resource area.

Establishment – means the manipulation of the physical, chemical, or biological characteristics present to develop an aquatic resource that did not previously exist. Creation results in a gain in aquatic resource area.

Fill material – means any material used for the primary purpose of replacing an aquatic area with dry land or of changing the bottom elevation of a water body.

Isolated wetland – means a wetland with no surface water connection to other aquatic resources.

Mitigation Bank – means a site, or suite of sites, where resources (e.g., wetlands, streams, riparian areas) are restored, established, enhanced, and/or preserved for the purpose of providing mitigation for impacts authorized by this Certification.

Preservation - means the removal of a threat to, or preventing the decline of, aquatic resources by an action in or near those aquatic resources. This term includes activities commonly associated with the protection and maintenance of aquatic resources through the implementation of appropriate legal and physical mechanisms. Preservation does not result in a gain of aquatic resource area or functions.

Re-establishment - means the manipulation of the physical, chemical, or biological characteristics of a site with the goal of returning natural/ historic functions to a former aquatic resource. Re-establishment results in rebuilding a former aquatic resource and results in a gain in aquatic resource area and functions.

Rehabilitation - means the manipulation of the physical, chemical, or biological characteristics of a site with the goal of repairing natural/ historic functions to a degraded aquatic resource. Rehabilitation results in a gain in aquatic resource function, but does not result in a gain in aquatic resource area.

Restoration - means the manipulation of the physical, chemical, or biological characteristics of a site with the goal of returning natural/historic functions to a former or degraded aquatic resource. For the purpose of tracking net gains in aquatic resource area, restoration is divided into two categories: re-establishment and rehabilitation.

Start of Project Construction - For the purpose of this Certification, "start of Project construction" means to engage in a program of on-site construction, including site clearing, grading, dredging, landfilling, changing equipment, substituting equipment, or even moving the location of equipment specifically designed for a stationary source in preparation for the fabrication, erection or installation of the building components of the stationary source within waters of the United States and/or State.

Uplands - means non-wetland areas that lack any field-based indicators of wetlands or other aquatic conditions. Uplands are generally well-drained and occur above (i.e., up-slope) from nearby aquatic areas. Wetlands can, however, be entirely surrounded by uplands. For example, some natural seeps and constructed stock ponds lack aboveground hydrological connection to other aquatic areas. In the watershed context, uplands comprise the landscape matrix in which aquatic areas form. They are the primary sources of sediment, surface runoff, and associated chemicals that are deposited in aquatic areas or transported through them.

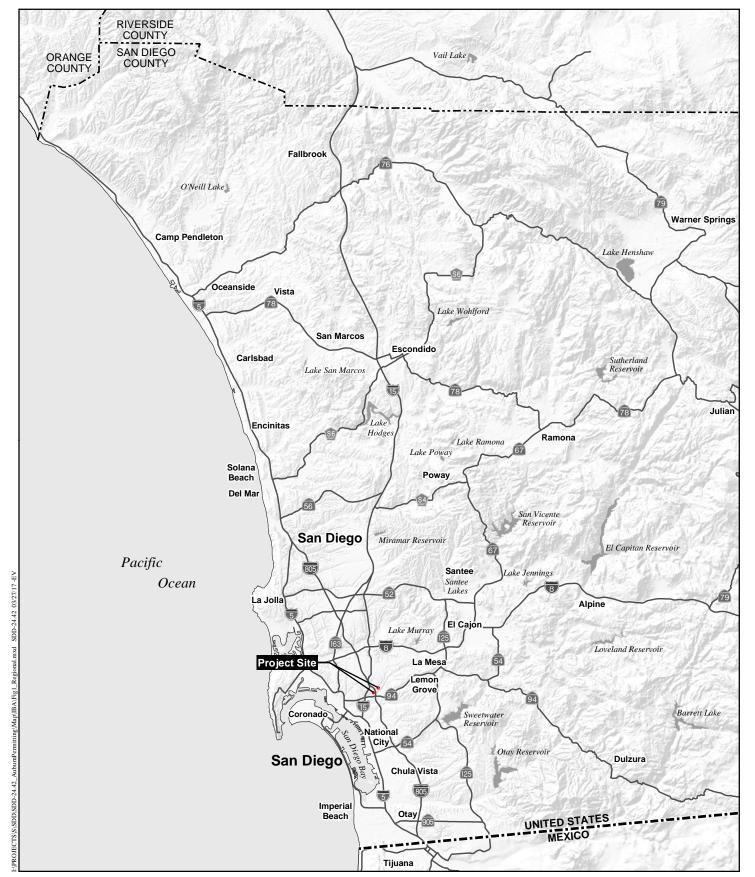
Water quality objectives and other appropriate requirements of state law – means the water quality objectives and beneficial uses as specified in the appropriate water quality control plan(s); the applicable provisions of sections 301, 302, 303, 306, and 307 of the Clean Water Act; and any other appropriate requirement of state law.

Waters of the State - means any surface water or groundwater, including saline waters, within the boundaries of the State. [Water Code section13050, subd. (e)].

ATTACHMENT 2 PROJECT LOCATION MAPS

Figure 1 – Regional Location Map

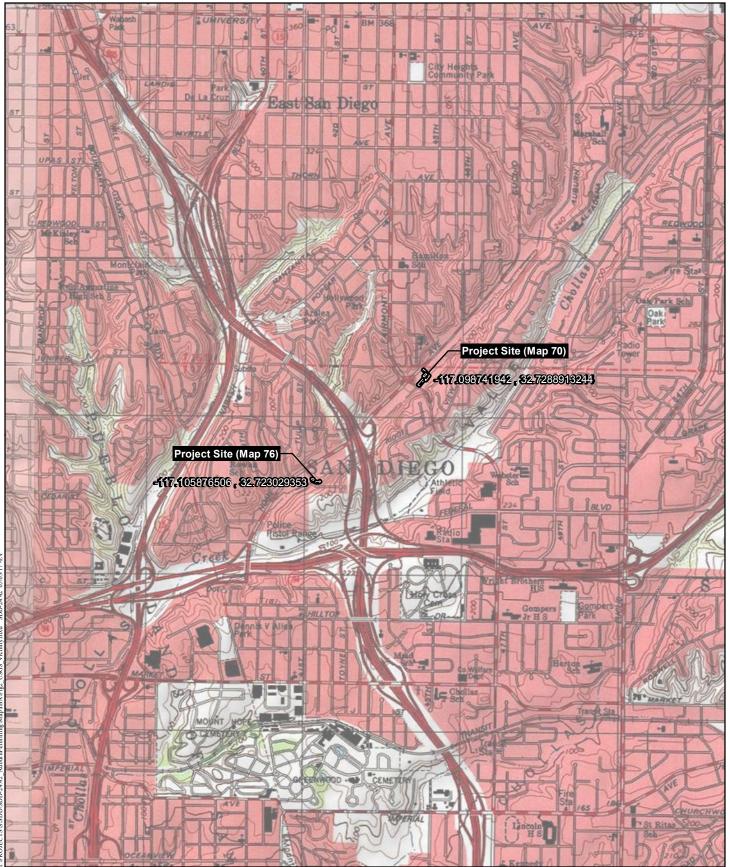
Figure 2 – Project Vicinity (USGS Topography)
Figure 3 – Project Vicinity (Aerial Photograph)



Regional Location Map







Quad: 7.5' National City (USGS) Note: sites are in un-sectioned lands in Township 17 South, Range 2 West

Project Vicinity (USGS Topography)







Project Vicinity (Aerial Photograph)





ATTACHMENT 3 PROJECT SITE PLANS

- Figure 5a Existing Vegetation and Sensitive Biological Resources, Auburn Creek
 Channel Map 70/Reach 5
- Figure 5b Existing Vegetation and Sensitive Biological Resources, Auburn Creek
 Channel Map 76/Reach 1
- Figure 7a Jurisdictional Delineation, Auburn Creek Channel Map 70/Reach 5
- Figure 7b Jurisdictional Delineation, Auburn Creek Channel Map 76/Reach 1
- Maintenance Plans for Auburn Creek Channel MMP Map #70 & 76, Sheets 1-D through 5-D



 $Existing\ Vegetation\ and\ Sensitive\ Biological\ Resources,\ Auburn\ Creek\ Channel-Map\ 70/Reach\ 5$








Existing Vegetation and Sensitive Biological Resources, Auburn Creek Channel – Map 76/Reach 1

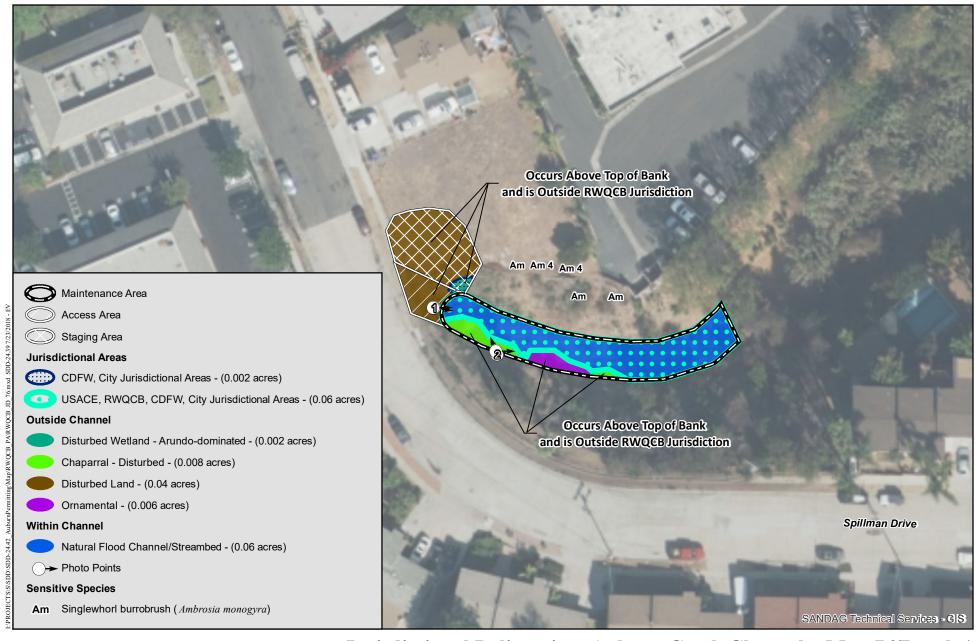




Jurisdictional Delineation, Auburn Creek Channel – Map 70/Reach 5







Jurisdictional Delineation, Auburn Creek Channel - Map 76/Reach 1





GENERAL NOTES

1. APPROVAL OF THESE PLANS BY THE CITY ENGINEER DOES NOT AUTHORIZE ANY WORK TO BE PERFORMED UNTIL A PERMIT HAS BEEN ISSUED.

2. THE CONTRACTOR SHALL BE RESPONSIBLE FOR SURVEY MONUMENTS AND/OR VERTICAL CONTROL BENCHMARKS WHICH ARE DISTURBED OR DESTROYED BY CONSTRUCTION. A LAND SURVEYOR MUST FIELD LOCATE, REFERENCE, AND/OR PRESERVE ALL HISTORICAL OR CONTROLLING MONUMENTS. IF DESTROYED, SUCH MONUMENTS SHALL BE REPLACED WITH APPROPRIATE MONUMENTS BY A LAND SURVEYOR, A CORNER RECORD OR RECORD OF SURVEY, AS APPROPRIATE SHALL BE FILED AS REQUIRED BY THE PROFESSIONAL LAND SURVEYORS ACT. IF ANY VERTICAL CONTROL IS TO BE DISTURBED OR DESTROYED, THE CITY OF SAN DIEGO FIELD SURVEY SECTION MUST BE NOTIFIED, IN WRITING, AT LEAST 3 DAYS PRIOR TO THE CONSTRUCTION. THE CONTRACTOR WILL BE RESPONSIBLE FOR THE COST OF REPLACING ANY VERTICAL CONTROL BENCHMARKS DESTROYED BY THE CONSTRUCTION.

3. IMPORTANT NOTICE: SECTION 4216 OF THE GOVERNMENT CODE REQUIRES A DIG ALERT IDENTIFICATION NUMBER BE ISSUED BEFORE A "PERMIT TO EXCAVATE" WILL BE VALID. FOR YOUR DIG ALERT I.D. NUMBER, CALL UNDERGROUND SERVICE ALERT, TOLL FREE 1-800-422-4133, TWO DAYS BEFORE YOU DIG.

4. CONTRACTOR SHALL IMPLEMENT AN EROSION AND SEDIMENT CONTROL PROGRAM DURING THE PROJECT GRADING AND/OR CONSTRUCTION ACTIVITIES, THE PROGRAM SHALL MEET ALL APPLICABLE REQUIREMENTS OF THE STATE WATER RESOURCE CONTROL BOARD AND THE CITY OF SAN DIEGO MUNICIPAL CODE AND STORM WATER STANDARDS MANUAL.

5. "PUBLIC IMPROVEMENT SUBJECT TO DESUETUDE OR DAMAGE." IF REPAIR OR REPLACEMENT OF SUCH PUBLIC IMPROVEMENTS IS REQUIRED, THE OWNER SHALL OBTAIN THE REQUIRED PERMITS FOR WORK IN THE PUBLIC RIGHT-OF-WAY, SATISFACTORY TO THE PERMIT- ISSUING AUTHORITY.

6. PRIOR TO ANY DISTURBANCE TO THE SITE, EXCLUDING UTILITY MARK-OUTS AND SURVEYING, THE CONTRACTOR SHALL MAKE ARRANGEMENTS FOR A PRE-CONSTRUCTION MEETING WITH THE CITY OF SAN DIEGO FIELD ENGINEERING DIVISION

7. DEVIATIONS FROM THESE SIGNED PLANS WILL NOT BE ALLOWED UNLESS A CONSTRUCTION CHANGE IS APPROVED BY THE CITY ENGINEER OR THE CHANGE IS REQUIRED BY THE CITY INSPECTOR.

8. AS-BUILT DRAWINGS MUST BE SUBMITTED TO THE RESIDENT ENGINEER PRIOR TO ACCEPTANCE OF THIS PROJECT BY THE CITY OF SAN DIEGO.

9. THE AREA WHICH IS DEFINED AS A NON GRADING AREA AND WHICH IS NOT TO BE DISTURBED SHALL BE STAKED PRIOR TO START OF THE WORK, THE PERMIT APPLICANT AND ALL OF THEIR REPRESENTATIVES OR CONTRACTORS SHALL COMPLY WITH THE REQUIREMENTS FOR PROTECTION OF THIS AREA AS REQUIRED BY ANY APPLICABLE AGENCY, ISSUANCE OF THE CITY'S GRADING PERMIT SHALL NOT RELIEVE THE APPLICANT OR ANY OF THEIR REPRESENTATIVES OR CONTRACTORS FROM COMPLYING WITH ANY STATE OR FEDERAL REQUIREMENTS BY AGENCIES INCLUDING BUT NOT LIMITED TO CALIFORNIA REGIONAL WATER QUALITY CONTROL BOARD, CALIFORNIA DEPARTMENT OF FISH AND GAME. COMPLIANCE MAY INCLUDE OBTAINING PERMITS, OTHER AUTHORIZATIONS, OR COMPLIANCE WITH MANDATES BY ANY APPLICABLE STATE OR FEDERAL AGENCY.

GROUND WATER DISCHARGE

1. ALL GROUND WATER EXTRACTION AND SIMILAR WASTE DISCHARGES TO SURFACE WATER NOT TRIBUTARY TO THE SAN DIEGO BAY ARE PROHIBITED UNTIL IT CAN BE DEMONSTRATED THAT THE OWNER HAS APPLIED AND OBTAINED AUTHORIZATION FROM THE STATE OF CALIFORNIA VIA AN OFFICIAL "ENROLLMENT LETTER" FROM THE REGIONAL WATER QUALITY CONTROL BOARD IN ACCORDANCE WITH THE TERMS, PROVISIONS AND CONDITIONS OF SATE ORDER NO R9-2009-0002 NPDES CAG919002.

2. THE ESTIMATED MAXIMUM DISCHARGE RATES MUST NOT EXCEED THE LIMITS SET IN THE OFFICIAL "ENROLLMENT LETTER" FROM THE REGIONAL BOARD UNLESS PRIOR NOTIFICATION AND SUBSEQUENT AUTHORIZATION HAS BEEN OBTAINED, AND DISCHARGE OPERATIONS MODIFIED TO ACCOMMODATE THE INCREASED RATES.

3. ALL GROUND WATER EXTRACTIONS AND SIMILAR WASTE DISCHARGES TO SURFACE WATERS NOT TRIBUTARY TO THE SAN DIEGO BAY ARE PROHIBITED UNTIL IT CAN BE DEMONSTRATED THAT THE OWNER HAS APPLIED AND OBTAINED AUTHORIZATION FROM THE STATE OF CALIFORNIA VIA OFFICIAL "ENROLLMENT LETTER" FROM THE REGIONAL WATER QUALITY CONTROL BOARD IN ACCORDANCE WITH THE TERMS, PROVISIONS AND CONDITIONS OF STATE ORDER NO R9-2007-0034 NPDES NO. CAG919001.

SHEET INDEX

TITLE SHEET	SHEET 1
AUBURN CREEK CHANNEL MMP MAP#76	SHEET 2
AUBURN CREEK CHANNEL MMP MAP#70	SHEET 3
MAINTENANCE METHODOLOGIES AND BMP NOTES	SHEET 4
MASTER MAINTENANCE PROGRAM (MMP) PROTOCOL REQUIREMENTS AND PEIR ENVIRONMENTAL MITIGATION MEASURES	SHEET 5

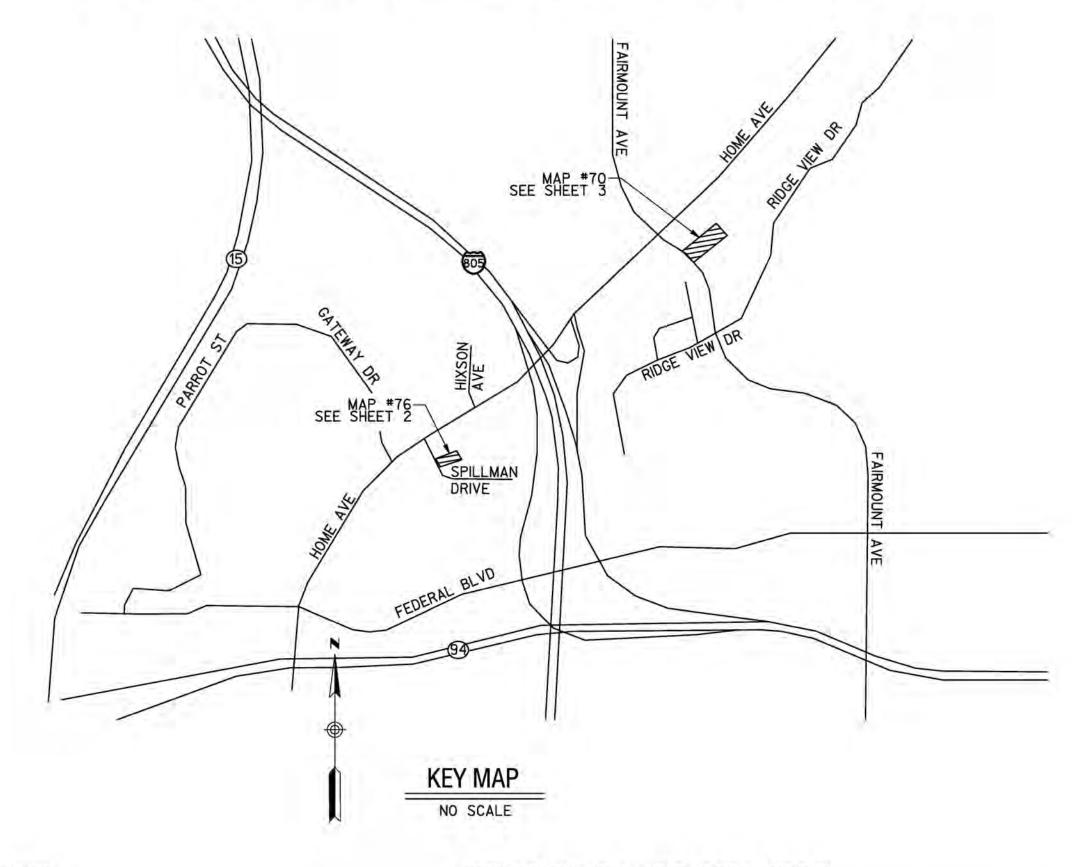
REFERENCE DRAWINGS

PLANS FOR THE IMPROVEMENT OF HOME AVENUE, SPILLMAN DRIVE. STANTON ROAD, DARNELL ROAD, 42ND STREET, AND PUBLIC RIGHTS OF WAY IN AND ADJACENT TO MELISSA PARK CITY OF SAN DIEGO DWG NO. 3705-D

PLANS FOR THE IMPROVEMENT OF HOME AVENUE IN VALLE GRANADO CITY OF SAN DIEGO DWG NO. 12728-L

MAINTENANCE PLANS FOR:

AUBURN CREEK CHANNEL MMP MAP#70 & 76



TOPOGRAPHY SOURCE

CITY OF SAN DIEGO SANGIS 2014 2 FOOT CONTOURS, NAVD88

BENCHMARK

6" CONC. MON. AT S.E. CORNER MELISSA PARK ELEV. 198.62 CITY DATUM

STORM WATER PROTECTION NOTES

1. THIS PROJECT IS SUBJECT TO MUNICIPAL STORM WATER PERMIT ORDER R920070001 ; AND RISK LEVEL/TYPE: CHECK ONE BELOW ☐ CGP RISK LEVEL 1 ☐ CGP LUP TYPE 1

☐ CGP RISK LEVEL 2 ☐ CGP LUP TYPE 2 ☐ CGP RISK LEVEL 3 ☐ CGP LUP TYPE 3

2. WDID NO: NOT APPLICABLE 3. CHECK ONE

☐ THIS PROJECT WILL EXCEED THE MAXIMUM DISTURBED AREA LIMIT. THEREFORE A WEATHER TRIGGERED ACTION PLAN (WTAP) IS REQUIRED. ☐ THIS PROJECT WILL FOLLOW PHASED GRADING NOT TO EXCEED FIVE (5) ACRES PER PHASE. ⋈ NOT APPLICABLE

4. THE CONTRACTOR SHALL COMPLY WITH THE REQUIREMENTS OF THE WPCP OR SWPPP AS APPLICABLE.

5. WATERSHED: PUEBLO SAN DIEGO

6. HYDROLOGIC SUB AREA NAME: ____CHOLLAS

7. HYDROLOGIC SUB AREA NUMBER: ____908.22

WATER POLLUTION CONTROL PLAN FOR AUBURN CREEK CHANNEL MAINTENANCE PROJECT PREPARED BY: McGRATH CONSULTING

PO BOX 2488 EL CAJON, CA. 92021 (619) 443-3811

DECLARATION OF RESPONSIBLE CHARGE

HEREBY DECLARE THAT I AM THE ENGINEER OF WORK FOR THIS PROJECT, THAT I HAVE EXERCISED RESPONSIBLE CHARGE OVER THE DESIGN OF THE PROJECT AS DEFINED IN SECTION 6703 OF THE BUSINESS AND PROFESSIONS CODE, AND THAT THE DESIGN IS CONSISTENT WITH CURRENT STANDARDS.

I UNDERSTAND THAT THE CHECK OF PROJECT DRAWINGS AND SPECIFICATIONS BY THE CITY OF SAN DIEGO IS CONFINED TO A REVIEW ONLY AND DOES NOT RELIEVE ME, AS ENGINEER OF WORK, OF MY RESPONSIBILITIES FOR PROJECT DESIGN.

CARSON P. EDGINGTON R.C.E. NO. 76519 DATE





5620 FRIARS ROAD SAN DIEGO, CA 92110 619-291-0707 (FAX) 619-291-4165

CONSTRUCTION CHANGE TABLE WARNING CHANGE DATE EFFECTED OR ADDED SHEET NUMBERS APPROVAL NO. 1/2 IF THIS BAR DOES NOT MEASURE 1" THEN DRAWING IS NOT TO SCALE.

The City of SAN DIEGO DEVELOPMENT SERVICES DEPARTMENT

S	TREET DATA TABLE			
STREET NAME	CLASSIFICATION	SPEED (MPH)	ADT (VEHICLES)	R/W (FT)

WORK TO BE DONE

THE IMPROVEMENTS CONSIST OF THE FOLLOWING WORK TO BE DONE ACCORDING TO THESE PLANS AND THE SPECIFICATIONS AND STANDARD DRAWINGS OF THE CITY OF SAN DIEGO. MAINTENANCE OF CONCRETE & EARTHENED CHANNELS TO REMOVE ACCUMULATED SEDIMENT AND OTHER DEBRIS

STANDARD SPECIFICATIONS:

PITS070112-02

DOCUMENT NO. PITS070112-01

STANDARD SPECIFICATIONS FOR PUBLIC WORKS CONSTRUCTION (GREENBOOK), 2012 EDITION

CITY OF SAN DIEGO STANDARD SPECIFICATIONS FOR

PUBLIC WORKS CONSTRUCTION (WHITEBOOK), 2012 EDITION CALIFORNIA DEPARTMENT OF TRANSPORTATION MANUAL PITS070112-04 OF UNIFORM TRAFFIC CONTROL DEVICES, 2012 EDITION

PITS070112-06 CALIFORNIA DEPARTMENT OF TRANSPORTATION U.S. CUSTOMARY STANDARD SPECIFICATIONS, 2010 EDITION

STANDARD DRAWINGS DOCUMENT NO. DESCRIPTION

PITS070112-03 CITY OF SAN DIEGO STANDARD DRAWINGS FOR PUBLIC WORKS CONSTRUCTION, 2012 EDITION

CALIFORNIA DEPARTMENT OF TRANSPORTION U.S. PITS070112-05

CUSTOMARY STANDARD PLANS, 2010 EDITION CALIFORNIA STORMWATER QUALITY ASSOCIATION, STORMWATER BEST MANAGEMENT PRACTICE CASQA MANUAL

LEGEND HANDBOOK PORTAL: CONSTRUCTION, JANUARY 2015

EXISTING IMPROVEMENTS	
ITEM	SYMBOL
EXIST. CONTOURS	
EXIST. LOT LINE	
EXIST. CURB INLET	P)
EXIST. STORM DRAIN MAIN	SD
EXIST. SEWER MAIN	— s —
EXIST, WATER MAIN	W
MECHANIZED EQUIPMENT CHANNEL MAINTENANCE AREA	~~~~
ACCESS & LOADING AREA	XXXXXXXX
STAGING AREA	7/////////

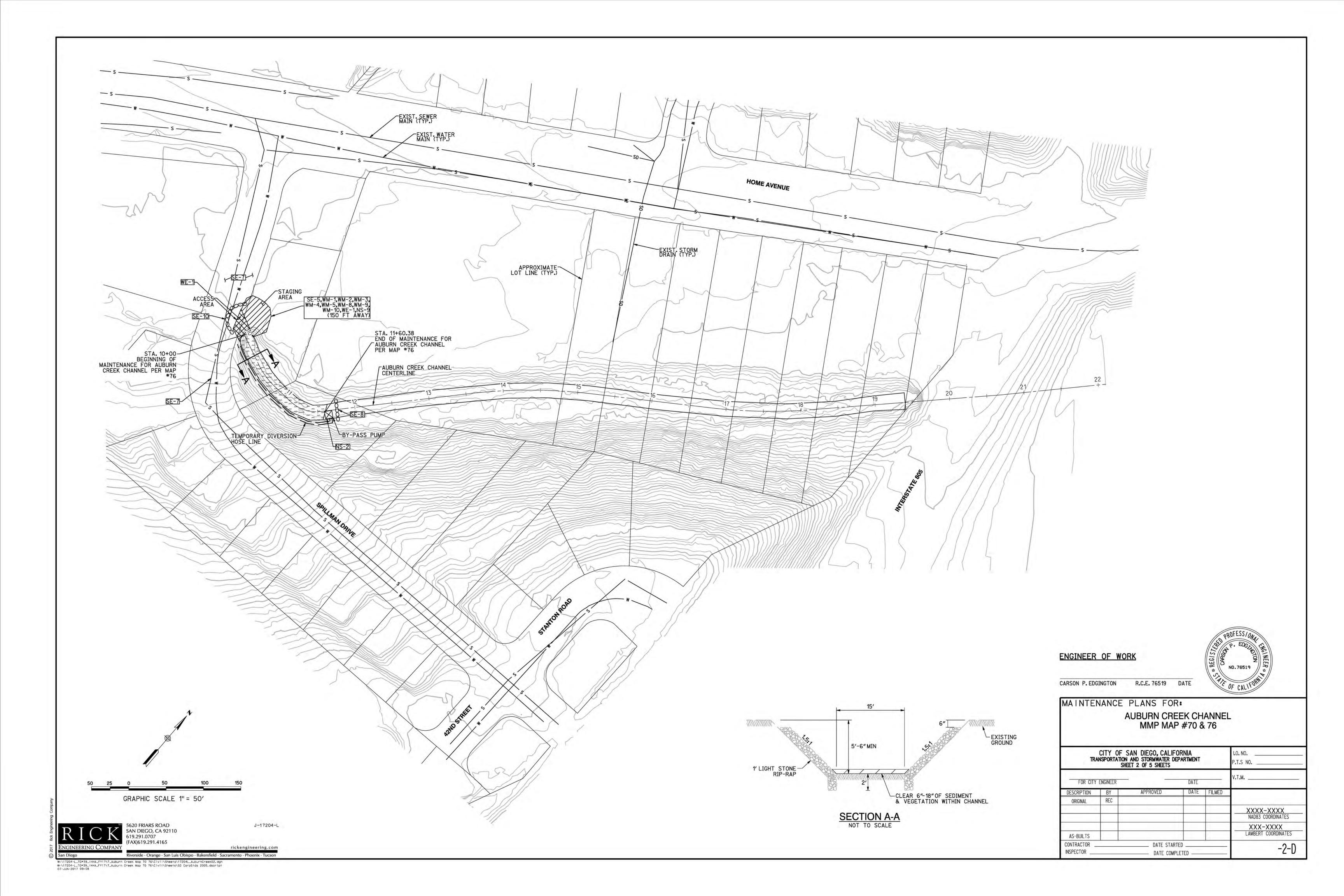
STORM WATER MANAGEMENT BMPs		
ITEM	SYMBOL	
STREET SWEEPING AND VACUUMING DAILY	SEE CASQA MANUAL SE-7	
SANDBAG BARRIER	SEE CASQA MANUAL SE-8	
STORM DRAIN INLET PROTECTION	SEE CASQA MANUAL SE-10	
SCHEDULING	SEE CASQA MANUAL EC-1	
PRESERVE EXISTING VEGETATION	SEE CASQA MANUAL EC-2	
GRAVEL OR SAND BAG BARRIERS	SEE CASQA MANUAL SE-6	
FIBER ROLLS OR STRAW WATTLES	SEE CASQA MANUAL SE-5	
DIVERT RUN-ON FROM SURROUNDING AREAS	SEE CASQA MANUAL EC-9	
CHECK DAMS	SEE CASQA MANUAL SE-4	
SPILL PREVENTION AND CONTROL	SEE CASQA MANUAL WM-4	
SOLID WASTE MANAGEMENT	SEE CASQA MANUAL WM-5	
LIQUID WASTE MANAGEMENT	SEE CASQA MANUAL WM-10	
SANITARY WASTE MANAGEMENT	SEE CASQA MANUAL WM-9	
CONCRETE WASTE MANAGEMENT	SEE CASQA MANUAL WM-8	
STOCKPILED WASTE MANAGEMENT	SEE CASQA MANUAL WM-3	
MATERIAL STORAGE	SEE CASQA MANUAL WM-1	
MATERIAL HANDLING	SEE CASQA MANUAL WM-2	
VEHICLE AND EQUIPMENT FUELING	SEE CASQA MANUAL NS-9	
ILLICIT CONNECTION/DISCHARGE CONTROL	SEE CASQA MANUAL NS-6	
WATER CONVERSTION PRACTICE	SEE CASQA MANUAL NS-1	
DEWATERING OPERATIONS	SEE CASQA MANUAL NS-2	
WIND EROSION CONTROL	SEE CASQA MANUAL WE-1	

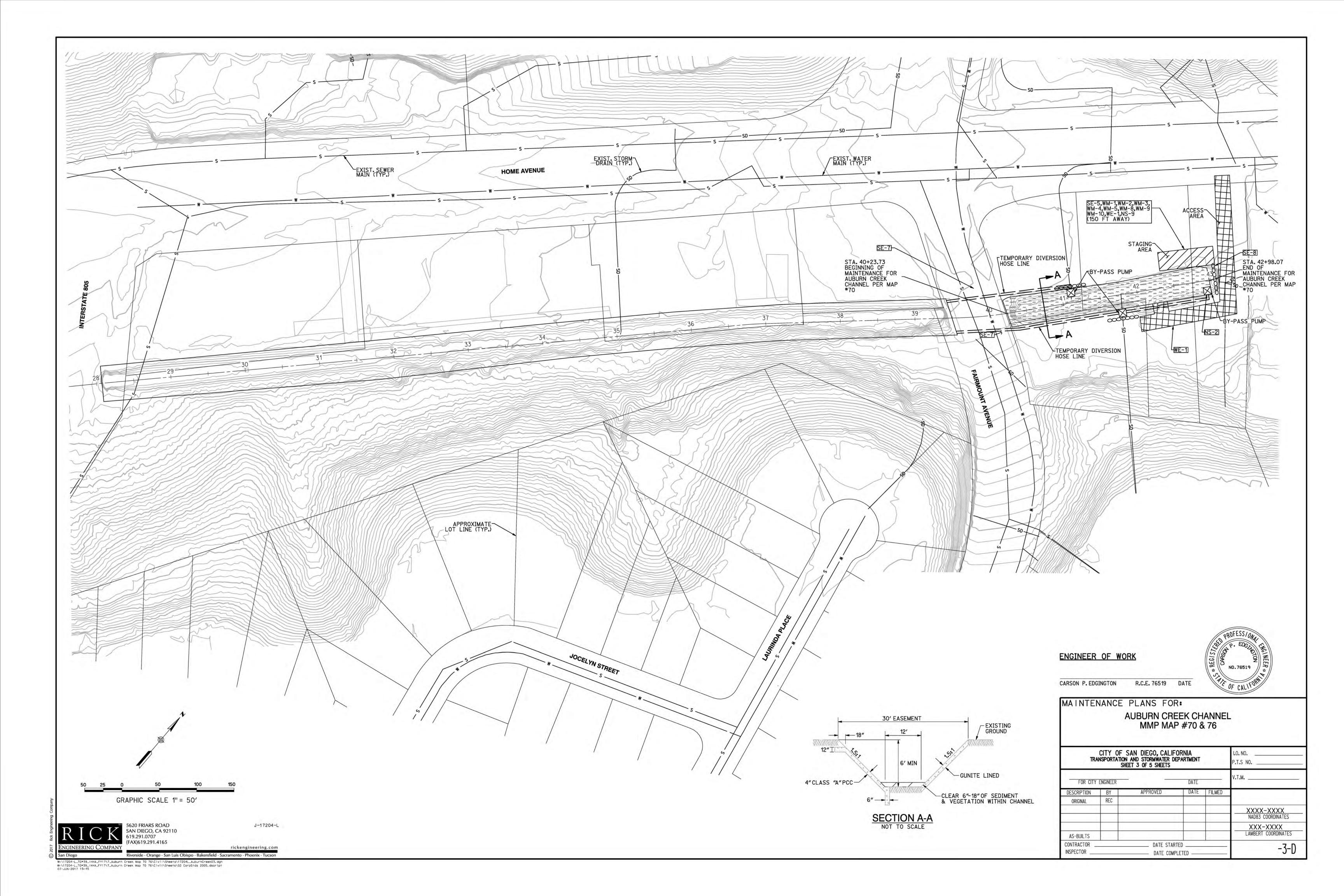
CONSTRUCTION SITE STORM WATER PRIORITY: LOW TITLE SHEET FOR: AUBURN CREEK CHANNEL

MMP MAP#70 & 76

CI	NSPORTATIO	SAN DIEGO, CALIFORNIA TION AND STORMWATER DEPARTMENT SHEET 1 OF 5 SHEETS		I.O, NO, P.T.S NO	
FOR CITY	ENGINEER		DATE		V.T.M
DESCRIPTION	BY	APPROVED	DATE	FILMED	
ORIGINAL	REC				XXXX-XXXX
					NAD83 COORDINATES
AS-BUILTS					XXX-XXXX LAMBERT COORDINATES
CONTRACTOR		DATE STAR			-1-D

W:\17204-L_TO=39_IHHA_FY17\7_Auburn Creek Map 70 76\Civil\Sheets\17204L_AuburnCreek01.dgn W:\17204-L_TO=39_IHHA_FY17\7_Auburn Creek Map 70 76\Civil\Sheets\SD CorpStds 2005.dscript 07-JUN-2017 10:28





MAINTENANCE BMPs

1. ALL BEST MANAGEMENT PRACTICES (BMPs) WILL BE IMPLEMENTED PRIOR TO OR CONCURRENT WITH CONSTRUCTION AND MAINTAINED THROUGHOUT THE PROJECT. A QUALIFIED CONTACT PERSON WILL BE RESPONSIBLE FOR IMPLEMENTING THE WATER POLLUTION CONTROL PLAN (WPCP). ALL WORK SHALL BE COMPLETED BETWEEN SEPTEMBER 15TH AND FEBRUARY 15TH UNLESS AN EXTENSION IS GRANTED IN CONFORMANCE WITH ALL APPLICABLE PERMITS.

2. CONTRACTOR WILL LIMIT ALL CONSTRUCTION RELATED ACTIVITIES TO THE PROJECT FOOTPRINT. 3. EXISTING VEGETATION TO BE PRESERVED IN PLACE SHALL BE CLEARLY MARKED WITH A BUFFER AREA FOLLOWING THE GUIDANCE OF BMP FACT SHEET EC-2.

4. CONTRACTOR SHALL BE RESPONSIBLE FOR CLEANUP OF SILT AND MUCH ON STREETS AND OTHER PAVED SURFACES DUE TO EXCAVATION ACTIVITIES. STREET SWEEPING AND VACUUMING WILL BE MANAGED FOLLOWING THE GUIDANCE OF BMP FACT SHEET SE-7.

5. WEATHER TRIGGERED ACTION PLAN SHALL BE IMPLEMENTED WHEN THERE IS A FORECASTED 50% OR GREATER CHANCE OF LIKELY PRECIPITATION OF 0.1 INCH OR GREATER BY THE NATIONAL WEATHER SERVICE FORECAST.

6. CONTRACTOR SHALL RESTORE ALL EROSION CONTROL DEVICES TO WORKING ORDER AFTER EACH RUNOFF -PRODUCING RAINFALL.

7. TEMPORARY EROSION OR SEDIMENT CONTROL MEASURES WILL BE REMOVED UPON COMPLETION OF MAINTENANCE UNLESS THEIR REMOVAL WOULD RESULT IN GREATER ENVIRONMENTAL IMPACT THAN LEAVING THEM IN PLACE.

8. HAZARDOUS MATERIALS USED DURING MAINTENANCE WILL NOT BE STORED WITHIN 50 FEET FROM STORM WATER FACILITIES. HAZARDOUS MATERIALS SHALL BE MANAGED AND STORED IN ACCORDANCE WITH APPLICABLE LOCAL, STATE AND FEDERAL REGULATIONS. A REGISTERED FIRST-RESPONSE, PROFESSIONAL HAZARDOUS MATERIALS CLEAN-UP/REMEDIATION SERVICE SHALL BE LOCALLY AVAILABLE ON CALL.

9. THE TREATMENT, STORAGE, AND DISPOSAL OF WASTEWATER DURING THE LIFE OF THE PROJECT MUST BE DONE IN ACCORDANCE WITH WASTE DISCHARGE REQUIREMENTS ESTABLISHED BY THE SAN DIEGO WATER BOARD PURSUANT

10. SPILLS SHALL BE MANAGED FOLLOWING THE GUIDANCE OF BMP FACT SHEET WM-4. SPILL CLEANUP MATERIALS SHALL BE AVAILABLE ONSITE AT ALL TIMES.

11. THE CONTRACTOR SHALL PROVIDE EQUIPMENT NECESSARY TO EXTINGUISH SMALL BRUSH FIRES (FROM SPARKING VEHICLES, ETC.) ON-SITE DURING ALL PHASES OF PROJECT ACTIVITIES, ALONG WITH TRAINED PERSONNEL FOR USE OF SUCH EQUIPMENT.

12. THE CONTRACTOR SHALL MONITOR THE 5 DAY WEATHER FORECAST. IF ANY PRECIPITATION IS FORECASTED, THE SITE SHALL BE SECURED TO PREVENT ANY CONSTRUCTION RELATED MATERIALS FROM LEAVING THE SITE AND ENTERING THE CHANNELS. NO CONSTRUCTION ACTIVITIES SHALL OCCUR DURING RAIN EVENTS.

13. SAMPLING AND ANALYSIS, MONITORING AND REPORTING, AND POST-MAINTENANCE MANAGEMENT OF THE PROJECT SHALL BE CONDUCTED AS DÉTERMINED NECESSARY BY THE CITY OF SAN DIEGO.

14. CHANNELS WILL BE INSPECTED WITHIN 72 HOURS OF THE FIRST 2-YEAR STORM FOLLOWING MAINTENANCE. IF SUBSTANTIAL EROSION HAS OCCURRED, EROSION CONTROL MEASURES RECOMMENDED BY THE FIELD ENGINEER WILL BE IMPLEMENTED TO REMEDIATE EROSION AREAS AND TO MINIMIZE FUTURE EROSION.

15. CONTRACTOR SHALL PROVIDE TRAINING FOR ALL PERSONNEL RESPONSIBLE FOR THE PROPER INSTALLATION, INSPECTION, AND MAINTENANCE OF ONSITE BMPs.

16. THE QUALIFIED CONTACT PERSON WILL ASSIGN A MONITOR FOR DAILY INSPECTION OF THE BMPs EACH MORNING. THE MONITOR WILL CHECK THE NATIONAL WEATHER SERVICE FORECAST, COMPLETE BMP INSPECTION CHECKLIST, PERFORM ANY NECESSARY BMP MAINTENANCE/REPAIRS, AND REPORT THE RESULTS TO THE QUALIFIED CONTACT PERSON. COMPLETED INSPECTION CHECKLIST WILL BE KEPT WITH THE WPCP.

17. PREVIOUSLY UNDISTURBED STAGING AREAS WILL BE REVEGETATED WITHIN 30 DAYS OF COMPLETION OF MAINTENANCE ACTIVITIES. THE REVEGETATED AREAS WILL BE MONITORED FOR A PERIODS OF NOT LESS THAN 25 MONTHS AFTER PLANTING.

18. FINAL LOCATION OF CHANNEL CENTERLINE WILL BE DETERMINED IN THE FIELD AND COORDINATED WITH THE NECESSARY PROJECT SPECIALIST (BIOLOGIST, HISTORICAL MONITOR, ETC.)

AUBURN CREEK CHANNEL MMP MAP NO. 70 IMP MAINTENANCE METHODOLOGY TABLE

	AUBURN CREEK CHANNEL - MAP NO.70_
FACILITY/CHANNEL	HOME AVENUE- 805 NORTH OFF-RAMP TO 46TH ST
DIMENSIONS	CONCRETE LINED BANKS, EARTHEN BOTTOM CHANNEL 274' LENGTH APPROX. 30' TOP WIDTH 12' BOTTOM WIDTH 5' IN DEPTH 0.5'-1.0' OF SEDIMENT 150 CUBIC YARDS OF SEDIMENT MAXIMUM CUBIC YARDS OF MATERIAL REMOVAL: 150
MAINTENANCE METHOD	MECHANIZED SEDIMENT & VEGETATION REMOVAL
EQUIPMENT(EQUIPMENT WILL BE EQUIVALENT OR SMALLER IN SIZE/TYPE)	*GRADALL (5100 SERIES) *DOZER (CAT D6) *EXCAVATOR (CAT 349) *FRONT-END LOADER (CAT 966) *VACTOR *DUMP TRUCKS(S) (12 YD) *6"PUMP (S) OR SMALLER
SCHEDULE	IN CHANNEL MAINTENANCE WILL TAKE APPROXIMATELY 10 DAYS- 6:00 AM TO 6:00 PM
STAFFING	10 TO 14 PEOPLE
MAINTENANCE PROCEDL	IRE
CHANNEL SEQUENCE	STATION 40+23.73 TO 42+98.07
ACCESS & LOADING AREA(S)	ACCESS AREA(S) - (STATION 31+76.62) - DOZER/EXCAVATOR/FRONT-END LOADER ENTER/EXIT(S) CHANNEL EASEMENTS FROM EXISTING PAVED ASPHALT STREET AT: 1) 4333 HOME AVE, 2) 4355 HOME AVE & 3) 4465-4467 HOME AVE LOADING AREA(S) - (STATION 42+98.07) - DOZER/EXCAVATOR/FRONT-END LOADER LOADS TRUCKS ON PAVED AREAS ENTER THE CHANNEL VIA ACCESS RAMPS AT 1) 4333 HOME AVE, 2) 4355 HOME AVE & 3) 4465-4467 HOME AVE.
STAGING & STOCKPILE AREA	DOZER/EXCAVATOR/FRONT-END LOADER WILL BE STAGED ON SITE AT THE ACCESS EASEMENTS MENTIONED ABOVE. ALL MATERIALS WILL BE HAULED IMMEDIATELY TO A LEGAL DISPOSAL SITE (MIRAMAR LANDFILL).
METHODOLOGY	1.DRY WEATHER FLOW DIVERSION BERM (TIGER DAM/SANDBAGS) & PUMP(S) WILL BE PLACED AT THE SOUTHERN AND NORTHERN SIDE OF THE CHANNEL FOR CHANNEL CLEANING. DIVERSION PIPES WILL BE PLACED ON THE NORTHERN AND SOUTHERN SIDE OF THE CHANNEL AND EXTEND TO A DISCHARGE AREA SOUTH-WEST OF THE PROJECT MAINTENANCE LIMITS. 2.DOZER/EXCAVATOR/FRONT-END LOADER ENTER/EXIT(S) CHANNEL AT ACCESS & LOADING AREA(S). 3.DOZER PUSHES VEGETATION & SEDIMENT TO EXCAVATOR/FRONT-END LOADER, STATIONED INSIDE OF CHANNEL, WITHIN ACCESS & LOADING AREA(S). 4.EXCAVATOR/FRONT-END LOADER SCOOPS MATERIAL & LOADS MATERIAL INTO WAITING DUMP TRUCKS, LOCATED AT BOTTOM OF ACCESS RAMP(S). 5.DUMP TRUCKS HAUL MATERIAL TO LEGAL DISPOSAL SITE. 6.DOZER/EXCAVATOR/FRONT-END LOADER EXIT CHANNEL. 7.DRY WEATHER DIVERSION BERM, DIVERSION PUMP(S) & HOSES REMOVED.
POST-MAINTENANCE	1.DEMOBILIZE EQUIPMENT 2.REMOVE TEMPORARY CONSTRUCTION BMPS.
OTHER NOTES	1.SWEEPERS WILL SWEEP ADJACENT PUBLIC RIGHTS-OF-WAY & IMMEDIATE TRUCK LOADING SITES NIGHTLY. 2.EQUIPMENT FUELED OUTSIDE CHANNEL & LOCATED AT LEAST 150' FROM WATERS OF US/STATE. 3.DEWATERING PUMP(S) MAY BE USED AT VARIOUS LOCATIONS TO REMOVE PONDED WATER PRIOR TO EQUIPMENT ENTERING THE CHANNEL. WATER WILL BE DISCHARGED JUST SOUTH-WEST OF THE PROJECT MAINTENANCE LIMITS.

AUBURN CREEK CHANNEL MMP MAP NO. 76 IMP MAINTENANCE METHODOLOGY TABLE

FACILITY/CHANNEL	AUBURN CREEK CHANNEL - MAP NO.76 HOME AVENUE- SPILLMAN DR TO 805 SOUTH ON-RAMP_
DIMENSIONS	TRAPEZOIDAL EARTHEN CHANNEL 160' LENGTH APPROX. 35' TOP WIDTH 15' BOTTOM WIDTH 6' IN DEPTH 0.5'-1.5' OF SEDIMENT 150 CUBIC YARDS OF SEDIMENT 100 CUBIC YARDS OF VEGETATION MAXIMUM CUBIC YARDS OF MATERIAL REMOVAL: 250
MAINTENANCE METHOD	MECHANIZED SEDIMENT & VEGETATION REMOVAL
EQUIPMENT(EQUIPMENT WILL BE EQUIVALENT OR SMALLER IN SIZE /TYPE)	*GRADALL (5100 SERIES) *DOZER (CAT D6) *EXCAVATOR (CAT 349) *FRONT-END LOADER (CAT 966) *VACTOR DUMP TRUCKS(S) (12 YD) *6"PUMP(S) OR SMALLER
SCHEDULE	IN CHANNEL MAINTENANCE WILL TAKE APPROXIMATELY 7 DAYS- 6:00 AM TO 6:00 PM
STAFFING	10 TO 14 PEOPLE
MAINTENANCE PROCEDU	
CHANNEL SEQUENCE	STATION 10+00 TO 11+60.38
ACCESS & LOADING AREA(S)	ACCESS AREA: (STATION 10+00.00)- DOZER/FRONT-END LOADER/ DRIVES INTO CHANNEL VIA ESTABLISHED EARTHEN RAMP AT 4122 SPILLMAN DRIVE. LOADING AREA: (STATION 19+40.33) - EXCAVATOR/GRADALL SITS ABOVE CHANNEL, AT REAR OF 4122 SPILLMAN DRIVE, AND LOADS TRUCKS. DOZER /FRONT-END LOADER WILL BE STAGED ON SITE
STAGING & STOCKPILE AREA	AT THE ACCESS EASEMENTS MENTIONED ABOVE. ALL MATERIALS WILL BE HAULED IMMEDIATELY TO A LEGA DISPOSAL SITE (MIRAMAR LANDFILL).
METHODOLOGY	1.DRY WEATHER FLOW DIVERSION BERM (TIGER DAM/SANDBAGS) & PUMP(S) WILL BE PLACED AT SOUTHERN LIMITS OF CHANNEL CLEANING. DIVERSION PIPES WILL BE PLACED ON THE SOUTHERN SIDE OF THE CHANNEL AND EXTENDED TO A DISCHARGE AREA NORTH-WEST OF THE PROJECT MAINTENANCE LIMITS. 2.DOZER/ FRONT-END LOADER ENTER/EXIT(S) CHANNEL AT ACCESS & LOADING AREA(S). 3.DOZER PUSHES VEGETATION & SEDIMENT TO EXCAVATOR/ GRADALL, STATIONED OUTSIDE OF CHANNEL, WITHIN ACCESS & LOADING AREA(S). 4.EXCAVATOR/GRADALL SCOOPS MATERIAL & LOADS MATERIAL INTO WAITING DUMP TRUCKS, LOCATED WITHIN ACCESS AREA. 5.DUMP TRUCKS HAUL MATERIAL TO LEGAL DISPOSAL SITE. 6.DOZER/ FRONT-END LOADER EXIT CHANNEL. 7.VACTOR FLUSHS ALL HEADWALL OUTFALLS DISCHARGING INTO THE CHANNEL. 8.DRY WEATHER DIVERSION BERM, DIVERSION PUMP(S) & HOSES REMOVED.
POST-MAINTENANCE	1.DEMOBILIZE EQUIPMENT 2.REMOVE TEMPORARY CONSTRUCTION BMPS.
OTHER NOTES	1.SWEEPERS WILL SWEEP ADJACENT PUBLIC RIGHTS-OF-WAY & IMMEDIATE TRUCK LOADING SITES NIGHTLY. 2.EQUIPMENT FUELED OUTSIDE CHANNEL & LOCATED A LEAST 150' FROM WATERS OF US/STATE. 3.DEWATERING PUMP(S) MAY BE USED AT VARIOUS LOCATIONS TO REMOVE PONDED WATER PRIOR TO EQUIPMENT ENTERING THE CHANNEL. WATER WILL BE DISCHARGED JUST SOUTH-WEST OF THE PROJECT MAINTENANCE LIMITS.

ENGINEER OF WORK

R.C.E. 76519 DATE CARSON P. EDGINGTON

1A I NTENANCE	METHODOLOGY	TABLES	FOR:
	AUBURN CREEK (MMP MAP #7		

CITY OF SAN DIEGO, CALIFORNIA TRANSPORTATION AND STORMWATER DEPARTMENT SHEET 4 OF 5 SHEETS					I.O. NO P.T.S NO		
FOR CITY ENGINEER DATE					V.T.M		
DESCRIPTION	BY	APPROVED	DATE	FILMED			
ORIGINAL	REC						
					XXXX-XXXX		
					NAD83 COORDINATES		
					XXX-XXXX		
AS-BUILTS					LAMBERT COORDINATES		
CONTRACTOR DATE STARTED					_1_D		
INSPECTOR DATE COMPLETED					<u>-4</u> -υ		

J-17204-L

W:\17204-L_TO*39_IHHA_FY17\7_Auburn Creek Map 70 76\Civil\Sheets\17204L_AuburnCreek04.dgn W:\17204-L_TO*39_IHHA_FY17\7_Auburn Creek Map 70 76\Civil\Sheets\SD CorpStds 2005.dscript 09-JUN-2017 14:30

MASTER MAINTENANCE PROGRAM (MMP) PROTOCOL REQUIREMENTS:

- 1. BIO-1: RESTRICT VEHICLES TO ACCESS DESIGNATED IN THE MMP.
- 2. BIO-2: FLAG AND DELINEATE ALL SENSITIVE BIOLOGICAL RESOURCES TO REMAIN WITHIN OR ADJACENT TO MAINTENANCE AREA PRIOR TO INITIATION OF MAINTENANCE ACTIVITIES IN ACCORDANCE WITH THE SITE SPECIFIC INDIVIDUAL BIOLOGICAL ASSESSMENT (IBA), INDIVIDUAL HYDROLOGY AND HYDRAULIC ASSESSMENT (IHHA), AND/OR INDIVIDUAL MAINTENANCE PLAN (IMP) PREPARED FOR THE WORK.
- 3. BIO-3: CONDUCT A PRE-MAINTENANCE MEETING ON SITE PRIOR TO THE START OF ANY MAINTENANCE ACTIVITY THAT OCCURS WITHIN OR ADJACENT TO SENSITIVE BIOLOGICAL RESOURCES. THE PRE-MAINTENANCE MEETING SHALL INCLUDE A QUALIFIED BIOLOGIST, FIELD ENGINEER, PLANNER, EQUIPMENT OPERATORS/SUPERINTENDENT AND OTHER KEY PERSONNEL CONDUCTING OR INVOLVED IN CHANNEL MAINTENANCE ACTIVITIES. THE QUALIFIED BIOLOGIST SHALL POINT OUT OR IDENTIFY SENSITIVE BIOLOGICAL RESOURCES TO BE AVOIDED DURING MAINTENANCE, FLAG/DELINEATE SENSITIVE RESOURCES TO BE AVOIDED, REVIEW SPECIFIC MEASURES TO PROTECT SENSITIVE BIOLOGICAL RESOURCES AS NECESSARY. THE BIOLOGIST SHALL ALSO REVIEW THE PROPOSED EROSION CONTROL METHODS TO CONFIRM THEY WILL NOT POSE RISK TO WILDLIFE (E.G., NON-BIODEGRADABLE BLANKETS MAY ENTANGLE WILDLIFE).
- 4. BIO-4: AVOID THE INTRODUCTION OF INVASIVE PLANT SPECIES WITH PHYSICAL EROSION CONTROL MEASURES.
- 5. BIO-5: CONDUCT APPROPRIATE PRE-MAINTENANCE SURVEYS IF MAINTENANCE IS PROPOSED DURING THE BREEDING SEASON OF A SENSITIVE ANIMAL SPECIES (JANUARY 15 TO AUGUST 31). IF SENSITIVE ANIMAL SPECIES COVERED BY THE PROGRAM ENVIRONMENTAL IMPACT REPORT (PEIR) ARE IDENTIFIED, THEN APPLICABLE MEASURES FROM THE MITIGATION MONITORING AND REPORTING PLAN (MMRP) SHALL BE IMPLEMENTED UNDER THE DIRECTION OF A QUALIFIED BIOLOGIST TO AVOID SIGNIFICANT DIRECT AND/OR INDIRECT IMPACTS TO IDENTIFIED SENSITIVE ANIMAL SPECIES. IF SENSITIVE ANIMAL SPECIES ARE IDENTIFIED DURING PRE-MAINTENANCE SURVEYS THAT ARE NOT COVERED BY THE PEIR, SWD SHALL CONTACT THE APPROPRIATE WILDLIFE AGENCIES AND ADDITIONAL ENVIRONMENTAL REVIEW UNDER CEQA WILL BE REQUIRED.
- 6. BIO-6: REMOVE ARUNDO THROUGH ONE, OR A COMBINATION OF, THE FOLLOWING METHODS;(1) FOLIAR SPRAY (SPRAYING HERBICIDE ON LEAVES AND STEMS WITHOUT CUTTING FIRST) WHEN ARUNDO OCCURS IN MONOTYPIC STANDS, OR (2) CUT AND PAINT (CUTTING STEMS CLOSE TO THE GROUND AND SPRAYING OR PAINTING HERBICIDE ON CUT STEM SURFACE) WHEN ARUNDO IS INTERMIXED WITH NATIVE PLANTS. WHEN SEDIMENT SUPPORTING ARRUNDO MUST BE REMOVED, THE SEDIMENT SHALL BE EXCAVATED TO A DEPTH SUFFICIENT TO REMOVE THE RHIZOMES, WHEREVER FEASIBLE. FOLLOWING REMOVAL OF SEDIMENT CONTAINING RHIZOMES, LOOSE RHIZOME MATERIAL SHALL BE REMOVED FROM THE CHANNEL AND DISPOSED OFFSITE. AFTER THE INITIAL TREATMENT, THE AREA OF REMOVAL SHALL BE INSPECTED ON A QUARTERLY BASIS FOR UP TWO YEARS, OR UNTIL NO RESPROUTING IS OBSERVED DURING AN INSPECTION. IF RESPROUTING IS OBSERVED, THE CUT AND PAINT METHOD SHALL BE APPLIED TO ALL RESPROUTS.
- 7. BIO-7: AVOID MECHANIZED MAINTENANCE WITHIN 300 FEET OF A COOPER'S HAWK NEST, 900 FEET OF A NORTHERN HARRIER'S NEST, OR 500 FEET OF ANY OTHER RAPTOR'S NEST UNTIL ANY FLEDGLINGS HAVE LEFT THE NEST.
- 8. HIST-1: FLAG, CAP OR FENCE ALL HISTORICAL RESOURCES PRIOR TO INITIATION OF MAINTENANCE ACTIVITIES.
- 9. HIST-2: CONDUCT A PRE-MAINTENANCE MEETING ON-SITE PRIOR TO ANY ACTIVITY THAT MAY OCCUR WITHIN OR ADJACENT TO SENSITIVE HISTORICAL RESOURCES. THE QUALIFIED ARCHAEOLOGIST SHALL POINT OUT SENSITIVE HISTORICAL RESOURCES TO BE AVOIDED DURING MAINTENANCE, IDENTIFY ANY SPECIFIC MEASURES WHICH SHOULD BE IMPLEMENTED TO MINIMIZE IMPACTS, AND DIRECT CREWS OR OTHER PERSONNEL TO PROTECT SENSITIVE HISTORICAL RESOURCES AS NECESSARY.
- 10. WM-1: DISPOSE AND TRANSPORT COMPOSTABLE GREEN WASTE MATERIAL TO AN APPROVED COMPOSTING FACILITY, IF AVAILABLE.
- 11. WM-2: RE-USE EXCAVATED MATERIAL, WHENEVER POSSIBLE, AS FILL MATERIAL, AGGREGATE SAND REPLENISHMENT, OR OTHER RAW MATERIAL USES. RE-USED MATERIAL (AGGREGATES, SOIL, SAND OR SILT) SHALL BE DOCUMENTED IN ACCORDANCE WITH APPLICABLE LOCAL, STATE AND FEDERAL REGULATIONS.
- 12. WM-3: SEPARATE WASTE TIRES FROM EXCAVATED MATERIAL AND TRANSPORT THEM TO AN APPROPRIATE DISPOSAL FACILITY. IF MORE THAN NINE TIRES ARE IN A VEHICLE OR WASTE BIN AT ANY ONE TIME, THEY SHALL BE TRANSPORTED UNDER A COMPLETED COMPREHENSIVE TRIP LOG (CTL) TO DOCUMENT THAT THE TIRES WERE TAKEN TO AN APPROPRIATE DISPOSAL FACILITY.
- 13. WM-4: LOG AND TRANSPORT ANY HAZARDOUS MATERIALS ENCOUNTERED DURING MAINTENANCE TO A HAZARDOUS WASTE STORAGE, RECYCLING, TREATMENT OR DISPOSAL FACILITY. PERSONNEL HANDLING HAZARDOUS MATERIALS SHALL HAVE THE APPROPRIATE TRAINING TO HANDLE, STORE, TRANSPORT, AND/OR DISPOSE THE MATERIAL. HAZARDOUS MATERIALS (E.G., MACHINE OIL, MERCURY SWITCHÉS, AND REFRIGERANT GASES) SHALL BE REMOVED FROM APPLIANCES AND DISPOSED IN ACCORDANCE WITH THIS PROTOCOL.
- 14. WQ-2: PREVENT OFF-SITE SEDIMENT TRANSPORT DURING MAINTENANCE THROUGH THE USE OF EROSION AND SEDIMENT CONTROLS WITHIN STORM WATER FACILITIES, ALONG ACCESS ROUTES AND AROUND STOCKPILE/STAGING AREAS. INSTALL BMPS SUCH AS SILT FENCES, FIBER ROLLS; GRAVEL BAGS; TEMPORARY SEDIMENT BASINS; STABILIZED MAINTENANCE ACCESS POINTS (E.G., SHAKER PLATES); CONTAINMENT BARRIERS (E.G., SILT FENCE, FIBER ROLLS AND/OR BERMS) FOR MATERIAL STOCKPILES; AND PROPERLY FITTED COVERS FOR MATERIAL TRANSPORT VEHICLES. REMOVE TEMPORARY EROSION OR SEDIMENT CONTROL MEASURES UPON COMPLETION OF MAINTENANCE UNLESS THEIR REMOVAL WOULD RESULT IN GREATER ENVIRONMENTAL IMPACT THAN LEAVING
- 15. WQ-3: STORE BMP MATERIALS ON-SITE TO PROVIDE COMPLETE PROTECTION OF EXPOSED AREAS AND PREVENT OFF-SITE SEDIMENT TRANSPORT.
- 16. WQ-4: PROVIDE TRAINING FOR PERSONNEL RESPONSIBLE FOR THE PROPER INSTALLATION, INSPECTION, AND MAINTENANCE OF ON-SITE BMPS.
- 17. WQ-7: AVOID STORING HAZARDOUS MATERIALS USED DURING MAINTENANCE WITHIN 50 FEET FROM STORM WATER FACILITIES. HAZARDOUS MATERIALS SHALL BE MANAGED AND STORED IN ACCORDANCE WITH APPLICABLE LOCAL, STATE, AND FEDERAL REGULATIONS.
- 18. WQ-8: STORE MAINTENANCE-RELATED TRASH IN AREAS AT LEAST 50 FEET FROM STORM WATER FACILITIES, AND REMOVE ANY TRASH RECEPTACLES REGULARLY (AT LEAST WEEKLY).
- 19. WQ-10: INSPECT EARTHEN-BOTTOM STORM WATER FACILITIES WITHIN 30 DAYS OF THE FIRST 2-YEAR STORM FOLLOWING MAINTENANCE, IMPLEMENT EROSION CONTROL MEASURES RECOMMENDED BY THE FIELD ENGINEER, SUCH AS FIBER BLANKETS, TO REMEDIATE SUBSTANTIAL EROSION WHICH HAS OCCURRED AND TO MINIMIZE FUTURE EROSION.

PEIR ENVIRONMENTAL MITIGATION MEASURES

GENERAL MITIGATION MEASURE 1 OF THE MITIGATION MONITORING AND REPORTING PROGRAM (MMRP) ADOPTED FOR THE MMP REQUIRES ALL OF THE MITIGATION MEASURES IDENTIFIED IN THE PROGRAM EIR (PEIR) BE INCLUDED WITH THE MAINTENANCE DOCUMENTS AND CONTRACT SPECIFICATIONS FOR EACH MAINTENANCE ACTIVITY. TO FULFILL THIS REQUIREMENT, THE MMRP IS INCLUDED IN ITS ENTIRETY AS ATTACHMENT 1 TO THIS IMP.

ADDITIONAL MAINTENANCE REQUIREMENTS

- 1. WORK SHALL COMPLY WITH ALL APPLICABLE PERMITS.
- 2. AVOID THE INTRODUCTION OF INVASIVE PLANT SPECIES WITH PHYSICAL EROSION CONTROL MEASURES.
- 3. PRIOR TO COMMENCING ANY MAINTENANCE ACTIVITY WHICH MAY IMPACT SENSITIVE BIOLOGICAL RESOURCES, THE MONITORING BIOLOGIST SHALL VERIFY THAT THE FOLLOWING ACTIONS HAVE BEEN TAKEN, AS APPROPRIATE:
 - -FENCING, FLAGGING, SIGNAGE OR OTHER MEANS TO PROTECT SENSITIVE RESOURCES TO REMAIN AFTER MAINTENANCE HAS BEEN IMPLEMENTED;
 - -NOISE ATTENUATION MEASURES NEEDED TO PROTECT SENSITIVE WILDLIFE ARE IN PLACE AND EFFECTIVE; AND/OR
- -NESTING BIRDS HAVE BEEN IDENTIFIED AND NECESSARY MAINTENANCE SETBACKS HAVE BEEN ESTABLISHED IF MAINTENANCE IS TO OCCUR BETWEEN JANUARY 15 AND AUGUST 31.

4. IF ANY WILDLIFE IS ENCOUNTERED DURING THE COURSE OF MAINTENANCE, SAID WILDLIFE SHALL BE ALLOWED TO LEAVE THE MAINTENANCE AREA UNHARMED.



5620 FRIARS ROAD SAN DIEGO, CA 92110 619.291.0707 (FAX)619.291.4165

J-17204-L

rickengineering.com Riverside - Orange - San Luis Obispo - Bakersfield - Sacramento - Phoenix - Tucson

ENGINEER OF WORK

INSPECTOR

CARSON P. EDGINGTON R.C.E. 76519 DATE

MAINTENANCE PLANS FOR AUBURN CREEK CHANNEL MMP MAP #70 & 76

CITY OF SAN DIEGO. CALIFORNIA .0. NO. TRANSPORTATION AND STORMWATER DEPARTMENT SHEET 5 OF 5 SHEETS FOR CITY ENGINEER DATE FILMED DESCRIPTION REC ORIGINAL XXXX-XXXX NAD83 COORDINATES XXX-XXXX LAMBERT COORDINATES AS-BUILTS CONTRACTOR DATE STARTED

DATE COMPLETED

W:\17204-L_TO=39_IHHA_FY17\7_Auburn Creek Map 70 76\Civil\Sheets\17204L_AuburnCreek05.dgn
W:\17204-L_TO=39_IHHA_FY17\7_Auburn Creek Map 70 76\Civil\Sheets\SD CorpS+ds 2005.dscrip+

ATTACHMENT 4 CEQA MITIGATION MONITORING AND REPORTING PROGRAM

Applicable PEIR Mitigation Measures from the Final Recirculated Program Environmental Impact Report for the Master Storm Water System Maintenance Program, SCH No. 2004101032, October 2011

Applicable PEIR Mitigation Measures

GENERAL

General Mitigation 1: Prior to commencement of work, the ADD Environmental Designee of the Entitlements Division shall verify that mitigation measures for impacts to biological resources (Mitigation Measures 4.3.1 through 4.3.20), historical resources (Mitigation Measures 4.4.1 and 4.4.2), land use policy (Mitigation Measures 4.1.1 through 4.1.13), paleontological resources (Mitigation Measure 4.7.1), and water quality (Mitigation Measures 4.8.1 through 4.8.3) have been included in entirety on the submitted maintenance documents and contract specifications, and included under the heading, "Environmental Mitigation Requirements." In addition, the requirements for a Pre-maintenance Meeting shall be noted on all maintenance documents.

General Mitigation 2: Prior to the commencement of work, a Pre-maintenance Meeting shall be conducted and include, as appropriate, the MMC, SWD Project Manager, Biological Monitor, Historical Monitor, Paleontological Monitor, Water Quality Specialist, and Maintenance Contractor, and other parties of interest.

General Mitigation 3: Prior to the commencement of work, evidence of compliance with other permitting authorities is required, if applicable. Evidence shall include either copies of permits issued, letters of resolution issued by the Responsible Agency documenting compliance, or other evidence documenting compliance and deemed acceptable by the ADD Environmental Designee.

General Mitigation 4: Prior to commencement of work and pursuant to Section 1600 et seq. of the State of California Fish & Game Code, evidence of compliance with Section 1605 is required, if applicable. Evidence shall include either copies of permits issued, letters of resolution issued by the Responsible Agency documenting compliance, or other evidence documenting compliance and deemed acceptable by the ADD Environmental Designee.

BIOLOGICAL RESOURCES

Mitigation Measure 4.3.1: Prior to commencement of any activity within a specific annual maintenance program, a qualified biologist shall prepare an IBA for each area proposed to be maintained. The IBA shall be prepared in accordance with the specifications included in the Master Program.

Mitigation Measure 4.3.2: No maintenance activities within a proposed annual maintenance program shall be initiated before the City's Assistant Deputy Director (ADD) Environmental Designee and state and federal agencies with jurisdiction over maintenance activities have approved the IMPs and IBAs including proposed mitigation for each of the proposed activities. In their review, the ADD Environmental Designee and agencies shall confirm that the appropriate maintenance protocols have been incorporated into each IMP.

Mitigation Measure 4.3.3: No maintenance activities within a proposed annual maintenance

program shall be initiated until the City's ADD Environmental Designee and Mitigation Monitoring Coordinator (MMC) have approved the qualifications for biologist(s) who shall be responsible for monitoring maintenance activities which may impact sensitive biological resources.

Mitigation Measure 4.3.4: Prior to undertaking any maintenance activity included in an annual maintenance program, a mitigation account shall be established to provide sufficient funds to implement all biological mitigation associated with the proposed maintenance activities. The fund amount shall be determined by the ADD Environmental Designee. The account shall be managed by the City's SWD, with quarterly status reports submitted to DSD. The status reports shall separately identify upland and wetland account activity. Based upon the impacts identified in the IBAs, money shall be deposited into the account, as part of the project submittal, to ensure available funds for mitigation.

Mitigation Measure 4.3.5: Prior to commencing any activity that could impact wetlands, evidence of compliance with other permitting authorities is required, if applicable. Evidence shall include copies of permits issued, letters of resolution issued by the Responsible Agency documenting compliance, or other evidence documenting compliance and deemed acceptable by the ADD Environmental Designee.

Mitigation Measure 4.3.6: Prior to commencing any activity where the IBA indicates significant impacts to biological resources may occur, a pre-maintenance meeting shall be held on site with the following in attendance: City's SWD Maintenance Manager (MM), MMC, and Maintenance Contractor (MC). The biologist selected to monitor the activities shall be present. At this meeting, the monitoring biologist shall identify and discuss the maintenance protocols that apply to the maintenance activities.

At the pre-maintenance meeting, the monitoring biologist shall submit to the MMC and MC a copy of the maintenance plan (reduced to 11"x17") that identifies areas to be protected, fenced, and monitored. This data shall include all planned locations and design of noise attenuation walls or other devices. The monitoring biologist also shall submit a maintenance schedule to the MMC and MC indicating when and where monitoring is to begin and shall notify the MMC of the start date for monitoring.

Mitigation Measure 4.3.7: Within three months following the completion of mitigation monitoring, two copies of a written draft report summarizing the monitoring shall be prepared by the monitoring biologist and submitted to the MMC for approval. The draft monitoring report shall describe the results including any remedial measures that were required. Within 90 days of receiving comments from the MMC on the draft monitoring report, the biologist shall submit one copy of the final monitoring report to the MMC.

Mitigation Measure 4.3.8: Within six months of the end of an annual storm water facility maintenance program, the monitoring biologist shall complete an annual report which shall be distributed to the following agencies: the City of San Diego DSD, CDFG, RWQCB, USFWS, and Corps. At a minimum, the report shall contain the following information:

- Tabular summary of the biological resources impacted during maintenance and the mitigation;
- Master table containing the following information for each individual storm water facility or segment which is regularly maintained;
- Date and type of most recent maintenance;
- Description of mitigation which has occurred; and
- Description of the status of mitigation which has been implemented for past maintenance activities.

Mitigation Measure 4.3.9: Wetland impacts resulting from maintenance shall be mitigated in one of the following two ways: (1) habitat creation, restoration, and/or enhancement, or (2) mitigation credits. The amount of mitigation shall be in accordance with ratios in Table 4.3-10 unless different mitigation ratios are required by state or federal agencies with jurisdiction over the impacted wetlands. In this event, the mitigation ratios required by these agencies will supersede, and not be in addition to, the ratios defined in Table 4.3-10. No maintenance shall commence until the ADD Environmental Designee has determined that mitigation proposed for a specific maintenance activity meets one of these two options.

Table 4.3-10 WETLAND MITIGATION RATIOS					
WETLAND TYPE	MITIGATION RATIO				
Southern riparian forest	3:1				
Southern sycamore riparian woodland	3:1				
Riparian woodland	3:1				
Coastal saltmarsh	4:1				
Coastal brackish marsh	4:1				
Southern willow scrub	2:1				
Mule fat scrub	2:1				
Riparian scrub ¹	2:1				
Freshwater marsh ²	2:1				
Cismontane alkali marsh	4:1				
Disturbed wetland	2:1				
Streambed/natural flood channel	2:1				

¹ Mitigation ratio within the Coastal Zone will be 3:1

Mitigation locations for wetland impacts shall be selected using the following order of

² Mitigation ratio within the Coastal Zone will be 4:1

preference, based on the best mitigation value to be achieved.

- 1. Within impacted watershed, within City limits.
- 2. Within impacted watershed, outside City limits on City-owned or other publicly-owned land.
- 3. Outside impacted watershed, within City limits.
- 4. Outside impacted watershed, outside City limits on City-owned or other publically-owned land.

In order to mitigate for impacts in an area outside the limits of the watershed within which the impacts occur, the SWD must demonstrate to the satisfaction of the ADD Environmental Designee in consultation with the Resource Agencies that no suitable location exists within the impacted watershed.

Mitigation Measure 4.3.10: Whenever maintenance will impact wetland vegetation, a wetland mitigation plan shall be prepared in accordance with the Conceptual Wetland Restoration Plan contained in Appendix H of the Biological Technical Report, included as Appendix D.3 of the PEIR. Mitigation which involves habitat enhancement, restoration or creation shall include a wetland mitigation plan containing the following information:

- Conceptual planting plan including planting zones, grading, and irrigation;
- Seed mix/planting palette;
- Planting specifications;
- Monitoring program including success criteria; and
- Long-term maintenance and preservation plan.

Mitigation which involves habitat acquisition and preservation shall include the following:

- Location of proposed acquisition;
- Description of the biological resources to be acquired including support for the conclusion that the acquired habitat mitigates for the specific maintenance impact; and
- Documentation that the mitigation area would be adequately preserved and maintained in perpetuity.

Mitigation which involves the use of mitigation credits shall include the following:

Location of the mitigation bank;

- Description of the credits to be acquired including support for the conclusion that the acquired habitat mitigates for the specific maintenance impact; and
- Documentation that the credits are associated with a mitigation bank which has been approved by the appropriate Resource Agencies.

Mitigation Measure 4.3.11: Upland impacts shall be mitigated through payment into the City's Habitat Acquisition Fund, acquisition and preservation of specific land, or purchase of mitigation credits in accordance with the ratios identified in Table 4.3-11. Upland mitigation shall be completed within six months of the date the related maintenance has been completed.

Table 4.3-11 UPLAND HABITAT MITIGATION RATIOS ¹					
Vegetation Type	Tier	Location of Impact with Respect to the MHPA			
		Inside	Outside		
Coast live oak woodland	I	2:1	1:1		
Scrub oak chaparral	I	2:1	1:1		
Southern foredunes	I	2:1	1:1		
Beach	I	2:1	1:1		
Diegan coastal sage scrub	II	1:1	1:1		
Coastal sage-chaparral scrub	II	1:1	1:1		
Broom baccharis scrub	II	1:1	1:1		
Southern mixed chaparral	IIA	1:1	0.5:1		
Non-native grassland	IIIB	1:1	0.5:1		
Eucalyptus woodland	IV				
Non-native vegetation/ornamental	IV				
Disturbed habitat/ruderal	IV				
Developed	IV				

Assumes mitigation occurs within an MHPA

(Mitigation Measure 4.3.12 not applicable)

Mitigation Measure 4.3.13: Prior to commencing any maintenance activity which may impact sensitive biological resources, the monitoring biologist shall verify that the following actions have been taken, as appropriate:

- Fencing, flagging, signage, or other means to protect sensitive resources to remain after maintenance have been implemented;
- Noise attenuation measures needed to protect sensitive wildlife are in place and effective; and/or

• Nesting raptors have been identified and necessary maintenance setbacks have been established if maintenance is to occur between January 15 and August 31.

The designated biological monitor shall be present throughout the first full day of maintenance, whenever mandated by the associated IBA. Thereafter, through the duration of the maintenance activity, the monitoring biologist shall visit the site weekly to confirm that measures required to protect sensitive resources (e.g., flagging, fencing, noise barriers) continue to be effective. The monitoring biologist shall document monitoring events via a Consultant Site Visit Record. This record shall be sent to the MM each month. The MM will forward copies to MMC.

Mitigation Measure 4.3.14: Whenever off-site mitigation would result in a physical disturbance to the proposed mitigation area, the City will conduct an environmental review of the proposed mitigation plan in accordance with CEQA. If the off-site mitigation would have a significant impact on biological resources associated with the mitigation site, mitigation measures will be identified and implemented in accordance with the MMRP resulting from that CEQA analysis.

(Mitigation Measure 4.3.15 not applicable)

Mitigation Measure 4.3.16: Maintenance activities shall not occur within the following areas:

- 300 feet from any nesting site of Cooper's hawk (Accipiter cooperii);
- 1,500 feet from known locations of the southern pond turtle (*Clemmys marmorata pallida*);
- 900 feet from any nesting sites of northern harriers (*Circus cyaneus*);
- 4,000 feet from any nesting sites of golden eagles (*Aquila chrysaetos*); or
- 300 feet from any occupied burrow or burrowing owls (*Athene cunicularia*).

Mitigation Measure 4.3.17: If evidence indicates the potential is high for a listed species to be present, based on historical records or site conditions, then clearing, grubbing, or grading (inside and outside the MHPA) shall be restricted during the breeding season where development may impact the following species:

- Light-footed clapper rail (between February 15 and August 15);
- Western snowy ployer (between March 1 and September 15);
- Least tern (between April 1 and September 15);
- Cactus wren (between February 15 and August 15); or
- Tricolored black bird (between March 1 and August 1.

When other sensitive species, including, but not limited to, the arroyo toad, burrowing owl, or Quino checkerspot butterfly are known or suspected to be present all appropriate protocol surveys and mitigation measures shall be implemented.

Mitigation Measure 4.3.18: If a subject species is not detected during the protocol survey, the qualified biologist shall submit substantial evidence to the ADD Environmental Designee and an applicable resource agency which demonstrates whether or not mitigation measures such as noise walls are necessary between the dates stated above for each species. If this evidence concludes that no impacts to this species are anticipated, no mitigation measures would be necessary.

Mitigation Measure 4.3.19: If the SWD chooses not to do the required surveys, then it shall be assumed that the appropriate avian species are present and all necessary protection and mitigation measures shall be required as described in Mitigation Measure 4.3.21

Mitigation Measure 4.3.20: If no surveys are completed and no sound attenuation devices are installed, it will be assumed that the habitat in question is occupied by the appropriate species and that maintenance activities would generate more than 60dB(A) L_{eq} within the habitat requiring protection. All such activities adjacent to the protected habitat shall cease for the duration of the breeding season of the appropriate species and a qualified biologist shall establish a limit of work.

Mitigation Measure 4.3.21: If maintenance occurs during the raptor breeding season (January 15 to August 31), a pre-maintenance survey for active raptor nests shall be conducted in areas supporting suitable habitat. If active raptor nests are found, maintenance shall not occur within 300 feet of a Cooper's hawk nest, 900 feet of a northern harrier's nest, or 500 feet of any other raptor's nest until any fledglings have left the nest.

Mitigation Measure 4.3.22: If removal of any eucalyptus trees or other trees used by raptors for nesting within a maintenance area is proposed during the raptor breeding season (January 15 through August 31), a qualified biologist shall ensure that no raptors are nesting in such trees. If maintenance occurs during the raptor breeding season, a pre-maintenance survey shall be conducted and no maintenance shall occur within 300 feet of any nesting site of Cooper's hawk or other nesting raptor until the young fledge. Should the biologist determine that raptors are nesting, the trees shall not be removed until after the breeding season. In addition, if removal of grassland or other habitat appropriate for nesting by northern harriers, a qualified biologist shall ensure that no harriers are nesting in such areas. If maintenance occurs during the raptor breeding season, a pre-maintenance survey shall be conducted and no maintenance shall occur within 900 feet of any nesting site of northern harrier until the young fledge.

(Mitigation Measure 4.3.23 not applicable)

(Mitigation Measure 4.3.24 not applicable)

Mitigation Measure 4.3.25: In order to avoid impacts to nesting avian species, including those species not covered by the MSCP, maintenance within or adjacent to avian nesting habitat shall

occur outside of the avian breeding season (January 15 to August 31) unless postponing maintenance would result in a threat to human life or property.

LAND USE

Mitigation Measure 4.1.1: Prior to commencing maintenance on any storm water facility within, or immediately adjacent to, a Multi-Habitat Planning Area (MHPA), the ADD Environmental Designee shall verify that all MHPA boundaries and limits of work have been delineated on all maintenance documents.

Mitigation Measure 4.1.2: A qualified biologist (possessing a valid Endangered Species Act Section 10(a)(1)(a) recovery permit) shall survey those habitat areas inside and outside the MHPA suspected to serve as habitat (based on historical records or site conditions) for the coastal California gnatcatcher, least Bell's vireo and/or other listed species. Surveys for the appropriate species shall be conducted pursuant to the protocol survey guidelines established by the U.S. Fish and Wildlife Service. When other sensitive species, including, but not limited to, the arroyo toad, burrowing owl, or Quino checkerspot butterfly are known or suspected to be present all appropriate protocol surveys and mitigation measures identified in Subchapter 4.3, Biological Resources, required shall be implemented.

Mitigation Measure 4.1.3: If a listed species is located within 500 feet of a proposed maintenance activity and maintenance would occur during the associated breeding season, an analysis of the noise generated by maintenance activities shall be completed by a qualified acoustician (possessing current noise engineer license or registration with monitoring noise level experience with listed animal species) and approved by the ADD Environmental Designee. The analysis shall identify the location of the 60 dB(A) L_{eq} noise contour on the maintenance plan. The report shall also identify measures to be undertaken during maintenance to reduce noise levels.

Mitigation Measure 4.1.4: Based on the location of the 60 dB(A) L_{eq} noise contour and the results of the protocol surveys, the Project Biologist shall determine if maintenance has the potential to impact breeding activities of listed species. If one or more of the following species are determined to be significantly impacted by maintenance, then maintenance (inside and outside the MHPA) shall avoid the following breeding seasons unless it is determined that maintenance is needed to protect life or property.

- Coastal California gnatcatcher (between March 1 and August 15 inside the MHPA only; no restrictions outside MHPA);
- Least Bell's vireo (between March 15 and September 15); and
- Southwestern willow flycatcher (between May 1 and September 1).

Mitigation Measure 4.1.5: If maintenance is required during the breeding season for a listed bird to protect life or property, then the following conditions must be met:

- At least two weeks prior to the commencement of maintenance activities, under the direction of a qualified acoustician, noise attenuation measures (e.g., berms, walls) shall be implemented to ensure that noise levels resulting from maintenance activities shall not exceed 60 dB(A) hourly average at the edge of occupied habitat. Concurrent with the commencement of maintenance activities and the maintenance of necessary noise attenuation facilities, noise monitoring shall be conducted at the edge of the occupied habitat area to ensure that noise levels do not exceed 60 dB(A) hourly average. If the noise attenuation techniques implemented are determined to be inadequate by the qualified acoustician or biologist, then the associated maintenance activities shall cease until such time that adequate noise attenuation is achieved or until the end of the breeding season of the subject species, as noted above.
- Maintenance noise shall continue to be monitored at least twice weekly on varying days, or more frequently depending on the maintenance activity, to verify that noise levels at the edge of occupied habitat are maintained below 60 dB(A) hourly average. If not, other measures shall be implemented in consultation with the biologist and the ADD, as necessary, to reduce noise levels to below 60 dB(A) hourly average or to the ambient noise level if it already exceeds 60 dB(A) hourly average. Such measures may include, but are not limited to, limitations on the placement of maintenance equipment and the simultaneous use of equipment.
- Prior to the commencement of maintenance activities that would disturb sensitive
 resources during the breeding season, the biologist shall ensure that all fencing, staking
 and flagging identified as necessary on the ground have been installed properly in the
 areas restricted from such activities.
- If noise attenuation walls or other devices are required to assure protection to identified wildlife, then the biologist shall make sure such devices have been properly constructed, located and installed.

Mitigation Measure 4.1.6: A pre-maintenance meeting shall be held with the Maintenance Contractor, City representative and the Project Biologist. The Project Biologist shall discuss the sensitive nature of the adjacent habitat with the crew and subcontractor. Prior to the pre-maintenance meeting, the following shall be completed:

• The Storm Water Division (SWD) shall provide a letter of verification to the Mitigation Monitoring Coordination Section stating that a qualified biologist, as defined in the City of San Diego Biological Resources Guidelines, has been retained to implement the projects MSCP monitoring Program. The letter shall include the names and contact information of all persons involved in the Biological Monitoring of the project. At least thirty days prior to the pre-maintenance meeting, the qualified biologist shall submit all required documentation to MMC, verifying that any special reports, maps, plans and time lines, such as but not limited to, revegetation plans, plant relocation requirements and timing, MSCP requirements, avian or other wildlife protocol surveys, impact avoidance areas or other such information has been completed and updated.

• The limits of work shall be clearly delineated. The limits of work, as shown on the approved maintenance plan, shall be defined with orange maintenance fencing and checked by the biological monitor before initiation of maintenance. All native plants or species of special concern, as identified in the biological assessment, shall be staked, flagged and avoided within Brush Management Zone 2, if applicable.

Mitigation Measure 4.1.7: Maintenance plans shall be designed to accomplish the following.

- Invasive non-native plant species shall not be introduced into areas adjacent to the MHPA. Landscape plans shall contain non-invasive native species adjacent to sensitive biological areas, as shown on the approved maintenance plan.
- All lighting adjacent to, or within, the MHPA shall be shielded, unidirectional, low
 pressure sodium illumination (or similar) and directed away from sensitive areas using
 appropriate placement and shields. If lighting is required for nighttime maintenance, it
 shall be directed away from the preserve and the tops of adjacent trees with potentially
 nesting raptors, using appropriate placement and shielding.
- All maintenance activities (including staging areas and/or storage areas) shall be restricted to the disturbance areas shown on the approved maintenance plan. The project biologist shall monitor maintenance activities, as needed, to ensure that maintenance activities do not encroach into biologically sensitive areas beyond the limits of work as shown on the approved maintenance plan.
- No trash, oil, parking or other maintenance-related activities shall be allowed outside the
 established maintenance areas including staging areas and/or storage areas, as shown on
 the approved maintenance plan. All maintenance related debris shall be removed off-site
 to an approved disposal facility.
- Access roads through MHPA-designated areas shall comply with the applicable policies contained in the "Roads and Utilities Construction and Maintenance Policies" identified in Section 1.4.2 of the City's Subarea Plan.

(Mitigation Measure 4.1.8 not applicable)

WATER QUALITY

Mitigation Measure 4.8.1: Prior to commencement of any activity within a specific annual maintenance program, a qualified water quality specialist shall prepare an IWQA for each area proposed to be maintained. The IWQA shall be prepared in accordance with the specifications included in the Master Program. If the IWQA indicates that maintenance would impact a water pollutant where the existing level for that pollutant exceeds, or is within 25 percent of, the standard established by the San Diego Basin Plan, mitigation measures identified in Table 4.8-8 shall be incorporated into the IMP to reduce the impact to within the established standard for that pollutant.

Table 4.8-8 MITIGATION MEASURES FOR REDUCED POLLUTANT REMOVAL CAPACITY								
	Pollutant Type							
Mitigation Measure	Bacteria	Metals	Nutrients	Pesticides	Sediment	TDS/ Chloride Sulfates	Trash	
Remove kelp on beaches					•	•		
Sweep streets	•	•	•	•	•	•	•	
Retrofit residential landscaping to reduce runoff	•	•	•		•			
Install artificial turf	•	•	•	•	•		•	
Install inlet devices on storm drains		•	•		•			
Replace impermeable surfaces with permeable surfaces		•	•		•		•	
Install modular storm water filtration systems		•	•	•	•	•	•	
Install storm water retention basins		•	•	•	•	•	•	
Install catch basin media filters		•	•		•	•	•	
Create vegetated swales	•	•	•	•	•	•	•	
Restore wetlands	•	•	•	•	•	•	•	
Install check dams		•			•		•	

Mitigation Measure 4.8.2: No maintenance activities within a proposed annual maintenance program shall be initiated before the City's ADD Environmental Designee and state and federal agencies with jurisdiction over maintenance activities have approved the IMPs and IWQAs including proposed mitigation and BMPs for each of the proposed activities. In their review, the ADD Environmental Designee and agencies shall also confirm that the appropriate maintenance protocols have been incorporated into each IMP.

Mitigation Measure 4.8.3: Prior to commencing any activity where the IWQA indicates significant water quality impacts may occur, a pre-maintenance meeting shall be held on site with following in attendance: City's SWD, MM, MMC, and MC. A qualified water quality specialist shall also be present. At this meeting, the water quality specialist shall identify and discuss mitigation measures, protocols and BMPs identified in the IWQA that must be carried out during maintenance. After the meeting, the water quality specialist shall provide DSD with a letter indicating that the applicable mitigation measures, protocols and BMPs identified in the IWQA have been appropriately implemented.