#### CALIFORNIA REGIONAL WATER QUALITY CONTROL BOARD **SAN DIEGO REGION**

2375 Northside Drive, Suite. 100, San Diego, CA 92108 Phone (619) 516-1990 • Fax (619) 516-1994 http://www.waterboards.ca.gov/sandiego/

Clean Water Act Section 401 Water Quality Certification and Waste Discharge Requirements for Discharge of Dredged and/or Fill Materials

PROJECT: **Linfield Village Senior Living Community** 

**Certification Number R9-2019-0115** 

WDID: 9000003169

APPLICANT: Generations Construction LLC

8601 SE Causey Avenue Portland, OR 97086

Reg. Meas. ID: 412890 Place ID: 834667 Party ID: 563599 Person ID: 563600

#### ACTION:

	Order for Low Impact Certification	☐ Order for Denial of Certification
V	Order for Technically-conditioned	☐ Enrollment in Isolated Waters Order
	Certification	No. 2004-004-DWQ
V	Enrollment in SWRCB GWDR	
	Order No. 2003-017-DWQ	

#### PROJECT DESCRIPTION

An application dated April 7, 2017 was submitted by Generations Construction LLC (hereinafter Applicant), for Water Quality Certification pursuant to section 401 of the Clean Water Act (United States Code (USC) Title 33, section 1341) for the proposed Linfield Village Senior Living Community Project (Project). The California Regional Water Quality Control Board, San Diego Region (San Diego Water Board) deemed the application to be complete on July 23, 2018. The Applicant proposes to discharge dredged or fill material to waters of the United States and/or State associated with construction activity at the Project site. The Applicant has also applied for a Clean Water Act section 404 permit from the United States Army Corps of Engineers for the Project (USACE File No. SPL-2017-00298-PJB).

The Project is located within the City of Temecula, Riverside County, California at 31625 Rancho Vista Road. The Project center reading is located at latitude 33.5036 and longitude -117.1108. The Applicant has paid all required application fees for this Certification in the amount of \$1,500.00. On an annual basis, the Applicant shall also pay all active discharge fees and post discharge monitoring fees, as appropriate<sup>1</sup>. On July 23, 2018, the San Diego

(footnote continued on next page)

<sup>&</sup>lt;sup>1</sup> The Applicant shall pay an annual active discharge fee each fiscal year or portion of a fiscal year during which discharges occur until the regional water board or the State Water Resources Control Board (State Water Board) issues a Notice of Completion of Discharges Letter to the discharger. Dischargers shall pay an annual post-discharge monitoring fee each fiscal year or portion of a fiscal year commencing with the first fiscal year following the fiscal year in which the regional water board or State Water Board issued a Notice of Completion of Discharges Letter to the discharger, but continued water quality monitoring or compensatory mitigation monitoring is required. Dischargers shall pay the annual post-discharge monitoring fee each fiscal year until the regional water board or the State Water Board issues a Notice of Project Complete Letter to the

Generations Construction LLC Linfield Village Senior Living Community Certification No. R9-2019-0115

Water Board provided public notice of the Project application pursuant to California Code of Regulations, title 23, section 3858 by posting information describing the Project on the San Diego Water Board's web site and providing a period of twenty-one days for public review and comment. No comments were received.

- 2 -

The Applicant proposes the development of a 317-unit retirement community consisting of 203 independent living units, 72 assisted living units, and 42 memory care units. In addition to residential buildings, the Project will include road improvements, parking, office space, a greeter booth, a theater, an 18-hole putting green, landscaping, hardscape, and 2.0-acres of natural open space, on a 15.6-acre project site. The manufactured slope between the riparian habitat area and the Project site will be planted with native riparian and scrub species such as California buckwheat (*Eriogonum fasciculatum*), encelia (*Encelia californica*), and toyon (*Heteromeles arbutifolia*) to create a buffer area of native habitat between the development area and the open space. The buffer area will also include native trees including western sycamore (*Platanus racemosa*) and Fremont cottonwood (*Populus fremontii*) that can serve as an extension of the riparian tree canopy. The 2.0-acre open space area, which includes 0.19-acre of jurisdictional wetlands, will be fenced and preserved by a restrictive covenant.

The Project will convert approximately 5.59 acres of pervious ground cover to impervious surfaces. Runoff leaving the developed Project area would be significantly greater in volume, velocity, peak flow rate, and duration than pre-development runoff from the same area without mitigation. Post-construction best management practices (BMPs) to manage and control the effects of these runoff increases will consist of two bio-retention basins, a Bio-Clean Modular Wetland System (MWS), minimizing impervious surface and directing runoff from development to landscape and natural areas. These BMPs will be designed, constructed, and maintained to meet County of Riverside Low Impact Development (LID) Capture Volume and hydromodification treatment requirements.

The Project application includes a description of the design objective, operation, and degree of treatment expected to be attained from equipment, facilities, or activities (including construction and post-construction BMPs) to treat waste and reduce runoff or other effluents which may be discharged. Compliance with the Certification conditions will help ensure that construction and post-construction discharges from the Project will not cause on-site or off-site downstream erosion, damage to downstream properties, or otherwise damage stream habitats in violation of water quality standards in the *Water Quality Control Plan for the San Diego Basin (9)* (Basin Plan).

The project footprint completely avoids impacts to waters of the United States and/or State from any of the buildings, landscaping or hardscape, thus avoiding and preserving 0.19-acre and 530 linear feet of wetland waters. Impacts to waters of the United States and/or State will result from the widening of Rancho Vista Road, which is required by the City of Temecula. Project construction will permanently impact 0.02 acre (94 linear feet) of wetland waters of the United States and/or State. The Applicant reports that the Project purpose cannot be practically accomplished in a manner which would avoid or result in less adverse impacts to

aquatic resources considering all potential practicable alternatives, such as the potential for alternate available locations, designs, reductions in size, configuration or density.

The Applicant reports that compensatory mitigation for the permanent loss of 0.02 acre (94 linear feet) of jurisdictional waters will be achieved through the purchase of 0.06 acre of reestablished wetland river credits from the San Luis Rey River Mitigation Bank. Mitigation purchased from the San Luis Rey Mitigation Bank is required to be protected and maintained in perpetuity by Wildlands according to the conditions of Water Quality Certification No. R9-2013-0050. By purchasing credits: The Performance Standards; Mitigation Site Design; Long Term Management, Maintenance, and Monitoring; and Mitigation Site Preservation Mechanism for the Project will be implemented by Wildlands through San Luis Rey Mitigation Bank according to the conditions of Water Quality Certification No. R9-2013-0050. No waters of the United States and/or State will receive temporary discharges of fill associated with the Project. Mitigation for discharges of fill material to waters of the United States and/or State will be completed by the Applicant at San Luis Rey River Mitigation Bank located in the Bonsall hydrologic sub-area (HSA 903.12) at a minimum compensation ratio of 3:1 (area mitigated: area impacted).

Additional Project details are provided in Attachments 1 through 5 of this Certification.

#### **TABLE OF CONTENTS**

l.	STANDARD CONDITIONS	5
II.	GENERAL CONDITIONS	5
III.	CONSTRUCTION BEST MANAGEMENT PRACTICES	8
IV.	POST-CONSTRUCTION BEST MANAGEMENT PRACTICES	10
٧.	PROJECT IMPACTS AND COMPENSATORY MITIGATION	11
VI.	MONITORING AND REPORTING REQUIREMENTS	12
VII.	NOTIFICATION REQUIREMENTS	15
VIII.	CALIFORNIA ENVIRONMENTAL QUALITY ACT COMPLIANCE	17
IX.	SAN DIEGO WATER BOARD CONTACT PERSON	18
Χ.	WATER QUALITY CERTIFICATION	18

#### Attachments:

- 1. Definitions
- 2. Project Location Maps
- 3. Project Site Plans
- 4. Impact Figures
- 5. CEQA Mitigation Monitoring and Reporting Program

#### I. STANDARD CONDITIONS

Pursuant to section 3860 of title 23 of the California Code of Regulations, the following three standard conditions apply to <u>all</u> water quality certification actions:

- A. This Certification action is subject to modification or revocation upon administrative or judicial review, including review and amendment pursuant to section 13330 of the Water Code and chapter 28, article 6 (commencing with title 23, section 3867), of the California Code of Regulations.
- B. This Certification action is not intended and shall not be construed to apply to any discharge from any activity involving a hydroelectric facility and requiring a Federal Energy Regulatory Commission (FERC) license or an amendment to a FERC license unless the pertinent Certification application was filed pursuant to California Code of Regulations title 23, section 3855 subdivision (b), and that application specifically identified that a FERC license or amendment to a FERC license for a hydroelectric facility was being sought.
- C. This Certification action is conditioned upon total payment of any fee required under title 23, chapter 28 (commencing with section 3830) of California Code of Regulations and owed by the applicant.

#### **II. GENERAL CONDITIONS**

- A. **Term of Certification**. Water Quality Certification No. R9-2019-0115 (Certification) shall expire upon a) the expiration or retraction of the Clean Water Act section 404 (33 USC Title 33, section1344) permit issued by the U.S. Army Corps of Engineers for this Project, or b) five (5) years from the date of issuance of this Certification, whichever occurs first.
- B. **Duty to Comply.** The Applicant must comply with all conditions and requirements of this Certification. Any Certification noncompliance constitutes a violation of the Water Code and is grounds for enforcement action or Certification termination, revocation and reissuance, or modification.
- C. General Waste Discharge Requirements. The requirements of this Certification are enforceable through Water Quality Order No. 2003-0017-DWQ, Statewide General Waste Discharge Requirements for Discharges of Dredged or Fill Material that have Received State Water Quality Certification (Water Quality Order No. 2003-0017-DWQ). This provision shall apply irrespective of whether a) the federal permit for which the Certification was obtained is subsequently retracted or is expired, or b) the Certification is expired. Water Quality Order No. 2003-0017-DWQ is accessible at:

http://www.waterboards.ca.gov/water\_issues/programs/cwa401/docs/generalorders/gowdr401regulated\_projects.pdf.

D. **Project Conformance with Application.** All water quality protection measures and BMPs described in the application and supplemental information for water quality

certification are incorporated by reference into this Certification as if fully stated herein. Notwithstanding any more specific conditions in this Certification, the Applicant shall construct, implement and comply with all water quality protection measures and BMPs described in the application and supplemental information. The conditions within this Certification shall supersede conflicting provisions within the application and supplemental information submitted as part of this Certification action.

E. **Project Conformance with Water Quality Control Plans or Policies**. Notwithstanding any more specific conditions in this Certification, the Project shall be constructed in a manner consistent with the Basin Plan and any other applicable water quality control plans or policies adopted or approved pursuant to the Porter Cologne Water Quality Act (Division 7, commencing with Water Code Section 13000) or section 303 of the Clean Water Act (33 USC section 1313). The Basin Plan is accessible at:

http://www.waterboards.ca.gov/sandiego/water\_issues/programs/basin\_plan/index.shtml

- F. **Project Modification**. The Applicant must submit any changes to the Project, including Project operation, which would have a significant or material effect on the findings, conclusions, or conditions of this Certification, to the San Diego Water Board for prior review and written approval. If the San Diego Water Board is not notified of a significant change to the Project, it will be considered a violation of this Certification.
- G. **Certification Distribution Posting**. During Project construction, the Applicant must maintain a copy of this Certification at the Project site. This Certification must be available at all times to site personnel and agencies. A copy of this Certification shall also be provided to any contractor or subcontractor performing construction work, and the copy shall remain in their possession at the Project site.
- H. **Inspection and Entry**. The Applicant must allow the San Diego Water Board or the State Water Resources Control Board, and/or their authorized representative(s) (including an authorized contractor acting as their representative), upon the presentation of credentials and other documents as may be required under law, to:
  - 1. Enter upon the Project or Compensatory Mitigation site(s) premises where a regulated facility or activity is located or conducted, or where records must be kept under the conditions of this Certification;
  - 2. Have access to and copy, at reasonable times, any records that must be kept under the conditions of this Certification;
  - 3. Inspect, at reasonable times, any facilities, equipment (including monitoring and control equipment), practices, or operations regulated or required under this Certification; and
  - 4. Sample or monitor, at reasonable times, for the purposes of assuring Certification compliance, or as otherwise authorized by the Clean Water Act or Water Code, any substances or parameters at any location.

- I. Enforcement Notification. In the event of any violation or threatened violation of the conditions of this Certification, the violation or threatened violation shall be subject to any remedies, penalties, process or sanctions as provided for under State law. For purposes of section 401(d) of the Clean Water Act, the applicability of any State law authorizing remedies, penalties, process or sanctions for the violation or threatened violation constitutes a limitation necessary to assure compliance with the water quality standards and other pertinent requirements incorporated into this Certification.
- J. **Certification Actions**. This Certification may be modified, revoked and reissued, or terminated for cause including but not limited to the following:
  - 1. Violation of any term or condition of this Certification;
  - 2. Monitoring results indicate that continued Project activities could violate water quality objectives or impair the beneficial uses of Murrieta Creek or its tributaries;
  - 3. Obtaining this Certification by misrepresentation or failure to disclose fully all relevant facts;
  - 4. A change in any condition that requires either a temporary or permanent reduction or elimination of the authorized discharge; and
  - 5. Incorporation of any new or revised water quality standards and implementation plans adopted or approved pursuant to the Porter-Cologne Water Quality Control Act or section 303 of the Clean Water Act.

The filing of a request by the Applicant for modification, revocation and reissuance, or termination, or a notification of planned changes or anticipated noncompliance does not stay any Certification condition.

- K. **Duty to Provide Information**. The Applicant shall furnish to the San Diego Water Board, within a reasonable time, any information which the San Diego Water Board may request to determine whether cause exists for modifying, revoking and reissuing, or terminating this Certification or to determine compliance with this Certification.
- L. **Property Rights**. This Certification does not convey any property rights of any sort, or any exclusive privilege.
- M. Petitions. Any person aggrieved by this action of the San Diego Water Board may petition the State Water Resources Control Board (State Water Board) to review the action in accordance with the California Code of Regulations, title 23, sections 3867 and following. The State Water Board must receive the petition by 5:00 p.m., 30 days after the date of this Certification. Copies of the law and regulations applicable to filing petitions may be found on the Internet at: <a href="http://www.waterboards.ca.gov/public notices/petitions/water quality">http://www.waterboards.ca.gov/public notices/petitions/water quality</a> or will be provided upon request.

#### III. CONSTRUCTION BEST MANAGEMENT PRACTICES

- A. **Approvals to Commence Construction**. The Applicant shall not commence Project construction until all necessary federal, State, and local approvals are obtained.
- B. **Personnel Education.** Prior to the start of the Project, and annually thereafter, the Applicant must educate all personnel on the requirements in this Certification, pollution prevention measures, spill response measures, and BMP implementation and maintenance measures.
- C. **Spill Containment Materials.** The Applicant must, at all times, maintain appropriate types and sufficient quantities of materials on-site to contain any spill or inadvertent release of materials that may cause a condition of pollution or nuisance if the materials reach waters of the United States and/or State.
- D. General Construction Storm Water Permit. Prior to start of Project construction, the Applicant must, as applicable, obtain coverage under, and comply with, the requirements of State Water Resources Control Board Water Quality Order No. 2009-0009-DWQ, the General Permit for Storm Water Discharges Associated with Construction and Land Disturbance Activity, (General Construction Storm Water Permit) and any reissuance. If Project construction activities do not require coverage under the General Construction Storm Water Permit, the Applicant must develop and implement a runoff management plan (or equivalent construction BMP plan) to prevent the discharge of sediment and other pollutants during construction activities.
- E. Waste Management. The Applicant must properly manage, store, treat, and dispose of wastes in accordance with applicable federal, state, and local laws and regulations. Waste management shall be implemented to avoid or minimize exposure of wastes to precipitation or storm water runoff. The storage, handling, treatment, or disposal of waste shall not create conditions of pollution, contamination or nuisance as defined in Water Code section 13050. Upon Project completion, all Project generated debris, building materials, excess material, waste, and trash shall be removed from the Project site(s) for disposal at an authorized landfill or other disposal site in compliance with federal, state and local laws and regulations.
- F. Waste Management. Except for a discharge permitted under this Certification, the dumping, deposition, or discharge of trash, rubbish, unset cement or asphalt, concrete, grout, damaged concrete or asphalt, concrete or asphalt spoils, wash water, organic or earthen material, steel, sawdust or other construction debris waste from Project activities directly into waters of the United States and or State, or adjacent to such waters in any manner which may permit its being transported into the waters, is prohibited.
- G. Downstream Erosion. Discharges of concentrated flow during construction or after Project completion must not cause downstream erosion or damage to properties or stream habitat.

- H. **Construction Equipment**. All equipment must be washed prior to transport to the Project site and must be free of sediment, debris, and foreign matter. All equipment used in direct contact with surface water shall be steam cleaned prior to use. All equipment using gas, oil, hydraulic fluid, or other petroleum products shall be inspected for leaks prior to use and shall be monitored for leakage. Stationary equipment (e.g., motors, pumps, generator, etc.) shall be positioned over drip pans or other types of containment.
- I. Process Water. Water containing mud, silt, or other pollutants from equipment washing or other activities, must not be discharged to waters of the United States and/or State or placed in locations that may be subjected to storm water runoff flows. Pollutants discharged to areas within a stream diversion must be removed at the end of each work day or sooner if rain is predicted.
- J. Surface Water Diversion. All surface waters, including ponded waters, must be diverted away from areas of active grading, construction, excavation, vegetation removal, and/or any other activity which may result in a discharge to the receiving water. Diversion activities must not result in the degradation of beneficial uses or exceedance of the receiving water quality objectives. Any temporary dam or other artificial obstruction constructed must only be built from materials such as clean gravel which will cause little or no siltation. Normal flows must be restored to the affected stream immediately upon completion of work at that location.
- K. Re-vegetation and Stabilization. All areas that have 14 or more days of inactivity must be stabilized within 14 days of the last activity. The Applicant shall implement and maintain BMPs to prevent erosion of the rough graded areas. After completion of grading, all areas must be re-vegetated with native species appropriate for the area. The re-vegetation palette must not contain any plants listed on the California Invasive Plant Council Invasive Plant Inventory, which can be accessed at <a href="http://www.cal-ipc.org/ip/inventory/">http://www.cal-ipc.org/ip/inventory/</a>.
- L. Hazardous Materials. Except as authorized by this Certification, substances hazardous to aquatic life including, but not limited to, petroleum products, unused cement/concrete, asphalt, and coating materials, must be prevented from contaminating the soil and/or entering waters of the United States and/or State. BMPs must be implemented to prevent such discharges during each Project activity involving hazardous materials.
- M. Vegetation Removal. Removal of vegetation must occur by hand, mechanically, or through application of United States Environmental Protection Agency (USEPA) approved herbicides deployed using applicable BMPs to minimize adverse effects to beneficial uses of waters of the United States and/or State. Discharges related to the application of aquatic pesticides within waters of the United States must be done in compliance with State Water Resources Control Board Water Quality Order No. 2004-0009-DWQ, the Statewide General National Pollution Discharge Elimination System Permit for the Discharge of Aquatic Weed Control in Waters of the United States, and any subsequent reissuance as applicable.

- N. **Limits of Disturbance.** The Applicant shall clearly define the limits of Project disturbance to waters of the United States and/or State using highly visible markers such as flag markers, construction fencing, or silt barriers prior to commencement of Project construction activities within those areas.
- O. On-site Qualified Biologist. The Applicant shall designate an on-site qualified biologist to monitor Project construction activities within or adjacent to waters of the United States and/or State to ensure compliance with the Certification requirements. The biologist shall be given the authority to stop all work on-site if a violation of this Certification occurs or has the potential to occur. Records and field notes of the biologist's activities shall be kept on-site and made available for review upon request by the San Diego Water Board.
- P. **Beneficial Use Protection**. The Applicant must take all necessary measures to protect the beneficial uses of waters of Murrieta Creek and its tributaries. This Certification requires compliance with all applicable requirements of the Basin Plan. If at any time, an unauthorized discharge to surface waters (including rivers or streams) occurs or monitoring indicates that the Project is violating, or threatens to violate, water quality objectives, the associated Project activities shall cease immediately and the San Diego Water Board shall be notified in accordance with Notification Requirement VII.A of this Certification. Associated Project activities may not resume without approval from the San Diego Water Board.
- Q. **Groundwater Dewatering.** If groundwater dewatering is required for the Project, the Applicant shall enroll in and comply with the requirements of San Diego Water Board Order No. Order No. R9-2015-0013 NPDES No. CAG919003, *General Waste Discharge Requirements For Groundwater Extraction Discharges to Surface Waters within the San Diego Region* or its successor permit.

#### IV. POST-CONSTRUCTION BEST MANAGEMENT PRACTICES

- A. **Post-Construction Discharges.** The Applicant shall not allow post-construction discharges from the Project site to cause or contribute to on-site or off-site erosion or damage to properties or stream habitats.
- B. **Storm Drain Inlets.** All storm drain inlet structures within the Project boundaries must be stamped or stenciled (or equivalent) with appropriate language prohibiting non-storm water discharges.
- C. **Post-Construction BMP Design.** The Project must be designed to comply with the most current Standard Storm Water Mitigation and Hydromodification Plans for Riverside County. Post-construction BMPs are described in the *Project Specific Water Quality Management Plan: Project Title: Generations Village* (WQMP).
- D. **Post-Construction BMP Implementation.** All post-construction BMPs must be constructed, functional, and implemented prior to completion of Project construction, occupancy, and/or planned use, and maintained in perpetuity. The post construction BMPs must include those described in the WQMP, dated December 15, 2015, prepared

on behalf of the Applicant by KWC Engineers; or any subsequent version of the WQMP approved by the County of Orange.

- E. **Bridge, Crossing, and Culvert Design.** Bridges, culverts, dip crossings, or other stream crossing structures shall be designed and installed so they will not cause scouring of the stream bed and/or erosion of the banks in the vicinity of the Project. Storm drain lines/culverts and other stream crossing structures shall be designed and maintained to accommodate at least a 100-year, 24-hour storm event, including associated bedload and debris, with a similar average velocity as upstream and downstream sections. Bottoms of temporary culverts shall be placed at stream channel grade and bottoms of permanent culverts shall be open bottom or embedded and backfilled below the grade of the stream greater than or equal to a depth of 1 foot.
- F. **Post-Construction BMP Maintenance.** The post construction BMPs must be designed, constructed, and maintained in accordance with the most recent California Storm Water Quality Association (CASQA) <sup>2</sup> guidance. The Applicant shall:
  - 1. No less than two times per year, assess the performance of the BMPs to ensure protection of the receiving waters and identify any necessary corrective measures;
  - 2. Perform inspections of BMPs, at the beginning of the wet season no later than October 1 and the end of the wet season no later than April 1, for standing water, slope stability, sediment accumulation, trash and debris, and presence of burrows;
  - Regularly perform preventative maintenance of BMPs, including removal of accumulated trash and debris, as needed to ensure proper functioning of the BMPs;
  - 4. Identify and promptly repair damage to BMPs; and
  - 5. Maintain a log documenting all BMP inspections and maintenance activities. The log shall be made available to the San Diego Water Board upon request.

#### V. PROJECT IMPACTS AND COMPENSATORY MITIGATION

A. **Project Impact Avoidance and Minimization**. The Project must avoid and minimize adverse impacts to waters of the United States and/or State to the maximum extent practicable.

B. **Project Impacts and Compensatory Mitigation.** Unavoidable Project impacts to Murrieta Creek and its unnamed tributaries within the Santa Margarita Watershed must not exceed the type and magnitude of impacts described in the table below. At a minimum, compensatory mitigation required to offset unavoidable temporary and permanent Project impacts to waters of the United States and/or State must be achieved as described in the table below:

<sup>2</sup> California Storm Water Quality Association (*California Storm Water BMP Handbook, New Development and Redevelopment 2003)*, available on-line at: <a href="http://www.cabmphandbooks.org/">http://www.cabmphandbooks.org/</a> [Accessed on January 15, 2012]

	Impacts (acres)	Impacts (linear ft.)	Mitigation for Impacts (acres)	Mitigation Ratio (area mitigated :area impacted)	Mitigation for Impacts (linear ft.)	Mitigation Ratio (linear feet mitigated :linear feet impacted)
Permanent Impacts						
Wetland	0.02	94	0.06 Re- establishment <sup>1</sup>	3:1	NA <sup>2</sup>	NA <sup>2</sup>
Temporary Impacts <sup>3</sup>						

- Purchase of 0.06-acre of re-established river credits. Mitigation purchased from the San Luis Rey Mitigation Bank is required to be protected and maintained in perpetuity by Wildlands according to the conditions of Water Quality Certification No. R9-2013-0050. The mitigation provided for Project impacts contributes to the net gain of wetlands per the State of California Net Gain Policy (Executive Order W-59-93.)
- 2. The amount of mitigation credits purchased is not reported in terms of linear feet of mitigation.
- 3. No waters of the United States and/or State shall receive temporary discharges of fill associated with the Project.
  - C. **Mitigation Credit Purchase.** The Applicant must provide the San Diego Water Board proof of mitigation credit purchase(s) from the San Luis Rey Mitigation Bank prior to the start of construction.
  - D. Temporary Project Impact Areas. The Applicant must restore all areas of temporary disturbance which could result in a discharge or a threatened discharge of pollutants to waters of the United States and/or State. Restoration must include grading of disturbed areas to pre-project contours and re-vegetation with native species. The Applicant must implement all necessary BMPs to control erosion and runoff from areas associated with the Project.

#### VI. MONITORING AND REPORTING REQUIREMENTS

- A. **Representative Monitoring**. Samples and measurements taken for the purpose of monitoring under this Certification shall be representative of the monitored activity.
- B. **Monitoring Reports**. Monitoring results shall be reported to the San Diego Water Board at the intervals specified in section VI of this Certification.
- C. Monitoring and Reporting Revisions. The San Diego Water Board may make revisions to the monitoring program at any time during the term of this Certification and may reduce or increase the number of parameters to be monitored, locations monitored, the frequency of monitoring, or the number and size of samples collected.

- D. Records of Monitoring Information. Records of monitoring information shall include:
  - 1. The date, exact place, and time of sampling or measurements;
  - 2. The individual(s) who performed the sampling or measurements;
  - 3. The date(s) analyses were performed;
  - 4. The individual(s) who performed the analyses;
  - 5. The analytical techniques or methods used; and
  - 6. The results of such analyses.
- E. **Discharge Commencement Notification**. The Applicant must notify the San Diego Water Board in writing **at least 5 days prior to** the start of Project construction.
- F. **Geographic Information System Data.** The Applicant must submit Geographic Information System (GIS) shape files of the Project impact sites within 30 days of the start of project construction. All shape files must be polygons. Two GPS readings (points) must be taken on each line of the polygon and the polygon must have a minimum of 10 points. GIS metadata must also be submitted.
- G. **Annual Project Progress Reports.** The Applicant must submit annual Project progress reports describing status of BMP implementation and compliance with all requirements of this Certification to the San Diego Water Board prior to **March 1** of each year following the issuance of this Certification, until the Project has reached completion. Annual Project Progress Reports must be submitted even if Project construction has not begun. The monitoring period for each Annual Project Progress Report shall be January 1<sup>st</sup> through December 31<sup>st</sup> of each year. Annual Project Progress Reports must include, at a minimum, the following:
  - 1. **Project Status and Compliance Reporting.** The Annual Project Progress Report must include the following Project status and compliance information:
    - a. The names, qualifications, and affiliations of the persons contributing to the report;
    - The status, progress, and anticipated schedule for completion of Project construction activities including the installation and operational status of best management practices project features for erosion and storm water quality treatment;
    - c. A description of Project construction delays encountered or anticipated that may affect the schedule for construction completion; and
    - d. A description of each incident of noncompliance during the annual monitoring period and its cause, the period of the noncompliance including exact dates and

times, and if the noncompliance has not been corrected, the anticipated time it is expected to continue; and the steps taken or planned to reduce, eliminate, and prevent reoccurrence of the noncompliance.

- H. **Final Project Completion Report.** The Applicant must submit a Final Project Completion Report to the San Diego Water Board **within 30 days of completion of the Project.** The final report must include the following information:
  - 1. Date of construction initiation;
  - 2. Date of construction completion;
  - 3. BMP installation and operational status for the Project;
  - 4. As-built drawings of the Project, no bigger than 11"X17"; and
  - 5. Photo documentation of implemented post-construction BMPs and all areas of permanent and temporary impacts, prior to and after project construction. Photo documentation must be conducted in accordance with guidelines posted at <a href="http://www.waterboards.ca.gov/sandiego/water\_issues/programs/401\_certification/docs/StreamPhotoDocSOP.pdf">http://www.waterboards.ca.gov/sandiego/water\_issues/programs/401\_certification/docs/StreamPhotoDocSOP.pdf</a>. In addition, photo documentation must include Global Positioning System (GPS) coordinates for each of the photo points referenced.
- Reporting Authority. The submittal of information required under this Certification, or in response to a suspected violation of any condition of this Certification, is required pursuant to Water Code section 13267 and 13383. Civil liability may be administratively imposed by the San Diego Water Board for failure to submit information pursuant to Water Code sections 13268 or 13385.
- J. Electronic Document Submittal. The Applicant must submit all reports and information required under this Certification in electronic format via e-mail to <a href="mailto-sanDiego@waterboards.ca.gov">SanDiego@waterboards.ca.gov</a>. Documents over 50 megabytes will not be accepted via e-mail and must be placed on a disc and delivered to:

California Regional Water Quality Control Board San Diego Region Attn: 401 Certification No. R9-2019-0115:834667:dbradford 2375 Northside Drive, Suite 100 San Diego, California 92108

Each electronic document must be submitted as a single file, in Portable Document Format (PDF), and converted to text searchable format using Optical Character Recognition (OCR). All electronic documents must include scanned copies of all signature pages; electronic signatures will not be accepted. Electronic documents submitted to the San Diego Water Board must include the following identification numbers in the header or subject line: Certification No. R9-2019-0115:834667: dbradford.

- K. **Document Signatory Requirements**. All applications, reports, or information submitted to the San Diego Water Board must be signed as follows:
  - 1. For a corporation, by a responsible corporate officer of at least the level of vice president.
  - 2. For a partnership or sole proprietorship, by a general partner or proprietor, respectively.
  - 3. For a municipality, or a state, federal, or other public agency, by either a principal executive officer or ranking elected official.
  - 4. A duly authorized representative may sign applications, reports, or information if:
    - a. The authorization is made in writing by a person described above.
    - b. The authorization specifies either an individual or position having responsibility for the overall operation of the regulated activity.
    - c. The written authorization is submitted to the San Diego Water Board Executive Officer.

If such authorization is no longer accurate because a different individual or position has responsibility for the overall operation of the Project, a new authorization satisfying the above requirements must be submitted to the San Diego Water Board prior to or together with any reports, information, or applications, to be signed by an authorized representative.

L. **Document Certification Requirements**. All applications, reports, or information submitted to the San Diego Water Board must be certified as follows:

"I certify under penalty of law that I have personally examined and am familiar with the information submitted in this document and all attachments and that, based on my inquiry of those individuals immediately responsible for obtaining the information, I believe that the information is true, accurate, and complete. I am aware that there are significant penalties for submitting false information, including the possibility of fine and imprisonment."

#### VII. NOTIFICATION REQUIREMENTS

A. **Twenty Four Hour Non-Compliance Reporting.** The Applicant shall report any noncompliance which may endanger health or the environment. Any such information shall be provided orally to the San Diego Water Board within **24 hours** from the time the Applicant becomes aware of the circumstances. A written submission shall also be provided within five days of the time the Applicant becomes aware of the circumstances. The written submission shall contain a description of the noncompliance and its cause; the period of noncompliance, including exact dates and times, and if the noncompliance has not been corrected; the anticipated time it is expected to continue; and steps taken or planned to reduce, eliminate, and prevent recurrence of the noncompliance. The

San Diego Water Board, or an authorized representative, may waive the written report on a case-by-case basis if the oral report has been received within 24 hours.

- B. Hazardous Substance Discharge. Except as provided in Water Code section 13271(b), any person who, without regard to intent or negligence, causes or permits any hazardous substance or sewage to be discharged in or on any waters of the State, shall as soon as (a) that person has knowledge of the discharge, (b) notification is possible, and (c) notification can be provided without substantially impeding cleanup or other emergency measures, immediately notify the County of Riverside, in accordance with California Health and Safety Code section 5411.5 and the California Office of Emergency Services of the discharge in accordance with the spill reporting provision of the State toxic disaster contingency plan adopted pursuant to Government Code Title 2, Division 1, Chapter 7, Article 3.7 (commencing with section 8574.17), and immediately notify the State Water Board or the San Diego Water Board of the discharge. This provision does not require reporting of any discharge of less than a reportable quantity as provided for under subdivisions (f) and (g) of section 13271 of the Water Code unless the Applicant is in violation of a Basin Plan prohibition.
- C. **Oil or Petroleum Product Discharge.** Except as provided in Water Code section 13272(b), any person who without regard to intent or negligence, causes or permits any oil or petroleum product to be discharged in or on any waters of the State, or discharged or deposited where it is, or probably will be, discharged in or on any waters of the State, shall, as soon as (a) such person has knowledge of the discharge, (b) notification is possible, and (c) notification can be provided without substantially impeding cleanup or other emergency measures, immediately notify the California Office of Emergency Services of the discharge in accordance with the spill reporting provision of the State oil spill contingency plan adopted pursuant to Government Code Title 2, Division 1, Chapter 7, Article 3.7 (commencing with section 8574.1). This requirement does not require reporting of any discharge of less than 42 gallons unless the discharge is also required to be reported pursuant to Clean Water Act section 311, or the discharge is in violation of a Basin Plan prohibition.
- D. **Anticipated Noncompliance**. The Applicant shall give advance notice to the San Diego Water Board of any planned changes in the Project or the Compensatory Mitigation project which may result in noncompliance with Certification conditions or requirements.
- E. **Transfers.** This Certification is not transferable in its entirety or in part to any person or organization except after notice to the San Diego Water Board in accordance with the following terms:
  - 1. Transfer of Property Ownership: The Applicant must notify the San Diego Water Board of any change in ownership of the Project area. Notification of change in ownership must include, but not be limited to, a statement that the Applicant has provided the purchaser with a copy of the Section 401 Water Quality Certification and that the purchaser understands and accepts the certification requirements and the obligation to implement them or be subject to liability for failure to do so; the seller and purchaser must sign and date the notification and provide such notification

to the San Diego Water Board within 10 days of the transfer of ownership.

- 2. Transfer of Mitigation Responsibility: Any notification of transfer of responsibilities to satisfy the mitigation requirements set forth in this Certification must include a signed statement from an authorized representative of the new party (transferee) demonstrating acceptance and understanding of the responsibility to comply with and fully satisfy the mitigation conditions and agreement that failure to comply with the mitigation conditions and associated requirements may subject the transferee to enforcement by the San Diego Water Board under Water Code section 13385, subdivision (a). Notification of transfer of responsibilities meeting the above conditions must be provided to the San Diego Water Board within 10 days of the transfer date.
- 3. Transfer of Post-Construction BMP Maintenance Responsibility: The Applicant assumes responsibility for the inspection and maintenance of all post-construction structural BMPs until such responsibility is legally transferred to another entity. At the time maintenance responsibility for post-construction BMPs is legally transferred the Applicant must submit to the San Diego Water Board a copy of such documentation and must provide the transferee with a copy of a long-term BMP maintenance plan that complies with manufacturer specifications. The Applicant must provide such notification to the San Diego Water Board within 10 days of the transfer of BMP maintenance responsibility.

Upon properly noticed transfers of responsibility, the transferee assumes responsibility for compliance with this Certification and references in this Certification to the Applicant will be interpreted to refer to the transferee as appropriate. Transfer of responsibility does not necessarily relieve the Applicant of responsibility for compliance with this Certification in the event that a transferee fails to comply.

#### VIII. CALIFORNIA ENVIRONMENTAL QUALITY ACT COMPLIANCE

- A. The City of Temecula is the Lead Agency under the California Environmental Quality Act (CEQA) (Public Resources Code section 21000, et seq.) section 21067, and CEQA Guidelines (California Code of Regulations, title 14, section 15000 et seq.) section 15367, and has filed a Notice of Determination dated September 25, 2017 for the Final Initial Study/Mitigated Negative Declaration (IS/MND) titled Final Initial Study/Mitigated Negative Declaration Linfield Village Senior Housing Development Project (State Clearing House Number 2016091059). The Lead Agency has determined the Project will have a significant effect on the environment and mitigation measures were made a condition of the Project.
- B. The San Diego Water Board is a Responsible Agency under CEQA (Public Resources Code section 21069; CEQA Guidelines section 15381). The San Diego Water Board has considered the Lead Agency's IS/MND and finds that the Project as proposed will have a significant effect on resources within the San Diego Water Board's purview.
- C. The San Diego Water Board has required mitigation measures as a condition of this Certification to avoid or reduce the environmental effects of the Project to resources within the Board's purview to a less than significant level.

- D. The Lead Agency has adopted a mitigation monitoring and reporting program pursuant to Public Resources Code section 21081.6 and CEQA Guidelines section 15097 to ensure that mitigation measures and revisions to the Project identified in the IS/MND are implemented. The Mitigation Monitoring and Reporting Program (MMRP) is included and incorporated by reference in Attachment 5 to this Certification. The Applicant shall implement the Lead Agency's MMRP described in the IS/MND, as it pertains to resources within the San Diego Water Board's purview. The San Diego Water Board has imposed additional MMRP requirements as specified in sections V and VI of this Certification.
- E. As a Responsible Agency under CEQA, the San Diego Water Board will file a Notice of Determination in accordance with CEQA Guidelines section 15096 subdivision (i).

#### IX. SAN DIEGO WATER BOARD CONTACT PERSON

Darren Bradford, Environmental Scientist

Telephone: (619) 521-3356

Email: darren.bradford@waterboards.ca.gov

#### X. WATER QUALITY CERTIFICATION

I hereby certify that the proposed discharge from the Linfield Village Senior Living Community (Certification No. R9-2019-0115) will comply with the applicable provisions of sections 301 ("Effluent Limitations"), 302 ("Water Quality Related Effluent Limitations"), 303 ("Water Quality Standards and Implementation Plans"), 306 ("National Standards of Performance"), and 307 ("Toxic and Pretreatment Effluent Standards") of the Clean Water Act. This discharge is also regulated under State Water Board Order No. 2003-0017-DWQ, "Statewide General Waste Discharge Requirements for Dredged or Fill Discharges that have Received State Water Quality Certification (General WDRs)," which requires compliance with all conditions of this Water Quality Certification. Please note that enrollment under Order No. 2003-017-DWQ is conditional and, should new information come to our attention that indicates a water quality problem, the San Diego Water Board may issue individual waste discharge requirements at that time.

Except insofar as may be modified by any preceding conditions, all Certification actions are contingent on (a) the discharge being limited to, and all proposed mitigation being completed in strict compliance with, the applicants' Project description and/or the description in this Certification, and (b) compliance with all applicable requirements of the Basin Plan.

I, David W. Gibson, Executive Officer, do hereby certify the forgoing is a full, true, and correct copy of Certification No. R9-2019-0115 issued on April 17, 2019.

DAVID W. GIBSON

**Executive Officer** 

San Diego Water Board

James Le. Sm Hh, AEO

#### **ATTACHMENT 1**

#### **DEFINITIONS**

**Activity** - when used in reference to a permit means any action, undertaking, or project including, but not limited to, construction, operation, maintenance, repair, modification, and restoration which may result in any discharge to waters of the state.

**Buffer** - means an upland, wetland, and/or riparian area that protects and/or enhances aquatic resource functions associated with wetlands, rivers, streams, lakes, marine, and estuarine systems from disturbances associated with adjacent land uses.

California Rapid Assessment Method (CRAM) - is a wetland assessment method intended to provide a rapid, scientifically-defensible and repeatable assessment methodology to monitor status and trends in the conditions of wetlands for applications throughout the state. It can also be used to assess the performance of compensatory mitigation projects and restoration projects. CRAM provides an assessment of overall ecological condition in terms of four attributes: landscape context and buffer, hydrology, physical structure and biotic structure. CRAM also includes an assessment of key stressors that may be affecting wetland condition and a "field to PC" data management tool (eCRAM) to ensure consistency and quality of data produced with the method.

**Compensatory Mitigation Project** - means compensatory mitigation implemented by the Applicant as a requirement of this Certification (i.e., applicant -responsible mitigation), or by a mitigation bank or an in-lieu fee program.

**Discharge of dredged material** – means any addition of dredged material into, including redeposit of dredged material other than incidental fallback within, the waters of the United States and/or State.

**Discharge of fill material** – means the addition of fill material into waters of the United States and/or State.

**Dredged material** – means material that is excavated or dredged from waters of the United States and/or State.

**Ecological Success Performance Standards** – means observable or measurable physical (including hydrological), chemical, and/or biological attributes that are used to determine if a compensatory mitigation project meets its objectives.

**Enhancement** – means the manipulation of the physical, chemical, or biological characteristics of an aquatic resource to improve a specific aquatic resource function(s). Enhancement results in the gain of selected aquatic resource function(s), but may also lead to a decline in other aquatic resource function(s). Enhancement does not result in a gain in aquatic resource area.

**Establishment** – means the manipulation of the physical, chemical, or biological characteristics present to develop an aquatic resource that did not previously exist. Creation results in a gain in aquatic resource area.

**Fill material** – means any material used for the primary purpose of replacing an aquatic area with dry land or of changing the bottom elevation of a water body.

**Isolated wetland** – means a wetland with no surface water connection to other aquatic resources.

**Mitigation Bank** – means a site, or suite of sites, where resources (e.g., wetlands, streams, riparian areas) are restored, established, enhanced, and/or preserved for the purpose of providing mitigation for impacts authorized by this Certification.

**Preservation** - means the removal of a threat to, or preventing the decline of, aquatic resources by an action in or near those aquatic resources. This term includes activities commonly associated with the protection and maintenance of aquatic resources through the implementation of appropriate legal and physical mechanisms. Preservation does not result in a gain of aquatic resource area or functions.

**Re-establishment** - means the manipulation of the physical, chemical, or biological characteristics of a site with the goal of returning natural/ historic functions to a former aquatic resource. Re-establishment results in rebuilding a former aquatic resource and results in a gain in aquatic resource area and functions.

**Rehabilitation** - means the manipulation of the physical, chemical, or biological characteristics of a site with the goal of repairing natural/ historic functions to a degraded aquatic resource. Rehabilitation results in a gain in aquatic resource function, but does not result in a gain in aquatic resource area.

**Restoration** - means the manipulation of the physical, chemical, or biological characteristics of a site with the goal of returning natural/historic functions to a former or degraded aquatic resource. For the purpose of tracking net gains in aquatic resource area, restoration is divided into two categories: re-establishment and rehabilitation.

**Start of Project Construction** - For the purpose of this Certification, "start of Project construction" means to engage in a program of on-site construction, including site clearing, grading, dredging, landfilling, changing equipment, substituting equipment, or even moving the location of equipment specifically designed for a stationary source in preparation for the fabrication, erection or installation of the building components of the stationary source within waters of the United States and/or State.

**Uplands** - means non-wetland areas that lack any field-based indicators of wetlands or other aquatic conditions. Uplands are generally well-drained and occur above (i.e., up-slope) from nearby aquatic areas. Wetlands can, however, be entirely surrounded by uplands. For example, some natural seeps and constructed stock ponds lack aboveground hydrological connection to other aquatic areas. In the watershed context, uplands comprise the landscape matrix in which aquatic areas form. They are the primary sources of sediment, surface runoff, and associated chemicals that are deposited in aquatic areas or transported through them.

Water quality objectives and other appropriate requirements of state law – means the water quality objectives and beneficial uses as specified in the appropriate water quality control plan(s); the applicable provisions of sections 301, 302, 303, 306, and 307 of the Clean Water Act; and any other appropriate requirement of state law.

Generations Construction LLC Linfield Village Senior Living Community Certification No. R9-2019-0115

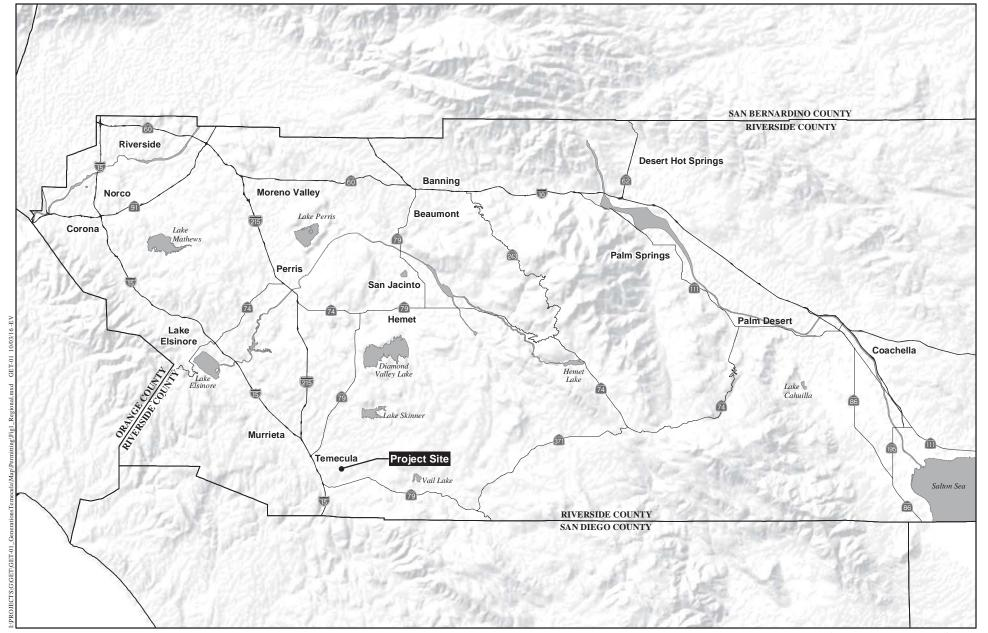
### **ATTACHMENT 2 PROJECT LOCATION MAPS**

Figure 1 – Regional Location

Figure 2 – Project Vicinity (Aerial Photograph)

Figure 3 – Project Location (USGS Topography)
Figure 4 – Site Plan

Figure 6 – Watershed Map



### **Regional Location**

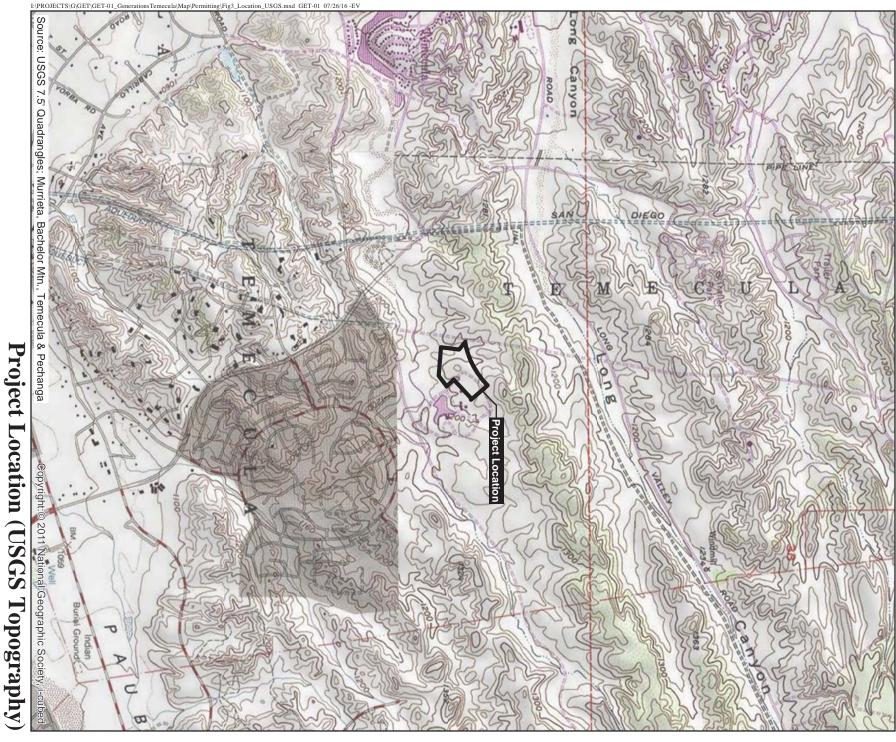
LINFIELD VILLAGE SENIOR LIVING COMMUNITY








LINFIELD VILLAGE SENIOR LIVING COMMUNITY



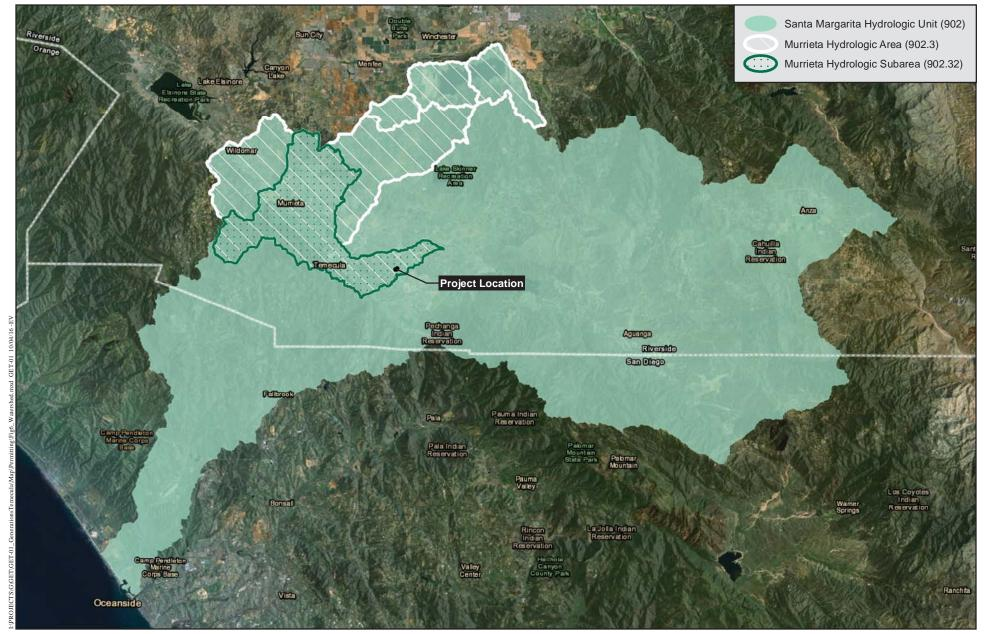


LINFIELD VILLAGE SENIOR LIVING COMMUNITY

Figure 3



LINFIELD VILLAGE SENIOR HOUSING DEVELOPMENT PROJECT



### Watershed Map

LINFIELD VILLAGE SENIOR LIVING COMMUNITY



Generations Construction LLC Linfield Village Senior Living Community Certification No. R9-2019-0115

# ATTACHMENT 3 PROJECT SITE PLANS

Drawing No. A1.1 – Overall Site Plan Sheet 1 of 1 – Preliminary Water Quality Management Plan (WQMP) Exhibit


OVERALL SITE PLAN

-|-

APN:#955-020-018

Hebatical Nov

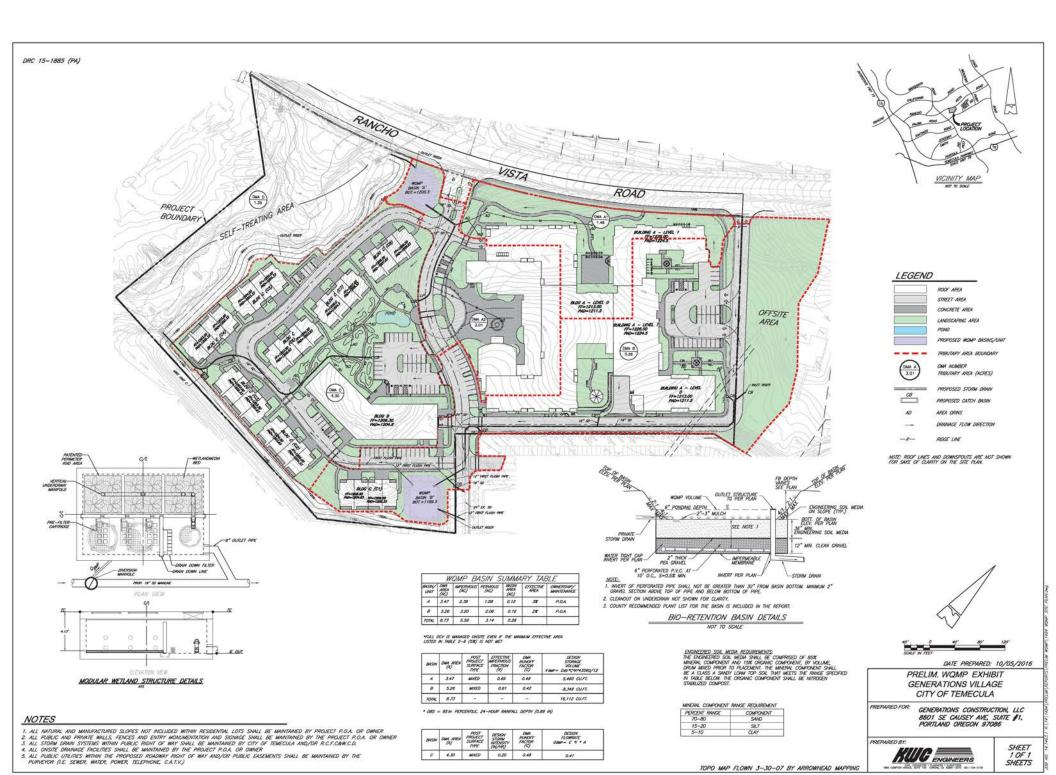
# 31 625 RANCHO VISTA ROAD PPN: 955-020-018



3 ENERATIONS
AM11.Y OF COMPANIES
brelegenst Controlles Mangement
601 SE Cassey Avenue | Porland, OR 97086 Tel.: (503) 652-0750 Fex: (503) 786-6451 LINFIELD VILLAGE SENIOR LIVING COMMUNITY SITE

	Q 7 108		ļ		J.					3/3/3/3/3/3/3/3/3/3/3/3/3/3/3/3/3/3/3/	. I i i i i	ļ	7 3
	PA-02-0245 PADRIAN	DIDENT LIVING TO LIVING PT CARE	SF CROSS	15,376 SP 15,276 SP 15,276 SP 15,284 SP 16,284	23 23 26.296 5F(34%)	166,855 SF(25K) 172,278 SF(27K)	208.348 SP(54%)		66 6 6 6 6 6 6 6 6 6 6 6 6 6 6 6 6 6 6	Z 2 2 2 2 2 2 2 2 2 2 2 2 2 2 2 2 2 2 2	22 22 24 24 24 24 24 24 24 24 24 24 24 2	2,002.5 yr 4,779 gr 4,779 gr 6,730 gr 6,200 gr 6,200 gr 6,200 gr 6,200 gr 6,200 gr 6,200 gr 6,200 gr 7,000 gr 7	9,871 SF 6,303 SF 6,224 SF 222 SF 222 SF 223 SF 224 SF CON(1829)
NFO	ANN 4050-000 PANES. "C" OF LLA NO. PROPOSE. "C" OF LLA NO. PRANACO DOVIDORA (PR) PANES. PROPOSE PANES. PAN	2 8	R-2, R-21, S-2, A 10.56 ACRES = 678,685 14.50 ACRES = 633,788	OPPLE, VIALITY NO. LIVENG, CORE NO. LIVENG, CORE NO. LIVENG ASSESSIATO, LIVENG NO. LIVENG	0.72 BASES ON NET ACRES 0.77 BASES ON NET ACRES PREACE): 594CE 6	103,929 SF 68,349 SF	13,086 st	TOPES TOPE TOPE TOPE TOPE TOPE TOPE TOPE TOPE	(4 ) (4 ) (4 ) (4 ) (4 ) (4 ) (4 ) (4 )	200 500 445 772 777	2000 2000 2000 2000 2000 2000 2000 200	MACONES, CECES 4, MACONES, PUTMA, CEC. 4, MACONES, PUT	MCDOWEL, Introd. 6, 100-100-100-100-100-100-100-100-100-100
PROJECT	PARCIC, NO: LIGAL OESCRETOR ZURNO: ZUNNO: PLAN: DOSTING USE:	PROPOSED USE	COCUPANCY. SITE AREA	BILLIONS AREX. BLDC A1 BLDC A2 BLDC A2 BLDC A3 BLDC A4 BLDC A4 BLDC A4 BLDC A6 BLDC A6 BLDC CACCESSORY TOTAL	FLOOR AREA ANDS. LOT CONTRACE (OF NET A TETAL NATURAL OFFEN	TOTAL BUILDING FOOT PARKAG/ROADS SOCIALIES/PATHS TOTAL HANDSCAPE	UNDSCHALL/WOME BIOSHALL/WOME TOTAL UNIDSCHE TOTAL NET SITL AREA BRINGHAL APPOINT	8.00 A1 8.00 A2 8.00 A	7	AGESTICA LINKS STUDIO A STUDIO C UNIT 34 (180) UNIT 18 (180)	MENDER CARE FRENCESHP UNIT FRANCE LINT SURFORM, NC TOTAL, SENIOR LINNO	PHIVATE OFFICE SAGE.  MACERICAL LANS PRIVATE HATCO, BY SHEDD PARTING, BY SHEDD PARTING, BY ALTON COLPENS PARTING, BY OFFICE SAGE (OFFICE SAGE) COLTISON SAGE CUITOON SAGE COLTISON SAGE COLTISON SAGE COLTISON SAGE COLTISON	ASSETTED LIMBS PRIVATE PARDS, I ASSETTED LIMMS FOUNDED FOR STREET AUNTED OF ASSETTED LIMMS OUTDOOR SPINGE MANUSTICAGE - 4.7
	8 22 4	8 8	1000	SFR SP-3 (LM)	7	1	141		WACANT FOOT PEOST	MY	1/12	5/7"	





Generations Construction LLC Linfield Village Senior Living Community Certification No. R9-2019-0115

# ATTACHMENT 4 IMPACT FIGURES

Figure 10 – Impact and Avoidance Areas Figure 11 – Potential Waters of the U.S./State and Impacts



**Impact and Avoidance Areas** 

LINFIELD VILLAGE SENIOR HOUSING DEVELOPMENT PROJECT



**Potential Waters of the U.S./State and Impacts** 

LINFIELD VILLAGE SENIOR LIVING COMMUNITY

HELIX
Environmental Planning

0 120
Feet

Generations Construction LLC Linfield Village Senior Living Community Certification No. R9-2019-0115

## ATTACHMENT 5 CEQA MITIGATION MONITORING AND REPORTING PROGRAM

### Mitigation Monitoring and Reporting Program Matrix City of Temecula Linfield Village Senior Housing Development Project

SOURCE	MITIGATION MEASURE	TIMING	MONITORING	DATE COMPLETED	SIGNATURE
Section 3.3, Impact 3.3 (b), (c), and (d).	Air Quality Mitigation Measure (AQ-1)  Prior to issuance of any Grading Permit, the City Engineer shall confirm that the Grading Plan and project specifications stipulate that, in compliance with SCAQMD Rule 403, excessive fugitive dust emissions shall be controlled by regular watering or other dust prevention measures, as specified in the SCAQMD's Rules and Regulations. In addition, SCAQMD Rule 402 requires implementation of dust suppression techniques to prevent fugitive dust from creating a nuisance off-site. Implementation of the following measures would reduce short-term fugitive dust impacts on nearby sensitive receptors:  Pave or apply water every three hours during daily construction activities or apply non-toxic soil stabilizers on all unpaved access roads, parking areas, and staging areas. More frequent watering shall occur if dust is observed migrating from the site during site disturbance;  Any on-site stockpiles of debris, dirt, or other dusty material shall be enclosed, covered, or watered twice daily, or non-toxic soil binders shall be applied;  All grading and excavation operations shall be suspended when wind speeds exceed 25 miles per hour;  Disturbed areas shall be replaced with ground cover or paved immediately after construction is completed in the affected area;  Track-out devices such as gravel bed track-out aprons (3 inches deep, 25 feet long, 12 feet wide per lane and edged by rock berm or row of stakes) shall be installed to reduce mud/dirt track-out from unpaved truck exit routes. Alternatively, a wheel washer shall be used at truck exit routes;  On-site vehicle speed shall be limited to 15 miles per hour;  All material transported off-site shall be either sufficiently watered or securely covered to prevent excessive amounts of dust prior to departing the job site; and  Trucks associated with soil-hauling activities shall avoid residential streets and utilize City-designated truck routes to the extent feasible.	Prior to Grading Permit Issuance	City of Temecula Public Works Department		

2|Page May 2017

SOURCE	MITIGATION MEASURE	TIMING	MONITORING	DATE COMPLETED	SIGNATURE
Section 3.4, Impact 3.4 (a) and 3.4 (f), and Section 3.10, Impact 3.10 (c)	Biological Resources Mitigation Measure (BIO-1)  Construction should occur outside of the avian breeding season (generally January 1 – August 30). If construction must occur during the avian breeding season, a qualified biologist shall conduct a preconstruction nesting bird clearance survey in all work areas and all areas within 500 feet of the general construction zone. This shall occur no more than one week prior to construction. Active nests shall be given an avoidance buffer, typically 300 feet for non-listed, non-raptor species, and 500 feet for listed and raptor species. This buffer shall remain in place until the young fledge or the nest otherwise becomes inactive, and may be reduced with approval from with US Fish and Wildlife Service and/or California Department of Fish and Wildlife.	Prior to initiation of construction activities	City of Temecula Community Development /Public Works Departments		
Section 3.4, Impact 3.4 (a) and 3.4 (f), and Section 3.10, Impact 3.10 (c)	Biological Resources Mitigation Measure (BIO-2)  If nesting birds are present, a 300-500 foot buffer (raptors and birds of prey require a 500 foot buffer; other birds require a 300 foot buffer) shall be set up around the active nest. The buffer is a no-work zone and construction activities may not resume until the nest is no longer active (i.e. avian species are no longer showing nesting behavior, young have fledged). To determine when nesting behaviors are finished, a qualified biologist shall monitor the nest weekly until the young have fledged the area and the nest is no longer active.	Prior to initiation of construction activities	City of Temecula Community Development /Public Works Departments		
Section 3.4, Impact 3.4 (a) and 3.4 (f), and Section 3.10, Impact 3.10 (c)	Biological Resources Mitigation Measure (BIO-3)  No more than 30 days prior to any ground-disturbing construction activities on the Project site, a qualified biologist shall conduct a preconstruction clearance survey for burrowing owls and present the written results of the survey to the City. The survey shall be completed in areas of suitable habitat on and within 250 feet of the Project site.	Within 30 days prior to any ground-disturbing construction activities	City of Temecula Community Development Department		
Section 3.4, Impact 3.4 (b) and 3.4 (c), and Section 3.9, Impact 3.9 (d)	Biological Resources Mitigation Measure (BIO-4)  Prior to issuance of a grading permit, the Project Applicant shall gain approval of a Clean Water Act Section 404 permit from the Army Corps of Engineers, a Clean Water Act Section 401 Water Quality Certification from the San Diego Regional Quality Control Board, and a Section 1602 Streambed Alteration Agreement from the California Department of Fish and Wildlife for Project impacts to 0.2 acre of USACOE/RWQCB jurisdictional waters and 0.19 acre of impacts to CDFW associated riparian habitat resulting with expansion of Rancho Vista Road.	Prior to Grading Permit Issuance	City of Temecula Public Works Department		
Section 3.4, Impact 3.4 (b) and 3.4 (c), and Section 3.9, Impact 3.9 (d)	Biological Resources Mitigation Measure (BIO-5)  Prior to issuance of a grading permit, and separate from any permitting requirements of the affected wildlife agencies, the Project Applicant shall prepare a Determination of Biologically Equivalent or Superior Preservation (DBESP) analysis, pursuant to the requirements of Section 6.1.2 of the under the Western Riverside County Multiple Species Habitat Conservation Plan (MSHCP). The DBESP shall be submitted to and approved by the appropriate Wildlife Agencies prior to any Project-related ground-disturbing activities.	Prior to Grading Permit Issuance	City of Temecula Community Development / Public Works Departments		

3 | Page May 2017

SOURCE	MITIGATION MEASURE	TIMING	MONITORING	DATE COMPLETED	SIGNATURE
Section 3.5, Impact 3.5 (b)	Cultural Resources Mitigation Measure (CUL-1)  An archaeological monitor shall be present during any earthmoving activities associated with the Project. The monitor shall work under the direct supervision of a cultural resource professional who meets the Secretary of Interior's Professional Qualification Standards for archaeology. In the event an archaeological resource is uncovered, the monitor shall be empowered to temporarily halt or redirect construction for work in the vicinity of any find until the Project archaeologist can evaluate it. In the event of a relevant find, salvage excavation and reporting will be required. Grading or further ground disturbance shall not resume within the area of the discovery until an agreement has been reached by the developer, the archaeologist, and the Planning Director. Any recovered archaeological resources shall be processed and curated according to current professional repository standards as appropriate. The collections and associated records shall be donated to an appropriate curation facility, or, the artifacts may be delivered to the appropriate Native American Tribe(s) if that is recommended by the City. A final report containing the significance and treatment findings shall be prepared by the archaeologist and submitted to the City, if required.	During Earthmoving Activities	City of Temecula Community Development Department		
Section 3.5, Impact 3.5 (c)	Cultural Resources Mitigation Measure (CUL-2)  A paleontological monitor shall be present during any earthmoving activities associated with the Project. The monitor shall work under the direct supervision of a paleontological resource professional who meets the minimum qualifications for a vertebrate paleontologist as described in the Standard Procedures for the Assessment and Mitigation of Adverse Impacts to Paleontological Resources by the Society of Vertebrate Paleontology (2010). In the event a paleontological resource is uncovered, the monitor shall be empowered to temporarily halt or redirect construction for work in the vicinity of any find until the Project paleontologist can evaluate it. In the event of a relevant find, salvage excavation and reporting will be required. Grading or further ground disturbance shall not resume within the area of the discovery until an agreement has been reached by the developer, the paleontologist, and the Planning Director. Any recovered paleontological resources shall be processed and curated according to current professional repository standards as appropriate. The collections and associated records shall be donated to an appropriate curation facility, or, the artifacts may be delivered to the appropriate Native American Tribe(s) if that is recommended by the City. A final report containing the significance and treatment findings shall be prepared by the paleontologist and submitted to the City, if required.	During Earthmoving Activities	City of Temecula Community Development /Public Works Departments		
Section 3.5, Impact 3.5 (d)	Cultural Resources Mitigation Measure (CUL-3)  Consistent with State CEQA Guidelines, Section 15064.5, Subdivision (e), in the event of an accidental discovery or recognition of any human remains, the County Coroner shall be notified and construction activities at the affected work site shall be halted. If the remains are found to be Native American, the Native American Heritage Commission (NAHC) shall be notified within 24 hours by the County Coroner. The NAHC must immediately notify the Most Likely Descendent(s) under Public Resources Code §5097.98 and the descendants must make	During Project Construction	City of Temecula Community Development /Public Works Departments		

4 | Page May 2017

SOURCE	MITIGATION MEASURE	TIMING	MONITORING	DATE COMPLETED	SIGNATURE
	recommendations or preference for treatment within 48 hours of being granted access to the site. Guidelines of the NAHC shall be adhered to in the treatment and disposition of the remains in accordance with the provisions of Health and Safety Code §7050.5 and Public Resources Code §5097.98.				
Section 3.6, Impact 3.6 (b) and Section 3.9, Impact 3.9 (a)	Geology and Soils Mitigation Measure (GEO-1)  In accordance with the National Pollutant Discharge Elimination System requirements, the Project Applicant would prepare a Stormwater Pollution Prevention Plan (SWPPP) for approval by the City prior to grading activities. The SWPPP will include relevant Best Management Practices (BMPs) in order to minimize soil erosion and water quality impacts during Project construction.	During Project Construction	City of Temecula Public Works Department		
Section 3.8, Impact 3.8 (d)	Hazards and Hazardous Materials Mitigation Measure (HAZ-1)  The Project Applicant shall retain the services of a Registered Professional Engineer or Geologist, with experience in remedial investigation, available for consultation during soil excavation and grading activities. The Registered Professional Engineer or Geologist shall be given full authority to oversee any earthmoving activities to determine if disturbed soils are contaminated.	During Project Construction	City of Temecula Community Development / Public Works Departments		
Section 3.8, Impact 3.8 (d)	Hazards and Hazardous Materials Mitigation Measure (HAZ-2)  If potentially contaminated soil is unearthed during site disturbance activities, the Registered Professional Engineer or Geologist shall inspect the identified area and determine the need for sampling to confirm the nature and extent of contamination. Depending on the nature and extent of contamination, the Registered Professional Engineer or Geologist shall have the authority to temporarily suspend construction activity at that location for the protection of workers or the public. If the Registered Professional Engineer or Geologist determines that significant remediation is necessary, the Project Applicant shall contact representatives of the San Diego Regional Water Quality Control Board, Department of Toxic Substances Control, and other local agencies, if applicable, for guidance and possible oversight. The applicant will be required to implement all requirements identified by San Diego Regional Water Quality Control Board and Department of Toxic Substances Control.	During Project Construction	City of Temecula Public Works Department		
Section 3.12, Impact 3.12 (a), 3.12 (c), and 3.12 (d)	Noise Mitigation Measure (NOI-1)  Prior to Grading Permit issuance, the Applicant shall demonstrate, to the satisfaction of the Director of Community Development that the Project complies with the following:  Construction contracts specify that all construction equipment, fixed or mobile, shall be equipped with properly operating and maintained mufflers and other state required noise attenuation devices.  Property owners and occupants located within 200 feet of the Project boundary shall be sent a notice, at least 15 days prior to commencement of construction of each phase, regarding the construction schedule of the proposed Project. A sign, legible at a distance of 50 feet shall also be	Prior to Grading Permit Issuance	City of Temecula Community Development Department		

SOURCE	MITIGATION MEASURE	TIMING	MONITORING	DATE COMPLETED	SIGNATURE
	posted at the Project construction site. All notices and signs shall be reviewed and approved by the City of Temecula Planning Department, prior to mailing or posting and shall indicate the dates and duration of construction activities, as well as provide a contact name and a telephone number where residents can inquire about the construction process and register complaints.				
	<ul> <li>Construction haul routes shall be designed to avoid noise sensitive uses (e.g., residences, convalescent homes, etc.), to the extent feasible.</li> </ul>				
	<ul> <li>During construction, stationary construction equipment shall be placed such that emitted noise is directed away from sensitive noise receivers.</li> </ul>				
	<ul> <li>Construction activities shall not take place outside of the allowable hours specified by the City's Municipal Code Section 9.20.060(D) (7:00 a.m. and 6:30 p.m. Monday through Saturday; construction activities are not permitted on Sundays or national holidays).</li> </ul>				
	<ul> <li>Construction haul routes shall be designed to avoid noise sensitive uses (e.g., residences, convalescent homes, schools, churches, etc.), to the extent feasible.</li> </ul>				
	During construction, stationary construction equipment shall be placed such that emitted noise is directed away from sensitive noise receptors.				

|Page May 2017