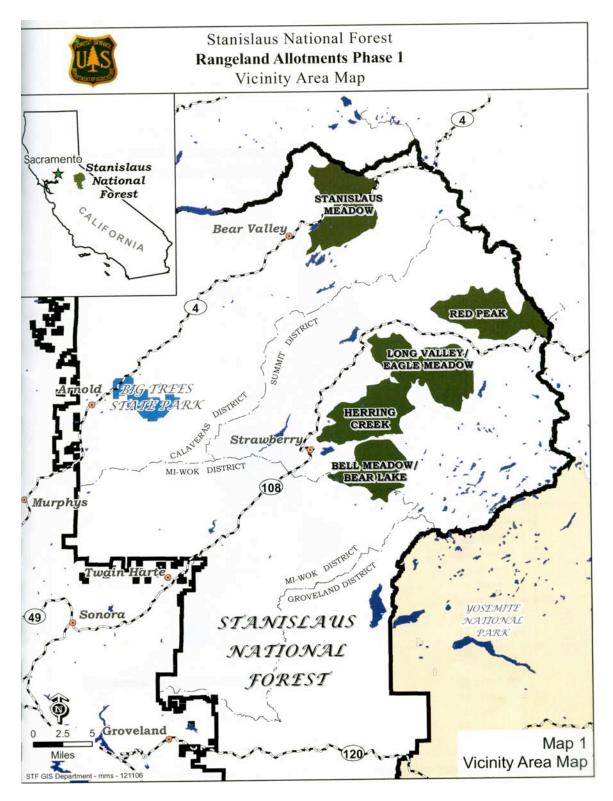
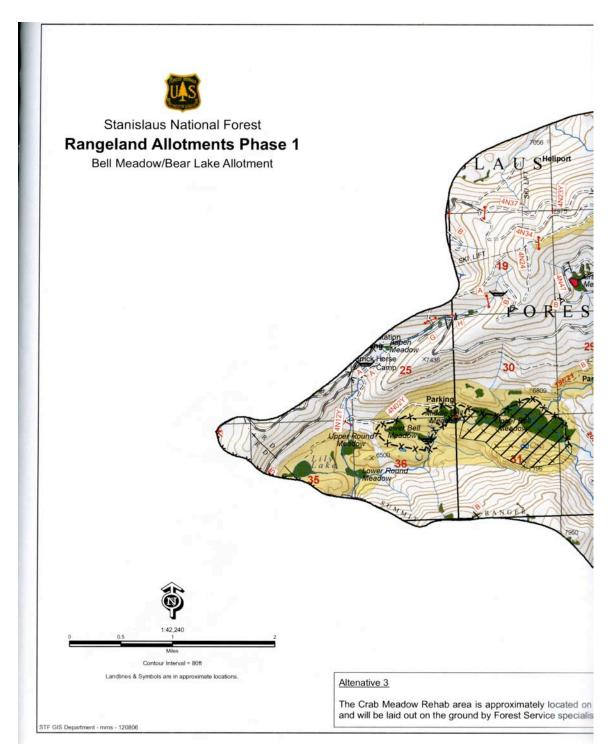
## Appendix 7 **1. Vicinity Area Map**<sup>7</sup>



2. LRM – map of the sample site associated with Lower Round Meadow (image from Google Earth)



## **3.** Map of the Bell Meadow/Bear Lake Allotment showing where Lower Round Meadow is located within the allotment<sup>7</sup>

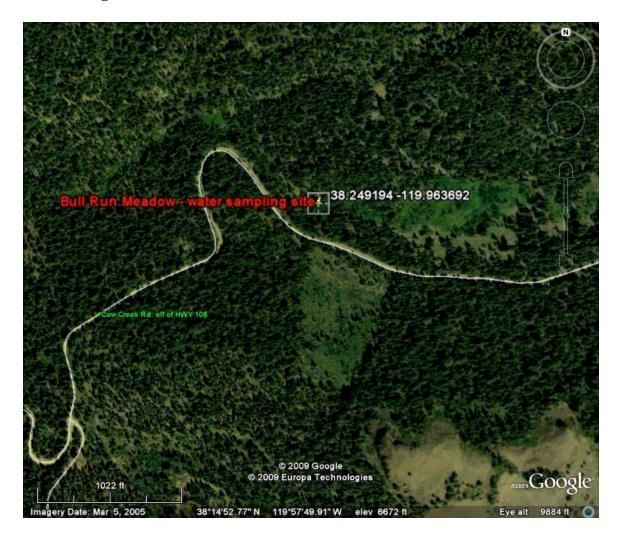


Legal Description for the Lower Round Meadow water sample site: LRM – T3N R17E Sec 36 NW  $^{1}\!\!/_{4}$  of the SW  $^{1}\!\!/_{4}$ 

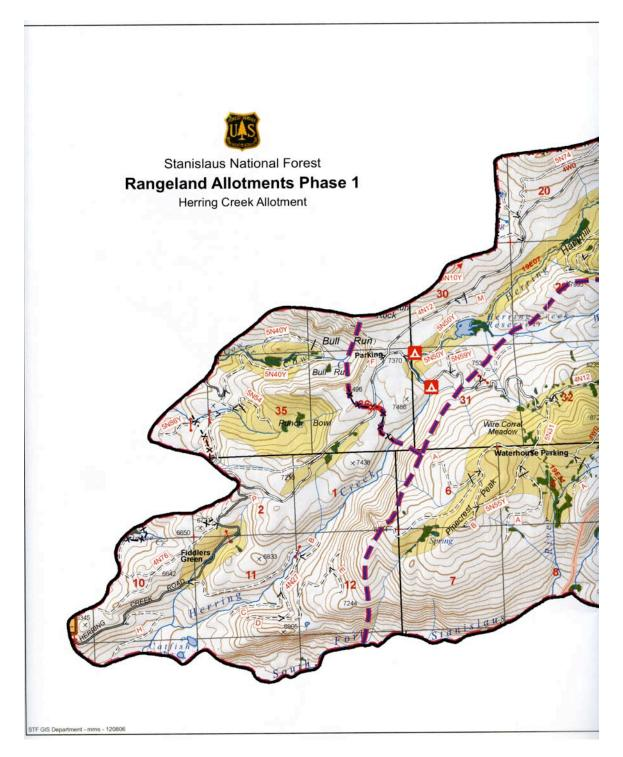
4. UFG – map of the sample site associated with Upper Fiddlers Green Meadow (image from Google Earth)



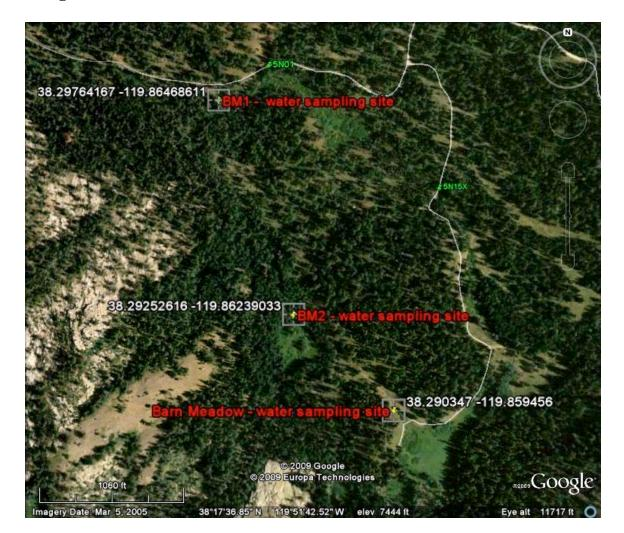
**5.** BR – map of sample site associated with Bull Run Meadow (image from Google Earth)



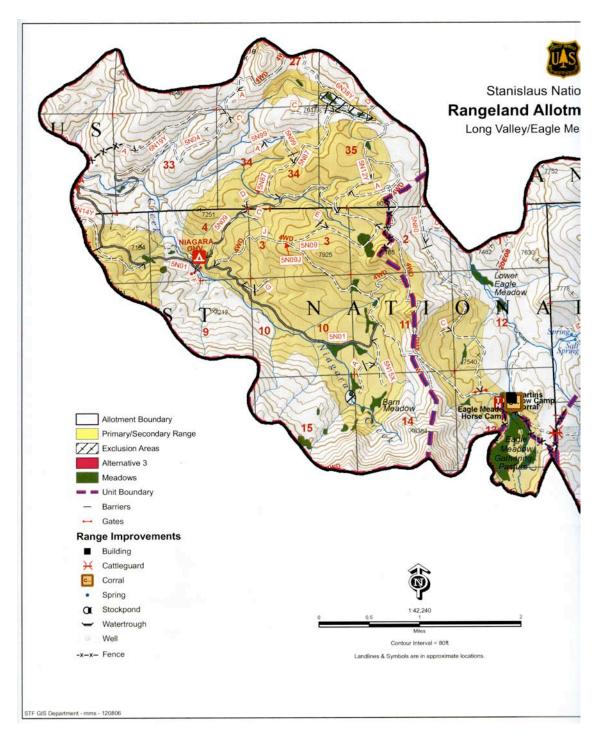
## 6. Map of the Herring Creek Allotment showing where Bull Run and Upper Fiddlers Green Meadows are located within the allotment<sup>7</sup>



Legal Description for the Bull Run and Upper Fiddlers Green water sampling sites: BR- T5N R18E Sec 35 NW  $\frac{1}{4}$  of the NE  $\frac{1}{4}$ UFG - T4N R18E Sec 11 NE  $\frac{1}{4}$  of the NW  $\frac{1}{4}$  7. BM – map of sample site associated with Barn Meadow (image from Google Earth)



## 8. Partial Map of the Long Valley/Eagle Meadow Allotment showing where Barn Meadow is located within the allotment<sup>7</sup>



Legal Description for the Barn Meadow water sampling sites: BM – T5N R18E Sec 14 SW  $\frac{1}{4}$  of the NW  $\frac{1}{4}$ BM1 – T5N R18E Sec 15 NE  $\frac{1}{4}$  of the NE  $\frac{1}{4}$ 

BM2 – T5N R18E Sec 10 NW  $^{1}\!\!/_{4}$  of the SE  $^{1}\!\!/_{4}$ 

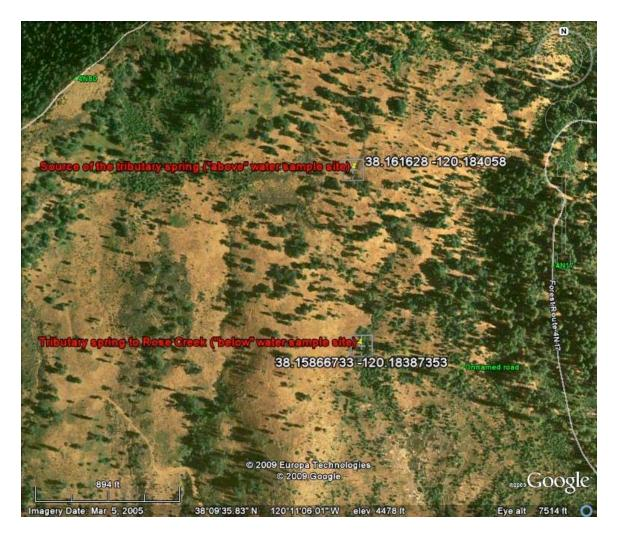


9. RC – map of the Rose Creek sample site (image from Google Earth)

Legal Description for the Rose Creek water sample site:

RC-T3N R16E Sec 3 NE  $^{1}\!\!/_{4}$  of the SE 1/4

**10.** Map of the tributary spring to Rose Creek "above" / "below" sample sites (image from Google Earth)



Legal Description for the tributary spring to Rose Creek "above"/ "below" sample sites:

TRC "above" – T4N R16E Sec 35 NE  $\frac{1}{4}$  of the NW  $\frac{1}{4}$ TRC "below" – T4N R16E Sec 35 SE  $\frac{1}{4}$  of the NW  $\frac{1}{4}$  **11.** BoM – map of the sample site associated with Bourland Meadow (image from Google Earth)



Legal Description for the Bourland Meadow water sample site:

BoM – T3N R19E Sec 17 SE  $^{1}\!\!/_{4}$  of the SW  $^{1}\!\!/_{4}$