

Northern Pike (Esox lucius)

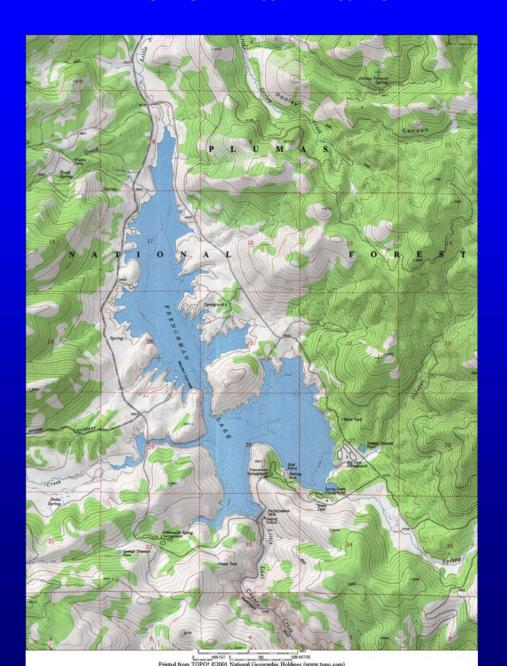




Native to:

northern Eurasia (Russia, Ukraine, and most of Europe) northern North America (northeastern United States, interior Canada, and interior Alaska)

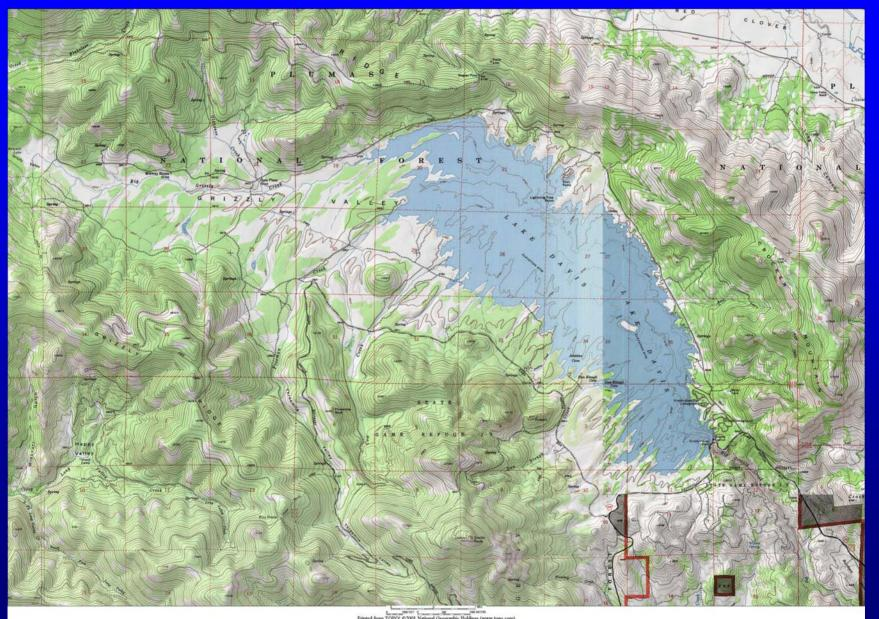
Frenchman Lake



Pike introductions in California

- 1988 Discovered in Frenchman Lake 🖰
 - 55,480 Acre feet
 - 1,580 Surface acres
 - Average depth 35 feet
 - Established reproducing population
 - 1991 chemical (rotenone) treatment
 - Treatment successful ©

Lake Davis



Pike introductions in California

- 1994 Discovered in Lake Davis 🖰
 - **84,000** Acre feet
 - 4,025 Surface acres
 - Average depth ~ 20 feet
 - Established reproducing population
 - Chemical (rotenone) treatment in October 1997

1997

Lake Davis was treated with rotenone to eradicate pike.



Pike introductions in California

- 1994 Discovered in Lake Davis 🕲
 - **84,000** Acre feet
 - 4,025 Surface acres
 - Average depth ~ 20 feet
 - Established reproducing population
 - Chemical (rotenone) treatment in October 1997
- 1999 Pike rediscovered in Lake Davis 🙈

2000 to present

Control and Containment Strategy

- Upstream and downstream barriers
- Pike removal
- Education and Enforcement
- Fish population monitoring



Barriers Upstream & Downstream

- To reduce spawning
- To contain in lake





To catch & remove pike

Electrofishing



Traps and Nets



To catch & remove more pike



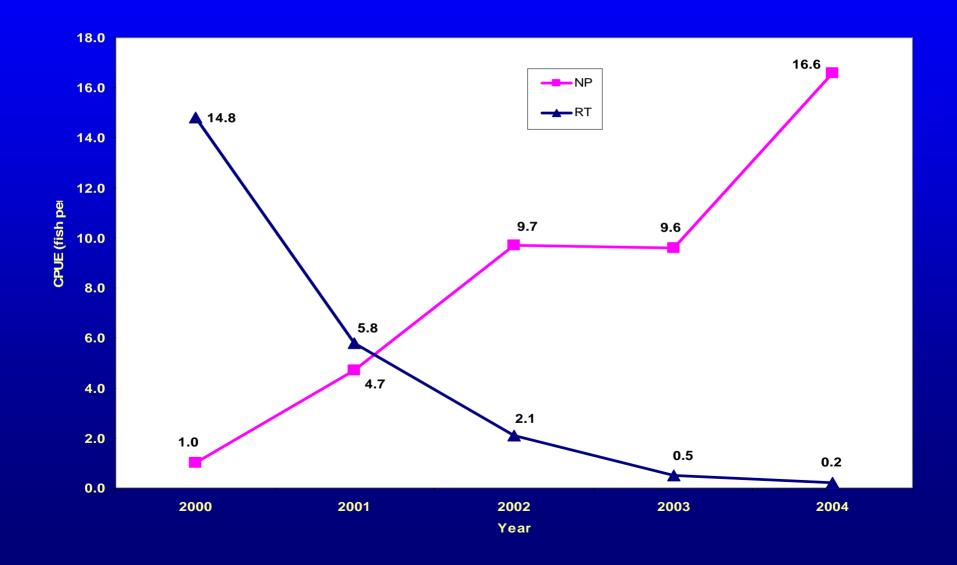


Detonation Cord

Cool but futile



Comparison of CPUE for Electrofishing for Northern Pike and Rainbow Trout



The proposed project:

- Draw lake down to 10,000-20,000 acre-feet
- Use liquid formulation of rotenone to treat the lake and its tributaries

Protocols

Lake

- > 20 coves along SouthWest shore identified for rich habitat
- > 10 coves randomly chosen
- > Vertical plankton net hauls at mouths of coves
- > Slack net benthic invertebrate samples in coves

Protocols

Lake

- Vertical plankton net hauls at mouths of coves
 - 3 samples per cove mouth
 - Depth ≥15 feet
 - 6 inch plankton net, 0.125 mm mesh
 - Net lowered to bottom, pulled to surface
 - Multiple pulls per sample, record pull numbers and depths

Protocols

Lake

- > Slack net benthic littoral invertebrate samples in coves
 - 3 randomly selected transects
 - Transects run perpendicular to shoreline
 - Transects run from 4 foot depth to shoreline
 - Slack net with 12 x 18 inch opening, 0.5 mm mesh
 - Starting at 4 foot depth, net gently bumped along bottom to shore

Sampling Dates	Time Relative to Treatment	Zooplankton Sampled?	Littoral Zone Sampled?
July 22-23, 1997	3 months prior	Yes	No
September 25-26, 1997	18 days prior	Yes	Yes
October 21-23, 1997	7 days post	Yes	Yes
July 28-30, 1998	9 months post	Yes	Yes
August 18, 1999	22 months post	Yes	Yes

Lake Davis Aquatic Invertebrates Study: 1997 Monitoring - Zooplankton

Sampling Date	Zooplankton/liter	Total Zooplankton Collected	Taxa Richness
July, 1997	10	116,482	9
September, 1997	7	131,639	7
October, 1997	<1	710	3
July, 1998	24	396,260	9
August, 1999	12	323,227	8

Lake Davis Aquatic Invertebrates Study: 1997 Monitoring - Macroinvertebrates

Mean Biological Metric Values (% Coef. Vari.)					
Metrics	Sept. 1997	Oct. 1997	July 1998	Aug. 1999	
Abundance	5,077 (61)	2,891 (64)	2,947 (68)	3,094 (41)	
Taxa Richness	19 (15)	16 (12)	26 (14)	21 (19)	
EPT Taxa	3.9 (27)	2.5 (35)	2.1 (42)	2.6 (32)	
EPT Index	26 (47)	23 (50)	4 (67)	52 (41)	
% Dominant Taxa	33 (24)	39 (23)	26 (32)	47 (38)	
Shannon Diversity	2.08 (10)	1.86 (11)	2.47 (10)	1.87 (23)	

Lake Davis Aquatic Invertebrates Study: 1997 Monitoring - Macroinvertebrates

Cumulative Number of Littoral Invertebrate Taxa

	Sept. 1997	Oct. 1997	July 1998	Aug. 1999
Cumulative Taxa (CT)	41	38	59	54
Coleoptera Taxa (Co)	2	1	12	9
Hemiptera Taxa (He)	4	1	6	5
CT minus Co and He	35	36	41	40

Lake Davis Aquatic Invertebrates Study: Drainage Inventory

2005/2006

Summer

Qualitative Multi-Habitat Inventory

Sweep Net Sampling (Adults)

Fall

Qualitative Multi-Habitat Inventory

Sweep Net Sampling (Adults)

Spring

Qualitative Multi-Habitat Inventory

Sweep Net Sampling (Adults)

Emergence Trapping/Malaise Traps (Run into Summer)



Revised Protocols for Sampling Algal, Invertebrate, and Fish Communities as Part of the National Water-Quality Assessment Program

Open-File Report 02-150



U.S. Department of the Interior U.S. Geological Survey

Lake Davis Aquatic Invertebrates Study: Drainage Inventory

Protocols

Field sampling – Qualitative Multi-Habitat Inventory

- > Performed by professional entomologist
- > Identify and sample all habitats available at site
- > D-ring kick net, 0.5 mm mesh
- ➤ Hand-pick organisms from substrate when necessary





Lake Davis Aquatic Invertebrates Study: Drainage Inventory

Protocols

Laboratory

- > Performed by professional entomologist
- > 2.5 hour sample pick
- > Identify all organisms to species when possible
- > Send un-identified organisms to appropriate expert
- > Archive all organisms

Sample Site Locations: Major Streams

- Headwaters
- Upstream of Gradient Break
- Downstream of Gradient Break
- Lower Reach

Sample Site Locations: Major Streams - Headwaters



Sample Site Locations: Major Streams – High Gradient



Sample Site Locations: Major Streams – Low Gradient



Sample Site Locations: Major Streams – Other Low Gradient



Sample Site Locations: Small Streams and Springs

- All small streams will be sampled when watered
 - At least one site per wetted stream
 - Multiple sites will be sampled across gradient breaks
- All spring sources will be sampled

Sample Site Locations: Small Streams and Springs



Sample Site Locations: Small Streams and Springs



2006/2007

Fall (Pre-Drawdown)

Stream Bioassessment - Aquatic Macro-invertebrate Sampling

Lake Monitoring - Littoral Benthic Sampling/Zooplankton Sampling

2007/2008

Fall (Pre-Treatment)

Stream Bioassessment - Aquatic Macro-invertebrate Sampling

Lake Monitoring - Littoral Benthic Sampling/Zooplankton Sampling

Fall (Post-Treatment)

Stream Bioassessment - Aquatic Macro-invertebrate Sampling

Lake Monitoring - Littoral Benthic Sampling/Zooplankton Sampling

Spring (Post-Treatment)

Stream Bioassessment - Aquatic Macro-invertebrate Sampling

Lake Monitoring - Littoral Benthic Sampling/Zooplankton Sampling

2008/2009

Fall (Post-Treatment, 1 Year After)

Stream Bioassessment - Aquatic Macro-invertebrate Sampling

Lake Monitoring - Littoral Benthic Sampling/Zooplankton Sampling

Protocols

Streams

California Stream Bioassessment Procedure (CSBP)

"... a standardized protocol for assessing biological and physical/habitat conditions of wadeable streams in California."

Lake

Protocols to be developed.

Lake Davis Aquatic Invertebrates Study: Drainage Inventory

Where are we now?

Summer sampling

- ≥ 23 sites sampled
- > Sample picking nearing completion

Fall sampling

> 27 sites sampled

Lake Davis Aquatic Invertebrates Study: Drainage Inventory – Site Locations



