California Regional Water Quality Control Board Los Angeles Region



Watershed Management Initiative Chapter December 2001

DISCLAIMER

This publication is a planning document produced by the staff of the California Regional Water Quality Control Board, Los Angeles Region. No policy or regulation is either expressed or intended.

TABLE OF CONTENTS

EXECUTIVE SUMMARY	Ι
SECTION 1. INTRODUCTION	<u> </u>
SECTION 2. ACTIVITIES ORGANIZED ON A WATERSHED BASIS	2-1
2.1 DOMINGUEZ CHANNEL AND LOS ANGELES/LONG BEACH HARBORS WMA	2.1-1
2.2 SANTA MONICA BAY WMA	2.2-1
2.3 LOS ANGELES RIVER WATERSHED	2.3-1
2.4 SAN GABRIEL RIVER WATERSHED	2.4-1
2.5 LOS CERRITOS CHANNEL AND ALAMITOS BAY WMA	2.5-1
2.6 THE CHANNEL ISLANDS WMA	2.6-1
2.7 VENTURA RIVER WATERSHED	2.7-1
2.8 MISCELLANEOUS VENTURA COASTAL WMA	2.8-1
2.9 SANTA CLARA RIVER WATERSHED	2.9-1
2.10 CALLEGUAS CREEK WATERSHED	<u>2.10-1</u>
SECTION 3. REGIONWIDE ACTIVITIES	<u> </u>
SECTION 4. APPENDICES	4-1

EXECUTIVE SUMMARY LOS ANGELES REGIONAL WATER QUALITY CONTROL BOARD WATERSHED MANAGEMENT INITIATIVE CHAPTER December 2001

<u>OVERVIEW</u>

Water resource protection efforts of the State Water Resources Control Board and the Regional Water Quality Control Boards are guided by a five year Strategic Plan (currently being updated). A key component of the Strategic Plan is to utilize a watershed management approach for water resources protection.

To protect water resources within a watershed context, a mix of point and nonpoint source discharges, ground and surface water interactions, and water quality/water quantity relationships must be considered. These complex relationships present considerable challenges to water resource protection programs. The State and Regional Boards are responding to these challenges within the context of our organization's Watershed Management Initiative (WMI). The WMI is designed to integrate various surface and ground water regulatory programs while promoting cooperative, collaborative efforts within a watershed. It is also designed to focus limited resources on key issues and use sound science.

Previously, State and Regional Board programs tended to be directed at site-specific problems. This approach was reasonably effective for controlling pollution from point sources. However, with diffuse nonpoint sources of pollutants, a new regulatory strategy was needed. The WMI uses a strategy to draw solutions from all interested parties within a watershed, and to more effectively coordinate and implement measures to control both point and nonpoint sources.

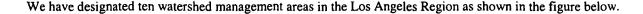
For the initial implementation of the WMI, during the late 1990s, each Regional Board identified the watersheds in their Region, prioritized water quality issues, and developed watershed management strategies. These strategies and the State Board's overall coordinating approach to WMI are contained in the *Integrated Plan for Implementation of the WMI* which is updated annually. In following years, the Regional Boards have continued to build upon their early efforts to utilize this approach. The full version of our WMI Chapter outlines our ongoing efforts to continue implementation of the WMI.

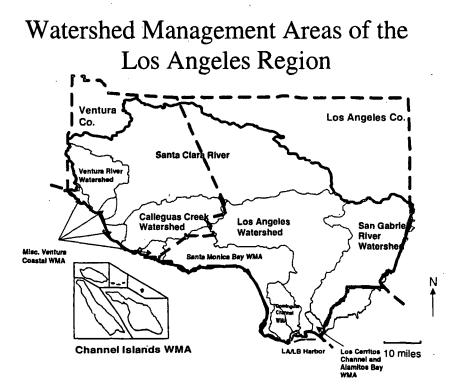
The Los Angeles Regional Board and Watershed Management

The Los Angeles Region has jurisdiction over all coastal drainages flowing to the Pacific Ocean between Rincon Point (on the coast in western Ventura County) and the eastern Los Angeles County line, as well as the drainages of five coastal islands (Anacapa, San Nicolas, Santa Barbara, Santa Catalina, and San Clemente). The Regional Board's jurisdiction also includes all coastal waters within three miles of the continental and island coastlines.

The Los Angeles Region is the State's most densely populated and industrialized region. Over 1,000 discharges of wastewater from point sources in this Region are regulated by the Los Angeles Regional Board. Over 700 of these point source discharges are discharged to surface waters, and are regulated under the National Pollutant Discharge Elimination System (NPDES). In addition, the Regional Board prescribes Waste Discharge Requirements (WDRs) for the remaining discharges, which are primarily to ground waters and landfills. However, the quality of many waters continue to be degraded from pollutants discharged from diffuse and diverse nonpoint sources. Future success in reducing pollutants from nonpoint sources and achieving additional reductions in pollutants from point sources requires a shift to a more geographically-targeted approach.

Our watershed management approach integrates activities across the Regional Board's many diverse programs, particularly permitting, planning, and other surface-water oriented programs which have tended to operate somewhat independent of each other. This approach enables us to better assess cumulative impacts of pollutants from all (point and nonpoint) sources, and more efficiently develop watershed-specific solutions that balance the environmental and economic impacts of our actions.





Initially, implementation of watershed management in the Los Angeles Region occurred in phases over a seven-year cycle for our pilot watersheds Ventura River and Calleguas Creek. We are now shifting to a five-year cycle to be in line with the standard permit life (of an NPDES permit) and to equalize workloads over the years. This shift in our watershed cycle is illustrated in the table on the next page. The majority of permit-related tasks such as permit renewals/revisions and regional monitoring program development as well as preparation of state of watershed reports, will occur during the first approximately twelve months of the watershed's five-year cycle. Much of the rest of the five-year cycle will be spent developing and implementing, with the input of stakeholders, measures for management of more complex pollutants from point and/or nonpoint sources. Many of the region's TMDLs will be implemented during the second cycle of permit renewals.

It should be pointed out that the involvement of stakeholders is critical to the success of watershed management; however, the process to involve stakeholders demands more of regulators in terms of public outreach, education, and consensus building.

ii

Dominguez Channel-LA/LB Harbor	FY 2002/03	
Santa Monica Bay	FY 2003/04	
Los Angeles River	FY 2004/05	
San Gabriel River	FY 2005/06	
Los Cerritos Channel		
Channel Islands		
Ventura River	FY 2006/07	
Misc. Ventura Coastal		
Santa Clara River		
Calleguas Creek		
Dominguez Channel-LA/LB Harbor	FY 2007/08	

Permit Timeline for Watershed Management Initiative

NPDES permits in the Los Angeles Region are organized and scheduled by watershed. This workload must be integrated with that required under backlog reduction efforts or other regulatory or legislative requirements. Preliminary "State of the Watershed Reports" are prepared by watershed "teams" composed of permit writers, planning, TMDL, and nonpoint source program personnel, and those involved with groundwater protection.

The Watershed Management Initiative Chapter

This document is the sixth iteration of what we call our "Chapter" which is our Region's chapter of the WMI document for the whole state. The participants in implementation of the WMI in California (the nine Regional Boards, State Board, and USEPA) were asked in 1996 to begin preparation of a document which identified priorities and resource needs, across programs, in a watershed context. The Chapter is currently used both as an outreach and as a planning tool to identify the Region's priorities over the upcoming two fiscal years (FYs) and where we should spend our baseline resources, as well as where we need additional resources. The Chapter is organized into sections including the Introduction, Watershed Sections, and Region-wide Section. Included in each Watershed Section is an overview of that watershed, a description of its water quality concerns and issues, past significant Regional Board activities in the watershed, current (funded) activities, near-term (usually unfunded) activities that would benefit the watershed, and activities which may happen on a longer time-scale (usually unfunded). The Region-wide Section includes a description of activities not easily associated with particular watersheds.

Programs and Funding Under WMI

Programs covered under WMI include core regulatory (e.g., NPDES), monitoring and assessment, basin planning and water quality standards, watershed management, wetlands, TMDLs, 401 certifications, groundwater (as appropriate), and nonpoint source management activities (many of these programs also have region-wide components). It turns out most of our highest priority needs fall into areas that have little to no funding. Areas with particular shortages include nonpoint source management (e.g., we see a need for an additional 14.0 PYs for FY02/03), CEQA review, monitoring and assessment, basin planning, 401 certifications (the statewide needs analysis from FY 00/01 indicated a shortfall of 13.9 PYs which is unchanged for FY02/03), stormwater, and more than minimal work on NPDES pretreatment, enforcement, compliance, and monitoring report review. A majority of any additional monies that may become available would be dedicated to these programs in the targeted watersheds (then non-targeted watersheds) as well as allocated to upcoming TMDLs occurring throughout the Region. For example, in FY02/03, we see a need for an additional 8.8 PYs to conduct TMDL work. This watershed effort, which itself has consumed a lot of limited staff resources, will hopefully result in resource flexibility and augmentation to address these deficiencies. Staff funding for participation in the Los Angeles Contaminated Sediments Task Force will end in June 2002. In FY 02/03 and 03/04, we see a need for an additional 2.0 PYs to conduct CSTF work. Executive Summary (WMI Chapter – December 2001 version)

Integration of Multiple Mandates Under WMI

While the Watershed Management Initiative strives to integrate and coordinate the various Regional and State Board programs and address the highest priority funding needs for those programs, there is also need to respond to and accommodate priorities established by the individual Regional and State Boards' members, priorities established prior to the WMI which run on their own timelines, legal or legislative mandates, or other new mandates which may affect the way the WMI is implemented in a Region. It is important to re-state here that the WMI is not a new program but rather a way to describe our approach to integrating existing and newly evolving programs and mandates.

For example, a high priority statewide mandate is management of nonpoint source pollution. High priority Regional Board activities include implementation of an effective enforcement strategy, development of a septic tank policy initiative, development and implementation of a strategy to assess nonpoint source loadings, TMDLs, and better communication and coordination of Board programs and policies through improved outreach. More information is included in the Introduction of the full chapter. It is clear many of the Regional Board high priority activities are of primary importance in fulfilling not only the WMI but also the nonpoint source management initiative and other mandates.

However, some mandates present challenges to fully implementing watershed management. These include recent USEPA, State Board, and legislative requirements for reducing permit backlog, conflicts with the timing of scheduled TMDLs, lengthy delays incurred by the public processes e.g., hearings, workshops), ands insufficient funding or staff.

SUMMARY OF SIGNIFICANT WATERSHED ISSUES

The Region encompasses ten Watershed Management Areas (WMAs) which are the geographically-defined watershed areas where the Regional Board implements the watershed approach. These generally involve a single large watershed, within which exists smaller subwatersheds. However, in some cases they may be an area that does not meet the strict hydrologic definition of a watershed (e.g., several small Ventura coastal waterbodies in the region are grouped together into one WMA). Watersheds in the strictest sense are geographic areas draining into a river system, ocean or other body of water through a single outlet and includes the receiving waters. They are usually bordered, and separated from other watersheds, by mountain ridges or other naturally elevated areas.

Many of the watersheds in this Region range over large areas that are highly diverse. A Designated Wilderness Area may occur in one part of a watershed while extensive development dominates another part and possibly agriculture in yet different area of the watershed. This fact results in a great diversity of issues of concern to this agency in any particular watershed with the concomitant need to balance priorities among existing stakeholders. The following summarizes significant watershed issues in our watershed management areas. More detail may be found by consulting the full version of the WMI Chapter.

Watershed Management Areas Significant Watershed Issues

1) Dominguez Channel/LA-LB Harbor

WMA

- Ten major discharges: one POTW, two generating stations, six refineries
- 58 minor permits
- 62 discharges covered by general permits
- Industrial storm water 424 discharges
- Construction storm water 115 discharges
- Historical deposits of DDT and PCBs in sediment
- Discharges from POTW & refineries
- Spills from ships and industrial facilities
- Leaching of contaminated groundwater
- Stormwater runoff
- Impairments: metals, PCBs, PAHs, historic pesticides, coliform, trash, nitrogen
- Currently scheduled TMDLs: coliform FY02/03

2) Santa Monica Bay WMA

- Key recreational resource (beaches)
- Three POTWs, one refinery, and three generating stations
- 23 minor discharges
- 166 discharges covered by general permits
- Industrial storm water 103 discharges
- Construction storm water 113 discharges
- Impairments: mercury, selenium, other metals, historical pesticides, PAHs, PCBs, nitrogen, coliform, trash, TBT, habitat alteration, exotic vegetation, salts

Coastline

- Acute health risk associated with swimming in runoffcontaminated surfzone waters
- Chronic risk associated with consumption of seafood in areas impacted by DDT and PCB contamination
- Reduction of loadings from the two major POTWs in light of projected population increases
- Other impacts from urban runoff/storm water
- Historic deposits of DDT and PCBs in sediment
- Loadings of pollutants from other sources: sediment resuspension, atmospheric deposition
- The need to have a better understanding of the Bay's resources
- Currently scheduled TMDLs: coliform FY01/02; metals FY04/05 and 06/07; chlordane FY05/06

Malibu Creek Watershed

- Excessive freshwater, nutrients, and coliform in lagoon, contributions from POTW and other sources
- Urban runoff from upper watershed
- Impacts to swimmers/surfers from lagoon water
- Septic tanks in lower watershed
- Appropriate restoration and management of lagoon
- Access to creek and lagoon by endangered fish
- Currently scheduled TMDLs: nutrients and coliform FY01/02, trash FY06/07

Ballona Creek Watershed

- Trash loading from creek
- Wetlands restoration
- Sediment contamination by heavy metals from creek to Marina del Rey Harbor and offshore)
- Sediment contamination by heavy metals and trace organics within Ballona Creek Entrance Channel
- Toxicity of both dry weather and storm runoff in creek
- High bacterial indicators at mouth of creek
- Currently scheduled TMDLs: trash FY01/02, coliform FY03/04, PCBs and pesticides FY03/04 and 04/05, metals FY03/04

3) Los Angeles River Watershed

- Seven major NPDES discharges (four POTWs)
- 30 minor permits
- 110 discharges covered by general permits
- Industrial storm water 1,307 discharges
- Construction storm water 204 discharges
- Nitrogen and coliform contributions from septic systems
- Other nonpoint sources (horse stables, golf courses)
- Cross-contamination between surface and groundwater
- Protection and enhancement of fish and wildlife habitat and recreational areas
- Removal of exotic vegetation
- Balancing removal of vegetation for flood control with the need for urban habitat
- Attaining a balance between water reclamation and minimum flows to support habitat
- leakage of MTBE from underground storage tanks
- Contaminated sediments within the LA River estuary
- Impairments: nitrogen, trash, selenium, other metals, coliform, PCBs, historic pesticides, chlorpyrifos
- Currently scheduled TMDLs: trash 01/02, nitrogen and coliform FY01/02, metals FY03/04, historic pesticide FY05/06

4) San Gabriel River Watershed

- Ten major NPDES discharges (five POTWs)
- 24 minor permits
- 75 discharges covered under general permits
- 534 discharges covered by the industrial storm water permit
- 121 discharges covered by the construction storm water permit
- Sluicing and disposal of sediments from reservoirs
- Protection of groundwater recharge areas
- Ambient toxicity
- Excessive trash in recreational areas of upper watershed
- Mining/stream modifications
- Extensive stream modification for mining and water reclamation
- Urban and storm water runoff quality
- Nonpoint source loadings from nurseries and horse stables
- Lack of understanding of estuary dynamics (e.g. salinity profile)
- Septic systems
- Impairments: nitrogen and effects, trash, metals, historic pesticides, coliform, chlorides, PCBs
- Currently scheduled TMDLs: trash (completed), nitrogen and metals (river) FY04/05; coliform FY02/03; nitrogen (lakes) FY03/04; PCBs & pest. and metals (lakes) FY05/06

Watershed Management Areas Significant Watershed Issues

5) Los Cerritos Channel/Alamitos Bay WMA

- Four minor discharges
- Eight discharges covered under general permits
- 17 discharges covered by the industrial storm water permit
- 15 discharges covered by the general construction storm water permit
- Loss of wetlands habitat in Los Cerritos area
- Impacts from antifouling paint in marinas
- Urban and storm water runoff impacts on isolated water bodies
- Loss of tidal exchange
- Impairments: ammonia, metals, historic pesticides and effects, PCBs, PAHs
- Currently scheduled TMDLs: coliform, ammonia, metals, PAHs, historic pesticides FY04/05

6) The Channel Islands WMA

- Five islands
- One major discharger, four minor dischargers
- Six discharges covered by the industrial storm water permit
- One discharge covered by the construction storm water
 permit
- Areas offshore of islands designated as Areas of Special Biological Significance
- High quality marine and rocky intertidal habitat
- Heavy use by marine mammals and endangered species
- No known impairments
- Lack of information on water quality

7) Ventura River Watershed

- Eutrophication, especially in estuary
- TDS concerns in some subwatersheds
- One major discharge (POTW)
- Four discharges covered under general permits
- Industrial storm water 21 discharges
- Construction storm water four discharges
- Impediments (dams, diversions) to steelhead trout migration
- Impairments: DDT, algae, diversions, selenium, other metals, trash
- Currently scheduled TMDLs: eutrophication FY05/06

8) Miscellaneous Ventura Coastal WMA

- Three major, 13 minor, and 8 discharges under general NPDES permits
- Industrial storm water 77 discharges
- Construction storm water 46 discharges

The harbors

- Accumulation of metals, PCBs, and historic pesticides in sediment and tissue
- Considerable marine life subject to impacts
- Impairments: DDT, PCBs, PAHs, metals, TBT, coliform
- Currently scheduled TMDLs: zinc FY04/05; coliform,
- pesticides, and PAHs FY06/07

The wetlands and coast

- Historic pesticide contamination
- Loss of quality habitat
- Impacts from oil spills and agriculture
- Use by endangered species
- Impairments: historic pesticides and effects, coliform
- Currently scheduled TMDLs: coliform FY02/03; pesticides FY06/07

9) Santa Clara River Watershed

- High quality natural resource
- Four major NPDES discharges (POTWs)
- 13 minor discharges
- 30 discharges covered under general permits
- Industrial storm water 72 dischargers
- Construction storm water 188 dischargers
- Impacts from exotic vegetation
- Impacts from agriculture
- Increasing urbanization, flows, and channelization in upper watershed; impacts on middle and lower watershed
- Impairments: nitrogen and effects, salts, coliform, trash, historic pesticides
- Currently scheduled TMDLs: chloride FY01/02; nitrogen FY02/03, eutroph. and trash (lakes) FY04/05; coliform FY05/06; pesticides FY06/07

10) Calleguas Creek Watershed

- Six POTWs
- Three major discharges; nine minor discharges
- Ten discharges covered under general permits
- Industrial storm water 55 dischargers
- Construction storm water 151 dischargers
- Highly modified watershed
- Impacts from agriculture and naval facility
- Sediment inputs to Mugu Lagoon, one of the largest wetlands in southern California
- Competing urban uses; development pressures, particularly in upper watershed
- Severe lack of benthic and riparian habitat in watershed
- Impairments: nitrogen and effects, water-soluble pesticides and effects, salts, historic pesticides, PCBs, siltation, selenium, mercury, other metals, trash
- Currently scheduled TMDLs: chloride and nitrogen FY01/02; other salts and water-soluble pesticides FY03/04, PCBs and historic pesticides FY04/05, metals FY05/06

<u>SUMMARY OF REGIONWIDE ACTIVITIES</u>

There are many activities conducted at the Region which do not apply to a specific watershed; instead they represent ongoing regionwide strategies and policies, or programs which are not directly linked to the rotating watershed cycle. Also, statutory, regulatory, or funding requirements may dictate completion of some activities at odd intervals throughout the five-year watershed cycle (such as increased emphasis on pretreatment inspections). The table below gives examples of watershed versus non-watershed related activities.

Watershed Tasks	Non-Watershed Tasks
Renew permits	Issue new permits
· · · · · · · · · · · · · · · · · · ·	Develop new general permits, reduce backlog,
	pretreatment
Integrate municipal storm water program	Issue individual industrial and storm water permits
Conduct inspections for watershed permits	Conduct inspections on new permits
Enforcement (in-cycle compliance)	Enforcement (spills, out of cycle compliance)
Implement NPS controls	Develop regional strategies to address NPS problems
TMDL/WLAs	
Develop, coordinate and implement watershed	Coordinate monitoring on a regional scale
monitoring	
Water Quality Assessments (State of the Watershed	Biennial 305(b) Reports to USEPA
Reports, partial updates to 305(b) by watershed)	
Develop watershed policies	Develop regional policies
Watershed-specific Basin Plan Updates	Regional Basin Plan Updates, Triennial Reviews
Data management (input and use by watershed)	Regional Database management
GIS (input of watershed-specific layers and information)	GIS (development and input of regional layers and
	Maintenance of system)
Watershed-specific outreach/education	General outreach education
Incorporation of CEQA and 401 Decisions into watershed	Timely review of CEQA documents, 401 certifications
planning (as groups are formed, and as timing permits)	per statutory deadlines

While the Watershed Management Initiative strives to integrate and coordinate the various Regional and State Board programs and address the highest priority funding needs for those programs, there is also need to respond to and accommodate priorities established by the individual Regional and State Boards' members, priorities established prior to the WMI which run on their own timelines, or other new mandates which may affect the way the WMI is implemented in a Region. The following briefly describes our overall approach to implementing a subset of programs (some statewide mandates) and other Board priorities on a regionwide scale.

Core Regulatory – General Permits

There are many dischargers in this Region covered by general permits for discharges to surface water through a letter issued by the Executive Officer. This activity occurs independent of the watershed cycle as the need arises. Many of these are for short-term projects such as dewatering. 40 CFR §122.28 provides for issuance of general permits to regulate a category of point sources if the sources: a) involve the same or substantially similar types of operations, b) discharge the same type of waste, c) require the same type of effluent limitations or operating conditions, d) require similar monitoring, and e) are more appropriately regulated under a general permit rather than individual permits.

Core Regulatory – Storm Water Permits

Storm water activities include those involving the three municipal permits (and Standard Urban Storm Water Mitigation Plans associated with the two urban ones) in the Region, the approximately 2700 facilities regulated under the State's general industrial permit, and the approximately 950 construction sites regulated under the State's general construction permit.

Wetlands Protection and Management - Water Quality Certification

A key wetlands regulatory tool for the Regional Board is the CWA Section 401 Water Quality Certification Program which regulates discharges of dredge and fill materials to waters. The 401 certification program is one of the most effective tools the state has for regulating hydrologic modification projects, especially those which directly impact the region's diminishing acres of wetlands and riparian habitat.

Key program activities should include CEQA documents review/response, pre-construction meetings with applicants, site visits, application processing, follow-up monitoring and inspections, and enforcement. Unfortunately, the program is currently severely underfunded with only application processing being undertaken. The program is currently funded at 2.1 PYs; the FY 00/01 statewide needs analysis for the 401 certification program indicated a needed augmentation of 13.9 PYs which is unchanged for FY02/03.

Approximately 150-200 applications are processed each year. Information about projects and the program in general is available on the Regional Board website at <u>http://www.swrcb.ca.gov/rwqcb4/</u>.

Management of Nonpoint Source Pollution

California's Nonpoint Source (NPS) Pollution Control Program has been in effect since 1988; it has recently been updated (January 2000). A key element of the Program is the "Three-Tiered Approach," through which self-determined implementation is favored, but more stringent regulatory authorities are utilized when necessary to achieve implementation.

Our long-term goal for the NPS program is to improve water quality by implementing the management measures identified in the California Management Measures for Polluted Runoff Report (CAMMPR) by 2013.

Major current nonpoint source program priorities are: 1) oversight of workplans for 319(h) and Proposition 13 projects, 2) establishment of regional strategies to address agriculture, marinas, and septic tanks (the latter will be focused on densely populated communities and areas where ground water is a source of drinking water), 3) investigation of loading contributions from agriculture, nurseries, golf course, and horse stables (in aid of TMDL work), and 4) expansion of our public education and outreach. It is anticipated our nonpoint source program implementation will heavily emphasize Tier 1, at least initially. We see a need for an additional 14.0 PYs to fully implement our priorities.

Enforcement Strategy

The statewide Water Quality Enforcement Policy adopted by State Board in 1996 is intended to make all enforcement consistent, predictable, and fair throughout the state. The Regional Board adopted a resolution in 1997 which confirmed the Regional Board's desire to carry out enforcement in a manner consistent with State Board's enforcement policy and that Regional Board staff prepare a regional enforcement strategy consistent with State Board's enforcement policy. The statewide enforcement policy is currently in the process of being revised.

The enforcement policy states that the Regional Board staff must bring to the attention of their Regional Board for possible enforcement action, at a minimum, an array of permit violations for a variety of dischargers as well as failure to submit reports or deficient reports, and spills. Our increased efforts have resulted in an improved enforcement record for the region and has contributed to increased compliance in some programs (e.g. industrial

VIII

Executive Summary (WMI Chapter - December 2001 Version)

stormwater). The quarterly violations report is available to the public as part of the Executive Officer's Report; and is also available on the Board's web page.

Beaches/Coastal Watersheds Activities

Due to the great resource and economic value associated with the beaches and coastal watersheds of this Region, a number of activities occur that are specific to the coastal areas. Among these are a number of monitoring programs as well as a program to manage contaminated sediments. Monitoring programs include: several regional surveys of the Southern California Bight which evaluated a number of constituents to determine the spatial extent and magnitude of ecological disturbances, trend monitoring conducted through the State Mussel Watch and Toxic Substances Monitoring Programs, the recently formed Surface Water Ambient Monitoring Program (SWAMP), and assessment of seafood consumption health risks for recreational anglers through the Coastal Fish Contamination Program (CFCP).

Additionally, a Contaminated Sediments Task Force has been established to develop a long-term strategy to manage contaminated sediments found in the ports and marinas of Los Angeles County. This five-year effort was funded by the Karnette bill (SB 671) beginning in FY97/98.

FOR ADDITIONAL INFORMATION

Contact the Regional Board's Watershed Coordinator, Shirley Birosik, at (213) 576-6679 or <u>sbirosik@rb4.swrcb.ca.gov</u> for additional information or consult the Regional Board's website at <u>http://www.swrcb.ca.gov/rwqcb4</u>.

Section 1. INTRODUCTION

THE REGIONAL WATER QUALITY CONTROL BOARD - WHY THE WATERSHED MANAGEMENT APPROACH?

The nine Regional Water Quality Control Boards (Regional Boards) are each semi-autonomous and comprised of up to nine part-time Board Members appointed by the Governor. Regional Board boundaries are primarily based on watersheds. Each Regional Board makes water quality decisions for its region. These decisions include setting water quality standards, issuing waste discharge permits, adopting policies, and taking enforcement actions.

The Los Angeles Region has jurisdiction over all coastal drainages flowing to the Pacific Ocean between Rincon Point (on the coast in western Ventura County) and the eastern Los Angeles County line, as well as the drainages of five coastal islands (Anacapa, San Nicolas, Santa Barbara, Santa Catalina, and San Clemente). The Regional Board's jurisdiction also includes all coastal waters within three miles of the continental and adjacent island coastlines.

The Los Angeles Region is the State's most densely populated and industrialized region. Over 1,000 discharges of wastewater from point sources in this Region are regulated by the Los Angeles Regional Board. Over 700 of these point source discharges are discharged to surface waters, and are regulated under the National Pollutant Discharge Elimination System. Permits issued under this program are referred to as NPDES permits. In addition, the Regional Board prescribes Waste Discharge Requirements (WDRs) for the remaining discharges, which are primarily to ground waters and landfills. Up until recently, NPDES permits and WDRs were assessed on a case-by-case basis as they came up for renewal.

In recent years, watershed issues have become much more complex and the need to respond with more coordinated monitoring as well as development of cost-effective solutions has required us to rethink our "permit by permit" approach and move to a watershed approach. In addition, in light of economic constraints, dischargers of point source wastewaters are requesting more consideration of site-specific objectives. At the same time, environmental interests are requesting cumulative assessments of pollutant loadings to waterbodies and impacts to beneficial uses. This requires acknowledgment of the growing importance of nonpoint sources to watershed pollutant loadings. We also have the added need of conducting TMDLs for most of our Region's waters.

Managing water quality by watershed allows the Los Angeles Regional Board to address these varied demands in a more coordinated and effective manner. As the control of point source pollutants through NPDES permits and WDRs is central to the Los Angeles Regional Board's strategy to protect water quality, we have structured our approach to watershed management around the need to issue NPDES permits by watershed, in a timely and coordinated manner over a five-year cycle. This also allows for the gathering of input and coordination of nonpoint source issues within the same framework.

THE WATERSHED MANAGEMENT INITIATIVE

Watershed management is not a new program--it is a strategy for integrating and managing resources. The goal of the state's Watershed Management Initiative (WMI) is to integrate water quality monitoring, assessment, planning, standards, permit writing, nonpoint source management, ground water protection, and other programs at the State and Regional Boards to promote a more coordinated and efficient use of personnel and fiscal resources while ensuring maximum water quality protection benefits. The State's watershed work integrates and supports, to the extent possible, local community watershed protection efforts to implement cost-effective strategies for natural resource protection. As characteristics and resources vary widely from watershed to watershed, this approach customizes efforts to manage resources and address problems unique to each watershed while offering stakeholders the opportunity to implement the most cost-effective solutions to problems within their watersheds.

Watershed management represents a shift from a traditional approach that focuses on regulation of point sources, to a more regional approach that acknowledges environmental impacts from other activities. Over the last twenty-five years, permitting programs have significantly reduced pollutants that are discharged to California's waters from point sources. However, the quality of many waters continues to be degraded from pollutants discharged from diffuse and diverse sources, referred to as nonpoint sources, and from the cumulative impacts of multiple point sources. Future success in reducing pollutants from nonpoint sources and achieving additional cost-effective reductions in pollutants from point sources requires a shift to a more geographically-targeted approach.

Figure 1 illustrates an example of how permitting, planning, and other activities are integrated into our Regional watershed strategy. The upper part of the figure (initial start-up period) refers to work conducted mostly during the first time through the rotating cycle. The lower part of the figure addresses activities that occur during each cycle.

1-2

Introduction (WMI Chapter – December 2001 Version)

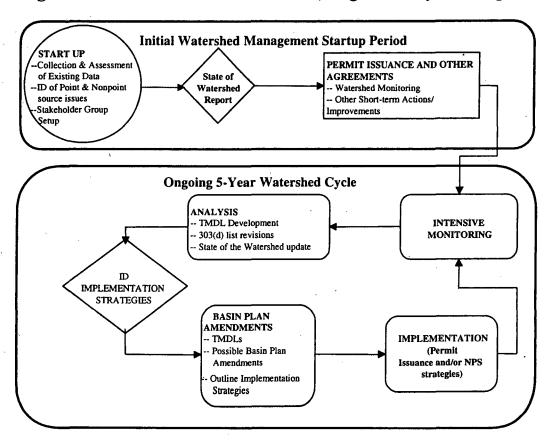


Figure 1. Elements of a Watershed Management Cycle - Region 4

1-3

THE WATERSHED MANAGEMENT INITIATIVE CHAPTER

This document is the sixth iteration of the Chapter. The participants in implementation of the WMI in California (the nine Regional Boards, State Board, and USEPA) were asked in 1996 to begin preparation of a document which identified priorities and resource needs, across programs, in a watershed context. The Chapter is currently used both as an outreach and as a planning tool to identify the Region's priorities over the upcoming two to three fiscal years (FYs), describe where we should spend our baseline resources, as well as where we need additional resources (in support of Budget Change Proposals). It turns out most of our highest priority needs fall into areas that have little to no funding. This effort will hopefully result in flexibility and augmentation to address this deficiency.

The Chapter itself is not a commitment to complete work but provides a framework to identify priorities and resource needs which should form the basis for formal commitments which are made in fund sourceand program-specific Workplans on an annual basis. Determinations of which activities will be funded by specific Workplans will be negotiated on the basis of the information in the Chapters. Annual program Workplans and grant applications will still be prepared by program managers to identify which activities are going to be funded in a particular year based on the fiscal decisions made.

The Chapter is organized into sections including the <u>Introduction</u>, <u>Watershed Sections</u>, and <u>Region-wide</u> <u>Section</u>. Included in each Watershed Section is an overview of that watershed, a description of its water quality concerns and issues, past significant Regional Board activities in the watershed, current (funded) activities, near-term (usually unfunded) activities that would benefit the watershed, and activities which may happen on a longer time-scale (usually unfunded). The Region-wide Section includes a description of activities not easily associated with particular watersheds as well as more detailed information on implementation of certain programs (such as nonpoint source) in the Region. The <u>Appendix</u> includes <u>TMDL schedules</u> and lists of <u>permits</u> to be reviewed or renewed each year. More detailed information on allocation of resources may be obtained by request from the Regional Board. Introduction (WMI Chapter - December 2001 Version)

WMI DEFINITIONS

The following represent commonly used terms and definitions utilized throughout the document:

A watershed is the geographic area draining into a river system, ocean or other body of water through a single outlet and includes the receiving waters. Watersheds are usually bordered, and separated from other watersheds, by mountain ridges or other naturally elevated areas.

The watershed management approach is the specific method by which the Regional Board implements watershed management. Features include the targeting of priority problems, stakeholder involvement, developing integrated solutions, and evaluating measures of success. The entire watershed, including the land mass draining into the receiving water, is considered.

Watershed Management Areas (WMAs) are the geographically-defined watershed areas where the Regional Board will implement the watershed approach. These generally involve a single large watershed within which exists smaller subwatersheds but in some cases may be an area that does not meet the strict hydrologic definition of a watershed e.g. several small Ventura coastal waterbodies in the region are grouped together into one WMA.

State of the Watershed/Water Quality Characterization Reports are reference documents produced by Regional Board staff that describe the existing water quality conditions, data gaps, and sources of pollutants within a WMA. Strategies to resolve the water quality concerns, either in progress or proposed, are described. Preliminary versions of these reports are produced by the Regional Board in order to stimulate discussion and inputs on issues from other stakeholders. These documents will be updated as needed. First edition reports are available for Calleguas Creek, Santa Monica Bay, Los Angeles River, and San Gabriel River Watersheds. Draft reports are being prepared for the Ventura River Watershed and the Miscellaneous Coastal Ventura Watershed Management Area.

A Watershed Management Plan is a planning document often produced by watershed stakeholder groups which addresses water quality, land use, economic, habitat, recreation, and other concerns and recommends specific management strategies to resolve identified problems in a cooperative and coordinated manner. Should stakeholder involvement be lacking, a plan which focuses on water quality concerns will be produced by the Regional Board and would emphasize a more regulatory approach to water quality improvement. Grants recently awarded under Proposition 13 to develop watershed management plans are beginning to fill in the gaps.

Nonpoint sources of pollution are those with no single point of origin. Pollutants may often be carried off the land by stormwater or be part of urban runoff. Common nonpoint sources are agricultural, urban (runoff from residential areas, parking lots, streets, etc.), and construction activities. **Point sources**, on the other hand, by definition originate from a discrete source such as a pipe or outfall through which a facility may discharge while regulated by a NPDES permit.

Beneficial uses are those uses of water identified in state and regional water quality control plans that must be achieved and maintained. Uses include contact water recreation, municipal water supply, navigation, agricultural supply, wildlife habitat, and groundwater recharge, among others. **Designated** beneficial uses, together with water quality objectives, form water quality standards as mandated under the California Water Code and Federal Clean Water Act.

Introduction (WMI Chapter - December 2001 Version)

The California Water Code defines water quality objectives as "the allowable limits or levels of water quality constituents or characteristics which are established for the reasonable protection of beneficial uses of water or prevention of nuisance within a specific area." These objectives are both narrative (descriptive) and numerical and appear in each Regional Board's water quality control plan (**Basin Plan**) which also describes implementation programs to protect all waters in the Region.

Best Management Practices (BMPs) are intended to reduce the amount of pollutants and prevent pollutants from leaving a facility and reaching a waterbody. BMPs include good facility housekeeping methods and such things as scheduling certain types of work around periods of rainfall or high winds, controlling runoff from a facility and modifying practices to reduce the possibility of pollutants leaving a facility. These are often used in regulating stormwater and other nonpoint sources.

The **Total Maximum Daily Load (TMDL)** is a number that represents the assimilative capacity of a receiving water to absorb a pollutant. The TMDL is the sum of the individual wasteload allocations for point sources, load allocations for nonpoint sources plus an allotment for natural background loading, and a margin of safety. TMDLs can be expressed in terms of mass per time (the traditional approach) or in other ways such as toxicity or a percentage reduction or other appropriate measure relating to a state water quality objective. A TMDL is implemented by reallocating the total allowable pollution among the different pollutant sources(through the permitting process or other regulatory means) to ensure that the water quality objectives are achieved.

- **TMDLs** establish the loading capacity of a watershed, identify needed reductions, identify sources, and recommend allocations for point and nonpoint sources.
- The Margin of Safety is a required component of the TMDL that accounts for the uncertainty about the relationship between the pollutant loads and the quality of the receiving waterbody.
- Grouping TMDLs is a reasonable and logical way to collapse the total number of individual TMDLs to make the most effective use of resources we currently have and any which we may obtain in the future. This is largely due to the fact that some of the "pollutants" for which a water may be listed are actually "effects" of pollutants. The TMDL chart in each watershed section of this report reflects this collapsed approach. For example, many reaches of the Los Angeles River are listed for algae, scum, and odors. It is very likely the presence of these "pollutants" are interrelated. Excessive nitrogen (reflected here as high levels of ammonia) may lead to a condition of eutrophication (excessive nutrient loading) which can influence pH levels as well as promote increased algal growth. Scum may be evident due to floating algal material and odors may result when excessive algae starts to die off. Thus, it makes sense to group these approximately 95 TMDLs (calling it a "nitrogen and related effects" TMDL "group") and approach the problem by determining the sources of nitrogen loading into the watershed and the appropriate allocations in order to reduce loadings.

OVERVIEW OF ONGOING REGIONAL BOARD PROGRAMS AND ACTIVITIES

The Regional Board implements a wide variety of programs with different mandates, requirements, etc. Many of these (most surface water programs) are already fully or partially integrated into the watershed approach; others (primarily ground water) will be incorporated later and a few will likely remain separate from the WMI process. The following gives a brief description of these major program areas, current priority activities for each, and whether they are considered Category One or Two activities. **Category One** activities are those of high priority which are required by federal or state statute or regulation that need to be completed at least once during the 5-year planning cycle. **Category Two** activities are considered very important but are not required by statute or regulation. Additionally, more specific program objectives and implementation activities are included in the watershed or region-wide sections as appropriate. Updated information on Regional Board activities and programs may be also found on the Board's webpage at <u>http://www.swrcb.ca.gov/rwqcb4</u>.

SURFACE WATER

<u>Core Regulatory</u> (Category One)

Core regulatory activities include NPDES (individual permits - updates and revisions, issuance of general permits, stormwater permits/program, enforcement actions, response to complaints, compliance and pretreatment inspections, pretreatment audits, and review of monitoring reports), groundwater protection activities (issuance of Waste Discharge Requirements), issuance of Water Reclamation Requirements, and land disposal under Chapter 15 California Code of Regulations. Issuance of new permits continues to be a high priority. Reduction of backlog and increased efforts in compliance and enforcement are also very high priorities. Permits are scheduled for reissuance to coincide with targeted watersheds on a rotating schedule of five years. Major NPDES permittees are inspected at least once annually while those in Significant Noncompliance are inspected at least quarterly until the noncompliance issue is resolved. Minor NPDES permittees are inspected at least once in each permit reissuance cycle (20% of the total per year). Those in noncompliance will be inspected annually until the problem is resolved.

Our FY02/03 focus in the core regulatory workplan will be on reducing backlogs, increasing inspections, and increasing our emphasis on pretreatment. Our watershed efforts will focus on coordinating receiving water monitoring and implementing bioassessment. Storm water will put an increased emphasis on compliance inspections and enforcement.

An additional core regulatory task follows adoption of the statewide Consolidated Plan for cleanup of toxic hot spots (in sediment) previously identified through the Bay Protection and Toxic Cleanup Program. The Water Code requires reevaluation of those WDRs that may influence the creation of further pollution of known toxic hot spots.

Core regulatory must also implement waste load allocations established by TMDLs during renewal of existing permits or issuance of new permits.

Monitoring and Assessment (Categories One and Two)

Category One activities include the biennial Water Quality Assessment 305(b) Report, Surface Water Ambient Monitoring Program (SWAMP), and Los Angeles Basin Contaminated Sediment Task Force work. Category Two activities include involvement with the State Mussel Watch/Toxic Substances Monitoring/Coastal Fish Contamination Programs (SMW/TSMP/CFCP), special studies (e.g., Bight'94 and Bight'98 regional surveys), and volunteer monitoring.

Monitoring and/or assessment efforts are occurring on both regional and watershed scales. The State Mussel Watch and Toxic Substances Monitoring Programs (SMW/TSMP), Los Angeles Basin Contaminated Sediment Task Force, and Regional Board ambient monitoring through the SWAMP are the major regional monitoring and/or activities with direct coordination provided by Regional Board staff (the SMW/TSMP/CFCP, SWAMP, and Contaminated Sediment Task Force are described in more detail in the Region-wide Section of this document while activities specific to each watershed are described in the appropriate watershed sections). Also, every two years an update of the 305(b) report is required; emphasis will be put on updating targeted watersheds at those times but all data received will be evaluated. It should be noted, however, that an update to 305(b)/303(d) was not required in April 2000. The next scheduled update will be due to USEPA in April 2002.

Monitoring can have a number of goals. It may be used to assess trends over time and obtain general assessment information on a regional scale (ambient monitoring, TSMP, and, to some extent, the SMWP). It may be used to pinpoint "hot spots" and track sources on a watershed scale (ambient monitoring). It may also be used to assess loadings for TMDLs. An increasing use will be to better judge impairments of beneficial uses on a watershed scale and to assess effectiveness of nonpoint source BMPs and other water quality improvement strategies.

A major long-term monitoring and assessment goal is to increase utilization of biological assessments including incorporating them in monitoring requirements for dischargers.

Basin Planning (Categories One and Two)

Category One basin planning activities include conducting triennial reviews of planning priorities, development of water quality standards and implementation plans and policies, development of TMDLs, and preparation of Basin Plan amendments (some of which follow from development of TMDLs).

A triennial review is a fundamental planning function at Regional Boards. This activity provides the Board with the opportunity to review the status of water quality, identify issues and problems, and solicit direction and comment from concerned parties as well as the public in general. The triennial review process sets the stage for possible changes (i.e. amendments) to the Basin Plan, which may be needed to more effectively protect water quality. Amendments to the Basin Plan also ensure that the Regional Board's approach to protecting water quality is legally sound. The last triennial review was completed in May 2001.

Another important planning function is interaction with the public and other agencies that are planning projects that may impact the environment. Under the California Environmental Quality Act, the Regional Board has an opportunity and responsibility to work with the public to ensure projects that may affect water quality are properly designed to reasonably mitigate adverse impacts. This responsibility to

1-8

Introduction (WMI Chapter – December 2001 Version)

participate in the planning processes at other agencies extends to the development of regulations (such as the California Toxics Rule and State Implementation Policy) and guidelines (such as irrigation practices). Review of environmental documents is a Category Two activity.

<u>Wetlands Protection and Management</u> (Categories One and Two)

Wetlands acres in the Region have diminished greatly over the past several decades as coastal development, in particular, has increased. Wetlands provide habitat, serve to slow down water flow, decrease total volume through infiltration, and filter out a number of pollutants through active uptake by plants as well as deposition in sediments. Wetlands such as coastal estuaries are a buffer zone between ocean and inland water resources and are heavily utilized by aquatic organisms. Continuous stretches of riparian habitat function as wildlife corridors to allow animal movement between increasingly isolated populations. They also serve as popular recreational destinations for residents and visitors. Unfortunately, many of our Region's wetlands are impacted by varying kinds and amounts of pollutants and alterations.

The Regional Board participates in the Southern California Wetlands Recovery Project, which for the first phase effort, conducted an inventory of coastal wetlands from Santa Barbara to the U.S.-Mexico border. This inventory included information on twelve wetlands in seven watersheds for our region. When compared to estimated historical acreages, Los Angeles County has lost 93% of its wetlands while Ventura County has lost 58% of its wetlands. A 20-year regional wetland plan and strategy for prioritizing and restoring sites is being developed. Currently, the Project funds wetlands projects which involve planning, restoration, or acquisition. More information about the Project may be found on its webpage at <u>http://www.coastalconservancy.ca.gov/scwrp</u>.

Our wetlands regulatory tools include:

- 1. Wetlands beneficial use designation: The Region's Basin Plan now includes a beneficial use category for Wetland Habitat.
- 2. Water Quality Objective: The Region's Basin Plan has a narrative objective for wetlands protection which addresses the protection of hydrologic conditions and physical habitats to sustain the functional values of regional wetlands.
- 3. Water Quality Certification (401) Program: A key Category One activity associated with wetlands protection and management is CWA Section 401 certification which regulates discharges of dredge and fill materials to waters. The 401 certification program is one of the most effective tools the state has for regulating hydrologic modification projects, especially those which directly impact the region's diminishing acres of wetlands and riparian habitat.
- 4. **USEPA Wetlands Grant**: Funding for 401 certification program mitigation monitoring has been requested.

Nonpoint Source Program (Categories One and Two)

Nonpoint source Category One activities include coordination of 319(h) grant project activities, implementation of TMDLs and implementation of Coastal Zone Act Reauthorization Amendments

provisions. Participation in stakeholder/watershed groups meetings and activities and public/agency outreach are Category Two activities.

California's Nonpoint Source (NPS) Pollution Control Program has been in effect since 1988. A key element of the Program is the "Three-Tiered Approach," through which self-determined implementation is favored, but more stringent regulatory authorities are utilized when necessary to achieve implementation. The NPS Program has been upgraded to enhance efforts to protect water quality, and to conform with the Clean Water Act Section 319 (CWA 319) and Section 6217 of the Coastal Zone Act Reauthorization Amendments (CZARA). The lead State agencies for the NPS Program are the SWRCB, the nine RWQCBs, and the California Coastal Commission.

Our long-term goal for the NPS program is to improve water quality by implementing the management measures identified in the California Management Measures for Polluted Runoff Report (CAMMPR) by 2013. The short-term plan to achieve this goal is to identify, educate, and promote stakeholder involvement.

Current nonpoint source program priorities are: 1) oversight of workplans for 319(h) and Proposition 13 projects, 2) establishment of regional strategies addressing agriculture, marinas, and septic tanks (the latter will be focused on densely populated communities and areas where ground water is a source of drinking water), 3) investigation of loading contributions from nurseries, golf course, and horse stables (in aid of TMDL work), and 4) expansion of our public education and outreach. Certain sources (e.g., commercial and multi-family septics) may be regulated with waste discharge requirements.

GROUND WATER

The following programs under our Groundwater Division are currently not managed under our watershed schedule. Over time, we expect to integrate aspects of these programs with other watershed activities, particularly with regard to coordination of monitoring and assessment activities and GIS. Steps taken to date include the mapping of drinking water wells and underground storage tank and Well Investigation Program (WIP) sites in a Geographic Information System (GIS).

<u>Underground Storage Tanks Regulation and Remediation</u> (Category One)

Responsibilities include oversight of investigations into groundwater pollution and any corrective actions which may be needed which result from leaking underground storage tanks. Cases are roughly organized along watershed boundaries.

<u>SLIC Program</u> (Category One)

Response to reports of unauthorized discharges, such as spills and leaks from above-ground storage tanks which may impact any of the region's waterbodies, are investigated through the Spills, Leaks, Investigation and Cleanup (SLIC) Program and remediation actions are implemented.

<u>DOD</u> and **<u>DOE</u>** Sites Cleanup Program (Category Two)

The Regional Board works with a number of other agencies involved with remedial investigation and cleanups at U.S. Department of Defense (DOD) and U.S. Department of Energy (DOE) sites.

Agreements with the DOD and DOE provide for accelerated cleanups at military bases and other Defense sites schedule for closure.

Well Investigation Program (Category One).

Followup investigation of volatile organic compounds in public water supply wells is conducted through the Well Investigation Program (WIP). Investigations focus on identification and elimination of sources of pollutants in public water supply wells, the identification of responsible parties, and oversight of soil and ground water remediation. This program is somewhat watershed-based as it focuses on two areas – the San Gabriel and San Fernando Valleys – that fall within two watersheds, the Los Angeles River (upper) and Gabriel River Watersheds.

FUNDING

Many high priority (in terms of Regional Board as well as statutory priorities) activities are unfunded or underfunded. For example, monitoring and assessment, basin planning, and nonpoint source activities are grossly underfunded (we see a shortfall of 14.0 PYs in resources needed to implement our priorities for the NPS program and a statewide needs analysis revealed a 13.9 PYs shortfall in the 401 certification program). Some resources must be utilized for required activities such as triennial Basin Plan reviews and Water Quality Assessments. The latter activity tells us where our impaired waters are and there are federal requirements to conduct TMDLs on 303(d)-listed waters although more money is needed to do TMDL work on the problem waters (for example, we foresee a shortfall of 8.8 PYs and \$650,000 in contract monies for FY02/03 TMDL work). If a TMDL is completed and a remediation strategy developed despite this, there is then little money for followup work, particularly with regards to dealing with nonpoint source contributions. This means that our involvement in nonpoint sources must be very time-conservative. While it may take years of work to cooperatively fix a nonpoint source problem, direct enforcement could take a lot less time and be an immediate action. However, the latter is contrary to the cooperative spirit of watershed management. Each watershed will require difference site-specific approaches depending on a variety of factors. Additionally, enforcement is another underfunded activity, particularly when dealing with nonpoint source discharges. On the other hand, priorities may shift due to the influx of "new" money to fund a previously underfunded, and often times, lower priority activity. Use of the new money may be specific to certain activities such as increased pretreatment inspections in the core regulatory program. See Table 1 for the funding status and priority of Regional Board activities and programs in greater detail.

Program/Activity (and Subcategories)	Import- ance (High, Med, Low)	Man- dated?	Current Funding	What We Can Do With Existing Funds	What Could Be Done with More Funds
Basin Planning					
Triennial reviews	Н	Y	Under- funded	Delayed and/or limited Triennial Reviews	Conduct more regular comprehensive reviews of the Basin Plan and associated issues; act on an increased number of triennial review-listed items
Evaluation of beneficial uses	Н	Y	Under- 10 unfunded	Field observations in conjunction with other activities, limited studies	Comprehensive beneficial use surveys on a more frequent basis(necessary to set and refine use designations)
Development of WQ objectives	Н	Y	Under- to unfunded	Utilize existing objectives.	Develop new and/or site-specific objectives; participate on State/Federal Task Forces; develop regional policies for implementation of water quality standards
Development of watershed/ regional priorities	Н	N	Under- funded	Solve the easiest problems	Development of complex watershed solutions
Watershed Coordination and Plan Development					
Development of watershed plans	М	N	Under to unfunded	Rely on stakeholders to do most of the work	Provide staffing better support to watershed groups to guide and prepare integrated plans for water quality along with flood protection, habitat protection, etc.
Coordination	Н	N	Under- funded	Limited outreach	Provide staff to participate in all watershed groups
TMDL Development	Н	Y	Under- funded	TMDLs with only the required elements in order to meet deadlines	More time spent developing TMDLs with site-specific information

Table 1. Funding Status of Major Regional Board Activities and Programs

1-12

Program/Activity (and Subcategories)	Import- ance (High, Med, Low)	Man- dated?	Current Funding	What We Can Do With Existing Funds	What Could Be Done with More Funds
Water Quality Assessment					
Monitoring — Ambient watershed	Н	Y (SWAMP)	Under- funded	Do the basics required by the SWAMP; minimal staff sampling; rely on stakeholder sampling with minimal oversight; develop collaborative discharger watershed monitoring programs	Collect better data to assess impacts, assess for more constituents with more robust sampling; develop priorities, and evaluate successes; actively solicit and coordinate stakeholder monitoring; move beyond "snapshot" monitoring; advance special programs like biomonitoring/biocriteria
Lab support	Н	N/A	Under- funded	Evaluate small subset of waters; analyze inexpensive constituents; often inadequate for decision- making	Collect and analyze for more constituents; have better datasets for decision-making
Biomonitoring (training /field wk.)	Н	N	Under- funded	Use effluent chronic toxicity testing as surrogate	Real assessment of impacts to Beneficial Uses through field surveys, multiple assessment techniques
Assessment	Н	Y (WQA)	Unfunded	Compile and assess as time permits ("back-burner")	Utilization as a critical element in watershed decision-making
Computer data storage	М	N	Unfunded	Data stored in many locations	More efficient and comprehensive analyses
Analyze data	Н	Y	Unfunded	Simple statistics	More rigorous analyses
State of watershed report	М	N	Unfunded	Summarize available info	Info sharing/priority setting/better data collection and augmentation
Biennial WQA Report	М	Y	Unfunded	Limited to targeted watersheds (minimal info)	Regular and more comprehensive updates/ better data for quality decisions
Reporting - Water Quality Report Card	М	N	Unfunded	Encourage other groups to develop indicators that would be useful for our Region	Research and develop indicators and a "report card" format for Region

۰.

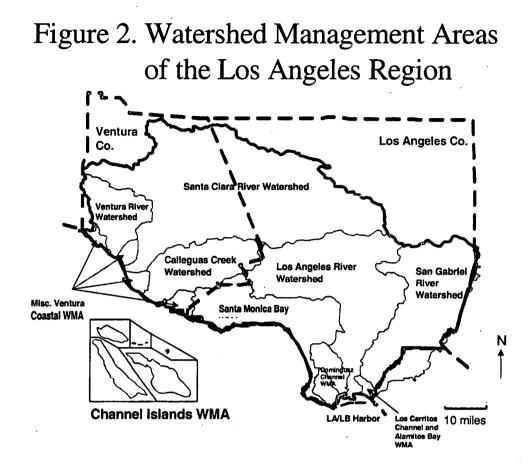
Program/Activity (and Subcategories)	Import- ance (High, Med, Low)	Man- dated?	Current Funding	What We Can Do With Existing Funds	What Could Be Done with More Funds
CEQA Review	M-H	Y	Unfunded	Limited to highest priority projects with the greatest potential impacts	Provide early, meaningful comments; pre-401 coord.; early notification; be aware of piecemealing of projects
401 Review	М-Н	Y	Under- funded	Review and process applications	Follow-up work (monitoring and enforcement), pre-construction meetings, site visits, review of draft CEQA documents, development of regional policies
Nonpoint Source/CZARA					
Outreach	Н	N	Under- funded	Minimal effort - usually associated with group meetings	More active cooperation and outreach with individuals and groups in the watershed
Contract/Project Management	Н	N	Under- funded	Minimum needed to get project through funding process	Receive better products and leverage from successful projects, hands on involvement and advertisement of successful projects
Development of NPS Solutions	н	Y	Under- funded	Little to none on our own: some involvement with others' work, and initiation of regulatory mechanisms (Tiers II and III)	Work with watershed communities to develop and implement nonpoint pollution control strategies, evaluate success of best management practices and management measures
Permitting - Point Source (NPDES and WDRs)					
Permit development	H	Y	Under- funded	Reduce backlog; process major and minor permits on watershed schedule/transfer minor permits to general permits as time allows	Have resources to solicit more stakeholder involvement; use higher level tools (modeling) to develop limits;have more resources for increasingly complex permits
Inspections	н	Y	Under- funded	Minimum required	More field presence/outreach/may reduce need for enforcement
Enforcement	Н	Y	Under- funded	Only high profile major spills/violations	More enforcement actions taken on spills/violations that are not high profile
Spill/complaint follow- up	Н	Y/N	Under- funded	Only major spills	Better customer service, follow-up on complaints, successful cleanups

OUR REGION'S APPROACH TO WATERSHED MANAGEMENT

We have designated ten watershed management areas in the Los Angeles Region (Figure 2). Initially, implementation of watershed management in the Los Angeles Region occurred in phases over a sevenyear cycle for each watershed. We are now shifting to a five-year cycle to be in line with the standard permit life and to equalize workloads over the years. This shift in our watershed cycle is illustrated in the table that follows. The majority of permit-related tasks such as permit renewals/revisions and regional monitoring program development as well as preparation of state of watershed reports, will occur during the first approximately twelve months of the watershed's five-year cycle. Much of the rest of the cycle will be spent developing and implementing, with the input of stakeholders, measures for management of pollutants from point and/or nonpoint sources. In some cases, nonpoint source activities may be occurring throughout the cycle due to the prior existence of stakeholder groups who have been meeting regularly on these issues. Toward the end of the five-year cycle (and prior to initiating the next cycle), we shall evaluate the success of our watershed efforts.

In light of limited schedules and resources, efforts during the 12-month start-up phase will target compilation and assessment of available data, identification of data gaps and the need for additional studies/monitoring, the development of a balanced stakeholder group, and issuance of permits for point source discharges. A by-product of these efforts will be a preliminary indication of pollutant problems from nonpoint sources; followup efforts to address these nonpoint source problems, as well as other water quality problems, will be undertaken during the cycle if efforts are not already underway through some other means.

NPDES permits in the Los Angeles Region are organized and scheduled by watershed. Preliminary "State of the Watershed Reports" are prepared by watershed "teams" composed of permit writers, planning and nonpoint source program personnel, and those involved with groundwater protection. These reports have become very useful tools for local watershed groups for general educational value and in setting priorities.



Permit Timeline for Watershed Management Initiative

Dominguez Channel-LA/LB Harbor	FY 2002/03	
Santa Monica Bay	FY 2003/04	
Los Angeles River	FY 2004/05	
San Gabriel River	FY 2005/06	
Los Cerritos Channel		
Channel Islands		
Ventura River	FY 2006/07	
Misc. Ventura Coastal		
Santa Clara River		
Calleguas Creek		
Dominguez Channel-LA/LB Harbor	FY 2007/08	

The formation of a balanced group of stakeholders for each watershed is critical to the success of watershed management, especially for resolving issues arising from nonpoint source pollutants. Accordingly, part of our approach is to initiate such groups of stakeholders and encourage active participation. Working in partnership with stakeholders, we expect that we can achieve the following

Introduction (WMI Chapter - December 2001 Version)

goals (or have already done so during the watershed's first cycle) within each of our watershed management areas during the first five-year cycle of watershed management.

- Establishment of a stakeholder group or an infrastructure of stakeholder contacts which represents a range of key interest groups in the watershed but with involvement is not a barrier to timely resolution of a water quality problem.
- Compilation of reasonably available water quality data and related information in the form of a 'State of the Watershed Report.'
- Assessment of data gaps and a plan to fill the gaps.
- Development of a coordinated, cost-effective watershed-wide monitoring program.
- Identification of priority permit issues and coordinated issuance of NPDES permits that addresses these issues.
- Identification of other high priority issues, including nonpoint source issues, and consensus among stakeholders as to how to proceed to resolve them.
- Implementation of watershed-based solutions.
- Evaluate success.

Many of the tasks noted above will not be limited to a particular part of the watershed cycle. Rather, some may overlap throughout the watershed cycle as may be the case with tasks such as review and assessment of monitoring data and permit compliance. Also, some tasks may have less emphasis than others depending on the watershed, its problems, and the relative influence of point versus nonpoint source contributors.

What is important is the basic tenets of watershed management are being implemented:

- The effort has a geographic focus,
- The highest priority issues are being identified and addressed,
- Stakeholder involvement is occurring, and
- A scientific basis for water quality management decisions is being created.

While this is an idealized model, many factors often change what can be done for each step. these include regulatory or statutory mandates, consent decrees, legislation, and changes in Board priorities or funding.

OUR HIGH PRIORITY ISSUES UNDER THE WMI

This Regional Board establishes priorities on an annual basis. While some of these priorities fall outside of the watershed management arena (it is acknowledged that some activities will likely always remain outside of the WMI), the bulk of these priorities are clearly of primary importance in fulfilling not only the WMI but also the nonpoint source management initiative and other mandates. For example, one major priority is, in fact, implementation of the watershed approach. In addition to Regional Board-directed priorities, priorities are mandated by legislation, statute, regulation, State Board, Cal-EPA, USEPA, and from sheer need to protect, restore, or enhance water quality. A list of the highest of these collective priorities follows. These are not necessarily arranged in priority order; however, TMDL work is considered the highest statewide priority.

- **Point sources** controlling compounds which continue to cause instream toxicity and/or accumulate in sediments or biota.
- Industrial discharges ensuring compliance with either individual or general permits.
- New/re-development proactively addressing water quality issues through CEQA, 401 certifications, or stormwater permits ensuring wet weather compliance with construction permits.
- Addressing the **regional salt management**/salt imbalance issue which is becoming increasingly critical in the region. Also, balancing this issue with the need to promote the use of reclaimed water.
- Development and adoption of TMDLs is a high priority both regionally and statewide.
- Municipal stormwater/urban runoff advancing stormwater and urban runoff programs through a variety of efforts. Current priorities include trash control and new development/re-development issues.
- Watershed monitoring and assessment coordination of existing resources and participation in the Surface Water Ambient Monitoring Program. More use of bioassessment as a tool.
- Water quality standards program although this is the cornerstone of all of our programs, it has been minimally funded for the last two decades. This is a critical need for our organization to address this deficiency as all of our other programs are dependent on this information (TMDLs, permitting, clean-ups).
- Habitat loss/restoration even with strides in improving instream water quality, unless habitat is restored, in many cases beneficial uses can not be fully restored. Efforts which address this need are 401certification, the Southern California Wetlands Recovery Project, and various watershed efforts. Removal of exotic species is also included in these efforts.
- Priority **nonpoint source** efforts several areas have been targeted for accelerated efforts including development of regional strategies to address agriculture, septic tanks, urban runoff, and marinas as contributors of nonpoint source pollution as well as involvement with grant funding activities relating to CWA Section 319(h) and Proposition 13.
- Toxic hot spots (sediment) many of the impairments in the Region, particularly in harbors, are related to contaminated sediments. While source reduction will decrease pollutant levels over time, remediation of these sediments will also be needed which will be a long-term project. An effort to help address this need is the Contaminated Sediments Task Force.
- **Beach closures** other impairments in the Region are the result of elevated coliform levels or beach closures. Monitoring the water quality of recreational areas along the coast, identifying land uses or drainages which generate pathogens, and reducing pollution within these areas is a targeted activity.

These Board priorities are further highlighted in the watershed and region-wide sections as appropriate.

Section 2. Activities Organized on a Watershed Basis

This section describes activities organized on a watershed basis. An **overview** of each watershed or WMA is provided, its **water quality problems and issues** are described, **past significant activities** (as appropriate), **current activities** (funded activities, in FY01/02 workplan), **near-term activities** (planned or projected high priority activities that may need funding, especially beginning in FY02/03), and **potential long-term activities** (long-term goals, beyond two years).

A table has been included in the Region-wide Section which describes <u>non-TMDL-related resource needs</u> for FY02/03. <u>TMDL resource needs</u> are also included in the Region-wide Section of this document.

2.1 DOMINGUEZ CHANNEL AND LOS ANGELES/LONG BEACH HARBORS WMA

This watershed will be targeted for permitting purposes in FY02/03.

Overview of WMA



The Los Angeles and Long Beach Harbors are located in the southern portion of the Los Angeles Basin. Along the northern portion of San Pedro Bay is a natural embayment formed by a westerly extension of the coastline which contains both harbors, with the Palos Verdes Hills the dominant onshore feature. Historically, the area consisted of marshes and mudflats with a large marshy area, Dominguez Slough, to the north, and flow from the Los Angeles River entering where Dominguez Channel now drains. Near the end of last century and during the beginning of this one, channels were dredged, marshes were filled, wharves were constructed,

the Los Angeles River was diverted, and a breakwater was constructed in order to allow deep draft ships to be directly offloaded and products be swiftly moved. The Dominguez Slough was completely channelized and became the drainage endpoint for runoff from a highly industrialized area. Eventually, the greater San Pedro Bay was enclosed by two more breakwaters and deep entrance channels were dredged to allow for entry of ships with need of 70 feet of clearance. The LA/LB Harbor complex together is now one of the largest ports in the country.

Both harbors are considered to be one oceanographic unit. Despite its industrial nature, contaminant sources, and low flushing ability, the inner harbor area supports fairly diverse fish and benthic populations and provides a protected nursery area for juvenile fish. The California least tern, an

endangered species, nests in one part of the harbor complex. Some wetlands do persist in the Machado Lake area.

Similar to LA Inner Harbor in many respects, LB Inner Harbor is dissimilar to the other Port in the higher number of privately-owned waterfront parcels which the Port has recently been in the process of the buying up and converting to Port-related uses, generally container terminals. Also,

Beneficial Uses in WM	A
Dominguez Channel (above estuary) Noncontact water recreation Preservation of rare & endangered species	Domiguez Channel (in estuary) Contact & noncontact water recreation Preservation of rare & endangered species Industrial water supply Navigation Commercial & sportfishing Marine habitat Estuarine habitat Wildlife habitat Migratory & spawning habitat

basins and slips in LB Inner Harbor are somewhat more separated from each other than in LA Inner Harbor which may possibly prevent contamination from spreading easily.

The outer part of both harbors (the greater San Pedro Bay) has been less disrupted and supports a great diversity of marine life. It is also open to the ocean at its eastern end and receives much greater flushing than the inner harbors.

Water Quality Issues and Problems

A POTW discharges secondary-treated effluent to the outer LA/LB Harbor and is under a time schedule order to remove the discharge. The discharger's plan consists of achieving full reclamation (mostly for industrial reuse purposes) by 2020 which would eliminate the discharge completely. They plan on achieving about 80% reclamation by 2005. Two generating stations discharge to the inner harbor areas. Many smaller, nonprocess <u>waste discharges</u> also occur into the harbors and Dominguez Channel drains a highly industrialized area of the city resulting in very poor water quality.

Permitted discharges:

- Ten major NPDES discharges: one POTW, two generating stations, and six refineries; 58 minor discharges; 62 discharges covered by general permits
- 424 dischargers covered under an industrial storm water permit
- 115 dischargers covered under the construction storm water permit

Nature of Waste Prior to Treatment or Disposal	# of Permits	Types of Permits
Nonhazardous (designated) contaminated groundwater	1	Major
	4	General
Nonhazardous (designated) contact cooling water	2	Minor
Nonhazardous (designated) wastes from dewatering, rec. lake overflow,	1	Major
swimming pool wastes, water ride wastewater, or groundwater seepage	6	Minor
	26	General
Nonhazardous (designated) noncontact cooling water	2	Major
	4	Minor
	. 1	General
Nonhazardous (designated) process waste (produced as part of	1	Minor
industrial/manufacturing process)		
Nonhazardous (designated) stormwater runoff	. 2	Major
-	34	Minor
Hazardous noncontact cooling water	1	Major
Hazardous contaminated groundwater	6	Minor
-	6	General
Hazardous stormwater runoff	2	Major
Nonhazardous (designated) washwater waste (photo reuse washwater, vegetable washwater)	1 .	Minor
Nonhazardous (designated) domestic sewage	1	Major
Nonhazardous (designated) filter backwash brine waters	2	Minor
Nonhazardous wastes from dewatering, rec. lake overflow, swimming pool	5	General
wastes, water ride wastewater, or groundwater seepage		l
Nonhazardous filter backwash brine waters	1	General
Nonhazardous contaminated groundwater	1	General
Inert wastes from dewatering, rec. lake overflow, swimming pool wastes, water ride wastewater, or groundwater seepage	14	General

Types of permitted wastes discharged into the Dominguez Channel WMA:

Hazardous wastes are those influent or solid wastes that contain toxic, corrosive, ignitable, or reactive substances (prior to treatment or disposal) managed according to applicable Department of Health Services standards

Designated wastes are those influent or solid wastes that contain nonhazardous wastes (prior to treatment or disposal) that pose a significant threat to water quality because of their high concentrations

Nonhazardous wastes are those influent or solid wastes that do not contain soluble pollutants or organic wastes (prior to treatment or disposal) and have little adverse impact on water quality

Inert wastes are those influent or solid wastes that do not contain soluble pollutants or organic wastes (prior to treatment or disposal) and have little adverse impact on water quality

2.1-2

Major discharges are POTWs with a yearly average flow of over 0.5 MGD or an industrial source with a yearly average flow of over 0.1 MGD and those with lesser flows but with acute or potential adverse environmental impacts.

Minor discharges are all other discharges that are not categorized as a Major. Minor discharges may be covered by a general permit, which are issued administratively, for those that meet the conditions specified by the particular general permit.

About one-half of the 141 NPDES discharges to Dominguez Channel; the rest go to the LA/LB Harbor complex.

Of the 424 dischargers enrolled under the general industrial storm water permit in the watershed, the largest numbers are located in the cities of Gardena, Wilmington, Torrance, and Carson, along Dominguez Channel. Warehousing, auto wrecking, and metal plating are a large component of these businesses. About half of the facilities are greater than one acre in size and about 80 of them are larger than 10 acres.

There are 115 sites enrolled under the construction storm water permit. The majority are along Dominguez Channel and are commercial sites; about a quarter of them occur on sites of larger than ten acres.

Two areas within Los Angeles Harbor are considered to be toxic hot spots under the <u>BPTCP</u>: Dominguez Channel/Consolidated Slip, based on sediment concentrations of DDT, PCB, cadmium, copper, lead, mercury, zinc, dieldrin, chlordane (all exceed sediment quality guidelines), sediment toxicity, and degraded benthic infaunal community; and Cabrillo Pier area, based on sediment

Potential sources of pollution:

- Historical deposits of DDT and PCBs in sediment
- Discharges from POTW & refineries
- Spills from ships and industrial facilities
- Leaching of contaminated groundwater
- Stormwater runoff

concentrations of DDT, PCB and copper, sediment toxicity and issuance of a human health (fishing) advisory for DDT and PCB in white croaker and exceedances of National Academy of Science guidelines for DDT in fish and shellfish. Several locations have been listed as sites of concern under the BPTCP: Inner Fish Harbor, due to sediment concentrations of DDT, PCB, copper, mercury and zinc and sediment toxicity (not recurrent); Kaiser International, due to sediment concentrations

of DDT, PCB, PAH, copper and endosulfan; Hugo Neu-Proler, due to PCB sediment concentrations; Southwest Slip, due to sediment concentrations of DDT, PCB, PAH, mercury, and chromium, and sediment toxicity (not recurrent); Cerritos Channel, due to sediment concentrations of DDT, PCB, metal, chlordane, TBT, sediment toxicity and accumulation in mussel tissue; Long Beach Outer Harbor, due to sediment concentrations of DDT and chlordane and sediment toxicity (not recurrent); and West Basin, due to sediment concentrations of DDT and PCB, sediment toxicity (not recurrent) and accumulation in clam tissue. There is need for further monitoring in all of these areas to clarify their status. Potential sources of these materials are considered to be historical deposition, discharges from the nearby POTW (especially for metals), spills from ships and industrial facilities, as well as stormwater runoff. Many areas of the harbors have experienced soil and/or groundwater contamination, which may result in possible transport of pollutants to the harbors' surface waters. Dredging and disposal of contaminated sediments and source control of pollutants in the harbors will be a major focal point for the <u>Contaminated Sediment Task Force</u> described further in the Region-wide Section of this document.

Los Angeles Inner Harbor

Although the area is dramatically cleaner now than twenty-five years ago, parts of LA Inner Harbor are still suffering the effects of historic deposits of pollutants in the sediment and current point and nonpoint source discharges. Fish caught in the East Basin have exhibited histopathological abnormalities (liver lesions). The abnormalities are indicative of aromatic and chlorinated hydrocarbon contamination. There is also significant degradation in the biological community of a part of Inner Harbor with high levels of PCB and DDT; and toxicity of the surface water microlayer of one part of the harbor to a test fish species (larval kelp bass). Additionally, Cal-EPA's Office of Environmental Health Hazard Assessment now advises against consumption of white croaker in the harbor and recommends no more than one meal every two weeks of black croaker, queenfish, and surfperches if caught in the harbor. On the other hand, the benthic community in many other areas of the inner harbor are healthy and sediments, though high in many pollutants, do not cause a great deal of toxicity in controlled lab tests.

LA Inner Harbor is on the 1998 303(d) list due to DDT, metals, PAHs, chlordane, TBT, and PCBs. Some of the contamination in sediment is historic with resuspension potential. Dominguez Channel was the recipient of runoff from the Montrose Chemical Facility which manufactured DDT for several decades until the early 1970s. There are also mostly nonpoint source inputs from several problem sites, spills, and storm drain runoff. The problems tend to be exacerbated by the poor circulation and flushing. The Port is in the process of filling in a large part of Outer Harbor and deepening some channels as part of their "2020 Plan". Pier 400, a 590-acre site of new land created by diking and filling harbor waters, was completed in April 2000. As a result, the potential exists for greater stagnation and more problems from deposition of new contaminants.

Data from the <u>State Mussel Watch</u> (SMW) Program have documented high levels of metals, PCBs, TBT, and PAHs in mussel tissue at several locations in LA Inner Harbor. The Bay Protection and Toxic Cleanup Program (BPTCP) has found a number of inner harbor areas with elevated pollutant levels but a smaller number of those have exhibited sediment toxicity.

Sediment data collected by Regional Board staff, the Port of LA, and various other researchers, have revealed several areas of heavy contamination with metals, PCBs, and DDT, and occasionally PAHs. Regional Board data show that the level of contamination within particular regions of the inner harbor vary considerably from site to site. Additionally, it is difficult to separate the effects of historic contamination from current inputs. Bight'98 included samples within harbors, including a number of stations in LA/LB Harbor; toxicity, sediment chemistry, and benthic data reports should be available early in 2002.

Dominguez Channel

Little recent data exist for the Channel itself even though considerable heavy industrial facilities (including the old Montrose site) are located within the watershed. However, a consultant for Montrose conducted sediment sampling for DDT in the Channel during 1990. EPA, in a letter to Montrose, cited this data and provided a comparison of those values with NOAA's "identified concentrations of DDT in sediment associated with adverse impacts. A sediment level of 3 ppb was associated with adverse impacts in 10% (ER-L) of the data reviewed by NOAA and a level of 350 ppb total DDT was associated with adverse corporation, November 27, 1991). The consultant found DDT levels of 300 - 13,000 ppb in the Channel.

EPA stated that adverse impacts in the biological community of Dominguez Channel and Consolidated Slip would be expected.

A Regional Board study conducted in 1975 found that the aquatic biota of the Channel were largely marine in origin and were a continuation of LA Inner Harbor biota. The number and abundance of aquatic species declined with distance inland from the harbor. A fairly abrupt decline in benthic species between Alameda and Wilmington Streets was attributed to the effects of pollution. *Capitella capitata* was one of the most abundant benthic species in the area and is generally associated with polluted areas. An absence of benthic fish species adjacent to one oil refinery was considered to be indicative of oxygenpoor bottom water. There was a degraded benthic community at several stations in Consolidated Slip during BPTCP sampling.

Of major concern in the mid-1980s was discharge of zinc chromate as an additive in cooling water/boiler blowdown. There may have been some justification for that concern. Sediment sampling conducted by Regional Board staff in 1988 revealed zinc levels as high as 447 ppm, chromium as high as 67 ppm, and lead as high as 231 ppm.

Long Beach Inner Harbor

While historic contamination is a definite problem in the older parts of the harbor (including the naval base), Pier J has only recently been constructed, utilizing some highly contaminated dredge material. Some other likely problem sites include: Cerritos Channel with its inputs at times from Consolidated Slip, a creosote manufacturing site, several oil terminals, a defunct ship repair yard (and several active ones), and the naval base, which is closed, while the attached shipyard remains open.

Contamination in the LB Inner Harbor is known to be sporadic. Little information is available on contamination in Southeast Basin except for TBT water concentrations of up to 380 PPT found in a 1988 statewide study of harbors and low levels of PCBs found in mussel tissue in 1986. The most recent SMW data for the Inner Harbor show some areas of elevated DDT, most notably at those stations located in or near Cerritos Channel.

Moderate PCB levels were found in mussel tissue in front of the creosote facility located in Channel 2 and somewhat higher levels were found in Cerritos Channel which is likely related to its proximity to Consolidated Slip and other LA Harbor point and nonpoint sources. Long Beach Inner Harbor is on the 1998 303(d) list for DDT, PAHs, and PCBs, while San Pedro Bay is listed for DDT, PAHs, PCBs, and some metals.

The table below gives examples of typical data ranges which led to the listings. See <u>Table 7</u> in the Appendix for additional details on currently scheduled TMDLs as well as specific pollutants included in the TMDLs.

IMPAIRMENTS:

Impairments	Applicable Objective/Criteria	Typical Data Ranges Resulting in Impairment	303(d) Listed Waters/Reaches
Benthic comm. effects	Basin Plan narrative objective	9	Dominguez Channel Estuary (to Vermont) Los Angeles Harbor: Consolidated Slip Long Beach Harbor (part. Main Ch., SE Basin, West Basin, Pier J, and breakwater)
ChemA* (tissue)	National Academy of Science Guideline (tissue): 100 ng/g		Dominguez Channel Estuary (to Vermont) Dominguez Channel (above Vermont) Machado Lake (Harbor Lake)
chlordane (sediment & tissue)	Basin Plan narrative objective	100 ng/g (sediment)	Dominguez Channel Estuary (to Vermont) Dominguez Channel (above Vermont)
	State Board numeric objective (tissue): Max. Tissue Residue Level 1.1 ng/g	5.0 - 11.3 ng/g (tissue)	Los Angeles Harbor: Consolidated Slip Machado Lake (Harbor Lake)
DDT (sediment & tissue)	Basin Plan narrative objective	500 - 1,500 ng/g (sediment)	Dominguez Channel Estuary (to Vermont) Dominguez Channel (above Vermont)
	State Board numeric objective (tissue): Max. Tissue Residue Level 32.0 ng/g	36 - 227 ng/g (tissue)	Los Angeles Harbor: Consolidated Slip Los Angeles Harbor (part. Main Ch., Fish Hbr, Cabrillo Pier, and breakwater) Long Beach Harbor (part. Main Ch., SE Basin, West Basin, Pier J, and breakwater) Cabrillo Beach (Inner) San Pedro Bay nearshore and offshore zone: Cabrillo Pier area Los Angeles Harbor: Southwest Slip Machado Lake (Harbor Lake)
PCBs (sediment & tissue)	Basin Plan narrative objective	500 - 1,000 ng/g (sediment)	Dominguez Channel Estuary (to Vermont) Dominguez Channel (above Vermont)
	State Board numeric objective (tissue): Max. Tissue Residue Level 2.2 ng/g	42.5 - 90.7 ng/g (tissue)	Los Angeles Harbor: Consolidated Slip Los Angeles Harbor (part. Main Ch., Fish Hbr, Cabrillo Pier, and breakwater) Los Angeles Harbor: Southwest Slip San Pedro Bay nearshore and offshore zone: Cabrillo Pier area Cabrillo Beach (Inner) Long Beach Harbor (part. Main Ch., SE Basin, West Basin, Pier J, and breakwater) Machado Lake (Harbor Lake)
aldrin (tissue)	State Board numeric objective (tissue): Max. Tissue Residue Level 0.33 ng/g		Dominguez Channel Estuary (to Vermont) Dominguez Channel (above Vermont)
dieldrin (tissue)	State Board numeric objective (tissue): Max. Tissue Residue Level 0.7 ng/g	0.9 - 2.1 ng/g (tissue)	Dominguez Channel Estuary (to Vermont) Dominguez Channel (above Vermont) Machado Lake (Harbor Lake)
sediment toxicity	Basin Plan narrative objective		San Pedro Bay nearshore and offshore zone: Cabrillo Pier area Los Angeles Harbor: Southwest Slip Los Angeles Harbor: Consolidated Slip Los Angeles Harbor (part. Main Ch., Fish Hbr, Cabrillo Pier, and breakwater) Long Beach Harbor (part. Main Ch., SE Basin, West Basin, Pier J, and breakwater)
PAHs (sediment)	Basin Plan narrative objective	2,000 - 15,000 ng/g (sediment)	Dominguez Channel (above Vermont) Dominguez Channel Estuary (to Vermont) Los Angeles Harbor: Consolidated Slip Los Angeles Harbor (part. Main Ch., Fish Hbr, Cabrillo Pier, and breakwater) Long Beach Harbor (part. Main Ch., SE Basin, West Basin, Pier J, and breakwater) San Pedro Bay nearshore and offshore zone: Cabrillo Pier area
Chromium (sediment)	Basin Plan narrative objective	100 - 200 ug/g (sediment)	San Pedro Bay nearshore and offshore zone: Cabrillo Pier area Dominguez Channel (above Vermont) Dominguez Channel Estuary (to Vermont) Los Angeles Harbor: Consolidated Slip

* ChemA refers to the sum of the chemicals aldrin, dieldrin. chlordane, endrin, heptachlor, heptachlor epoxide, HCH (including lindane), endosulfan, and toxaphene

Impairments	Applicable	Typical Data Ranges	303(d) Listed Waters/Reaches
Impaninento	Objective/Criteria	Resulting in Impairment	505(u) Listed Waters Reacines
Zinc (sediment & tissue)	Basin Plan narrative objective	150 - 510 ug/g (sediment)	Los Angeles Harbor: Consolidated Slip Dominguez Channel (above Vermont)
(Seument & ussue)		110 - 510 ug/g (tissue)	Dominguez Channel (above Vermont) Dominguez Channel Estuary (to Vermont)
			Los Angeles Harbor (part. Main Ch., Fish Hbr, Cabrillo
	1		Pier, and breakwater)
			San Pedro Bay nearshore and offshore zone: Cabrillo
			Pier area
Lead	Basin Plan narrative objective	120 - 122 ug/g (sediment)	Los Angeles Harbor: Consolidated Slip
(sediment)		120 122 dg/g (scallent)	Torrance Carson Channel
			Dominguez Channel Estuary (to Vermont)
			Dominguez Channel (above Vermont)
			Wilmington Drain
Copper	Basin Plan narrative objective	110 - 140 ug/g (sediment)	Los Angeles Harbor (part. Main Ch., Fish Hbr, Cabrillo
			Pier, and breakwater)
(sediment)			Wilmington Drain
			Dominguez Channel (above Vermont)
			Torrance Carson Channel
		·	Dominguez Channel Estuary (to Vermont)
			San Pedro Bay nearshore and offshore zone: Cabrillo Pier area
algae, eutroph.	Basin Plan narrative objective		
odors		·····	Machado Lake (Harbor Lake)
ammonia	Basin Plan narrative objective		Machado Lake (Harbor Lake)
апиноша	Basin Plan narrative objective		Machado Lake (Harbor Lake) Wilmington Drain
	Basin Plan numeric objective:	ND - 18.0 mg/l	Dominguez Channel (above Vermont)
	varies depending on pH and	14D - 18.0 mg/1	Dominguez Channel Estuary (to Vermont)
	temperature but the general		Dominguez Channel Estuary (to Verhiolit)
	range is 0.53 - 2.7 mg/l of total		
	ammonia (at average pH and		
· · ·	temp.) in waters designated		
	as WARM to protect against chronic		
	toxicity and 2.3 - 28.0 mg/l to protect		
	against acute toxicity		
tributyltin	Basin Plan narrative objective	2,000 ng/g (tissue)	Los Angeles Harbor: Consolidated Slip
			Los Angeles Harbor (part. Main Ch., Fish Hbr, Cabrillo
			Pier, and breakwater)
coliform	Basin Plan numeric objective:	33 - 160,000 MPN/100ml	Dominguez Channel (above Vermont)
·	Inland: fecal coliform not to exceed		Dominguez Channel Estuary (to Vermont)
	log mean of 200 mpn/100ml in 30-day		Torrance Carson Channel
	period and not more than 10% of		Wilmington Drain
	samples exceed 400 MPN/100ml		
	Beaches: total coliform not to exceed		
	1,000 MPN/100ml in more than 20% of		
	samples in 30 days and not more than		i i
	10,000 MPN/100ml at any time		
beach closures	Basin Plan narrative objective	2 - 11 days/year closed	Los Angeles Harbor (part. Main Ch., Fish Hbr, Cabrillo
			Pier, and breakwater)
T1	Deci Die environtionalit	······································	Cabrillo Beach (Inner)
Trash	Basin Plan narrative objective		Machado Lake (Harbor Lake)

* Chem A refers to the sum of the chemicals aldrin, dieldrin. chlordane, endrin, heptachlor, heptachlor epoxide, HCH (including lindane), endosulfan, and toxaphene

1

Type of TMDL	303(d) Listed Waters/Reaches	Year Scheduled for Completed (FY)
coliform	Dominguez Channel Dominguez Channel Estuary	02/03
	Torrance Carson Channel	
	Wilmington Drain	
coliform	Cabrillo Pier area	02/03
	Cabrillo Beach (inner)	
metals	Los Angeles Harbor: Consolidated Slip Los Angeles Harbor: Main Channel Torrance Carson Channel	06/07
	Dominguez Channel Estuary (to Vermont)	·
	Dominguez Channel (above Vermont)	
	Wilmington Drain	

CURRENTLY SCHEDULED TMDLS:

We see a need for an additional 1.1 PY as well as \$50,000 in contract dollars for FY02/03 TMDL work conducted in this watershed.

<u>Stakeholder Group</u>

The Dominguez Channel Watershed Advisory Council was formed in February 2001and meets on a monthly basis to conduct a variety of tasks including development of a Watershed Management Master Plan aimed at protecting and improving the environment and beneficial uses of the watershed. Proposition 13 funding (\$200,000) was approved by the State Water Resources Control Board for the LA County Department of Public Works to work on a watershed plan. Many members of the group are also participating in Regional Board TMDL work in the watershed. Monitoring will be a major early activity. Subcommittees have been formed to concentrate on selecting a consultant to begin writing the watershed plan, to deal with detailed technical issues, and to pursue additional funding. A website for the group is in development.

Current Activities

The following is a summary of current regional board activities in the Dominguez Channel Watershed which are expected to continue as part of the Watershed Management Initiative on a watershed basis.

CORE REGULATORY

Continuing core regulatory activities that will be integrated into the watershed management approach include (but are not limited to) necessary renewal/revision of NPDES permits. This will be a targeted watershed for the bulk of permit renewal purposes in FY 2002-03. Many permits (refineries, in particular) are being renewed this year because of backlog issues, however. There are eleven major dischargers, 65 significant or minor dischargers under individual permits, as well as 37 dischargers currently covered under general permits (additional information on permits may be found in the Appendix). Compliance inspections, review of monitoring reports, response to complaints, and enforcement actions relative to the watershed's NPDES permits will continue. A watershed-wide regional monitoring program will be created in anticipation of the next cycle. Due to limited resources, only the basic regulatory activities are performed: review of dischargers' monitoring reports, minimum

necessary inspections and sampling, issuance/ renewal of permits, levels 1 and 2 enforcement actions (noncompliance and violation notification), case handling, and answering inquiries from the public.

The Dominguez Channel Watershed Management Area falls within Los Angeles County which has been covered by a municipal storm water permit since 1990. The third five-year permit was adopted on December 13, 2001. This permit covers Los Angeles County and all the incorporated cities, except the City of Long Beach, which was issued a separate municipal storm water permit in 1999. The Los Angeles County Flood Control District is the Principal Permittee. Under the requirements of the permit, the Permittees will implement the Storm Water Quality Management Plan which includes the following components: (a) Program Management; (b) Public Information and Participation Program; (c) Industrial/Commercial Facilities Program; (d) Development Planning Program; (e) Programs for Construction Sites; (f) Public Agency Activities; and (e) Illicit Connection/Illicit Discharge Elimination Program. These programs collectively are expected to reduce pollutants in storm water discharges to the maximum extent practicable. In addition, the County will conduct a storm water monitoring program to estimate mass emissions and toxicity of pollutants in its waters, evaluate causes of toxicity, and several other components to characterize storm water discharges and measure the effectiveness of the Storm Water Quality Management Program. The permit can be downloaded from the Regional Board Storm Water website at http://www.swrcb.ca.gov/rwqcb4/html/programs/Stormwater/stormwater.html.

An important requirement of both the Los Angeles County and the City of Long Beach municipal storm water permits is implementation of the Standard Urban Storm Water Mitigation Plans (SUSMPs) and numerical design standards for Best Management Practices (BMPs), which municipalities began implementing in February 2001. The final SUSMP was issued on March 8, 2000, and amended in the permit, adopted on December 13, 2001. The SUSMP is designed to ensure that storm water pollution is addressed in one of the most effective ways possible, i.e., by incorporating BMPs in the design phase of new development and redevelopment. It provides for numerical design standards to ensure that storm water runoff is managed for water quality and quantity concerns. The purpose of the SUSMP requirements is to minimize, to the maximum extent practicable, the discharge of pollutants of concern from new and redevelopment. The requirements are very similar to the Ventura County SQUIMP.

The numerical design standard is that post-construction treatment BMPs be designed to mitigate (infiltrate or treat) storm water runoff from the first ¾ inch of rainfall, prior to its discharge to a storm water conveyance system. Other standards also apply; additional information on the SUSMP may be found on the Regional Board Storm Water website at

http://www.swrcb.ca.gov/rwqcb4/html/news/susmp/susmp_details.html.

MONITORING AND ASSESSMENT

In anticipation of the need for preparation of a State of the Watershed Report during the permit renewal time period, the Board's regional database's charting and mapping capabilities will be utilized to begin an assessment of available water and sediment quality information.

The BPTCP has identified two areas in the harbors as "toxic hot spots" based on sediment contamination. Staff have completed a cleanup plan for these areas; this plan is part of the Consolidated Plan for the state's toxic hot spots approved recently by State Board. Cleanup/remediation alternatives identified include dredging, in-situ capping, and treatment; however, dedicated funding has not been provided by the state for cleanup actions. Continuing Regional Board activities include working to insure cleanup of

contaminated land sites which may affect harbor waters, issuance of waste discharge requirements, where appropriate, and control/treatment of stormwater runoff. Of those areas identified as candidate sediment toxic hot spots, there is about 25,000 to 50,000 cubic yards of contaminated sediments in the Cabrillo Pier area; removal by dredging and disposal would cost 0.5 to \$5 million; however, remediation there isn't recommended until Consolidated Slip contaminated sediments are cleaned up. The Consolidated Slip/Dominguez Channel area has about 50,000 cubic yards of contaminated sediments and would take \$1 to 5 million to dredge. More sampling would be needed prior to any dredging in order to develop a detailed dredging plan. Also, post-remediation monitoring would be needed. This area is part of an EPA-designated Superfund site and EPA is working with the Montrose Chemical Corporation to try and reach a settlement for damages due to DDT-contaminated runoff from the Torrance manufacturing facility.

This watershed will be the focus of SWAMP monitoring for FY01/02. The WMA has been divided into six subareas based on characteristics of the area in order to simplify sampling design: (1) headwater streams, (2) the inner and outer harbors of LA and LB, (3) Madrona Marsh, (4) Machado Lake, (5) the Dominguez Channel estuary, and (6) the upper channelized Dominguez Channel above normal tidal influence. The sampling design is still under development, however, if funding constraints are not restrictive, each of the six areas will be sampled to fill in the incomplete data relevant to each area. For example, information on Machado Lake water quality is outdated and the lake is posted for fishing, therefore, studies will include fish tissue analysis in conjunction with water column chemistry and toxicity, sediment chemistry and toxicity, and pathogens. A different sampling strategy will be undertaken for the LA/LB harbor complex. Sampling there will include five weeks of coliform and pathogen testing in the summer and winter, water column toxicity and chemistry, metals chemistry, PAH analysis, and potential TIEs. The ability to break down this watershed into subareas based on characteristics of the area identified allow staff to devise sampling plans and monitor for constituents in relation to each area. The focus will be on a randomized probabilistic sample design as modeled after the USEPA's EMAP program, especially for the harbor area. The triad approach (toxicity, chemistry, and benthic community) will be utilized where possible.

NONPOINT SOURCE PROGRAM

Staff will pursue starting a general stakeholder group in the watershed to address nonpoint source issues. Staff have performed inspections of commercial fishing operations in the Los Angeles Harbor area and educated personnel regarding negative impacts of discharges to the harbor. Since these inspections, staff have initiated some enforcement actions.

BASIN PLANNING

Basin Planning activities will include continued participation in both internal and external watershed planning efforts and further incorporation of watershed management and principles and watershed-specific priorities into future updates of the Basin Plan, where appropriate.

Several high priority issues were identified in the 2001 Triennial Review which affect this watershed management area and will require Basin Planning resources. As in all watersheds, adopting TMDLs as Basin Plan amendments is required under the Consent Decree with an estimated resource need of 0.5 PY/TMDL. This is considered a currently funded activity. Another task identified by the 2001 Triennial Review which can be accomplished at current funding levels involves evaluating specific proposals for changes to beneficial uses. The top one to three beneficial use revisions would then be addressed over

the next three years at 0.1 PY/addition. There are a number of beneficial uses that have been suggested for inclusion with those for Machado Lake including warmwater habitat, wildlife habitat, contact recreation, and noncontact recreation. A suggested addition to the Dominguez Channel estuary beneficial uses list is shellfish harvesting.

Comments on watershed issues in CEQA documents for the highest priority projects will continue to be prepared; this is currently an unfunded program.

<u>Near-term Activities</u>

Specific resource needs are described in the Region-wide Section of this document.

Permits in this watershed will be renewed in FY 2002/03. Continuing core regulatory activities include compliance inspections, review of monitoring reports, response to complaints, and enforcement actions as needed relative to the watersheds NPDES permits. A watershed-wide regional monitoring program will be created in anticipation of the next cycle.

A preliminary review of resources for core regulatory activities against cost factors has determined that our region is seriously underfunded for our baseline program. We will be seeking more funding for our core program activities.

The Dominguez Channel and Los Angeles/Long Beach Harbors WMA, as the targeted watershed in FY 02/03, will need staff resources (0.75 PY/year) to collect, analyze, and store data for a State of the Watershed Report and TMDL development.

We will maintain involvement with stakeholder activities and pursue funding options, especially those involving implementation of nonpoint source measures (coordinate 205(j) and 319(h) activities) as well as other outreach activities such as speeches, meetings, and participation in environmental events. As resources permit, we will also work with stakeholders to implement provisions of the Coastal Zone Act Reauthorization Amendments.

Potential Mid- to Long-term Activities

As may be the case in other industrial areas with extensive sediment contamination, development of regional sediment quality guidelines would be very valuable. The CSTF is developing an electronic database of relevant local sediment monitoring data to be used for this purpose. Development of sediment quality guidelines should be completed by January 2003. Basin Planning efforts may be focused on better defining beneficial uses in the area and implementing the State Bays and Estuaries Plan adopted in 2000. We also anticipate discharger requests for development of site-specific objectives for a number of constituents that will be included in the new Bays and Estuaries Plan. An assessment of existing data will be needed as part of this task.

Additional long-term activities include:

- Development of a watershed-wide monitoring program
- Consideration and implementation of TMDL-related issues

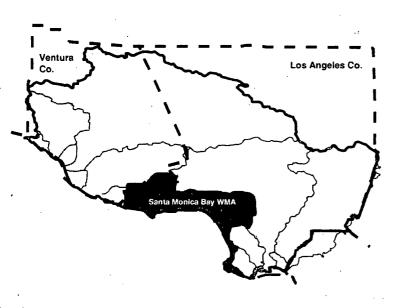
2.1-11

- Further evaluate beneficial uses throughout the watershed
- Restoration of habitat following improvements in water quality
- Implementation of biological monitoring
- Development of sediment quality objectives (unfunded 2001 Triennial Review high priority)
- Explore options for, and implement, sediment cleanup/removal

2.2 SANTA MONICA BAY WMA

This was the targeted watershed for permitting purposes in FY1996/97 and will be targeted again in FY03/04.

Overview of WMA



The Santa Monica Bay Watershed Management Area (WMA), which encompasses an area of 414 square miles, is quite diverse. Its borders reach from the crest of the Santa Monica Mountains on the north and from the Ventura-Los Angeles County line to downtown Los Angeles. From there it extends south and west across the Los Angeles plain to include the area east of Ballona Creek and north of the Baldwin Hills. South of Ballona Creek the natural drainage area is a narrow strip of wetlands between Playa del Rey and Palos Verdes. The WMA includes several watersheds, the two largest being Malibu Creek to the north and Ballona Creek to the south. The Malibu

Creek area contains mostly undeveloped mountain areas, large acreage residential properties and many natural stream reaches while Ballona Creek is predominantly channelized, and highly developed with both residential and commercial properties.

As a nationally significant water body, Santa Monica Bay was included in the National Estuary Program in 1989. It has been extensively studied by the Santa Monica Bay Restoration Project (SMBRP) and a watershed plan was developed in 1995. The Santa Monica Bay Watershed Council was formed in 1994 to oversee implementation of the Plan. The Restoration Project staff will be coordinating with Regional Board staff to carry out the Board's watershed approach in the Santa Monica Bay Watershed.

Water Quality Problems and Issues

Though relatively small in its size compared with watersheds in other parts of the country, the Santa Monica Bay WMA embraces a high diversity in geological and hydrological characteristics, habitat features, and human activities. Almost every beneficial use defined in the Basin Plan is identified in water bodies somewhere in the WMA. Yet many of these beneficial uses have been impaired for years. While some of the impaired areas are showing signs of recovery, beneficial uses that are in relatively good condition still face the threat of degradation.

Existing and potential beneficial use impairment problems in the watershed fall into two major categories: human health risk, and natural habitat (wildlife) degradation. The former are issues primarily associated with recreational uses of the Santa Monica Bay. The latter are issues associated with terrestrial, aquatic, and marine environments. Pollutant loadings that originate from

Beneficial Uses in the WMA:

All of the beneficial uses defined in the Basin Plan for the Region occur somewhere in this Watershed Management Area except for BIOL (preservation of biological habitats)

human activities are common causes of both human health risks and habitat degradation.

Permitted discharges:

- 191 NPDES discharges including: seven major NPDES permit discharges, three POTWs (two direct ocean discharges), one refinery, and three generating stations; 23 are minor discharges
- 161 dischargers covered under general permits
- 103 dischargers covered by an industrial storm water permit
- 113 dischargers covered by a construction storm water permit

Of the major NPDES dischargers in the Santa Monica Bay WMA, the three POTWs (particularly the two direct ocean discharges) are the largest <u>point sources</u> of pollutants to Santa Monica Bay. Pollutants from the minor discharges have been estimated to contribute less than two percent of the total pollutants being discharged to the Bay.

Types of permitted wastes discharged into the Santa Monica Bay WMA:

Nature of Waste Prior to Treatment or Disposal	# of Permits	Types of Permits
Nonhazardous (designated) contaminated groundwater	3	Minor
	4	General
Nonhazardous (designated) contact cooling water	1	Major
Nonhazardous (designated) domestic sewage & industrial waste	3	Major
Nonhazardous (designated) domestic sewage	2	Minor
Nonhazardous (designated) filter backwash brine waters	1	Minor
Hazardous stormwater runoff	1	Major
Nonhazardous (designated) wastes from dewatering, rec. lake overflow,	. 11	Minor
swimming pool wastes, water ride wastewater, or groundwater seepage	120	General
Nonhazardous (designated) process waste (produced as part of	2	Major
industrial/manufacturing process)		
Nonhazardous (designated) stormwater runoff	2	Minor
Hazardous contaminated groundwater	16	General
Nonhazardous noncontact cooling water	· 1	General
Nonhazardous (designated) noncontact cooling water	4	Minor
	1	General
Nonhazardous contaminated groundwater	1	General
Nonhazardous wastes from dewatering, rec. lake overflow, swimming pool	3	General
wastes, water ride wastewater, or groundwater seepage		1
Nonhazardous contaminated soil	1	general
Inert wastes from dewatering, rec. lake overflow, swimming pool wastes,	10	General
water ride wastewater, or groundwater seepage)		

Hazardous wastes are those influent or solid wastes that contain toxic, corrosive, ignitable, or reactive substances (prior to treatment or disposal) managed according to applicable Department of Health Services standards

Designated wastes are those influent or solid wastes that contain nonhazardous wastes (prior to treatment or disposal) that pose a significant threat to water quality because of their high concentrations

Nonhazardous wastes are those influent or solid wastes that do not contain soluble pollutants or organic wastes (prior to treatment or disposal) and have little adverse impact on water quality

Inert wastes are those influent or solid wastes that do not contain soluble pollutants or organic wastes (prior to treatment or disposal) and have little adverse impact on water quality

Major discharges are POTWs with a yearly average flow of over 0.5 MGD or an industrial source with a yearly average flow of over 0.1 MGD and those with lesser flows but with acute or potential adverse environmental impacts.

Minor discharges are all other discharges that are not categorized as a Major. Minor discharges may be covered by a general permit, which are issued administratively, for those that meet the conditions specified by the particular general permit.

The majority of the 191 NPDES discharges to the Santa Monica Bay WMA go to Ballona Creek (157).

Of the 103 dischargers enrolled under the general industrial storm water permit in the watershed, the largest numbers are located in the cities of Los Angeles and Torrance. Maintenance yards, recycling facilities, and electronics are a large component of these businesses. About half of the facilities are greater than one acre in size and about one-third of them are larger than 10 acres.

There are a total of 113 construction sites enrolled under the construction storm water permit. Twentyeight of these sites are in the Malibu Creek Watershed. The sites are fairly evenly divided between commercial and residential. About one-half of them occur on sites that are larger than ten acres.

A considerable number of monitoring programs have been implemented in the Santa Monica Bay WMA, particularly over the last twenty years. Sampling efforts tend to center around assessing urban runoff effects in general along the coastline and reservoirs of PCBs and DDT contaminated sediment in the area of the Palos Verdes Shelf. Four statewide monitoring programs, <u>State Mussel Watch</u>, <u>Bay Protection and Toxic Cleanup</u>, <u>Coastal Fish Contamination Program</u> and <u>Toxic Substances Monitoring</u>, focus on biological measurements.

The data from these programs indicate that in general the open coastline is much cleaner than the Bay's enclosed waters, except with regards to DDT and PCBs on the Palos Verdes Shelf. Pollutants of particular concern are chlordane, DDT, copper, and zinc. The BPTCP has listed the Santa Monica Bay - Palos Verdes Shelf area as a toxic hot spot for DDT and PCBs human health advisories (fishing) and NAS exceedances of DDT levels in fish. Marina Del Rey is listed as a toxic hot spot due to sediment concentrations of DDT, PCB, copper, mercury, nickel, lead, zinc and chlordane, and sediment toxicity; Ballona Creek Entrance Channel is listed due to sediment concentrations of DDT, zinc, lead, chlordane, dieldrin, and chlorpyrifos, and sediment toxicity. The BPTCP listed King Harbor as a site of concern, due to sediment concentrations of DDT and PCB and sediment toxicity (not recurrent).

Urbanization has had a significant impact on the riparian and wetland resources of the watershed, primarily through filling, alteration of flows, and decrease in water quality. It is estimated that 95% of the historic wetlands of the Santa Monica Bay WMA have been destroyed, with the remaining wetlands significantly degraded.

Although groundwater accounts for only a limited portion of the Santa Monica Bay WMA's supply of fresh water, the general quality of groundwater in the watershed has degraded from background levels.

Greater Santa Monica Bay

Santa Monica Bay is heavily used for fishing, swimming, surfing, diving etc., activities classified as water contact recreation (REC-1). However, the ability for people to enjoy these activities has been lost to a certain degree because of the real or perceived risk to human health. The primary, and also the best documented, problems are acute health risk associated with swimming in runoff-contaminated surfzone waters, and chronic (cancer) risk associated with consumption of certain sport fish species in areas impacted by DDT and PCB contamination.

The general public has also been concerned about potential health risks associated with the consumption of contaminated seafood from Santa Monica Bay. This is the primary pathway through which humans are exposed to toxic chemicals found in the marine environment. Recent studies, however, have shown that health risks are limited to consumption of certain seafood species found at certain locations.

One of the most evident impacts in marine habitats is sediment contamination and damage to marine life that the contaminants cause when they are released from the sediment (through natural fluctuations or through disturbance of the sediment) into the food chain. Organic compounds such as DDT, PCBs,

Major Issues of Concern in Greater Santa Monica Bay

- Acute health risk associated with swimming in runoffcontaminated surfzone waters
- Chronic risk associated with consumption of certain sport fish species in areas impacted by DDT and PCB contamination
- Reduction of loadings from the two major POTWs in light of projected population increases
- Other impacts from urban runoff/storm water
- Historic deposits of DDT and PCBs in sediment; high levels in fish (Palos Verdes Shelf a Superfund site)
- Loadings of pollutants from other sources: sediment
- resuspension, atmospheric deposition
- The need to have a better understanding of the Bay's resources

polycyclic aromatic hydrocarbons (PAHs), chlordane, and tributyltin (TBT) are found in sediments in concentrations that are harmful to marine organisms at various locations in the Bay. Also found in Bay sediments are heavy metals such as cadmium, copper, chromium, nickel, silver, zinc, and lead. The major historic sources of sediment contamination have been wastewater treatment facilities; thus the accumulations are highest near treatment plant outfalls off of Palos Verdes and Playa del Rey.

Bioaccumulation of DDT in white croaker, dover sole, and California brown pelicans are well-known examples of the impacts caused by sediment contamination. Prior to the 1980s, high concentrations

of DDT were found in muscle tissues of these organisms. DDT in these organisms was implicated in fin erosion and other diseases in fish as well as eggshell thinning and subsequent species decline in the California brown pelican.

Malibu Creek Watershed

The most recent Water Quality Assessment Report finds water quality in some streams within the Malibu Creek Watershed is impaired by nutrients and their effects, coliform and their effects, trash, and, in some instances, metals. While natural sources contribute, nonpoint source pollution from human activities is strongly implicated including ill-placed or malfunctioning septic systems and runoff from horse corrals. Nutrient inputs are also contributed by urban runoff and the POTW which discharges tertiary-treated effluent into the Creek about five miles upstream of Malibu Lagoon.

Major Issues of Concern in Malibu Creek Watershed

- Excessive freshwater, nutrients, and coliform in lagoon; contributions from POTW
- Urban runoff from upper watershed
- Impacts to swimmers/surfers from lagoon water
- Septic tanks in lower watershed
- Appropriate restoration and management of lagoon
- Access to creek and lagoon by endangered fish (steelhead trout and tidewater goby)

A nutrient TMDL for the mainstem of the Creek is in progress although ecologically-relevant nutrient objectives are lacking. A study recently completed by UCLA provided recommendations which should lead to more effective management of the Lagoon and its resources as the restoration process continues.

Historically, the Lagoon was much larger than its current day size. Although the flow dynamics of the Creek as well as the ocean's influence on the Lagoon in the past can only be extrapolated, it is likely Creek flow was much less than today during the dry season, partially due to increased imported

water demands upstream. Marine influence may have dominated, keeping the lagoon entrance open much of the year as occurs in the larger Mugu Lagoon to the north. An open Lagoon would have facilitated migration of the now endangered steelhead trout. And though continual Creek flow was likely less, more of the watershed was available for the trouts' use, at least prior to the construction of Rindge Dam in the 1920's. Most important, during the dry season there would be access to deep shaded pools in many parts of the watershed where the fish could mature until rain created the flows needed to reach the ocean.

Today, the flow regime is quite different and now a major issue of concern. Both increased urban runoff from the more developed upper watershed and discharges from the POTW have increased baseline flows. However, recently the POTW which discharges to Malibu Creek came under a discharge prohibition starting each April 15 through November 15 of each year, except during times of plant upset, storm events, or the existence of minimal streamflow conditions that require flow augmentation in Malibu Creek to sustain endangered species. In the long-run, this discharge prohibition may have many other implications on water quality and quantity in the Creek and Lagoon.

The lagoon size is much reduced from historic times and it currently remains closed much of the year except for during the winter when ocean influences breach the sandbar and Creek flows help maintain the opening. This had led to decreasing salinity or, at times, greatly fluctuating salinity which has disturbed efforts to restore the Lagoon. This also leads to elevated groundwater levels adjacent to the lagoon, assuring failure of septic systems in the area. Additionally, surfing and swimming is popular off the beaches in the immediate area and there is considerable concern over contaminated Lagoon water reaching these people.

Ballona Creek Watershed

The most recent Water Quality Assessment Report indicates impairment in this watershed due to coliform and its effects such as shellfish harvesting advisories; trash; PCBs and pesticides of historical origin such as DDT, chlordane, and dieldrin, as well as their effects such as sediment toxicity; metals such as lead, silver, arsenic, copper, cadmium, and zinc, as well as their effects such as water column toxicity; and tributyltin.

Ballona Creek is completely channelized to the ocean except for the estuarine portion which has a soft bottom. While at one time it drained into a large wetlands complex, it now has no direct connection to the few wetlands remaining in the area, although tide gates exist in the channel which connect to Ballona Wetlands. However, Ballona Creek may more often affect the nearby wetlands due to wave action moving trash, suspended material and dissolved contaminants from the ocean to the nearby Ballona Wetlands and Marina del Rey Harbor within which complex Ballona Lagoon is located.

The U.S. Army Corps of Engineers (USACE) and Los Angeles County Department of Beaches and Harbors have several times conducted dredging operations in order to keep the entrance to Ballona Creek and Marina del Rey Harbor open although this is not a routine procedure. Led by the Los Angeles Basin Contaminated Sediment Task Force (for further information on this Task Force, see the Regionwide Section of this document), the USACE

Major Issues of Concern in Ballona Creek Watershed and Wetlands

- Trash loading from creek
- Wetlands restoration
- Sediment contamination by heavy metals from creek to Marina del Rey Harbor and offshore)
- Toxicity of both dry weather and storm runoff in creek
- High bacterial indicators at mouth of creek

is conducting a study to identify sources of heavy metals loadings within the watershed. The results of the study could provide useful information to develop a TMDL for selected heavy metals.

Both dry weather and storm runoff from the main channel and two major tributaries were found to be toxic to marine organisms. Toxicity was also found during storms in the ocean near the mouth of Ballona Creek. Preliminary investigations showed that the sources of toxicity varied, and were associated with metals on one occasion and with organic chemicals on another occasion. Further efforts are needed to identify the sources of toxicity.

Bacterial indicator levels measured at stations near the mouth of Ballona Creek frequently exceed the level of concern. As a result, warning signs are posted permanently on each side of the Creek. The number of beach closures due to sewage spills rose again in 1998 after a long declining trend over the last ten years. The standards used to determine whether a beach should be closed are now based on AB411 and, since its passage, a greater number of beach closures have been seen statewide.

The BPTCP lists the Ballona Creek Entrance Channel and Marina del Rey back channels as Toxic Hot Spots; however, since they are not high priority sites, the Regional Board have not yet developed preliminary remediation plans or cost estimates.

Other Urban Watersheds

The most recent Water Quality Assessment Report indicates impairment in many of these smaller drainages, which discharge directly to the ocean, due to one or several of the following: coliform, ammonia, lead, copper (and toxicity likely associated with metals), trash, and low dissolved oxygen. Due to the frequency of high bacterial indicator levels, warning signs are posted permanently at many of these locations (i.e., storm drain outlets). It should be noted that there are plans to divert many of these storm drains to the sewer system during dry weather.

IMPAIRMENTS:

The table below gives examples of typical data ranges which led to the 1998 303(d) listings. See <u>Table 7</u> in the Appendix for additional details on currently scheduled TMDLs as well as specific pollutants included in the TMDLs.

Impairments	Applicable Objective/Criteria	Typical Data Ranges Resulting in Impairment	303(d) Listed Waters/Reaches
beach closures	Basin Plan narrative objective	1 - 15 days/year closed	Marina Del Rey Harbor Beach Santa Monica Bay beaches
swimming restrictions	Basin Plan narrative objective		Malibu Lagoon
shellfish harvesting adv.	Basin Plan narrative objective		Malibu Lagoon Ballona Creek Estuary
enteric viruses	Basin Plan narrative objective Ma Pic		Malibu Lagoon Pico Kenter Drain Ballona Creek
pathogens	Basin Plan narrative objective		Palos Verdes Shoreline Point Beach

Impairments	Applicable Objective/Criteria	Typical Data Ranges Resulting in Impairment	303(d) Listed Waters/Reaches
coliform	Basin Plan numeric objective:	Exceedances occurring on up to	Marina Del Rey Harbor Beach
	Inland: fecal coliform not to exceed	53% of sample dates	Marine del Rey Harbor - Back Basins
	log mean of 200 mpn/100ml in 30-day	·	Medea Creek Reach 2 (abv. confl. with
	· · ·		Lindero)
	period and not more than 10% of		Medea Creek Reach 1 (lake to confl. with
			Lindero)
	samples exceed 400 MPN/100ml		Las Virgenes Creek
	Beaches: total coliform not to exceed		Malibu Lagoon
	1,000 MPN/100ml in more than 20% of		Malibu Creek: lagoon to Malibu Lake
	samples in 30 days and not more than		Stokes Creek
	10,000 MPN/100ml at any time		Lindero Creek Reach 1
			Lindero Creek Reach 2 (above lake)
	*		Palo Comado
			Santa Monica Bay beaches
			Santa Monica Canyon
			Ashland Avenue Drain
			Sepulveda Canyon
			Pico Kenter Drain
			Ballona Creek Estuary
			Ballona Creek
lgae	Basin Plan narrative objective		Malibu Creek: Lagoon to Malibu Lake
•			Las Virgenes Creek
			Lindero Creek Reach 2 (above lake)
			Medea Creek Reach 2 (aby. confl. with
			Lindero)
.:			Medea Creek Reach 1 (lake to confl. with
			Lindero)
			Lindero Creek Reach 1
			Malibou Lake
			Lake Lindero
			Westlake Lake
			Lake Sherwood
utroph.	Basin Plan narrative objective		Malibu Lagoon
au opn.	basin Fian narauve objective		Malibou Lagoon Malibou Lake
•			Lake Lindero
			Westlake Lake
			Lake Sherwood
	Desis Dise session at institut		
innatural scum/foam	Basin Plan narrative objective		Malibu Creek: lagoon to Malibu Lake
			Las Virgenes Creek
			Lindero Creek Reach 2 (above lake)
		· · · · · · · · · · · · · · · · · · ·	Lindero Creek Reach 1
mmonia	Basin Plan narrative objective		Westlake Lake
-			Lake Sherwood
	Basin Plan numeric objective:	ND - 5.77 mg/l	Sepulveda Canyon
	varies depending on pH and		Pico Kenter Drain
	temperature but the general		
	range is 0.53 - 2.7 mg/l of total		
	ammonia (at average pH and		
	temp.) in waters designated		
· · · ·	as WARM to protect against chronic		
	toxicity and 2.3-28.0 mg/l to protect		
	against acute toxicity		
dors ·	Basin Plan narrative objective		Lake Lindero
ow DO.	Basin Plan narrative objective		Las Virgenes Creek
rganic enrichment	Dusta i nai marative objective		Malibou Lake
- Parrie All Maintent	Basin Plan numeric objective:	01 103 mall (man of 4.0 + 4.5)	Westlake Lake
		$0.1 - 19.3 \text{ mg/l} (\text{mean of } 4.9 \pm 4.5)$	Lake Sherwood
	annual mean greater than 7.0 mg/l		
······································	no single sample less than 5.0 mg/l		Ashland Avenue Drain
ash	Basin Plan narrative objective		Ballona Wetland
	2		Ballona Creek
			Medea Creek Reach 2 (abv. confl. with
			Lindero)
			Medea Creek Reach 1 (lake to confl. with
		,	
		,	
			Lindero)
			Lindero) Lake Lindero
			Lindero) Lake Lindero Lindero Creek Reach 2 (above lake)
			Lindero) Lake Lindero Lindero Creek Reach 2 (above lake) Lindero Creek Reach 1
			Lindero) Lake Lindero Lindero Creek Reach 2 (above lake)

Impairments	Applicable Objective/Criteria	Typical Data Ranges Resulting in Impairment	303(d) Listed Waters/Reaches
mercury	USEPA water quality criteria: 0.012 ug/1	1.0 ug/l (maximum - water)	Santa Monica Bay Nearshore and Offshore Zone
(water & tissue)			Lake Sherwood
	State Board numeric objective (tissue): Max Tissue Besidue Level 1 000 pa/a		Triunfo Cyn Creek Reach 1 Triunfo Cyn Creek Reach 2
lead			Marina del Rey Harbor - Back Basins
(water & sediment)	LICEDA	91 - 240 ug/l (water)	Topanga Cyn Creek Sepulveda Canyon
	USEPA water quality criteria: varies based on hardness but	91 - 240 ug/1 (water)	Pico Kenter Drain
	typically 3.2 - 25 ug/l		Santa Monica Bay Nearshore and Offshore
			Zone Ballona Creek
			Ballona Creek Estuary
			Santa Monica Canyon Westlake Lake
			Triunfo Cyn Creek Reach 1
			Triunfo Cyn Creek Reach 2
cadmium	Basin Plan narrative objective		Ballona Creek Santa Monica Bay Nearshore and Offshore
(sediment)			Zone
copper	Basin Plan narrative objective	100 ng/g (tissue)	Santa Monica Bay Nearshore and Offshore
(sediment, tissue,	· · · · · · · · · · · · · · · · · · ·		Zone Marina del Rey Harbor - Back Basins
& water)	USEPA water quality criteria:	117 - 293 ug/l (water)	Ballona Creek
	varies based on hardness but	-	Pico Kenter Drain
	typically 12 - 47 ug/l		Westlake Lake Malibou Lake
		_	Lake Calabasas
nickel (sediment)	Basin Plan narrative objective	***	Santa Monica Bay Nearshore and Offshore Zone
silver (sediment)	Basin Plan narrative objective		Santa Monica Bay Nearshore and Offshore
Sirver (Sedification)			Zone Ballona Creek
arsenic	State Board numeric objective (tissue):		Ballona Creek
(tissue)	Max. Tissue Residue Level 200 ng/g		Ballona Wetland
zinc	Basin Plan narrative objective	500 ng/g (sediment)	Santa Monica Bay Nearshore and Offshore Zone
(tissue &		500 ng/g (tissue)	Marina del Rey Harbor - Back Basins
sediment)			Ballona Creek Estuary
	USEPA water quality criteria:	8 - 38 ug/l	Lake Calabasas
selenium (water)	5.0 ug/l	8 - 50 dg i	Medea Creek Reach 2 (abv. confl. with
	-		Lindero)
			Medea Creek Reach 1 (lake to confl. with Lindero)
			Las Virgenes Creek
			Lindero Creek Reach 2 (above lake)
tributyltin	Basin Plan narrative objective	6,000 ng/g (tissue)	Ballona Creek
(sediment & tissue)			Marina del Rey Harbor - Back Basins
toxicity	Basin Plan narrative objective		Ballona Creek Ashland Avenue Drain
			Pico Kenter Drain
benthic comm. effects	Basin Plan narrative objective	•	Marina del Rey Harbor - Back Basins Malibu Lagoon
fish consumption advisory	Basin Plan narrative objective		Santa Monica Bay Nearshore and Offshore
	•		Zone Marina del Rey Harbor - Back Basins
sediment toxicity	Basin Plan narrative objective	·	Santa Monica Bay Nearshore and Offshore
·····			Zone Marine del Deu Harbor – Back Basint
			Marina del Rey Harbor - Back Basins Ballona Creek
			Ballona Creek Estuary
ChemA*	National Academy of Science Guideline (tissue): 100 ng/g		Ballona Creek
PAHs	Basin Plan narrative objective	5000 - 6509 ng/g	Ballona Creek Estuary
(sediment)	-		Santa Monica Bay Nearshore and Offshore

.

Impairments	Applicable Objective/Criteria	Typical Data Ranges Resulting in Impairment	303(d) Listed Waters/Reaches	
DDT (tissue)	State Board numeric objective (tissue): Max. Tissue Residue Level 32.0 ng/g	52 - 88 ng/g	Marina del Rey Harbor - Back Basins Ballona Creek Estuary Ballona Creek Santa Monica Bay Nearshore and Offshore Zone Santa Monica Bay beaches	
pesticides	Basin Plan narrative objective		Palos Verdes Shoreline Point Beach	
PCBs (sediment & tissue)	Basin Plan narrative objective	200 ng/g (sediment)	Marina del Rey Harbor - Back Basins Ballona Creek Estuary	
• •	State Board numeric objective (tissue): Max. Tissue Residue Level 2.2 ng/g	29 - 162 ng/g	Ballona Creek Malibou Lake Santa Monica Bay Nearshore and Offshore Zone Santa Monica Bay beaches	
dieldrin (tissue)	State Board numeric objective (tissue): Max. Tissue Residue Level 0.65 ng/g	4.8 - 16.8 ng/g	Ballona Creek Marina del Rey Harbor - Back Basins	
chlordane (tissue &	Basin Plan narrative objective	100 ng/g (sediment)	Ballona Creek Santa Monica Bay Nearshore and Offshor Zone	
sediment)	State Board numeric objective (tissue): Max. Tissue Residue Level 1.1 ng/g	15.3 - 55 ng/g (tissue)	Ballona Creek Estuary Marina del Rey Harbor - Back Basins Westlake Lake Malibou Lake	
exotic vegetation	Basin Plan narrative objective	· · · · · · · · · · · · · · · · · · ·	Ballona Wetland	
habitat alteration, hydromodification, reduced tidal flushing	bitat alteration, Basin Plan narrative objective dromodification,		Ballona Wetland	
lebris	Basin Plan narrative objective		Santa Monica Bay Nearshore and Offshore Zone	
chloride	Basin Plan numeric objective: 250 mg/l	89 - 330 mg/l (mean of 244 ± 76)	Lake Lindero	
pecific conductance	Basin Plan narrative objective	1325 - 3530 mg/l (mean of 2937 ± 747	Lake Lindero	

* ChemA refers to the sum of the chemicals aldrin, dieldrin. chlordane, endrin, heptachlor, heptachlor epoxide, HCH (including lindane), endosulfan, and toxaphene

CURRENTLY SCHEDULED TMDLS:

Type of TMDL	Listed Waters/Reaches in TMDL	Year Scheduled for Completion (FY)
trash	Ballona Wetland	01/02
	Ballona Creek	
Nutrients and their effect	Malibu Lagoon	01/02
	Malibu Creek: Lagoon to Malibu Lake	
	Lindero Creek Reaches 1 and 2	
	Las Virgenes Creek	
	Medea Creek Reaches 1 and 2	
	Malibou Lake	
	Lake Lindero	
	Westlake Lake	
· · · · · · · · · · · · · · · · · · ·	Lake Sherwood	
coliform and its effect	Medea Creek Reaches 1 and 2	01/02
	Lindero Creek Reaches 1 and 2	
	Las Virgenes Creek	
	Malibu Lagoon	
	Malibu Creek: lagoon to Malibu Lake	
	Stokes Creek	
	Palo Comado	
coliform and its effect	Greater Santa Monica Bay beaches	01/02
	Santa Monica Canyon	
	Ashland Avenue Drain	
	Sepulveda Canyon	
	Pico Kenter Drain	

.

Type of TMDL	Listed Waters/Reaches in TMDL	Year Scheduled for Completion (FY)
coliform and its effect	Marina Del Rey Harbor Beach Marine del Rey Harbor - Back Basins	03/04
metals and their effects	Ballona Creek Ballona Creek Estuary Ballona Wetland	03/04
coliform and its effect	Ballona Creek Estuary Ballona Creek	03/04
hist. PCBs, pest. and effects	Marina del Rey Harbor - Back Basins	03/04
Metals	Santa Monica Bay Nearshore and Offshore Zone	04/05
hist. PCBs, pest. and effects	Ballona Creek Ballona Creek Estuary	04/05
Metals	Marina del Rey Harbor - Back Basins	04/05
Chlordane	Santa Monica Bay Offshore/Nearshore	05/06
Trash	Lake Lindero Las Virgenes Creek Lindero Creek Reaches 1 and 2 Malibu Creek Medea Creek Reaches 1 and 2	. 06/07

We see a need for an additional 4.2 PYs as well as \$230,000 in contract dollars for FY02/03 TMDL work conducted in this watershed.

<u>Stakeholder Groups</u>

- Malibu Creek Watershed Executive Advisory Council (with subcommittees) A number of stakeholders began meeting in the late 1980's/early 1990's in the Malibu area. Through their efforts, a list of priority issues that need to be resolved was formulated. This lead to the development of a Natural Resources Plan for the watershed which was prepared by the US Natural Resources Conservation Service. Separate task forces and subcommittees were formed under the Advisory Council, which serves as the main stakeholder forum. The Malibu Creek Watershed Executive Advisory Council consists of members from State and local agencies and organizations, environmental groups, business and dischargers, special districts and the general public. Their mission is to oversee and implement actions that will protect, enhance and restore habitats of the watershed, as well as improve water quality. The Malibu Lagoon Task Force has been quite active in oversight of the UCLA report, Lagoon Resource Enhancement and Management Study, and in prioritization of its recommendations for BMPs and wetlands restoration Also currently active are several subcommittees, including the Habitat and Species Task Force, the Water Quality and Monitoring Task Force and the Education Subcommittee. Advisory Council meetings occur every other month while subcommittees may meet intermittently or regularly.
- Santa Monica Bay Restoration Project (Watershed Council, Bay Steering Committee, Implementation Committees, and Technical Advisory Committee) The SMBRP was formed in 1989 under the National Estuary Program and is charged with the responsibility of assessing the Bay's problems, developing solutions, and identifying implementation procedures. A Bay Restoration Plan was developed and is in the process of being implemented. A Regional Board member and sometimes a staff member attend the quarterly meetings of the Watershed Council, while another staff member attends the bi-monthly Technical Advisory Committee meetings. More information about the SMBRP may be found at their website <u>http://www.smbay.org/</u>

- Ballona Creek Watershed Task Force The task force was formed in 2000 as a stakeholder group addressing water quality and habitat issues in the watershed. Its current focus is development of a Ballona Creek Watershed Management Plan, an effort funded largely by the Proposition 13 Watershed Protection Program.
- Topanga Watershed Committee The committee was formed in 1998 as a followup to previous a community group working on developing alternatives to traditional flood control measures. Their focus has expanded to include general watershed management and protection activities as well as volunteer monitoring. A draft watershed management plan is close to being finalized. Work is also proceeding to define the extent of restoration feasible to Topanga Lagoon. Design work on the preferred alternative would be funded by a Proposition 12 grant. A recently concluded 205(j) grant-funded project conducted baseline water quality monitoring for the past two years during both dry and weather. More information about this group may be found at their website http://www.topangaonline.com/twc/index.html.

Past Significant Activities

WATERSHED MANAGEMENT

The first edition of a State of the Watershed Report was produced in June 1997 which assessed water quality using data from the SMBRP and the Regional Board as well as other data provided by Watershed Council members; this document will continue to evolve and be updated.

WETLANDS PROTECTION AND MANAGEMENT

In the Malibu area, <u>The Southern California Wetlands Recovery Project</u>, funding for the Cold Creek Riparian acquisition was approved by the Coastal Conservancy in June 2001 and acquisition was completed in October 2001.

NONPOINT SOURCE PROGRAM

Ļ

A number of nonpoint source control strategies have been undertaken in the Malibu Creek Watershed. Those that involved restoration of aquatic life beneficial uses include streambank and riparian corridor habitat restoration projects funded by 319(h) monies undertaken by the Resource Conservation District of the Santa Monica Mountains and the Department of Parks and Recreation. Additionally, the Resource Conservation District has prepared a manual for horse owners in the areas detailing ways to prevent nonpoint source inputs from their land (funded by 319(h) monies). Also, the City of Calabasas is using 319(h) money to develop and coordinate a watershed education center and library. A 319(h) project involving restoration of Zuma Lagoon recently concluded. The goals of the project were: enhancement of existing native habitats, an increase in habitat diversity and expansion of freshwater marsh and willow riparian habitats through the use of native plantings, establishment of a sycamore alluvial woodland/coastal scrub habitat, and development of an interpretive area and trails that would serve to educate the public regarding the biological and cultural resources of the site.

The SMBRP report, "Making Progress: Restoration of the Malibu Creek Watershed" (January 2001) includes Table 1.3, Key Watershed Projects, Studies, Stakeholder Groups and Partnerships. It lists 17 different non-point source projects that have been implemented in the Malibu Creek Watershed over the past decade to address water quality and habitat issues.

<u>Current Activities</u>

The following is a summary of current regional board activities and strategies for dealing with point and nonpoint source pollution as well as other issues of concern in the Santa Monica Bay WMA.

CORE REGULATORY

Revisions of most of the major <u>permits</u> took place during 1997. Many of the minor discharges are now regulated under general permits. Portions of a regional ocean monitoring program are currently being implemented and other aspects of it are being developed (see Region-wide Section for additional details). Watershed (inland) regional monitoring programs are being developed with the dual purpose, in many instances, of both creating a more effective program and collecting the needed data to determine mass loading allocations. Ongoing work related to individual NPDES permits includes review and assessment of monitoring data, conducting compliance inspections, and pursuing enforcement actions if necessary. Due to limited resources, only the basic regulatory activities are performed: review of dischargers' monitoring reports, minimum necessary inspections and sampling, issuance/renewal of permits, levels 1 and 2 enforcement actions (noncompliance and violation notification), case handling, and answering inquiries from the public.

Core regulatory responsibilities also include administration of the consent decrees for full secondary treatment compliance by the City of Los Angeles and the County Sanitation Districts of Los Angeles County (CSDLAC) and a 1990 Settlement Agreement with the City of Los Angeles. Another responsibility is oversight of the approved pretreatment programs for the joint outfall system for the City of Los Angeles and the CSDLAC and oversight of the sewage collection systems. Also, given the recent surge in sewage spills into Ballona Creek, the Regional Board needs to exercise its authority through use of enforcement actions to require the City of Los Angeles to complete its planned infrastructure improvement and enhance its vigilance over the existing sewer system.

In addition, although the permit for the Tapia Water Reclamation Plant in the Malibu Creek Watershed was renewed in 1997, there were appeals and changes which resulted in the permit being revised again in December 1999. Staff continue to spend significant effort on this permit due to contentious issues such as the summer flow prohibition, and pending nutrient and total maximum daily load limitations.

However, the Regional Board also needs to encourage and support the development and implementation of innovative structural and non-structural BMPs under the municipal storm water permit. In the Ballona Creek Watershed, over the next two years, many projects funded under Proposition A will be implemented. Promoted by the SMBRP, co-permittees within the watershed have collaboratively or individually conducted pilot projects to test new catchbasin retrofit devices and the effectiveness of street sweeping methodologies. The City of Los Angeles also conducted a study of impacts of street washing in homeless-aggregated areas. The results of these studies/pilot projects may lead to possible wide application of some new BMPs over the next two years.

The Santa Monica Bay Watershed Management Area falls within Los Angeles County which has been covered by a municipal storm water permit since 1990. The third five-year permit was adopted on December 13, 2001. This permit covers Los Angeles County and all the incorporated cities, except the City of Long Beach, which was issued a separate municipal storm water permit in 1999. The Los Angeles County Flood Control District is the Principal Permittee. Under the requirements of the permit, the Permittees will implement the Storm Water Quality Management Plan which includes the following

2.2-12

components: (a) Program Management; (b) Public Information and Participation Program; (c) Industrial/Commercial Facilities Program; (d) Development Planning Program; (e) Programs for Construction Sites; (f) Public Agency Activities; and (e) Illicit Connection/Illicit Discharge Elimination Program. These programs collectively are expected to reduce pollutants in storm water discharges to the maximum extent practicable. In addition, the County will conduct a storm water monitoring program to estimate mass emissions and toxicity of pollutants in its waters, evaluate causes of toxicity, and several other components to characterize storm water discharges and measure the effectiveness of the Storm Water Quality Management Program. The permit can be downloaded from the Regional Board Storm Water website at <u>http://www.swrcb.ca.gov/rwqcb4/html/programs/Stormwater/stormwater.html</u>.

An important requirement of both the Los Angeles County and the City of Long Beach municipal storm water permits is implementation of the Standard Urban Storm Water Mitigation Plans (SUSMPs) and numerical design standards for Best Management Practices (BMPs), which municipalities began implementing in February 2001. The final SUSMP was issued on March 8, 2000, and amended in the permit, adopted on December 13, 2001. The SUSMP is designed to ensure that storm water pollution is addressed in one of the most effective ways possible, i.e., by incorporating BMPs in the design phase of new development and redevelopment. It provides for numerical design standards to ensure that storm water runoff is managed for water quality and quantity concerns. The purpose of the SUSMP requirements is to minimize, to the maximum extent practicable, the discharge of pollutants of concern from new and redevelopment. The requirements are very similar to the Ventura County SQUIMP.

The numerical design standard is that post-construction treatment BMPs be designed to mitigate (infiltrate or treat) storm water runoff from the first ¾ inch of rainfall, prior to its discharge to a storm water conveyance system. Other standards also apply; additional information on the SUSMP may be found on the Regional Board Storm Water website at

http://www.swrcb.ca.gov/rwqcb4/html/news/susmp/susmp_details.html.

MONITORING AND ASSESSMENT

Portions of a regional ocean monitoring program are currently being implemented and other aspects of it are being developed (see <u>Regionwide Section</u> for additional details). Watershed (inland) regional monitoring programs are being developed with the dual purpose, in many instances, of both creating a more effective program and collecting the needed data to determine mass loading allocations. Bight'98 and 1994 Southern California Bight Pilot Project (SCBPP) monitoring covered coastal areas (including harbors and marinas in Bight'98).

The SMBRP, with participation of the Regional Board, has been developing a new sources and loading monitoring design for point and nonpoint source ocean discharges from the Santa Monica Bay WMA/wasteshed. The overall objective of this monitoring program design, which applies to any watershed, is to produce improved estimates of loadings to the Bay in order to:

- make cost-effective trade-offs in reducing inputs of toxic pollutants
- evaluate the effectiveness over time of source control and treatment options taken to reduce inputs to the Bay
- assist in evaluating receiving water impacts

Because it is not practical to continuously monitor every stream/storm drain, the monitoring approach adopted by the municipal storm water permit is to rely on sampling of a set of mass loading stations in combination with a set of land use stations. Data collected through sampling of these stations will then

be used to calibrate models that produce mass loading estimates for a specific watershed/subwatershed. This approach is further supplemented by several monitoring programs and research projects with narrower objectives. Under the municipal storm water permit, the Los Angeles County Department of Public Works (LAC-DPW) is conducting a critical source monitoring project to estimate the relative loading from five selected facilities/sites with high potential of generating pollutants. Caltrans conducts monitoring aimed at estimating loadings from highway runoff. For the last two years, LAC-DPW has funded USC/UCBS/SCCWRP to define the dispersion zone of storm water in the nearshore ocean and to study impacts from storm water runoff by measuring sediment contamination, toxicity, and the benthic community response index in the dispersion zone. The USACE has worked with UCLA to collect storm water samples in Ballona Creek to calculate relative contributions of pollutant loadings from each tributary and major land use types. SCCWRP also has on-going efforts to investigate the loading and impacts of storm water runoff throughout the Southern California region, including creeks in the Santa Monica Mountains.

Besides information provided by these existing efforts, there are still information gaps that hinder the fulfillment of the identified monitoring objectives. Specifically, the following needs to happen during the next two years:

- A project that develops methodology for and conducts status and trend analysis using stormwater monitoring data collected under the municipal NPDES permit.
- A study that uses more frequent monitoring during different periods of a storm to generate a "pollutograph." This information will greatly improve the accuracy of pollutant loading estimates generated by modeling efforts.
- A project that resolves the issue of consistency in detection limits used by different dischargers. The Regional Board needs recommendations and rationale on the proper detection limits for each measured constituent to estimate and make comparisons of loadings from various sources (point and nonpoint sources).
- The study and application of molecular markers for storm water runoff. The marker can be used to identify the area of storm water influence and therefore aid further study if the runoff impacts in receiving water sediments.
- Toxicity Identification Evaluations to identify the sources of storm water/urban runoff toxicity.
- A study of the effectiveness of structural BMPs that are implemented using Proposition A grant money funds. Since many pollution control devices are new and considered to be pilots in the Region, the review panel for the Proposition A funds recommended that the regional Board should take on the responsibility to both monitor the progress in implementing these projects and to evaluate the effectiveness of installed devices for regional applicability.
- A study of the effectiveness of non-structural BMPs (e.g. public outreach) implemented under the municipal storm water permit. The information will be useful for developing future storm water pollution control strategies.
- Development of practical sanitation survey tools.

These projects would require either additional staff time or need to receive funding from sources such as Section 205(j) grants, State Revolving Fund (SRF), or Proposition 13.

A marine resource inventory and habitat mapping (available on CD) are two projects recently completed for Santa Monica Bay. The objectives of these projects are to produce a detailed inventory of the Bay's habitats, especially the Bay's unique and sensitive habitats that have been overlooked in past monitoring and inventory including intertidal, kelp bed, short bank, Torrance Beach, and artificial reefs. It also provides necessary baseline for the valuation (and potential damage assessment) of the Bay's habitats, for special designation (e.g. ecological reserve) of certain areas, and for planning measures against abuse and depletion by pollution, development, or excessive harvesting. Additionally, it helps to identify the "habitats of concern" or "species of concern" and identify cost-effective methods for restoration and

2.2-14

rebuilding efforts. It is anticipated that the initial mapping and inventory efforts planned by the SMBRP will identify many data gaps that need to be filled by special studies that:

- quantify the amount of substrate in the Bay and the Southern California Bight capable of supporting kelp beds
- assess the conditions of kelp habitats in the vicinity of Malibu
- analyze trends in the abundance of target species such as sea stars, owl limpets, and sea grasses based on historical surveys
- analyze trends in community composition and diversity of intertidal habitats in the Bay
- survey the abundance of resident species in the Bay
- assess the population sustainability of key commercial and sportfishing species

These studies could qualify to receive grant funding such as Section 205(j), SRF, or Proposition 13.

There are also a number of ongoing volunteer monitoring efforts underway in the WMA. They include storm event sampling at over 30 Bay storm drains coordinated by the Santa Monica BayKeeper, gutter patrol monitoring in inland neighborhoods and monitoring of Malibu Lagoon and the lower Creek for water quality and biological parameters coordinated by Heal the Bay, water quality and biological monitoring and surveys of Malibu Lagoon coordinated by the Resource Conservation District of the Santa Monica Mountains, monitoring of the upper Malibu Creek Watershed, and coliform monitoring of the surf zone off of Malibu coordinated by the Malibu Chapter of the Surfrider Foundation.

UCLA is under contract with the State Board to provide data needed for establishment of nutrient TMDLs in several watersheds within the Region including Calleguas Creek, Santa Clara River, and Malibu Creek. By understanding the inter-relationships between water quality and habitat condition and the resulting effects that these interactions have on the biological communities of coastal watersheds, this research will further our understanding of the ecology of southern California watersheds. Besides providing information supporting the establishment of nutrient TMDLs for these three impaired coastal watersheds, the data collected may provide insight into how these TMDLs might be complied with in the future. Three specific objectives of this project are: 1) investigate the relationships between water quality (e.g. nutrients), habitat quality, and the biological community, 2) investigate how water quality and biological communities change throughout particular target reaches representing different land uses, and 3) compare the relationships between water quality, habitat quality, and biological communities among different watersheds. The work is a continuation and extension of a Regional Environmental Monitoring and Assessment Program (R-EMAP) project in the Calleguas Creek Watershed. R-EMAP us part of a larger national effort by the USEPA to assess the condition of the nation's ecological resources.

The Southern California Coastal Water Research Project (SCCWRP) is under contract with the State Board to provide technical support for the Regional Board's TMDL development efforts. Several related tasks are ongoing in the Malibu Creek Watershed including: 1) an assessment of the current level of impairment to water quality from algal biomass in the Creek through dissolved oxygen measurements, 2) an assessment of the current level of impairment to water quality from algal biomass in the Creek through a survey of algal biomass and species composition at multiple locations as well as collection of water quality samples and surveys of habitat types, and 3) a determination of whether nitrogen or phosphorus limits algal growth in order to develop appropriate water quality objectives.

Additionally, this watershed will be the focus of SWAMP monitoring in FY02/03.

WETLANDS PROTECTION AND MANAGEMENT

The wetlands priority in the Ballona Creek Watershed is Ballona Wetlands. Currently, the restoration process is stalled due to controversy surrounding approval of a large development in the area. Previous planning efforts have produced a wetlands restoration plan known as a "hybrid" plan, which contains elements of both full and mid-tidal alternatives in a manner that reduces environmental impacts and minimizes costs. Depending on the development plan approval process, the strategy is to ensure that adequate funding sources are secured for implementation of the restoration plan. The Regional Board participated in this activity through the 401 water quality certification process.

In the Malibu Creek Watershed, <u>The Southern California Wetlands Recovery Project</u> considers the Malibu Lagoon Water Level Control Project, the Upper Malibu Creek Feasibility (Rindge Dam), and Malibu Lagoon Habitat Enhancement (implementation of recommendations from the UCLA study) high priorities in their current workplan. Further up the coast, funding for the Solstice Creek Steelhead Enhancement Project was approved by the Coastal Conservancy in March 2001. The project will address several steelhead passage barriers in the creek. In the Topanga Creek Watershed, acquisition of land in the Upper Zuniga Road area is nearly complete. This area has valuable pond habitat.

The Santa Monica Mountains Conservancy is a state agency created by the Legislature in 1979 charged with primary responsibility for acquiring property with statewide and regional significance, and making those properties accessible to the general public. The Conservancy manages parkland in the Santa Monica Mountains, Santa Susana Mountains, the Simi Hills, the Santa Clarita Woodlands, the Whittier-Puente Hills, the Sierra Pelona, the Los Angeles River Greenway, the Rio Hondo, the Verdugo Mountains, the Santa Gabriel Mountains, and the San Rafael Hills. The agency's goals are to: 1) implement the Santa Monica Mountains Comprehensive Plan, 2) implement the Rim of the Valley Trails Corridor Master Plan, 3) implement the Los Angeles County River Master Plan, 4) further cooperation with local governments in the region to secure open space and parkland, and 5) expand education, public access, and resource stewardship components in a manner that best serves the public, protects habitat, and provides recreational opportunities.

SMBRP Proposition 12 Grant Program: The Safe Neighborhood Parks, Clean Water, Clean Air, and Coastal Protection Bond Act (Proposition 12), passed in March 2000, provides a total of 25 million to projects that clean up or rehabilitate the resources of Santa Monica Bay. It was the first significant source of state funding to carry out the goals of the 1995 Santa Monica Bay Restoration Plan. By late 2000, nineteen projects, totaling approximate \$6 million, representing the first phase of the bond money support, had been awarded funding under this Prop. 12 Grant Program. The 19 projects include a wide array of actions that address pollution prevention, habitat restoration, as well as critical research and educational needs of the watershed. Many of the projects address information and action needs identified in this document. A new round of project solicitation will be conducted in 2002. Proposition 12 funds were awarded to a number of entities for habitat restoration or assessment work. Ten projects were funded including: Shallow Water Habitat Mapping in Santa Monica Bay (CSU Monterey Bay Foundation), Kelp Restoration Project (Santa Monica BayKeeper), Solstice Creek Restoration (National Park Services), Malibu Creek Habitat Enhancement: Removal of Arundo donax (Mountains Restoration Trust), Development of a Stream Health Index for the Malibu Creek Watershed (Heal the Bay), Restoration of Natural Resources in Rocky Intertidal Habitats in Santa Monica Bay (UCLA Institute of the Environment), and Removal of Rindge Dam (California Department of Parks and Recreation).

NONPOINT SOURCE PROGRAM

Nonpoint source pollution to the ocean (greater Santa Monica Bay) includes urban runoff, aerial fallout, spills, sediment resuspension, oil seeps, vessel traffic, and advection. Strategies for dealing with urban and storm runoff were discussed under the Core Regulatory section. In addition, a priority over the next two years is to divert dry weather flows from all problematic storm drains to the sewer system. Currently, diversions of six storm drains (Pico-Kenter, Ashland, Brooks Ave., Herondo St., Pershing Dr., and Thornton Ave.) have been fully or partially funded through Proposition A money. Therefore, more attention will be shifted to deal with Santa Monica Canyon, the only problematic drain that has not been scheduled for diversion, and Santa Monica and Redondo Piers, where measures to prevent sewer system leakage may be needed.

Strategies have been developed and efforts are underway to address aerial fallout, sediment resuspension, septic systems, marinas, and vessel traffic.

<u>Clean Beaches Initiative</u>: On July 27, 2001, Governor Gray Davis signed the Budget Act of 2001 providing for approximately \$30 million Proposition 13 grants to be made available to fund 38 Clean Beaches Initiative (CBI) Projects. The major goal of the CBI is to reduce health risks and increase the public's access to clean beaches. A total of approximate \$11 million will be provided to 14 projects in Los Angeles County, including 11 high-profile project aimed at improving beach water quality in Santa Monica Bay (See table below). These projects were selected and funded to achieve significant reduction in beach closure and warning in a short time period (2-3 years).

Project (Beach) Location	Project Description	\$\$
Mother's Beach-Marina	Feasibility and construction of water infusion system	\$2,000,000
del Rey	to improve water circulation – Dredge nearshore	
	basin around Marina to remove and replace sediment	
Surfrider Beach/Malibu	Storm drain filtration and disinfection at two drains	\$2,000,000
Lagoon		
Malibu Creek	Installation of polluted runoff treatment technology	\$385,000
Cabrillo Beach	Water circulation improvements feasibility/design;	\$1,250,000
	alternative water recreation; sediment removal along	
	breakwater	
Santa Monica Pier	Sewer line upgrades, netting, fish bait waste	\$350,000
	collection, bird-proof trash enclosures	
Redondo Beach Pier	Sewer line upgrades, netting, fish bait waste	\$350,000
	collection, bird-proof trash enclosures	
Temescal Canyon	Dry weather runoff diversion	\$800,000
Manhattan Beach	27 th Street dry-weather runoff diversion	\$200,000
Santa Monica Canyon	Dry weather runoff diversion	\$1,020,000
Imperial Hwy./Dockweiler	Dry weather runoff diversion	\$810,000
Beach		
Surfrider Beach/Malibu	Implementation of SMBRP septics management plan	\$794,000
Lagoon		
Total		\$9,959,000

<u>Septic Systems</u>: In January 2000, the Santa Monica Bay Restoration Project (SMBRP) convened a Task Force to address the issue of septic system management throughout the northern Santa Monica Bay watersheds. The area of focus covers three jurisdictions: the City of Malibu, the City of Los Angeles, and areas of unincorporated Los Angeles County. In order to bring together the various perspectives and expertise on this issue, the Task Force was composed of representatives from various stakeholder organizations including: State Department of Health Services (SDHS); Los Angeles Regional Water Quality Control Board (RWQCB); California Coastal Commission; Los Angeles County Departments of Public Works, Health Services and Regional Planning; City of Los Angeles Department of Building and Safety; City of Malibu Environmental and Building Safety Department; Los Angeles County Board of Supervisors Office - Third District; and Heal the Bay.

The Task Force's goal has been to develop solutions to the problems associated with septic systems and their impact on water quality, while at the same time identifying the obstacles that must be faced in trying to mitigate the situation. By bringing an understanding of these obstacles into the formulation of its recommendations, the Task Force has tried to ensure that the solutions are implementable and still fully address the problem at hand.

After its review of the existing management and regulatory framework for septic system management in the Bay's watersheds, the Task Force's recommendations suggest that improving management of septic systems will require significantly greater oversight by both state and local agencies as well as improved coordination between them.

The Task Force recommends a comprehensive approach to septics system management in northern Santa Monica Bay that includes the following elements:

- Issue waste discharge requirements (WDRs) for all existing multi-family and commercial establishments in northern Santa Monica Bay watersheds.
 - The RWQCB should issue WDRs for all existing commercial and applicable multi-unit developments in northern Santa Monica Bay watersheds that are not currently permitted. It is estimated that there are approximately 380 systems that need permits in this area.
 - Develop general WDRs for common types of commercial and multi-unit residential units to facilitate the permitting process.
 - Seek funding to increase RWQCB staffing to reduce the permit backlog.
- Establish a comprehensive permitting program for operation, inspection and monitoring of all septic systems.
 - Local agencies should require operational permits for all (commercial, multi-unit and single-family) septic systems. These permits would be issued on a five-year renewal basis, with shorter intervals for poorly performing systems.
 - Develop a comprehensive inspection and monitoring program that would be implemented through the operational permits. Require that initial inspections be conducted between six and 12 months after installation of new systems.
 - All properties served by septic systems should be permitted within five years of the adoption of these recommendations by local municipalities.
 - Develop computerized management systems to track and analyze permits, maintenance and inspection schedules.

- Design and implement a comprehensive groundwater monitoring program to improve assessments of septic system impacts to receiving waters and groundwaters.
 - Design a regional groundwater monitoring program in order to obtain information needed to better understand groundwater conditions and reduce the number of monitoring wells that may be required of permittees. This monitoring program would be implemented through WDRs.
- Establish a coordinated approach for oversight of septic systems, including modification/update of the WDR waivers between the RWQCB and local agencies.
 - The RWQCB and local agencies should establish agreements that ensure consistent implementation of a policy that all commercial and multisystems obtain WDRs before building permits are issued by local agencies.
- Develop a grants program for qualified homeowners to provide financial assistance to upgrade failing systems.
 - Establish a financial assistance program for homeowners for which the upgrade, replacement or repair of failing on-site waste disposal systems would be a significant financial hardship.
- Develop more stringent requirements for installation and operation of wastewater management systems in environmentally sensitive areas.
 - Utilize a risk-based approach in implementing the operational permit program, e.g. identify environmentally sensitive areas to be addressed as high priority, develop more stringent operating permits for wastewater management systems in these areas.
- Establish local septic system maintenance districts to oversee and fund the permitting, inspection and monitoring activities.
 - The process for establishing such a district is outlined in the State Health and Safety Code.
- Conduct public outreach to residents regarding proper operation and maintenance of septic systems.
 - Educational outreach to septic system owners should be conducted regarding proper operation and maintenance of septic systems and regarding the implementation of the proposed permitting and inspection programs.

The Task Force is currently seeking approval and support of these recommendations from the agencies responsible for their implementation. Finalized recommendations will be incorporated into the Santa Monica Bay Restoration Plan with the ultimate goal of implementation by all appropriate entities.

<u>Aerial Fallout</u>: Funded by USEPA, the SMBRP, and the Los Angeles County Department of Public Works, researchers at UCLA and SCCWRP completed a study in 2001on air transport/deposition of toxic contaminants to the Bay. The study sought to establish what the total annual pollutant load from air deposition is to both Santa Monica Bay and the Bay watershed, assess how large the load is compared to other sources, and determine how the loads varies spatially and temporally. The Regional Board can use this information to evaluate the effectiveness of air pollution control measures. The study's findings indicate that:

- Aerial deposition is a significant contributor to the overall pollutant load to the Bay for trace metals such as lead, chromium, and zinc, and less so for copper and nickel. The atmospheric portion of inputs for the five metals varied from 13 99% of the total trace metal inputs to Santa Monica Bay considering both atmospheric and non-atmospheric sources.
- On an annual basis, daily dry deposition of metals on Santa Monica Bay and its watershed far exceeds the amount deposited during rain events. Also, chronic daily dry deposition is far greater than deposition occurring during Santa Ana conditions when large volumes of polluted air blows from inland out to sea. Daily quantities of metals deposited during Santa Ana and rainfall events are comparable to the chronic daily deposition,

however, since rainfall and Santa Anas are infrequent events, they are not significant factors in determining the total deposition load.

• Most of the mass of metals deposited by dry deposition on Santa Monica Bay and its watershed originates as relatively large aerosols from area sources (off-highway vehicles such as construction equipment and small businesses) in the Santa Monica Bay watershed.

The study's implications for management of nonpoint source pollution are several and include:

- Daily chronic dry deposition of metals must be a significant nonpoint source in establishing TMDLs for Santa Monica Bay.
- Reductions of nonpoint source inputs may require coupling between air quality and water quality regulatory actions and policies.

<u>Sediment Resuspension</u>: Currently, there is no study specifically planned to examine sediment resuspension as a source of pollutant loading to the Bay. However, the USEPA Superfund investigation on the Palos Verdes Shelf evaluated the feasibility of capping DDT-contaminated sediments as a remediation measure. USEPA conducted a pilot project in September 2000 to evaluate cap placement methods and cap stability at three test cells on the Palos Verdes Shelf. This project will provide valuable information that will be used to design a capping project to isolate DDT-contaminated sediments on the Palos Verdes Shelf and prevent resuspension and distribution of these contaminants to other areas.

<u>Marinas and Vessel Traffic</u>: Boating wastes (vessel traffic) are potentially a significant source of loadings into the Bay as well as into harbors of pathogens, trash, and some heavy metals. Launched in 1996, the SMBRP has implemented a comprehensive boater education program for the southern California counties. Their program addresses non-point source pollution generated from boat maintenance and activities. This includes sewage, used motor oil, trash and debris, fuel, heavy metals and cleaning agents. One of the SMBRP's focuses is to promote clean marinas. Their Clean Marina 319(h) grant, awarded by the SWRCB, will further help educate boaters, facilitate clean-out practices, and promote recognition of successes.

<u>CWA Section 319(h)-funded Activities</u>: A 319(h)-funded nonpoint source control strategy being undertaken in the Malibu Creek Watershed is evaluation of BMPs for horse stables and continuation of volunteer Stream Team monitoring by Heal the Bay. The Santa Monica BayKeeper also received 319(h) grant funds in 2001 to continue a citizen monitoring program involving storm drains flowing into Santa Monica Bay and to add in additional monitoring of Ballona Creek.

We continue to support as a high priority for 319(h) program funding in FY2002/03 projects to restore wetlands in Malibu, Topanga, and Trancas Lagoons.

<u>Proposition 13-funded Activities</u>: The Southern California Coastal Water Research Project (SCCWRP) received Proposition 13 funding (Coastal Subaccount) in 2001 for two projects affecting Santa Monica Bay. One is "Implementation and Evaluation of BMPs for Improving Coastal Water Quality." This is a multi-regional project which will conduct enhanced BMP effectiveness monitoring through use of more relevant indicators such as toxicity removal and reduction of pesticides and biologically-available metals. Samples will be collected during storm events. The other funded project is "Implementation of Coliform TMDL for Santa Monica Bay Beaches Using Standard Methods and Rapid Indicator Detection Techniques." AB411 requires weekly bacterial indicator monitoring and posting of beaches with chronic contamination. AB538 requires source identification at beaches with storm drains that have chronic contamination. This project will identify sources of fecal contamination to characterize the presence of human versus animal contamination.

<u>Proposition 12-funded Activities</u>: A number of entities received Proposition 12 funding distributed by the Santa Monica Bay Restoration Project in late 2000. Four projects were approved in the "Pollution Prevention" category: Ballona Creek Litter Monitoring and Collection Project (County of Los Angeles), Risk Assessment of Decentralized Wastewater Treatment Systems (City of Malibu), Catch Basin Debris Excluder Devices (City of West Hollywood), and Ballona Creek Water Quality Improvement Project (City of Culver City). Two projects were approved in the "Public Education" category: Ocean Discovery Center EcoPak Program (UCLA) and An Interactive Information System for Santa Monica Bay (USC Wrigley Institute for Environmental Studies). More information about these projects may be found at <u>http://www.smbay.org/</u>.

Additionally, work will continue with the Bay Watershed Council, the Implementation Committees for Ballona Creek and Malibu Creek, with the Storm Water Santa Monica Bay Watershed Committees, and with other Santa Monica Bay Watershed stakeholder groups, in order to identify any necessary modifications and/or new nonpoint measures that should be implemented through the Bay Restoration Plan or individual Ballona Creek and Malibu Creek Plans.

BASIN PLANNING

We will continue to develop strategies for the implementation of priority actions identified under the Santa Monica Bay Restoration Plan, including protection of the Ballona Wetlands, as well as additional actions targeted by the Watershed Council for action. We will also integrate these into the Watershed Council's Plan and implementation activities.

The 2001 Triennial Review identified a number of high priority issues affecting this watershed management area. One currently funded activity is adoption of TMDLs as Basin Plan amendments as required under the Consent Decree. Resource use is estimated at 0.5 PY/TMDL. Another high priority activity that can occur within three years based on the current level of funding is evaluating specific proposals for changes to beneficial uses. After evaluation of the region-wide list, one to three beneficial use revisions would be addressed. Those specific to the coastal creeks include adding the warmwater habitat use to Cold Creek, identifying Marie Canyon and Sweetwater Creek as distinct waterbodies, adding (all potential) spawning habitat, fish migration, protection of rare and endangered species, and cold water habitat (references to steelhead trout) to Solstice Creek, and add protection of rare and endangered species (steelhead trout and southwestern pond turtle) to Topanga Creek. Approximately 0.1 PYs is needed per beneficial use change.

Basin Planning activities will include continued participation in both internal and external watershed planning efforts and further incorporation of watershed management and principles and watershed-specific priorities into future updates of the Basin Plan, where appropriate.

WATERSHED MANAGEMENT

The Los Angeles County Department of Public Works received a Proposition 13 grant (Watershed Protection Subaccount) in 2001 to develop a Ballona Creek Watershed Management Plan. Although the greater Santa Monica Bay has a restoration plan, this subwatershed with its many urban impacts needs special attention. Since the Creek has also been shown to impact the nearshore environment of Santa Monica Bay, additional benefits will result.

The Las Virgenes-Malibu-Conejo Council of Governments released a <u>Malibu Creek Watershed</u> <u>Management Area Plan</u> in 2001 that is an expansion of the Plan required under the County Municipal Stormwater Permit.

<u>Near-term Activities</u>

Specific resource needs are described in the Region-wide Section of this document.

Since most of the NPDES permits for this watershed were renewed in 1997, in general, core regulatory activities during the next four years will focus on permit compliance, monitoring report review, and enforcement as needed. Work continues on lower Malibu Creek issues. Members of the watershed team will be involved with periodic updates of the State of the Watershed Report. Additionally, there will be on-going interaction with stakeholders and followup on goals established during the permit renewal phase.

In particular, over the next two fiscal years, a number of issues need to be addressed that require additional funding. The major NPDES permits that were not renewed in 1997 (one POTW and the three generating stations) expired in 1999 (Scattergood, El Segundo and Redondo were renewed in 2000). The next watershed cycle when the Santa Monica Bay WMA will be targeted is in 2003/04. In the meantime, the POTW has completed construction of its secondary treatment facilities in order to achieve compliance with full secondary treatment requirements. There is a need to revise the facility's effluent monitoring program to include intermediate monitoring to determine removal efficiencies. There are also a number of major studies requested of dischargers have been submitted, are due soon, or are likely to take place which will require review and evaluation. Consolidation of non-storm water discharges into general permits specific to watersheds and development of a waiver program for de minimis non-storm water discharges also requires resources. It is estimated the above activities will require an additional 2 PYs/year over baseline resources.

Regarding resources needed to continue oversight of the Los Angeles County storm water permit (regulatory-based BMP management), regulatory personnel will be revising the annual program report format, auditing the permittees, evaluating the revised model programs, and reviewing reports and alternate programs submitted by permittees. The eighteen municipal program audits must be completed and matched with BMPs selected to address the pollutants of concern to facilitate development of TMDLs. The Caltrans storm water management program BMPs must be matched with pollutants of concern to facilitate TMDLs impacted by transportation land use. In addition, SWPPPs for all industrial storm water facilities in the WMA must be reviewed and BMPs matched with pollutants of concern to facilitate TMDL development. These above activities will also require an additional 2 PYs.

A preliminary review of resources for core regulatory activities against cost factors has determined that our region is seriously underfunded for our baseline program. We will be seeking more funding for our core program activities.

Issuing waste discharge requirements for all existing multi-family and commercial establishments in northern Santa Monica Bay watersheds not currently under permit (with any necessary followup work), as recommended by the Santa Monica Bay Restoration Project septic systems task force, will entail requiring an additional 2 – 4 PYs per year for at least the next five years.

There are a number of information gaps that need to be filled over the next few years such as:

2.2-22

- Review existing data and assess fish contamination levels in the entire Santa Monica Bay (not just the Palos Verdes Shelf).
- Analyze the link between contaminants in fish and biological impacts to shore birds, sea birds, and marine mammals.
- Continued involvement in updates to the baseline State of the Watershed Report, focussing on filling data gaps and evaluating cumulative impacts as monitoring data become available from dischargers.
- Regional Board ambient monitoring, and evaluation of monitoring data from the municipal storm water program.
- An important issue to address at some point in the future is the need to protect the populations of threatened and endangered species in the Bay which include the California least tern, Belding's savannah sparrow, western snowy plover, California red-legged frog, California brown pelican, El Segundo blue butterfly, steelhead trout, and tidewater goby. Depending on the level of existing efforts, the needs for each species range from monitoring and assessing current conditions, to developing or implementing strategies for population recovery.
- In the Malibu Creek Watershed, a number of long-term projects are being considered or are in progress which the Regional Board will be involved with to some extent. The Department of Parks and Recreation and the City of Malibu are investigating development of a plan to reduce unseasonal breaching of the lagoon; a plan may be available by 2002. Also, the Rindge Dam Task Force is investigating the possibility and alternative ways to remove the dam in order to facilitate access to the upper watershed by steelhead trout. There is no projected end date for this project. Additionally, although not a nonpoint source project per se, the POTW which discharges to Malibu Creek is under a discharge prohibition starting each April 15 through November 15 of each year, except during times of plant upset, storm events, or the existence of minimal streamflow conditions that require flow augmentation in Malibu Creek to sustain endangered species. However, in the long-run, this discharge prohibition may have many other implications on water quality and quantity in the Creek and Lagoon.
- Develop a strategy for regulating septic systems in the Malibu area.
- A priority planning issue is to define water quality standards for nutrients in Malibu Lagoon and Creek.
- Develop inventory and establish monitoring stations for invasive exotic and sensitive plant species in riparian areas of northern Santa Monica Bay watershed.
- Develop strategy to control/eradicate invasive plant and animal species such as Arundo and crayfish.
- We will also continue our involvement with stakeholder activities and the pursuit of funding options, especially those involving implementation of nonpoint source measures (coordinate 205(j), State Revolving Fund, Proposition 13, Small Community Grant, and 319(h) activities) as well as other outreach activities such as speeches, meetings, and participation in environmental events. As resources permit, we will also work with stakeholders to implement provisions of the Coastal Zone Act Reauthorization Amendments.
- Comments on watershed issues in CEQA documents (for the highest priority projects) will continue to be prepared; however, there is currently no funding for this program.
- Implement biological monitoring in priority watersheds (e.g. Malibu, Topanga).
 - As a followup to the aerial deposition study recently completed:
 - Pinpoint sources of aerial deposition in the watershed

- Study the deposition of other pollutants of concern (nutrients, pesticides, mercury)
- Determine how aerial deposition is transformed into urban runoff, and how much of it is transformed into runoff

Potential Long-term Activities

In the long-term, Basin Planning activities will include continued participation in both internal and external watershed planning efforts and further incorporation of watershed management and principles and watershed-specific priorities into future updates of the Basin Plan, where appropriate.

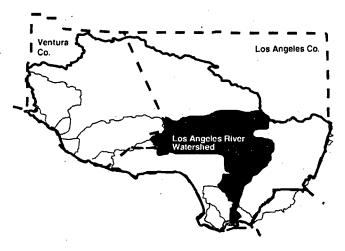
A wetlands management issue that will continue to impact core regulatory activities in Malibu Creek is the listing of the creek as critical habitat for the endangered steelhead trout. Water quantity will continue to play as critical a role as water quality in the issue.

We will continue to develop strategies for the implementation of priority actions identified under the Santa Monica Bay Restoration Plan, including protection of the Ballona Wetlands, as well as additional actions targeted by the Watershed Council for action. We will also integrate these into the Watershed Council's Plan and implementation activities. Additional issues may include: 1) conduct or review studies to evaluate and refine (if necessary) the designated beneficial uses for certain waterbodies, 2) consider the establishment of wet weather criteria in some areas, 3) integrate water supply and quality issues with local land use planning and management, and 4) institute better coordination of multi-agency reviews of environmental impacts for flood control and development projects, including the consideration of regional mitigation programs.

2.3 LOS ANGELES RIVER WATERSHED

This was the targeted watershed for permitting purposes in FY1997/99 and will be targeted again in FY2004/05.

Overview of Watershed



Size of watershed: 824 square miles

Length of river: 55 miles

The Los Angeles (LA) River watershed is one of the largest in the Region. It is also one of the most diverse in terms of land use patterns. Approximately 324 square miles of the watershed are covered by forest or open space land including the area near the headwaters which originate in the Santa Monica, Santa Susana, and San Gabriel Mountains. The rest of the watershed is highly developed. The river flows through the San Fernando Valley

past heavily developed residential and commercial areas. From the Arroyo Seco, north of downtown Los Angeles, to the confluence with the Rio Hondo, the river flows through industrial and commercial areas and is bordered by railyards, freeways, and major commercial and government buildings. From the Rio Hondo to the Pacific Ocean, the river flows through industrial, residential, and commercial areas, including major refineries and petroleum products storage facilities, major freeways, rail lines, and rail yards serving the Ports of Los Angeles and Long Beach.

Major tributaries to the river in the San Fernando Valley are the Pacoima Wash, Tujunga Wash (both drain portions of the Angeles National Forest in the San Gabriel Mountains), Burbank Western Channel and Verdugo Wash (both drain the Verdugo Mountains). Due to major flood events at the beginning of the century, by the 1950's most of the river was lined with concrete. In the San Fernando Valley, there is a section of the river with a soft bottom at the Sepulveda Flood Control Basin. The Basin is a 2,150-acre open space upstream of the Sepulveda Dam designed to collect flood waters during major storms. Because the area is periodically inundated, it remains in a semi-natural condition and supports a variety of low-intensity uses as well as supplying habitat. At the eastern end of the San Fernando Valley, the river bends around the Hollywood Hills and flows through Griffith and Elysian Parks, in an area known as the Glendale Narrows. Since the water table was too high to allow laying of concrete, the river in this area has a rocky, unlined bottom with concrete-lined or rip-rap sides. This stretch of the river is fed by natural springs and supports stands of willows, sycamores, and cottonwoods. The many trails and paths along the river in this area are heavily used by the public for hiking, horseback riding, and bird watching.

South of the Glendale Narrows, the river is contained in a concrete-lined channel down to Willow Street in Long Beach. The main tributaries to the river in this stretch are the Arroyo Seco (which drains areas of Pasadena and portions of the Angeles National Forest in the San Gabriel Mountains), the Rio Hondo, and Compton Creek. Compton Creek supports a wetland habitat just before its confluence with the Los Angeles River. The river is hydraulically connected to the San Gabriel River Watershed by the Rio Los Angeles River Watershed (WMI Chapter - December 2001 Version)

Hondo through the Whittier Narrows Reservoir. Flows from the San Gabriel River and Rio Hondo merge at this reservoir during larger flood events, thus flows from the San Gabriel River Watershed may impact the LA River. Most of the water in the Rio Hondo is used for groundwater recharge during dry weather seasons. The San Gabriel River drains approximately 689 square miles, which includes the eastern San Gabriel Mountains and portions of the Chino, San Jose, and Puente Hills.

Beneficial Uses in watershed:		
Estuary	Above estuary	
Industrial service supply	Groundwater recharge	
Contact & noncontact water recreation	Contact & noncontact water recreation	
Navigation	Warmwater habitat	
Commercial & sportfishing	Wetlands Habitat	
Protection of rare & endangered species	Protection of rare & endangered species	
Wildlife habitat	Wildlife habitat	
Marine habitat		
Migration of aquatic organisms		
Spawning		
Estuarine habitat		

The LA River tidal prism/estuary begins in Long Beach at Willow Street and runs approximately three miles before joining with Queensway Bay located between the Port of Long Beach and the city of Long Beach. The channel has a soft bottom in this reach with concrete-lined sides. Queensway Bay is heavily water recreation-oriented; however, major pollutant inputs are likely more related to flows from the LA River which carries the largest storm flow of any river in southern California.

Also part of the watershed are a number of lakes including Peck Road Park, Belvedere Park, Hollenbeck Park, Lincoln Park, and Echo Park Lakes as well as Lake Calabasas. These lakes are heavily used for recreational purposes.

Four basins in the San Fernando Valley area contain substantial deep groundwater reserves and are

recharged mainly through runoff and infiltration although the increase in impermeable surfaces has decreased infiltration. Groundwater basins in the San Gabriel Valley are not separated into distinct aquifers other than near the Whittier Narrows. Active recharge occurs in some of these areas through facilities operated by Los Angeles County. Spreading grounds recharge two basins in

the coastal plain of Los Angeles west of the downtown area.

Permitted discharges:

- 147 NPDES discharges including: seven major NPDES dischargers (four POTWs); 30 minor permits; 110 dischargers covered by general permits
- Minor permits cover miscellaneous wastes such as ground water dewatering, recreational lake overflow, swimming pool wastes, and ground water seepage. Other permits are for discharge of treated contaminated ground water, noncontact cooling water, and storm water
- Two municipal storm water permits
- 1,307 dischargers covered under an industrial storm water permit 204 dischargers covered under a construction storm water permit

Water Quality Problems and Issues

Pollutants from dense clusters of residential, industrial, and other urban activities have impaired water quality in the middle and lower watershed. Added to this complex mixture of pollutant sources (in particular, pollutants associated with urban and stormwater runoff), is the high number of <u>point source</u> <u>permits</u>.

Types of permitted wastes discharged into the Los Angeles River Watershed:

Nonhazardous (designated) contaminated groundwater	2	Minor
tomazardous (designated) containinated ground water	12	General
Nonhazardous (designated) contact cooling water	1	Minor
Nonhazardous (designated) domestic sewage & industrial waste	3	Major
Nonhazardous (designated) wastes from dewatering, rec. lake overflow,	1	Major
swimming pool wastes, water ride wastewater, or groundwater seepage	7	Minor
	· 50	General
Nonhazardous (designated) noncontact cooling water	3	Minor
	9	General
Nonhazardous (designated) process waste (produced as part of	2	Minor
industrial/manufacturing process)	•	
Nonhazardous (designated) stormwater runoff	1	Major
	10	Minor
	1	General
Hazardous contaminated groundwater	2	Minor
	10	General
Nonhazardous (designated) domestic sewage	1	Major
	1	Minor
Nonhazardous (designated) filter backwash brine waters	2	Minor
Hazardous wastes from dewatering, rec. lake overflow, swimming pool	1	General
wastes, water ride wastewater, or groundwater seepage		
Nonhazardous drilling muds	1	General
Nonhazardous wastes from dewatering, rec. lake overflow, swimming pool	3	General
wastes, water ride wastewater, or groundwater seepage		
Nonhazardous contaminated groundwater	3	General
Inert filter backwash brine waters	1	General
Inert contaminated groundwater	1	General
Inert wastes from dewatering, rec. lake overflow, swimming pool wastes, water ride wastewater, or groundwater seepage	15	General

Hazardous wastes are those influent or solid wastes that contain toxic, corrosive, ignitable, or reactive substances (prior to treatment or disposal) managed according to applicable Department of Health Services standards

Designated wastes are those influent or solid wastes that contain **nonhazardous** wastes (prior to treatment or disposal) that pose a significant threat to water quality because of their high concentrations

Nonhazardous wastes are those influent or solid wastes that do not contain soluble pollutants or organic wastes (prior to treatment or disposal) and have little adverse impact on water quality

Inert wastes are those influent or solid wastes that do not contain soluble pollutants or organic wastes (prior to treatment or disposal) and have little adverse impact on water quality

Major discharges are POTWs with a yearly average flow of over 0.5 MGD or an industrial source with a yearly average flow of over 0.1 MGD and those with lesser flows but with acute or potential adverse environmental impacts.

Minor discharges are all other discharges that are not categorized as a Major. Minor discharges may be covered by a general permit, which are issued administratively, for those that meet the conditions specified by the particular general permit.

A majority of the 147 NPDES discharges go directly to the Los Angeles River. Burbank Western Channel receives four discharges, Compton Creek receives five, and Eaton Wash receives three.

Of the 1,307 dischargers enrolled under the general industrial storm water permit in the watershed, the largest numbers occur in the cities of Los Angeles (many within the community of Sun Valley), Vernon, South Gate, Long Beach, Compton, and Commerce. Metal plating, warehousing, auto wrecking, and recycling are a large component of these businesses. About two-thirds of the facilities are greater than one acre in size and about 40 of them are larger than 10 acres.

Los Angeles River Watershed (WMI Chapter - December 2001 Version)

There are a total of 204 construction sites enrolled under the construction storm water permit. About twice as many of these are in the upper watershed (which includes the San Fernando Valley) and the construction in this watershed is fairly evenly divided between commercial and residential. About one-half of them occur on sites that are larger than ten acres.

IMPAIRMENTS: The majority of the LA River Watershed is considered impaired due to a variety of point and nonpoint sources. The 1998 303(d) list implicates pH, ammonia, a number of metals, coliform, trash, scum, algae, oil, chlorpyrifos as well as other pesticides, and volatile organics in that impairment. Some of these constituents are of concern throughout the length of the river while others are of concern only in certain reaches (see chart below). Impairment may be due to water column exceedances, excessive sediment levels of pollutants, or bioaccumulation of pollutants. The beneficial uses threatened or impaired by degraded water quality are aquatic life, recreation, groundwater recharge, and municipal water supply.

The table below gives examples of typical data ranges which led to the listings. See <u>Table 7</u> in the Appendix for additional details on currently scheduled TMDLs as well as specific pollutants included in the TMDLs.

Impairments	Applicable	Typical Data Ranges	303(d) Listed Waters/Reaches
inipun menes	Objective/Criteria	Resulting in Impairment	505(u) Elsten Water S Acatelles
		Kesulting in Impan ment	This with the file line in the file birth in the second se
ammonia	Basin Plan narrative objective		Tujunga Wash (d/s Hansen Dam to Los Angeles River) Los Angeles River Reach 5 (within Sepulveda Basin)
-	D	ND 240 8/ (10.7 48)	
	Basin Plan numeric objective:	ND - 34.9 mg/l (mean of 10.7 ± 4.8)	Los Angeles River Reach 4 (Sepulveda Dam to Riverside Dr.)
	varies depending on pH and		Los Angeles River Reach 3 (Riverside Dr. to Figueroa St.)
	temperature but the general		Los Angeles River Reach 2 (Figueroa St. to u/s Carson St.)
	range is 0.53 - 2.7 mg/l of total		Los Angeles River Reach 1(u/s Carson St. to estuary)
	ammonia (at average pH and		Burbank Western Channel
	temp.) in waters designated		Rio Hondo Reach 2 (from Whittier Narrows Flood Cntrl Basin to
			Spreading Grounds)
	as WARM to protect against chronic		Rio Hondo Reach I (Santa Ana Fwy to Los Angeles River)
	toxicity and 2.3 - 28.0 mg/l to protect		Lincoln Park Lake
	against acute toxicity		Echo Park Lake
			Lake Calabasas
nutrients (algae)	Basin Plan narrative objective		Los Angeles River Reach 5 (within Sepulveda Basin)
-			Los Angeles River Reach 4 (Sepulveda Dam to Riverside Dr.)
	Basin Plan numeric objective:	$0.2 - 14.5 \text{ mg/l} (\text{mean of } 2.7 \pm 3.2)$	Los Angeles River Reach 3 (Riverside Dr. to Figueroa St.)
	nitrates-N + nitrites-N not		Los Angeles River Reach 2 (Figueroa St. to u/s Carson St.)
	greater than 10 mg/l		Los Angeles River Reach 1(u/s Carson St. to estuary)
			Burbank Western Channel
			Verdugo Wash (Reaches 1 & 2)
			Arroyo Seco Rch 1 (d/s Devil's Gate Dam) & Rch 2 (W. Holly
		·	Ave. to Devil's Gate)
			Lincoln Park Lake
			Echo Park Lake
			Lake Calabasas
Scum, odors	Basin Plan narrative objective		Tujunga Wash (d/s Hansen Dam to Los Angeles River)
			Los Angeles River Reach 5 (within Sepulveda Basin)
		*	Los Angeles River Reach 4 (Sepulveda Dam to Riverside Dr.)
			Los Angeles River Reach 3 (Riverside Dr. to Figueroa St.)
			Los Angeles River Reach 2 (Figueroa St. to u/s Carson St.)
			Los Angeles River Reach 1(u/s Carson St. to estuary)
			Burbank Western Channel
			Peck Rd Lake
			Lincoln Park Lake
			Echo Park Lake
			Lake Calabasas
pH	Basin Plan numeric objective:	0.9)	Los Angeles River Reach 1(u/s Carson St. to estuary)
	6.5 - 8.5 pH units		Rio Hondo Reach 1 (Santa Ana Fwy to Los Angeles River)
	-		Compton Creek
			Echo Park Lake
			Lake Calabasas


Impairments	Applicable Objective/Criteria	Typical Data Ranges Resulting in Impairment	303(d) Listed Waters/Reaches
Low DO/organic	Basin Plan narrative objective		Lincoln Park Lake
Enrichment			Peck Rd Lake
	Basin Plan numeric objective:	$0.2 - 15.2 \text{ mg/l} (\text{mean of } 6.0 \pm 4.0)$	Lake Calabasas
	annual mean greater than 7.0 mg/l		
	no single sample less than 5.0 mg/l		· ·
Teach		· · · · · ·	Tujunga Wash (d/s Hansen Dam to Los Angeles River)
Trash .	Basin Plan narrative objective		
			Los Angeles River Reach 5 (within Sepulveda Basin)
			Los Angeles River Reach 4 (Sepulveda Dam to Riverside Dr.) Los Angeles River Reach 3 (Riverside Dr. to Figueroa St.)
			Los Angeles River Reach 2 (Figueroa St. to u/s Carson St.)
			Los Angeles River Reach 1(u/s Carson St. to estuary)
			Burbank Western Channel
			Verdugo Wash (Reaches 1 & 2)
			Arroyo Seco Reach 1 (d/s Devil's Gate Dam) & Reach 2 (W.
			Holly Ave. to Devil's Gate)
			Rio Hondo Reach 1 (Santa Ana Fwy to Los Angeles River)
		•	Peck Rd Lake
			Echo Park Lake
			Lincoln Park Lake
Copper	USEPA water quality criteria:	63 ug/l (maximum)	Tujunga Wash (d/s Hansen Dam to Los Angeles River)
	varies based on hardness but		Compton Creek
	typically 12 - 47 ug/l		Rio Hondo Reach 1 (Santa Ana Fwy to Los Angeles River)
			Echo Park Lake
<u> </u>			Lake Calabasas
Lead	USEPA water quality criteria:	140 ug/l (maximum)	Los Angeles River Reach 4 (Sepulveda Dam to Riverside Dr.)
	varies based on hardness but		Los Angeles River Reach 2 (Figueroa St. to u/s Carson St.)
	typically 3.2 - 25 ug/l		Los Angeles River Reach 1(u/s Carson St. to estuary)
			Monrovia Cyn Creek
			Rio Hondo Reach 1 (Santa Ana Fwy to Los Angeles River)
			Compton Creek
			Peck Rd Lake
			Lincoln Park Lake Echo Park Lake
7		2	Burbank Western Channel
Cadmium	USEPA water quality criteria:	3 ug/l (maximum)	Burbank western Channel
	varies based on hardness but		
	typically 1.1 - 4.0 ug/l	1.240 - 8 (Labe Ostabarra
Zinc	USEPA water quality criteria:	1,340 ug/l (maximum)	Lake Calabasas
	varies based on hardness but		Rio Hondo Reach 1 (Santa Ana Fwy to Los Angeles River)
	typically 106 - 414 ug/l		
Selenium	USEPA water quality criteria: 5.0 ug/l	9.3 ug/l (maximum)	Aliso Canyon Wash
oliform	Basin Plan numeric objective:	ND - 93,000 MPN/100ml	Tujunga Wash (d/s Hansen Dam to Los Angeles River)
	Inland: fecal coliform not to exceed		Los Angeles River Reach 6 (u/s of Sepulveda Basin)
	log mean of 200 mpn/100ml in 30-day		Los Angeles River Reach 4 (Sepulveda Dam to Riverside Dr.)
	period and not more than 10% of		Los Angeles River Reach 2 (Figueroa St. to u/s Carson St.)
	samples exceed 400 MPN/100ml		Los Angeles River Reach 1 (u/s Carson St. to estuary)
•	Beaches: total coliform not to exceed	· ·	Verdugo Wash (Reaches 1 & 2)
	1,000 MPN/100ml in more than 20% of		Arroyo Seco Rch 1 (d/s Devil's Gate Dam) & Rch 2 (W. Holly
			Ave. to Devil's Gate) Big Handa Bangh I (Santa Ang Fuyu to Log Angeles River)
	samples in 30 days and not more than		Rio Hondo Reach 1 (Santa Ana Fwy to Los Angeles River)
	10,000 MPN/100ml at any time		Rio Hondo Reach 2 (Whittier Narrows Flood Control Basin to
			Spreading Grounds)
			Compton Creek
hlamanife	Desia Diana ang si		Bell Creek
hlorpyrifos	Basin Plan narrative objective		Los Angeles River Reach 5 (within Sepulveda Basin)
Chem A*	National Academy of Science Guideline		Los Angeles River Reach 5 (within Sepulveda Basin)
CBs	(tissue): 100 ng/g		Echo Park Lake
CDS	State Board numeric objective (tissue): Max. Tissue Residue Level 2.2 ng/g		
DDT	State Board numeric objective (tissue):	· · · · · · · · · · · · · · · · · · ·	Peck Rd Lake
	Max. Tissue Residue Level 32.0 ng/g		Lake Calabasas
hlordane	State Board numeric objective (tissue):		Peck Rd Lake
moruane	Max. Tissue Residue Level 1.1 ng/g		I CEN ILU LANC
	VIAX LISSUE RESIDUE LEVEL DØ/Ø		1

į

* Chem A refers to the sum of the chemicals aldrin, dieldrin. chlordane, endrin, heptachlor, heptachlor epoxide, HCH (including lindane), endosulfan, and toxaphene

.

Los Angeles River Watershed (WMI Chapter - December 2001 Version)



Ground water resources in the watershed are also impacted. Impacts, both real and threatened, include those from hundreds of cases of known leaking underground storage tanks that have contaminated soil and/or ground water with petroleum hydrocarbons and volatile organic compounds. There are also a number of cases of refineries/tank farms that have contaminated soil and/or ground water. Seawater intrusion (chloride) is of concern in other areas of the watershed which has necessitated wellhead treatment, shutdown, or blending. Finally, a

number of wells have been shut down due to nitrate contamination with septic systems as a likely source.

ISSUES: The major issues of concern in the watershed include: 1) protection and enhancement of fish and wildlife habitat, 2) removal of exotic vegetation, 3) enhancement of recreational areas, 4) attaining a balance between water reclamation and minimum flows to support habitat, 5) management of storm water quality, 6) assessment of other nonpoint sources including horse stables, golf courses, and septic systems, 7) pollution from contaminated ground water, 8) groundwater recharge with reclaimed water, 9) contamination of ground water by volatile organic compounds, 10) leakage of MTBE from underground storage tanks, 11) groundwater contamination with heavy metals, particularly hexavalent chromium, and 12) contaminated sediments within the LA River estuary.. Some of these issues are only indirectly related to water quality but are those identified by stakeholder groups.

Type of TMDL	Listed Waters/Reaches in TMDL	Year Scheduled for Completion (FY)
trash	Tujunga Wash (d/s Hansen Dam to Los Angeles River) Los Angeles River Reaches 1, 2, 3, 4, 5 Burbank Western Channel Verdugo Wash Reaches 1 & 2 Arroyo Seco Reaches 1 and 2 Rio Hondo Reach 1	01/02
nitrogen and related effects	Tujunga Wash (d/s Hansen Dam to Los Angeles River) Los Angeles River Reaches 1, 2, 3, 4, 5 Burbank Western Channel Verdugo Wash Reaches 1 & 2 Arroyo Seco Reaches 1 and 2 Rio Hondo Reaches 1 and 2 Compton Creek	01/02
coliform	Los Angeles River Reaches 1, 2, 4, and 6 Tujunga Wash (d/s Hansen Dam to LA River) Verdugo Wash Reaches 1 and 2 Arroyo Seco Reach 1 Rio Hondo Reaches 1 and 2 Compton Creek	01/02

CURRENTLY SCHEDULED TMDLS:

Los Angeles River Watershed (WMI Chapter - December 2001 Version)

Type of TMDL	Listed Waters/Reaches in TMDL	Year Scheduled for Completion (FY)
metals	Tujunga Wash (d/s Hansen Dam to Los Angeles River)	03/04
	Compton Creek	
	Burbank Western Channel	
	Los Angeles River Reaches 1, 2, 4	
	Rio Hondo Reach 1	
	Monrovia Cyn Creek	
	Aliso Canyon Wash	
list. pesticides	Los Angeles River Reach 5 (within Sepulveda Basin)	05/06

We see a need for an additional 1.9 PYs and \$100,000 of contract monies for FY02/03 TMDL work conducted in this watershed.

<u>Stakeholder Groups</u>

Los Angeles/San Gabriel Rivers Watershed Council The group was formed in 1995 following a large watershed conference held in the area which served as a springboard. The Council has a board of directors and became incorporated as a nonprofit organization in 1996. The group is tracking watershed activities, but has primarily focused on flood control issues in the Los Angeles River as well as opportunities to create greenbelts and restore habitat. The Council's goal is to help facilitate a process to preserve, restore, and enhance all aspects of the two watersheds. The Council recently published a document entitled "Beneficial Uses of the Los Angeles and San Gabriel Rivers" which summarizes a great deal of information about the joint watershed. Generally one staff person attends these monthly council as well as monthly board of directors meetings. More information about this group may be found at their website http://www.lasgrwc.org/.

Los Angeles Basin Contaminated Sediment Task Force Contaminated dredged material disposal is a major issue in the Los Angeles Region due to its large commercial ports and the several major marina complexes and small vessel harbors. Queensway Bay, at the mouth of the watershed, receives a large sediment load that impacts recreational uses. The U.S. Army Corps of Engineers frequently conducts maintenance dredging to remove accumulated sediments from this area. The need for a long-term management strategy for dealing with contaminated sediments in the Los Angeles area has been identified and the Task Force will prepare this strategy. Representatives on the Task Force include a number of federal and state agencies as well as port and environmental group representatives. <u>More information</u> about this group may be found in the Region-wide Section of this Chapter.

Past Significant Activities

WATERSHED MANAGEMENT

Key regulatory staff were part of a LA River Watershed "team" for purposes of preparing a State of the Watershed Report/Water Quality Characterization Report (a draft of which was released April 18, 1998) and for coordinating permit renewals and regional monitoring program development.

Current Activities

The following is a summary of current Regional Board activities in the Los Angeles River Watershed which are expected to continue as part of the Watershed Management Initiative on a watershed basis. Activities which address the aforementioned pollutants or issues of concern are highlighted. Additionally, there are a large number of projects and activities currently underway by watershed stakeholders ranging from a wetlands assessment funded by the Coastal Conservancy and others to an NPDES Permit Public Education Program funded by the City of Alhambra.

CORE REGULATORY

Continuing core regulatory activities that have been integrated into the watershed management approach include (but are not limited to) renewal/revision of NPDES <u>permits</u> including those covered under Regional Board general permits. Compliance inspections, review of monitoring reports, response to complaints, and enforcement actions relative to the watershed's NPDES permits will continue. A draft watershed-wide regional monitoring program was created in 1998/99 and our modifications and improvements to discharger monitoring programs will target data gaps and eliminate duplicative and unnecessary monitoring. Coordination between major dischargers, environmental groups, volunteer monitors, and resource and regulatory agencies will be critical to the success of this task. Because of the large number of permits, renewal of permits in this watershed during its first cycle was spread over two years. Due to limited resources, only the basic regulatory activities are performed: review of dischargers' monitoring reports, minimum necessary inspections and sampling, issuance/renewal of permits, levels 1 and 2 enforcement actions (noncompliance and violation notification), case handling, and answering inquiries from the public.

The Los Angeles River Watershed falls within Los Angeles County which has been covered by a municipal storm water permit since 1990. The third five-year permit was and adopted on December 13, 2001. This permit covers Los Angeles County and all the incorporated cities, except the City of Long Beach, which was issued a separate municipal storm water permit in 1999. The Los Angeles County Flood Control District is the Principal Permittee. Under the requirements of the permit, the Permittees will implement the Storm Water Quality Management Plan which includes the following components: (a) Program Management; (b) Public Information and Participation Program; (c) Industrial/Commercial Facilities Program; (d) Development Planning Program; (e) Programs for Construction Sites; (f) Public Agency Activities; and (e) Illicit Connection/Illicit Discharge Elimination Program. These programs collectively are expected to reduce pollutants in storm water monitoring program to estimate mass emissions and toxicity of pollutants in its waters, evaluate causes of toxicity, and several other components to characterize storm water discharges and measure the effectiveness of the Storm Water Quality Management Program. The permit can be downloaded from the Regional Board Storm Water website at http://www.swrcb.ca.gov/rwqcb4/html/programs/Stormwater/stormwater.html.

An important requirement of both the Los Angeles County and the City of Long Beach municipal storm water permits is implementation of the Standard Urban Storm Water Mitigation Plans (SUSMPs) and numerical design standards for Best Management Practices (BMPs), which municipalities began implementing in February 2001. The final SUSMP was issued on March 8, 2000, and amended in the permit, adopted on December 13, 2001. The SUSMP is designed to ensure that storm water pollution is addressed in one of the most effective ways possible, i.e., by incorporating BMPs in the design phase of

Los Angeles River Watershed (WMI Chapter – December 2001 Version)

new development and redevelopment. It provides for numerical design standards to ensure that storm water runoff is managed for water quality and quantity concerns. The purpose of the SUSMP requirements is to minimize, to the maximum extent practicable, the discharge of pollutants of concern from new and redevelopment. The requirements are very similar to the Ventura County SQUIMP. The numerical design standard is that post-construction treatment BMPs be designed to mitigate (infiltrate or treat) storm water runoff from the first ¾ inch of rainfall, prior to its discharge to a storm water conveyance system. Other standards also apply; additional information on the SUSMP may be found on the Regional Board Storm Water website at

http://www.swrcb.ca.gov/rwqcb4/html/news/susmp/susmp_details.html.

Regulation of groundwater protection activities is intended to eventually become integrated into the watershed management approach while land disposal activities will likely remain separate. Accomplishment of core regulatory activities are a high priority that is currently funded; however, funds do not tend to go far enough to encompass extensive enforcement and response to complaints; however, enforcement is a high priority.

MONITORING AND ASSESSMENT

Work on a TMDL for nitrogen in the watershed is currently underway. Intensive monitoring has been conducted and a watershed model has been developed by SCCWRP.

NONPOINT SOURCE PROGRAM

The major nonpoint source-generated pollutants found throughout the watershed that have contributed to its impairments are lead, coliform, and oil, while chlorpyrifos is implicated in the upper watershed. These pollutants are common components of dry weather urban runoff and wet weather storm runoff. In many ways, the "point source" municipal stormwater permit for LA County will be a major tool in nonpoint source pollution elimination. Permitees are responsible for development and implementation of storm water management plans, for plans to eliminate non-storm water discharges (dry weather urban runoff), and must apply best management practices to prevent storm water pollution.

The Regional Board encourages pollution prevention and source control; the 205(j) and 319(h) grants are tools to provide funds for these types of projects. For FY02/03, we have listed as a priority for 319(h) grant funding activities (see <u>Table 3</u>) which demonstrate effective ways to reduce loadings of trash, nutrients, and coliform through pilot projects which implement trash reduction, management of horse corral runoff, golf course irrigation water runoff, urban runoff, or implementation of septic correction measures.

A current 319(h) project by the Friends of the Los Angeles River will terminate in 2002. The project involves volunteer monitoring of the river for physical and chemical parameters and surveys of the natural bottom portions of the river.

The City of Los Angeles Department of Public Works and Stormwater Management Division received a Proposition 13 grant (Nonpoint Source Subaccount) in 2001 to install a low-flow diversion and treatment system for the 8th Street drainage area leading into the river. The most severe bacterial pollution along the entire river has been found at this storm drain. All dry weather flow will be diverted to the sewer

Los Angeles River Watershed (WMI Chapter - December 2001 Version)

system. Trash and other solid pollutants will be captured both during diversion and non-diversion periods.

Proposition 13 funds (Watershed Protection Subaccount) were also awarded to the nonprofit organization the Los Angeles and San Gabriel Rivers Watershed Council to evaluate the effectiveness of infiltration BMPs on water quality at various depths as urban runoff infiltrates into the groundwater supply.

Staff will also be involved in stakeholder meetings and will assist in the development of watershed management plans which will be expected to address strategies to reduce point and nonpoint source pollutants as well as other issues other than strictly water quality concerns.

BASIN PLANNING

A priority basin planning issue is to implement the Basin Plan's ammonia objective. Some dischargers believe the objective may be too stringent for certain waters and that site-specific objectives may be justified while some resource agencies and many environmental groups support the current objective. The Regional Board objective for ammonia allows for studies to be performed to explore site-specific objectives, if appropriate. Dischargers which must meet this objective by June 2002, and should be well on their way to compliance by this point. This issue is especially relevant in the LA River since ammonia is already known to be a pollutant of concern.

The 2001 Triennial Review identified adoption of TMDLs as Basin Plan amendments the highest priority issue that can be accomplished given existing resource levels. Approximately 0.5 PYs/TMDL is utilized for this task. Determination of appropriate nutrient (nitrate and phosphate) objectives for protection of aquatic life is also a high priority that is currently unfunded. 2 PYs are needed for this task.

Basin Planning activities will include continued participation in both internal and external watershed planning efforts and further incorporation of watershed management and principles and watershed-specific priorities into future updates of the Basin Plan, where appropriate.

Review and comment on EIRs for the highest priority projects within the watershed will continue; however, there is currently no funding for this program.

WETLANDS PROTECTION AND MANAGEMENT

<u>The Southern California Wetlands Recovery Project</u> considers of various parcels along the lower Los Angeles River in the city of Long Beach a high priority in the current year's workplan. A combined Lower Los Angeles and San Gabriel Rivers Habitat Needs Assessment is another high priority project. Big Tujunga Wash Revegetation and Restoration is also in the current year's workplan.

<u>The San Gabriel and Lower Los Angeles Rivers and Mountains Conservancy</u> is an independent State agency within the Resources Agency. State law established the Conservancy in 1999. Its jurisdiction includes the San Gabriel River and its tributaries, the Lower Los Angeles River and its tributaries, and the San Gabriel Mountains. Puente Hills, and San Jose Hills. It was established to preserve open space and habitats in order to provide for low-impact recreation and educational uses, wildlife and habitat restoration and protection, and watershed improvements within its jurisdiction. It is currently involved Los Angeles River Watershed (WMI Chapter – December 2001 Version)

with beginning work on an open space plan for the area. Propositions 12 and 13 have directed funds to the Conservancy.

<u>The Santa Monica Mountains Conservancy</u> is a state agency created by the Legislature in 1979 charged with primary responsibility for acquiring property with statewide and regional significance, and making those properties accessible to the general public. The Conservancy manages parkland in the Santa Monica Mountains, Santa Susana Mountains, the Simi Hills, the Santa Clarita Woodlands, the Whittier-Puente Hills, the Sierra Pelona, the Los Angeles River Greenway, the Rio Hondo, the Verdugo Mountains, the Santa Gabriel Mountains, and the San Rafael Hills. The agency's goals are to: 1) implement the Santa Monica Mountains Comprehensive Plan, 2) implement the Rim of the Valley Trails Corridor Master Plan, 3) implement the Los Angeles County River Master Plan, 4) further cooperation with local governments in the region to secure open space and parkland, and 5) expand education, public access, and resource stewardship components in a manner that best serves the public, protects habitat, and provides recreational opportunities.

WATERSHED MANAGEMENT

Watershed management planning for three subwatersheds draining to the river received Proposition 13 (Watershed Protection Subaccount) funding in 2001. The nonprofit group Northeast Trees will direct development of a watershed plan for the Arroyo Seco Subwatershed. The nonprofit group the Los Angeles and San Gabriel Rivers Watershed Council will direct development of a watershed plan for the Compton Creek Subwatershed. Finally, the San Gabriel Valley Council of Governments will direct development of a watershed plan for the Rio Hondo Subwatershed.

Near-term Activities

Specific resource needs are described in the Region-wide Section of this document.

Following renewal of the watershed's permits, core regulatory activities will focus on permit compliance, monitoring report review, and enforcement as needed. Members of the watershed team will be involved with periodic updates of the State of the Watershed Report. Additionally, there will be on-going interaction with stakeholders and followup on goals established during the permit renewal phase. Pending completion of a final TMDL we will pursue agreement on pollutant loadings that can be implemented through future NPDES permits, the municipal stormwater permit, and through other nonpoint source control measures.

A preliminary review of resources for core regulatory activities against cost factors has determined that our region is seriously underfunded for our baseline program. We will be seeking more funding for our core program activities.

<u>Monitoring and special studies</u>: Quarterly water quality assessment monitoring at a minimum of 14 stations along the LA River Watershed (particularly its tributaries) with sampling for general minerals, nutrients, metals, coliform, pesticides, radioactivity, volatile organics, and other organics, as well as gathering baseline information on trash, continues to be needed. **The annual cost of this monitoring is estimated at \$113,400.** This monitoring will be in addition to monitoring of the main channel conducted by dischargers. Additionally, a number of special studies will be needed which are expected to cost a total of \$108,000. TMDLs that need to be developed include:

1) Ammonia: The first phase of the TMDL was completed in FY97/98. Currently the model is at the calibration stages for dry and wet weather simulations. Historical data as been gathered from the Regional Board and various other agencies to calibrate the model. Investigation of nitrogen uptake by algae and algal growth rates and river nitrification rates are currently underway, and will be available for use in the model simulations.

2) Coliform: A first review indicates that the coliform contributions from POTWs is not significant. To give us a rough estimate of the sources of coliform, special studies are needed to determine the type of coliform present in the river: from human waste, horses, wildlife, or other. These studies are estimated to cost \$75,000. Once the sources have been identified, a load allocation may be calculated, and BMPs or other solutions may be proposed to achieve such allocations.

3) Metals: To develop a first phase TMDL for metals, more monitoring is needed. However, staff resources should be dedicated to data assessment and analysis, and to prepare an implementation strategy.

4) Trash: The municipal stormwater permit co-permittees in coordination with the Regional Board will be conducting a study to determine the threshold level for beneficial use impairment as part of this TMDL effort. A draft TMDL is out for review.

5) Pesticides: A section of the river has been listed impaired due to pesticides found in fish or shellfish. POTWs are currently implementing effluent limitations to control pesticide loadings. Nonpoint source contributions need to be estimated. If toxicity money is available, \$100,000 would allow us to pinpoint specific areas and seasons where we have problems.

6) Volatile organic compounds: A section of the river has been listed impaired due to VOCs from ground water. As efforts to clean up the ground water in the San Fernando Valley are implemented, staff expects that contamination from VOCs will decrease. Monitoring of VOCs is needed to determine if this assumption is correct.

This watershed will be a focus for SWAMP monitoring in FY03/04.

Our efforts to involve stakeholders also shall include exploration of funding options (especially for implementation of nonpoint source measures) and continuation of other outreach activities, such as presentations, meetings, and participation in environmental events.

Also, efforts are underway to address problems with urban runoff (through the storm water municipal and industrial NPDES permits) and septic systems. Future activities should focus on horse corrals and golf courses, parks or other green areas. Activities proposed include outreach to implement BMPs. Tier I activities also should include monitoring and assessment to determine if Tier 2 or Tier 3 activities are needed to ensure successful implementation of BMPs and reduction of nitrogen and coliform loadings.

We will maintain involvement with stakeholder activities and pursue funding options, especially those involving implementation of nonpoint source measures (coordinate 205(j) and 319(h) activities) as well as other outreach activities such as speeches, meetings, and participation in environmental events. As resources permit, we will also work with stakeholders to implement provisions of the Coastal Zone Act Reauthorization Amendments.

Potential Long-term Activities

In the long-term, Basin Planning activities will include continued participation in both internal and external watershed planning efforts and further incorporation of watershed management and principles and watershed-specific priorities (such as more refined regional procedures for conducting use attainability analyses and site-specific objective development) into the next update of the Basin Plan. More detailed analysis regarding certain beneficial uses needs to be done (species inhabiting/using the river, potential for aquatic life in the river, future water supply needs/diversions, ground water recharge areas). We will continue to pursue funding for Basin Planning programs. Comments on watershed issues in CEQA documents (for the highest priority projects) will continue to be prepared; however, there is currently no funding for this program.

Other issues include:

- Balancing maintenance of habitat in the river with flood control needs
- Evaluation of areas in the river for restoration purposes
- Evaluating critical habitat areas
- Evaluating the most protective (while providing flood control) long-term plans for vegetation/sediment removal under the 401certification program
- Evaluate and implement low flow diversions where appropriate
- Assist in greenway developments along the river
- Evaluate estuarine habitats and water quality
- Implementing biological monitoring

THIS PAGE INTENTIONALLY LEFT BLANK

.

2.4 SAN GABRIEL RIVER WATERSHED

This watershed will be targeted for permit renewal purposes in FY05/06.

Overview of Watershed



Size of watershed: 689 sq. mi.

The San Gabriel River receives drainage from a large area of eastern Los Angeles County; its headwaters originate in the San Gabriel Mountains. The watershed consists of extensive areas of undisturbed riparian and woodland habitats in its upper reaches. Much of the watershed of the West Fork and East Fork of the river is set aside as a wilderness area; other areas in the upper watershed are subject to heavy recreational use. The upper watershed also contains a series of flood control dams. Further downstream, towards the middle of the watershed, are large spreading grounds

utilized for groundwater recharge. The watershed is hydraulically connected to the Los Angeles River

through the Whittier Narrows Reservoir (normally only during high storm flows). The lower part of the river flows through a concrete-lined channel in a heavily urbanized portion of the county before becoming an soft bottom channel once again near the ocean in the city of Long Beach. Large electrical power poles line the river along the channelized portion and nurseries, small stable areas, and a large poultry farm are located in these areas.

Water Quality Problems and Issues

Beneficial Uses designated in the watershed:		
Estuary	Above Estuary	
Contact & noncontact water recreation	Contact & noncontact water recreation	
Industrial service supply	Industrial service supply	
Protection of rare & endangered species	Protection of rare & endangered species	
Wildlife habitat	Wildlife habitat	
Spawning	Spawning	
Marine habitat	Warm- & coldwater habitat	
Estuarine habitat	Municipal water supply	
Navigation	Groundwater recharge	
Commercial & sportfishing	Industrial process supply	
Migratory	Agricultural supply	

Pollutants from dense clusters of residential and commercial activities have impaired water quality in the middle and lower watershed. Tertiary effluent from several sewage treatment plants enters the river in its middle reaches (which is partially channelized) while two power generating stations discharge cooling water into the river's estuary. The watershed is also covered under two municipal storm water NPDES permits. Several landfills are also located in the watershed.

Several reservoirs, which exist primarily for flood control

Significant Issues:

- Sluicing of reservoirs
- Protection of groundwater
- recharge areas
 Trash in upper watershed
- Mining/stream,
- modifications
- Ambient toxicity
- Urban and storm water
- runoff qualityNonpoint source loadings
- from nurseries and horse stables

purposes, occur in the upper part of the watershed. Frequent removal of accumulated sediments is necessary to maintain the flood control capacity of these reservoirs. Some of the removal methods previously used have had

Permitted discharges:

- 109 NPDES discharges including: ten major NPDES dischargers (five POTWs), 24 minor permits, 75 discharges covered under general permits
- 2 municipal storm water permits
- 534 dischargers covered under an industrial storm water permit
 - 121 dischargers covered under a construction storm water permit

water quality impacts. Continued need for such maintenance could cause longer-term impacts. A study is currently underway to better assess impacts associated with the sluicing projects.

Types of permitted wastes discharged into the San Gabriel River Watershed:

Nonhazardous (designated) contaminated groundwater	5	General
Nonhazardous (designated) contact cooling water	1	Major
	2	Minor
Nonhazardous (designated) domestic sewage & industrial waste	6	Major
Nonhazardous (designated) wastes from dewatering, rec. lake overflow,	4	Minor
swimming pool wastes, water ride wastewater, or groundwater seepage	38	General
Nonhazardous (designated) noncontact cooling water	1	Minor
	1	General
Nonhazardous (designated) process waste (produced as part of	1	Major
industrial/manufacturing process)	2	Minor
Nonhazardous (designated) stormwater runoff	2	Major
	10	Minor
	1	General
Nonhazardous (designated) washwater waste (photo reuse washwater, vegetable washwater)	1	Minor
Hazardous contaminated groundwater	3	Minor
	8	General
Inert contaminated groundwater	1	General
Inert domestic sewage	1	General
Inert filter backwash brine waters	1	General
Nonhazardous contaminated groundwater	2	General
Nonhazardous wastes from dewatering, rec. lake overflow, swimming pool	1	General
wastes, water ride wastewater, or groundwater seepage)		
Inert wastes from dewatering, rec. lake overflow, swimming pool wastes,	1	Minor
water ride wastewater, or groundwater seepage)	14	General

Hazardous wastes are those influent or solid wastes that contain toxic, corrosive, ignitable, or reactive substances (prior to treatment or disposal) managed according to applicable Department of Health Services standards

Designated wastes are those influent or solid wastes that contain nonhazardous wastes (prior to treatment or disposal) that pose a significant threat to water quality because of their high concentrations

Nonhazardous wastes are those influent or solid wastes that do not contain soluble pollutants or organic wastes (prior to treatment or disposal) and have little adverse impact on water quality

Inert wastes are those influent or solid wastes that do not contain soluble pollutants or organic wastes (prior to treatment or disposal) and have little adverse impact on water quality

Major discharges are POTWs with a yearly average flow of over 0.5 MGD or an industrial source with a yearly average flow of over 0.1 MGD and those with lesser flows but with acute or potential adverse environmental impacts.

Minor discharges are all other discharges that are not categorized as a Major. Minor discharges may be covered by a general permit, which are issued administratively, for those that meet the conditions specified by the particular general permit.

A majority of the 109 NPDES <u>permittees</u> in the watershed discharge directly to the San Gabriel River (39). Twenty-one discharge to Coyote Creek and twelve discharge to San Jose Creek.

Of the 534 dischargers enrolled under the general industrial storm water permit in the watershed, the largest numbers occur in the cities of Industry, Irwindale, Pomona, and Santa Fe Springs. Auto wrecking, lumber, metal plating, trucking, and die casting are a large component of these businesses. About two-thirds of the facilities are greater than one acre in size and about 80 of them are larger than 10 acres

There are 175 construction sites enrolled under the construction storm water permit. The sites are fairly evenly divided between residential and commercial and a similar number of sites are found in both the upper and lower watershed. About one-half of them occur on sites that are larger than ten acres.

IMPAIRMENTS: The upper reaches of the river (in the Angeles National Forest) are heavily used for recreational purposes and have been impacted from trash, debris, and habitat destruction. Various reaches of the river are on the 1998 303(d) list due to nitrogen and its effects, trash, PCBs and pesticides, metals, and coliform. The table below gives examples of typical data ranges which led to the listings. See <u>Table 7</u> in the Appendix for additional details on currently scheduled TMDLs as well as specific pollutants included in the TMDLs.

Impairments	Applicable	Typical Data Ranges	303(d) Listed Waters/Reaches
-	Objective/Criteria	Resulting in Impairment	
ammonia	Basin Plan narrative objective		San Gabriel River Reach 2 (Firestone to Whittier Narrows Dam) San Gabriel River Reach 1 (Estuary to Firestone)
	Basin Plan numeric objective: varies depending on pH and temperature but the general range is 0.53 - 2.7 mg/ of total ammonia (at average pH and temp.) in waters designated	ND - 21.1 mg/l (mean of 10.1±4.1)	San Jose Creek Reach 2 (Temple to I-10 at White Ave) San Jose Creek Reach 1 (SG confluence to Temple St.) Coyote Creek Legg Lake El Dorado Lakes
	as WARM to protect against chronic toxicity and 2.3-28.0 mg/l to protect against acute toxicity		
toxicity	Basin Plan narrative objective	0 – 100% survival	San Gabriel River Reach 3 (Whittier Narrows to Ramona) San Gabriel River Reach 1 (Estuary to Firestone) Coyote Creek Walnut Creek
algae	Basin Plan narrative objective	· ·	San Gabriel River Reach 1 (Estuary to Firestone) San Jose Creek Reach 1 (SG confluence to Temple St.) San Jose Creek Reach 2 (Temple to I-10 at White Ave) Coyote Creek El Dorado Lakes
Eutrophication	Basin Plan narrative objective		El Dorado Lakes
pH	Basin Plan numeric objective: 6.5 - 8.5 pH units	6.9 - 9.4 pH units (mean of 8.5±0.6)	Walnut Creek El Dorado Lakes Legg Lake Santa Fe Dam Park Lake
odors	Basin Plan narrative objective		Legg Lake
low DO, organic enrichment	Basin Plan narrative objective		Puddingstone Reservoir Crystal Lake
	Basin Plan numeric objective: annual mean greater than 7.0 mg/l no single sample less than 5.0 mg/l	0.1 - 14.9 mg/l (mean of 4.3±3.5)	
trash	Basin Plan narrative objective	· · · · · · · · · · · · · · · · · · ·	San Gabriel River East Fork Legg Lake
Lead	USEPA water quality criteria: varies based on hardness but typically 3.2 - 25 ug/l	100 ug/l (maximum)	San Gabriel River Reach 2 (Firestone to Whittier Narrows Dam) Santa Fe Dam Park Lake El Dorado Lakes Legg Lake
Arsenic (tissue)	State Board numeric objective (tissue): Max. Tissue Residue Level 200 ng/g	240 - 300 ng/g (tissue)	San Gabriel River Estuary
Copper	USEPA water quality criteria varies based on hardness but typically 12 - 47 ug/l	90 ug/l (maximum)	Legg Lake El Dorado Lakes Santa Fe Dam Park Lake
Silver	USEPA water quality criteria varies based on hardness but typically 4.1 - 65 ug/l	30 ug/l (maximum)	Coyole Creek
Mercury (tissue)	NAS guidelines (tissue): 500 ng/g	510 ng/g (tissue)	Puddingstone Reservoir El Dorado Lakes

Impairments	Applicable Objective/Criteria	Typical Data Ranges Resulting in Impairment	303(d) Listed Waters/Reaches
coliform	Basin Plan numeric objective: fecal coliform not to exceed log mean of 200 mpn/100ml in 30-day period and not more than 10% of samples exceed 400 MPN/100ml	ND - 240000 MPN/100ml	San Jose Creek Reach 2 (Temple to I-10 at White Ave) San Jose Creek Reach 1 (SG confluence to Temple St.) San Gabriel River Reach 2 (Firestone to Whittier Narrows Dam) San Gabriel River Reach 1 (Estuary to Firestone) Coyote Creek
DDT	State Board numeric objective (tissue): Max. Tissue Residue Level 32.0 ng/g	25 - 36 ng/g (tissue)	Puddingstone Reservoir
PCBs	State Board numeric objective (tissue): Max. Tissue Residue Level 2.2 ng/g	54 - 65 ng/g (tissue)	Puddingstone Reservoir
chlordane	State Board numeric objective (tissue): Max. Tissue Residue Level 1.1 ng/g	16.1 - 31.7 ng/g (tissue)	Puddingstone Reservoir
abnormal fish histology	Basin Plan narrative objective		Coyote Creek San Gabriel River Reach 1 (Estuary to Firestone) San Gabriel River Estuary

CURRENTLY SCHEDULED TMDLS:

Type of TMDL	Listed Waters/Reaches in TMDL	Year Scheduled For Completion (FY)
coliform	San Gabriel River Reaches 1 and 2 San Jose Creek Reaches 1 and 2 Coyote Creek	02/03
Nitrogen and its effects	El Dorado Lakes Puddingstone Reservoir Legg Lake Santa Fe Dam Lake Crystal Lake	03/04
Nitrogen and its effects	San Gabriel River Reaches 1, 2, 3 San Jose Creek Reaches 1 and 2 Coyote Creek Walnut Creek	04/05
Metals	San Gabriel River Reach 2 San Gabriel River Estuary Coyote Creek	05/06

We see a need for an additional 1.4 PYs as well as \$200,000 in contract dollars for FY02/03 TMDL work conducted in this watershed.

Stakeholder Groups

Los Angeles/San Gabriel Rivers Watershed Council: This nonprofit organization was formed in 1995 following a large watershed conference held in the area which served as a springboard for other efforts. The Council has a board of directors and became incorporated as a nonprofit organization in 1996. The group is tracking watershed activities, but has primarily focused on flood control issues in the Los Angeles River as well as opportunities to create greenbelts and restore habitat. The Council's goal is to help facilitate a process to preserve, restore, and enhance all aspects of the two watersheds. More information on this group may be found on their website http://www.lasgrwc.org/.

Friends of the San Gabriel River: This nonprofit organization was formed in 1999 that advocates water quality improvements, restoration of habitat, and increased access to the river for the public. The group recently received a grant from CalFED to conduct volunteer monitoring in the river. More information on this group may be found on their website at <u>http://www.sangabrielriver.org/</u>.

Past Significant Activities

CORE REGULATORY

Individual NPDES permits in this watershed were renewed in FY99/00.

WATERSHED MANAGEMENT

An in-house team of staff completed a "State of the Watershed Report" for the San Gabriel River. This report is available by request as hardcopy or electronic files.

MONITORING AND ASSESSMENT

As part of a larger-scale investigation which concluded in 1996, ambient toxicity (as well as fish histopathology) was evaluated at a number of locations in the river which lead to additional 303(d) listings for impairments. The East Fork Trash TMDL (1999) documented the main sources of trash in the upper watershed.

NONPOINT SOURCE PROGRAM

California State University, Fullerton, under contract with the Regional Board, completed a GIS-based project in the watershed during 2000 which involved verifying with Global Positioning Satellite (GPS) previous Regional Board sampling locations in the river. Digital photos and video of the locations were also taken and aerial photos were also taken. Outfalls, drains, and other structures were, in particular, documented. This information will augment the existing Regional Board GIS for that watershed.

Current Activities

The following is a summary of current regional board activities in the San Gabriel River Watershed which are expected to continue as part of the Watershed Management Initiative on a watershed basis.

CORE REGULATORY

Continuing core regulatory activities that will be integrated into the watershed management approach include (but are not limited to) necessary renewal/revision of NPDES permits. There are nine major dischargers, 25 significant or minor dischargers under individual permits, as well as 39 dischargers currently covered under general permits. Compliance inspections, review of monitoring reports, response to complaints, and enforcement actions relative to the watershed's NPDES permits will continue. All of the County Sanitation Districts' permits for their inland POTWs (which comprise most of the flow in the middle to lower river) are being renewed this year. Due to limited resources, only the basic regulatory activities are performed: review of dischargers' monitoring reports, minimum necessary inspections and sampling, issuance/ renewal of permits, levels 1 and 2 enforcement actions (noncompliance and violation notification), case handling, and answering inquiries from the public.

The San Gabriel River Watershed falls within Los Angeles County which has been covered by a municipal storm water permit since 1990. The third five-year permit was adopted on December 13, 2001. This permit covers Los Angeles County and all the incorporated cities, except the City of Long Beach, which was issued a separate municipal storm water permit in 1999. The Los Angeles County Flood Control District is the Principal Permittee. Under the requirements of the permit, the Permittees

will implement the Storm Water Quality Management Plan which includes the following components: (a) Program Management; (b) Public Information and Participation Program; (c) Industrial/Commercial Facilities Program; (d) Development Planning Program; (e) Programs for Construction Sites; (f) Public Agency Activities; and (e) Illicit Connection/Illicit Discharge Elimination Program. These programs collectively are expected to reduce pollutants in storm water discharges to the maximum extent practicable. In addition, the County will conduct a storm water monitoring program to estimate mass emissions and toxicity of pollutants in its waters, evaluate causes of toxicity, and several other components to characterize storm water discharges and measure the effectiveness of the Storm Water Quality Management Program. The permit can be downloaded from the Regional Board Storm Water website at http://www.swrcb.ca.gov/rwqcb4/html/programs/Stormwater/stormwater.html.

An important requirement of both the Los Angeles County and the City of Long Beach municipal storm water permits is implementation of the Standard Urban Storm Water Mitigation Plans (SUSMPs) and numerical design standards for Best Management Practices (BMPs), which municipalities began implementing in February 2001. The final SUSMP was issued on March 8, 2000, and amended in the permit, adopted on December 13, 2001. The SUSMP is designed to ensure that storm water pollution is addressed in one of the most effective ways possible, i.e., by incorporating BMPs in the design phase of new development and redevelopment. It provides for numerical design standards to ensure that storm water runoff is managed for water quality and quantity concerns. The purpose of the SUSMP requirements is to minimize, to the maximum extent practicable, the discharge of pollutants of concern from new and redevelopment. The requirements are very similar to the Ventura County SQUIMP.

The numerical design standard is that post-construction treatment BMPs be designed to mitigate (infiltrate or treat) storm water runoff from the first ³/₄ inch of rainfall, prior to its discharge to a storm water conveyance system. Other standards also apply; additional information on the SUSMP may be found on the Regional Board Storm Water website at <u>http://www.swrcb.ca.gov/rwqcb4/html/news/susmp/susmp_details.html</u>.

The watershed also falls partly within the City of Long Beach which was issued a municipal storm water permit in 1999.

NONPOINT SOURCE PROGRAM

The Regional Board encourages pollution prevention and source control; the 205(j), Prop 13, SRF, and 319(h) grants are tools to provide funds for these types of projects. For FY02/03, we have listed as a priority for 319(h) grant funding activities (see <u>Table 3</u>) which demonstrate effective ways to reduce loadings of trash, nutrients, and coliform through pilot projects which implement trash reduction, management of horse corral runoff, golf course irrigation water runoff, urban runoff, or implementation of septic correction measures. High priority projects also include those involving restoration of aquatic and riparian habitats, as well as, enhancement of recreational uses.

MONITORING AND ASSESSMENT

In support of TMDL work, as well to obtain other needed information, we are requesting funding in order to start nitrogen, coliform, and metals TMDLs which are currently scheduled. We also plan on conducting ambient toxicity monitoring work and noted the need for a tidal prism mixing study to resolve issues concerning the fate of freshwater effluent in the estuary.

California State University, Fullerton, under contract with the Regional Board, completed a GIS-based project in the watershed during 2000 which involved verifying with Global Positioning Satellite (GPS) previous Regional Board sampling locations in the river. Digital photos and video of the locations were also taken and aerial photos were also taken. This information will augment the existing Regional Board GIS for that watershed.

BASIN PLANNING

Basin Planning activities will include continued participation in both internal and external watershed planning efforts and further incorporation of watershed management and principles and watershed-specific priorities into future updates of the Basin Plan, where appropriate.

The 2001 Triennial Review identified adoption of TMDLs as Basin Plan amendments the highest priority item that can be accomplished with current levels of funding. An estimated 0.5 PYs/TMDL is utilized. Another high priority, currently funded item identified is an evaluation of specific proposals for changes to beneficial uses. After evaluation, one to three use revisions would be done over the next three years. There is one revision to be considered in this watershed, namely, moving El Dorado Lakes from the Los Angeles River Watershed to the San Gabriel River Watershed in the Basin Plan. Each use revision would utilize an estimated 0.1 PYs.

WETLANDS PROTECTION AND MANAGEMENT

<u>The Southern California Wetlands Recovery Project</u> considers development of an El Dorado Wetlands Restoration Plan a high priority in the current year's workplan. The Project also considers augmentation of funding for development of the Coyote Creek Subwatershed Management Plan (already partially funded though the County of Orange, Proposition 13, the County of Los Angeles, and the US Army Corps of Engineers) a high priority. A combined Lower Los Angeles and San Gabriel Rivers Habitat Needs Assessment is another high priority project.

<u>The San Gabriel and Lower Los Angeles Rivers and Mountains Conservancy</u> is an independent State agency within the Resources Agency. State law established the Conservancy in 1999. Its jurisdiction includes the San Gabriel River and its tributaries, the Lower Los Angeles River and its tributaries, and the San Gabriel Mountains. Puente Hills, and San Jose Hills. It was established to preserve open space and habitats in order to provide for low-impact recreation and educational uses, wildlife and habitat restoration and protection, and watershed improvements within its jurisdiction. It is currently involved with finalizing an open space plan for the area. Propositions 12 and 13 have directed funds to the Conservancy.

<u>The Santa Monica Mountains Conservancy</u> is a state agency created by the Legislature in 1979 charged with primary responsibility for acquiring property with statewide and regional significance, and making those properties accessible to the general public. The Conservancy manages parkland in the Santa Monica Mountains, Santa Susana Mountains, the Simi Hills, the Santa Clarita Woodlands, the Whittier-Puente Hills, the Sierra Pelona, the Los Angeles River Greenway, the Rio Hondo, the Verdugo Mountains, the San Gabriel Mountains, and the San Rafael Hills. The agency's goals are to: 1) implement the Santa Monica Mountains Comprehensive Plan, 2) implement the Rim of the Valley Trails Corridor Master Plan, 3) implement the Los Angeles County River Master Plan, 4) further cooperation with local governments in the region to secure open space and parkland, and 5) expand education, public

access, and resource stewardship components in a manner that best serves the public, protects habitat, and provides recreational opportunities.

WATERSHED MANAGEMENT

The San Gabriel Mountains Regional Conservancy received Proposition 13 funding (Watershed Protection Subaccount) in 2001 to direct development of a watershed plan for the San Gabriel River above Whittier Narrows. This would include the Walnut Creek and San Jose Creek Watersheds.

<u>Near-term Activities</u>

Specific resource needs are described in the Region-wide Section of this document.

A preliminary review of resources for core regulatory activities against cost factors has determined that our region is seriously underfunded for our baseline program. We will be seeking more funding for our core program activities.

The 2001 Triennial Review identified a couple of high priority, currently unfunded items that affect this watershed. One is an evaluating adding or creating a subcategory of a beneficial use to better account for subsistence fishing as well as sport fishing in inland waters. This would require an estimated 0.5 PYs as well as contract dollars. Another priority is evaluating the appropriateness of a reservoir sluicing prohibition. This would require an estimated 0.5 PYs.

This watershed will be a focus for SWAMP monitoring in FY03/04.

We will maintain involvement with stakeholder activities and pursue funding options, especially those involving implementation of nonpoint source measures (coordinate 205(j), Prop. 13, SRF, and 319(h) activities) as well as other outreach activities such as speeches, meetings, and participation in environmental events. As resources permit, we will also work with stakeholders to implement provisions of the Coastal Zone Act Reauthorization Amendments.

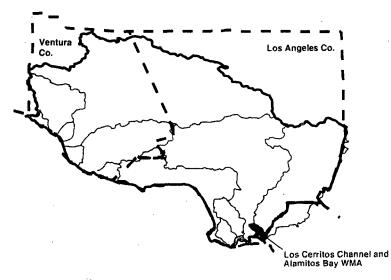
Potential Long-term Activities

- Development of coordinated watershed monitoring program
- Hydrologic study of the estuary to evaluate mixing dynamics and effects on water quality and beneficial uses
- Evaluation of fish tissue from fish in the lower river and estuary
- Evaluation of toxicity impacts in the estuary
- Evaluation of habitats in the middle/lower river
- Evaluation of impacts from reservoir cleaning on water quality, particularly fisheries-related
- Evaluation of mining on instream beneficial uses
- Evaluation of impacts of reclaimed water on river/groundwater
- Evaluation of success of trash TMDL efforts in upper river
- Evaluation of impacts from industrial stormwater in the watershed
- Consideration of TMDL-related issues
- Implementation of biological monitoring

2.5 LOS CERRITOS CHANNEL AND ALAMITOS BAY WMA

This watershed will be targeted for permit renewal purposes in FY05/06.

Overview of WMA



Los Cerritos Channel, Tidal Prism, and Wetlands: The Los Cerritos Channel is concrete-lined above the tidal prism and drains a relatively small area of east Long Beach, albeit a densely urbanized one. The channel's tidal prism starts at Anaheim Road and connects with Alamitos Bay through the Marine Stadium; the wetlands connects to the Channel a short distance from the lower end of the Channel. The wetlands, and portion of the channel near the wetlands, is an overwintering site for a great diversity of birds (up to 50 species) despite its small size. An endangered bird species, the Belding's Savannah Sparrow,

may nest there and an area adjacent to the wetlands is a historic least tern colony site. One small marina is located in the channel which is also used by rowing teams and is a popular fishing area.

Alamitos Bay: Alamitos Bay is composed of the Marine Stadium, a recreation facility built in 1932 and used for boating, water skiing, and jet skiing; Long Beach Marina, which contains five smaller basins for recreational craft and a boatyard; a variety of public and private berths; and the Bay proper which includes several small canals, a bathing beach, and several popular clamming areas. A small bathing lagoon, Colorado Lagoon in Long Beach, has a tidal connection with the Bay and a small wildlife pond, Sims Pond, also has a tidal connection. The latter is heavily used by overwintering migratory birds.

Beneficial uses designated in the watershed:		
Estuary (marina, wetlands, bay)	Above Estuary	
Contact & noncontact water recreation	Wildlife habitat	
Industrial service supply		
Navigation	Intermittent uses:	
Commercial & sportfishing Estuarine habitat	Noncontact water recreation	
Marine habitat	Warmwater habitat	
Wildlife habitat		
Preservation of rare & endangered species		
Migration of aquatic organisms	•	
Spawning habitat		
Shellfish harvesting		
Wetlands habitat		

Water Quality Problems and Issues

Significant Issues:

- Loss of wetlands habitat in Los Cerritos area
- Impacts from antifouling paint in marinas
- Urban and storm water runoff impacts on
- isolated water bodies
- Loss of tidal exchange

A considerable amount of leaching of boat paint likely occurs in the Bay, particularly in the marina. Nonpoint source runoff from storm drains is also a likely source of problems.

Types of permitted wastes discharged into the Los Cerritos Channel WMA:

Nature of Waste Prior to Treatment or Disposal # of Permits

Types of Permits Nonhazardous (designated) filter backwash brine waters 1 Minor Nonhazardous (designated) wastes from dewatering, rec. lake overflow, 1 General swimming pool wastes, water ride wastewater, or groundwater seepage Nonhazardous (designated) stormwater runoff 2 Minor General Nonhazardous (designated) noncontact cooling water 1 General Hazardous contaminated groundwater 1 Minor 2 General Inert wastes from dewatering, rec. lake overflow, swimming pool wastes, 3 General water ride wastewater, or groundwater seepage

Hazardous wastes are those influent or solid wastes that contain toxic, corrosive, ignitable, or reactive substances (prior to treatment or disposal) managed according to applicable Department of Health Services standards

Designated wastes are those influent or solid wastes that contain nonhazardous wastes (prior to treatment or disposal) that pose a significant threat to water quality because of their high concentrations

Nonhazardous wastes are those influent or solid wastes that do not contain soluble pollutants or organic wastes (prior to treatment or disposal) and have little adverse impact on water quality

Inert wastes are those influent or solid wastes that do not contain soluble pollutants or organic wastes (prior to treatment or disposal) and have little adverse impact on water quality

Major discharges are POTWs with a yearly average flow of over 0.5 MGD or an industrial source with a yearly average flow of over 0.1 MGD and those with lesser flows but with acute or potential adverse environmental impacts.

Minor discharges are all other discharges that are not categorized as a Major. Minor discharges may be covered by a general permit, which are issued administratively, for those that meet the conditions specified by the particular general permit.

Most of the 12 NPDES permittees in the watershed discharge to Los Cerritos Channel; the rest discharge to Alamitos Bay.

Of the 17 dischargers enrolled under the general industrial storm water permit in the watershed, the majority occur in the cities of Long Beach. Many of these businesses are involved with aircraft or watercraft production or maintenance. Most of the facilities are between one and ten acres in size.

There are 15 construction sites enrolled under the construction storm water permit. About one-half of them occur on sites that are larger than ten acres.

IMPAIRMENTS: Beneficial uses in the wetlands area are considered fully supported while those in the channel are not. Beneficial uses in the Bay are, for the most part, considered fully supported although

2.5-2

- **Permitted discharges:**
- 12 NPDES discharges: four minor and eight under general permits
- 2 municipal storm water permits
- 17 dischargers covered under an industrial storm water permit
- 15 dischargers covered under a construction storm
- water permit

Los Cerritos Channel and Alamitos Bay WMA (WMI Chapter - December 2001 Version)

Long Beach Marina is considered a site of concern due to elevated sediment concentrations of metals. The table below gives examples of typical data ranges which led to the listings. See <u>Table 7</u> in the Appendix for additional details on currently scheduled TMDLs as well as specific pollutants included in the TMDLs.

Impairments	Applicable	Typical Data Ranges	303(d) Listed Waters/Reaches
	Objective/Criteria	Resulting in Impairment	•
Ammonia	Basin Plan narrative objective		Los Cerritos Channel
	_		
	Basin Plan numeric objective:	ND - 2.19 mg/l (mean of 0.34 ± 0.41)	
	varies depending on pH and		
	temperature but the general		
,	range is 0.53 - 2.7 mg/l of total		· · · · · · · · · · · · · · · · · · ·
	ammonia (at average pH and		
	temp.) in waters designated		
	as WARM to protect against chronic		
	toxicity and 2.3-28.0 mg/l to protect		
	against acute toxicity		
Copper	Basin Plan narrative objective		Los Cerritos Channel
(in tissue)			
Lead ·	Basin Plan narrative objective	510 ug/g (sediment)	Colorado Lagoon
(in sediment)			Los Cerritos Channel
Zinc	Basin Plan narrative objective	690 ug/g (sediment)	Colorado Lagoon
(in sediment)		00.	Los Cerritos Channel
(
chlordane	State Board numeric objective (tissue):	64.9 ng/g (tissue)	Colorado Lagoon
(in tissue)	Max. Tissue Residue Level 1.1 ng/g		
DDT	State Board numeric objective (tissue):	59.9 ng/g (tissue)	Colorado Lagoon
	Max. Tissue Residue Level 32.0 ng/g		, °
PCBs	State Board numeric objective (tissue):	42.0 ng/g (tissue)	Colorado Lagoon
	Max. Tissue Residue Level 2.2 ng/g		S S
dieldrin	State Board numeric objective (tissue):	18.2 ng/g (tissue)	Colorado Lagoon
	Max. Tissue Residue Level 0.65 ng/g		č
sediment toxicity	Basin Plan narrative objective		Colorado Lagoon
coliform	Basin Plan numeric objective:	2 - 170000 MPN/100ml	Los Cerritos Channel
	Inland: fecal coliform not to exceed	· · · · · · · · · · · · · · · · · · ·	
	log mean of 200 mpn/100ml in 30-day		
	period and not more than 10% of		· ·
	samples exceed 400 MPN/100ml		
	Beaches: total coliform not to exceed		
	1,000 MPN/100ml in more than 20% of		
	samples in 30 days and not more than		
	10,000 MPN/100ml at any time	·	
PAHs	Basin Plan narrative objective	10,000 ng/g (sediment)	Colorado Lagoon

CURRENTLY SCHEDULED TMDLS:

Type of TMDL	Listed Waters/Reaches in TMDL	Year Scheduled For Completion (FY)
coliform	Los Cerritos Channel	04/05
ammonia	Los Cerritos Channel	04/05
metals	Los Cerritos Channel Colorado Lagoon	04/05
PAHs	Colorado Lagoon	04/05
Historic pesticides	Colorado Lagoon	04/05

Stakeholder Group

It is anticipated the Los Angeles/San Gabriel Watershed Council and the Friends of the San Gabriel River will function, at least initially, as this WMA's stakeholder groups. The Los Cerritos WMA is

Los Cerritos Channel and Alamitos Bay WMA (WMI Chapter - December 2001 Version)

located between the Los Angeles and San Gabriel Rivers and drains to the same general area as the San Gabriel River. There is also a minor hydraulic connection between the lower San Gabriel River and Los Cerritos Channel due to the location of a power plant intake with the Long Beach Marina; the discharge from this facility is into the San Gabriel River estuary. Another potential stakeholder group is the Los Cerritos Wetlands Task Force <u>http://www.loscerritos.org/</u>.

Current Activities

The following is a summary of current regional board activities in the Los Cerritos Channel and Alamitos Bay Watershed which are expected to continue as part of the Watershed Management Initiative on a watershed basis.

CORE REGULATORY

Continuing core regulatory activities that will be integrated into the watershed management approach include (but are not limited to) necessary renewal/revision of NPDES <u>permits</u>. There eight significant or minor dischargers under individual permits as well as seven dischargers currently covered under general permits. Compliance inspections, review of monitoring reports, response to complaints, and enforcement actions relative to the watershed's NPDES permits will continue.

The Los Cerritos Channel and Alamitos Bay WMA falls partly within Los Angeles County which was issued a renewed municipal storm water permit in December 2001. There are 87 co-permittees covered under this permit including 85 cities, the County of Los Angeles, and the California Department of Transportation (Caltrans). Work on the permit will involve review of monitoring reports, evaluation of the storm water program's effectiveness, coordination with other watershed efforts, and modification of the permit as necessary. The watershed falls mostly within the City of Long Beach which was issued a municipal storm water permit in 1999.

An important requirement of both storm water municipal permits is implementation of the Standard Urban Storm Water Mitigation Plans (SUSMPs) and Numerical Design Standards for Best Management Practices (BMPs) which were adopted in 2000. The SUSMP is designed to ensure that storm water pollution is addressed in one of the most effective ways possible, i.e., by incorporating BMPs in the design phase of new development and redevelopment. It provides for numerical design standards to ensure that storm water runoff is managed for water quality concerns in addition to flood protection and that pollutants carried by storm water are retained and not delivered to waterways.

The numerical design standard is that post-construction treatment BMPs be designed to mitigate (infiltrates or treat) storm water runoff from the first ³/₄ inch of rainfall, prior to its discharge to a storm water conveyance system. Other standards also apply; additional information on the SUSMP may be found on the Regional Board website <u>http://www.swrcb.ca.gov/rwqcb4</u>.

NONPOINT SOURCE PROGRAM

The Regional Board encourages pollution prevention and source control; the 205(j) and 319(h) grants are tools to provide funds for these types of projects. For FY02/03, we have listed as a priority for 319(h) grant funding activities (see <u>Table 3</u>) which restore aquatic and riparian habitats and those that enhance recreational uses.

Los Cerritos Channel and Alamitos Bay WMA (WMI Chapter - December 2001 Version)

BASIN PLANNING

The 2001 Triennial Review identified adoption of TMDLs as Basin Plan amendments the highest priority issue that can be accomplished with current levels of funding. Approximately 0.5 PYs/TMDL would be utilized.

Basin Planning activities will include continued participation in both internal and external watershed planning efforts and further incorporation of watershed management and principles and watershed-specific priorities into future updates of the Basin Plan, where appropriate.

WETLANDS PROTECTION AND MANAGEMENT

1

The <u>Southern California Wetlands Recovery Project</u> has identified acquisition of an option on the 185acre Bixby Ranch, the 100-acre Hellman Ranch, as well as the Bryant Ranch parcels in and around Los Cerritos Wetlands as priority projects in their current year workplan. Development of a conceptual restoration plan for the wetlands is also a high priority. Another high priority project in the watershed management area is restoration of Colorado Lagoon.

<u>Near-term Activities</u>

Specific resource needs are described in the Region-wide Section of this document.

A preliminary review of resources for core regulatory activities against cost factors has determined that our region is seriously underfunded for our baseline program. We will be seeking more funding for our core program activities and TMDLs in this area.

This watershed will be a focus for SWAMP monitoring in FY03/04.

We will maintain involvement with stakeholder activities and pursue funding options, especially those involving implementation of nonpoint source measures (coordinate 205(j) and 319(h) activities) as well as other outreach activities such as speeches, meetings, and participation in environmental events. As resources permit, we will also work with stakeholders to implement provisions of the Coastal Zone Act Reauthorization Amendments.

Potential Long-term Activities

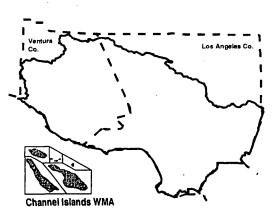
- Evaluation of existing conditions/beneficial uses
- Consideration of TMDL-related issues
- Implementation of biological monitoring

2.5-5

2.6 THE CHANNEL ISLANDS WMA

This watershed will be targeted for permit renewal purposes in FY05/06.

Overview of WMA



The Channel Islands within the Region's boundaries are: . Anacapa, San Nicolas, Santa Barbara, Santa Catalina, and San Clemente Islands.

Beneficial Uses of Island Watercourses

Municipal supply Groundwater recharge Contact & noncontact water recreation Warmwater habitat Wildlife habitat Preservation of rare & endangered species

Anacapa and Santa Barbara Islands are part of the Channel Islands National Park. The waters within six nautical miles of Anacapa and Santa Barbara Islands are designated a national marine sanctuary.

The ocean waters adjacent to the islands (not the entire circumference of Santa Catalina however) were designated Areas of Special Biological Significance by the state of California. The west side of San Nicolas supports a large gull rookery and elephant seal breeding area. The U.S. Navy has facilities on San Nicolas (and a desalination plant) and San Clemente Islands with a small package treatment plant on the latter. San Clemente Island is the primary maritime training area

for the U.S. Department of the Navy Pacific Fleet, U.S. Navy

The Channel Islands WMA

Five islands

- Areas offshore of islands designated as Areas of Special Biological Significance
- High quality marine and rocky intertidal habitat
- Heavy use by marine mammals and endangered species
- No impairments

SEALs, and the U.S. Marine Corps. The city of Avalon is located on Santa Catalina Island and also has a small treatment plant.

Water Quality Problems and Issues

Water quality in the vicinity of the islands is uniformly good. There are some potential threats from naval facilities and small treatment plants; however, no part of this watershed management area is on the 303(d) list.

Permitted discharges:

- 5 NPDES discharges including one POTW (major discharge) on Catalina Island
- Four minor NPDES discharges
- 6 dischargers covered under an industrial storm water permit
- I discharger covered under a construction storm water permit

Types of permitted wastes discharged into the Channel Islands WMA:

Nature of Waste Prior to Treatment or Disposal # of Pe	ermits Ty	vpes of Permits
Nonhazardous (designated) filter backwash brine waters	2	Minor
Nonhazardous (designated) wastes from dewatering, rec. lake overflow,	1	Minor
swimming pool wastes, water ride wastewater, or groundwater seepage		-
Nonhazardous (designated) domestic sewage	1	Major
	1	Minor

Hazardous wastes are those influent or solid wastes that contain toxic, corrosive, ignitable, or reactive substances (prior to treatment or disposal) managed according to applicable Department of Health Services standards

Designated wastes are those influent or solid wastes that contain nonhazardous wastes (prior to treatment or disposal) that pose a significant threat to water quality because of their high concentrations

Nonhazardous wastes are those influent or solid wastes that do not contain soluble pollutants or organic wastes (prior to treatment or disposal) and have little adverse impact on water quality

Inert wastes are those influent or solid wastes that do not contain soluble pollutants or organic wastes (prior to treatment or disposal) and have little adverse impact on water quality

Major discharges are POTWs with a yearly average flow of over 0.5 MGD or an industrial source with a yearly average flow of over 0.1 MGD and those with lesser flows but with acute or potential adverse environmental impacts.

Minor discharges are all other discharges that are not categorized as a Major. Minor discharges may be covered by a general permit, which are issued administratively, for those that meet the conditions specified by the particular general permit.

Most of the <u>NPDES</u>, general industrial and general construction dischargers are located on Catalina Island.

Stakeholder Group

There is no stakeholder group organized for the islands.

Current Activities

CORE REGULATORY

Continuing core regulatory activities that will be integrated into the watershed management approach include (but are not limited to) necessary renewal/revision of NPDES permits. There is one major discharger (sewage treatment plant on Santa Catalina Island) and four significant or minor dischargers under individual permits. Compliance inspections, review of monitoring reports, response to complaints, and enforcement actions relative to the watershed's NPDES permits will continue.

Due to limited resources, only the basic regulatory activities are performed: review of dischargers' monitoring reports, minimum necessary inspections and sampling, issuance/renewal of permits, levels 1 and 2 enforcement actions (noncompliance and violation notification), case handling, and answering inquiries from the public.

BASIN PLANNING

The 2001 Triennial Review identified adoption of TMDLs as Basin Plan amendments the highest priority issue that can be accomplished with current levels of funding. Approximately 0.5 PYs/TMDL would be utilized.

The Channel Islands WMA (WMI Chapter - December 2001 Version)

A draft final San Clemente Island Integrated Natural Resources Management Plan (INRMP) for San Clemente Island has been prepared by he U.S. Navy. The Island is home to a variety of unique and rare biological resources both on the land and in the adjacent waters. The INRMP will establish priorities for the next 5 years by which the Island provides necessary military training opportunities, while sustaining and enhancing the natural resources found there. More information may be found at: <u>http://www.sci-inrmp.org/public/publicresources.htm</u>

<u>Near-term Activities</u>

Specific resource needs are described in the Region-wide Section of this document.

A preliminary review of resources for core regulatory activities against cost factors has determined that our region is seriously underfunded for our baseline program. We will be seeking more funding for our core program activities.

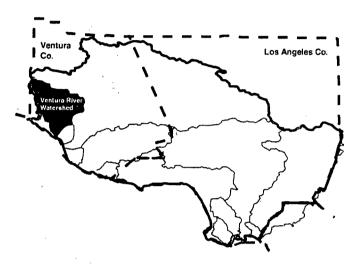
This watershed will be a focus for SWAMP monitoring in FY04/05.

We will maintain involvement with island activities and pursue funding options, especially those involving implementation of nonpoint source measures (coordinate 205(j) and 319(h) activities) as well as other outreach activities such as speeches, meetings, and participation in environmental events. As resources permit, we will also work with stakeholders to implement provisions of the Coastal Zone Act Reauthorization Amendments.

2.7 VENTURA RIVER WATERSHED

This was a targeted watershed for permitting purposes in FY95/96 and FY00/01.

Overview of Watershed



The Ventura River and its tributaries drain a coastal watershed in western Ventura County. The watershed covers a fan-shaped area of 235 square miles, which is situated within the western Transverse Ranges (the only major eastwest mountain ranges in the continental U.S.). From the upper slopes of the Transverse Ranges, the surface water system in the Ventura River watershed generally flows in a southerly direction to an estuary, located at the mouth of the Ventura River. Groundwater basins composed of alluvial aquifers deposited along the surface water system, are highly

interconnected with the surface water system and are quickly recharged or depleted, according to surface flow conditions. Topography in the watershed is rugged and as a result, the surface waters that drain the watershed have very steep gradients, ranging from 40 feet per mile at the mouth to 150 feet per mile at the headwaters.

Precipitation varies widely in the watershed. Most occurs as rainfall during just a few storms, between November and March. Summer and fall months are typically dry. Although snow occurs at higher elevations, melting snowpack does not sustain significant runoff in warmer months. The erratic weather pattern, coupled with the steep gradients throughout most of the watershed, result in high flow velocities with most runoff reaching the ocean.

Beneficial Uses in Watershed:	
Estuary	Above Estuary
Navigation	Municipal supply
Commercial & sportfishing	Industrial service supply
Estuarine habitat	Industrial process supply
Marine habitat	Agricultural supply
Contact & noncontact water recreation	Contact & noncontact water recreation
Warmwater habitat	Warmwater habitat
Wildlife habitat	Wildlife habitat
Preservation of rare & endangered species	Preservation of rare & endangered species
Migratory & spawning habitat	Migratory & spawning habitat
Wetlands habitat	Wetlands habitat
Shellfish harvesting	Coldwater habitat
-	Groundwater recharge
	Freshwater replenishment

Water Quality Problems and Issues

The majority of water quality problems involve eutrophication (excessive nutrients and effects), especially in the estuary/lagoon although some DDT and metals have been found in mussel and fish tissue (on the 303(d) list for these). A large storm drain enters the river near the estuary and homeless persons live in and frequent the river bed. Sediment in the estuary, however, appears relatively

The Ventura River Watershed

- Eutrophication concerns, especially in lagoon
- Some bioaccumulation of DDT and metals
- TDS concerns in some subwatersheds
- Impediments to steelhead trout migration (but much high quality habitat)
- More nonpoint source rather than point source problems

uncontaminated and in laboratory tests conducted through the Bay Protection and Toxic Cleanup Program, little sediment toxicity was found. In some subwatersheds, high TDS concentrations impair the use of water for agriculture. The watershed's water quality problems are, for the most part, nonpoint source-related. There have also been incidents of releases of toxic materials into storm drains entering the lower river.

There is only one major discharger, a small POTW (3.0 MGD) in the middle reach of the Ventura River which has recently upgraded (end of 1997) to tertiary

treatment The treatment plant effluent had been implicated in nuisance growth of aquatic plants and low dissolved oxygen found at times downstream of the discharge. For much of the year, the facility's effluent can make up two-thirds of the **Permitted discharges:**

total river flow. The major concern was the facility's inability to meet the nutrients and suspended solids discharge limitations in its NPDES permit. Additionally, high biochemical oxygen demand (BOD) in the effluent resulted in dissolved oxygen concentrations in the river that could not support cold water aquatic habitat. The facility was required to upgrade under a Regional Board Cease and Desist Order. The most recent monitoring has shown the quality of the effluent has significantly improved including a reduction of nitrate-nitrogen from

- . 5 NPDES discharges: one major (POTW) and four discharges covered by general permits
- 21 dischargers covered under an industrial storm water permit
- 4 dischargers covered under a
 - construction storm water permit

20 mg/l to 4 mg/l, a reduction of suspended solids from 12 mg/l to 2 mg/l, and a reduction of BOD from 10 mg/l to 2 mg/l. DO levels in the river have improved dramatically to about 11 mg/l and algal growth is greatly reduced below the plant; however, nonpoint sources (agriculture and horse stables) still appear to be contributing to algal growth above the plant.

Types of permitted wastes discharged into the Ventura River Watershed:

Nature of Waste Prior to Treatment or Disposal # of Permits

Nature of Waste Prior to Treatment or Disposal # of Per	mits Ty	Types of Permits	
Nonhazardous (designated) domestic sewage & industrial waste	1	Major	
Inert wastes from dewatering, rec. lake overflow, swimming pool wastes,	1	General	
water ride wastewater, or groundwater seepage			
Nonhazardous (designated) wastes from dewatering, rec. lake overflow,	3	General	
swimming pool wastes, water ride wastewater, or groundwater seepage			

Hazardous wastes are those influent or solid wastes that contain toxic, corrosive, ignitable, or reactive substances (prior to treatment or disposal) managed according to applicable Department of Health Services standards

Designated wastes are those influent or solid wastes that contain nonhazardous wastes (prior to treatment or disposal) that pose a significant threat to water quality because of their high concentrations

Nonhazardous wastes are those influent or solid wastes that do not contain soluble pollutants or organic wastes (prior to treatment or disposal) and have little adverse impact on water quality

Inert wastes are those influent or solid wastes that do not contain soluble pollutants or organic wastes (prior to treatment or disposal) and have little adverse impact on water quality

Ventura River Watershed (WMI Chapter - December 2001 Version)

Major discharges are POTWs with a yearly average flow of over 0.5 MGD or an industrial source with a yearly average flow of over 0.1 MGD and those with lesser flows but with acute or potential adverse environmental impacts.

Minor discharges are all other discharges that are not categorized as a Major. Minor discharges may be covered by a general permit, which are issued administratively, for those that meet the conditions specified by the particular general permit.

The 5 NPDES permittees in the watershed all discharge to the main river.

Of the 21 dischargers enrolled under the general industrial storm water permit in the watershed, the majority are in the city of Ventura. Wineries and oil-related activities are most prominently represented. Most of the facilities are under ten acres in size.

The four dischargers under the general construction storm water permit are all on sites of less than ten acres.

Water diversions, dams, and groundwater pumping also are thought to limit surface water resources needed to support a high quality fishery. Reduced water supplies affect water quality and thus beneficial uses, particularly with regards to the endangered steelhead trout (steelhead trout are known to utilize the River and some of its tributaries historically supported annual steelhead runs of 5000 – 6000 adults). Removal of the Matilija Dam (upper river) has recently been identified as a high priority.

The table below gives examples of typical data ranges which led to the 1998 303(d) listings. See <u>Table 7</u> in the Appendix for additional details on currently scheduled TMDLs as well as specific pollutants included in the TMDLs.

IMPAIRMENTS:

Impairments	Applicable Objective/Criteria	Typical Data Ranges Resulting in Impairment	303(d) Listed Waters/Reaches
DDT	Basin Plan narrative objective	23.0 ng/g (tissue)	Ventura River Estuary
Algae	Basin Plan narrative objective		Ventura River Reach 2 (Main St. to Weldon Canyon) Ventura River Reach 1 (estuary to Main St.) Ventura River Estuary
Pumping, Water diversions	Basin Plan narrative objective		Ventura River Reach 4 (Coyote Creek to Camino Cielo Rd.) Ventura River Reach 3 (Weldon Canyon to confl. w/ Coyote Cr.)
Copper	Basin Plan narrative objective	4.1 ug/g (tissue)	Ventura River Reach 2 (Main St. to Weldon Canyon) Ventura River Reach 1 (estuary to Main St.)
Silver	Basin Plan narrative objective	0.03 ug/g (tissue)	Ventura River Reach 2 (Main St. to Weldon Canyon) Ventura River Reach 1 (estuary to Main St.)
Zinc	Basin Plan narrative objective	40.0 ug/g (tissue)	Ventura River Reach 2 (Main St. to Weldon Canyon) Ventura River Reach 1 (estuary to Main St.)
Trash	Basin Plan narrative objective		Ventura River Estuary
Se	Basin Plan narrative objective	2.2 ug/g (tissue)	Ventura River Reach 2 (Main St. to Weldon Canyon)

CURRENTLY SCHEDULED TMDLS

Type of TMDL	Listed Waters/Reaches in TMDL	Year Scheduled for Completion (FY)
eutrophication	Ventura River Reaches 1 and 2 Ventura River Estuary	05/06

Ventura River Watershed (WMI Chapter – December 2001 Version)

We see a need for an additional 1.3 PYs as well as \$50,000 in contract dollars for FY02/03 TMDL work conducted in this watershed.

Stakeholder Groups

Ventura River Steelhead Restoration and Recovery Plan Group A Plan was developed in response to the listing of steelhead trout as an endangered species by the National Marine Fisheries Service (NMFS) in August 1997. The plan was developed 1) to identify measures to mitigate impacts of ongoing operations and maintenance activities, 2) to identify future projects and, 3) identify and evaluate opportunities to promote recovery and restoration of the steelhead trout in the watershed. One staff person will continue to remain involved with the group, as needed.

Ventura River Habitat Conservation Plan (HCP) Group: The group, mostly comprised of resource agencies, cities, and water districts, began meeting in 2000. The cities and water districts involved all operate and maintain facilities that may affect sensitive resources or their habitats in the river. In order to comply with the Endangered Species Act they are engaging in consultation with the National marine Fisheries Service and US Fish and Wildlife Service and are in the process of developing a HCP that, with monitoring program and implementation agreements, would serve as the basis for an Incidental Take Permit.

Matilija Dam Steering and Executive Committees: The USACE, Ventura County Flood Control District, US Bureau of Reclamation, and other agencies and entities began convening in 2000 to begin discussions on the possible removal of Matilija Dam as part of an ecosystem restoration. An USACE and VCFCD sponsored feasibility study will begin shortly to consider the benefit to the ecosystem from various alternatives.

Significant Past Activities

In August 1997, the National Marine Fisheries Service (NMFS) listed the steelhead trout in Southern California as endangered under the Federal Endangered Species Act (ESA). The listing means that any project or action that may affect steelhead trout or their habitats will require consultation with NMFS to obtain an incidental take permit. In order to prepare for the listing and deal with possible regulatory requirements as a result of the listing, the Casitas Municipal Water District, City of Ventura, Ventura County Flood Control District, and seven other local public and private agencies collaborated and developed the **Ventura River Steelhead Restoration and Recovery Plan** in December 1997 (see above). The plan also contains large amount of background information on the watershed such as hydrology, biology, steelhead habitat conditions, and the operations and maintenance of water wastewater, solid waste, transportation and flood control facilities of the sponsoring agencies. The regulatory activities by the Regional Water Quality Control Board in the watershed were briefly reviewed in the plan.

Staff completed a Preliminary State of the Watershed Report for the Ventura River in 1995.

Permits in this watershed were renewed together in FY95/96 and again in FY00-01. The Ventura County Municipal Stormwater Permit was reissued in spring 2000.

Ventura River Watershed (WMI Chapter - December 2001 Version)

Current Activities

The following is a summary of current regional board activities in the Ventura River Watershed which are expected to continue as part of the Watershed Management Initiative on a watershed basis.

CORE REGULATORY

Continuing core regulatory activities include compliance inspections, reviewing of monitoring reports, response to complaints, and enforcement actions as needed. Key regulatory staff will continue to remain involved in the Ventura River Watershed Team for purposes of coordinating watershed activities inhouse and working on any needed State of the Watershed Report updates.

Additionally, most urban areas in Ventura County, including this watershed, are implementing Best Management Practices (BMPs) under the Municipal Storm Water Permit (revised in 2000). The "Discharger" consists of the co-permittees Ventura County Flood Control District, the County of Ventura, and the Cities of Camarillo, Fillmore, Moorpark, Ojai, Oxnard, Port Hueneme, San Buenaventura, Santa Paula, Simi Valley, and Thousand Oaks. The Discharger is required to implement the Ventura Countywide Stormwater Quality Urban Impact Mitigation Plan (SQUIMP), which requires the implementation of BMPs to reduce the discharge of pollutants in storm water from new development and significant redevelopment. Other requirements of the Municipal Storm Water Permit include a public education program, an educational site inspection program for industrial and commercial facilities, program for construction sites, public agency activities, and a storm water monitoring program.

The storm water monitoring program has consisted of land-use based monitoring, receiving water and mass emission station monitoring, and bioassessment. The Discharger also participates in regional monitoring activities, such as the Storm Water Monitoring Coalition, organized by the Southern California Coastal Water Research Project. Furthermore, the Discharger participates in the development and implementation of volunteer monitoring programs in the Ventura Coastal watersheds.

The Ventura River receives municipal storm drain discharges from the City of Ojai, City of San Buenaventura (part), and unincorporated Ventura County (part).

Currently under consideration are agreements with sister agencies in regulatory-based encouragement of Best Management Practices. Most notably is the use of a GIS layer for pesticides application available from the Department of Pesticide Regulation (DPR). Reduction of pesticides identified as contaminants of concern for a watershed might be addressed through a Management Agency Agreement (MAA) with the DPR, or through waiving adoption of waste discharge requirements on an individual basis using information gathered in databases provided by the Ventura County Agricultural Commission office.

MONITORING AND ASSESSMENT

A receiving water monitoring program is implemented by the Ojai Valley Sanitary District, supplemented by ambient or special monitoring conducted by Regional Board staff. The monitoring supports compliance evaluation, nonpoint source identification, and potential TMDL development. In conjunction with the receiving water monitoring, land-use based monitoring is done as part of the Ventura County Municipal Storm Water Program.

The Ventura County Environmental Health Department conducts weekly coastline bacteriological monitoring for total and fecal coliform and enterococcus at a number of stations along the Ventura County coast. There are two stations in the immediate vicinity of the Ventura River, one upcoast and one downcoast. Monitoring results are at posted at <u>http://www.ventura.org/env_hlth/ocean.htm</u>.

WETLANDS PROTECTION AND MANAGEMENT

The <u>Southern California Wetlands Recovery Project</u> considers the removal of Matilija Dam on Matilija Creek, a tributary to the Ventura River northwest of Ojai a priority project for funding. According to the US Fish & Wildlife Service, the removal would accomplish 1) restoration of the Ventura River ecosystem and contribute to recovery of endangered steelhead trout, 2) provide needed sediment for beach nourishment and coastal erosion control, and 3) facilitate recreational access to Matilija Wilderness Area in the Los Padres National Forest. Other high priority projects involve land acquisitions of primarily riparian habitat at the mouth of the river (the Zellerbach Property) and removal of Arundo.

NONPOINT SOURCE PROGRAM

A priority issue is continued work to determine the scope of water quality impacts from agricultural runoff in the Region. Some agricultural activities occur in the Ventura River Watershed. Development of solutions to any impacts is also a high priority and will be a major concern of the nonpoint source program and, by extension, watershed groups which will be addressing this as well as other problems.

Staff will pursue re-initiating stakeholder meetings in the watershed and assist in development of a watershed management plan which will be expected to address strategies to reduce point and nonpoint source pollutants as well as issues other than strictly water quality concerns. In the meantime, staff will remain involved with the agencies that collaborated to develop a plan for restoration and recovery of anadramous steelhead trout in the watershed. An example of regulatory-based encouragement can be found in this plan development. Equestrian stables in the San Antonio Creek tributary of the river were identified by Regional Board and U.S. Army Corps of Engineers staff as existing and potential sources of problems in the watershed. Facility owners are working to improve their operations from a water quality standpoint in an effort to avoid implementation of management practices under Waste Discharge Requirements.

BASIN PLANNING

The 2001 Triennial Review identified adoption of TMDLs as Basin Plan amendments the highest priority issue that can be accomplished with current levels of funding. Approximately 0.5 PYs/TMDL would be utilized.

Basin Planning activities will include continued participation in both internal and external watershed planning efforts and further incorporation of watershed management and principles and watershed-specific priorities into future updates of the Basin Plan, where appropriate.

Review of and comment for the highest priority EIRs in the watershed will continue although this is currently an unfunded program.

Ventura River Watershed (WMI Chapter - December 2001 Version)

WATERSHED MANAGEMENT

An update of the 1995 Preliminary State of the Watershed Report is underway.

Near-term Activities

Specific resource needs are described in the Region-wide Section of this document.

This watershed will be a focus for SWAMP monitoring in FY04/05.

Near-term **Basin Planning** issues include addressing impacts from hydromodification and pumping, particularly in steelhead trout restoration and dam removal efforts, and developing nutrient standards for the lagoon.

Potential Long-term Activities

Baseline watershed-wide bioassessment monitoring in this largely natural watershed will be an important component of any long-term planning and assessment. There are currently no funds for this type of activity.

2.8 MISCELLANEOUS VENTURA COASTAL WMA

This Watershed Management Area was targeted for permitting purposes in FY00/01.

Ventura

Co.

Misc. Ventura

Overview of WMA

The WMA is composed of four separate coastal drainage areas located between the Regional boundary, the Ventura River, Santa Clara River, and Calleguas Creek Watersheds, as well as, the Santa Monica Bay WMA. The drainage areas are typified by either small coastal streams, wetlands, or marinas.

Channel Islands Harbor:

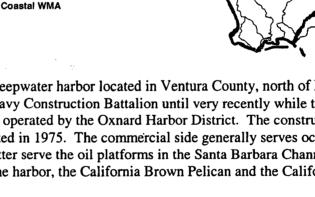
Channels Islands Harbor is located south of the Santa Clara River and is in the immediate vicinity of considerable residential development and some agricultural land. The Southern California Edison inlet canal to the Ormond Beach Generating Station is located at the north end of the harbor. The harbor is home to many recreational boats and two boatyards.

Port Hueneme Harbor:

Port Hueneme is a medium-sized deepwater harbor located in Ventura County, north of Mugu Lagoon. Part of it was operated by a U.S. Navy Construction Battalion until very recently while the rest of the harbor serves as a commercial port operated by the Oxnard Harbor District. The construction of a majority of the harbor was completed in 1975. The commercial side generally serves ocean-going cargo vessels and oil supply boats; the latter serve the oil platforms in the Santa Barbara Channel. Two endangered bird species may use the harbor, the California Brown Pelican and the California Least Tern.

Ventura Marina: Ventura Marina is a small craft harbor located between the mouths of the Ventura and Santa Clara Rivers. It is home to numerous small boats and two boatyards. The "Ventura Keys" area of the marina is a residential area situated along three canals. The marina is surrounded by agricultural land and a large unlined ditch drains into the Keys area. Since the marina is between the mouths of two rivers which discharge large sediment loads from their relatively undeveloped watersheds, the marina has a constant problem with keeping the entrance channel open.

McGrath Lake: McGrath Lake is a small brackish waterbody located just south of the Santa Clara River. The lake is located partially on State Parks land and partially on privately-owned oilfields in current production. A number of agricultural ditches drain into the lake. A state beach is located off the coastal side of the lake. The habitat around the lake is considered to be quite unique and it is utilized by a large number of overwintering migratory birds.



Los Angeles Co

Misc. Ventura Coastal WMA (WMI Chapter - December 2001 Version)

Beneficial Uses in WN	1A .	
<u>Channel Islands Harbor</u>	Port Hueneme Harbor	<u>Ventura Marina</u>
Industrial service supply	Process water supply	Industrial service supply
Contact & noncontact water recreation	Contact & noncontact water recreation	Contact & noncontact water recreation
Navigation	Navigation	Navigation
Commercial & sportfishing	Commercial & sportfishing	Commercial & sportfishing
Marine habitat	Marine Habitat	Marine habitat
Wildlife habitat	Wildlife habitat	Wildlife habitat
		Shellfish harvesting
Ormond Beach	Ormond Beach Wetlands an	d McGrath Lake
Industrial water supply	Estuarine habitat	
Contact & noncontact water recreation	Contact & noncontact water recreation	
Wildlife habitat	Wildlife habitat	
Wetlands habitat	Wetlands habitat	
Protection of rare &	Protection of rare &	
endangered species	endangered species	
Navigation		
Power generation		
Commercial & sportfishing		
Marine habitat		
Shellfish harvesting		

<u>Open Coastline</u>: A major feature of the coastline north of Mugu Lagoon is Ormond Beach and Ormond Beach Wetlands. There are a number of scenarios under consideration for restoration of this degraded yet valuable wetlands.

<u>Water Quality Problems and</u> <u>Issues</u>

<u>Channel Islands Harbor</u>: The harbor is on the 1998 303(d) list for lead and zinc. During the early to mid-1980s, the <u>SMWP</u> found low to intermediate levels of metals and organics except for one especially high accumulation

of DDT. Sediment sampling for metals conducted by Regional Board staff in 1988 revealed slightly to moderately elevated levels. Copper at one site was nearly 50 ppm and zinc was as high as 76 ppm. Arsenic was slightly elevated (4 ppm) at a sampling site located next to a drain possibly connected to a nearby agricultural field. Under the <u>BPTCP</u>, the harbor is listed as site of concern due to DDT and silver sediment concentrations and sediment toxicity (but not recurrent toxicity); further monitoring is needed here.

<u>Port Hueneme Harbor</u>: The harbor is on the 1998 303(d) list for PAHs, DDT, PCBs, TBT, and zinc. The SMWP has found elevated levels of Cu, Zn, PAHs, and PCBs. Zinc was at elevated levels on the commercial side while PCBs were very high on the Navy side. The Navy side is suspected of using large amounts of pentachlorophenol (PCP) for treatment of wood pilings. An Army Corps DEIR released in 1985 covering extension of one channel stated that water quality was good. The document also briefly discussed the port's biota which CDFG found to be "fairly healthy" and typical of southern California harbors. Sediment core samples were collected in 1985 and 1996 as part of a proposed dredge project. Relatively low levels of metals were found and no

The harbors

- One deepwater harbor and two small-craft marinas
- Accumulation of metals, PCBs, and historic pesticides in sediment and tissue
- Support considerable marine life

The wetlands and coast

- Historic pesticide contamination
- Loss of quality habitat
- Impacts from oil spills
- Use by endangered species

pesticides were detected. It may well be that flushing is good in the harbor and only locating a station directly next to a source will result in bioaccumulation. The BPTCP found fairly minimal levels of sediment toxicity in recent testing but the harbor is considered a site of concern under the program due to accumulation of DDT, PCBs, TBT, PAHs, and zinc in mussel tissue. Further monitoring is needed here.

<u>Ventura Marina</u>: The marina (the Keys area) is on the 1998 303(d) list for coliform problems. The City of Ventura monitors six stations within the Keys and the nearby Arundell Barranca (open drain carrying mostly agricultural runoff) for coliform on a regular basis. There are currently ongoing discussions concerning the possibility of re-rerouting the barranca away from the marina. The SMWP has found

Misc. Ventura Coastal WMA (WMI Chapter - December 2001 Version)

moderately elevated levels of metals, DDT, and chlordane in the marina from sampling conducted in the late 1980s; however, it is not listed as a site of concern under the BPTCP.

<u>McGrath Lake</u>: The lake is on the 1998 303(d) list for pesticides. The BPTCP found varying amounts of sediment toxicity and sediment levels of many pesticides were very high; the lake is listed as a toxic hot spot due to sediment concentrations of DDT, chlordane, dieldrin, toxaphene and endosulfan above

sediment quality guidelines. A characterization study is ongoing and restoration work is being planned. A major crude oil spill into the lake occurred in late 1993 and runoff from nearby agricultural fields is ongoing.

<u>Open Coastline</u>: Little is known of water quality in the Ormond Beach area. The Oxnard Treatment Plant discharges secondary effluent to the ocean off of Oxnard. The facility is currently investigating approaches to remove upstream brine dischargers in

Permitted discharges:

- 24 NPDES discharges including three major discharges (one POTW and two generating stations), 13 minor discharges, and eight covered by general permits
- 77 dischargers covered under an industrial storm water permit
- 46 dischargers covered under a construction storm water permit

order to move toward water reclamation. Part of the reclaimed water is proposed for use in a seawater intrusion barrier project to protect the Oxnard Plain ground water basin. The ocean immediately off of the coast was part of Bight'98 and the 1994 Southern California Bight Pilot Project.

Types of permitted wastes discharged into the Misc. Ventura Coastal WMA:

 Nature of Waste Prior to Treatment or Disposal # of Permits
 Types of Permits

 Nonhazardous (designated) contaminated groundwater
 1
 Minor

 Nonhazardous (designated) domestic sewage & industrial waste
 1
 Major

Nonhazardous (designated) wastes from dewatering, rec. lake overflow,	5	Minor
swimming pool wastes, water ride wastewater, or groundwater seepage	4 ·	General
Nonhazardous (designated) noncontact cooling water	1	Major
Nonhazardous (designated) process waste (produced as part of	1	Major
industrial/manufacturing process)	1	Minor
Nonhazardous (designated) stormwater runoff	1	Minor
Nonhazardous (designated) filter backwash brine waters	1	Minor
Nonhazardous (designated) washwater waste (photo reuse washwater,	1	Minor
vegetable washwater)		
Inert wastes from dewatering, rec. lake overflow, swimming pool wastes,	2	General
water ride wastewater, or groundwater seepage)		<u> </u>

Hazardous wastes are those influent or solid wastes that contain toxic, corrosive, ignitable, or reactive substances (prior to treatment or disposal) managed according to applicable Department of Health Services standards

Designated wastes are those influent or solid wastes that contain nonhazardous wastes (prior to treatment or disposal) that pose a significant threat to water quality because of their high concentrations

Nonhazardous wastes are those influent or solid wastes that do not contain soluble pollutants or organic wastes (prior to treatment or disposal) and have little adverse impact on water quality

Inert wastes are those influent or solid wastes that do not contain soluble pollutants or organic wastes (prior to treatment or disposal) and have little adverse impact on water quality

Major discharges are POTWs with a yearly average flow of over 0.5 MGD or an industrial source with a yearly average flow of over 0.1 MGD and those with lesser flows but with acute or potential adverse environmental impacts.

Minor discharges are all other discharges that are not categorized as a Major. Minor discharges may be covered by a general permit, which are issued administratively, for those that meet the conditions specified by the particular general permit.

Most of the 24 NPDES permittees in the watershed discharge to the ocean and to Port Hueneme.

Of the 77 dischargers enrolled under the general industrial storm water permit in the watershed, the majority occur in the city of Oxnard. Many of these businesses are involved with trucking, food packing, or watercraft maintenance. Sixty-two of the facilities are larger than one acre in size while seventeen are larger than ten acres in size.

There are 4 construction sites enrolled under the construction storm water permit; all are under ten acres in size.

IMPAIRMENTS:

The table below gives examples of typical data ranges which led to the listings. See <u>Table 7</u> in the Appendix for additional details on currently scheduled TMDLs as well as specific pollutants included in the TMDLs.

Impairments	Applicable Objective/Criteria	Typical Data Ranges Resulting in Impairment	303(d) Listed Waters/Reaches
Beach closures	Basin Plan narrative objective	10 - 37 days/year closed	McGrath Beach Mandalay Beach
Coliform	Basin Plan numeric objective: Inland: fecal coliform not to exceed log mean of 200 mpn/100ml in 30-day period and not more than 10% of samples exceed 400 MPN/100ml Beaches: total coliform not to exceed 1,000 MPN/100ml in more than 20% of samples in 30 days and not more than 10,000 MPN/100ml at any time	Objective was exceeded from 32 - 75% of time	Santa Clara River Estuary Beach/Surfers Knoll McGrath Beach Ventura Harbor: Ventura Keys
Sediment toxicity	Basin Plan narrative objective		McGrath Lake
Chlordane (sediment)	Basin Plan narrative objective	160 ng/g	McGrath Lake
DDT (sediment & Tissue)	Basin Plan narrative objective State Board numeric objective (tissue): Max. Tissue Residue Level 32.0 ng/g	3,000 ng/g (sediment) 700 ng/g (tissue)	McGrath Lake Port Hueneme Harbor
PCBs (tissue)	Basin Plan narrative objective State Board numeric objective (tissue): Max. Tissue Residue Level 2.2 ng/g	2,000 ng/g	Port Hueneme Harbor
PAHs (sediment)	Basin Plan narrative objective	10,000 ng/g	Port Hueneme Harbor
Zinc (sediment & tissue)	Basin Plan narrative objective	320 - 400 ng/g (tissue) 380 ng/g (sediment)	Port Hueneme Harbor Channel Islands Harbor
Lead (sediment)	Basin Plan narrative objective	180 ng/g	Channel Islands Harbor
Tributyl tin (tissue)	Basin Plan narrative objective	7,000 ng/g	Port Hueneme Harbor

CURRENTLY SCHEDULED TMDLS

Type of TMDL	Listed Waters/Reaches in TMDL	Year Scheduled for Completion (FY)
coliform	McGrath Reach Mandalay Beach	02/03
zinc	Port Hueneme Harbor	04/05

We see a need for an additional 0.7 PY for FY02/03 TMDL work conducted in this watershed.

Misc. Ventura Coastal WMA (WMI Chapter - December 2001 Version)

<u>Stakeholder Group</u>

Ormond Beach Task Force Ormond Beach is part of the Miscellaneous Ventura Coastal WMA; the area includes a somewhat degraded wetlands which has considerable restoration potential. The Task Force was formed in 1993 and meets on an infrequent basis to address issues and projects which may affect the beach and wetlands.

Past Significant Activities

NONPOINT SOURCE

A recently concluded project funded by CWA Section 319(h) funds involved demonstrated advanced treatment processes of nutrients and pathogens utilizing septic systems.

MONITORING AND ASSESSMENT

<u>McGrath Lake</u>: A Consent Decree established a settlement with the responsible party in a 1993 crude oil spill. The settlement created a Trustee Council (California Department of Fish and Game, U.S. Fish and Wildlife Service, and California Department of Parks and Recreation) to determine how to spend \$1.315 million targeted for natural resource restoration.

The Trustee Council formally requested assistance from the Regional Board to perform a study to characterize the water quality and sediments within the lake, as well as sources of contaminant inputs to the lake. The main objectives of the study were to determine whether it would be necessary or beneficial to dredge the lake to remove contaminated sediments, and whether it would be beneficial to spend funds on habitat improvement projects in and around the lake, given the ongoing potential contaminant inputs and uncontrolled water management activities. The Regional Board funded the characterization study (contributing \$100,000) using some of the money the Board received from the oil spill settlement.

A preliminary study was conducted in August 1998 to aid in selection of sampling sites for the characterization study. The characterization study was conducted in October 1998 and included:

- 1) water quality measurements at several locations in the lake (temperature, dissolved oxygen, pH, and nutrient data)
- 2) surficial sediment samples at 10 stations in the lake will be analyzed for grain size, sediment chemistry (pesticides, petroleum hydrocarbons, metals) and sediment toxicity
- 3) deep sediment cores at 7 stations in the lake will be subsampled for sediment chemistry analyses
- 4) water column measurements at one station in an agricultural drain entering the lake (pesticides, metals, and nutrients)
- 5) sediment chemistry (pesticides and metals) at 2 stations in agricultural drains

Current Activities

CORE REGULATORY

Continuing core regulatory activities that will be integrated into the watershed management approach include (but are not limited to) necessary renewal/revision of NPDES permits. Compliance inspections,

2.8-5

Misc. Ventura Coastal WMA (WMI Chapter – December 2001 Version)

review of monitoring reports, response to complaints, and enforcement actions relative to the watershed's NPDES permits will continue.

Additionally, most urban areas in Ventura County, including this watershed, are implementing Best Management Practices (BMPs) under the Municipal Storm Water Permit (revised in 2000). The "Discharger" consists of the co-permittees Ventura County Flood Control District, the County of Ventura, and the Cities of Camarillo, Fillmore, Moorpark, Ojai, Oxnard, Port Hueneme, San Buenaventura, Santa Paula, Simi Valley, and Thousand Oaks. The Discharger is required to implement the Ventura Countywide Stormwater Quality Urban Impact Mitigation Plan (SQUIMP), which requires the implementation of BMPs to reduce the discharge of pollutants in storm water from new development and significant redevelopment. Other requirements of the Municipal Storm Water Permit include a public education program, an educational site inspection program for industrial and commercial facilities, program for construction sites, public agency activities, and a storm water monitoring program.

The storm water monitoring program has consisted of land-use based monitoring, receiving water and mass emission station monitoring, and bioassessment. The Discharger also participates in regional monitoring activities, such as the Storm Water Monitoring Coalition, organized by the Southern California Coastal Water Research Project. Furthermore, the Discharger participates in the development and implementation of volunteer monitoring programs in the Ventura Coastal watersheds.

The Miscellaneous Ventura Coastal WMA receives municipal storm drain discharges from the City of Oxnard (part), City of Port Hueneme, and City of San Buenaventura (part).

MONITORING AND ASSESSMENT

The monitoring needs in this WMA include staff to evaluate coastal receiving water data, sediment data analysis and interpretation, resources to integrate surface and ground water data, and resources to evaluate other information (e.g., pesticide and fertilizer use databases as well as those for grower/crop and crop timing).

<u>McGrath Lake</u>: The characterization study previously conducted demonstrated widespread sediment contamination throughout most of the lake, including high concentrations of several trace metals and pesticides. Prior to undertaking a sediment cleanup and habitat restoration program, it would be useful to eliminate or reduce on-going sources of contamination, e.g., agricultural runoff. The Trustee Council plans to release a restoration plan shortly and work with local stakeholders to develop solutions to these problems.

<u>Shoreline</u>: Beginning in 1999, a new law (AB411) requires public health officials in coastal counties to conduct weekly testing, between April 1 and October 31, at beaches visited annually by more than 50,000 people and at adjacent storm drains (including natural creeks, streams, and rivers, that flow during the summer. Due to the popularity of Ventura County beaches for year-round activities, the Ventura County Board of Supervisors authorized the implementation of a program that expanded the monitoring program to all 12 months of the year. Ventura County Environmental Health Department conducts weekly surf zone sampling at 52 beach locations for total and fecal coliform and enterococcus. Data will be reviewed by the Regional Board and used to assess current conditions of Ventura County beaches for future 305(b) reports. Monitoring results are at posted at <u>http://www.ventura.org/env_hlth/ocean.htm</u>.

Misc. Ventura Coastal WMA (WMI Chapter - December 2001 Version)

<u>Open Coastline</u>: Our source of data for the coastal areas comes chiefly from the one POTW and two generating stations which discharge offshore as well as regional data from Bight'98 and the 1994 SCBPP. These data support compliance evaluation.

WETLANDS PROTECTION AND MANAGEMENT

The <u>Southern California Wetlands Recovery Project</u> has listed Ormond Beach Wetlands acquisition and preparation of a restoration plan as a priority project for funding. The project involves acquisition of 600 acres of wetlands and dunes parcels privately-owned and implementation of an existing restoration plan for these parcels.

BASIN PLANNING

The 2001 Triennial Review identified adoption of TMDLs as Basin Plan amendments the highest priority issue that can be accomplished with current levels of funding. Approximately 0.5 PYs/TMDL would be utilized.

Basin Planning activities will include continued participation in both internal and external watershed planning efforts and further incorporation of watershed management and principles and watershed-specific priorities into future updates of the Basin Plan, where appropriate.

NONPOINT SOURCE PROGRAM

We are encouraging application for Proposition 13 funding for use in preparation of a watershed management plan for this watershed management area.

Groundwater

The Oxnard Forebay is a prime groundwater recharge area that is impacted by nitrogen discharges, mainly from densely populated communities using septic systems, and agricultural areas. The Regional Board undertook a study of septic systems in the area during FY98/99; in August 1999 the Board adopted a Basin Plan amendment to prohibit septic systems in the Oxnard Forebay. The amendment immediately prohibits the installation of new septic systems or the expansion of existing septic systems on lot sizes of less than five acres. Discharges from septic systems on lot sizes of less than five acres must cease by January 1, 2008. This prohibition will affect up to 3,000 septic systems and ten to fifteen thousand people. The County of Ventura has applied for Small Community Grant funding to provide adequate sewage treatment on behalf of the Saticoy and El Rio communities.

Another **319(h)** project is underway which also involves septic tanks. The Scope of Work for this project is still being developed but will involve the evaluation of several systems for nutrient removal.

A well head protection and demonstration project in the Fox Canyon Groundwater Management Area is being funded with **319(h)** monies. This project is destroying disused drinking water wells which may serve as a conduit for contamination to reach the deep water aquifer.

Currently under consideration are agreements with sister agencies in regulatory-based encouragement of Best Management Practices. Most notably is the use of a GIS layer for pesticides application available

from the Department of Pesticide Regulation (DPR). Reduction of pesticides identified as contaminants of concern for a watershed might be addressed through a Management Agency Agreement (MAA) with the DPR, or through waiving adoption of waste discharge requirements on an individual basis using information gathered in databases provided by the Ventura County Agricultural Commission office.

Marinas

There are a number of marinas in this WMA, all with well-documented levels and types of pollution consistent with nonpoint sources. We have initiated enforcement actions on several commercial fishing operations to ensure compliance with state discharge requirements. We will be focusing our 319(h) priorities for the upcoming application period on a number of areas of concern in the Region including development of education and outreach programs and implementation of management measures which are intended to reduce pollution from these nonpoint sources in marinas. A particular area of concern in Port Hueneme has been management of squid wastes from fishing vessels.

<u>Near-term Activities</u>

Specific resource needs are described in the Region-wide Section of this document.

A preliminary review of resources for core regulatory activities against cost factors has determined that our region is seriously underfunded for our baseline program. We will be seeking more funding for our core program activities.

The monitoring needs in this WMA include staff to evaluate coastal receiving water data, sediment data analysis and interpretation, resources to integrate surface and ground water data, and resources to evaluate other information (e.g., pesticide and fertilizer use databases as well as those for grower/crop and crop timing). This watershed will be a focus for SWAMP monitoring in FY04/05.

Most watershed programs look to the Regional Board as the information management agency for the collected data. To meet that need, we require additional resources related to data management and interpretation. Some of the expenditures under NPDES support the monitoring that will ultimately be used to identify and quantify nonpoint source inputs.

We will maintain involvement with stakeholder activities and pursue funding options, especially those involving implementation of nonpoint source measures (coordinate 205(j) and 319(h) activities) as well as other outreach activities such as speeches, meetings, and participation in environmental events. With additional resources we propose conducting a number of education and outreach activities including holding regional workshops and conferences with other Regional Boards as well as experts in the field, contacting marina operators individually, and offering an incentives program.

Potential Long-term Activities

Arrundell Barranca: The Regional Board staff have been approached by the City of San Buenaventura for input on a potential project to re-route the Arrundell Barranca from Ventura Harbor to the Santa Clara River estuary. The proposal calls for a constructed wetlands near the estuary to treat the Barranca's water before entering the Santa Clara River. The project is proposed as a method of dealing with periodic coliform exceedances in areas of the Ventura Harbor/Ventura Keys.

Misc. Ventura Coastal WMA (WMI Chapter - December 2001 Version)

Seawater Intrusion into the Oxnard Plain: The City of Oxnard is attempting to remove high TDS inputs to their treatment plant with the ultimate goal of reuse of the wastewater for a seawater intrusion barrier project in the Oxnard Plain.

Implementation of watershed-wide biological monitoring: This is a long-term goal for all of our watersheds.

Misc. Ventura Coastal WMA (WMI Chapter - December 2001 Version)

THIS PAGE INTENTIONALLY LEFT BLANK

2.9 SANTA CLARA RIVER WATERSHED

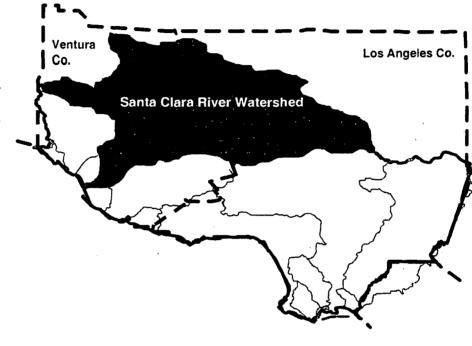
This watershed was targeted for permitting purposes in FY01/02.

Overview of Watershed

Size of watershed: approximately 1,200 sq. mi.

Length of river: approximately 100 miles

The Santa Clara River is the largest river system in southern California that remains in a relatively natural state; this is a high quality natural resource for much of its length. The river originates in the northern slope of the San Gabriel Mountains in Los Angeles County,



traverses Ventura County, and flows into the Pacific Ocean halfway between the cities of San Buenaventura and Oxnard.

Extensive patches of high quality riparian habitat are present along the length of the river and its tributaries. The endangered fish, the unarmored stickleback, is resident in the river. One of the largest of

the Santa Clara River's tributaries, Sespe Creek, is designated a wild trout stream by the state of California and supports significant spawning and rearing habitat. The Sespe Creek is also designated a wild and scenic river. Piru and Santa Paula Creeks, which are tributaries to the Santa Clara River, also support good habitats for steelhead. In addition, the river serves as an important wildlife corridor. A lagoon exists at the

Beneficial Uses in watershed:		
<u>Estuary</u>	Above Estuary	
Contact & noncontact water recreationContact	& noncontact water recreation	
Wildlife habitat	Wildlife habitat	
Preservation of rare & endangered species	Preservation of rare & endangered species	
Migratory habitat	Migratory habitat	
Wetlands habitat	Wetlands habitat	
Spawning habitat	Municipal supply	
Estuarine habitat	Industrial service supply	
Marine habitat	Industrial process supply	
Navigation	Agricultural supply	
Commercial & sportfishing	Groundwater recharge	
	Freshwater replenishment	
	Warmwater habitat	
	Coldwater habitat	

mouth of the river and supports a large variety of wildlife.

Water Quality Problems and Issues

Increasing loads of nitrogen and salts in supplies of ground water threaten beneficial uses including irrigation and drinking water. Other threats to water quality include increasing development in floodplain areas which has necessitated flood control measures such as channelization that results in increased runoff volumes and velocities, erosion, and loss of habitat. In many of these highly disturbed areas the exotic giant reed (*Arundo donax*) is gaining a foothold.

Many of the smaller communities in this watershed remain unsewered. In particular, in the Agua Dulce area of the upper watershed, impacts on drinking water wells from septic tanks is a

Permitted discharges:

- 47 NPDES discharges
- Four major discharges (POTWs, (one discharging to estuary, one to middle reaches, two into upper watershed)
- 13 minor discharges
- 30 discharges covered under general permits
- 72 dischargers covered under an industrial storm water permit
- 188 dischargers covered under a
- construction storm water permit

major concern. The community is undertaking a wellhead protection effort, with oversight by Board staff. Development pressure, particularly in the upper watershed, threatens habitat and the water quality of the river. The effects of septic system use in the Oxnard Forebay area is also of concern.

Nature of Waste Prior to Treatment or Disposal	# of Permits	Types of Permits
Nonhazardous (designated) contaminated groundwater	2	Minor
	2	General
Nonhazardous (designated) wastes from dewatering, rec. lake overflow,	5	Minor
swimming pool wastes, water ride wastewater, or groundwater seepage	6	General
Nonhazardous (designated) noncontact cooling water	1	Minor
Nonhazardous (designated) process waste (produced as part of industrial/manufacturing process)	2	Minor
Nonhazardous (designated) stormwater runoff	1	Minor
Hazardous contaminated groundwater	1	Minor
·	1	General
Nonhazardous (designated) domestic sewage & industrial waste	4	Major
	1	Minor
Nonhazardous (designated) washwater waste (photo reuse washwater, vegetable washwater)	1	General
Nonhazardous wastes from dewatering, rec. lake overflow, swimming pool wastes, water ride wastewater, or groundwater seepage	2	General
Inert wastes from dewatering, rec. lake overflow, swimming pool wastes, water ride wastewater, or groundwater seepage	18	General

Types of permitted wastes discharged into the Santa Clara River Watershed:

Hazardous wastes are those influent or solid wastes that contain toxic, corrosive, ignitable, or reactive substances (prior to treatment or disposal) managed according to applicable Department of Health Services standards

Designated wastes are those influent or solid wastes that contain **nonhazardous** wastes (prior to treatment or disposal) that pose a significant threat to water quality because of their high concentrations

Nonhazardous wastes are those influent or solid wastes that do not contain soluble pollutants or organic wastes (prior to treatment or disposal) and have little adverse impact on water quality

Inert wastes are those influent or solid wastes that do not contain soluble pollutants or organic wastes (prior to treatment or disposal) and have little adverse impact on water quality

Major discharges are POTWs with a yearly average flow of over 0.5 MGD or an industrial source with a yearly average flow of over 0.1 MGD and those with lesser flows but with acute or potential adverse environmental impacts.

Minor discharges are all other discharges that are not categorized as a Major. Minor discharges may be covered by a general permit, which are issued administratively, for those that meet the conditions specified by the particular general permit.

Thirty-three of the 47 <u>NPDES</u> dischargers go into the mainstem of the Santa Clara River while the rest discharge to various tributaries.

Of the 72 dischargers enrolled under the general industrial storm water permit in the watershed, the largest numbers are located in the cities of Santa Paula and Valencia. Many of these businesses are involved with auto wrecking and food packing. A similar number of sites are located in the upper and lower watershed. Fifty-eight of the facilities are larger than one acre in size while twenty-four are larger than ten acres in size.

There are currently 188 sites enrolled under the construction storm water permit; the majority of these sites are located in the upper watershed, especially within the cities of Santa Clarita and Valencia. The majority of these are sites 10 acres or larger in size.

IMPAIRMENTS: Limited data (beyond mineral quality and nitrogen) is available for much of the Santa Clara River. The Santa Clara River Estuary and Beach is on the 1998 303(d) list for coliform while a portion of the river upstream of the estuary is listed for ammonia and coliform. Portions of the river have chloride exceedances. The Estuary is also listed for DDT in fish tissue. Two small lakes in the watershed are also on the 1998 303(d) list for eutrophication, trash, DO, and pH problems. Two major spills of crude oil into the river have occurred in the early 1990s although recovery has been helped somewhat by winter flooding events. Natural oil seeps discharge significant amounts of oil into Santa Paula Creek.

The table below gives examples of typical data ranges which led to the listings. See <u>Table 7</u> in the Appendix for additional details on currently scheduled TMDLs as well as specific pollutants included in the TMDLs.

Impairments	Applicable Objective/Criteria	Typical Data Ranges Resulting in Impairment	303(d) Listed Waters/Reaches
chloride	Basin Plan numeric objective:	$10 - 138 \text{ mg/l} (\text{mean of } 105 \pm 21)$	Santa Clara River Reach 9 (Bouquet Cyn Rd to abv Lang Gaging)
	80 – 100 mg/l		Santa Clara River Reach 8 (W Pier Hwy 99 to Bouquet Cyn Rd Bridge)
		·	Santa Clara River Reach 7 (Blue Cut to West Pier Hwy 99)
- ·			Santa Clara River Reach 3 (Dam to abv SP Crk./blw Timber Cyn)
ammonia	Basin Plan narrative objective	$ND - 4.9 \text{ mg/l} (\text{mean of } 1.4 \pm 1.3)$	Santa Clara River Reach 8 (W Pier Hwy 99 to Bouquet Cyn Rd Bridge) Santa Clara River Reach 7 (Blue Cut to West Pier Hwy 99)
	Basin Plan numeric objective: varies depending on pH and temperature but the general range is 0.53 - 2.7 mg/l of total ammonia (at average pH and temp.) in waters designated as WARM to protect against chronic toxicity and 2.3 - 28.0 mg/l to protect against acute toxicity		Santa Clara River Reach 3 (Dam to abv SP. Crk./blw Timber Cyn)
nitrate + nitrite	Basin Plan numeric objective: no greater than 10 mg/l	0.3 – 15.4 mg/l (mean of 5.7 ± 2.4)	Wheeler Canyon/Todd Barranca Torrey Canyon Creek Brown Barranca/Long Canyon Mint Canyon Creek Reach 1 Santa Clara River Reach 8 (W Pier Hwy 99 to Bouquet Cyn Rd Bridge)

Impairments	Applicable	Typical Data Ranges	303(d) Listed Waters/Reaches
mpairments	Objective/Criteria	Resulting in Impairment	JUDIU) LIDICU WAICI DI KCACIICS
		Resulting in Impairment	
org. enrichment/	Basin Plan narrative objective		Santa Clara River Reach 9 (Bouquet Cyn Rd to abv Lang Gaging)
low DO			Santa Clara River Reach 8 (W Pier Hwy 99 to Bouquet Cyn Rd Bridge)
	Basin Plan numeric objective: annual mean greater than 7.0 mg/l no single sample less than 5.0 mg/l	0.8 - 11.0 mg/l (mean of 7.7 ± 2.5)	Elizabeth Lake
рН	Basin Plan numeric objective:	7.3 – 9.6 pH units (mean of 8.5 ± 0.7)	Elizabeth Lake
odors	6.5 – 8.5 pH units Basin Plan narrative objective	l	Lake Hughes
ouors	Basin Fian harrauve objective		Lake rughes
coliform	Basin Plan numeric objective: Inland: fecal coliform not to exceed log mean of 200 mpn/100ml in 30-day period and not more than 10% of samples exceed 400 MPN/100ml Beaches: total coliform not to exceed 1,000 MPN/100ml in more than 20% of samples in 30 days and not more than 10,000 MPN/100ml at any time	20 – 24000 MPN/100ml	Santa Clara River Reach 8 (W Pier Hwy 99 to Bouquet Cyn Rd Bridge) Santa Clara River Estuary
sulfate	Basin Plan numeric objective: 150 mg/l		Santa Clara River Reach 9 (Bouquet Cyn Rd. to abv Lang Gaging)
Eutrophication	Basin Plan narrative objective	<u> </u>	Elizabeth Lake Lake Hugh e s Munz Lake
algae	Basin Plan narrative objective		Lake Hughes
fish kills	Basin Plan narrative objective		Lake Hughes
trash	Basin Plan narrative objective		Elizabeth Lake Munz Lake Lake Hughes
ChemA*	National Academy of Science Guideline (tissue): 100 ng/g		Santa Clara River Estuary
toxaphene	State Board numeric objective (tissue): Max. Tissue Residue Level 8.8 ng/g		Santa Clara River Estuary

ChemA refers to the sum of the chemicals aldrin, dieldrin. Chlordane, endrin, heptachlor, heptachlor epoxide, HCH (including lindane), endosulfan, and toxaphene

CURRENTLY SCHEDULED TMDLS:

Type of TMDL	Listed Waters/Reaches in TMDL	Year Scheduled for Completion (FY)
chloride	Santa Clara River Reaches 3, 7, and 8	01/02
nitrogen	Santa Clara River Reaches 3, 7, and 8	02/03
1	Wheeler Canyon/Todd Barranca	
	Torrey Canyon Creek	
	Brown Barranca/Long Canyon	
	Mint Canyon Creek Reach 1	
eutrophication	Elizabeth Lake	04/05
-	Munz Lake	
	Lake Hughes	
trash	Elizabeth Lake	04/05
	Munz Lake	
	Lake Hughes	
coliform	Santa Clara River Reaches 8 and 9	05/06
	Santa Clara River Estuary	
	Santa Clara River Estuary Beach/Surfers Knoll	

We see a need for an additional 2.2 PYs as well as \$100,000 in contract dollars for FY02/03 TMDL work conducted in this watershed.

<u>Stakeholder Groups</u>

Santa Clara River Enhancement and Management Plan Steering Committee The 26-member Project Steering Committee is currently directing preparation of an Enhancement and Management Plan. The Committee consists of representatives of the following individuals and agencies:

Acton Town Council *	Los Angeles Department of Regional Planning – APIS
Aggregate Producers	Newhall Land & Farming Company
Agriculture/Private Land Ownership	Santa Clara Valley Property Owners Association
Beach Erosion Authority for Operations & Nourishment *	State of California Coastal Conservancy *
Castaic Lake Water Agency	State of California Department of Fish and Game *
Cities of Fillmore/Santa Paula *	State of California Department of Parks and Recreation *
City of Oxnard	State of California Department of Transportation * - District 7
City of San Buenaventura *	State of California Water Quality Control Board - L.A. Region *
City of Santa Clarita *	United Water Conservation District
County of Ventura - Resource Management Agency *	U.S. Army Corps of Engineers *
Friends of the Santa Clara River *	U.S. Fish & Wildlife Service *
(environmental organization umbrella group)	Valley Advisory Committee
Los Angeles County Flood Control District *	Ventura County Flood Control District *
Los Angeles County Sanitation District	

Additionally indicated support for the river study by signing a Memorandum of Cooperation

Six subcommittees worked with a consultant to collect the information necessary for a river management plan: agriculture, flood control, water resources, aggregate industry, recreation, and biology were the areas focused on. These subcommittees worked on determining river dynamics and areas where the interests of diverse groups overlap along the river; the critical issues areas were identified. Reports were developed by the subcommittees that provide background information, goals, and recommendations for the river on the issue areas. A series of computer-based maps have been produced, which are currently being used in a GIS overlay process to identify conflicts and opportunities and facilitate decisions regarding use of the river floodplain. The stakeholder are currently looking for a consultant to put together a CEQA document for a watershed plan.

Friends of the Santa Clara River This non-profit stakeholder group has been involved with watershed activities along the length of the river with a focus on the protection, enhancement, and management of the river's resources. More information about this group may be found at their website <u>http://www.FSCR.org</u>.

Santa Clarita Organization for Planning the Environment (SCOPE) This group has been involved with educating the public about planning and environmental issues, including those involving the river, particularly in the area around the Santa Clarita Valley. More information about this group may be found at their website <u>http://www.scope.org/</u>.

Santa Clara Estuary Work Group This group has been meeting over the past year and includes staff from the Regional Board, California Department of Fish and Game, California State Parks - Channel Coast District, and the Ventura Water Reclamation Plant. A Natural Resources Management Plan is being prepared for the State Parks land in and around the estuary and these entities are most involved with water quality and habitat issues as well as monitoring. The projected deadline for completion of the Plan is 2002.

Significant Past Activities

Santa Clara River Enhancement and Management Plan development evolved as the result of the efforts of former Ventura County Supervisor Maggie Kildee, representatives of the Ventura Office of the U.S. Fish and Wildlife Service, and grant funding provided by the State Coastal Conservancy. As far back as 1991, it was becoming apparent that the many proposed and conflicting uses of the river were heading for problems of rather large proportions unless the agencies that regulated the river and the various stakeholders along the river agreed on a consensus plan to manage the river and its resources. The increasingly complex regulatory process along the river, involving protection of river ecology and natural processes, was becoming a more difficult environment for stakeholders wishing to stabilize banks, develop urban projects, or mine river aggregate deposits. The river is a very complex natural system and agencies had been forced to be very conservative in analysis of projects because of incomplete understanding of the river's ecological processes. Large instream aggregate mining projects which had been proposed, plus several urban development projects in the making, led to the feeling that a giant "train wreck" was in store for the Santa Clara River. The options were to keep doing business-asusual approaches, or to work together to develop a coordinated conservation plan for the river. Therefore, in 1991, Supervisor Kildee invited all concerned parties to participate in initiating the Plan. A Project Steering Committee was formed. Since that time, funding for consulting services associated with Plan development, totaling \$510,000 to date, has been provided by the Coastal Conservancy, the State Wildlife Conservation Board, the U.S. Fish and Wildlife Service, the Cities of Santa Clarita and San Buenaventura, and both Ventura and Los Angeles County Flood Control Districts. In addition, a great deal of staff time and in-kind services have been contributed to this planning effort. This project also formed the primary basis for nomination of the Santa Clara River as an American Heritage River. Although the river is still under consideration, it has not yet been designated.

The Steering Committee began by identifying the river's critical issue areas. Reports were developed by subcommittees that provide background information, goals and recommendations for the river on the issue areas. A series of computer-based maps have been produced, which are currently being used in a Geographic Information Systems (GIS) overlay process to identify conflicts and opportunities and facilitate decisions regarding use of the river floodplain.

The Steering Committee initially identified nine main categories of critical resource issue areas and, over the past two years, subcommittees covering Biological Resources, Recreation, Water Resources, and Aggregate Mining have each developed reports providing background information, and goals and recommendations for their respective areas. In addition, two reports covering the History of the Santa Clara River and the Cultural Resources of the River have been published.

In April 1999, the Project Steering Committee released preliminary river-wide and reach-specific recommendations for public comment. River-wide recommendations include those involving issues such as public outreach, private property rights, water quality, water rights, saltwater intrusion, water supply, river gradient, public flood protection facilities, maintenance of design flow capacity, private flood protection, cultural resource protection, fish passage, habitat conservation priorities, biological management, control of exotics, biological mitigation, public access and recreation, recreational property acquisition, and permit streamlining.

The group has also developed draft resource-based ranking criteria for parcel acquisition. There is one such parcel acquisition, funded by the State Coastal Conservancy, currently being pursued. The

proposed acquisition includes 213 acres of river bottom, river terrace, and riparian habitat. Staff will remain involved with the Plan's development and implementation. During the fall of 1999, the Project Steering Committee reviewed proposals from consultants to prepare a CEQA document for the Plan for the river.

One downside to this effort is that the study and plan were limited to the mainstem of the river, not the tributaries or other watershed areas outside of the 100-year floodplain. If additional resources can be found, the study area can be expanded throughout the watershed. This will increase the chance of successful protection of this watershed.

Other important community-based efforts include Ventura County's Agriculture Policy Working Group's Agricultural Land Preservation Program, the Heritage Valley Tourism Development Program, Santa Clara River Valley Historic/Cultural Preservation Programs and the City of Santa Clarita's River Corridor Plan.

In 1990, the Regional Board adopted Resolution No. 90-004 (**Drought Policy**) which had a term of three years and provided interim relief to dischargers who experienced difficulty meeting chloride objectives because of a state-wide drought. The policy adjusted effluent limits to the lesser of 1) 250 mg/l or 2) the chloride concentration in the water supply plus 85 mg/l. In 1995, the Regional Board extended the interim limits for three years and directed staff to develop a long-term solution to deal with the impact of changing water supply, especially during droughts. In 1997, the Regional Board adopted Resolution No. 97-002 (**Chloride Policy**) which set the chloride objective at 190 mg/l except in the Calleguas Creek and Santa Clara River Watersheds where, due to the great concern for protection of agriculture, staff were directed to determine the chloride concentrations sufficient to protect agricultural beneficial uses.

Current Activities

CORE REGULATORY

Continuing core regulatory activities that will be integrated into the watershed management approach include (but are not limited to) necessary renewal/revision of NPDES permits and issuance of new permits. Compliance inspections, review of monitoring reports, response to complaints, and enforcement actions relative to the watershed's NPDES permits will continue.

The one POTW discharging to the estuary conducted a limited-term receiving monitoring program to investigate whether toxic constituents (to be regulated under the CA Toxics Rule) are accumulating or bioaccumulating in the estuary. More work is planned with regards to evaluating effects on the estuary.

Additionally, most urban areas in Ventura County, including this watershed, are implementing Best Management Practices (BMPs) under the Municipal Storm Water Permit (revised in 2000). The "Discharger" consists of the co-permittees Ventura County Flood Control District, the County of Ventura, and the Cities of Camarillo, Fillmore, Moorpark, Ojai, Oxnard, Port Hueneme, San Buenaventura, Santa Paula, Simi Valley, and Thousand Oaks. The Discharger is required to implement the Ventura Countywide Stormwater Quality Urban Impact Mitigation Plan (SQUIMP), which requires the implementation of BMPs to reduce the discharge of pollutants in storm water from new development and significant redevelopment. Other requirements of the Municipal Storm Water Permit include a

public education program, an educational site inspection program for industrial and commercial facilities, program for construction sites, public agency activities, and a storm water monitoring program.

The storm water monitoring program has consisted of land-use based monitoring, receiving water and mass emission station monitoring, and bioassessment. The Discharger also participates in regional monitoring activities, such as the Storm Water Monitoring Coalition, organized by the Southern California Coastal Water Research Project. Furthermore, the Discharger participates in the development and implementation of volunteer monitoring programs in the Ventura Coastal watersheds.

The Santa Clara River receives municipal storm drain discharges from the City of Fillmore, City of Oxnard (part), City of San Buenaventura (part), City of Santa Paula, and unincorporated Ventura County (part).

MONITORING AND ASSESSMENT

The Santa Clara River was a focus for SWAMP monitoring (Phase I) in FY00/01 Phase II work will occur in FY01/02. Monitoring in this watershed emphasizes stratified random sampling with the strata represented by stretches of river or tributary immediately upstream of confluences. Biological assessment work is a major component of the program.

The upper Santa Clara River is monitored by the County Sanitation Districts of Los Angeles County under NPDES permits for the Saugus and Valencia treatment plants. Somewhat downstream, between the towns of Piru and Saticoy, water quality in the surface and groundwater is monitored by United Water Conservation District. Mid-river receiving water data is provided by the City of Santa Paula treatment plant under an NPDES permit and occasionally by the City of Fillmore when they discharge to surface waters under an NPDES permit. Otherwise, the City of Fillmore provides groundwater data that has not yet been integrated into the watershed picture. At the river's terminus, some water quality data is available from the City of San Buenaventura under NPDES permit for discharge to ponds adjacent to the river. The monitoring supports compliance evaluation; it is not part of a program for nonpoint source identification or TMDL development. In conjunction with the receiving water monitoring, land-use based monitoring is carried out as part of the Ventura County Municipal Storm Water Program. There is a long stretch of the middle river (surrounded by private property) that has had little to no monitoring because of limited access. Additionally, the Regional Board monitored a number of locations in the river and its tributaries until fairly recently when funding levels were reduced. The Regional Board periodically conducts TSMP sampling in the Santa Clara River Estuary and at selected locations within the river.

California State University, Fullerton, under contract with the Regional Board, completed a GIS-based project in the watershed during 2001 which involved verifying with Global Positioning Satellite (GPS) previous Regional Board sampling locations in the river. Digital photos and video of the locations were also taken and aerial photos were also taken. This information will augment the existing Regional Board GIS for that watershed.

In addition, efforts to study impacts of chloride on groundwater supplies will require ongoing monitoring. A MOU has been prepared by staff and has been signed by several key stakeholders interested in this issue.

Ground water data are being collected by a number of agencies and should be compiled by the Fox Canyon Groundwater Management Agency. We should be acquiring some of this data over the next two years for use in our analysis of the Oxnard Plain nonpoint source contamination problems.

UCLA is under contract with the State Board to provide data needed for establishment of nutrient TMDLs in several watersheds within the Region including Calleguas Creek, Santa Clara River, and Malibu Creek. By understanding the inter-relationships between water quality and habitat condition and the resulting effects that these interactions have on the biological communities of coastal watersheds, this research will further our understanding of the ecology of southern California watersheds. Besides providing information supporting the establishment of nutrient TMDLs for these three impaired coastal watersheds, the data collected may provide insight into how these TMDLs might be complied with in the future. Three specific objectives of this project are: 1) investigate the relationships between water quality (e.g. nutrients), habitat quality, and the biological community, 2) investigate how water quality and biological communities change throughout particular target reaches representing different land uses, and 3) compare the relationships between water quality, habitat quality, and biological communities among different watersheds. The work is a continuation and extension of a Regional Environmental Monitoring and Assessment Program (R-EMAP) project in the Calleguas Creek Watershed. R-EMAP us part of a larger national effort by the USEPA to assess the condition of the nation's ecological resources.

WETLANDS PROTECTION AND MANAGEMENT

In June 2001, the Coastal Conservancy approved use of <u>Southern California Wetlands Recovery Project</u> funds for acquisition of several parcels at the mouth of the river (wetlands, dunes and former riparian areas at the estuary).

<u>The Santa Monica Mountains Conservancy</u> is a state agency created by the Legislature in 1979 charged with primary responsibility for acquiring property with statewide and regional significance, and making those properties accessible to the general public. The Conservancy manages parkland in the Santa Monica Mountains, Santa Susana Mountains, the Simi Hills, the Santa Clarita Woodlands, the Whittier-Puente Hills, the Sierra Pelona, the Los Angeles River Greenway, the Rio Hondo, the Verdugo Mountains, the San Gabriel Mountains, and the San Rafael Hills. The agency's goals are to: 1) implement the Santa Monica Mountains Comprehensive Plan, 2) implement the Rim of the Valley Trails Corridor Master Plan, 3) implement the Los Angeles County River Master Plan, 4) further cooperation with local governments in the region to secure open space and parkland, and 5) expand education, public access, and resource stewardship components in a manner that best serves the public, protects habitat, and provides recreational opportunities.

NONPOINT SOURCE PROGRAM

Santa Clara River Enhancement and Management Plan

A set of computer-based GIS maps have been developed to allow generation of a set of comparative overlay maps demonstrating the potential conflicting uses and compatible opportunities on each of 13 river reaches defined in the Plan. Layers were developed around the resource areas of water resources, flood protection, agricultural resources, aggregate resources, biological resources, cultural resources, recreation, and land use. Within each resource area, individual layers are being developed depicting selected parameters for comparison. For example, for biological resources, layers have been generated

showing the various types of riparian vegetation, exotic species, and habitat values. The overlay analysis resulted in identification of the areas of greatest potential conflicts facing the river, and recommendations for addressing these issues, including (1) preserving and maintaining water conveyance and groundwater recharge functions of the river, (2) creating mitigation banks, enhancing significant biological areas, and providing public access opportunities, (3) enhancing populations of threatened and endangered species on the river, with the goal of creating viable and sustainable populations, (4) enhancement and preservation of agricultural land, (5) mitigation of beach erosion issues, (6) implementation of flood protection and bank stabilization facilities, and (7) identification of areas appropriate for development and for sand and gravel extraction.

Two demonstration projects under consideration for funding by the Coastal Conservancy would utilize a GIS overlay process for 1) a bank stabilization project using bio-technical methods to promote reduced bank erosion while increasing wildlife habitat, and 2) creation of a mitigation bank on a unique portion of river terrace riparian habitat for the protection and enhancement of wildlife habitat

Additionally, the Ventura County Flood Control District has received partial funding in 2001 for a 205(j) proposal which will focus on the water resources portion of the draft management plan. The project will collect and review existing surface water quality data, evaluate beneficial uses of the river, determine data gaps, and develop a monitoring program. Currently, the water resources report has inadequate surface water quality data, focuses on a narrow group of constituents, and is outdate. Additional funding will be needed to implement the recommended monitoring. This information will then be used to update the water resources report including the water quality goals and plans to achieve them.

Regulatory-based Encouragement of Best Management Practices

Currently under consideration are agreements with sister agencies in regulatory-based encouragement of Best Management Practices. Most notably is the use of a GIS layer for pesticides application available from the Department of Pesticide Regulation (DPR). Reduction of pesticides identified as contaminants of concern for a watershed might be addressed through a Management Agency Agreement (MAA) with the DPR, or through waiving adoption of waste discharge requirements on an individual basis using information gathered in databases provided by the Ventura County Agricultural Commission office.

Regulatory involvement with the Agua Dulce septic tank problems is currently at Tier I but is moving into Tier II (see discussion of <u>Nonpoint Source Program</u> in the Regionwide Section for description of tiers). The rural community of Aqua Dulce is at the headwaters of the Santa Clara River in northern Los Angeles County. Previous studies have shown elevated nitrate levels in the groundwater due to animal wastes, septic systems, and some natural sources. Some drinking water wells are experiencing high levels of nitrate exceeding the MCL. The Regional Board requested the Aqua Dulce Town Council submit quarterly monitoring reports with a goal of testing 65 wells each quarter. Quarterly reports so far submitted have shown nitrate contamination.

Agriculture

There are a number of 303(d)-listed impairments in the watershed which may be attributable in part to agricultural practices, notably salts and nitrogen related as well as movement of historic pesticides. We will be focussing our 319(h) priorities for the upcoming application period on a number of areas of concern in the Region including development of an agricultural "strategy", education and outreach

programs and implementation of management measures relative to nutrient management and erosion control.

Groundwater

The Oxnard Forebay is a prime groundwater recharge area that is impacted by nitrogen discharges, mainly from densely populated communities using septic systems, and agricultural areas. The Regional Board undertook a study of septic systems in the area during FY98/99; in August 1999 the Board adopted a Basin Plan amendment to prohibit septic systems in the Oxnard Forebay. The amendment immediately prohibits the installation of new septic systems or the expansion of existing septic systems on lot sizes of less than five acres. Discharges from septic systems on lot sizes of less than five acres must cease by January 1, 2008. This prohibition will affect up to 3,000 septic systems and ten to fifteen thousand people.

BASIN PLANNING

Chloride impairments in certain reaches of the river initially led to formation of a chloride committee to conduct a chloride TMDL. This stemmed from issues raised during development of a chloride policy for the region. Growers expressed concerned about increased chloride and effects on salt-sensitive crops, such as avocados. Staff went to the Board in December 2000 with two resolutions: one to extend the interim chloride limitation for discharges to the river until December 7, 2001; the other to amend the Basin Plan chloride objective for certain reaches in the river. The Board adopted the extension of the interim limitation at the December meeting, raised the Basin Plan objectives in Reach #3 from 80 to 100 mg/l, and determined the chloride objective for chloride in reaches #7 and #8 should remain unchanged from 100 mg/l. Reaches #3, #7, and #8 are currently 303(d)-listed for chloride. Reach #3, now with a higher objective for chloride, may be considered for de-listing in 2002. The Board has directed staff to complete a chloride TMDL on Reaches #7 and #8 in a timely manner.

The 2001 Triennial Review identified adoption of TMDLs as Basin Plan amendments the highest priority issue that can be accomplished with current levels of funding. Approximately 0.5 PYs/TMDL would be utilized.

Basin Planning activities will also include continued participation in both internal and external watershed planning efforts and further incorporation of watershed management and principles and watershed-specific priorities into future updates of the Basin Plan, where appropriate.

<u>Near-term Activities</u>

Specific resource needs are described in the Region-wide Section of this document.

A preliminary review of resources for core regulatory activities against cost factors has determined that our region is seriously underfunded for our baseline program. We will be seeking more funding for our core program activities.

Future phases of the Santa Clara River Enhancement and Management Plan effort, to be carried out over the next one-to-five years, involve completion of the GIS overlay analysis, preparation of the Draft Plan,

environmental and public review of the Draft Plan, publication of a Final Plan, and acquisition of funding for Plan implementation. Regional Board staff involvement will continue.

Our efforts to involve stakeholders shall also include exploration of funding options (especially for implementation of nonpoint source measures) and continuation of other outreach activities, such as speeches, meetings, and participation in environmental events. We shall continue out involvement in the watershed group's efforts to develop and implement a watershed management plan.

We are also proposing increased efforts in oversight and management of ground water resources. However, staff involvement in voluntary resolution of nonpoint source problems (Tier I) requires more resources than a regulatory-based approach. Tier II (regulatory encouragement) activities over the longterm include tracking nonpoint source inputs by supplemental databases such as DPR and the Department of Food and Agriculture (DFA), as well as increased sampling of the receiving water for contaminants of concern and toxicity. Tier III (effluent limitations) activities over the long-term include sampling, inspecting, and permitting priority contributors of contaminants of concern in watersheds not fully implementing a stakeholder-driven watershed approach.

We will maintain involvement with stakeholder activities and pursue funding options, especially those involving implementation of nonpoint source measures (coordinate 205(j) and 319(h) activities) as well as other outreach activities such as speeches, meetings, and participation in environmental events. With additional resources we propose conducting a number of education and outreach activities including holding regional workshops and conferences with other Regional Boards as well as experts in the field. We also propose further refining our agricultural strategy to clearly delineate our goals and objectives with regards to reducing nonpoint source pollution from this sector and potential triggers for moving through the tiers.

The complexity of this watershed system, coupled with divergent goals among upstream developers, downstream farmers, and environmental interests, necessitate that extra planning resources be allocated to this watershed. It is imperative that the Regional Board actively participate in dialogue regarding water quality issues during the near-term, to ensure proper planning and development of the long-term projects that are being proposed. Among the various approaches that will be taken by the Regional Board is more active participation in CEQA and other planning efforts in this watershed to ensure protection of this valuable water resource, especially in light of the high growth projections in the floodplains and recharge areas of this watershed.

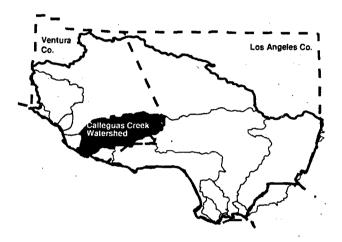
Potential Mid- to Long-term Activities

- Evaluation of potential impacts from mining in and around the river
- Evaluation of impacts from large-scale development in the upper river
- Identification of conflicts between ground water supply and water quality in lower watershed
- Identification of water quality and quantity issues for steelhead trout recovery
- Consideration of TMDL-related issues
- Implementation of watershed-wide biological monitoring which is a long-term goal for all of our watersheds

2.10 CALLEGUAS CREEK WATERSHED

This was a targeted watershed for permitting purposes in FY95/96 and FY01/02.

Overview of Watershed



Calleguas Creek and its major tributaries, Revolon Slough, Conejo Creek, Arroyo Conejo, Arroyo Santa Rosa, and Arroyo Simi drain an area of 343 square miles in southern Ventura County and a small portion of western Los Angeles County. This watershed, which is elongated along an east-west axis, is about 30 miles long and 14 miles wide. The northern boundary of the watershed is formed by the Santa Susana Mountains, South Mountain, and Oak Ridge; the southern boundary is formed by the Simi Hills and Santa Monica Mountains.

Land uses vary throughout the watershed.

Urban developments are generally restricted to the city limits of Simi Valley, Moorpark, Thousand Oaks, and Camarillo. Although some residential development has occurred along the slopes of the watershed, most upland areas are still open space, however, golf courses are becoming increasingly popular to locate in these open areas. Agricultural activities, primarily cultivation of orchards and row crops, are spread out along valleys and on the Oxnard Plain.

Mugu Lagoon, located at the mouth of the watershed, is one of the few remaining significant saltwater wetland habitats in southern California. The Point Mugu Naval Air Base is located in the immediate area and the surrounding Oxnard Plain supports a large variety of agricultural crops. These fields drain into

ditches which either enter the lagoon directly or through Calleguas Creek and its tributaries. Other fields drain into tile drain systems which discharge to drains or creeks. Also in the area of the base are freshwater wetlands created on a seasonal basis to support duck hunting clubs. The lagoon borders on an Area of Special Biological Significance (ASBS) and supports a great diversity of wildlife including

Beneficial Uses in watershed:	
Estuary	Above Estuary
Wildlife habitat	Wildlife habitat
Contact & noncontact water recreation	Contact & noncontact water recreation
Estuarine habitat	Industrial service supply
Marine habitat	Industrial process supply
Preservation of rare & endangered	Preservation of rare & endangered
species	species
Navigation	Agricultural supply
Preservation of biological habitats	Groundwater recharge
Wetlands habitat	Wetlands habitat
Migratory & spawning habitat	Freshwater replenishment
Shellfish harvesting	Warmwater habitat

several endangered birds and one endangered plant species. Except for the military base, the lagoon area is relatively undeveloped.

Supplies of ground water are critical to agricultural operations and industry (sand and gravel mining) in this watershed. Moreover, much of the population in the watershed relies upon ground water for drinking.

Water Quality Problems and Issues

Aquatic life in both Mugu Lagoon and the inland streams of this watershed has been impacted by pollutants from nonpoint sources. DDT, PCBs, other pesticides, and some metals have been detected in both sediment and biota collected from surface waterbodies of this watershed. Additionally, ambient

toxicity has been revealed in several studies from periodic toxicity testing in the watershed (ammonia from POTWs and pesticides such as diazinon and chlorpyrifos are implicated). Fish collected from Calleguas Creek and Revolon Slough exhibit skin lesions and have been found to have other histopathologic abnormalities. High levels of minerals and nitrates are common in the water column as well as in the groundwater. Sediment toxicity is also elevated in some parts of the lagoon. Reproduction is impaired in the resident endangered species, the light-footed clapper rail due to elevated levels of DDT and PCBs. Overall, this is a very impaired watershed. It appears that the sources of many of these pollutants are agricultural activities (mostly through

Permitted discharges:

- 22 NPDES discharges; three major discharges (POTWs); nine minor discharges (3 POTWs); ten discharges covered by general permits
- 55 dischargers covered under an
- industrial storm water permit
 151 dischargers covered under
- construction storm water permit
- Municipal storm water permit

continued disturbance and erosion of historically contaminated soils), which cover approximately 25% of the watershed along the inland valleys and coastal plain, although the nearby naval facility has also been a contributor. Other nonpoint sources include residential and urban activities, which are present over approximately 25% of the watershed. The remaining 50% of the watershed is still open space although there is a severe lack of benthic and riparian habitat.

Mugu Lagoon as well as the Calleguas Creek Estuary is considered a toxic hot spot under the Bay Protection and Toxic Cleanup Program (<u>BPTCP</u>) due to reproductive impairment (the endangered clapper rail), exceedance of the state Office of Environmental and Health Hazard Assessment (OEHHA) advisory level for mercury in fish, and exceedance of the NAS guideline level for DDT in fish, sediment concentrations of DDT, PCB, chlordane, chlorpyrifos, sediment toxicity and degraded benthic infaunal community.

Primary issues related to POTW discharges include ammonia toxicity and high mineral content (i.e., salinity), the latter, in part, due to imported water supplies.

Types of permitted w	astes discharged i	into the Calleguas	Creek Watershed:

Nature of Waste Prior to Treatment or Disposal	# of Permits	Types of Permits	
Nonhazardous (designated) contaminated groundwater	1	Minor	
	1	General	
Nonhazardous (designated) wastes from dewatering, rec. lake overflow,	2	Minor	
swimming pool wastes, water ride wastewater, or groundwater seepage	4	General	
Hazardous contaminated groundwater	3	Minor	
	3	General	
Nonhazardous (designated) domestic sewage & industrial waste	3	Major	
	2	Minor	
Nonhazardous wastes from dewatering, rec. lake overflow, swimming pool wastes, water ride wastewater, or groundwater seepage	1	General	
Inert wastes from dewatering, rec. lake overflow, swimming pool wastes, water ride wastewater, or groundwater seepage	1	General	

Hazardous wastes are those influent or solid wastes that contain toxic, corrosive, ignitable, or reactive substances (prior to treatment or disposal) managed according to applicable Department of Health Services standards

Designated wastes are those influent or solid wastes that contain nonhazardous wastes (prior to treatment or disposal) that pose a significant threat to water quality because of their high concentrations

Nonhazardous wastes are those influent or solid wastes that do not contain soluble pollutants or organic wastes (prior to treatment or disposal) and have little adverse impact on water quality

Inert wastes are those influent or solid wastes that do not contain soluble pollutants or organic wastes (prior to treatment or disposal) and have little adverse impact on water quality

Major discharges are POTWs with a yearly average flow of over 0.5 MGD or an industrial source with a yearly average flow of over 0.1 MGD and those with lesser flows but with acute or potential adverse environmental impacts.

Minor discharges are all other discharges that are not categorized as a Major. Minor discharges may be covered by a general permit, which are issued administratively, for those that meet the conditions specified by the particular general permit.

Discharges are fairly evenly spread around the watershed; eight of the 22 NPDES discharges go to the Arroyo Conejo, while four each discharge to the Arroyo Simi, Arroyo Las Posas, and Calleguas Creek.

Of the 55 dischargers enrolled under the general industrial storm water permit in the watershed, the largest numbers are located in the cities of Simi Valley and Camarillo. Auto wrecking and sand and gravel operations represent a large number of these facilities. Forty-nine facilities are on larger than one acre sites and twenty are on sites of larger than ten acres.

There are 151 construction sites enrolled under the construction storm water permit. Most of the sites are located in Camarillo, Simi Valley, Thousand Oaks, and Moorpark. The majority of these are sites 10 acres or larger in size.

The table below gives examples of typical data ranges which led to the 1998 303(d) listings. See <u>Table 7</u> in the Appendix for additional details on currently scheduled TMDLs as well as specific pollutants included in the TMDLs.

IMPAIRMENTS:

Impairments	Applicable	Typical Data Ranges	303(d) Listed Waters/Reaches
	Objective/Criteria	Resulting in Impairment	
nitrate + nitrite	Basin Plan numeric objective: no greater than 10 mg/l	11.9 - 70.0 mg/l (mean of 48.5 ± 13)	Fox Barranca Arroyo Las Posas Reach 1 (Lewis/Somis Rd. to Fox Barranca) Arroyo Las Posas Reach 2 (Fox Barranca to Moorpark Fwy (23)) Arroyo Simi Reach 1 (Moorpark Fwy (23) to Brea Cyn) Calleguas Creek Reach 3 (Potrero to Somis Rd.)
nitrogen	Basin Plan numeric objective: no greater than 10 mg/l		Rio de Santa Clara/Oxnard Drain #3 Calleguas Creek Reach 1 (estuary to 0.5 mi. S. of Broome Rd.) Calleguas Creek Reach 2(0.5 mi. S. of Broome Rd. to Potrero Rd.) Revolon Slough Main Branch (Mugu Lagoon to Central Ave.) Beardsley Channel (above Central Ave.) Mugu Lagoon Duck pond agric. drain/Mugu Drain/Oxnard Drain #2
ammonia	Basin Plan narrative objective Basin Plan numeric objective: varies depending on pH and temperature but the general range is 0.53 - 2.7 mg/l of total ammonia (at average pH and temp.) in waters designated as WARM to protect against chronic toxicity and 2.3 - 28.0 mg/l to protect against acute toxicity	0.1 - 20. 2 mg/l (mean of 2.7 ± 3.6)	Arroyo Las Posas Reach 1 (Lewis/Somis Rd. to Fox Barranca) Arroyo Las Posas Reach 2 (Fox Barranca to Moorpark Fwy (23)) Arroyo Simi Reach 1 (Moorpark Fwy (23) to Brea Cyn) Calleguas Creek Reach 1 (estuary to 0.5 mi. S. of Broome Rd.) Calleguas Creek Reach 1 (estuary to 0.5 mi. S. of Broome Rd.) Conejo Creek Reach 2 (0.5 mi. S. of Broome Rd. to Potrero Rd.) Conejo Creek/Arroyo Conejo N. Fork Conejo Creek Reach 1 (confl. Calleguas to Santa Rosa Rd) Conejo Creek Reach 2 (Santa Rosa Rd. to Tho. Oaks city limit) Conejo Creek Reach 3 (Tho. Oaks city limit to Lynn Rd.) Conejo Creek Reach 4 (above Lynn Rd.)
algae	Basin Plan narrative objective	·	Conejo Creek Reach 1 (confl. Calleguas to Santa Rosa Rd) Conejo Creek Reach 2 (Santa Rosa Rd. to Tho. Oaks city limit) Conejo Creek Reach 3 (Tho. Oaks city limit to Lynn Rd.) Conejo Creek Reach 4 (above Lynn Rd.) Revolon Slough Main Branch (Mugu Lagoon to Central Ave.) Beardsley Channel (above Central Ave.)
low DO/org. enrichment	Basin Plan narrative objective Basin Plan numeric objective: annual mean greater than 7.0 mg/l no single sample less than 5.0 mg/l	2.6 - 10.9 mg/l (mean of 7.0 ± 1.8)	Conejo Creek Reach 1 (confl. Calleguas to Santa Rosa Rd) Conejo Creek Reach 2 (Santa Rosa Rd. to Tho. Oaks city limit) Conejo Creek Reach 3 (Tho. Oaks city limit to Lynn Rd.) Conejo Creek Reach 4 (above Lynn Rd.)
chlorpyrifos (tissue)	Basin Plan narrative objective		Revolon Slough Main Branch (Mugu Lagoon to Central Ave.) Beardsley Channel (above Central Ave.)
toxicity	Basin Plan narrative objective	0 - 100 % survival	Conejo Creek Reach 1 (confl. Calleguas to Santa Rosa Rd) Conejo Creek Reach 2 (Santa Rosa Rd. to Tho. Oaks city limit) Conejo Creek Reach 3 (Tho. Oaks city limit to Lynn Rd.) Conejo Creek Reach 4 (above Lynn Rd.) Calleguas Creek Reach 1 (estuary to 0.5 mi. S. of Broome Rd.) Calleguas Creek Reach 2(0.5 mi. S. of Broome Rd. to Potrero Rd.) Duck pond agric. drain/Mugu Drain/Oxnard Drain #2 Revolon Slough Main Branch (Mugu Lagoon to Central Ave.) Beardsley Channel (above Central Ave.)

Impairments	Applicable Objective/Criteria	Typical Data Ranges Resulting in Impairment	303(d) Listed Waters/Reaches
chloride	Basin Plan numeric objective: 150 mg/l	78 - 230 mg/l (mean of 173 \pm 31)	Tapo Canyon Reach 1 Arroyo Simi Reach 1 (Moorpark Fwy (23) to Brea Cyn) Arroyo Las Posas Reach 2 (Fox Barranca to Moorpark Fwy (23))
		-	Arroyo Las Posas Reach 1 (Lewis/Somis Rd. to Fox Barranca) Calleguas Creek Reach 3 (Potrero to Somis Rd.) Conejo Creek Reach 2 (Santa Rosa Rd. to Tho. Oaks city limit)
	Deci Di		Conejo Creek Reach 4 (above Lynn Rd.)
Borop	Basin Plan numeric objective: 1.0 mg/l	$0.4 - 1.4 \text{ mg/l} (\text{mean of } 1.1 \pm 0.3)$	Fox Barranca Tapo Canyon Reach 1
	1.0		Arroyo Simi Reach 1 (Moorpark Fwy (23) to Brea Cyn)
			Arroyo Simi Reach 2 (above Brea Canyon)
		4	Calleguas Creek Reach 3 (Potrero to Somis Rd.)
sulfate	Basin Plan numeric objective:	185 - 1000 mg/l (mean of 642 ± 278)	Fox Barranca
	250 mg/l		Tapo Canyon Reach 1
		_	Arroyo Simi Reach 1 (Moorpark Fwy (23) to Brea Cyn)
			Arroyo Simi Reach 2 (above Brea Canyon) Arroyo Las Posas Reach 1 (Lewis/Somis Rd. to Fox Barranca)
		•	Arroyo Las Posas Reach 1 (Lewissonius Rd. to Fox Barranca) Arroyo Las Posas Reach 2 (Fox Barranca to Moorpark Fwy (23))
			Conejo Creek/Arroyo Conejo N. Fork
		ļ	Conejo Creek Reach 1 (confl. Calleguas to Santa Rosa Rd)
			Conejo Creek Reach 2 (Santa Rosa Rd. to Tho. Oaks city limit)
			Conejo Creek Reach 3 (Tho. Oaks city limit to Lynn Rd.)
total dissolved	Basin Plan numeric objective 850 mg/l	460 - 1470 mg/l (mean of 1023 ± 246)	Conejo Creek Reach 4 (above Lynn Rd.) Tapo Canyon Reach 1
			Fox Barranca
			Arroyo Simi Reach 1 (Moorpark Fwy (23) to Brea Cyn)
			Arroyo Simi Reach 2 (above Brea Canyon)
			Arroyo Las Posas Reach 1 (Lewis/Somis Rd. to Fox Barranca)
			Arroyo Las Posas Reach 2 (Fox Barranca to Moorpark Fwy (23)) Calleguas Creek Reach 3 (Potrero to Somis Rd.)
			Conejo Creek/Arroyo Conejo N. Fork
*			Conejo Creek Reach 1 (confl. Calleguas to Santa Rosa Rd)
			Conejo Creek Reach 2 (Santa Rosa Rd. to Tho. Oaks city limit)
			Conejo Creek Reach 3 (Tho. Oaks city limit to Lynn Rd.)
ODT	Basin Plan narrative objective	37.5 - 1648.0 ng/g (sediment)	Conejo Creek Reach 4 (above Lynn Rd.)
tissue &	Dasin Fian narrauve objective	57.5 • 1048.0 ng/g (seument)	Arroyo Las Posas Reach 1 (Lewis/Somis Rd. to Fox Barranca) Arroyo Las Posas Reach 2 (Fox Barranca to Moorpark Fwy (23))
ediment)	State Board numeric objective (tissue):	145.9 - 556.9 ng/g (tissue)	Conejo Creek/Arroyo Conejo N. Fork
	Max. Tissue Residue Level 32.0 ng/g		Conejo Creek Reach 1 (confl. Calleguas to Santa Rosa Rd)
			Conejo Creek Reach 2 (Santa Rosa Rd. to Tho. Oaks city limit)
	Í		Conejo Creek Reach 3 (Tho. Oaks city limit to Lynn Rd.) Conejo Creek Reach 4 (above Lynn Rd.)
			Calleguas Creek Reach 1 (estuary to 0.5 mi. S of Broome Rd.)
			Calleguas Creek Reach 2 (0.5 mi. S of Broome Rd. to Potrero Rd.)
			Duck pond agric. drain/Mugu Drain/Oxnard Drain #2
			Revolon Slough Main Branch (Mugu Lagoon to Central Ave.)
			Beardsley Channel (above Central Ave.) Mugu Lagoon
•			Rio de Santa Clara/Oxnard Drain #3
hlordane	Basin Plan narrative objective	3.4 - 45.0 ng/g (sediment)	Conejo Creek/Arroyo Conejo N. Fork
tissue &			Calleguas Creek Reach 1 (estuary to 0.5 mi. S of Broome Rd.)
ediment)	State Board numeric objective (tissue):	28.5 - 40.6 ng/g (tissue)	Calleguas Creek Reach 2 (0.5 mi. S of Broome Rd. to Potrero Rd.)
	Max. Tissue Residue Level 1.1 ng/g		Duck pond agric. drain/Mugu Drain/Oxnard Drain #2
			Revolon Slough Main Branch (Mugu Lagoon to Central Ave.)
			Beardsley Channel (above Central Ave.) Mugu Lagoon

Impairments	Applicable Objective/Criteria	Typical Data Ranges Resulting in Impairment	303(d) Listed Waters/Reaches
ChemA*	National Academy of Science Guideline	695.9 - 1910.1 ng/g (tissue)	Conejo Creek Reach 1 (confl. Calleguas to Santa Rosa Rd)
(tissue)	(tissue): 100 ng/g		Conejo Creek Reach 2 (Santa Rosa Rd. to Tho. Oaks city limit) Conejo Creek Reach 3 (Tho. Oaks city limit to Lynn Rd.) Conejo Creek Reach 4 (above Lynn Rd.) Calleguas Creek Reach 1 (estuary to 0.5 mi. S of Broome Rd.) Calleguas Creek Reach 2 (0.5 mi. S of Broome Rd. to Potreo Rd.) Duck pond agric. drain/Mugu Drain/Oxnard Drain #2 Revolon Slough Main Branch (Mugu Lagoon to Central Ave.)
			Beardsley Channel (above Central Ave.) Rio de Santa Clara/Oxnard Drain #3
dacthal (tissue & sediment)	Basin Plan narrative objective	ND - 120.1 ng/g (sediment) 1.8 - 5.7 ng/g (tissue)	Conejo Creek Reach 1 (confl. Calleguas to Santa Rosa Rd) Conejo Creek Reach 2 (Santa Rosa Rd. to Tho. Oaks city limit) Conejo Creek Reach 3 (Tho. Oaks city limit to Lynn Rd.) Conejo Creek Reach 4 (above Lynn Rd.) Calleguas Creek Reach 2 (0.5 mi. S of Broome Rd. to Potrero Rd.)
	· · ·		Revolon Slough Main Branch (Mugu Lagoon to Central Ave.) Beardsley Channel (above Central Ave.) Mugu Lagoon
endosulfan (tissue &	Basin Plan narrative objective	ND - 144.2 ng/g (sediment)	Conejo Creek Reach 1 (confl. Calleguas to Santa Rosa Rd) Conejo Creek Reach 2 (Santa Rosa Rd. to Tho. Oaks city limit)
sediment)	State Board numeric objective (tissue):	42.3 - 294.0 ng/g (tissue)	Conejo Creek Reach 3 (Tho. Oaks city limit to Lynn Rd.)
	Max. Tissue Residue Level 250 ng/g	· •	Conejo Creek Reach 4 (above Lynn Rd.)
			Calleguas Creek Reach 1 (estuary to 0.5 mi. S of Broome Rd.) Calleguas Creek Reach 2 (0.5 mi. S of Broome Rd. to Potrero Rd.) Revolon Slough Main Branch (Mugu Lagoon to Central Ave.) Beardsley Channel (above Central Ave.) Mugu Lagoon
toxaphene (tissue &	Basin Plan narrative objective	ND - 1900 ng/g (sediment)	Conejo Creek Reach 1 (confl. Calleguas to Santa Rosa Rd) Conejo Creek Reach 2 (Santa Rosa Rd. to Tho. Oaks city limit)
sediment)	State Board numeric objective (tissue):	238 - 468 ng/g (tissue)	Conejo Creek Reach 3 (Tho. Oaks city limit to Lynn Rd.)
	Max. Tissue Residue Level 8.8 ng/g		Conejo Creek Reach 4 (above Lynn Rd.) Calleguas Creek Reach 1 (estuary to 0.5 mi. S of Broome Rd.) Calleguas Creek Reach 2 (0.5 mi. S of Broome Rd. to Potrero Rd.) Duck pond agric. drain/Mugu Drain/Oxnard Drain #2 Revolon Slough Main Branch (Mugu Lagoon to Central Ave.) Beardsley Channel (above Central Ave.) Mugu Lagoon Rio de Santa Clara/Oxnard Drain #3
dieldrin (tissue)	State Board numeric objective (tissue): Max. Tissue Residue Level 0.65	4.7 - 6.6 ng/g (tissue)	Revolon Slough Main Branch (Mugu Lagoon to Central Ave.) Beardsley Channel (above Central Ave.)
	ng/g		
sediment toxicity	Basin Plan narrative objective	14 - 71 % survival	Calleguas Creek Reach 1 (estuary to 0.5 mi. S. of Broome Rd.) Calleguas Creek Reach 2(0.5 mi. S. of Broome Rd. to Potrero Rd.) Mugu Lagoon Rio de Santa Clara/Oxnard Drain #3 Duck pond agric. drain/Mugu Drain/Oxnard Drain #2
siltation	Basin Plan narrative objective		Mugu Lagoon
chromium (tissue)	Basin Plan narrative objective	0.51 - 0.58 ug/g (üssue)	Arroyo Simi Reach 1 (Moorpark Fwy (23) to Brea Cyn) Conejo Creek Reach 3 (Tho. Oaks city limit to Lynn Rd.) Conejo Creek Reach 2 (Santa Rosa Rd. to Tho. Oaks city limit) Conejo Creek Reach 1 (confl. Calleguas to Santa Rosa Rd)

* ChemA refers to the sum of the chemicals aldrin, dieldrin. chlordane, endrin, heptachlor, heptachlor epoxide, HCH (including lindane), endosulfan, and toxaphene

2.10-6

Impairments	Applicable Objective/Criteria	Typical Data Ranges Resulting in Impairment	303(d) Listed Waters/Reaches
silver	Basin Plan narrative objective	0.03 - 0.04 ug/g (tissue)	Arroyo Simi Reach 1 (Moorpark Fwy (23) to Brea Cyn)
(tissue)	-		Conejo Creek Reach 3 (Tho. Oaks city limit to Lynn Rd.)
	1		Conejo Creek Reach 2 (Santa Rosa Rd. to Tho. Oaks city limit)
	_		Conejo Creek Reach 1 (confl. Calleguas to Santa Rosa Rd)
nickel	Basin Plan narrative objective	0.5 ug/g (tissue)	Arroyo Simi Reach 1 (Moorpark Fwy (23) to Brea Cyn)
(tissue)	-		Conejo Creek Reach 3 (Tho. Oaks city limit to Lynn Rd.)
			Conejo Creek Reach 2 (Santa Rosa Rd. to Tho. Oaks city limit)
			Conejo Creek Reach 1 (confl. Calleguas to Santa Rosa Rd)
			Mugu Lagoon
cadmium	Basin Plan narrative objective	0.14 - 0.15 ug/g (tissue)	Conejo Creek Reach 3 (Tho. Oaks city limit to Lynn Rd.)
(tissue)	-		Conejo Creek Reach 2 (Santa Rosa Rd. to Tho. Oaks city limit)
			Conejo Creek Reach 1 (confl. Calleguas to Santa Rosa Rd)
copper	USEPA water quality criteria: 2.9 ug/l		Mugu Lagoon
zinc .	USEPA water quality criteria:		Arroyo Simi Reach 1 (Moorpark Fwy (23) to Brea Cyn)
	86 ug/1	•	Mugu Lagoon
Mercury	USEPA water quality criteria: 2.1 ug/l		Mugu Lagoon
Selenium	USEPA water quality criteria:	11.0 ug/l (maximum)	Arroyo Simi Reach 1 (Moorpark Fwy (23) to Brea Cyn)
	5.0 ug/l	•	Revolon Slough Main Branch (Mugu Lagoon to Central Ave.)
PCBs	Basin Plan narrative objective	ND - 96.0 ng/g (sediment)	Calleguas Creek Reach 1 (estuary to 0.5 mi. S of Broome Rd.)
tissue &			Calleguas Creek Reach 2 (0.5 mi. S of Broome Rd. to Potrero Rd.)
Sediment)	State Board numeric objective (tissue):	16.8 - 70.8 ng/g (tissue)	Revolon Slough Main Branch (Mugu Lagoon to Central Ave.)
	Max. Tissue Residue Level 2.2 ng/g		Beardsley Channel (above Central Ave.)
	55		Mugu Lagoon
			Rio de Santa Clara/Oxnard Drain #3
rash	Basin Plan narrative objective		Revolon Slough Main Branch (Mugu Lagoon to Central Ave.)
	-	,	Beardsley Channel (above Central Ave.)

CURRENTLY SCHEDULED TMDLS:

.

Type of TMDL	Listed Waters/Reaches in TMDL	Year Scheduled for Completion (FY)
chloride	Tapo Canyon Reach 1	01/02
	Arroyo Simi Reach I	
+	Arroyo Las Posas Reaches 1 and 2	
	Calleguas Creek Reach 3	
	Conejo Creek Reaches 2 and 4	
nitrogen	Fox Barranca	01/02
	Arroyo Las Posas Reaches 1.and 2	
	Arroyo Simi Reach 1	
	Calleguas Creek Reaches 1, 2 and 3	
	Conejo Creek/Arroyo Conejo N. Fork	
	Conejo Creek Reaches 1, 2, 3, and 4	
	Revolon Slough Main Branch	
	Beardsley Channel	
	Mugu Lagoon	•
	Duck pond agric. drain/Mugu Drain/Oxnard Drain #2	
pesticides	Conejo Creek Reaches 1, 2, 3 and 4	03/04
(water-soluble)	Calleguas Creek Reaches 1 and 2	
i	Duck pond agric. drain/Mugu Drain/Oxnard Drain #2	
	Revolon Slough Main Branch	
·	Beardsley Channel	
Other salts	Fox Barranca	03/04
	Tapo Canyon Reach 1	
	Arroyo Simi Reaches 1 and 2	
	Arroyo Las Posas Reaches 1 and 2	
	Calleguas Creek Reach 3	
	Conejo Creek/Arroyo Conejo N Fork	
	Conejo Creek Reaches 1, 2, 3 and 4	

Type of TMDL	Listed Waters/Reaches in TMDL	Year Scheduled for Completion (FY)
PCBs	Calleguas Creek Reach 1	04/05
	Calleguas Creek Reach 2	
	Revolon Slough Main Branch	
	Beardsley Channel	
	Mugu Lagoon	
pesticides	Mugu Lagoon	04/05
(sediment-	Arroyo Las Posas Reaches 1 and 2	
bound)	Conejo Creek/Arroyo Conejo N. Fork	
	Conejo Creek Reaches 1, 2, 3 and 4	
	Calleguas Creek Reaches 1 and 2	
	Duck pond agric. drain/Mugu Drain/Oxnard Drain #2	
	Revolon Slough Main Branch	
	Beardsley Channel	
metals	Arroyo Simi Reach 1	05/06
	Conejo Creek Reaches 1, 2 and 3	

We see a need for an additional 2.5 PYs as well as \$50,000 in contract dollars for FY02/03 TMDL work conducted in this watershed.

Stakeholder Groups

Calleguas Creek Watershed Management Committee and Technical Subcommittees: Recognizing that many of the water quality problems in the lagoon stem from land use practices and pollutant sources above the lagoon, members of these committees meet regularly to exchange data and discuss coordinated approaches to solving the many problems in this watershed, including development of a watershed management plan. The watershed group consists of about 130 stakeholders who have been meeting since November 1996 with the purpose of developing a watershed management plan. As we expect that much effort will need to be focussed on resolving agricultural and flood control issues, a concerted effort to include appropriate stakeholders. Besides the main management committee of stakeholders, five technical subcommittees deal with more specific issues such as water quality, flood protection/ sediment management, habitat/open space/recreation, public outreach, and land use. A Steering Committee attends to the details of management plan development. The full Management Plan Committee meets on a quarterly basis, generally conducting business in a half-day session. Staff have been and will continue to work with these committees. For further information concerning this group, please visit their website at http://www.calleguas.com/cc.htm.

A number of the above committee members were also on the *Mugu Lagoon Task Force* which was formed in 1990 in response to concerns about sedimentation filling in Mugu Lagoon which is at the mouth of the Calleguas Creek Watershed. A major focus of the early meetings was exchange of information on the extent of sedimentation with related concerns such as pesticide transfer. A sediment and erosion control plan was prepared for the Ventura County RCD by the U.S. Natural Resource Conservation Service (USNRCS) using Coastal Conservancy funds ("Calleguas Creek Watershed Erosion and Sediment Control Plan for Mugu Lagoon", May 1995). This group is not currently meeting; however, information gained from this effort continues to be used by the other Calleguas Watershed Committees.

Significant Past Activities

CORE REGULATORY

The majority of Calleguas Creek Watershed permits were revised in June 1996. This watershed, as well as the Ventura River Watershed, were pilot watersheds in our implementation of the watershed management approach. The Ventura County Municipal Stormwater NPDES Permit had most recently been adopted in 2000. The watershed was targeted again for NPDES permit renewals in FY01/02.

MONITORING AND ASSESSMENT

The Calleguas Creek Watershed was included in a partial update of the Water Quality Assessment report in 1998. Also, in 2000, the dischargers completed a short-term watershed characterization study which assessed a large number of sites for both biological and chemical parameters.

BASIN PLANNING

In 1990, the Regional Board adopted Resolution No. 90-004 (**Drought Policy**) which had a term of three years and provided interim relief to dischargers who experienced difficulty meeting chloride objectives because of a state-wide drought. The policy adjusted effluent limits to the lesser of 1) 250 mg/l or 2) the chloride concentration in the water supply plus 85 mg/l. In 1995, the Regional Board extended the interim limits for three years and directed staff to develop a long-term solution to deal with the impact of changing water supply, especially during droughts. In 1997, the Regional Board adopted Resolution No. 97-002 (**Chloride Policy**) which set the chloride objective at 190 mg/l except in the Calleguas Creek and Santa Clara River Watersheds where, due to the great concern for protection of agriculture, staff were directed to determine the chloride concentrations sufficient to protect agricultural beneficial uses.

NONPOINT SOURCE PROGRAM

Work on nonpoint source problems in the watershed has been a long-term effort, initiated in 1990, with the support of 319(h) funds and other funding from, and support by, stakeholders. The 319(h) grant projects, special studies, and other activities that have been completed to date include:

• Irrigation Demonstration Project: In 1994, the Ventura County Resource Conservation District successfully completed an irrigation project that demonstrated the water quality and conservation benefits of drip irrigation. This project was funded through a 319(h) grant.

• **Toxicity Testing**: In order to detect sources of toxicity, we had collected water samples under three sequential studies (toxicity testing by UC Davis). Results of this sampling indicated sporadic toxicity, generally during wet weather seasons, with strong implication of organophosphate pesticides. A peer-reviewed paper on the results is pending.

• Calleguas Creek Watershed Treatment – Phases I and II: The Ventura County Resource Conservation District served as contractor for this project which focused on Best Management Practices that involved small, individual landowners/ farmers. This demonstration project was designed to implement streambed protection practices. The two phases were funded through 319(h) grants.

Current Activities

The following is a summary of current regional board activities in the Calleguas Creek Watershed which are expected to continue as part of the Watershed Management Initiative.

CORE REGULATORY

<u>Permits</u> in this watershed were targeted for renewal in FY 2001-02. Current regulatory activities include compliance inspections, review of monitoring reports, response to complaints, and enforcement actions, as needed.

A watershed-wide regional monitoring program was created to fill in data gaps and eliminate duplicative and unnecessary monitoring. POTWs contributed significant resources to do a surface and ground water characterization study. It also serves to assess nonpoint source pollution from a variety of land uses.

Additionally, most urban areas in Ventura County, including this watershed, are implementing Best Management Practices (BMPs) under the Municipal Storm Water Permit (revised in 2000). The "Discharger" consists of the co-permittees Ventura County Flood Control District, the County of Ventura, and the Cities of Camarillo, Fillmore, Moorpark, Ojai, Oxnard, Port Hueneme, San Buenaventura, Santa Paula, Simi Valley, and Thousand Oaks. The Discharger is required to implement the Ventura Countywide Stormwater Quality Urban Impact Mitigation Plan (SQUIMP), which requires the implementation of BMPs to reduce the discharge of pollutants in storm water from new development and significant redevelopment. Other requirements of the Municipal Storm Water Permit include a public education program, an educational site inspection program for industrial and commercial facilities, program for construction sites, public agency activities, and a storm water monitoring program.

The Calleguas Creek receives municipal storm drain discharges from the City of Camarillo, City of Moorpark, City of Simi Valley, City of Thousand Oaks (part), and unincorporated Ventura County (part).

The storm water monitoring program has consisted of land-use based monitoring, receiving water and mass emission station monitoring, and bioassessment. The Discharger also participates in regional monitoring activities, such as the Storm Water Monitoring Coalition, organized by the Southern California Coastal Water Research Project. Furthermore, the Discharger participates in the development and implementation of volunteer monitoring programs in the Ventura Coastal watersheds.

In fulfillment of NPDES permit requirements for one discharger, and in concert with other point and nonpoint source dischargers, a characterization study of primarily point source loadings for the pollutants of concern began in June 1998.

Regulation of groundwater protection activities is intended to eventually become fully integrated into the watershed management approach; currently, groundwater monitoring (for POTWs using ponds) is being coordinated with surface water monitoring.

MONITORING AND ASSESSMENT

Calleguas Creek was a focus for SWAMP monitoring in FY00/01 as the watershed was targeted in the rotating watershed cycle. Since extensive monitoring has already occurred here, particularly in the lower watershed, a more directed approach to sampling site selection was taken.

As the first integrated watershed monitoring program in the Region, the six POTWs in the watershed are each implementing a portion of the monitoring program as described in their NPDES permits, and as further revised in their Characterization Study to also include other agencies in the effort. In conjunction with the receiving water monitoring, land-use based monitoring is done as a part of the Ventura County Municipal Storm Water Program. The monitoring supports compliance valuation, nonpoint source identification, and potential TMDL development. The expanded monitoring by the dischargers will also serve to evaluate beneficial uses.

Additionally, the Regional Board periodically conducts TSMP sampling in Mugu Lagoon, Calleguas Creek and Revolon Slough.

The BPTCP has identified the lagoon and tidal prism as "toxic hot spots" based on sediment contamination. Staff have completed a preliminary cleanup plan for the areas which was adopted as part of a statewide consolidated plan by the State Board in June 1999. Cleanup/remediation alternatives identified include dredging, in-situ capping, and treatment; however, dedicated funding for cleanup activities has not been provided by the state. Continuing Regional Board activities include working with stakeholders to further characterize historical sources of pollution as well as the extent of existing contributions. While remediation of the lagoon (as part of a military facility) may proceed on its own timeline, in general, there is a concerted effort by all stakeholders to prepare a comprehensive watershed management plan to address all problems in the watershed.

Six TMDLs are currently scheduled for this watershed over the next five years and considerable resources will be needed to support their development.

205(j) monies funded a component of the Surface Water Element of the Calleguas Creek Characterization Study Monitoring Program which is evaluating nonpoint source contributions in the watershed. The study seeks to identify nonpoint source loadings of nitrogen, salts, and pesticides and with the results of the Surface Water Element, conduct TMDLs on several of these pollutants. The study is currently in the data analysis stage.

The Calleguas Creek Watershed Management Plan Habitat/Recreation and Land Use Subcommittees are jointly working on aspects of a Watershed Evaluation Study that is scheduled to be finished in 2002. This is a GIS-based effort with the goals of identifying high quality habitat and those areas that would help link them, the current level of protection, land ownership, and information from local entities land use plans. Another goal is to make the information available via the Internet.

UCLA is under contract with the State Board to provide data needed for establishment of nutrient TMDLs in several watersheds within the Region including Calleguas Creek, Santa Clara River, and Malibu Creek. By understanding the inter-relationships between water quality and habitat condition and the resulting effects that these interactions have on the biological communities of coastal watersheds, this research will further our understanding of the ecology of southern California watersheds. Besides providing information supporting the establishment of nutrient TMDLs for these three impaired coastal watersheds, the data collected may provide insight into how these TMDLs might be complied with in the future. Three specific objectives of this project are: 1) investigate the relationships between water quality (e.g. nutrients), habitat quality, and the biological community, 2) investigate how water quality and biological communities change throughout particular target reaches representing different land uses, and 3) compare the relationships between water quality, habitat quality, and biological communities among different watersheds. The work is a continuation and extension of a Regional Environmental Monitoring and Assessment Program (R-EMAP) project in the Calleguas Creek Watershed. R-EMAP us part of a larger national effort by the USEPA to assess the condition of the nation's ecological resources.

NONPOINT SOURCE PROGRAM

We expect that stakeholders will continue work on developing a watershed management plan, which will include measures for reducing pollutants from nonpoint sources. Accordingly, our efforts in the Calleguas Creek watershed will focus on continuing the nonpoint source phase of the watershed cycle, including integrating results of our on-going nonpoint source efforts. The 319(h) grant projects, special studies, and other activities that are currently on-going include:

319(h) Grants

Calleguas Creek Water Quality Monitoring Program: The Wishtoyo Foundation received 319(h) grant funds in 2001 to educate and train volunteers to conduct a citizen monitoring program in the watershed. The goal is to measure the effectiveness of BMPs created to manage the flow of nutrients, pesticides, and sediments. Bioassessments will also be conducted.

We continue to support as high priorities for FY2002/03 319(h) funding projects relating to comprehensive erosion control efforts, habitat enhancement/restoration, and reduction of a variety of pollutants (see <u>Table 3</u>).

Other NPS Activities

Our efforts to involve stakeholders also shall include exploration of funding options (especially for implementation of nonpoint source measures) and continuation of other outreach activities, such as speeches, meetings, and participation in environmental events.

In this watershed, particularly with regards to agriculture, voluntary nonpoint source management measures are taking place. Agriculture is being brought into the watershed process as an important stakeholder and have, under the various subcommittees, brought to the table a number of voluntary best management practices.

Currently under consideration are agreements with sister agencies in regulatory-based encouragement of Best Management Practices. Most notably is the use of a GIS layer for pesticides application available from the Department of Pesticide Regulation (DPR). Reduction of pesticides identified as contaminants of concern for a watershed might be addressed through a Management Agency Agreement (MAA) with the DPR, or through waiving adoption of waste discharge requirements on an individual basis using information gathered in databases provided by the Ventura County Agricultural Commission office.

BASIN PLANNING

The 2001 Triennial Review identified as the highest priority adoption of TMDLs as Basin Plan amendments. This activity is currently funded with an expected 0.5 PYs/TMDL utilized. Another priority basin planning issue is continued work to determine the scope of water quality impacts from agricultural runoff in the Region. The majority of agricultural activities occur in the Calleguas Creek Watershed, especially in the Oxnard Plain and in the nearby foothills. Development of solutions to any impacts is also a high priority and will be a major concern of the nonpoint source program and, by extension, the watershed committee and subcommittees which will be addressing this as well as other problems. An evaluation of salt-sensitive agricultural resources will be done as part of the chloride TMDL.

Chloride impairments in certain reaches of the river led to formation of a chloride committee to conduct a chloride TMDL by spring 2000. This stemmed from issues raised during development of a chloride policy for the region. Growers are concerned about increased chloride and effects on salt-sensitive crops, such as avocados. In December 2000, the Board passed a resolution to extend the interim chloride limitation (190 mg/l) for discharges to the creek until December 7, 2001. A chloride TMDL for the creek is tentatively scheduled to go before the Board in early 2002.

WETLANDS PROTECTION AND MANAGEMENT

The <u>Southern California Wetlands Recovery Project</u> considers the lower Conejo Creek acquisition a high priority project for funding. The Habitat Subcommittee of the Calleguas Creek Watershed Plan Committee has also approved the acquisition as a priority. Funding for the Grimes Canyon Stream Restoration Project was approved by the Coastal Conservancy in June 2001.

A wetlands restoration plan for the watershed has been prepared (with Coastal Conservancy and USEPA funding) by a local consultant through the Habitat Subcommittee. This document is available in the Internet at the <u>Calleguas Creek Watershed Management Plan</u> website. The next step in the process, completion of a Wetlands Restoration Feasibility Study, has just begun.

<u>The Santa Monica Mountains Conservancy</u> is a state agency created by the Legislature in 1979 charged with primary responsibility for acquiring property with statewide and regional significance, and making those properties accessible to the general public. The Conservancy manages parkland in the Santa Monica Mountains, Santa Susana Mountains, the Simi Hills, the Santa Clarita Woodlands, the Whittier-Puente Hills, the Sierra Pelona, the Los Angeles River Greenway, the Rio Hondo, the Verdugo Mountains, the Santa Monica Mountains, and the San Rafael Hills. The agency's goals are to: 1) implement the Santa Monica Mountains Comprehensive Plan, 2) implement the Rim of the Valley Trails Corridor Master Plan, 3) implement the Los Angeles County River Master Plan, 4) further cooperation with local governments in the region to secure open space and parkland, and 5) expand education, public access, and resource stewardship components in a manner that best serves the public, protects habitat, and provides recreational opportunities.

DOD SITE CLEANUP PROGRAM

The Regional Board is working with the Department of Toxic Substances Control (DTSC) to investigate soil and groundwater quality. Sites currently under assessment/remediation include Mugu Lagoon, a

former landfill, the Naval Exchange gas station, two Installation Restoration Program (IRP) sites, numerous underground storage tanks, and the former oxidation sewage ponds.

The Navy disposed of inert, contaminated and hazardous wastes to an unlined unpermitted landfill constructed by depositing and compacting wastes into Calleguas Creek. An erosion berm was installed as an interim remedial measure to prevent further erosion of the former landfill by storm water flowing through the creek during storm events. Long-term groundwater monitoring will be required for this site. Sediments and surface water at IRP Site 5 are contaminated with chrome. An initial emergency removal action (sediment excavation) failed to adequately remediate all impacted sediments and additional sediment remediation and surface water monitoring is ongoing.

Soil and groundwater at IRP Site 24 is contaminated with chlorinated solvents. Groundwater is being treated by implementation of a new biodegradation technology. It is not yet determined to what extent groundwater remediation or monitoring will be required to restore this site.

It is anticipated the Navy will implement a base-wide groundwater/surface water investigation to evaluate the overall groundwater and surface water quality, evaluate the interactions of surface water and groundwater, and determine the cumulative risk of multiple groundwater-surface water contamination sites on the overall water quality of the area and the risk to human health and the environment.

Prior to 1979, the Navy was allowed to discharge partially treated wastewater to surface water oxidation ponds that were constructed in the Calleguas Creek tidal prism. The ponds were unlined and allowed to percolate unevaporated water to the underlying groundwater, which is located about four feet below grade. The Regional Board rescinded the Navy's discharge permit in 1979 and required the Navy to pump all wastewater to the Oxnard POTW. However, periodic unpermitted discharges of wastewater continued to the ponds during planned repairs of the wastewater discharge line and wastewater overflow conditions, which occurred during heavy rains.

To prevent additional wastewater discharges to the ponds, the Regional Board issued a Cleanup and Abatement Order to the Navy in 1998 directing the Navy to cease all unpermitted discharges, construct a lined emergency wastewater retention basin, upgrade the wastewater discharge line, and remove the sludge that has accumulated in the ponds.

Current funding for the investigation and remediation of contaminated solids, surface water and groundwater at the base is through the DoD/CalEPA funding agreement; however, this funding is not satisfactory for the investigation or control of contaminants from upstream sources for the protection of Mugu Lagoon and continued funding cuts have had significant impacts on the level of oversight by Regional Board staff on these areas.

<u>Near-term Activities</u>

Specific resource needs are described in the Region-wide Section of this document.

NPDES Permits in the watershed will come up for renewal in FY 2003/04. In the meantime, core regulatory activities will focus on permit compliance, monitoring report review, and enforcement as needed. In addition, integration of stormwater and nonpoint source issues will continue. Members of the watershed team will be involved with periodic updates of the State of the Watershed Report.

Additionally, there will be on-going interaction with stakeholders and followup on goals established during the permit renewal phase. Pending results from the discharger pollutant characterization study, a decision on waste load and load allocations will be pursued.

A review of resources for core regulatory activities against cost factors has determined that our region is seriously underfunded for our baseline program. We will be seeking more funding for our core program activities.

We shall have made significant progress later in this watershed's first cycle, toward identifying and assessing problems (through the characterization study) and involving stakeholders. At that point we (and the stakeholders) may also enough information to get a headstart on establishing load allocations for certain pollutants of concern.

Additional monitoring and assessment tasks include continued involvement in updates to the baseline State of the Watershed Report, focusing on filling data gaps and evaluating cumulative impacts as monitoring data become available from dischargers, evaluating the results of the Characterization Study, Regional Board ambient monitoring, follow-up on pollutants identified through toxicity identification evaluations, implement TMDLs to actually begin to solve problems found through monitoring, and implementing the municipal storm water program.

Our efforts to involve stakeholders shall also include exploration of funding options (especially for implementation of nonpoint source measures) and continuation of other outreach activities, such as speeches, meetings, and participation in environmental events. We shall continue our involvement in the watershed group's efforts to develop and implement a watershed management plan.

Additionally, we need to outreach more with the agricultural community. We are also proposing increased efforts in oversight and management of ground water resources. However, staff involvement in voluntary resolution of nonpoint source problems (Tier I) requires more resources than a regulatorybased approach. Tier II (regulatory encouragement) activities over the long-term include tracking nonpoint source inputs by supplemental databases such as DPR and the Department of Food and Agriculture (DFA), as well as increased sampling of the receiving water for contaminants of concern and toxicity. Tier III (effluent limitations) activities over the long-term include sampling, inspecting, and permitting priority contributors of contaminants of concern in watersheds not fully implementing a stakeholder-driven watershed approach. Staff are currently working on an agricultural policy for the board.

We will maintain involvement with stakeholder activities and pursue funding options, especially those involving implementation of nonpoint source measures (coordinate Small Community Grant, State Revolving Fund, 205(j), and 319(h) activities) as well as other outreach activities such as speeches, meetings, and participation in environmental events. As resources permit, we will also work with stakeholders to implement provisions of the Coastal Zone Act Reauthorization Amendments.

Potential Mid- to Long-term Activities

In the long-term, activities will include continued participation in both internal and external watershed planning efforts and further implementation of watershed-specific solutions. Several Basin Planning

issues will be addressed through the Characterization Study and watershed planning efforts. More resources are needed for these activities in 2000/01 and beyond.

Other mid- to long-term issues include:

- Beneficial uses: Studies to evaluate beneficial use issues.
- Site specific objectives: Review studies conducted by dischargers or other watershed interests.
- Land use planning: Integrate water supply and quality issues with local land use planning and management.
- Groundwater: Integrate inter-related ground and surface waters--optimizing protection for both.
- Flood control: Institute better coordination of multi-agency reviews of environmental impacts for flood control and development projects, including the consideration of regional mitigation programs. Optimize the use of environmentally-friendly flood control facilities.
- Implementation of watershed-wide biological monitoring is a long-term goal for all of our watersheds.

Review and comment on watershed issues in CEQA documents (for the highest priority projects) will also continue; however, this is currently an unfunded program.

Under the BPTCP, we estimated that about 20% of the Western Arm and 10% of the Eastern Arm of Mugu Lagoon contain contaminated sediments (about 725,000 cubic yards). We estimate that about 3 miles of Calleguas Creek contains 50,000 to 100,000 cubic yards of contaminated sediments. We want to work with local groups to develop remediation plans. Due to sensitive nature of Mugu Lagoon, we would suggest no action or in-situ treatment, rather than dredging, as remediation options. Treatment is expensive (probably would exceed \$100 per cubic yard). Dredging could be used to remediate Calleguas Creek, although finding a suitable disposal site could be difficult; it would cost \$1 to 5 million.

Section 3. Regionwide Activities

There are many activities conducted at the Regional Board which do not apply to a specific watershed; instead they represent ongoing regionwide strategies and policies, or programs which are not directly linked to the rotating watershed cycle. Also, statutory, regulatory, or funding requirements may dictate completion of some activities at odd intervals throughout the five-year watershed cycle (such as increased emphasis on pretreatment inspections). We expect that some of these activities, which include triennial reviews, water quality assessment (305(b)) reports, updating lists of impaired waterbodies (e.g. the federal 303(d) list), can be negotiated into a watershed. See Table 2 below for more examples of watershed versus non-watershed related activities.

Watershed Tasks	Non-Watershed Tasks	
Renew permits	Issue new permits	
	Develop new general permits	
Integrate municipal storm water program	Issue individual industrial and storm water permits	
Conduct inspections for watershed permits	Conduct inspections on new permits	
Enforcement (in-cycle compliance)	Enforcement (spills, out of cycle compliance)	
Implement NPS controls	Develop regional strategies to address NPS problems	
TMDL/WLAs		
Develop, coordinate and implement watershed	Coordinate monitoring on a regional scale	
monitoring		
Water Quality Assessments (State of the Watershed	Biennial 305(b) Reports to USEPA	
Reports, partial updates to 305(b) by watershed)		
Develop watershed policies	Develop regional policies	
Watershed-specific Basin Plan Updates	Regional Basin Plan Updates, Triennial Reviews	
Data management (input and use by watershed)	Regional Database management	
GIS (input of watershed-specific layers and information)	GIS (development and input of regional layers and	
	Maintenance of system)	
Watershed-specific outreach/education	General outreach education	
Incorporation of CEQA and 401 Decisions into watershed	Timely review of CEQA documents, 401 certifications	
planning (as groups are formed, and as timing permits)	per statutory deadlines	

Table 2. Example Work Activities and Their Fit (or not) Into Watershed

And, while the Watershed Management Initiative strives to integrate and coordinate the various Regional and State Board programs and address the highest priority funding needs for those programs, there is also need to respond to and accommodate priorities established by the individual Regional and State Boards' members, priorities established prior to the WMI which run on their own timelines, or other new mandates which may affect the way the WMI is implemented in a Region. It is important to re-state here that the WMI is not a new program but rather a way to describe our approach to integrating existing and newly evolving programs and mandates. The following describes our overall approach to implementing a number of programs (some statewide mandates) and other Board priorities.

Core Regulatory

During FY02/03, we shall be carrying out regularly scheduled permit renewals in the Dominguez Channel WMA. The other activities we will be conducting for this one year are on a regionwide rather than watershed scale due to a number of factors.

One activity involves renewing both officially and unofficially backlogged permits. Many backlogs were created unofficially through utilizing our original seven- rather than five-year cycle for permit renewals. These should decrease greatly as we phase into a five-year cycle but, in the meantime, there will likely continue to be some backlog for FY02/03. We also plan to renew our general permits (see below) to incorporate Basin Plan amendments and fine-tune other requirements.

Another activity which has taken up considerable time, and contributed to backlogged permits, is responding to appeals and lawsuits. At issue for a number of permits is a lack of regional nutrient objectives which has translated into a lack of permit limitations and subsequent petitions and/or lawsuits. Ideally, TMDLs would be adopted in the year proceeding permit renewals for a particular watershed. Permit limitations could then be based on allocations from the TMDLs. Also ideally, we would have state-adopted water quality objectives (or an implementation plan for federal numbers) or ecologically-relevant regional objectives for parameters such as nitrogen and phosphorus to use for development of permit limitations. These "official" numbers will likely be available in the near future but, in the meantime, we continue to experience challenges to our permit limitations (or lack thereof).

One of the final tasks of the Bay Protection and Toxic Cleanup Program was adoption of a statewide Consolidated Plan for cleanup of toxic hot spots. Water Code Section 13395 states that the Regional Board is required to reevaluate WDRs including (1) an assessment of the WDRs that may influence the creation or further pollution of the known toxic hot spot; (2) an assessment of which WDRs need to be modified to improve environmental conditions at the known toxic hot spot; and (3) a schedule for completion of any WDR modifications deemed appropriate. We have not identified any existing WDRs which should be modified due to toxic hot spot designations. However, as we renew, modify or issue new WDRs, we should include a finding that the discharge may contribute to the pollution present at the toxic hot spot.

Core Regulatory – Region 4 General Permits

There are many dischargers in this Region covered by general permits for discharges to surface water through a letter issued by the Executive Officer. This activity occurs as often outside as within the watershed cycle. 40 CFR §122.28 provides for issuance of general permits to regulate a category of point sources if the sources:

- a) Involve the same or substantially similar types of operations;
- b) Discharge the same type of waste;
- c) Require the same type of effluent limitations or operating conditions;
- d) Require similar monitoring; and
- e) Are more appropriately regulated under a general permit rather than individual permits.

3-2

General permits currently in effect include:

- NPDES Permit No. CAG914001 for discharges of volatile organic compound contaminated groundwater to surface waters (threat/complexity rating 2B)
- NPDES Permit No. CAG994002 for discharges of treated groundwater from construction and project dewatering to surface waters (threat/complexity rating 3B)
- NPDES Permit No. CAG994001 for groundwater discharges from construction and project dewatering to surface waters (threat/complexity rating 3C)
- NPDES Permit No. CAG674001 for discharges of hydrostatic test water to surface waters (threat/complexity rating 3C)
- NPDES Permit No. CAG834001 for treated groundwater and other wastewaters from investigation and/or cleanup of petroleum fuel pollution to surface waters (threat/complexity rating 2B)
- NPDES Permit No. CAG994003 for discharges of nonprocess wastewaters not requiring treatment systems to surface waters (threat/complexity rating 3C)

As a point of comparison, the highest threat/complexity rating is 1A and the lowest 3C.

Core Regulatory - State Board General Permit

In 2001, State Board adopted a general NPDES permit (NPDES Permit No. CAG990003) for discharges of aquatic pesticides. The permit covers the uses of properly registered and applied aquatic pesticides; it does not cover indirect or nonpoint source discharges from agricultural or other applications of pesticides to land that may be conveyed in storm water or irrigation runoff. It also does not cover applications of pesticides that are not registered for use on aquatic sites.

Although Notices of Intent (NOIs) to be covered under this general permit will be handled by State Board, the Regional Board is responsible for approving monitoring plans, reviewing monitoring reports, conducting compliance inspections, and conducting any appropriate enforcement actions. These are currently unfunded activities and will need approximately 0.3 PYs to implement fully.

Core Regulatory – Storm Water

Storm water activities include those involving the three municipal permits in the Region, facilities regulated under the State's general industrial permit, and construction sites regulated under the State's general construction permit.

Municipal permits

Municipal storm water regulations at 40CFR 122.26 require that pollutants in storm water discharges be reduced to the maximum extent practicable (MEP). The definition of MEP has generally been applied to mean implementation of controls to reduce the discharge of pollutants to the maximum extent practicable using appropriate management practices, control techniques and system, design and engineering methods.

Municipalities are required to implement or require the implementation of the most effective combination of BMPs for storm water/urban runoff pollution control.

Municipal permits currently in effect include:

- NPDES Permit No. CAS004003 adopted in 1999 this is the permit for municipal storm water and urban runoff discharges within the city of Long Beach
- NPDES Permit No. CAS004002 adopted in 2000 this is the permit for municipal storm water and urban runoff discharges within the Ventura County Flood Control District, County of Ventura, and cities of Ventura County
- NPDES Permit No. CAS004001 revised in 2001 this is the permit for municipal storm water and urban runoff discharges within the county of Los Angeles

An important part of the municipal permits (Los Angeles County and City of Long Beach) are the Standard Urban Storm Water Mitigation Plans (SUSMPs) and numerical design standards for Best Management Practices (BMPs) which were adopted on March 8, 2000 and implemented by municipalities beginning in February 2001. The SUSMPs are designed to ensure that storm water pollution is addressed in one of the most effective ways possible, i.e., by incorporating BMPs in the design phase of new development and redevelopment. It provides for numerical design standards to ensure that storm water runoff is managed for water quality and quantity concerns. The purpose of the SUSMP requirements is to minimize, to the maximum extent practicable, the discharge of pollutants of concern from new development and redevelopment.

The numerical design standard is that post-construction treatment BMPs be designed to mitigate (infiltrate or treat) storm water runoff from the first ³/₄ inch of rainfall, prior to its discharge to a storm water conveyance system. Other standards also apply; additional information on the SUSMP may be found on the Regional Board Storm Water website at http://www.swrcb.ca.gov/rwqcb4/html/news/susmp/susmp details.html.

Retail gasoline outlets (RGOs) were given a categorical exemption by State Board to the SUSMP requirements, partly because the threshold to mitigate developed by the Regional Board which was based on size and RGOs were deemed too small. During the renewal process of the Los Angeles County municipal storm water permit, storm water staff conducted research and developed a proposed threshold for the implementation of design criteria for BMPs at RGOs. The threshold and its technical explanation is described in a technical paper called *Retail Gasoline Outlets: New Development Design Standards for Mitigation of Storm Water Impacts* (06-01). This paper can be found on the Regional Board Storm Water website at http://www.swrcb.ca.gov/rwqcb4/html/programs/Stormwater/stormwater.html. The proposed threshold for RGOs was included in the amendments to the SUSMP requirements as described in the permit that was adopted on December 13, 2001.

The Ventura County Municipal Storm Water Permit co-permittees are required to implement similar requirements under the Ventura Countywide Stormwater Quality Urban Impact Mitigation Plan (SQUIMP). The SQUIMP similarly addresses conditions and requirements for new development and significant redevelopment, but does not include numerical design standards for RGOs.

Effective implementation of the SUSMP would be aided by 1 PY for review of city approvals of project, and for workshops and other outreach to municipalities.

Monitoring has indicated that mass emissions of pollutants to the ocean are significant from the urban watersheds such as the Los Angeles River, Ballona Creek, and Coyote Creek. Studies have found chemical concentrations of pollutants that exceed state and federal water quality criteria in storm drains flowing to the ocean and that beach water quality standards for bacteria indicators (Assembly Bill 411) are often exceeded. The presence of these high levels of bacteria indicate the existence of other pathogenic microorganisms that pose a health risk to humans. A 1996 epidemiological study, conducted by USC under the direction of the Santa Monica Bay Restoration Project, confirmed that swimming in water with significant concentrations of bacteria indicators increases the potential for contracting illnesses, such as stomach flu, ear infection, upper respiratory infection or major skin rash.

Industrial permit

The 1987 amendments to the Clean Water Act established a framework for regulating municipal and industrial storm water discharges under the NPDES Program. In 1990, the USEPA published final regulations that established application requirements for storm water permits. The regulations require that storm water associated with industrial activity that discharges either directly to surface waters or indirectly through municipal storm drains must be regulated by an NPDES permit.

State Board adopted the Industrial Activities Storm Water General Permit in 1997. The permit requires facility operators to (1) eliminate unauthorized nonstorm water discharges, (2) develop and implement a Storm Water Pollution Prevention Plan (SWPPP), and (3) perform monitoring of storm water discharges and authorized nonstorm water discharges. Facilities that discharge storm water associated with industrial activity requiring a General Permit are listed by category in the Code of Federal Regulations. These categories include manufacturing, mining/oil, recycling, steam electric generating, and light industry, among others. There are approximately 2,600 facilities in this Region covered by the general industrial permit. Most of these sites are in the Los Angeles River Watershed with the San Gabriel River Watershed and the Domiguez Channel and LA/LB Harbor WMA also containing a considerable number. Five to ten additional PYs would be needed to fully address all aspects of industrial storm water permitting including compliance inspections of all facilities once every five years, review of SWPPPs, and followup work.

Construction permit

In 1990, USEPA published final regulations that establish storm water permit application requirements for specified categories of industries. The regulations provide that discharges of storm water to waters of the United States from construction projects that encompass five or more acres of soil disturbance are effectively prohibited unless the discharge is in compliance with an NPDES permit.

State Board adopted a general permit for storm water discharges associated with construction activity in 1999 (State Board order No. 99-08-DWQ). It contains narrative effluent limitations and requirements to implement appropriate Best Management Practices (BMPs) which emphasize source controls.

Elimination or reduction of nonstorm water discharges is a major goal of the general permit. It prohibits the discharge of materials other than storm water and authorized nonstorm water discharges. It also requires development of a Storm Water Pollution Prevention Plan (SWPPP) and monitoring program.

3-5

There is a total of 948 sites covered under the construction storm water permit as of November 2000. The majority of sites are in Ventura and western Los Angeles Counties with 310 in the Santa Clara River Watershed and 100 in the Calleguas Creek Watershed. There are a total of 307 residential sites of 10 acres or more in the Region compared to 112 sites of less than 10 acres. There are a total of 142 commercial sites of 10 acres or more while there are 104 sites of less than 10 acres.

The Construction General Permit was modified in 2001 by State Board Resolution No. 2001-046. The modifications require that a sampling and analysis strategy and sampling schedule for discharges from construction activity be developed and included in projects' Storm Water Pollution Prevention Plans. More information about the sampling requirement can be found in the *Construction Storm Water Sampling and Analysis Guidance Document*, developed by the California Stormwater Quality Task Force. This document can be downloaded from the Regional Board Storm Water website at http://www.swrcb.ca.gov/rwqcb4/html/programs/Stormwater/stormwater.html.

Monitoring and Assessment

California Water Code Section 13192 required the SWRCB to assess and report on the State monitoring programs and to prepare a proposal for a comprehensive surface water quality monitoring program. As currently envisioned, the Surface Water Ambient Monitoring Program (SWAMP) will be implemented using a scientifically sound monitoring design with meaningful indicators of the environment and the results will be readily available to the public. Ambient monitoring serves as a measure of the overall quality of water resources and the overall effectiveness of Regional Boards prevention, regulatory, and remedial actions.

The SWAMP is intended to meet four goals:

- 1) Identify specific problems preventing the SWRCB, RWQCBs, and the public from realizing beneficial uses in targeted watersheds.
- 2) Create an ambient monitoring program that addresses all hydrologic units of the State using consistent and objective monitoring, sampling and analysis methods; consistent data quality assurance protocols; and centralized data management.
- 3) Document ambient water quality conditions in potentially clean and polluted areas.
- 4) Provide the data to evaluate the effectiveness of water quality regulatory programs in protecting beneficial uses of waters of the State.

Eventually, each of the SWRCB and RWQCBs existing monitoring programs (e.g., the State Mussel Watch Program, Toxic Substances Monitoring Program, Coastal Fish Contamination Program, and toxicity studies) will be incorporated into SWAMP to ensure a coordinated approach without duplication.

Two general approaches are outlined in the current proposal for implementing SWAMP. One focuses on identifying specific problems in targeted watersheds (directed monitoring) through sampling in areas suspected to be contaminated or sampling to evaluate the status of the most sensitive beneficial use (e.g., sample frequently-consumed fish). The overall goal is to establish site-specific information in sites known or suspected to have water quality problems. Collecting information on locations which may need listing or delisting of waters under CWA Section 303(d) is a focus. The other approach involves

documenting ambient water quality conditions in potentially clean and polluted areas (ambient monitoring). The overall goals is to develop a Statewide picture of the status and trends of the quality of California's water resources. It is intended that this portion of SWAMP will be implemented in each hydrologic unit of the State at least one time every five years. This portion of SWAMP is focused on collecting information on waters for which the State presently has little information and to determine the effects of diffuse sources of pollution.

Our general approach to implementing the SWAMP will be to sample following the rotating watershed cycle. For example, in FY02-03 we would focus sampling in the Santa Monica Bay WMA which is targeted under the WMI that year. That way, each hydrologic unit in the Region would be sampled every five years. Possible exceptions to this approach include investigating reference sites in non-targeted as well as targeted watersheds and conducting followup work at problem sites.

We will generally utilize a stratified random approach to select sample sites (stratified to include areas around major confluences) except for our investigation into eutrophication which would utilize a uniform sampling approach and our followup work at previously identified problem sites. Depending on the number of samples deemed necessary (by the scientific review panel) in each stratum to give reliable results (and the associated costs), a more uniform sampling approach may be utilized instead, such as uniform sampling or sampling at confluences.

There will likely be considerably less than the current approximately \$330,000 available in FY02/03 for sampling and analysis due to recent budget cuts. The majority (~60%) of those resources are anticipated to be dedicated toward biological monitoring as opposed to chemical analyses. Biological monitoring may include freshwater toxicity tests, habitat assessments, analysis of benthic invertebrates, fish bioassessments, or sediment toxicity tests. Much of this work will be conducted through a master contract with the Department of Fish & Game.

Basin Planning

Water Quality Legislation

The Porter-Cologne Water Quality Control Act (California Water Code) was enacted by the State in 1969 and became effective January 1, 1970. This legislation authorizes the State Board to adopt, review, and revise policies for all waters of the state and directs the Regional Boards to develop regional Basin Plans.

The Clean Water Act (CWA), enacted by the federal government in 1972, was designed to restore and maintain the chemical, physical, and biological integrity of the Nation's waters. One of the national goals states that wherever attainable, water quality should provide for the protection and propagation of fish, shellfish, and wildlife, and provide for recreation in and on the water (i.e., fishable, swimmable). The CWA directs states to establish water quality standards for all "waters of the United States" and review and update such standards on a triennial basis.

The USEPA has delegated responsibility for implementation of portions of the CWA to the State and Regional Boards, including water quality planning and control programs such as the National Pollutant Discharge Elimination System (NPDES).

Besides state and federal laws, several court decisions provide guidance for basin planning. One decision reaffirmed the public trust doctrine, holding that the public trust is "an affirmation of the duty of the state to protect the people's common heritage in streams, lakes, marshlands, and tidelands, surrendering that right of protection only in rare cases when the abandonment of that right is consistent with the purposes of the trust." Public trust encompasses uses of water for commerce, navigation, fisheries, and recreation.

Basin Plans

Regional Board Basin Plans are designed to preserve and enhance water quality and protect the beneficial uses of all regional waters by providing consistent long-term standards and program guidance for the Region. Specifically, Basin Plans (i) designate beneficial uses for surface and ground waters, (ii) set narrative and numerical objectives that must be attained or maintained to protect the designated beneficial uses and conform to the state's antidegradation policy, and (iii) describe implementation programs to protect all waters in the Region. In addition, Basin Plan incorporate (by reference) all applicable State and Regional Board plans and policies and other pertinent water quality policies and regulations.

As part of the State's Continuing Planning Process, components of Basin Plans are reviewed as new data and information become available or as specific needs arise. Comprehensive updates of Basin Plans occur in response to state and federal legislative requirements and as funding becomes available. State Board and other governmental entities' (federal, state and local) plans, that can affect water quality, are incorporated into the planning process. Following adoption by Regional Boards, the Basin Plans and subsequent amendments are subject to approval by the State Board, the State Office of Administrative Law (OAL), and the United States Environmental Protection Agency (USEPA).

Recent Basin Plan Amendments

Basin Plan amendments will be completed periodically as new standards, policies, and other information are developed. TMDLs will also be adopted as Basin Plan amendments. This will generate a significant workload for Standards/TMDL staff over the next 13 years. We also anticipate that watershed efforts utilized, in part, to accomplish TMDLs will identify other possibilities for Basin Plan studies and amendments (e.g., new or revised standards, new policies).

The first TMDL was adopted by the Regional Board in 1999 (amended in 2000) to reduce trash on the East Fork of the San Gabriel River. This Basin Plan amendment has since been approved by the State Board, OAL and USEPA.

A Basin Plan amendment updating municipal and domestic water supply designations was brought to the Board for consideration in late 1998. In November 1998, the Regional Board voted to amend the Water Quality Control Plan for the Los Angeles Region (Basin Plan), by adopting a resolution to "Incorporate Changes in Beneficial Use Designations for Selected Waters." This amendment removed the beneficial use designation for "Municipal and Domestic Supply" (MUN) from eight surface waters and two ground water areas along the coast. The State Board voted to approve this amendment at the February 1999 Board hearing, however, in July 1999, the State Office of Administrative Law (OAL) issued a Notification of Disapproval due to a number of details including our responses to comments. The

Regional Board resubmitted groundwater portion of the amendment, which was approved by OAL in 2000.

In 1990, the Regional Board adopted Resolution No. 90-004 (Drought Policy) which had a term of three years and provided interim relief to dischargers who experienced difficulty meeting chloride objectives because of a state-wide drought. The policy adjusted effluent limits to the lesser of 1) 250 mg/l or 2) the chloride concentration in the water supply plus 85 mg/l. In 1995, the Regional Board extended the interim limits for three years and directed staff to develop a long-term solution to deal with the impact of changing water supply, especially during droughts. In 1997, the Regional Board adopted Resolution No. 97-002 (Chloride Policy) which amended the Basin Plan by setting the chloride objective at 190 mg/l except in the Calleguas Creek and Santa Clara River Watersheds where, due to the great concern for protection of agriculture, staff were directed to determine the chloride concentrations sufficient to protect agricultural beneficial uses. The Chloride Policy has since been approved by the State Board and Office of Administrative Law (OAL).

Water Quality Objectives

The CWA (§303) requires states to develop water quality standards for all waters and to submit to the USEPA for approval all new or revised water quality standards are established for inland surface and ocean waters. Water quality standards consist of a combination of beneficial uses and water quality objectives, as well as an antidegradation policy. Water quality objectives may be expressed as either numeric limits or a narrative statement.

In addition to the federal mandate, the California Water Code (§13241) specifies that each Regional Board shall establish water quality objectives. The Water Code defines water quality objectives as "the allowable limits or levels of water quality constituents or characteristics which are established for the reasonable protection of beneficial uses of water or the prevention of nuisance within a specific area." Thus, water quality objectives are intended (i) to protect the public health and welfare and (ii) to maintain or enhance water quality in relation to the designated existing and potential beneficial uses of the water. Water quality objectives are achieved through Waste Discharge Requirements and other programs. These objectives, when compared with future water quality data, also provide the basis for identifying trends toward degradation or enhancement of regional waters.

Triennial Review Process

The California Water Code, (§13240), directs the State and Regional Boards to periodically review and update Basin Plans. Furthermore, the CWA (§303 [c]) directs states to review water quality standards every three years (triennial review) and, as appropriate, modify and adopt new standards.

In the Triennial Review Process, basin planning issues are formally identified and ranked during the public hearing process. These and other modifications to the Basin Plan are implemented through Basin Plan amendments as described below. In addition, the Regional Board can amend the Basin Plan as needed. Such amendments need not coincide with the Triennial Review Process.

The results of the 2001 triennial review are included in the <u>Appendix</u>. The major regionwide basin planning priorities identified for the next three years that can be accomplished if existing funding levels are maintained include: adoption of TMDLs as Basin Plan amendments, an update of the ammonia

objective, an update of the REC1 bacteria objective (this undergoing State Board review), evaluation of proposals to change beneficial uses and change as deemed justified, review and revision of the chlorine residual objective, changes regarding application of effluent limits when MUN is potential, and an evaluation of regulatory alternatives to de-designating waters listed as with MUN as a potential use. Many of these issues have been raised due to EPA recommendations, new legislation and court orders.

Another issue, driven by recent legislation, involves the Regional Board waiver policy. Regional Boards may issue both categorical and individual waivers. In the case of categorical waivers, the Regional Board must approve and issue categorical waiver criteria either through adopting a specific resolution or Basin Plan amendment. Once a categorical waiver is approved by the Regional Board, Regional Board staff may be delegated the responsibility to review and approve categorical waivers. Four categorical waivers have been approved in the Region, as set forth in Resolution No. 53-5 (adopted in 1953). These are: septic tanks, swimming pool discharges, on-site drilling mud discharges from single oil wells, and discharges from private impoundments or lakes. Individual waivers are typically for construction or development projects that are short-term or one-time events.

Section 13269, Paragraph (a), of the Water Code states that certain Water Code provisions "may be waived" by a Regional Board for a specific discharge or a specific type of discharge "if the waiver is not against the public interest." However, recent legislation (Senate Bill 390, amending Section 13269) requires that all waivers or waiver categories be evaluated and renewed every 5 years. Initially, Regional Boards must evaluate and renew all waivers and waiver categories by January 1, 2003, otherwise they will automatically terminate. After this initial evaluation and renewal, Regional Boards must conduct on-going compliance monitoring and renew, every 5 years, all waivers and waiver categories. The evaluation of waivers requires an initial review of all waivers and waiver categories, as well as validation of the adequacy of waiver conditions through field sampling at a representative number of discharges granted waivers. Depending on the data generated from this exercise, the Regional Board may decide to renew the waiver category (based on the adequacy of waiver conditions and their observance), amend the conditions (based on their inadequacy as documented through field tests), or allow the waiver category to automatically terminate on 1/1/2003 (based on the documented impact on water quality). If the last option is chosen, the Regional Board will then have to determine how those discharges should be regulated—either through general WDRs or individual WDRs.

Completion of the remaining high priority items over the next three years would require an estimated 10.3 PYs of basin planning resources as well as 4.5 PYs from other programs.

Task	Product	Near-term (H,M, or L priority)	Long-term (H,M, or L priority)	PYs	Contract (\$)
Implement triennial review tasks	Various	Н	М	10.3	
Amend Basin Plan for adopted TMDLs	Updated Basin Plan	Н	Н	0.5/TMDL	
Address waiver policy	Updated waiver policy		Н	1.0	
Update Basin Plan maps, including reach boundaries	Updated graphics in Basin Plan		М	1.0	
Prepare web-based version of Basin Plan	Interactive web version		M	0.25	
Review of CEQA documents	Comments to lead agencies during project planning and development	Н		1.0	
Preparation of CEQA documents (as needed)	CEQA documents		M	0.2	

Proposed (Needed) Near-term (FY 2002/03) and Long-term (beyond FY 2003/04) Resource Allocation for Standards and Planning Activities

We will remain committed to involvement with the 205(j) grant program for planning and assessment activities. <u>Table 3</u> lists our priority projects for all available funding programs

Funding Priority Projects From Grant Programs

Table 3 below lists activities or projects which we, and many of our stakeholders, see as priorities for improvement of water quality and beneficial uses. Funding is available from a large variety of state and federal agencies and these should be utilized as fully as possible. A search engine (under the California Resource Agency) is also hyperlinked.

	в		-						B				X		Methoda -		and sealing the second s							x	x		X			x	x		Implement measures to minimize impacts to aquatic and riparian habitats from flooding
						в		V	B				行るたい												1.444.44		x			x	x		Manage horse corral Tunoff
									V					になっていた。											Second Second	1.1.1	X			x	x		BMPs runoff reduction Implement urban
								V	v				10000				- (14 an 14)								and the second					x	x		Implement trash
в													などうないかいたち												States and the states of the s		33			x	x		Implement nonpoint pollution control strategies
_			r	.	-				_	. r				Fr. 10															Á	ualit	3 19M		qml\29MB inomologia
Region-wide	Los Cerritos/Alamitos Bay	Dominguez Ch/Harbors	Misc. Ventura Coastal		Calleguas Creek	iver	Santa Monica Bay	Los Angeles River	San Gabriel River		Other potential sources	Coastal Resources Grant Program		A Committe Land Bast Craste	Department of Fishland Game Fisheries Restoration Grants	Natural Heritage Tax Credit Program	Proposition 12 (Riparian Habitat)	CA Wildlife Conservation Board	State Coastal Conservancy	Habitat Conservation Fund	Department of Parks and Recreation Proposition 12 (Riparian/Riverine)		Proposition 13 (Groundwater	Proposition 13 (Urban Streams)	Proposition 13 (Flood Protection)	Department of Water Resources	Supplem	<u>A vection 200(1) Fianning</u> Régional Boards	n 13 (Water R	Proposition 13 (Water Quality)	CWA Section 319(h) Nonpoint Source	Vater Resources Control Board	Project Type and Description
			spai	ersh	16W	4													202	JUD	Z gnibni	iA lai	ານວາດ	24								le 3.	dsT

Under "Watersheds" C=highly ranked projected; B=higher ranked projects; A=highest ranked projects These are potential sources of funding only; contact the funding agency for confirmation of eligibility

t. de

NA REAL

X

X

х

X X To Thomas and X X X

youni

Manage nursery

flourn noitsgimi

Manage golf course

corrective measures

implement sepuc

(control measures)

SHI G

7.27

ALC: N

Х Х

х

Х Х

X

推拔

調整

設備

*

¥

¥

¥

Э

A

4

10.00

										Pot	enti	<u>al Fi</u>	ındiı	ng S	Sour	ces																Wat	terst	<u>ieds</u>			
Project Type and Description	State Water Resources Control	CWA Section 319(h) Nonpoint Source	Proposition 13 (Water Quality)	Proposition 13 (Water Recycling)	CWA Section 205(j) Planning	and the second bards	<u>Supplemental Env. Projects</u>	Department of Water Resources	Proposition 13 (Flood Protection)	Proposition 13 (Urban Streams)	Proposition 13 (Groundwater Recharge)	Proposition 13 (Water Conservation)	Department of Parks and Recreation	Proposition 12 (Riparian/Riverine)	Habitat Conservation Fund	State Coastal Conservancy	So. Calif.	CA)Wildlife Conservation Board	Proposition 12 (Riparian Habitat)	Natural Heritage Tax Credit Program	Department of Fish and Game	Fisheries Restoration Grants		Community-based Rest. Grants	California Resources Agency	Coastal Resources Grant Program	Other potential sources	San Gabriel River	Los Angeles River	Santa Monica Bay	Ventura River	Calleguas Creek	Santa Clara River	Misc. Ventura Coastal	Dominguez Ch/Harbors	Los Cerritos/Alamitos Bay	Region-wide
Implement management measures to reduce NPS pollution in marinas		x	x		A SALE DATION THE PARTY OF A																11414													A			
Reroute Arrundell Barranca		X	x		4												1100												Ţ					C			
Implement erosion control BMPs (natural/non-structural e.g. buffer zones) to reduce erosion while increasing wildlife habitat		X	X						X	X							X					n a mana kana manana a fana di salamin nama min da Salamin da sa		x							A	С	В				•
Implement agricultura nutrient management BMPs	1	x	X																				E CARGO									В	A				
Mitigate beach erosion		x												1000000			X		1000					x		X			T				A				
TMDL Implementation		x	x				-							ALC: NO.			1000		210,000										T		A						
Implement mitigation measures for floodplain development		X							x	x						AND THE APPLICATION OF	and the second second second	and the second				- Source and the second se		x									A				

Under "Watersheds" C=highly ranked projected; B=higher ranked projects; A=highest ranked projects These are potential sources of funding only; contact the funding agency for confirmation of eligibility

٠

.

									Pot	t <u>entia</u>	al Fi	indir	ig S	ourc	es									•						<u>Wa</u>	ters	heds	5		
Project Type and Description	State Water Resources Control	CWA Section 319(h) Nonpoint Source	Proposition 13 (Water O	Pro	CWA Section 205(j) Planning Regional Boards	Supplemental Env. Projects	Department of Water Resources	Proposition 13 (Flood Protection)	Proposition 13 (Urban Streams)	Proposition 13 (Groundwater Recharge)	Proposition 13 (Water Conservation)	Department of Parks and Recreation	Proposition 12 (Riparian/Riverine)	Habitat Conservation Fund	State Coastal Conservancy	So. Calif. Wetlands Recovery Project	CA Wildlife Conservation Board	Proposition 12 (Riparian Habitat)	Natural Heritage Tax Credit Program	Department of Fish and Game	Fisheries Restoration Grants	Community-based Kest. Grants	California Resources Agency	Coastal Resources Grant Program	Other potential sources	San Gabriel River	Los Angeles River	Santa Monica Bay	Ventura River	Calleguas Creek	Santa Clara River	Misc. Ventura Coastal	Dominguez Ch/Harbors	Los Cerritos/Alamitos Bay	Region-wide
Habitat Restoration/B Restore pocket wetlands along highly altered waterways/where there were historic wetlands		al Use X	Enh X		ment			x	x				x	x		x		X				x				A	A						A		
General restoration of impaired riparian and aquatic habitats (i.e. Malibu Lagoon, McGrath Lake, Ormond Beach area, Dominguez Ch. soft bottom)		X	x					x	x				x	x		x		X				x		x		A	A	С		С	A	A	В	A	
Restore river channels and habitat following impacts from mining		X	X					X	X				x	x		X		X				x	States -								A				
Enhance/restore steelhead trout habitat Enhance the water's		X X	x x			x		<u>х</u>	x				x	X		x		x			X	x 		x 			A	C	A		A	-	-		Н
beneficial and recreational uses		l			C=hi			edr			· D_	high									kod														

.

Under "Watersheds" C=highly ranked projected; B=higher ranked projects; A=highest ranked projects These are potential sources of funding only; contact the funding agency for confirmation of eligibility

.

<u>.</u>		_							Pot	tenti	<u>al Fi</u>	unding	g So	ourc	<u>es</u>														<u>Wa</u>	tersl	neds	•		
Project Type and Description	State Water Resources Control CWA Section 319(h) Nonpoint	sition 1	Proposition 13 (Water Recycling)	CWA Section 205(j) Planning	Regional Boards		Department of Water Resources	Proposition 13 (Flood Protection)	Proposition 13 (Urban Streams)	Proposition 13 (Groundwater Recharge)	Proposition 13 (Water Conservation)	Department of Parks and Recreation	Proposition 12 (Riparian/Riverine)	Habitat Conservation Fund	State Coastal Conservations	CA Wildlife Conservation Board	Proposition 12 (Riparian Habitat)	Natural Heritage Tax Credit Program	Department of Fish and Game Echories Restoration Grants	FISHELIES ASSIOLATION OLAHIS	Community-based Rest. Grants	Galfornia Resources Agency	Coastal Resources Grant Program	Other potential sources	San Gabriel River	Los Angeles River	Santa Monica Bay	Ventura River	Calleguas Creek	Santa Clara River	Misc. Ventura Coastal	Dominguez Ch/Harbors	Los Cerritos/Alamitos Bay	Region-wide
Assess loadings and i										R			A_	R		1980243		.	1979	<u> </u>		10000	L		L	_	I	L	L.,,	L	L		امى مەلەر مەلەر	
Investigate loading contributions from nurseries				x		x										A CH				ALC: N														A
Investigate loading contributions from golf courses				x		X											Contractor Services			SAA SATISTAS	1. S. A. S.													A
Evaluate impacts of reservoir cleaning on water quality				x																		and the second			A									
Evaluate impacts of reclaimed water on river/groundwater			X	X		x				X	X									S SALAN AND AND AND AND AND AND AND AND AND A					B									
Evaluate impacts of antifouling paint in marinas				X			10000													10012000			x										A	
Evaluate impacts of urban runoff on isolated water bodies				x																		1.1.1											A	
Evaluate impacts of loss of tidal exchange				x														<u> </u>		No. BARD	3					Γ							В	
Evaluate peak storm water runoff discharg control to reduce erosion	1023			X	La Toleta															S. PASSAGA							B							

Under "Watersheds" C=highly ranked projected; B=higher ranked projects; A=highest ranked projects These are potential sources of funding only; contact the funding agency for confirmation of eligibility

(uoisrsV	Icr – December 2001	IDYJ IWM)	Regionwide Activities
----------	---------------------	-----------	-----------------------

						v			
	1						v		
				-					
					<u> </u>		<u>_</u>		
							Э		
							Э		
							v		
Region-wide	Los Cerritos/Alamitos Bay	Dominguez Ch/Harbors	Misc. Ventura Coastal	Santa Clara River	Calleguas Creek	Ventura River	Santa Monica Bay	Los Angeles River	San Gabriel River
			snai	lers!	D AA				

		S	ojeci	id p	ke	ran	lsər	6 <u>i</u> 4=	⊧A ;e	10ect	ıd p	uke	er ra	əybi	4 =8 ;	beto	oje	d pə	unk	ΛļЧ	6i4=	c.	"spe	Lap	ete/	er "N	pun
	x		などの時			11.000 61.000				x												x			:		Investigate eutrophication in the Ventura Lagoon
			A Solution	a a a a a a a a a a a a a a a a a a a		1445 1445										Ť					12.2						coliforn TMDL implementation
																											problem drains for
									推測																		needing diversion;
 			22		_	NICE A																X	$ \downarrow$			刻潮	Prioritize storm drains
						10.5																				に応	in entire Santa Monica Bay
			語絵			報道																-					contamination levels
<u> </u>	X				-						1000											X					Asit essese da Anarona da
																											sustainability of key sportfishing species
	X								10.32													x					Assess the
						認識					200																commercial species
	x		Ce ou																			x					Assess the sustainability Of key
						题								0								-					runoff toxicity
			1447											鐵幕													sources of urban
-				2044 8744		rta ing Katalan		<u> </u>						1.22			· · · · ·					X				33-1-1-1-1-1-1-1-1-1-1-1-1-1-1-1-1-1-1-	Evaluate and identify
			area an				Natural Heritage Tax Credit Program	170	0.000	So. Calif. Wetlands Recovery Project			면	Depa	Proposition 13 (Water Conservation)									;			
	oas	õ	S			Del	rall	TOP	4.1	alif			opo		osit		F	đ	Dea		語	6	Тор	F	2	Sta	
	lal F	ali s	mm		Fist	bard	Heri	ositi	rild.	. W	Sid	H	sitio		ion	Prop	sod	ositi		Su		X	ositi	opo	AN	le l	
l lo	leso		unit	藏	leric	mer	tage		USe.	etlaı	ile (bitz	n L	SP	13 (osit	ition	ğ	ien	pple		Se	on	sitic	Sec	Vale	
her	urce	R	Y-b		S R	lo n	Ta	20	Con	nds	oas	õ	2 (R		Wa	ion	13	13 (20	me		ctio	5	n l	lion	T R	
Do 1	S G	SOL	Ised		esto	Fi	X CI	Ripa	sen	Rec	tal	onse	ipar	1-95	ter (13.0		Floc	Wai	ntal	Reg	n 20	Wat	3 (V	315	esot	
	rant	irce	Re		ratio	ha	edi	l iniar	ati	ove	Con	rva	ian⁄	dIR	on	L	ban	ÅP	671	Env	107	ISC:	Er R	Vate	Ē	1700	_
1 50	Pr	A	St. C	N.	E	B.	Pro	Ha	on l	R P	Ser	tion	Riv	in the second	Serv	und	S	rote	Ses o	P	al B	Pla	ecy	ī	No	S C	Description
Other potential sources	Coastal Resources Grant Program	California Resources Agency	Community-based Rest. Grants	NOAA	Fisheries Restoration Grants	Department of Fish and Game)grai	Proposition 12 (Riparian Habitat)	CA Wildlife Conservation Board	roje	State Coastal Conservancy	Habitat Conservation Fund	Proposition 12 (Riparian/Riverine)	ment of Parks and Recreation	ation	Proposition 13 (Groundwater Recharge)	Proposition 13 (Urban Streams)	Proposition 13 (Flood Protection)	parmeni of Water Resources	Supplemental Env. Projects	Regional Boards	CWA Section 205(j) Planning	Proposition 13 (Water Recycling)	Proposition 13 (Water Quality)	CWA Section 319(h) Nonpoint	State Water Resources Control Board	pue
1	ы		N N		15.	S.	B		d	ct	通行							e		ង	S.S.S.	ы	192	ĸ	κE	<i>d</i> 0	Project Type
											SƏ	onre	Sg	uipu	n J le	ijn <u>ə</u> :	Pot										

These are potential sources of funding only; contact the funding agency for confirmation of eligibility

91-E

															Pote	enti	<u>al Fu</u>	ndir	ig S	ourc	<u>es</u>	 									_	·				
Project Type and Description	State Water Resources Control Board	CWA Section 319(h) Nonpoint Source	Proposition 13 (Water Quality)	Proposition 13 (Water Recycling)	CWA Section 205(j) Planning	Regional Boards	Supplemental Env. Projects	Department of Water Resources	Proposition 13 (Flood Protection)	Proposition 13 (Urban Streams)	Proposition 13 (Groundwater	Proposition 13 (Water Conservation)	Department of Parks and Recreation	Proposition 12 (Riparian/Riverine)	Habitat Conservation Fund	State: Coastal Conservancy	So. Calif. Wetlands Recovery Project	CA Wildlife Conservation Board	Proposition 12 (Riparian Habitat)	Natural Heritage Tax Credit Program	Department of Fish and Game		Community-based Rest. Grants	Cattornia Resources Agency	Coastal Resources Grant Program	Other potential sources	San Gabriel River	Los Angeles River	Santa Monica Bay	Ventura River	Calleguas Creek	Santa Clara River	Misc. Ventura Coastal	Dominguez Ch/Harbors	Los Cerritos/Alamitos Bay	Region-wide
Investigate nitrogen and salt loading contributions to ground and surface water					x						x								1.1.1.1.1.1.1.1.1.1.1.1.1.1.1.1.1.1.1.												C	A				
Identify conflicts between water supply and water quality in lower watershed					X						x										A CONTRACTOR											A				
Conduct water quality and sediment study in McGrath Lake					X												and the second se				South Sector			TTAKS	·X								B			
Investigate loading contributions from septic systems					x		4				X			Note the second second			1.111日の日本の日本の日本の日本の日本の日本の日本の日本の日本の日本の日本の日本の日本		art Resard			A STATE		tavi vis deshara								B	B			
Evaluate impacts from large-scale development in the upper river, and integration of sustainable land uses and landscape designs					x				a na manana da bar na manana wa wana na ƙafari wa katika ƙafa da					CALIFORNIA STRATEGY AND					主要ななないない													A				
Investigate organics and/or metals accumulation and loadings					X											的的话和记忆					10.40.7	A STORY								Ċ	C			A		

Under "Watersheds" C=highly ranked projected; B=higher ranked projects; A=highest ranked projects These are potential sources of funding only; contact the funding agency for confirmation of eligibility

.

Regionwide Activities	(WMI Chapter – December 2001 Version)
------------------------------	---------------------------------------

	<pre>min and provide the second of the secon</pre>																																				
Project Type and Description	ces C	CWA Section 319(h) Nonpoint Source	Proposition 13 (Water Quality)	Proposition 13 (Water Recycling)	CWA Section 205(j) Planning		Supplemental Env. Projects		Proposition 13 (Flood Protection)	Proposition 13 (Urban Streams)	Proposition 13 (Groundwater Recharge)	Proposition 13 (Water Conservation)	Department of Parks and Recreation	Proposition 12 (Riparian/Riverine)	Habitat Conservation Fund	A	So. Calif. Wetlands Recovery Project	A so CA Wildlife Conservation Board	Proposition 12 (Riparian Habitat)	Natural Heritage Tax Credit Program	Department of Rish and Game	Fisheries Restoration Grants		Community-based Rest. Grants	California Resources Agency	Coastal Resources Grant Program	Other potential sources	San Gabriel River	Los Angeles River	Santa Monica Bay	Ventura River	Calleguas Creek	Santa Clara River	Misc. Ventura Coastal	Dominguez Ch/Harbors	Los Cerritos/Alamitos Bay	Region-wide
Investigate sedimentation in Mugu Lagoon					X														UNX AND													C					\square
Investigate loading contributions from agricultural activities					X									and a second															Γ			C					
Investigate loading contributions from residential and urban activities					X																											С					
Identify and evaluate opportunities to promote recovery and restoration of steelhead trout					X									1444			X					100		x		x					A		A				
Develop sediment quality objectives Develop TMDL					X X		X X							CANSIDER .							300	1.494.0													A		\square
Research-oriented stu		11			<u>A 8</u>		A		1				部務	ě.	1		28 		SI	1	1 1 1 1 1 1	题	1902 A]		L	1_	1	1	<u>C</u>	1	l	A	L	
Develop practical sanitation survey tools					144-20-26		x					. 0										Station								A							\Box

Under "Watersheds" C=highly ranked projected; B=higher ranked projects; A=highest ranked projects These are potential sources of funding only; contact the funding agency for confirmation of eligibility

•	<u> </u>	oter	<u>itial</u>	Fu	ndi	ng S	our	ces					• .	_				:					-						Wa	terst	neds					
Project Type and Description	State Water, Resources, Control State Water, Resources, Control	CWA Section 319(h) Nonpoint Source	Proposition 13 (Water Quality)	Proposition 13 (Water Recycling)	CWA Section 205(j) Planning	Regional Boards	Supplemental Env. Projects	Department of Water Resources	Proposition 13 (Flood Protection)	Proposition 13 (Urban Streams)	Proposition 13 (Groundwater Recharge)	Proposition 13 (Water Conservation)	Department of Parks and Recreation	Proposition 12 (Riparian/Riverine)	Habitat Conservation Fund	In the State Goastal Conservancy	So. Calif. Wetlands Recovery Project	CA Wildlife Conservation Board	Proposition 12 (Riparian Habitat)	Natural Heritage Tax Credit Program	Department of Fish and Game	Fisheries Restoration Grants	NOVA A		Coastal Resources Grant Program	Other potential sources	San Gabriel River	Los Angeles River	Santa Monica Bay	Ventura River	Calleguas Creek	Santa Clara River	Misc. Ventura Coastal	Dominguez Ch/Harbors	Los Cerritos/Alamitos Bay	Region-wide
Research managemen measures to reduce NPS pollution in marinas					X		X									CALLER ST							ALCONTRACTOR		X								A			
Evaluate which BMPs are most effective for the various industrial sectors		X	x		X								T.W.									1														A
Evaluate design and performance standard for implementation of storm water BMPs	3		x															A STATES																		A
Research and develop indicators and a "report card" format					x		X										No. of Contract of											Ţ								A
Develop nonpoint pollution control strategies			X		X		x									Sec.	a service a service to be	100 24 25 25 20 20 20 20 20 20 20 20 20 20 20 20 20	1462 Not #364																	В
Conduct hydrologic study of estuary and evaluation of resource mix					x														1000 X 00 X 00 X 00 X								В				C					
Study effectiveness of non-structural BMPs (public outreach)	r North	x	x		X												27 82 Deal Deal and	1.000	ŝ[1.00					A							

Under "Watersheds" C=highly ranked projected; B=higher ranked projects; A=highest ranked projects These are potential sources of funding only; contact the funding agency for confirmation of eligibility

, The	_	Implement biological monitoring	Implement citizen monitoring	Monitoring	lower watershed	and water quality in	between water supply	Identify conflicts	water	ground and surface	contributions to	and salt loading	Investigate nitrogen	overdraft	Mitigate groundwater	Water Conservation and		ingliago inqui iacimuco,	management facilities	metal vards, waste	industrial sectors (e.g.	from various	quality data and trends	Analyze storm water	Analyze storn unter	Project Type and Description	
These are notential sources of funding	Under "Watersheds"	作業	常能		と見た				構成的					語が		nd Mai	178.24 WARE					043 843 844	に行用	100	内部を開	State Water Resources Control Board	
D Z	\ate		×		Γ											Management	ſ									CWA Section 319(h) Nonpoint	
	řsh			1	F						_					nent									1	Proposition 13 (Water Quality)	
<u>5</u> .	spe Spe			1	F			Х							_											Proposition 13 (Water Recycling)	I
~	-	×	×															-						>	4	CWA Section 205(j) Planning	
<u>ה</u> מ	<u></u>	物			19. AN			が見						1.1			1-11-1-1-1-1-1-1-1-1-1-1-1-1-1-1-1-1-1-1			形式な			形が		5.000	Regional Boards	l
2	ž			1	Γ												Γ								1	Supplemental Env. Projects	
	rank								松 梁		49 49				際に		きないが									Department of Water Resources	
<u>ז</u>	ê				Γ												ĺ								Ī	Proposition 13 (Flood Protection)	
				1	Γ												ſ								T	Proposition 13 (Urban Streams)	Po
3				1	F		_										ľ	*****						-	1	Proposition 13 (Groundwater Recharge)	tent
nly contact the funding an	C=highly ranked projected: B=higher ranked projects:			1			_								-										1	Proposition 13 (Water Conservation)	Potential Funding Sources
	high						N.		S.						開始		14.04		in the				ľ.	開設		Department of Parks and Recreation:	ındii
				1					,								ľ	- Josef							T	Proposition 12 (Riparian/Riverine)	N M
				1		_								-			ŀ								1	Habitat Conservation Fund	our
יינ				1	1			罰									2000						9) 92		R. C. S.	State Coastal Conservancy	ces
oncy for																	ſ								Ī	So. Calif. Wetlands Recovery Project	
															×.		1.26.30.2			運動				消滅	200	CA Wildlife Conservation Board	
	F.																Γ								T	Proposition 12 (Riparian Habitat)	
	A=highest									_							F								T	Natural Heritage Tax Credit Program	
í :	- B										將						加速支							の記述	101	Department of Fish and Game?	
	Ŕ																								T	Fisheries Restoration Grants	•
unice projecta					の記録							Ø,			法部		間にお		Ľ.			1 () 1				NOAA	
																										Community-based Rest. Grants	
ć			物		報告										補助す		「大学社会」			領シ						California Resources Agencys	
	Γ				-	-		1									Γ								Ī	Coastal Resources Grant Program	
	Ľ									_			·												T	Other potential sources	
	г			1 (-1			_						~								т		
		A	C														{								ł	San Gabriel River	

C >

A

A

A

	San Gabriel River	
	Los Angeles River	
	Santa Monica Bay	
	Ventura River	
	Calleguas Creek	Xa
	Santa Clara River	
	Misc. Ventura Coastal	leas
	Dominguez Ch/Harbors	
	Los Cerritos/Alamitos Bay	
>	Region-wide	

Regionwide Activities (WMI Chapter - December 2001 Version)

These are potential sources of funding only; contact the funding agency for confirmation of eligibility

B

A

B A

A

С

3-20

							Po	otent	ial Fi	ındin	g So	ourc	es														Wa	terst	<u>ieds</u>			
Project Type and Description	State Water Resources Control Board CWA Section 319(h) Nonpoint	Proposition 13 (Water Quality)	Proposition 13 (Water Recycling) CWA Section 205(i) Planning	Regional Boards	Supplemental Env. Projects	Department of Water Resources	Proposition 13 (Urban Streams)	Proposition 13 (Groundwater	Proposition 13 (Water Conservation)	Department of Parks and Recreation	Proposition 12 (Riparian/Riverine)	Habitat Conservation Fund	State Coastal Conservancy	So. Calif. Wetlands Recovery Project	CA Widlife Conservation Board	Proposition 12 (Riparian Habitat)	Natural Heritage Tax Credit Program	Department of Fish and Games Fisheries Restoration Grants	ANON.	Community-based Rest. Grants	California Resources Agency Coastal Resources Grant Program	Other potential sources	San Gabriel River	Los Angeles River	Santa Monica Bay	Ventura River	Calleguas Creek	Santa Clara River	Misc. Ventura Coastal	Dominguez Ch/Harbors	Los Cerritos/Alamitos Bay	Region-wide
Create GIS repository for watershed data													1000											\vdash								B
Develop a watershed wide monitoring program Education and Outree																														A		
Septic tank education/outreach	X	x			· 		T										Γ					\square		Τ	С		Γ					C
Implement watershed education and outreach	X	x																					В							C	A	
Conduct activities to increase public awareness of nonpoint source pollution and the related solutions available		x												-																		С
Expand voluntary programs into non- stormwater/nonpoint domains	X	x											ALC: NO																С			

Under "Watersheds" C=highly ranked projected; B=higher ranked projects; A=highest ranked projects These are potential sources of funding only; contact the funding agency for confirmation of eligibility

							Po	<u>tenti</u>	<u>al F</u> i	<u>indin</u>	g Sc	ourc	es					•							Ī	Nate	ersh	<u>eds</u>		
Project Type and Description	State Water Resources Control Board CWA Section 319(h) Nonpoint	Proposition 13 (Water Ouality)	Proposition 13 (Water Recycling)	CWA Section 205(j) Planning Regional Boards	100	Proposition 13 (Flood Protection)	Proposition 13 (Urban Streams)	(Groundwater Recharge)	Proposition 13 (Water Conservation)	Department of Parks and Recreation		· · ·	State Coastal Conservancy	30. Calli. Weltalius Necovery Fridee	Proposition 12 (Riparian Habitat)	Natural Heritage Tax Credit Program	of Fish and	Lishenes Kestorauon Uranis	based Rest	Coastal Resources Grant Program	Other potential sources	San Gabriel River	Los Angeles River	Santa Monica Bay Vention Direct		Calleguas Creek	Clara Ri	Misc. Ventura Coastal	Los Cerritos/Alamitos Bay	Region-wide
Watershed Planning	Sec		·		182	25005				67996554			Charles I	_	-		L'attend	-		and a clock		— ~~	TT-		<u> </u>	r			 	_
Complete GIS overlay analysis				X																							A			
Santa Clara watershed planning and management				X										x													A			
Land Acquisition							_	. <u> </u>																						
Acquire and restore parcels at the mouth of the river (conservation easements)						X		x			x	x		x		X		SAN AND AND									A			
Acquire Mugu Lagoon Duck Clubs easement					128.85	X	X				X	X	N.Y.	X		X										C				

Under "Watersheds" C=highly ranked projected; B=higher ranked projects; A=highest ranked projects These are potential sources of funding only; contact the funding agency for confirmation of eligibility

3-22

Since many funding sources are now requiring proposed projects be consistent with watershed management, restoration, or other plans for the watershed (otherwise collectively identified here as "Watershed Restoration Action Strategies"), the table below list those we know about, whether final, draft, or in process.

Watershed or Watershed	Watershed Restoration Action Strategies in the Region Watershed Restoration Action Strategies or Equivalent Documents (in
Management Area (* denotes Category I Priority Watersheds under the United Watershed Assessment)	process, draft, or final)
Los Angeles River Watershed*	Los Angeles-San Gabriel Rivers Watershed Council. The Los Angeles-San Gabriel Watershed, an Integrated Vision of the Future, 1997. (Final) <u>http://www.lasgrwc.org</u>
·	US Forest Service. Forest Plan, Angeles National Forest. (Update in process) http://www.r5.fs.fed.us/sccs/forest_plans.htm
	California Regional Water Quality Control Board, Los Angeles Region. Trash TMDL for the Los Angeles River Watershed, 2001. (Final) http://www.swrcb.ca.gov/~rwqcb4/html/meetings/TMDL/LAR_TMDL.html
	San Gabriel and Lower Los Angeles Rivers and Mountains Conservancy. Guiding Principles Watershed and Open Space Plan (Draft) <u>http://www.rmc.ca.gov/</u>
	Compton Creek Watershed Management Plan (in process)
Santa Monica Bay WMA*	Santa Monica Bay Restoration Project. Santa Monica Bay Restoration Plan, 1995. (Final)
	RCD of the Santa Monica Mountains. Draft Topanga Creek Watershed Management Plan (Draft) http://www.topangaonline.com/twc/index.html
	California Regional Water Quality Control Board, Los Angeles Region. Trash TMDL for the Ballona Creek and Wetland, 2001. (Final)
	http://www.swrcb.ca.gov/~rwqcb4/html/meetings/TMDL/LAR_TMDL.html
	Natural Resources Conservation Service. Malibu Creek Watershed Natural Resources Plan, 1995. (Final)
	Los Angeles County Department of Public Works. Watershed Management Area Plan for the Malibu Creek Watershed (Draft) <u>http://ladpw.org/wmd/watershed/mc/wmap.cfm</u>
<u> </u>	Ballona Creek Watershed Management Plan (in process)
Calleguas Creek Watershed*	Natural Resources Conservation Service. Calleguas Creek Watershed Erosion and Sediment Control Plan for Mugu Lagoon, 1995. (Final)
	Calleguas Creek Watershed Management Plan (in process) http://www.calleguas.com/cc.htm
	David Magney Environmental Consulting. Calleguas Creek Watershed Wetland Restoration Plan, 2000. (Final) <u>http://www.calleguas.com/ccwrp.PDF</u>
San Gabriel River Watershed*	California Regional Water Quality Control Board, Los Angeles Region. East Fork San Gabriel River Litter TMDL, 1999. (Final)
	Los Angeles-San Gabriel Rivers Watershed Council. The Los Angeles-San Gabriel Watershed, an Integrated Vision of the Future, 1997. (Final) <u>http://www.lasgrwc.org</u>
	US Forest Service. Forest Plan, Angeles National Forest. (Update in process) http://www.r5.fs.fed.us/sccs/forest_plans.htm
	San Gabriel River Master Plan (in process) http://ladpw.org/pln/sgrmp/
	San Gabriel and Lower Los Angeles Rivers and Mountains Conservancy. Guiding Principles Watershed and Open Space Plan (Draft) <u>http://www.rmc.ca.gov/</u>
· · ·	Rio Hondo Watershed Management Plan (in process)
	Upper San Gabriel River, Walnut Creek, and San Jose Creek Watershed Management Plan (in process)
	Coyote Creek Watershed Management Plan (in process)
Los Cerritos Channel/Alamitos Bay WMA*	None

Watershed Restoration Action Strategies in the Region

Watershed or Watershed Management Area (* denotes Category 1 Priority Watersheds under the United Watershed Assessment)	Watershed Restoration Action Strategies or Equivalent Documents (in process, draft, or final)
Dominguez Channel WMA*	Dominguez Channel Watershed Management Area Plan. (in process)
	City of LA Department of Recreation and Parks and Palos Verdes/South Bay Audubon Society. Ken Malloy Harbor Regional Park Development Program. Volume I. Habitat Restoration and Lake Water Quality Improvement Design Development Report, Prepared by Parsons. 2001. (Final)
Channel Islands WMA	Department of Navy. San Clemente Island Integrated Natural Resources Management Plan. (Draft http://www.sci-inrmp.org/
Santa Clara River Watershed *	Santa Clara River Enhancement and Management Plan Steering Committee. Draft Santa Clara River Enhancement and Management Plan. (Draft) <u>http://www.fscr.org/html/plans.html</u>
	City of Santa Clarita. Santa Clara River Corridor Plan. (Final) US Forest Service. Forest Plan, Los Padres National Forest. (Update in process) http://www.r5.fs.fed.us/sccs/forest_plans.htm
Ventura River Watershed	Entrix, Inc. Steelhead Trout Restoration and Recovery Plan, 1997. (Final)
	US Forest Service. Forest Plan, Los Padres National Forest. (Update in process) http://www.r5.fs.fed.us/sccs/forest_plans.htm
Regionwide	California Regional Water Quality Control Board, Los Angeles Region. Watershed Management Initiative Chapter, 2001. (Final) http://www.swrcb.ca.gov/rwqcb4/html/programs/regional_programs.html
Regionwide, wetlands	Current fiscal year workplan adopted by Board of Governors of the Southern California Wetlands Recovery Project. (Final) <u>http://www.coastalconservancy.ca.gov/scwrp/index.html</u>

Wetlands Protection and Management

Wetlands acres in the Region have diminished greatly over the past several decades as coastal development, in particular, has increased. Wetlands provide habitat, serve to slow down water flow, decrease total volume through infiltration, and filter out a number of pollutants through active uptake by plants as well as deposition in sediments. Wetlands such as coastal estuaries are a buffer zone between ocean and inland water resources and are heavily utilized by aquatic organisms. Continuous stretches of riparian habitat function as wildlife corridors to allow animal movement between increasingly isolated populations. They also serve as popular recreational destinations for residents and visitors. Unfortunately, many of our Region's wetlands are impacted by varying kinds and amounts of pollutants and alterations.

Over the past 7 years, we have embarked on a number of efforts to inventory and evaluate our Region's wetlands. These efforts have included the following:

- We funded a 1993 study, entitled *Waterbodies, Wetlands, and their Beneficial Uses in the Los Angeles Region* which provides descriptions, maps, photos, and functional values of wetlands throughout the region.
- Our Santa Monica Bay Restoration Project funded a wetlands inventory in 1993 which outlines historical changes in wetlands in the Santa Monica watershed, an inventory of current wetlands in the watershed, and potential restoration and creation projects in the watershed.

• The Regional Board continues the work of inventorying through participation in the Southern California Wetlands Recovery Project, which for the first phase effort, conducted an inventory of coastal wetlands from Santa Barbara to the U.S.-Mexico border. This inventory included information on twelve wetlands in seven watersheds for our region. When compared to estimated historical acreages, Los Angeles County has lost 93% of its wetlands while Ventura County has lost 58% of its wetlands.

A regional wetland plan and strategy for prioritizing and restoring sites is close to be finalized. Currently, the Project funds wetlands projects which involve planning, restoration, or acquisition. Some of the this region's wetlands given a high priority for funding include Los Cerritos Wetlands, Malibu Lagoon, Ormond Beach Wetlands, and the Ventura River estuary. More information about the Project may be found on its webpage at <u>http://www.coastalconservancy.ca.gov/scwrp/index.html</u>.

Water Quality Certification (401) Program

A key wetlands regulatory tool for the Regional Board is the CWA Section 401 Water Quality Certification Program which regulates discharges of dredge and fill materials to waters. The 401 certification program is one of the most effective tools the state has for regulating hydrologic modification projects, especially those which directly impact the region's diminishing acres of wetlands and riparian habitat. Program work is conducted in conjunction with U.S. Army Corps of Engineers and the California Department of Fish & Game.

Key program activities should include CEQA documents review/response (possibly involvement as lead agency), pre-construction meetings with applicants, site visits, application processing, follow-up monitoring and inspections, and enforcement. Unfortunately, the program is currently severely underfunded with only application processing being undertaken. The program is currently funded at 2.1 PYs; the FY 00/01 statewide needs analysis for the 401 certification program indicated a needed augmentation of 13.9 PYs which is anticipated to be unchanged for FY02/03. Any incremental increases in the baseline PYs would go first toward follow-up work and enforcement, then toward increased support of application processing, then coordination meetings, site visits, and CEQA documents review/response. Follow-up work is especially critical since mitigation wetlands often do not function as well as projected during the planning phase. Another very important activity that could be funded is the development of policies regarding in-stream gravel mining and use of in-stream sediment basins.

Furthermore, beginning in FY 00/01, the program began requiring in-house certification rather than signoff by State Board. This has resulted in more detailed review of all projects, even those which would previously have been given less attention (those with little likelihood of producing impacts) with less time then being available for large projects likely to produce impacts. Another program change which occurred in the past fiscal year was allowing third-party petitions of certification decisions; previously, only the applicant was allowed to do this. This leads to potentially needing to divert scarce resources from application processing to litigation work.

Approximately 150-200 applications are processed each year. Information about projects and the program in general is available on the Regional Board website at <u>http://www.swrcb.ca.gov/rwqcb4/</u>.

Recently, the Regional Board applied for USEPA wetlands protection grant funding under CWA Section 104(b)(3) for federal fiscal year 2002. The pre-proposal was competitive and the Board was asked to submit a full, detailed application. We are requesting funds from USEPA to conduct a two-year study to access the effectiveness of wetlands mitigation conducted through the 401 certification program. Funds will be awarded during summer 2002.

Management of Nonpoint Source Pollution

Background

The Porter-Cologne Water Quality Control Act (Porter-Cologne), Division 7 of the California Water Code, establishes a comprehensive program for the protection of water quality and the beneficial uses of State waters. Porter-Cologne applies to both surface and ground waters, and to both point and nonpoint sources. The implementation portion of this comprehensive program should provide for the attainment of water quality standards.

The two primary federal statutes that establish a framework for addressing nonpoint source pollution in this Region are Clean Water Act (CWA) Section 319 and the Coastal Zone Act Reauthorization Amendments (CZARA) of 1990 Section 6217. Together these statutes encourage states to assess water quality problems associated with nonpoint sources of pollution and to develop programs to control these sources.

- CWA Section 319 requires that, in order to be eligible for federal funding, states develop an assessment report detailing the extent of nonpoint source pollution, and a management program specifying nonpoint source controls.
- CZARA Section 6217(a) requires the state to develop and implement management measures for nonpoint source pollution to restore and protect coastal waters; establish coastal nonpoint source programs.

These programs will be implemented through changes to the state's current nonpoint source control program approved by USEPA under CWA Section 319 and through changes to the state's coastal zone management program (implemented in this state by the California Coastal Commission) approved by NOAA under Coastal Zone Management Act Section 306.

Under CZARA, California must (1) provide for the implementation of management measures that are in conformity with the USEPA *Guidance Specifying Management Measures for Sources of Nonpoint Pollution in Coastal Waters* (1993) and (2) provide a process for developing and revising management measures to be applied in critical coastal areas and in areas where necessary to attain and maintain water quality standards.

Management measures are defined in CZARA as: "economically achievable measures to control the addition of pollutants from existing and new categories and classes of nonpoint sources of pollution, which reflect the greatest degree of pollution reduction achievable through application of the best available nonpoint pollution control practices, technologies, processes, siting criteria, operating methods, or other available alternatives." Mechanisms for implementation of these management measures may include, for example, permit programs, zoning, enforceable water quality standards, and general

3-26

environmental laws and prohibitions by which a state exerts control over private and public lands and water uses and natural resources in the coastal zone (including those which may be implemented by agencies other than the State Water Resources Control Board and the California Coastal Commission). States may also use voluntary approaches like economic incentives if they are backed by appropriate regulations.

The State recently adopted an updated nonpoint source management plan which includes a 5-year implementation plan as well as a longer-term 15-year implementation strategy. The plan by USEPA and NOAA in July 2000. Implementation of the plan will entail the use of considerable resources at the Regional Board level. Documents relating to this plan may be found at <u>http://www.swrcb.ca.gov/nps/html/protecting.html</u>.

While it is clear nonpoint sources of pollution are difficult to manage, the state's current nonpoint source management plan (developed in 1988 pursuant to Clean Water Act Section 319) does present a three-tiered management approach which can be implemented sequentially or a focus may be put on one tier if deemed effective in a particular situation:

- Tier 1, self-determined implementation of best management practices (BMPs), acknowledges the advantages of property and business owners pursuing creation of site-specific or business-specific programs of waste management tailored to their budget.
- Tier 2, regulatory-based encouragement of BMPs, may occur when voluntary implementation is lacking. Encouragement may be effected through Regional Board waiving of waste discharge requirements if compliance with BMPs occurs. Or, BMPs may be enforced indirectly by entering into management agency agreements (MAAs) with agencies which have the authority to enforce. These MAAs would reference the specific BMPs to be used and the means of implementation.
- The Regional Board can adopt and enforce requirements on any waste discharge including those from nonpoint sources. **Tier 3** in the nonpoint source management hierarchy involves prescribing effluent limitations which would in turn require implementation of BMPs in order to insure compliance.

The State's Nonpoint Source Management Plan supports Regional Boards actively promoting voluntary implementation of BMPs but also supports that, when necessary, the Regional Boards exercise their regulatory authority over nonpoint sources in order to achieve water quality objectives. This Regional Board utilizes the full range of nonpoint source management options. A discussion of the overall approach to management of nonpoint source pollution used in this Region follows while specific nonpoint source issues and implementation activities relative to individual watersheds are described in the appropriate watershed section.

Proposition 13 Funding

The passage of the Costa-Machado Water Act of 2000 (Proposition 13) provided for the availability of water quality grants under three subaccounts: (1) Chapter 6, Article 2, Watershed Protection Program, (2) Chapter 7, Article 2, Nonpoint Source Pollution Control Program, and (3) Chapter 7, Article 5, Coastal Nonpoint Source Control Program.

The Watershed Protection Program provides funding for development of local watershed management plans as a priority and, additionally, funding for implementation of nonpoint source control projects that are consistent with local watershed plans and Regional Board water quality control plans. The Nonpoint Source Control and Coastal Nonpoint Source Control Programs provide funding for implementation of nonpoint source control projects that are consistent with local watershed plans and Regional Board water quality control plans.

There are more specific requirements for funding under each subaccount but all three include the a number of criteria be used in the project ranking and selection process. Criteria include (but are not limited to) that the project: consider the entire ecosystem for protection or restoration; address the root causes of degradation, rather than the symptoms, has definable targets and desired future conditions; and that the project helps protect intact or nearly intact ecosystems and watersheds.

Sixty percent of the funding is required to go to the six southern California counties. Funding levels are considerably higher than that available through CWA Section 319(h) and will be a critical component of nonpoint source work in this Region. <u>Table 3</u> identifies our high priority projects for funding through Proposition 13 and other grant programs.

Our Approach

The State's Nonpoint Source Management Plan puts an emphasis on prioritization of nonpoint source categories as well as those waters impacted by nonpoint source pollution. It also states that management activities and implementation schedules needs are to be identified (e.g. monitoring for source identification, education, training, regulation, interagency agreements, and employment of BMPs). As is discussed elsewhere, many of these activities are severely underfunded. However, with that in mind, the following presents this Region's goals and objectives for the implementation of the State's Nonpoint Source Management Plan. Program objectives which apply most specifically to particular watersheds are highlighted and enlarged upon in the appropriate watershed section, as appropriate. The following program objectives will serve as a basis for workplan development; the final list of tasks will be dependent on the level of funding.

Nonpoint Source Program Goals

Long-term Program Goal: improve water quality by implementing the management measures identified in the California Management Measures for Polluted Runoff Report (CAMMPR) by 2013

- Facilitate implementation of watershed management plans for prevention and control of nonpoint source pollution throughout the Region
- Expand our nonpoint source pollution control efforts in the Region
- Encourage more implementation of management measures in targeted watersheds
- Track implementation of management practices

Nonpoint Source Program Objectives

1) Program management – We shall oversee implementation of the Nonpoint Source Program in this Region through a variety of activities including fulfilling reporting requirements for the

program, attending nonpoint source program roundtable meetings, and preparing and tracking annual workplan tasks. *Funded*

2) Contract management - In order to encourage planning and implementation of appropriate management measures, we shall explore funding opportunities and assume responsibility for administering and tracking contracts through which federal and state funds can be directed toward finding solutions to nonpoint source problems. <u>Table 3</u> identifies our high priority projects for funding through the Section 319(h), Proposition 13 and other grant programs. *Partially Funded*

3) Establishment of regional and/or watershed strategies – We intend to focus on developing regional (and where appropriate, watershed-specific) strategies to address nonpoint source pollution from agriculture (including investigation of use of nutrients, pesticides, and irrigation return water at large farming operations, nurseries and horse stables), urban (specifically new and existing development, golf courses and septic tanks, the latter will be focused on densely populated communities and areas where ground water is a source of drinking water), marinas and hydromodifications. Partially funded

4) Increase coordination of nonpoint source program with TMDLs through identification and reporting on the primary sources of nonpoint source pollutants with associated loadings; increase coordination of the nonpoint source program with the WMI. *Partially funded*

5) Identify and prioritize management measures to control NPS activities and promote implementation of these specific management measures to reduce or eliminate nonpoint source pollution problems throughout the Region (see <u>Table 4</u> for summary of Regional NPS Problems by Management Measure Category). *Partially funded*

• For agriculture, high priority NPS/CZARA Management Measures include: a) for traditional agriculture, erosion and sediment control, nutrient management, pesticide management, irrigation water management, and education/outreach; for horse stables, management of wastewater and runoff from confined animal facilities, grazing management, and education/outreach; for nurseries, nutrient management, pesticide management, irrigation water management, and education/outreach.

• For urban, high priority NPS/CZARA Management Measures include: a) watershed protection and runoff from new and existing development, b) for septic systems new and operating onsite disposal systems, and c) for golf courses pollution prevention/education.

• For marinas, medium priority NPS/CZARA Management Measures include: control of solid wastes, fish wastes, liquid material, and petroleum; boat cleaning and maintenance; maintenance of sewage facilities; and public education.

• For hydromodification management, low-medium priority NPS/CZARA Management Measures include: channelization and channel modification; streambank and shoreline erosion control; and education/outreach.

- For wetlands, riparian areas & vegetated treatment systems, low-medium priority NPS/CZARA Management Measures include protection of wetlands and riparian areas, restoration of wetlands and riparian areas, and education/outreach.
- 6) Increase participation in public outreach and education activities through technology transfer, public presentations and preparation of education packages. We will participate on technical advisory committees, regional workshops, and agency meetings to promote implementation of nonpoint source management measures through. *Partially funded*

<u>Table 5</u> describes our short-term program objectives as they relate to our long-term goals. <u>Table 6</u> summarizes our proposed FY2002/03 activities (potential workplan activities), describes the current level of funding, and defines where and at what level additional funding is needed. We anticipate needing an additional 14.0 PYs to accomplish these tasks which are necessary to implement the State's upgraded NPS Plan. Any incremental increase in staff levels would go toward: 1) greater identification, education, and promotion of stakeholder involvement, 2) increased determination of the effectiveness of BMPs and Management Measures implemented, 3) establishment of a more effective policy to address pollutants from septic systems, confined animal facilities, mobile businesses, in-stream gravel mining, and agricultural runoff, and 4) quantification of the effectiveness of mitigation used to replace wetlands and riparian areas impacted by development.

	Pollutants impair	ing or threatening	ng Beneficial Uses ar	ranged by Managemen	t Measure Category	·
Watershed	Agriculture	Silviculture	Urban '	Marinas & Recreational Boating	Hydromodifi- cation	Wetlands & Vegetated
		· · ·				Treatment Systems
Calleguas Creek Watershed	nitrogen sediment toxicity siltation toxicity salts selenium historic pesticides chlorpyrifos		nitrogen sediment toxicity siltation toxicity mercury other metals historic pesticides chlorpyrifos PCBs		siltation	
Los Angeles River Watershed	nitrogen chlorovrifos historic pest.		trash nitrogen chlorpyrifos historic pest. trash selenium other metals coliform PCBs oil			
Miscellaneous Ventura Coastal Waters WMA	sediment toxicity historic pesticides		vocs sediment toxicitv historic pesticides Coliform PCBs PAHs metals	Coliform PCBs PAHs metals TBT		
Santa Clara River Watershed	historic pesticides nitrogen salts		historic pesticides nitrogen coliform trash			
San Gabriel River Watershed	nitrogen coliform toxicity		nitrogen coliform toxicity PCBs trash arsenic mercury other metals chloride abnormal fish histology		•	

TABLE 4. REGIONAL NPS* PROBLEMS BY MANAGEMENT MEASURE CATEGORY

* Problems may be partially or fully due to NPS. Point sources may also be contributing to the problem.

Watershed	Agriculture	Silviculture	Urban	Marinas &	Hydromodifi-	Wetlands &
				Recreational Boating	cation	Vegetated
						Treatment
						Systems
Santa Monica Bay WMA	coliform		coliform	coliform	exotic vegetation	reduced tidal flushing
	nitrogen		nitrogen	metals	habitat alteration	exotic vegetation
			PCBs	PCBs	hydromodification	
			sediment toxicity	sediment toxicity	reduced tidal flushing	
			benthic comm. effects	benthic comm. effects		
			toxicity	toxicity		
			PAHs arsenic	PAHs TBT		
				IBI		
			other metals			
			hist. pesticides			
			trash			
			fish consumption advisory			
			debris			
			salts			
Dominguez Channel and			coliform	coliform		
LA/LB Harbors WMA			sediment toxicity	sediment toxicity		
			benthic comm. effects	benthic comm. effects		
			PCBs	PCBs		
			historic pesticides	historic pesticides		
			PAHs	PAHs		
			metals	metals		
			nitrogen	ТВТ		
			trash			
Los Cerritos Channel and			historic pesticides			
Alamitos Bay WMA			PCBs	•		
			sediment toxicity			
			PAHs metals			
			nitrogen		· .	
			coliform			
Ventura River Watershed	eutroph.		eutroph.		diversions	Diversions
· verver a 24 · ve · · wees distri	DDT		metals		u versions	
	selenium		trash			

TABLE 4. REGIONAL NPS* PROBLEMS BY MANAGEMENT MEASURE CATEGORY (cont'd)

* Problems may be partially or fully due to NPS. Point sources may also be contributing to the problem.

TABLE 5 - SHORT TERM OBJECTIVES

This table lists our specific short-term (1-5 years) objectives and the long-term goals to which they are linked

Objectives	Program Goal that the Objective Fulfills	2002	2003	2004	Management Measures	Funded in FY02/03?
NPS Program management	Goals 2 and 4	X	X	X		Funded
319(h)/205(j) contract management	Goals 1, 2 and 3	x	x	x		Partially funded
Identify Primary sources of NPS impacts to water quality	Goals 1 and 2	X				Partially funded
Identify and Prioritize Management Measures for NPS activities	Goals 1 and 2	x				Partially funded
Increase coordination of NPS program with TMDLs and WMI	Goals 1 and 2	x	x	x		Partially funded
Establishment of regional/watershed strategies	Goals 1 and 2	x	x	x	3.1A	Partially funded
Coordinate with other regulatory agencies and stakeholders to control NPS	Goals 1, 2 and 3	x	x	x		Partially funded
Increase participation in outreach, education, workshops, TACs	Goals 2 and 3	x	x	x	1G,3.6A,4.3A	Partially funded
Promote implementation of high priority Management Measures for Agriculture and Urban Areas	Goals 2 and 3	x	x	x	1A,1C,1D,1E,1F,1G,3. 4A,3.4B,3.6A	Partially funded
Promote implementation of medium and low priority Management Measures for Marina's, Hydromodifications and Wetland and Riparian Area	Goals 2, 3 and 4	x	x	x	4.2A,4.2B,4.2C,4.2D,4. 2E,4.2F,4.3A 5.1.A,5.1.B,5.3.A, 5.4A, 6.0A, 6.0B, 6.0C	Partially funded

Long-Term Goal: Improve water quality by implementing Management Measures by 2013

• Program Goal 1: Facilitate implementation of watershed management plans for prevention and control of nonpoint source pollution throughout the Region

• Program Goal 2: Expand our nonpoint source pollution control efforts in the Region

• Program Goal 3: Encourage more implementation of Management Measures in targeted watersheds

• Program Goal 4: Track implementation of management practices

· · · · · · · · · · · · · · · · · · ·		Management	Staff or	····
Task	Product	Measure(s)	Contract	Cost
	Annual Reports, Identify primary NPS			
	impacts and prioritize management		Ì	
NPS Program management	measures to control NPS activities		0.7	70,000
	Database to track projects & develop			
319(h)/205(j) contract	report summary, Contract QA/QC,	• • • •	0.7	70,000
management	Contract outreach		1.0	100,000
Increase coordination of NPS	Better coordination of projects and			
program with TMDLs and	increased participation in TMDL		0.1	10,000
WMI	development and implementation		0.5	50,000
Establishment of				
regional/watershed strategies	Coordinated planning		0.2	20,000
Coordinate with other				
regulatory agencies and	Increase participation in outreach,	1G,3.6A,4.3A, 5.4A,	0.2	20,000
stakeholders to control NPS	education, workshops, TACs	6D	0.5	50,000
		1A, 1B, 1C, 1D, 1E,		
Promote implementation of		1F,1G,3.1A, 3.1B,		
high priority Management	Reduction of NPS impacts, summary of	3.1C. 3.2A. 3.2B,		
Measures for Agriculture And	BMP's implemented, Enforcement of	3.3A, 3.4A, 3.4B,	0.9	90.000
Urban Areas	Non-compliance	3.6A,	7.5	750.000
Promote implementation of				
medium and low priority		4.1A.4.2A.4.2B.		
Management Measures for		4.2C,4.2D,4.2E,		
Marina's, hydromodifi-	Develop database to track projects and	4.2F,4.3A,5.1A,		
cations, and wetland and	expand GIS system to confirmation	5.1.B,5.3.A, 5.4A,	0.1	10,000
riparian areas	project & mitigation locations	6A, 6B, 6D	3.0	300,000
	CEQA Review for watershed Management	3.1A, 3.1B, 5.1B,		
Coordinated planning	& large or regional projects	6A	1.5	150,000
Total funded staff			2.9PYs	290,000
Total unfunded staff			14	1,400,000

TABLE 6: PROPOSED SFY 2002/03 RESOURCE ALLOCATION

STAFF COST \geq 1 PY \$100,000 (costs in **bold** are those with anticipated resources; costs not in bold are those currently without resources). Contract costs are for the entire contract even if multi-year.

Regional Board Enforcement Strategy

The statewide Water Quality Enforcement Policy adopted by State Board in 1996 is intended to make all enforcement consistent, predictable, and fair throughout the state. On March 3, 1997, the Regional Board adopted Resolution No. 97-005 which confirmed the Board's desire to carry out enforcement in a manner consistent with State Board's enforcement policy and that Regional Board staff prepare a regional enforcement strategy consistent with State Board's enforcement policy. The Resolution directed staff to implement the Regional Enforcement Strategy. The statewide enforcement policy is currently in the process of being revised.

The statewide Water Quality Enforcement Policy upon which the Region Board Enforcement Strategy is based states that "(v)iolations of Waste Discharge Requirements (WDRs) or applicable statutory or regulatory requirements should result in a prompt enforcement response against the discharger. At a minimum, the Regional Board staff must bring the following to the attention of their Regional Board for possible enforcement action:" effluent limit violations/other permit violations - major dischargers; effluent limit violations - other NPDES/WDR dischargers; toxicity violations - all NPDES dischargers; violations of compliance schedules and enforcement orders - all dischargers; failure to submit reports/deficient reports (excluding stormwater); violations of POTW pretreatment programs;

stormwater permit violations/deficiencies/failure to submit reports; other violations and enforcement actions; and spills (generally, non-permittees).

Board staff are also involved in a number of interagency environmental task/strike forces including the U.S.EPA Environmental Strike Force, Los Angeles County Strike Force, Ventura County Strike Force, and Santa Monica Mountains Task Force.

Data Management And GIS

The State Water Information Management system (SWIM) is an organizational-wide database that was designed to facilitate electronic reporting, tracking, and analysis of regional data and information. The two modules that have been developed so far have incorporated the core structure of the Waste Discharger System (WDS) and information for the Underground Investigations (UGI). The modular structure of the database allows inclusion of new programs without redesigning the data model. WDS has now been shut down and converted statewide to SWIM. We continue to develop and pilot new models and tools. Currently under development is a query by address tool, expanded ad-hoc query tool, and environmental data entry and retrieval tools.

SWIM now tracks information on permits, both NPDES and non-NPDES. This module expands the old database in several ways. We can now record the permit limits and can perform compliance checking of electronic data against these limits. Data submitted electronically are also available for evaluation by region or watershed or through a number of other filters. Data is also available for historic permits. Previously only data from the current fiscal year was online.

The Underground Investigations (UGI) module is a replacement for Region 4's Well Investigation Program (WIP) database. This module tracks the progress of WIP facilities, and provides reports to USEPA. This module could be expanded to track the progress of facilities in other programs such as Above Ground Tanks, Department of Defense, or Spills, Leaks, Investigation, and Cleanup should the need arise. This module could also be expanded to evaluate groundwater treatment methods, to track contaminants spatially, and to tie into Region 4's geographic information system (GIS).

The new database is Windows-based and uses pull-down menus to ensure consistency of data.

This past year we took the first steps to move our GIS from a limited "special project" oriented tool to a regionand program-wide standard tool. These steps include making Arcview available to all staff, having all coverages converted to standard projection and "served" from a central location, and developing custom interfaces for the UGT, WIP, and TMDL programs.

Over time, we expect to expand the capabilities of the system, by 1) adding new components to the system, 2) linking the data to geographic layers, 3) linking our system with others such as USEPA and 4) providing access by the public to certain information.

Specific needs include:

- A tool to search the entire database by address (currently under development)
- GIS connectivity with our database, to allow analysis of data using our GIS. This would facilitate watershed management
- Update coordinate fields in SWIM (to develop coverages, such as facility and sampling locations)
- Obtain additional GIS coverages, such as elevation contours, hydrogeologic basins, wetlands, land use
- Develop coverages to be available on the internet
- Develop a catalog of available maps
- Add a module to track 401 Certification application tracking and compliance
- Add a module to track CEQA documents
- Develop tools to perform TMDL analysis
- Internet connectivity, to allow the dischargers, other agencies, and the public to query the database
- A module to facilitate the input and storage of volunteer monitoring data
- Ability to scan in permits and reports and make them available electronically over the LAN and the internet
- Input information from other programs, such as SLIC, DOD and Underground Tanks
- Insure data compatibility with Southern California Coastal Water Research Project (SCCWRP) data

An estimate of minimum staff needs to coordinate this increased effort is 2 PYs/year. This would increase in future years as more demands are placed on our system. Significant contract dollars would also be needed. Exact costs are not available at this time.

Other Region-wide Activities

Other activities may be undertaken at odd intervals during the watershed cycle. These include, among others, processing applications for new permits, reviewing CEQA and NEPA documents, reviewing and commenting on requests for Section 401 water quality certification, landfill regulation, site (including DOD/DOE) cleanups, well investigation program activities, leaking underground storage tank cleanups, routine public outreach, and responding to spills, complaints (unrelated to permits), and special requests from the Regional Board. Some of the other region-wide strategies and programs the Regional Board implements are described in more detail below.

BEACHES/COASTAL WATERSHED ACTIVITIES

This Region's coastal resources support many of our most valuable beneficial uses. Our beaches, from Ventura through Zuma, Malibu, Venice and Long Beach are world-renowned. The Region's coastal estuaries, dunes, and wetlands are nearly gone and what is left are highly degraded. These resources, while inherently valuable as natural resources, also have a high economic value to the State with many vacationers naming beaches and lakes as their prime vacation destination. These beaches and coastal resources are a huge tourist dollar generator.

Concurrently, our Region's ports and marinas are support valuable beneficial uses providing important avenues of trade as well as recreational boating opportunities and marine habitat. They too are impacted by the need to dredge and dispose of sediments often contaminated by upstream watershed sources.

It is clear the impacts to beaches, bays, coastal wetlands and estuaries, and near shore waters is especially critical to address from both an economic and ecological perspective. The Regional Board is focussing on protecting these resources through a combination of integrated coastal planning with an aggressive

3-36

effort to assess and control watershed loadings of key pollutants - pathogens, trash and sediment (particularly contaminated) - which continue to degrade coastal areas and increase the costs of dredging. Also part of this effort will be a WEBsite which will provide access to "realtime" pathogen data for our beaches. These efforts are described in greater detail under individual watersheds. As funding is located for these issues, they will be coordinated Beaches/Coastal Watersheds activities. Specific elements that have funding are described below.

Contaminated Sediment Long-term Management Strategy

The Los Angeles County's coastline includes two of the nation's largest commercial ports and several major marina complexes and small-vessel harbors. Maintenance of authorized depths in existing channels and berthing areas and expansion and modernization of ports, harbors, and marinas, requires periodic dredging in virtually all of these facilities. Some of the sediments dredged from these harbors contain elevated levels of heavy metals, pesticides, and other contaminants. In most cases, the concentrations of these contaminants do not approach hazardous levels. However, the sediments contain enough contaminants that they are not suitable for unconfined ocean disposal. Additionally, the State's Bay Protection and Toxic Cleanup Program has identified bays and estuaries containing areas with contaminated sediments. Remediation of these sites may require dredging and disposal of this material. Disposal of any contaminated dredged materials requires special management, such as placement in a confined aquatic disposal site, capping, or disposal in an upland site. Additionally, some ports and harbors have considered other management techniques, such as treatment and beneficial re-use.

Recently, the ports and harbors have delayed or canceled several dredging projects because of contaminated sediment issues. The regulatory agencies evaluated disposal options for these projects on a case-by-case basis without the benefit of a regional perspective on management alternatives, cumulative impacts, and long-term solutions to prevent re-contamination of sediment. This approach has led to public concern over the ecological and human health implications of contaminated dredged material disposal. To resolve these issues, the regulatory and resource agencies, ports and harbors, environmental groups, and other interested parties agreed to establish a task force. The mission of the Contaminated Sediment Task Force (CSTF) is to prepare a Contaminated Sediment Long-Term Management Strategy (Strategy) for the Los Angeles region (limited to Los Angeles County). Past projects suggest that the major sources of contaminated dredge material will continue to be Marina del Rey Harbor, the ports of Los Angeles and Long Beach, and the mouth of the Los Angeles River.

The members of the CSTF agreed that the Strategy will consider confined aquatic and upland disposal, sediment treatment, beneficial re-use, other management techniques, and contamination source control. The CSTF agreed on a number of goals including identifying the scope of the contaminated sediment problem, an analysis of management and disposal alternatives, development of a unified regulatory approach, and identify inputs of contaminants to coastal waters and ongoing regional efforts to reduce such inputs with a view towards promoting efforts that would reduce the inflow of contaminants. Initially, the CSTF will work with existing watershed management programs.

The CSTF was established through a Memorandum of Understanding (MOU) among the state and federal agencies with regulatory jurisdiction over dredging and disposal activities, as identified by SB 673, and other agencies representing ports, harbors, and marinas. The following agencies are signatory to that MOU: U.S. Army Corps of Engineers; U.S. Environmental Protection Agency; California Coastal

Commission; Regional Water Quality Control Board, Los Angeles Region; County of Los Angeles Department of Beaches and Harbors; City of Long Beach; Port of Long Beach; and Port of Los Angeles.

The CSTF will carry out its operation by two main committees (Executive and Management Committees), and five strategy development committees (Watershed Management and Source Reduction, Aquatic Disposal and Dredging Operations, Upland and Beneficial Re-use, Sediment Screening Thresholds, and Implementation Committees). The membership of the Management Committee includes those parties that signed the MOU and one organization selected to represent the environmental community (Heal the Bay). This committee is the main decision-making group with the CSTF. The Executive Committee consists of the chief executives of the four major agencies that regulate and manage dredging and disposal in Southern California. This committee will facilitate final agency concurrence, adoption, and implementation of the completed strategy. The strategy development committees will develop specific elements of the long-term management plan.

The CSTF has developed and is implementing an Interim Dredge Material Management Plan and is required to complete the Contaminated Sediment Long-Term Management Strategy by January 1, 2003. The program is funded at the Regional Board and the Coastal Commission at 1 PY each per year over a five-year time period. The CSTF received \$2,033,000 from the legislature to conduct studies to answer specific questions and fill data gaps necessary to allow completion of the long-term management plan.

The CSTF has a web site which may be consulted for additional information: <u>http://www.ceres.ca.gov/coastalcomm/sediment/sdindex.html</u>.

Regional Monitoring of Ocean Waters

The Southern California Bight Pilot Project conducted a survey in 1994 to assess the spatial extent and magnitude of ecological disturbances on the mainland shelf between Point Conception in Central California to the California-Mexico border. The survey was a cooperative effort between four large discharger agencies (City of Los Angeles, County Sanitation Districts of Los Angeles County, Orange County Sanitation District, and City of San Diego), regulators (U.S. Environmental Protection Agency, State Water Resources Control Board, and Los Angeles, Santa Ana, and San Diego Regional Water Quality Control Boards), as well as the Southern California Coastal Water Research Project, and the Santa Monica Bay Restoration Project. Monitoring focused on benthic infauna, sediment chemistry, sediment toxicity, demersal fish/invertebrate populations (trawling), water quality (CTD measurements), and bioaccumulation (fish tissue with species not consumed by humans). Final reports were published in 1998.

The Santa Monica Bay Restoration Project has developed a conceptual framework for ecosystem monitoring within Santa Monica Bay. Some components of this framework are being utilized. In1995, a regional sampling program was implemented for bacteriological monitoring at shoreline and inshore stations with high recreational use within the bay (a cooperative effort by City of Los Angeles, County Sanitation Districts of Los Angeles County, and Los Angeles County Department of Health Services).

Work on a regional sampling program to assess the loadings of contaminants entering the bay is also continuing. In the meantime, the Southern California Coastal Water Research Project (SCWRP) is working on a model POTW monitoring program for the four largest southern California dischargers (City of Los Angeles, Los Angeles County Sanitation Districts, Orange County Sanitation District, and City of

Section 4 . Appendices

With an anticipated near-term augmentation need of 14-19 PYs/year, we are actively seeking funds for this effort.

If we were required to redirect other resources (assuming we had the flexibility, which for the most part we don't), it would have a disastrous impact on our other programs. This magnitude of redirection would require almost a 50% reduction in our NPDES program which is already severely underfunded based on the number of facilities we regulate. Alternatively, we could cease all enforcement efforts and about one-third of our surface water regulatory program. None of these are acceptable alternatives.

Watershed	Pollutants	Monitoring/ Assessment	TMDL Develop -ment	Implement- ation Plan Develop- ment	Basin Plan Amendment	TOTAL (PYs)	Contracts (\$)
Calleguas Creek	Salts, pesticides, PCBs	0.8	2.4	0.4	0.4	4.0	\$125,000
Santa Monica Bay	Coliform, nutrients, PCBs, Metals	1.2	2.8	0.8	0.4	5.2	\$225,000
LA River	Metals		0.3	0.2		0.5	\$50.000
Dominguez Channel/LA -LB Harbors	none scheduled for FY02/03 (startup work)						
Ventura Coastal WMA	PAHs, zinc		1.7	0.2		1.9	\$60,000
Los Cerritos WMA	Pesticides, metals, PAHs, NH3	0.2	3.4	0.2		3.8	\$125,000
Santa Clara River	Chloride, eutroph., trash	0.4	1.2	0.2		1.8	\$50,000
San Gabriel River	Nitrogen, Coliform	0.4	0.7	0.4	0.2	1.7	\$40,000
Ventura River	Eutroph.	0.4			0.2	0.6	
Channel Islands	no 303(d) waters						
TOTALS		3.4	12.5	2.4	1.2	19.5	\$675,000

Near-term Annual (FY04	4/05) TMDL Waters	hed Resource Needs (PV	's and Contract Dollars)
TICAT-COM AIMUAL (T. T. C.			s and contract Donais/

Additionally, 1 PY each is needed for a region-wide data compiler/interpreter/report-writer and a public outreach person to coordinate workshops and meetings regarding 303(d) list topics.

As has been mentioned many times previously, a major impediment to completing these TMDLs per a 13-year schedule is the less than adequate resources for this program.

	r	1	Y	1	· · · · · · · · · · · · · · · · · · ·	1	· · · · · · · · · · · · · · · · · · ·
Watershed	Pollutants	Monitoring/ Assessment	TMDL Develop -ment	Implement- ation Plan Develop- ment	Basin Plan Amendment	TOTAL (PYs)	Contracts (\$)
Calleguas Creek	Salts, pesticides, nutrients	0.8	1.9	0.6	0.4	2.8	\$125,000
Santa Monica Bay	Coliform, nutrients, trash, PCBs, Metals	0.6	4.9	0.8	0.6	6.9	\$225,000
LA River	Coliform, nitrogen, trash, metals	1.2	0.9			2.1	\$50.000
Dominguez Channel/LA -LB Harbors	coliform	0.4			0.2	0.6	
Ventura Coastal WMA	Coliforms	0.4	•		0.2	0.6	
Los Cerritos WMA	NH3	***	0.5			0.5	
Santa Clara River	Eutroph., coliform, nitrogen	0.8	1.2		0.4	2.4	\$40,000
San Gabriel River	Nitrogen, metals, coliform	1.0	1.2.	0.2	0.4	2.8	\$50,000
Ventura River	Eutroph.		0.3	0.2		0.5	\$50,000
Channel Islands	no 303(d) waters			 -			
TOTALS		5.2	10.0	108	2.2	19.2	\$530,000

Near-term Annual (FY03/04) TMDL Watershed Resource Needs (PYs and Contract Dollars)

Additionally, 1 PY each is needed for a region-wide data compiler/interpreter/report-writer and a public outreach person to coordinate workshops and meetings regarding 303(d) list topics.

As has been mentioned many times previously, a major impediment to completing these TMDLs per a 13-year schedule is the less than adequate resources for this program.

The following three tables summarize our near-term annual TMDL watershed resource needs (PYs and contract dollars) for the next three fiscal years, beyond what we expect to receive with current funding levels. These needs are also reflected in our resource allocation matrices (for the out-years). It should be emphasized that we see need for an additional 14.8 PYs during the current fiscal year (FY01/02).

Watershed	Pollutants			Basin Plan Amendment	TOTAL (PYs)	Contracts (\$)	
Calleguas Creek	nitrogen, salts, chloride	0.3	1.6	0.2	0.4	2.5	\$50,000
Santa Monica Bay	Coliform, nutrients, trash, metals	0.2	3.4	0.2	0.4	4.2	\$230,000
LA River	Coliform, nitrogen, trash	0.4	0.7	0.4	0.4	1.9	\$100,000
Dominguez Channel/LA -LB Harbors	Coliforms	0.2	0.3	0.2	0.4	1.1	\$50,000
Ventura Coastal WMA	Coliform,	0.2	0.3	0.2		0.7	
Los Cerritos WMA	none scheduled for FY00/01	0.2				0.2	
Santa Clara River	Coliform, nitrogen,	0.2	1.1	0.4	0.4	2.2	\$100,000
San Gabriel River	Nitrogen, metals,	0.4	0.9	0.1		1.4	\$200,000
Ventura River	Eutroph.	0.2	0.9	0.2		1.3	\$50,000
Channel Islands	no 303(d) waters	0.2				0.2	
TOTALS		2.5	9.2	1.9	2.0	15.6	\$780,000

Near-term Annual (FY02/03) TMDL Watershed Resource Needs (PYs and Contract Dollars)

Additionally, 1 PY each is needed for a region-wide data compiler/interpreter/report-writer and a public outreach person to coordinate workshops and meetings regarding 303(d) list topics.

As has been mentioned many times previously, a major impediment to completing these TMDLs per a 13-year schedule is the less than adequate resources for this program.

nonpoint source activities are still minimal. Specific TMDL resource needs for the next three fiscal years are defined in the resource planning matrix in the next section of this document. In general, depending on the watershed, it is anticipated that 0.5 -2.0 PYs/watershed more will be needed at a minimum to make additional headway on TMDLs and implementation of our nonpoint source strategy (as well as augment point source regulation, where needed); this need will increase as we add more TMDLs in the next two years to fully accomplish our TMDL mandate. Additionally, AB1740 (Ducheny) was enacted in 2000 and requires that to the extent interest is expressed by the public, and resources are available, each regional Board shall establish for each watershed where a water body is listed as impaired, an Advisory Committee consisting of the public and interested stakeholders who wish to be involved in the process of adoption and implementation of the corrective actions necessary to eliminate the impairment.

However, with a seemingly impossible workload before us, there is a reasonable and logical way to collapse or group TMDLs to make the most effective use of resources we currently have and any which we may obtain in the future. This is largely due to the fact that some of the "pollutants" for which a water may be listed are actually "effects" of pollutants. Table 7 reflects this collapsed approach. For example, many reaches of the Los Angeles River are listed for ammonia. Some of the same reaches are listed for pH problems while other reaches are listed for algae, scum, and odors. It is very likely the presence of these "pollutants" are interrelated. Excessive nitrogen (reflected here as high levels of ammonia) may lead to a condition of eutrophication (excessive nutrient loading) which can influence pH levels as well as promote increased algal growth. Scum may be evident due to floating algal material and odors may result when excessive algae starts to die off. Thus, it is reasonable to group together these TMDLs (calling it a "nitrogen and related effects" TMDL) and approach the problem by determining the sources of nitrogen loading into the watershed and the appropriate allocations in order to reduce loadings.

Another example relates to the Malibu Creek Watershed. Many of its reaches are listed as impaired due to coliform. Other reaches are listed for swimming restrictions or shellfish harvesting advisories (an effect of elevated coliform levels). It is reasonable to group together these various reaches and "pollutants" together when performing a TMDL. USEPA has produced a number of documents relating to TMDL development; these may be found on the Internet at <u>http://www.epa.gov/owow/tmdl/</u>.

<u>Table 7A</u> lists all of the TMDLs in the Region as well as a schedule for completion. All TMDLs must be completed by 2011 (as requested by U.S. EPA and State Board and per a consent decree). <u>Table 7B</u> lists all TMDLs that we will have started in the next five years (although some will be completed after that time period). It also gives more detail about the scheduling of activities such as actual TMDL development, formation of implementation strategies, and Basin Plan amendments for the next three fiscal years. More information on TMDLs scheduled for each watershed may be found in the appropriate watershed section.

Funding Needs For Non-TMDL Programs (Watershed and Regionwide Activities)

This table presents resource needs (FY02/03) which are non-TMDL-related for watershed and regionwide activities. TMDL resource needs are described later in this section of the document.

Water- shed	Monitoring/ Special studies/ data handling	WQA	Standards/ planning	NPDES	Storm- water	Non- Chapter 15	NPS strategy imple- mentation	Wet- lands	TOTAL (PYs)	Con- tracts (\$)
Santa Clara River	0.2	0.3	0.7	1.2	1.0	0.75	1.8	1.8	7.75	45,000
Calle- guas Creek	0.3	0.4	0.5	1.1	0.7	0.65	1.8	1.6	7.05	10,000
Domin- guez Ch. & LA/LB Harbor	0.3	0.75	0.2	0.8	1.2	0.5	1.0	1.3	5.3	
Santa Monica Bay	0.2		0.5	5.2	2.0	3.0	1.8	1.4	14.1	210,000
Los Angeles River	0.3		0.5	1.4	1.9	0.5	1.8	1.5	7.9	220,000
San Gabriel River	0.3	*** ·	0.5	1.9	1.9	0.5	1.8	1.4	8.3	25,000
Los Cerritos	0.1	*	0.2	0.2 .	0.3	0.1	0.9	1.3	3.1	
Channel Islands		***	0.1	0.1		0.1	0.1		0.4	
Ventura River	0.1	0.2	0.2	0.4	0.3	0.1	1.0	1.4	3.7	
Misc. Ventura Coastal	0.2	0.3	0.2	0.7	0.7	0.3	1.0	1.3	4.7	\$10,000
Region- wide			0.4	0.3		0.5	1.2	0.9	3.0	200,000

TMDL Scheduling And Development

Table 7 (in <u>Appendix 4.7</u>) shows 303(d) listed waterbodies/reaches by watershed. Clearly, there are a large number of waters in the Region which are impaired by a number of constituents (764 individual impairments were listed in the submittal to State Board). The overriding problem associated with TMDL development needs to be reiterated here, namely, staff resources at the Regional Board to either directly conduct or be involved in stakeholder-led TMDL investigations and in general stay dedicated to

the existence and spatial extent of monitoring. Using this approach, the Santa Monica Bay/Palos Verdes Shelf, parts of, Consolidated Slip/Dominguez Channel, Cabrillo Pier, Mugu Lagoon/Calleguas Creek, McGrath Lake, Los Angeles River Estuary, Marina Del Rey, and Marina Del Rey Entrance Channel were identified as candidate toxic hot spots. A number of other waters were identified as sites of concern.

State Board adopted a statewide, consolidated cleanup plan in June 1999 with Office of Administrative approval following in November 1999. Regional cleanup plans deal specifically with high priority candidate toxic hot spots; detailed cleanup plans were not required for moderate priority candidate toxic hot spots or sites of concern although listed in the document. Identified remediation/cleanup alternatives for toxic hot spots range from specific actions such as in-situ capping, issuing waste discharge requirements, or dredging to more regional/watershed activities such as long-term management of contaminated sediments or proactive application of the watershed management approach as a preventive measure. At this point, no specific funding source has been identified to pay for remediation activities although potential funding mechanisms are addressed in the statewide consolidated cleanup plan. The best chance for obtaining funds for cleanup appears to be through the use of Supplemental Environmental Projects (SEPs) from enforcement actions or by partnering with other groups within the context of the watershed management approach to take advantage of local efforts. Funding for staff resources ended in June 1999.

After the Consolidated Plan was approved, the Regional Board was required to reevaluate WDRs in compliance with Water Code Section 13395. The reevaluation was to consist of (1) an assessment of the WDRs that may influence the creation or further pollution of the known toxic hot spot; (2) an assessment of which WDRs need to be modified to improve environmental conditions at the known toxic hot spot; and (3) a schedule for completion of any WDR modifications deemed appropriate. We evaluated WDRs associated with high priority known toxic hot spots (i.e., Palos Verdes Shelf, Consolidated Slip, Cabrillo Beach, Mugu Lagoon, McGrath Lake) and did not identify any existing WDRs which required modifications Similarly, we did not need to modify any WDRs associated with moderate and low priority known toxic hot spots. As we renew, modify or issue new WDRs, we need to include a finding that the discharge may contribute to the pollution present at the toxic hot spot.

The program also has a website which may be consulted for additional information: <u>http://www.swrcb.ca.gov/bptcp</u>.

which will probably keep most of the original framework created by the Bay Restoration Project, but expand it throughout the region. An inventory of coastal water quality monitoring programs has been prepared for Southern California with the assistance of SCCWRP; it can be accessed at: <u>http://www.sfei.org/camp</u>.

Other Regional Monitoring Programs (SMW/TSMP and BPCTP)

<u>State Mussel Watch/Toxic Substances Monitoring Programs (SMW/TSMP)</u>: Water column monitoring for toxic substances can be unreliable since toxic substances are often transported intermittently and can be missed with standard "grab" sampling of water. In addition, harmful levels of toxicants are often present in such low concentrations that detecting them can be difficult and expensive. In some cases, a more realistic and cost-effective approach is to test the flesh of fish and other aquatic organisms that bioaccumulate these compounds in their tissues and concentrate toxicants through the food web.

In 1977, two biomonitoring programs were initiated by State Board: the Toxic Substances Monitoring and State Mussel Watch Programs. The Los Angeles Region is active in both programs which are implemented jointly by the State Board and the California Department of Fish and Game. Tissue samples collected under the TSMP are usually fish but can also include benthic invertebrates. The tissue is analyzed for trace metals and synthetic organic chemicals. The fish are generally collected from inland fresh waters but are occasionally collected from estuaries. The SMWP provides similar documentation of the quality of coastal marine and estuarine waters. Mussels, which are sessile (attached) bivalve invertebrates, serve as indicator organisms and provide a localized measurement of water quality, as they accumulate trace metals and synthetic organic chemicals in their tissues. Mussels are generally transplanted into the test site from "clean" areas of the state (generally Bodega Bay) although occasionally local, "resident" mussels are collected. Other types of shellfish can be used at times and sediments have, at times, been collected. The focus of TSMP sampling in the region has tended to be trend monitoring while the SMWP has been used more for "hot spot" identification although with lesser resources available in recent years, the SMWP has moved away from hot spot identification in favor of long-term trend monitoring at fewer sites in recent years. Data from these two programs have been critical in determining beneficial use impairments in coastal waters.

For FY02/03, the SWMP will seek to maintain a number of "long-term" sites in the LA/LB Harbor area as well as along the open coast in Santa Monica Bay. The TSMP will look toward evaluating targeted watersheds for this fiscal year, namely, the San Gabriel River (mostly in the estuary) and the Los Cerritos Channel Watershed.

<u>Bay Protection and Toxic Cleanup Program (BPTCP)</u>: In 1989, state legislation added Sections 13390 through 13396 to the California Water Code which established the BPTCP. The program has four main goals: 1) to provide protection of existing and future beneficial uses of bays and estuarine waters, 2) to identify and characterize toxic hot spots, 3) to plan for cleanup or other mitigating actions of toxic hot spots, and 4) to develop effective strategies to control toxic pollutants, abate existing sources of toxicity, and prevent new sources of toxicity.

While in its identification and characterization phase, the program implemented regional monitoring at each of the coastal Regions. Sediment toxicity tests, chemical analyses, and benthic community surveys were used to classify each bay or estuarine waterbody. Waters were generally "pre-screened" for contamination using toxicity tests; if enough was found, more intensive monitoring followed to confirm

San Diego). The final report containing recommendations for the design of monitoring programs for major ocean dischargers should be released in early 2002.

A second regional survey of the Southern California Bight was conducted in 1998. Rather than simply repeating the 1994 survey, the participants in the 1998 survey agreed to expand the monitoring program to include a larger geographic scope (including enclosed bays, harbors and estuaries, the Mexican coastline south of California, and offshore channel islands), new monitoring components (microbiology, greater emphasis on stormwater runoff impacts) and additional participants (small point source dischargers, stormwater groups and other interested parties, including volunteer monitoring programs being implemented by environmental organizations). Most of the sampling occurred over a six-week period from late July to early September, although certain components (water quality, microbiology) were performed during different time periods. Sampling of benthic infauna and sediment chemistry took place at approximately 250 stations, sediment toxicity at approximately 200 stations, and demersal fish/invertebrate populations and bioaccumulation at approximately 175 stations. The microbiology sampling was conducted at approximately 250 stations once per week over a 5-week period in August-September 1998 (dry season) and February-March 1999 (wet season). The water quality component included sampling once during dry weather (September-October) and twice during wet weather along several transect lines throughout the Bight.

As the monitoring data becomes available, it will be analyzed and discussed by the subcommittees and Steering Committee of the Bight'98 project, which include representatives from the participating agencies. Final reports are published as the data analysis is completed. The final reports for the microbiology and toxicity studies have been released; other reports should come out in 2002 (e.g., water quality, demersal fish/macroinvertebrate abundance, sediment chemistry, benthic infaunal communities and bioaccumulation) due to the longer time period required to analyze these types of samples. More information about the Bight and other related projects may be found on the SCWRP webpage http://www.sccwrp.org/.

USEPA's Environmental Monitoring and Assessment Program (EMAP) first visited the Bight to conduct regional monitoring in 1994, contributing to the funding of the Southern California Bight Pilot Project. However, EMAP was unable to provide funding for the Bight'98 survey. Planning should begin soon to conduct another bight-wide regional survey in 2003 and EMAP is planning to participate in this effort.

Coastal Fish Contamination Program

Governor Wilson's Executive Order W-162-97 (issued October 8, 1997) required Cal/EPA to inventory existing ocean and coastal water quality monitoring programs and make recommendations for a comprehensive program for monitoring water quality and reducing pollution within coastal watersheds, bays, estuaries, lagoons and nearshore ocean waters. The State Water Resources Control Board was assigned the responsibility to implement this mandate (funded by AB 1581 and AB 1429). SB 753 required the SWRCB to establish a statewide monitoring program to assess human health risks associated with recreational fishing and seafood consumption. A screening study was initiated during 1999 to assess approximately ten sites and supplement the information already available for Santa Monica Bay. However, oceanic conditions associated with an El Nino event precluded adequate collection of fish samples during 1999, so the screening study was extended into 2000. Sampling during 2001 and 2002 is geared towards collecting additional data for areas where fish tissue contamination levels were high. The ultimate goal is to develop a regional (Region 4 coastline, not just Santa Monica Bay) sampling program,

THIS PAGE INTENTIONALLY LEFT BLANK

Discharger*	Facility	City	NPDES No.	WDID No.	CI No.	Rating	Order No.	Exp.or Review Date	Design Q (MGD)	Baseline Q (MGD)	Waste Type
Domiguez Channel WMA								<u> </u>			
Majors											
Atlantic Richfield Company	Carson Refinery	CARSON	CA0000680	4B192010008	5424	2A	01-078	5/24/06	7.5700	0.2820	DCNWTRS
Equilon Enterprises, LLC	Carson Plant	CARSON	CA0000809	48192108004	6108	2B	00-165	11/9/05	28.2000	0.3000	DSTORMS
Equilon Enterprises, LLC	L.A. Refining Co. (Wilmington)	WILMINGTON	CA0003778	4B192121001	5427	1A	99-093	9/16/04	2.8800	2.8800	HCONTAC
LA City Bureau of Sanitation	Terminal Island WWTP	SAN PEDRO	CA0053856	4B190106005	2171	1A	93-014	2/10/98	30.0000	20.0000	DDOMEST
Long Beach City Of	Long Beach City	LONG BEACH	CAS004003	4B190105032	8052	1 A	99-060	6/29/04	0.0000	0.0000	DSTORMS
Long Beach Generation LLC	Long Beach Generation Station	LONG BEACH	CA0001171	4B192111002	5764	1A	94-130	11/10/99	777.1560	265.0000	DNONCON
Los Angeles City of DWP	Harbor Generating Station	WILMINGTON	CA0000361	4B193500004	2020	1A	95-027	1/10/00	170.0000	170.0000	DNONCON
Mobil Oil Corp.	Torrance Refinery, NPDES	TORRANCE	CA0055387	4B192079002	5742	1A	93-003	1/10/98	1.4000	0.6000	HSTORMS
Tosco Corp.	L.A.Refinery, Carson Plant	CARSON	CA0063185	4B192131026	7352	2A	01-174	4/10/06	11.1000	0.5800	DSTORMS
Tosco Corp.	L.A.Refinery, Wilmington Plant	WILMINGTON	CA0000035	4B192131002	6103	1A	93-019	3/10/98	20.0000	13.0000	HSTORMS
Tutor-Saliba Team	Alameda Mid-Corridor Trench Pj	LYNWOOD	CA0064351	4B191340001	8084	1A	99-143	12/31/01	18.0000	18.0000	DMISCEL
Minors											
AIR PRODUCTS AND CHEMICALS, INC	Hydrogen Plant & Related Fac.	WILMINGTON	CA0063363	4B191285001	7466	2 B	94-116	10/10/99	2.8000	2.8000	DSTORMS
Al Larson Boat Shop	Al Larson Boat Shop	TERMINAL ISLAND	CA0061051	4B192538001	6920	ЗA	97-079	5/10/02	0.0010	0.0010	DSTORMS
Arco C.Q.C. Kiln, Inc.	Arco C.Q.C. Kiln, Inc.	WILMINGTON	CA0059153	4B192208003	6571	2B	96-004	12/10/00	1.0360	1.0360	DSTORMS
Arco Products Co.	Marine Terminal 1,Berth 121,LB	LONG BEACH	CA0059285	4B192010015	6643	3C	00-089	6/10/05	0.1690	0.1690	DSTORMS
Atlantic Richfield Company	Carson Crude Oil Terminal	CARSON	CA0060232	4B192010019	6810	3C	97-075	5/10/02	0.5000	0.5000	DSTORMS
Atlantic Richfield Company	Long Beach Marine Terminal 3	LONG BEACH	CA0000451	4B192010003	6023	3C	95-141	9/10/00	0.1500	0.1500	DSTORMS
Atlantic Richfield Company	Long Beach Marine Terminal 2	LONG BEACH	CA0000442	4B192010018	6802	2B	97-006	12/10/01	2.0690	2.0690	DSTORMS
California Sulphur Co.	Sulfur Pelletizing, Wilmington	WILMINGTON	CA0059064	4B192143001	6546	2B	97-021	2/10/02	0.1110	0.1110	DSTORMS
Churchill Downs California Co.	Hollywood Park	INGLEWOOD	CA0064211	4B191303001	8100	зC	99-105	9/10/04	5.7000	5.7000	DMISCEL
Dayton Superior specialty Chem	Edoco .	CARSON	CA0002941	4B192034001	4420	зC	94-012	1/10/99	0.2661	0.2661	DSTORMS
Dow Chemical Co.	Long Beach Marine Terminal	LONG BEACH	CA0064165	4B192614001	7873	2B	98-019	2/10/03	0.0089	0.0089	DWSHWTR
Elixir Industries	Tank Leak-Elixir Industries	GARDENA	CA0062537	4B192575001	7104	3B	97-005	12/10/01	0.0060	0.0060	HCNWTRS
Equilon Enterprises, LLC	Carson Sulfur Recovery Plant	CARSON	CA0002020	4B192121002	1511	2C	00-113	6/10/05	0.6500	0.6500	DSTORMS
Equilon Enterprises, LLC	Mormon Island Marine Terminal	WILMINGTON	CA0003557	4B192108009	1596	3C	00-086	5/10/05	0.2000	0.2000	DSTORMS
ExxonMobil Oil Corporation	Southwestern Terminal-Area I	TERMINAL ISLAND	CA0003689	4B192079001	1558	ЗB	97-060	3/10/02	0.1500	0.1500	DPROCES

Discharger*	Facility	City	NPDES No.	WDID No.	CI No.	Rating	Order No.	Exp.or Review Date		Baseline Q (MGD)	Waste Type
ExxonMobil Refining Supply Co.	RAS#7-8712	TORRANCE	CA0063304	4B191015005	7394	1A	00-042	4/10/05	0.0010	0.0010	DMISCEL
Fairchild Holding Corp.	Tank Leak-Voi-Shan Redondo Bch	REDONDO BEACH	CA0060631	4B192525001	6841	3B	97-020	2/10/02	0.0384	0.0384	HCNWTRS
Gardena, City Of	Primm Mernorial Swimming Pool	GARDENA	CA0056413	4B190118001	4152	3C	95-097	7/10/00	0.0500	0.0200	DFILBRI
Harbor Cogeneration Company	Harbor Cogeneration Company	WILMINGTON	CA0060003	4B192520001	6797	2 B	97-053	4/10/02	0.2740	0.2740	DFILBRI
Hitco Carbon Composites, Inc	Hitco/Defence Prod Div,	GARDENA	CA0059048	4B192128001	6520	3C	01-041	2/10/06	0.0160	0.0150	DNONCON
Honeywell Inc.	Torrance Facility	TORRANCE	CA0058688	4B192354002	6417	3C	01-088	5/10/06	0.0360	0.0010	DNONCON
Honeywell Inc.	Tank Leak-Honeywell Inc.	GARDENA	CA0062162	4B191263001	7015	3B	97-022	2/10/02	0.0360	0.0360	HCNWTRS
Kinder Morgan (Former GATX)	Carson Terminal	CARSON	CA0056863	4B192238002	5244	2C	00-087	5/10/05	2.5000	2.5000	DSTORMS
Kinder Morgan (Former GATX)	Berth 172, L.A.Marine Terminal	WILMINGTON	CA0060178	4B192407002	6822	2C	95-091	7/10/00	0.0500	0.0500	DSTORMS
Kinder Morgan (Former GATX)	Los Angeles Harbor Terminal	SAN PEDRO	CA0055816	4B192238001	5935	2C	95-036	3/10/00	0.2500	0.1000	DSTORMS
Kinder Morgan (Former GATX)	San Pedro Marine Terminal	SAN PEDRO	CA0001911	4B192124001	4192	2C	96-010	2/10/01	0.5000	0.2230	DMISCEL
LA Co Dept of Public Works	Mun Separate Storm Sewer, MS4s	LOS ANGELES	CAS614001	4B190107099	6948	3C	96-054	7/10/01	0.0010	0.0010	DSTORMS
Long Beach City Of	Southeast Resource Recovery	LONG BEACH	CA0059544	4B190105017	6707	3C	97-084	7/10/98	0.1250	0.1250	DSTORMS
Los Angeles City of DWP	Olympic Tank Farm Skim Pond	WILMINGTON	CA0057568	4B190106051	6211	3C	95-066	6/10/00	0.3000	0.3000	DSTORMS
Los Angeles City of DWP	Harbor Steam Plant,N Skim Tank	WILMINGTON	CA0056383	48190106039	6004	3B	92-085	11/10/97	0.1420	0.1420	DSTORMS
Los Angeles City of DWP	Harbor G.S Marine Tank Farm	WILMINGTON	CA0057037	4B190106046	6155	3C	97-003	12/10/01	0.6000	0.6000	DSTORMS
Los Angeles County Parks & Rec	Lennox County Park	LOS ANGELES	CA0062766	4B191289001	7532	3C	96-029	4/10/01	0.0800	0.0800	DMISCEL
Metropolitan Stevedore Co.	Metropolitan Stevedore Co.	LONG BEACH	CA0057746	48192078001	5354	2C	97-078	5/10/02	0.9000	0.9000	DSTORMS
Morton International, Inc.	Tank Leak-Bee Chemical Co.	GARDENA	CA0060992	4B192539001	6922	ЗA	97-023	2/10/02	0.0020	0.0008	HCNWTRS
Morton International, Inc.	Morton Sait - Long Beach	LONG BEACH	CA0061476	48192543001	6949	3C	97-081	5/10/02	0.0240	0.0240	DSTORMS
Paktank Corp Los Angeles	Wilmington Liq. Bulk Terminals	WILMINGTON	CA0063177	4B199019002	7298	2B	95-041	3/10/00	0.5800	0.5800	HSTORMS
Paktank Corp Los Angeles	Petroleum & Chemical Terminal	WILMINGTON	CA0055247	4B199019001	5985	2C	94-036	4/10/99	0.0700	0.0700	DSTORMS
Permalite Repro Media Corp.	Permalite Repro Media Corp.	CARSON	CA0059871	4B192512001	6759	2B	96-067	8/10/01	0.0150	0.0150	DSTORMS
Petro Diamond Terminal Company	Marine Terminal, Berth 83, Lb	LONG BEACH	CA0059358	4B192197001	6677	3B	95-009	12/10/99	0.0500	0.0500	DSTORMS
Plaskolite West, Inc.	Continental Acrylics, Inc.	COMPTON	CA0060798	4B192533001	6895	3C	95-026	1/10/00	0.0017	0.0017	DCONTAC
Port of Los Angeles	New Dock Street Pump Statio	TERMINAL ISLAND	CA0064157	4B191310001	7856	3B	97-138	11/10/02	0.7244	0.7244	DMISCEL
Praxair, Inc.	Praxair, Wilmington	WILMINGTON	CA0001848	4B192140001	5428	2B	95-156	11/10/00	0.2160	0.2160	DCONTAC
Redman Equipment & Mfg Co	Torrance Heat Exchanger Mfg&Rp	TORRANCE	CA0058726	4B192090001	6465	3C	00-065	4/10/05	0.0520	0.0300	DSTORMS
San Pedro Boatworks	San Pedro Boatworks-Berth 44	SAN PEDRO	CA0061042	4B192536001	6918	3C	97-059	4/10/02	0.0230	0.0230	DSTORMS

Southern Ca. Marine Institute Southern Ca. Marine Institute TEFIMINAL ISLAND CA0058556 4B 19103S001 6322 3C 95-010 12/1099 0.0880 0.0380 DD Southwest Marine, Inc. Southwest Marine, Inc. TEFIMINAL ISLAND CA0002798 4B192109007 6078 2C 96-011 1/1001 0.0230 0.0230 0.0200 DO The Jankovich Co. Wilmignen And Terminal Island WILMINGTON CA0005181 4B192109007 6078 2C 96-011 1/1001 0.0200 0.0020 0	Discharger*	Facility	City	NPDES No.	WDID No.	CI No.	Rating	Order No.	Exp.or Review Date		Baseline Q (MGD)	Waste Type
Southwest Marine, Inc. TERMINAL ISLAND CA0006988 48192017002 Colt 38 95-143 10/1000 0.2130 0.2	Shore Terminal LLC	Wilmington Marine Terminal	WILMINGTON	CA0055263	4B192263001	5915	2B	95-072	5/10/00	0.0500	0.0030	DSTORMS
The Jankovich Co. The Jankovich CoBerth 74 SAN PEDRO CA0002798 4B192108007 6078 2C 96-011 1/1001 0.0020 0.0020 DS Tidelands Oil Production Co. Wilmington And Terminal Island WILMINGTON CA00051813 4B192203011 6080 2B 94-063 7/1099 7.0000 7.0000 DS Tockon Corp. Los Angeles Terminal West LOS ANGELES CA0005946 4B192031013 6773 2C 97-082 5/1002 0.0600 DS Tri fuinon Sealods, LLC Plant Nos. 1& 2 SAN PEDRO CA0005946 4B192057003 7697 2B 96-059 6/1001 0.1300 0.1300 HA TRW Inc. Hawthore Site HAWTHORNE CA005719 4B192023002 2165 3C 94-064 7/1099 1.3000 DS 0.8200 0.8200 0.8200 0.8200 0.8200 0.8200 0.8200 0.8200 0.8200 0.8200 0.8200 0.8200 0.8200 0.8200 0.8200 0.8200 0.8200 0.	Southern Ca. Marine Institute	Southern Ca. Marine Institute	TERMINAL ISLAND	CA0058556	4B191035001	6362	3C	95-010	12/10/99	0.0860	0.0860	DMISCEL
Tidelands Oil Production Co. Willmington And Terminal Island WILMINGTON CA000813 4819202301 6080 28 94-063 7/10.09 7.0000 7.0000 D Tris-Union Seafoods, LLC Plant Nos. 1 & 2 SAN PEDRO CA0000469 4819203001 5796 1C 97-077 5/1002 3.4000 0.6600 DS TRW Inc. Space Park Facility REDONDO BEACH CA005824 4819255703 7697 28 96-055 6/1001 0.1300 0.1300 0.1300 0.1300 0.1300 0.1300 1.3000 <td>Southwest Marine, Inc.</td> <td>Southwest Marine, Inc.</td> <td>TERMINAL ISLAND</td> <td>CA0000868</td> <td>4B192017002</td> <td>2061</td> <td>3B</td> <td>95-143</td> <td>10/10/00</td> <td>0.2130</td> <td>0.2130</td> <td>DNONCON</td>	Southwest Marine, Inc.	Southwest Marine, Inc.	TERMINAL ISLAND	CA0000868	4B192017002	2061	3B	95-143	10/10/00	0.2130	0.2130	DNONCON
Tosco Corp. Los Angeles Terminal West LOS ANGELES CA005896 4819203101 6773 2C 97.082 5/1002 3.4000 3.4000 D.0600 D.0700 Tri-Union Seafoods, LLC Plant Nos. 1 & 2 SAN PEDRO CA0000469 48192089001 5736 1C 97.077 5/1002 3.4000 0.1300 H.0600 TRW Inc. Space Park Facility REDONDO BEACH CA0063916 48192557002 7687 2B 96.059 6/1001 0.1300 0.1300 H.0600 D.0300 H.0200 H.44 H.44 H.44 H.01001 C.40063916 48192557002 7689 2B 96.050 6/1001 0.1300 H.3000 1.3000	The Jankovich Co.	The Jankovich CoBerth 74	SAN PEDRO	CA0002798	48192108007	6078	2C	96-011	1/10/01	0.0020	0.0020	DSTORMS
Tri-Union Seafoods, LLC Plant Nos. 1 & 2 SAN PEDRO CA0000469 4819209001 5786 1C 97-077 5/1002 3.4000 3.4000 N.000 TRW Inc. Space Park Facility REDONDO BEACH CA0063924 48192557003 7697 28 96-059 6/1001 0.1300 0.1600	Tidelands Oil Production Co.	Wilmington And Terminal Island	WILMINGTON	CA0001813	4B192023001	6080	2B	94-063	7/10/99	7.0000	7.0000	DSTORMS
TFW Inc. Space Park Fadility REDONDO BEACH CA0063924 4112257003 767 28 96-059 6/1001 0.1300 <td>Tosco Corp.</td> <td>Los Angeles Terminal West</td> <td>LOS ANGELES</td> <td>CA0059846</td> <td>4B192131013</td> <td>6773</td> <td>2C</td> <td>97-082</td> <td>5/10/02</td> <td>0.0560</td> <td>0.0600</td> <td>DSTORMS</td>	Tosco Corp.	Los Angeles Terminal West	LOS ANGELES	CA0059846	4B192131013	6773	2C	97-082	5/10/02	0.0560	0.0600	DSTORMS
TRW Inc. Hawthome Site HAWTHORNE CA0063916 48192557002 7698 28 96-060 6/1001 0.4320 0.4320 Hold Ultramar Inc. Marine Term, Berth 164 WILMINGTON CA0063916 48192557002 7698 28 96-060 6/1001 0.4320 0.4320 Hold United States Borax & Chem Cor Wilmington Plant WILMINGTON CA006397 48192120002 1449 2C 97-004 12/1001 2.1600 1.3000 1.3000 0.8200	Tri-Union Seafoods, LLC	Piant Nos. 1 & 2	SAN PEDRO	CA0000469	4B192089001	5796	1C	97-077	5/10/02	3.4000	3.4000	DNONCON
Ultramer Inc. Marine Term, Berth 164 WILLMINGTON CA0005719 4B192023002 2185 3C 94-064 71/10/99 1.3000 0.5020 1.3000 0.5020 1.3000 0.5020 1.3000 0.5020 1.3000 0.5020 1.3000 1.3000 0.5020 1.3000 1.3000 0.5020 1.3000 1.3000 0.5020 1.3000 0.5020 1.3000 0.5020 1.3000 0.5020 1.3000 0.5020 0.5120 1.11/10/99 0.8200	TRW Inc.	Space Park Facility	REDONDO BEACH	CA0063924	4B192557003	7697	2B	96-059	6/10/01	0.1300	0.1300	HCNWTRS
United States Borax & Chem Cor Wilmington Plant WILMINGTON CA0000787 4B192129002 1449 2C 97-004 12/1001 2.1600 2.1600 D. US Navy Defense Logistics Agen Defense Fuel Supply Pier 12 Lb LONG BEACH CA0002992 4B192129002 6877 3C 94-125 11/10/99 0.8200 0.8000 0.801 0.8014	TRW Inc.	Hawthome Site	HAWTHORNE	CA0063916	4B192557002	7698	2B	96-060	6/10/01	0.4320	0.4320	HCNWTRS
UNS Navy Defense Logistics Agen Defense Fuel Supply Pier 12 Lb LONG BEACH CA006046 4B190705002 6877 3C 94-125 11/10/99 0.8200 <th< td=""><td>Ultramar Inc.</td><td>Marine Term, Berth 164</td><td>WILMINGTON</td><td>CA0055719</td><td>4B192023002</td><td>2165</td><td>3C</td><td>94-064</td><td>7/10/99</td><td>1.3000</td><td>1.3000</td><td>DSTORMS</td></th<>	Ultramar Inc.	Marine Term, Berth 164	WILMINGTON	CA0055719	4B192023002	2165	3C	94-064	7/10/99	1.3000	1.3000	DSTORMS
Westside Concrete Co. Greene's Ready-Mixed Concrete TORRANCE CA0002992 4B192047001 6007 3C 95-070 5/10/00 0.0050 D.0050 D.0050 <thd.0050< th=""> <thd.0050< th=""></thd.0050<></thd.0050<>	United States Borax & Chem Cor	Wilmington Plant	WILMINGTON	CA0000787	4B192129002	1449	2C	97-004	12/10/01	2.1600	2.1600	HNONCON
Westway Terminal Company Westway Terminal-Berths 70-71 SAN PEDRO CA0002186 48192407001 5960 2C 97-139 7/10/00 0.1265 0.0105 0.0105 0.0105 0.0105 0.0105 0.0105 0.0105 0.0105 0.0105 0.0105 0.01265 0.0105<	US Navy Defense Logistics Agen	Defense Fuel Supply Pier 12 Lb	LONG BEACH	CA0060496	4B190705002	6877	3C	94-125	11/10/99	0.8200	0.8200	DSTORMS
General Arco Terminal #3 LONG BEACH CAG674001 4B196300136 8325 3C 97-047 4/10/02 0.7000 0.7000 NI California Water Service Co. Ht-Reservoir #1 TORRANCE CAG674001 4B196300053 7678 3C 97-047 4/10/02 0.0003 <td>Westside Concrete Co.</td> <td>Greene's Ready-Mixed Concrete</td> <td>TORRANCE</td> <td>CA0002992</td> <td>48192047001</td> <td>6007</td> <td>3C</td> <td>95-070</td> <td>5/10/00</td> <td>0.0050</td> <td>0.0050</td> <td>DSTORMS</td>	Westside Concrete Co.	Greene's Ready-Mixed Concrete	TORRANCE	CA0002992	48192047001	6007	3C	95-07 0	5/10/00	0.0050	0.0050	DSTORMS
Arco Terminal Services Corp.Arco Terminal #3LONG BEACHCAG6740014B19630013683253C97-0474/10/020.70000.7000NuCalifornia Water Service Co.Ht-Reservoir #1TORRANCECAG6740014B19630005376783C97-0474/10/020.00030.0003DUCalifornia Water Service Co.Station 203COMPTONCAG6740014B19630005476803C97-0474/10/020.00030.0003DUExxonMobil Oil CorporationSouthwestern Terminal IITERMINAL ISLANDCAG6740014B19630009880003C97-0474/10/024.50004.5000DUExxonMobil Oil CorporationSouthwestern Terminal-Area ITERMINAL ISLANDCAG6740014B19630009079523C97-0474/10/024.50004.5000DUKinder Morgan (Former GATX)Ht-Gatx, CarsonCARSONCAG6740014B1963001881563C97-0474/10/021.10001.1000DUKinder Morgan (Former GATX)Tank 23570, Carson TerminalCARSONCAG6740014B1963012882243C97-0474/10/020.95000.9500NUKinder Morgan (Former GATX)Liquid Terminals LLC - CarsonCARSONCAG6740014B19630012882243C97-0474/10/020.95000.9500NUKinder Morgan (Former GATX)Liquid Terminals LLC - CarsonCARSONCAG6740014B19630013583233C97-0474/10/020.75000.7500NU <td>Westway Terminal Company</td> <td>Westway Terminal-Berths 70-71</td> <td>SAN PEDRO</td> <td>CA0002186</td> <td>4B192407001</td> <td>5960</td> <td>2C</td> <td>97-139</td> <td>7/10/00</td> <td>0.1265</td> <td>0.1265</td> <td>DSTORMS</td>	Westway Terminal Company	Westway Terminal-Berths 70-71	SAN PEDRO	CA0002186	4B192407001	5960	2C	97-139	7/10/00	0.1265	0.1265	DSTORMS
California Water Service Co. Ht-Reservoir #1 TORRANCE CAG674001 4B19630053 7678 3C 97-047 4/10/02 0.0003 0.0003 DI California Water Service Co. Station 203 COMPTON CAG674001 4B196300054 7680 3C 97-047 4/10/02 0.0003 0.0003 DI ExxonMobil Oil Corporation Southwestern Terminal II TERMINAL ISLAND CAG674001 4B196300098 8000 3C 97-047 4/10/02 4.5000 4.5000 DI ExxonMobil Oil Corporation Southwestern Terminal-Area I TERMINAL ISLAND CAG674001 4B196300090 7952 3C 97-047 4/10/02 4.5000 4.5000 DI Kinder Morgan (Former GATX) Ht-Gatx, Carson CARSON CAG674001 4B19630018 8156 3C 97-047 4/10/02 1.1000 1.1000 DI Kinder Morgan (Former GATX) Tank 23570, Carson Terminal CARSON CAG674001 4B196300128 8224 3C 97-047 4/10/02 0.9500 NI Kinder Morgan (Former GATX) Tank 23570, Carson Terminal CARSON CAG67400	General											
California Water Service Co. Station 203 COMPTON CAG674001 4B196300054 7680 3C 97-047 4/10/02 0.0003 0.0003 DI ExxonMobil Oil Corporation Southwestern Terminal II TERMINAL ISLAND CAG674001 4B196300098 8000 3C 97-047 4/10/02 4.5000 4.5000 DI ExxonMobil Oil Corporation Southwestern Terminal-Area I TERMINAL ISLAND CAG674001 4B196300090 7952 3C 97-047 4/10/02 4.5000 4.5000 DI Kinder Morgan (Former GATX) Ht-Gabx, Carson CARSON CAG674001 4B19630018 8156 3C 97-047 4/10/02 0.0003 0.0000 DI Kinder Morgan (Former GATX) Ht-Gabx, Carson CARSON CAG674001 4B19630018 8156 3C 97-047 4/10/02 1.1000 1.1000 DI Kinder Morgan (Former GATX) Tank 23570, Carson Terminal CARSON CAG674001 4B196300135 8323 3C 97-047 4/10/02 0.9500 NE Kinder Morgan (Former GATX) Liquid Terminals LLC - Carson CARSON CAG674001	Arco Terminal Services Corp.	Arco Terminal #3	LONG BEACH	CAG674001	4B196300136	8325	3C	97-047	4/10/02	0.7000	0.7000	NMISCEL
ExxonMobil Oil Corporation Southwestem Terminal II TERMINAL ISLAND CAG674001 4B196300098 8000 3C 97-047 4/10/02 4.5000 4.5000 DI ExxonMobil Oil Corporation Southwestem Terminal-Area I TERMINAL ISLAND CAG674001 4B196300090 7952 3C 97-047 4/10/02 4.5000 4.5000 DI Kinder Morgan (Former GATX) Ht-Gabx, Carson CARSON CAG674001 4B196300118 8156 3C 97-047 4/10/02 6.0000 6.0000 DI Kinder Morgan (Former GATX) Carson Terminal CARSON CAG674001 4B196300118 8156 3C 97-047 4/10/02 1.1000 1.1000 DI Kinder Morgan (Former GATX) Tank 23570, Carson Terminal CARSON CAG674001 4B196300128 8224 3C 97-047 4/10/02 0.9500 0.9500 NI Kinder Morgan (Former GATX) Liquid Terminals LLC - Carson CARSON CAG674001 4B196300135 8323 3C 97-047 4/10/02 0.7500 0.7500 NI Kinder Morgan (Former GATX) Ht-Berth 172 WILMINGTON	California Water Service Co.	Ht-Reservoir #1	TORRANCE	CAG674001	4B196300053	7678	зC	97-047	4/10/02	0.0003	0.0003	DMISCEL
ExxonMobil Oil Corporation Southwestem Terminal-Area I TERMINAL ISLAND CAG674001 4B196300090 7952 3C 97-047 4/10/02 4.5000 4.5000 Discourd Kinder Morgan (Former GATX) Ht-Gatx, Carson CARSON CAG674001 4B19630004 7107 3C 97-047 4/10/02 6.0000 6.0000 Discourd Kinder Morgan (Former GATX) Carson Terminal CARSON CAG674001 4B196300118 8156 3C 97-047 4/10/02 1.1000 1.1000 Discourd Kinder Morgan (Former GATX) Carson Terminal CARSON CAG674001 4B196300128 8224 3C 97-047 4/10/02 0.9500 0.9500 NI Kinder Morgan (Former GATX) Tank 23570, Carson Terminal CARSON CAG674001 4B196300128 8224 3C 97-047 4/10/02 0.9500 0.9500 NI Kinder Morgan (Former GATX) Liquid Terminals LLC - Carson CARSON CAG674001 4B196300135 8323 3C 97-047 4/10/02 0.7500 0.7500<	California Water Service Co.	Station 203	COMPTON	CAG674001	4B196300054	7680	3C	97-047	4/10/02	0.0003	0.0003	DMISCEL
Kinder Morgan (Former GATX) Ht-Gatx, Carson CARSON CAG674001 4B19630004 7107 3C 97-047 4/10/02 6.0000 6.0000 DI Kinder Morgan (Former GATX) Carson Terminal CARSON CAG674001 4B196300118 8156 3C 97-047 4/10/02 1.1000 1.1000 DI Kinder Morgan (Former GATX) Tank 23570, Carson Terminal CARSON CAG674001 4B196300128 8224 3C 97-047 4/10/02 0.9500 0.9500 NI Kinder Morgan (Former GATX) Liquid Terminals LLC - Carson CARSON CAG674001 4B196300128 8224 3C 97-047 4/10/02 0.9500 0.9500 NI Kinder Morgan (Former GATX) Liquid Terminals LLC - Carson CARSON CAG674001 4B196300135 8323 3C 97-047 4/10/02 0.7500 0.7500 NI Kinder Morgan (Former GATX) Ht-Berth 172 WILMINGTON CAG674001 4B196300023 732 3C 97-047 4/10/02 1.5000 1.5000 DI Kinder Morgan (Former GATX) Ht-Berth 118-119 SAN PEDRO CAG6	ExxonMobil Oil Corporation	Southwestern Terminal II	TERMINAL ISLAND	CAG674001	4B196300098	8000	3C	97-047	4/10/02	4.5000	4.5000	DMISCEL
Kinder Morgan (Former GATX) Carson Terminal CARSON CAG674001 4B196300118 B156 3C 97-047 4/10/02 1.1000 1.1000 D Kinder Morgan (Former GATX) Tank 23570, Carson Terminal CARSON CAG674001 4B196300128 8224 3C 97-047 4/10/02 0.9500 0.9500 N Kinder Morgan (Former GATX) Liquid Terminals LLC - Carson CARSON CAG674001 4B196300135 8323 3C 97-047 4/10/02 0.7500 0.7500 N Kinder Morgan (Former GATX) Liquid Terminals LLC - Carson CARSON CAG674001 4B196300135 8323 3C 97-047 4/10/02 0.7500 <	ExxonMobil Oil Corporation	Southwestern Terminal-Area I	TERMINAL ISLAND	CAG674001	4B196300090	7952	3C	97-047	4/10/02	4.5000	4.5000	DMISCEL
Kinder Morgan (Former GATX) Tank 23570, Carson Terminal CARSON CAG674001 4B196300128 8224 3C 97-047 4/10/02 0.9500 0.9500 NI Kinder Morgan (Former GATX) Liquid Terminals LLC - Carson CARSON CAG674001 4B196300128 8224 3C 97-047 4/10/02 0.9500 0.9500 NI Kinder Morgan (Former GATX) Liquid Terminals LLC - Carson CARSON CAG674001 4B196300128 8323 3C 97-047 4/10/02 0.7500 <t< td=""><td>Kinder Morgan (Former GATX)</td><td>Ht-Gatx, Carson</td><td>CARSON</td><td>CAG674001</td><td>4B196300004</td><td>7107</td><td>3C</td><td>97-047</td><td>4/10/02</td><td>6.0000</td><td>6.0000</td><td>DMISCEL</td></t<>	Kinder Morgan (Former GATX)	Ht-Gatx, Carson	CARSON	CAG674001	4B196300004	7107	3C	97-047	4/10/02	6.0000	6.0000	DMISCEL
Kinder Morgan (Former GATX) Liquid Terminals LLC - Carson CARSON CAG674001 4B196300135 8323 3C 97-047 4/10/02 0.7500 0.7500 D. Kinder Morgan (Former GATX) Ht-Berth 172 WILMINGTON CAG674001 4B196300020 7291 3C 97-047 4/10/02 1.5000 D. 5000 D. Kinder Morgan (Former GATX) Ht-Berth 118-119 SAN PEDRO CAG674001 4B196300023 7332 3C 97-047 4/10/02 1.5000 D. Kinder Morgan (Former GATX) Ht-Berth 118-119 SAN PEDRO CAG674001 4B196300123 7332 3C 97-047 4/10/02 1.5000 D. Kinder Morgan (Former GATX) Gaffey Street Terminal SAN PEDRO CAG674001 4B196300119 8157 3C 97-047 4/10/02 0.2830 0.2	Kinder Morgan (Former GATX)	Carson Terminal	CARSON	CAG674001	4B196300118	8156	3C	97-047	4/10/02	1.1000	1.1000	DMISCEL
Kinder Morgan (Former GATX) Ht-Berth 172 WILMINGTON CAG674001 4B196300020 7291 3C 97-047 4/10/02 1.5000 D Kinder Morgan (Former GATX) Ht-Berth 118-119 SAN PEDRO CAG674001 4B196300023 7332 3C 97-047 4/10/02 1.5000 D Kinder Morgan (Former GATX) Ht-Berth 118-119 SAN PEDRO CAG674001 4B196300123 7332 3C 97-047 4/10/02 1.5000 D Kinder Morgan (Former GATX) Gaffey Street Terminal SAN PEDRO CAG674001 4B196300119 8157 3C 97-047 4/10/02 0.2830 0.2830 D	Kinder Morgan (Former GATX)	Tank 23570, Carson Terminal	CARSON	CAG674001	4B196300128	8224	3C	97-047	4/10/02	0.9500	0.9500	NMISCEL
Kinder Morgan (Former GATX) Ht-Berth 172 WILMINGTON CAG674001 4B196300020 7291 3C 97-047 4/10/02 1.5000 1.5000 D Kinder Morgan (Former GATX) Ht-Berth 118-119 SAN PEDRO CAG674001 4B196300023 7332 3C 97-047 4/10/02 1.5000 1.5000 D Kinder Morgan (Former GATX) Gaffey Street Terminal SAN PEDRO CAG674001 4B196300119 8157 3C 97-047 4/10/02 0.2830 0.2830 D	Kinder Morgan (Former GATX)	Liquid Terminals LLC - Carson	CARSON	CAG674001	4B196300135	8323	3C	97-047	4/10/02	0.7500	0.7500	IMISCEL
Kinder Morgan (Former GATX) Ht-Berth 118-119 SAN PEDRO CAG674001 4B196300023 7332 3C 97-047 4/10/02 1.5000 Discover Kinder Morgan (Former GATX) Gaffey Street Terminal SAN PEDRO CAG674001 4B196300019 8157 3C 97-047 4/10/02 0.2830 0.	Kinder Morgan (Former GATX)	Ht-Berth 172	WILMINGTON	CAG674001	4B196300020	7291	3C	97-047				DMISCEL
Kinder Morgan (Former GATX) Gaffey Street Terminal SAN PEDRO CAG674001 4B196300119 8157 3C 97-047 4/10/02 0.2830 0.2830 D	Kinder Morgan (Former GATX)	Ht-Berth 118-119	SAN PEDRO	CAG674001	4B196300023			97-047	4/10/02			DMISCEL
	Kinder Morgan (Former GATX)	Gaffey Street Terminal	SAN PEDRO	CAG674001	4B196300119	8157	3C /	97-047				DMISCEL
Los Angeles City of DWP Los Angeles Harbor WRP SAN PEDRO CAG674001 4B196300103 8045 3C 97-047 4/10/02 0.6000 0.6000 IM	Los Angeles City of DWP	Los Angeles Harbor WRP	SAN PEDRO	CAG674001	4B196300103	8045	3C	97-047				IMISCEL
Los Angeles City of DWP Harbor Repowering Proj2001 LOS ANGELES CAG674001 4B196300127 8236 3C 97-047 4/10/02	Los Angeles City of DWP	Harbor Repowering Proj2001	LOS ANGELES	CAG674001	4B196300127	8236	3C	97-047	4/10/02			

Discharger*	Facility	City	NPDES No.	WDID No.	CI No.	Rating	Order No.	Exp.or Review Date	Design Q (MGD)		Waste Type
Paktank Corp Los Angeles	Los Angeles Terminal	WILMINGTON	CAG674001	4B196300126	8221	3C	97-047	4/10/02	0.9500	0.9500	IMISCEL
Southern California Edison	EPTC Pipeline (Dominguez Ch)		CAG674001	4B196300109	8094	3C	97-047	4/10/02	0.4200	0.4200	IMISCEL
Southern California Edison	EPTC Pipeline (LA/LB Harbors)		CAG674001	4B196300110	8095	3C	97-047	4/10/02	0.4200	0.4200	IMISCEL
Southern California Edison	EPTC Pipeline (LA/LB Harbors)		CAG674001	4B196300110	8095	3C	97-047	4/10/02	0.4200	0.4200	IMISCEL
Tosco Corp.	Pier 'S', Port of Long Beach	LONG BEACH	CAG674001	4B196300130	824 9	3C	97-047	4/10/02	0.0540	0.0540	NMISCEL
Tosco Corp.	Ht-L. A. Refinery, Wilmington	WILMINGTON	CAG674001	4B196300024	7337	3C	97-047	4/10/02	14.0000	14.0000	DMISCEL
CALCLEAN INC.	Calclean Inc.	HAWTHORNE	CAG834001	4B196600146	8289	2B	97-046	4/10/02	0.0150	0.0150	IMISCEL
Defense Fuel Support Point	DFSP San Pedro-Pump House Area	SAN PEDRO	CAG834001	4B196600122	7565	2B	97-046	4/10/02	0.0026	0.0026	DCNWTRS
E & F Arco Gas Station	E & F Arco Gas Station	LAWNDALE	CAG834001	4A196600140	8234	2B	97-046	4/10/02	0.0290	0.0290	
Equilon Enterprises, LLC	Tank Leak-2186 Redondo Bch Bl.	TORRANCE	CAG834001	4B196600030	7366	2B	97-046	4/10/02	0.0144	0.0144	HCNWTRS
Syart Parking Structures, Inc.	Tank Leak-SYART PARKING STRUCT	GARDENA	CAG834001	4B196600036	7374	2B	97-046	4/10/02	0.0001	0.0001	HCNWTRS
TOSCO MARKETING COMPANY	76 Station #3768	LONG BEACH	CAG834001	4B196600151	8322	2 B	97-046	4/10/02	0.0750	0.0750	DCNWTRS
Unocal/Arco	Unocal/Arco Hawthome	HAWTHORNE	CAG834001	48196600153	8320	2B	97-046	4/10/02	0.0220	0.0220	HCNWTRS
Chromizing Company	Chromizing Company	GARDENA	CAG914001	4B196800035	8254	2B	97-044	4/10/02	0.0072	0.0072	IMISCEL
Port of Long Beach	Pier A Toe Drain Treatment Sys	LONG BEACH	CAG914001	4B196800029	8093	2B	97-044	4/10/02	0.1440	0.1440	HCNWTRS
Tesoro Petroleum	Target Store-290	GARDENA	CAG914001	4B196800023	8038	2B	97-044	4/10/02	0.0580	0.0580	IMISCEL
AboveNet Communications, Inc.	Silverado Aquifer Testing	EL SEGUNDO	CAG994001	4B196000551	8188	3C	97-045	4/10/02	0.0694	0.0694	IMISCEL
California Water Service Co.	Well #23201 & 23202	TORRANCE	CAG994001	48196000310	7781	3C	97-045	4/10/02	1.4400	1.4400	DMISCEL
California Water Service Co.	Wells 21902,27501,27701,27901	CARSON	CAG994001	48196000380	7846	3C	97-045	4/10/02	3.4080	3.4080	DMISCEL
California Water Service Co.	Well # 29801	LONG BEACH	CAG994001	48196000521	8133	3C	97-045	4/10/02	0.0255	0.0255	IMISCEL
Caltrans	Dominguez Channel Watershed	GARDENA	CAG994001	4B196000287	7732	3C	97-045	4/10/02	0.0004	0.0004	DMISCEL
City of Inglewood	City of Inglewood Water System	INGLEWOOD	CAG994001	4B196000564	8235	3C	97-045	4/10/02	0.7200		
LA Co Dept of Public Works	Dominguez Gap Barrier 1,2, &3	WILMINGTON	CAG994001	4B196000497	6089	3C	97-045	4/10/02	0.1440	0.1440	DMISCEL
LA Co Dept of Public Works	Dominguez Gap Barrier 1,2, &3	WILMINGTON	CAG994001	4B196000497	6089	3C	97-045	4/10/02	0.1440		DMISCEL
Long Beach City Of	The Port of Long Beach	LONG BEACH	CAG994001	4B196000585	8300	3C	97-045	4/10/02	0.0500		IMISCEL
Los Angeles City of DWP	Anaheim Emergency Storm Drain	LOS ANGELES	CAG994001	4B196000591	8332	3C	97-045	4/10/02	0.1440		NCNWTRS
Port of Long Beach	Former U. S. Navy Shipyard	TERMINAL ISLAND	CAG994001	4B196000537	8163	3C	97-045	4/10/02	0.2000		IMISCEL
Port of Long Beach	Port Access Demonstration	LONG BEACH	CAG994001	4B196000179	7510	3C	97-045	4/10/02	0.0720		DMISCEL
Port of Long Beach	Piers G/J Terminal Project	,	CAG994001	4B196000586	8318	3C	97-045	4/10/02	0.0500		

Discharger*	Facility	City	NPDES No.	WDID No.	Ci No.	Rating	Order No.	Exp.or Review Date	Design Q (MGD)	Baseline Q (MGD)	Waste Type
Southern California Water Co.	Southwest District	CARSON	CAG994001	4B196000394	7878	3C	97-045	4/10/02	11.5200	11.5200	DMISCEL
Southern California Water Co.	Ocean Gate Well	HAWTHORNE	CAG994001	4B196000447	7959	3C	97-045	4/10/02	2.1600	2.1600	DMISCEL
Southern California Water Co.	Dalton Well	GARDENA	CAG994001	4B196000486	8014	3C	97-045	4/10/02	2.1600	2.1600	NMISCEL
Ultramar Inc.	Ultramar DWP Marine Tank Farm	WILMINGTON	CAG994001	4B196000592	8334	3C	97-045	4/10/02	0.0300	0.0300	DCNWTRS
Water Repenishment Dist Of S.C	West Basin Observation Well	TORRANCE	CAG994001	4B196000162	7470	3C	97-045	4/10/02	0.0360	0.0360	DMISCEL
Los Angeles City of DWP	Los Angeles Harbor WRP	SAN PEDRO	CAG994002	4B196100023	7929	3B	97-043	4/10/02	0.4800	0.4800	DMISCEL
Los Angeles City of DWP	Harbor Repowering Project 2001	LOS ANGELES	CAG994002	4B196100064	8225	3B	97-043	4/10/02	0.0100	0.0100	NMISCEL
Port of Long Beach	Henry Ford Sewer Pump Station	LONG BEACH	CAG994002	4B196100016	7889	3 B	97-043	4/10/02	0.1000	0.1000	DMISCEL
Southern California Edison	EPTC Pipeline (Dominguez Ch)		CAG994002	4B196100039	8124	3 B	97-043	4/10/02	0.0720	0.0720	DMISCEL
Southern California Edison	EPTC Pipeline (LA/LB Harbors)		CAG994002	4B196100041	8126	3 B	97-043	4/10/02	0.0720	0.0720	DMISCEL
Southern California Edison	EPTC Pipeline (LA/LB Harbors)		CAG994002	4B196100041	8126	3 B	97-043	4/10/02	0.0720	0.0720	DMISCEL
Southern California Water Co.	Chicago & Compton Doty Wells	LAWNDALE	CAG994002	4B196100026	7958	3B	97-043	4/10/02	1.4400	1.4400	DMISCEL
Southern California Water Co.	Yukon No. 5	INGLEWOOD	CAG994002	4B196100068	8026	3 B	97-043	4/10/02	2.5000	0.9500	HCNWTRS
Southern California Water Co.	Southern No. 6	GARDENA	CAG994002	4B196100067	8227	3B	97-043	4/10/02	2.5000	0.9500	HCNWTRS
Tosco Corp.	Pier 'S', Port of Long Beach	LONG BEACH	CAG994002	4B196100060	8195	3B	97-043	4/10/02	1.2960	1.2960	DCNWTRS
AIR PRODUCTS AND CHEMICALS, INC	Carson Hydrogen Plant	CARSON	CAG994003	4B196400054	8061	3C	98-055	5/10/03	0.1000	0.1000	DNONCON
Pacifica Companies	Wyndham Hotel at L.A. Airport	LOS ANGELES	CAG994003	4B196400060	4581	3C	98-055	5/10/03	0.0020	0.0020	IMISCEL
Southern California Water Co.	Goldmedal Plant	HAWTHORNE	CAG994003	4B196400037	7916	3C .	98-055	5/10/03	0.0450	0.0450	DMISCEL
Southern California Water Co.	Truro Fe & Mn Filtration Plant	INGLEWOOD	CAG994003	4B196400045	8027	3C	98-055	5/10/03	0.0600	0.0600	NFILBRI

*General permit dischargers will be reviewed and may not be "renewed" but allowed to continue with enrollment

CAG834001 7	DDOMEST 1	NMISCEL 5
CAG994001 18	DMISCEL 33	IMISCEL 14
CAG994003 4	DPROCESS 1	DWSHWTR 1
CAG674001 20	HCNWTRS 12	NCNWTRS 1
CAG914001 3	DCNWTRS 5	
CAG994002 10	DSTORMS 36	
ę	DNONCON 7	
	HNONCON 1	
	HSTORMS 2	
	DCONTAC 2	
	DFILBRI 2	
	NFILBRI 1	

Discharger*	Facility	City	NPDES No.	WDID No.	Cl No.	Rating	Order No.	Exp.or Review Date		Baseline Q (MGD)	Waste Type
SANTA MONICA BAY WMA										·	<u> </u>
Majors											
AES Redondo Beach, LLC	Redondo Generating Station	REDONDO BEACH	CA0001201	4B192111003	0536	1A	00-085	5/10/05	1146.0000	1146.0000	DPROCES
Chevron U.S.A. Inc.	El Segundo Refinery	EL SEGUNDO	CA0000337	4B192113001	1603	1A	97-112	8/10/02	8.8000	8.8000	HSTORMS
El Segundo Power, L.L.C.	El Segundo Generating Station	EL SEGUNDO	CA0001147	4B192111001	4 6 67	1A	00-084	5/10/05	605.6000	605.6000	DPROCES
LA City Bureau of Sanitation	Hyperion WWTP, NPDES	PLAYA DEL REY	CA0109991	4B190106002	1492	1A	94-021	2/10/99	420.0000	330.0000	DDOMIND
Las Virgenes MWD	Tapia WWRP, NPDES	CALABASAS	CA0056014	4B190104001	4760	1A	97-135	10/10/02	16.1000	10.6000	DDOMIND
Los Angeles City of DWP	Scattergood Generating Station	PLAYA DEL REY	CA0000370	4B193500003	1886	1A	00-083	5/10/05	495.0000	340.0000	DCONTAC
Los Angeles County San Dist	JWPCP, Carson NPDES	CARSON	CA0053813	4B190107013	1758	1 A	97-090	5/10/02	385.0000	- 330.0000	DDOMIND
Minors											
4201 Wilshire, LLC	HARBOR ASSOCIATES	LOS ANGELES	CA0054861	4B191083001	5225	3C	97-097	6/10/02	0.0050	0.0014	DMISCEL
Adams Plaza	Adams Plaza	LOS ANGELES	CA0058297	4B191101001	6302	3C	97-101	6/10/02	0.0100	0.0430	DNONCON
Beverly Springs Medical Center	Beverty Hot Springs	LOS ANGELES	CA0062189	4B191266001	7023	3C	97-098	6/10/02	0.0600	0.0600	DMISCEL
Christina Development Corp.	Millenium Project	LOS ANGELES	CA0055361	48191121001	2556	3C	97-103	7/10/02	0.0288	0.0050	DNONCON
Equilon Enterprises, LLC	Shell Station #204-1944-0100	CULVER CITY	CA0064289	4B191312001	8030	2A	99-065	6/10/04	0.5760	0.5760	DCNWTRS
ExxonMobil Oil Corporation	Tank Leak-Mobil Ss#18-LDM	LOS ANGELES	CA0064262	4B192079026	8041	3B	01-026	2/22/06	0.7200	0.7200	DCNWTRS
ExxonMobil Oil Corporation	Service Station #18-FX-5	CULVER CITY	CA0064301	4B192079027	8055	2A	99-062	6/10/04	0.1440	0.0720	DCNWTRS
ExxonMobil Refining Supply Co.	RAS#7-8712	TORRANCE	CA0063304	4B191015005	7394	1A	00-042	4/10/05	0.0010	0.0010	DMISCÈL
L.A. Hospitality, Inc.	Holiday Inns	LOS ANGELES	CA0053490	4B191070002	5569	3C	97-095	6/10/02	0.0300	0.0008	DMISCEL
LA Co Dept of Public Works	Malibu Mesa WWRP, NPDES	MALIBU	CA0059099	4B190107048	6599	1B	00-166	11/9/05	0.2000	0.1770	DDOMEST
LA Co Dept of Public Works	Mun Separate Storm Sewer, MS4s	LOS ANGELES	CAS614001	4B190107099	6948	3C	96-054	7/10/01	0.0010	0.0010	DSTORMS
Mark Wilshire Apt Tower	Los Angeles Apartment Bidg	LOS ANGELES	CA0053091	4B191019001	5839	3C	97-092	6/10/02	0.0050	0.0025	DNONCON
Pine Realty, Inc.	Gateway West Bldg, La	LOS ANGELES	CA0053287	4B191067001	5854	3C	97-094	7/10/02	0.0500	0.0070	DMISCEL
Pivotal Century Plaza Hotel	Century Plaza Hotel & Tower	LOS ANGELES	CA0055638	4B191080001	5144	3C	97-096	7/10/02	0.2000	0.0025	DMISCEL
Redondo Beach, City of	Seaside Lagoon	REDONDO BEACH	CA0064297	4B190143001	8034	3C	99-057	6/10/04	2.3000	2.3000	DMISCEL
RMR Properties	Rmr Properties	LOS ANGELES	CA0054615	4B191086001	5881	3C	97-100	6/10/02	0.0100	0.0100	DMISCEL
Salvation Army, The	Red Shield Yth & Community Ctr	LOS ANGELES	CA0055409	4B191016001	0565	3C	97-091	6/10/02	0.0500	0.0200	DMISCEL
Santa Monica, City Of	Santa Monica Water Trt. Plant	LOS ANGELES	CA0054101	4B190122001	4904	2B	00-075	7/10/05	1.2000) 1.2000	DFILBRI
Stocker Resources, Inc.	Inglewood Oil Fd,Baldwin Hills	LOS ANGELES	CA0057827	4B192113018	6240	2C	94-028	3/10/99	7.5500) 7.5500	DSTORMS
University Of Southern Calif.	University Park Swimming Pool	LOS ANGELES	CA0054453	4B191035003	5451	3C	97-093	6/10/02	0.0500	0.0300	DMISCEL

Discharger*	Facility	City	NPDES No.	WDID No.	CI No.	Rating	Order No.	Exp.or Review Date		Baseline Q (MGD)	Waste Type
UNOVA, Inc.	UNOVA, inc.	BEVERLY HILLS	CA0055786	4B191112001	5656	3C	93-031	5/10/98	0.0100	0.0010	DNONCON
West Basin Municipal Water Dis	West Basin WWRP, NPDES	EL SEGUNDO	CA0063401	4B190137001	7449	3C	00-091	5/10/05	1.7500	1.7500	DDOMEST
West Basin Municipal Water Dis	Carson Regional WRP	CARSON	CA0064246	4B190137004	7972	. 3B	99-014	4/10/00	10.9000	10.9000	DMISCEL
General	•			• *						,	
1800 Rosecrans Partners, LLC	Former Fairchild Controls	MANHATTAN BEACH	CAG914001	4B196800019	7984	2B	97-044	4/10/02	0.0450	0.0450	DMISCEL
331 North Maple LLC	Gw-Office Building	BEVERLY HILLS	CAG994001	4B196000284	7738	3C	97-045	4/10/02	0.2000	0.2000	DMISCEL
5055 Wilshire Limited Partner	5055 Wilshire Limited	LOS ANGELES	CAG994001	4B196000021	7078	ЗC	97-045	4/10/02	0.0500	0.0500	DMISCEL
585 North Rossmore, Ltd.	Gw-585 North Rossmore, Ltd.	LOS ANGELES	CAG994001	4B196000237	6958	ЗC	97-045	4/10/02	0.0720	0.0720	DMISCEL
A-JU Property Mgmt	Gw-Maplewood Apts.	LOS ANGELES	CAG994001	48196000247	7004	3C	97-045	4/10/02	0.0830	0.0830	DMISCEL
Amir Development Co.	Wilshire/Carson Office Build	BEVERLY HILLS	CAG994001	4B196000357	6688	ЗC	97-045	4/10/02	0.0040	0.0040	DMISCEL
Archdiocese of Los Angeles Cat	Holy Cross Culver City Cemeter	CULVER CITY	CAG994001	4B196000594	8329	3C	97-0 45	4/10/02	1.7500) 1.7500	NMISCEL
Arco Petroleum Products Co.	Tank Leak-Arco Station #1057	LOS ANGELES	CAG834001	4B196600014	7282	2B	97-046	4/10/02	0.0720	0.0720	HCNWTRS
Arden Realty Group, Inc.	New Wilshire Bldg.	LOS ANGELES	CAG994001	4B196000362	6806	3C	97-045	4/10/02	0.0010	0.0010	DMISCEL
Arden Realty Group, Inc.	Comstock Building	LOS ANGELES	CAG994001	4B196000416	6927	ЗC	97-045	4/10/02	0.0100	0.0100	DMISCEL
Arden Realty, Inc.	Tank Leak-Arden Reatty Inc.	BEVERLY HILLS	CAG834001	4B196600044	7406	2B	97-046	4/10/02	0.0220	0.0220	HCNWTRS
Atria West	Gw-Office Building East.	LOS ANGELES	CAG994001	4B196000013	7070	3C	97 -04 5	4/10/02	0.0840	0.0840	DMISCEL
Atria West	Gw-Office Building West	LOS ANGELES	CAG994001	48196000014	7071	3C	97-045	4/10/02	0.1000	0.1000	DMISCEL
B. N. Y. California Inc.	Gw-B. N. Y. California Inc.	BEVERLY HILLS	CAG994001	4B196000016	7073	3C	97-045	4/10/02	0.1440	0.1440	DMISCEL
Bernard Cohen	Former Pierce Service Station	LOS ANGELES	CAG834001	4B196600114	7851	2B	97-046	4/10/02	0.0086	6 0.0086	DMISCEL
Beverty Connection, LLC	Shopping Mail	LOS ANGELES	CAG994001	4B196000363	6845	3C	97-045	4/10/02	0.0050	0.0050	DMISCEL
Beverty Hills, City Of	Site "A" South Parking Struct	BEVERLY HILLS	CAG994001	4B196000356	6684	3C	97 -045	4/10/02	0.2880	0.2880	DMISCEL
Beverly Hills, City Of	City Well of Beverty Hills	BEVERLY HILLS	CAG994001	4B196000142	7400	3C	97-045	4/10/02	0.4610	0.4610	DMISCEL
BOC Gases	BOC Gases - El Segundo	EL SEGUNDO	CAG994003	4B196400066	8192	3C	98-055	5/10/03	0.0360	0.0360	NNONCON
Braille Institute Of America	Gw-Braille Institute Of Americ	LOS ANGELES	CAG994001	4B196000131	7364	3C	97-045	4/10/02	0.0050	0.0050	DMISCEL
California Fed. Enterprises	The Wilshire	LOS ANGELES	CAG994001	4B196000367	6881	3C	97-045	4/10/02	0.1000	0.1000	DMISCEL
Caltrans	Santa Monica Bay Watershed	LOS ANGELES	CAG994001	4B196000288	7733	3C	97-045	4/10/02	0.0004	4 0.0004	DMISCEL
Casden Properties	Casden Properties	BEVERLY HILLS	CAG994001	4B196000421	6733	- 3C	97-045	4/10/02	0.0288	8 0.0288	DMISCEL
Casden Properties, Inc.	Park La Brea, Parcel C	LOS ANGELES	CAG994002	4B196100042	8132	3B	97-043	4/10/02	0.2600	0 0.2600	DCNWTRS
Casden Properties, Inc.	Park La Brea, Parcel A	LOS ANGELES	CAG994002	4B196100055	8159	ЗB	97-043	4/10/02	0.2900	0 0.2900	DCNWTRS

Discharger*	Facility	City	NPDES No.	WDID No.	CI No.	Rating	Order No.	Exp.or Review Date		Baseline Q (MGD)	Waste Type
Casden Properties, Inc.	Park La Brea Parcel "B"	LOS ANGELES	CAG994002	4B196100062	8206	3B	97-043	4/10/02	0.2900	0.2900	HCNWTRS
CBS, Inc. Television City	Gw2-Cbs, Inc.	LOS ANGELES	CAG994002	4B196100007	7275	3B	97-043	4/10/02	0.0028	0.0028	DMISCEL
Cedars-Sinai Medical Center	Cedars-Sinai Medical Cente	LOS ANGELES	CAG994001	4B196000236	5840	3C	97-045	4/10/02	0.2600	0.2600	DMISCEL
Cedars-Sinai Medical Center	Cedars-Sinal Medical Cente	LOS ANGELES	CAG994001	4B196000515	8106	3C	97-045	4/10/02	0.6000	0.6000	DMISCEL
Cedars-Sinai Medical Center	Cedars-Sinai Medical Cente	LOS ANGELES	CAG994001	4B196000556	8217	3C	97-045	4/10/02	0.9000	0.9000	IMISCEL
Center For Early Education	VOC-Center For Early Education	LOS ANGELES	CAG914001	4B196800010	6832	2 B	97-044	4/10/02	0.0750	0.0750	HCNWTRS
Center West	Center West	LOS ANGELES	CAG994001	4B196000361	6795	3C	97-045	4/10/02	0.0700	0.0700	DMISCEL
Channel Gateway L.P.	Gw-Residential Condominiums	LOS ANGELES	CAG994001	4B196000314	7799	ં૩૦	97-045	4/10/02	0.0001	0.0001	DMISCEL
Children's Hospital Los Angele	Children's Hospital	LOS ANGELES	CAG994001	4B196000103	7299	3C	97-045	4/10/02	0.0001	0.0001	DMISCEL
City of Malibu	Big Rock Mesa Drainage Facilit	MALIBU	CAG994001	48196000419	6896	3C	97-045	4/10/02	0.1100	0.1100	DMISCEL
Clarity Realty Partners, LLC.	Clarity Realty	BEVERLY HILLS	CAG994001	48196000369	6904	3C	97-045	4/10/02	0.0100	0.0100	DMISCEL.
Clark - Swall Ltd.	Clark-Swall Ltd.	LOS ANGELES	CAG994001	4B196000417	7003	3C	97-045	4/10/02	0.1000	0.1000	DMISCEL
Cochran Island Apartments LLC	Cochran Ave. Apt	LOS ANGELES	CÅG994001	4B196000337	6979	3C	97-045	4/10/02	0.2880	0.2880	DMISCEL
Copperfield Investment & Devel	Gw-Wilshire-Hignland Bldg.	LOS ANGELES	CAG994001	4B196000239	5856	3C	97-045	4/10/02	0.0480	0.0480	DMISCEL
CWD Cloverdale li Associates	Gw-328 Cloverdale Apts	LOS ANGELES	CAG994001	4B196000242	7000	3C	97-045	4/10/02	0.2880	0.2880	DMISCEL
Delta Towers Joint Venture	Century Plaza Towers, Offices	LOS ANGELES	CAG994001	4B196000408	5835	3C	97-045	4/10/02	0.0500	0.0500	DMISCEL
Douglas Emmett & Company	Century Park Plaza	LOS ANGELES	CAG994001	4B196000514	8105	3C	97-045	4/10/02	0.0072	2 0.0072	DMISCEL
Douglas Emmett Realty Advisors	One Westwood- Douglas Emmett R	LOS ANGELES	CAG994001	4B196000540	8129	3C	97-045	4/10/02	0.0001	0.0001	IMISCEL
Equity Office Properties	The Tower	LOS ANGELES	CAG994001	4B196000360	6788	3C	97-045	4/10/02	0.1000	0.1000	DMISCEL
ExxonMobil Oil Corporation	Former Exxon Station 7-7221	LOS ANGELES	CAG834001	4B196600130	8146	2B	97-046	4/10/02	0.0216	6 0.0115	DCNWTRS
Fansteel, Inc.	Precision Sheet Metal	LOS ANGELES	CAG914001	4B196800018	7983	2B	97-044	4/10/02	0.0720	0.0720	DMISCEL
G & L Reatty Corp.	Office Building Parking Garage	BEVERLY HILLS	CAG994001	4B196000365	6848	3C	97-045	4/10/02	0.0100	0.0100	DMISCEL
George & Erika Kabor Family Tr	La Cienega Center	BEVERLY HILLS	CAG994002	4B196100025	7938	3 B	97-043	4/10/02	0.2880	0.2880	DMISCEL
Goldrich & Kest Management Co.	GW-Museum Terrace Apartment	LOS ANGELES	CAG994001	4B196000339	6748	3C	97-045	4/10/02	0.0150	0.0150	DMISCEL
Gramercy Apartment Limited Par	Gw-Gramercy Apartment	LOS ANGELES	CAG994001	4B196000075	7233	3C	97-045	4/10/02	0.0050	0.0050	DMISCEL
Hansohl Healthland	Tank Leak-Hansohl Healthland	LOS ANGELES	CAG834001	4B196600039	7389	2B	97-046	4/10/02	0.0300	0.0300	HCNWTRS
Hillside Memorial Park & Mort	Hillside Memorial Park & Mortu	CULVER CITY	CAG994001	4B196000568	8237	3C	97-045	4/10/02	1.7000) 1.7000	NMISCEL
Holt Regency HOA	Gw-1200 Holt Ave. Condo	LOS ANGELES	CAG994001	4B196000025	7119	3C	97-045	4/10/02	0.0070	0.0070	DMISCEL
Honeywell International Inc.	Seputveda Site	LOS ANGELES	CAG914001	4B196800022	8032	2B	97-044	4/10/02	0.0150	0.0150	DCNWTRS

	. •*	City	NPDES No.	WDID No.	CI No.	Rating	Order No.	Exp.or Review Date		Baseline Q (MGD)	Waste Type
House Ear Institute	Gw2-House Ear Institute	LOS ANGELES	CAG994002	4B196100004	6946	, 3B	97-043	4/10/02	0.0050	0.0050	DMISCEL
HPG Management	Gw1-616 S. Burnside Apartment	LOS ANGELES	CAG994001	4B196000235	6955	3C	97-045	4/10/02	0.2500	0.2500	DMISCEL
HPG Management	Gw-618 Detroit Apts.	LOS ANGELES	CAG994001	4B196000256	7001	3C	97-045	4/10/02	0.1440	0.1440	DMISCEL
HPG Management	Gw2-Hancock Park Place Apts	LOS ANGELES	CAG994002	4B196100005	7072	3B	97-043	4/10/02	0.0018	0.0018	DMISCEL
HPG Management	Gw2-360 S. Detroit Apartment	LOS ANGELES	CAG994002	4B196100006	7091	3B	97-043	4/10/02	0.0216	0.0216	DMISCEL
HVR ASSOCIATES LP	Hidden Valley Ranchos	THOUSAND OAKS	CAG994001	4A566000589	8317	3C	97-045	4/10/02	0.2000	0.2000	IMISCEL
Hy - Max Building Corp.	Oakhurst Condo.	BEVERLY HILLS	CAG994001	4B196000401	7891	3C	97-045	4/10/02	0.1000	0.1000	DMISCEL
IRISH CONSTRUCTION	Playa Del Rey Residential Area	PLAYA DEL REY	CAG994001	4B196000543	8176	3C	97-045	4/10/02	0.0500	0.0500	IMISCEL
Jizhak Family Trust	Huntley Drive Apartment	LOS ANGELES	CAG994001	4B196000283	7728	3C	97-045	4/10/02	0.0100	0.0100	DMISCEL
K-G Properties	Gw-K-G Properties	LOS ANGELES	CAG994001	4B196000018	7075	3C	97-045	4/10/02	0.0720	0.0720	DMISCEL
L. Flynt, Ltd.	Great Western Savings Center	BEVERLY HILLS	CAG994001	4B196000348	5690	3C	97-045	4/10/02	0.0100	0.0100	DMISCEL
LA City Bureau of Sanitation	Marina Interceptor Sewer Line	LOS ANGELES	CAG994001	4B196000517	8110	3C	97-045	4/10/02	0.0600	0.0600	DMISCEL
LA Co Dept of Public Works	West Coast Barrier Proj, 1	EL SEGUNDO	CAG994001	4B196000351	6092	3C	97-045	4/10/02	0.0430	0.0430	DMISCEL
LA Co Dept of Public Works	West Coast Barrier Proj, 2	MANHATTAN BEACH	CAG994001	4B196000352	6093	3C	97-045	4/10/02	0.0440	0.0440	DMISCEL
LA Co Dept of Public Works	West Coast Barrier Proj, 3&4	MANHATTAN BEACH	CAG994001	4B196000353	6094	3C	97-045	4/10/02	0.0460	0.0460	DMISCEL
LA Co Dept of Public Works	West Coast Barrier Proj, 5	HERMOSA BEACH	CAG994001	4B196000354	6096	3C	97-045	4/10/02	0.0430	0.0430	DMISCEL
LA Co Dept of Public Works	West Coast Barrier Proj, 9	EL SEGUNDO	CAG994001	4B196000415	6778	3C	97-045	4/10/02	0.0400	0.0400	DMISCEL
LA Co Dept of Public Works	Gw-Hollyhills Drain Unit 5	LOS ANGELES	CAG994001	4B196000212	7601	3C	97-045	4/10/02	0.2000	0.2000	DMISCEL
LA Co Dept of Public Works	West Coast Barrier Proj, 6	REDONDO BEACH	CAG994001	4B196000410	6097	3C	97-045	4/10/02	0.0600	0.0600	DMISCEL
LA Co Dept of Public Works	West Coast Barrier Proj, 7	REDONDO BEACH	CAG994001	4B196000411	6098	3C	97-045	4/10/02	0.0530	0.0530	DMISCEL
LA Co Dept of Public Works	West Coast Barrier Proj, 8	REDONDO BEACH	CAG994001	4B196000412	6099	3C	97-045	4/10/02	0.0500	0.0500	DMISCEL
Las Virgenes MWD	Gw-Tapia Groundwater Discharge	CALABASAS	CAG994001	4B196000037	7128	3C	97-045	4/10/02	0.8000	0.8000	DMISCEL
Lawry's Restaurants, Inc.	GW-Lawry's Prime Rib Restauran	BEVERLY HILLS	CAG994001	4B196000051	7153	3C	97-045	4/10/02	0.1000	0.1000	DMISCEL
Laxfuel Corp.	Tank Leak-Laxfuel Corp.	LOS ANGELES	CAG834001	4B196600100	7568	2B	97-046	4/10/02	0.0216	0.0216	HCNWTRS
LB Property Management	Office Building	LOS ANGELES	CAG994001	4B196000359	6740	3C	97-045	4/10/02	0.0009	0.0009	DMISCEL
Le Montrose Hotel	Gw2-Le Montrose Hotel	WEST HOLLYWOOD	CAG994002	4B196100008	7649	3B	97-043	4/10/02	0.0029	0.0029	DMISCEL
Lincoln Property Company	Lincoln Property Company	MARINA DEL REY	CAG994002	4B196100066	8242	3B	97-043	4/10/02	0.0250	0.0250	
Los Angeles City of DWP	Stone Hollywood Trunk Line - 4	LOS ANGELES	CAG674001	4B196300099	7934	3C	97-047	4/10/02	0.7200	0.7200	DMISCEL
Los Angeles City of DWP	Stone Hollywood Trunk Line - 3	LOS ANGELES	CAG674001	4A196300106	8073	3C	97-047	4/10/02	0.7200	0.7200	IMISCEL

Lack Angeles City of DWP Paim Service Center LOS ANGELES CAG834001 48196600148 823 28 97-048 4/1002 0.1000 HCNMU Las Angeles City of DWP Hollywood WQ Improvement PJ, Los Angeles City of DWP Stone Hollywood Trunk Line - 4 LOS ANGELES CAG894001 48196000170 7895 3C 97-045 4/1002 0.2160 DMISC Los Angeles City of DWP Stone Hollywood Trunk Line - 4 LOS ANGELES CAG894001 4819600055 807 3C 97-045 4/1002 0.2160 0.0100 MISC Los Angeles Carvention Center LOS ANGELES CAG894001 4819600055 807 3C 97-045 4/1002 0.5040	Discharger*	Facility	City	NPDES No.	WDID No.	CI No.	Rating	Order No.	Exp.or Review Date		Baseline Q (MGD)	Waste Type
Los Angeles Ciry of DWP Hollywood WQ Improvement Pj. LOS ANGELES CAG994001 4819600269 786 3.C 97-045 4/1002 2.1600 DMISC Los Angeles Ciry of DWP Stone Hollywood Trunk Line - 4 LOS ANGELES CAG994001 48196000370 7835 3.C 97-045 4/1002 0.2160 DMISC Los Angeles Corrention Center LOS ANGELES CAG994001 4819600035 8074 3.C 97-045 4/1002 0.0303 0.0005 MISC Los Angeles Corrention Center LOS ANGELES CAG994001 4819600035 8074 3.C 97-045 4/1002 0.5040 0.5040 NCNSC Los Angeles Courny MTA Tark Lesk Drivsion 7 WEST HOLLYWOOD CAG994001 4819600035 6739 38 97-045 4/1002 0.5040 NCNSC Los Angeles Courly Mixao (Ntat George C Page Museum LOS ANGELES CAG994001 4819600034 6748 3C 97-045 4/1002 0.0040 NMISC Los Angeles Courly Mixao (Ntat George C Page Museum MOS ANGEL	Los Angeles City of DWP	Hollywood WQ Improvement Pj.	LOS ANGELES	CAG674001	4B196300122	8197	3C	97-047	4/10/02	1.2000	1.2000	IMISCEL
Carbon Structure Carbon Structure<	Los Angeles City of DWP	Palm Service Center	LOS ANGELES	CAG834001	4B196600149	8293	2B	97-046	4/10/02	0.1000	0.1000	HCNWTRS
Carbon Structure Clos Angeles Courty (DWP Stane Hollywood Tunk Line - 3 LOS ANGELES CAG894001 #B19600035 B074 3C 97-045 4/1002 0.0035 0.0035 MISC Los Angeles Courty DPW Holphils Drain Unit 8 HOLLYWOOD CA6894001 4B196000357 5287 3C 97-045 4/1002 0.5040 0.5040 NCMSC Los Angeles Courty VITA Tank Labr.Obvision 7 WEST HOLLYWOOD CA6894001 4B19600035 6739 3B 97-045 4/1002 0.5040 0.5040 NCMSC Los Angeles Courty MTA Georga C Page Museum LOS ANGELES CA6994002 4B19600033 7749 3C 97-045 4/1002 0.0088 0.0045 MISC Los Angeles Courty Mase OI Nat Georga C Page Museum LOS ANGELES CA6994001 4B19600033 7749 3C 97-045 4/1002 0.0024 0.0024 0.0024 0.0024 0.0024 0.0024 0.0024 0.0024 0.0024 0.0024 0.0024 0.0024 0.0024 0.0024 0.0024	Los Angeles City of DWP	Hollywood WQ Improvement Pj.	LOS ANGELES	CAG994001	4B196000269	7696	3C	97-045	4/10/02	2.1600	2.1600	DMISCEL
Construction Center Los Angeles Convention Center LOS ANGELES CAG894003 4819400033 5900 3C 9-035 5/1002 0.0160 DMISC Los Angeles County DPW Holyhils Drain Unit 8 HOLLYWOOD CAG894001 48196000575 8287 3C 97-045 4/1002 0.5040 0.5040 NCNS Los Angeles County MA Tark Lask-Dhriston 7 WEST HOLLYWOOD CAG894001 4819600056 6739 3B 97-045 4/1002 0.5040 0.5040 NCNS Los Angeles County Mas. Of Nat George C Page Museum LOS ANGELES CAG994001 4819600056 6739 3B 97-043 4/1002 0.0024 0.0026 0.0350	Los Angeles City of DWP	Stone Hollywood Trunk Line - 4	LOS ANGELES	CAG994001	4B196000470	7935	3C	97-045	4/10/02	0.2160	0.2160	DMISCEL
Los Angeles County DPW Hollyhills Drain Unit 8 HOLLYWOOD CAG994001 48196000575 8287 3C 97-045 4/1002 0.5040 0.5040 NCNSI Los Angeles County MTA Tank Laak-Dhvision 7 WEST HOLLYWODD CAG934001 4819600056 6739 3B 97-045 4/1002 0.1500 0.1500 HOLWY Los Angeles County MTA George C Page Museum LOS ANGELES CAG994001 48196000253 7749 3C 97-045 4/1002 0.0024 0.0024 DMISC Los Angeles Fere Clinic Inc. Los Angeles Free Clinic Inc. LOS ANGELES CAG994001 48196000253 7749 3C 97-045 4/1002 0.0024 DMISC Mascrich Management Co. Vilia Marina Market P1 MARINA DEL REY CAG994001 48196000137 7615 3C 97-045 4/1002 0.0000 0.0001 DMISC Masselin Manor Masselin Manor Masselin Manor Masselin Manor AnGELES CAG994001 4819600033 6789 3C 97-045 4/1002 0.0160	Los Angeles City of DWP	Stone Hollywood Trunk Line - 3	LOS ANGELES	CAG994001	4B196000505	8074	3C	97-045	4/10/02	0.0035	0.0035	IMISCEL
Construction Data Market Markt Market Market <	Los Angeles Convention Center	Los Angeles Convention Center	LOS ANGELES	CAG994003	4B196400033	5900	3C	98-055	5/10/03	0.0160	0.0160	DMISCEL
Construction Construction<	Los Angeles County DPW	Hollyhills Drain Unit 8	HOLLYWOOD	CAG994001	4B196000575	8287	3C	97-045	4/10/02	0.5040	0.5040	NCNSOIL
Los Angeles County San Diat Calabasas Landfill AGOURA HILLS CAG994001 4819600233 7749 3C 97-045 4/10/02 0.0088 0.0024 D.0045 DMISC Los Angeles County San Diat Calabasas Landfill AGOURA HILLS CAG994001 4819600233 7749 3C 97-045 4/10/02 0.0088 0.0024 D.0004 D.0004 D.0004 D.0000 D.0	Los Angeles County MTA	Tank Leak-Division 7	WEST HOLLYWOOD	CAG834001	4B196600111	7141	2B	97-046	4/10/02	0.1500	0.1500	HCNWTRS
Los Angeles Free Clinic Inc. Los Angeles Free Clinic Inc. <th< td=""><td>Los Angeles County Muse Of Nat</td><td>George C Page Museum</td><td>LOS ANGELES</td><td>CAG994002</td><td>4B196100056</td><td>6739</td><td>3B</td><td>97-043</td><td>4/10/02</td><td>0.2590</td><td>0.2590</td><td>IMISCEL</td></th<>	Los Angeles County Muse Of Nat	George C Page Museum	LOS ANGELES	CAG994002	4B196100056	6739	3 B	97-043	4/10/02	0.2590	0.2590	IMISCEL
Macerich Management Co. Villa Marina Market PI MARINA DEL REY CAG994002 48196100069 6834 38 97-043 4/10/02 0.0400 0.0400 Mapie Associates, Ltd 407 North Maple Drive BEVERLY HILLS CAG994001 48196000544 8180 3C 97-045 4/10/02 0.0500 0.01500 IMISC Marsh Holtzman Gw-Wilshire Place LOS ANGELES CAG994001 48196000137 7615 3C 97-045 4/10/02 0.0001 0.0160 DMISC Masselin Manor Masselin Manor Apartment LOS ANGELES CAG994001 4819600037 7615 3C 97-045 4/10/02 0.0050 D0.0050 DMISC Medical Landmark Associates Medical Landmark Associates LOS ANGELES CAG994001 4819600032 6714 3C 97-045 4/10/02 0.0050 D0.050 DMISC Metropolitan Water Dist. Of SC Venite Power Plant LOS ANGELES CAG994001 48196000357 7589 3C 97-045 4/10/02 0.0500 D0.050 D0.050	Los Angeles County San Dist	Calabasas Landfill	AGOURA HILLS	CAG994001	4B196000293	7749	3C	97-045	4/10/02	0.0088	0.0045	DMISCEL
Maple Associates, Ltd 407 North Maple Drive BEVERLY HILLS CAG994001 48196000544 8180 3C 97-045 4/10/02 0.1500 1.0100 DMISC Marish Holtzman Gw-Wikhire Place LOS ANGELES CAG994001 48196000334 6789 3C 97-045 4/10/02 0.0001 0.0010 DMISC Masselin Manor Masselin Manor Apartment LOS ANGELES CAG994001 48196000334 6789 3C 97-045 4/10/02 0.0050 D.0050	Los Angeles Free Clinic Inc.	Los Angeles Free Clinic Inc.	LOS ANGELES	CAG994001	4B196000364	6846	3C	97-045	4/10/02	0.0024	0.0024	DMISCEL
Marsh Holtzman Gw-Wilshire Place LOS ANGELES CAG994001 48196000137 7615 67-045 4/10/02 0.0001 DMISC Masselin Maror Masselin Maror Apartment LOS ANGELES CAG994001 48196000137 7615 3/10/2 0.0001 DMISC Medical Landmark Associates Medical Landmark Associates LOS ANGELES CAG994001 48196000171 746 3C 97-045 4/10/02 0.0050 D.0050 DMISC Medical Landmark Associates Medical Landmark Associates LOS ANGELES CAG994001 4819600037 7615 3C 97-045 4/10/02 0.0500 D.0050 DMISC Metropolitan Water Dist. Of SC Venice Power Plant LOS ANGELES CAG994001 4819600035 7589 3C 97-045 4/10/02 0.0500 D.0500	Macerich Management Co.	Villa Marina Market Pl	MARINA DEL REY	CAG994002	4B196100069	6834	3 B	97-043	4/10/02	0.0400	0.0400	
Masselin Manor Masselin Manor Apartment LOS ANGELES CAG994001 48196000334 6769 3C 97-045 4/10/02 0.0160 DMISS Medical Landmark Associates Medical Landmark Associates LOS ANGELES CAG994001 48196000334 6714 3C 97-045 4/10/02 0.050 D.0160 D.	Maple Associates, Ltd	407 North Maple Drive	BEVERLY HILLS	CAG994001	4B196000544	8180	3C	97-045	4/10/02	0.1500	0.1500	IMISCEL
Medical Landmark Associates LOS ANGELES CAG994001 48196000171 7496 3C 97-045 4/10/02 0.0050 D.0150 Mercury Casualty Company Home Office Building LOS ANGELES CAG994001 48196000332 6714 3C 97-045 4/10/02 0.2160 D.0150 D.0150 Metropolitan Water Dist. Of SC Venice Power Plant LOS ANGELES CAG994001 4819600035 7589 3C 98-055 5/10/03 0.0720 D.0050 D.0050 HONEO Miotel Hotel VOC-HOTEL SOFITEL LOS ANGELES LOS ANGELES CAG914001 4819600007 7573 3C 97-045 4/10/02 0.0050 D.0050 D.0050 D.0050 D.0050 D.0050 HONEO Miotel Hotel VOC-HOTEL SOFITEL LOS ANGELES LOS ANGELES CAG94001 4819600020 7573 3C 97-045 4/10/02 0.0500 D.0500	Marsh Holtzman	Gw-Wilshire Place	LOS ANGELES	CAG994001	4B196000137	7615	зC	97-045	4/10/02	0.0001	0.0001	DMISCEL
Marcaury Casualty Company Home Office Building LOS ANGELES CAG994001 4B196000332 6714 3C 97-045 4/10/02 0.2160 0.2160 DMISC Metroury Casualty Company Home Office Building LOS ANGELES CAG994001 4B196000332 6714 3C 97-045 4/10/02 0.2160 0.2160 DMISC Metroury Casualty Company Vonice Power Plant LOS ANGELES CAG994001 4B19600035 7589 3C 98-055 5/10/03 0.0720 DMISC Miotel Hotel VOC-HOTEL SOFITEL LOS ANGELES LOS ANGELES CAG994001 4B19600020 7573 3C 97-045 4/10/02 0.0500 D.0500 DMISC MPI, Ltd. Gw-Mpi, Ltd. BEVERLY HILLS CAG994001 4B19600037 6987 3C 97-045 4/10/02 0.02500 D.0500 D.0500 DMISC N & R Hayworth Property N & R Hayworth Property LOS ANGELES CAG994001 4B19600037 6987 3C 97-045 4/10/02 0.0360 D.0360 D.0360	Masselin Manor	Masselin Manor Apartment	LOS ANGELES	CAG994001	4B196000334	6789	3C	97-045	4/10/02	0.0160	0.0160	DMISCEL
Metropolitan Water Dist. Of SC Venice Power Plant LOS ANGELES CAG994003 48196400035 7589 3C 98-055 5/10/03 0.0720 0.0720 D.0720 D.0720 D.0720 D.0050 HCNW Miotel Hotel VOC-HOTEL SOFITEL LOS ANGELES LOS ANGELES CAG994001 48196600020 6847 28 97-044 4/10/02 0.0050 0.0050 D.0050 D.0150 D.0150 D.015	Medical Landmark Associates	Medical Landmark Associates	LOS ANGELES	CAG994001	4B196000171	7496	3C	97-045	4/10/02	0.0050	0.0050	DMISCEL
Miotel Hotel VOC-HOTEL SOFITEL LOS ANGELES LOS ANGELES CAG914001 4B196800009 6847 2B 97-044 4/10/02 0.0050 0.0050 HCNW MPI, Ltd. Gw-Mpi, Ltd. BEVERLY HILLS CAG994001 4B196800009 6847 2B 97-044 4/10/02 0.0050 0.0050 DMISC N & R Hayworth Property N & R Hayworth Property LOS ANGELES CAG994001 4B196000372 6987 3C 97-045 4/10/02 0.2500 0.2500 DMISC NPS Management Corp. West Hollywood Facility WEST HOLLYWOOD CAG994002 4B196100003 6976 3B 97-044 4/10/02 0.0360 0.0360 DMISC OHR Haemet Institute Office-1030 Robertson Blvd. La LOS ANGELES CAG994001 4B196000370 6975 3C 97-045 4/10/02 0.0360 0.0360 DMISC Parda Estate Investment, Inc. Doheny Estates BEVERLY HILLS CAG994001 4B19600077 7234 3C 97-045 4/10/02 0.0360 D.0360 DMISC Park La Brea Park La Brea LOS ANGELES CAG994001	Mercury Casualty Company	Home Office Buliding	LOS ANGELES	CAG994001	4B196000332	6714	3C	97-045	4/10/02	0.2160	0.2160	DMISCEL
MPI, Ltd. Gw-Mpi, Ltd. BEVERLY HILLS CAG994001 4B196000200 7573 3C 97-045 4/10/02 0.0500 0.0500 DMISC N & R Hayworth Property N & R Hayworth Property LOS ANGELES CAG994001 4B196000372 6987 3C 97-045 4/10/02 0.0500 0.0500 DMISC NPS Management Corp. West Hollywood Facility WEST HOLLYWOOD CAG994001 4B196000370 6976 3B 97-043 4/10/02 0.0200 0.0360 DMISC OHR Haemet Institute Office-1030 Robertson Blvd. La LOS ANGELES CAG914001 4B196000370 6975 3C 97-045 4/10/02 0.0200 0.0200 HCNW Panda Estate Investment, Inc. Doheny Estates BEVERLY HILLS CAG994001 4B196000370 6975 3C 97-045 4/10/02 0.0360 0.0360 DMISC Paramount Pictures Inc. Marathon Office Building LOS ANGELES CAG994001 4B196000077 7234 3C 97-045 4/10/02 0.0720 0.0720 <	Metropolitan Water Dist. Of SC	Venice Power Plant	LOS ANGELES	CAG994003	4B196400035	7589	ЗC	98-055	5/10/03	0.0720	0.0720	DMISCEL
N & R Hayworth Property N & R Hayworth Property LOS ANGELES CAG994001 4B196000372 6987 3C 97-045 4/10/02 0.2500 0.2500 DMISC NPS Management Corp. West Hollywood Facility WEST HOLLYWOOD CAG994002 4B196100003 6976 3B 97-043 4/10/02 0.0360 0.0360 DMISC OHR Haemet Institute Office-1030 Robertson Blvd. La LOS ANGELES CAG994001 4B196000370 6975 3C 97-045 4/10/02 0.0260 0.0260 DMISC Panda Estate Investment, Inc. Doheny Estates BEVERLY HILLS CAG994001 4B196000370 6975 3C 97-045 4/10/02 0.0360 DMISC Paramount Pictures Inc. Marathon Office Building LOS ANGELES CAG994001 4B196000077 7234 3C 97-045 4/10/02 0.0360 DMISC Park La Brea Park La Brea LOS ANGELES CAG994001 4B196000081 7243 3C 97-045 4/10/02 0.0360 DMISC Park Place Terrace Limited Gw-Part Place Terraces LOS ANGELES CAG994001 4B19600080 <	Miotel Hotel	VOC-HOTEL SOFITEL LOS ANGELES	LOS ANGELES	CAG914001	4B196800009	6847	2B	97-044	4/10/02	0.0050	0.0050	HCNWTRS
NPS Management Corp.West Hollywood FacilityWEST HOLLYWOODCAG9940024B19610000369763B97-0434/10/020.03600.0360DMISCOHR Haemet InstituteOffice-1030 Robertson Blvd. LaLOS ANGELESCAG9140014B19680001169022B97-0444/10/020.02000.0200HCNWPanda Estate Investment, Inc.Doheny EstatesBEVERLY HILLSCAG9940014B19600037069753C97-0454/10/020.03600.0360DMISCParamount Pictures Inc.Marathon Office BuildingLOS ANGELESCAG9940014B19600007772343C97-0454/10/020.13680.1368DMISCPark La BreaLOS ANGELESCAG9940014B19600008172433C97-0454/10/020.03600.0360DMISCPark Place Terrace LimitedGw-Part Place TerraceLOS ANGELESCAG9940014B1960008072423C97-0454/10/020.03600.0360DMISCPepperdine UniversityGulls WayMALIBUCAG9940014B1960002476353C97-0454/10/020.07200.0720DMISC	MPI, Ltd.	Gw-Mpi, Ltd.	BEVERLY HILLS	CAG994001	4B196000200	7573	3C	97-045	4/10/02	0.0500	0.0500	DMISCEL
OHR Haemet Institute Office-1030 Robertson Blvd. La LOS ANGELES CAG914001 48196800011 6902 28 97-044 4/10/02 0.0200 0.0200 HCNW Panda Estate Investment, Inc. Doheny Estates BEVERLY HILLS CAG994001 48196000370 6975 3C 97-045 4/10/02 0.0360 0.0360 DMIS6 Paramount Pictures Inc. Marathon Office Building LOS ANGELES CAG994001 48196000077 7234 3C 97-045 4/10/02 0.1368 0.1368 DMIS6 Park La Brea Park La Brea LOS ANGELES CAG994001 48196000081 7243 3C 97-045 4/10/02 0.0720 0.0720 DMIS6 Park Place Terrace Limited Gw-Part Place Terrace LOS ANGELES CAG994001 4819600080 7242 3C 97-045 4/10/02 0.0360 DMIS6 Park Place Terrace Limited Gw-Part Place Terrace LOS ANGELES CAG994001 48196000280 7242 3C 97-045 4/10/02 0.0360 DMIS6 P	N & R Hayworth Property	N & R Hayworth Property	LOS ANGELES	CAG994001	4B196000372	6987	3C	97-045	4/10/02	0.2500	0.2500	DMISCEL
Panda Estate Investment, Inc.Doheny EstatesBEVERLY HILLSCAG9940014B19600037069753C97-0454/10/020.03600.0360DMISCParamount Pictures Inc.Marathon Office BuildingLOS ANGELESCAG9940014B19600007772343C97-0454/10/020.13680.1368DMISCPark La BreaPark La BreaLOS ANGELESCAG9940014B1960008172433C97-0454/10/020.07200.0720DMISCPark Place Terrace LimitedGw-Part Place TerraceLOS ANGELESCAG9940014B1960008072423C97-0454/10/020.0360DMISCPepperdine UniversityGuils WayMALIBUCAG9940014B19600022476353C97-0454/10/020.07200.0720DMISC	NPS Management Corp.	West Hollywood Facility	WEST HOLLYWOOD	CAG994002	4B196100003	6976	3 B	97-043	4/10/02	0.0360	0.0360	DMISCEL
Paramount Pictures Inc. Marathon Office Building LOS ANGELES CAG994001 4B196000077 7234 3C 97-045 4/10/02 0.1368 0.1368 DMISC Park La Brea Park La Brea LOS ANGELES CAG994001 4B196000081 7243 3C 97-045 4/10/02 0.0720 0.0720 DMISC Park Place Terrace Limited Gw-Part Place Terrace LOS ANGELES CAG994001 4B19600080 7242 3C 97-045 4/10/02 0.0360 DMISC Pepperdine University Gulls Way MALIBU CAG994001 4B196000224 7635 3C 97-045 4/10/02 0.0720 DMISC	OHR Haemet Institute	Office-1030 Robertson Blvd. La	LOS ANGELES	CAG914001	4B196800011	6902	2 B	97-044	4/10/02	0.0200	0.0200	HCNWTRS
Park La Brea Park La Brea LOS ANGELES CAG994001 4B196000081 7243 3C 97-045 4/10/02 0.0720 0.0720 DMISC Park La Brea Gw-Part Place Terrace LOS ANGELES CAG994001 4B196000080 7242 3C 97-045 4/10/02 0.0720 0.0720 DMISC Perperdine University Gulls Way MALIBU CAG994001 4B196000224 7635 3C 97-045 4/10/02 0.0720 0.0720 DMISC	Panda Estate Investment, Inc.	Doheny Estates	BEVERLY HILLS	CAG994001	4B196000370	6975	3C	97-045	4/10/02	0.0360	0.0360	DMISCEL
Park La Brea Park La Brea LOS ANGELES CAG994001 4B196000081 7243 3C 97-045 4/10/02 0.0720 0.0720 DMISC Park Place Terrace Limited Gw-Part Place Terrace LOS ANGELES CAG994001 4B196000080 7242 3C 97-045 4/10/02 0.0720 0.0720 DMISC Pepperdine University Guils Way MALIBU CAG994001 4B196000224 7635 3C 97-045 4/10/02 0.0720 0.0720 DMISC	Paramount Pictures Inc.	Marathon Office Building	LOS ANGELES	CAG994001	4B196000077	7234	3C	97-045	4/10/02	0.136	3 0.1368	DMISCEL
Pepperdine University Gulls Way MALIBU CAG994001 4B196000224 7635 3C 97-045 4/10/02 0.0720 0.0720 DMIS0	Park La Brea	Park La Brea	LOS ANGELES	CAG994001	48196000081	7243	3C	97-045	4/10/02	0.072	0.0720	DMISCEL
	Park Place Terrace Limited	Gw-Part Place Terrace	LOS ANGELES	CAG994001	4B196000080	7242	3C	97-045	4/10/02	0.036	0.0360	DMISCEL
Peter Georgeanni Gw-753 N. Wilcox Apts. LOS ANGELES CAG994001 4B196000238 6959 3C 97-045 4/10/02 0.0072 0.0072 DMIS0	Pepperdine University	Gulls Way	MALIBU	CAG994001	4B196000224	7635	3C	97-045	4/10/02	0.072	0 0.0720	DMISCEL
	Peter Georgeanni	Gw-753 N. Wilcox Apts.	LOS ANGELES	CAG994001	48196000238	6959	3C	97-045	4/10/02	0.007	2 0.0072	DMISCEL

Discharger*	Facility	City	NPDES No.	WDID No.	CI No.	Rating	Order No.	Exp.or Review Date		Baseline Q (MGD)	Waste Type
Playa Capital Co., LLC	Tank Leak-Playa Vista Site	LOS ANGELES	CAG834001	4B196600119	6839	2B	97-046	4/10/02	0.5760	0.5760	HCNWTRS
Playa Capital Co., LLC	Playa Phase I Commercial	LOS ANGELES	CAG994002	4B196100065	7648	3B	97-043	4/10/02	0.9000	0.2000	
PMG, Inc.	Gw-Tiffany Court Apts.	LOS ANGELES	CAG994001	4B196000234	6749	3C	97-045	4/10/02	0.0150	0.0150	DMISCEL
Preferred Realty Advisors Inc.	GW - Lake View Apartments	LOS ANGELES	CAG994001	4B196000335	6835	3C	97-045	4/10/02	0.0050	0.0050	DMISCEL
RealTech, Inc.	Maple Plaza	BEVERLY HILLS	CAG994001	4B196000358	6704	3C	97-045	4/10/02	0.0900	0.0900	DMISCEL
Reno Apartments	GW - Reno Apartments	LOS ANGELES	CAG994001	4B196000336	6900	3C	97-045	4/10/02	0.0010	0.0010	DMISCEL
RODEO OWNER CORP.	Two Rodeo Associates	BEVERLY HILLS	CAG994001	4B196000373	7002	3C	97-045	4/10/02	0.0360	0.0360	DMISCEL
Rp120,LLc	RP 120, LLC	LOS ANGELES	CAG994001	48196000409	5858	3C	97-045	4/10/02	0.0010	0.0010	DMISCEL
S. K. Management	Gw-Apartment At Detroit St.	LOS ANGELES	CAG994001	4B196000007	7061	3C	97-045	4/10/02	0.0720	0.0720	DMISCEL
S. K. Management	The Monet	LOS ANGELES	CAG994001	4B196000008	7062	. 3C	97-045	4/10/02	0.0100	0.0100	DMISCEL
Santa Monica, City Of	Charnock Mun. Water Wellfield	LOS ANGELES	CAG834001	4B196600113	7841	2B	97-046	4/10/02	0.2700	0.2700	HCNWTRS
Santa Monica, City Of	Moss Ave. Pump Station	SANTA MONICA	CAG994001	48196000384	7852	3C	97-045	4/10/02	0.7200	0.7200	DMISCEL
Santa Monica, City Of	PCH Sewer Replacement	SANTA MONICA	CAG994001	4B196000503	8071	3C	97-045	4/10/02	0.1500	0.1500	DMISCEL
Shatto Investment Company	Shatto Investment Co. (Dyno)	LOS ANGELES	CAG834001	4B196600145	8280	2 B	97-046	4/10/02	0.0400	0.0400	NCNWTRS
Shell Oil Products Co.	Tank Leak-Shell Oil Gasoline S	WEST HOLLYWOOD	CAG834001	4B196600112	7086	2B	97-046	4/10/02	0.0144	0.0144	HCNWTRS
Shuwa Investment Co.	1900-01 Avenue Of The Stars	LOS ANGELES	CAG994001	4B196000349	5850	3C	97-045	4/10/02	0.0050	0.0050	DMISCEL
Sikh Study Circle, Inc.	Gw-Sikh Study Circle, Inc.	LOS ANGELES	CAG994001	4B196000249	7693	3C	97-045	4/10/02	0.0002	0.0002	DMISCEL
Sony Pictures Entertainment	Gw-The Culver Studios	CULVER CITY	CAG994002	4B196100019	7567	3B	97-043	4/10/02	0.2600	0.2600	DMISCEL
Southern California Water Co.	Charnock Plant	LOS ANGELES	CAG994002	4B196100018	7360	3B	97-043	4/10/02	0.6000	0.6000	DMISCEL
Southern California Water Co.	Sentney Filtration Plant	CULVER CITY	CAG994002	4B196100030	7994	3B	97-043	4/10/02	0.0270	0.0270	DMISCEL
Spieker Properties	Santa Monica Gateway	LOS ANGELES	CAG994001	4B196000129	7235	3C	97-045	4/10/02	0.0960	0.0960	DMISCEL
SSR Western Multifamily LLC	Alliance Property Management	SANTA MONICA	CAG994003	4B196400067	8207	3C	98-055	5/10/03	0.0200	0.0200	NMISCEL
St. Vincent Medical Center	Gw-Institute Plaza	LOS ANGELES	CAG994001	4B196000053	7154	3C	97-045	4/10/02	0.0005	0.0005	DMISCEL
Star Property Fund, LP	Star Property Fund, LP	BEVERLY HILLS	CAG994001	4B196000371	6978	3C	97-045	4/10/02	0.1500	0.1500	DMISCEL
State Farm Mutual Auto Ins Co	Insurance Office, Westlake Vil	WESTLAKE VILLAGE	CAG994003	4B196400034	5842	3C	98-055	5/10/03	0.0050	0.0050	DMISCEL
Steve P. Rados, Inc.	Sunset Pumping Plant	LOS ANGELES	CAG994001	4B196000312	7787	3C	97-045	4/10/02	0.7200	0.7200	DMISCEL
Temple Beth Am	Gw-Temple Beth Am	LOS ANGELES	CAG994001	4B196000067	7309	3C	97-045	4/10/02	0.0014	0.0014	DMISCEL
The Korean Times Los Angeles	Fremont Plaza	LOS ANGELES	CAG994001	4B196000413	6682	3C	97-045	4/10/02	0.0320		
Third Fairfax, LLC	Gw-K-Mart	LOS ANGELES	CAG994001	4B196000233	7646	3C	97-045	4/10/02	0.0150	0.0150	DMISCEL

Discharger*	Facility	City	NPDES No.	WDID No.	CI No.	Rating	Order No.	Exp.or Review Date	Design Q (MGD)	Baseline Q (MGD)	Waste Type
TMC Realty	Ticketmaster Building	WEST HOLLYWOOD	CAG994001	4B196000388	6685	3C	97-045	4/10/02	0.0500	0.0500	DMISCEL
Topa Management Corp.	Gateway East Office Bldg, La	LOS ANGELES	CAG994001	4B196000350	5853	3C	97-045	4/10/02	0.0080	0.0080	DMISCEL
Tosco / 76 Products Co.	Tank Leak-Unocal SS #1715	LOS ANGELES	CAG834001	4B196600075	6897	2B	97-046	4/10/02	0.1000	0.1000	HCNWTRS
Transamerica Senior Living, Inc	Beverty Hills Clark Plaza	BEVERLY HILLS	CAG994001	4B196000525	8107	3C	97-045	4/10/02	0.0000	0.0000	IMISCEL
University of California LA	University of California LA	LOS ANGELES	CAG994001	4B196000532	8151	3C -	97-045	4/10/02	0.0720	0.0720	
Unocal Corp.	Tank Leak-Unocal Ss #5894	RANCHO PALOS VERDES	CAG834001	4B196600110	7816	2B	97-046	4/10/02	0.0173	0.0173	HCNWTRS
Urban Retail Property	Century City Shopping Center	LOS ANGELES	CAG994001	4B196000407	5834	3C	97-045	4/10/02	0.0500	0.0500	DMISCEL
Villa Marina East Board of Dir	Villa Marina East V	MARINA DEL REY	CAG994001	4B196000402	7892	3C	97-045	4/10/02	0.0001	0.0001	DMISCEL
Water Repenishment Dist Of S.C	South Torrance Test Wells	TORRANCE	CAG994001	4B196000386	7861	3C	97-045	4/10/02	5.7600	5.7600	DMISCEL
W-B Ltd	GW-12100 Wilshire Blvd.	LOS ANGELES	CAG994001	48196000297	7754	3C	97-045	4/10/02	0.0150	0.0150	DMISCEL
Wells Fargo Bank	Nc-Data Processing Center	LOS ANGELES	CAG994003	4B196400002	6641	3C	98-055	5/10/03	0.1000	0.1000	DNONCON
West Basin Municipal Water Dis	West Basin Water Recycling	EL SEGUNDO	CAG674001	4B196300039	7492	3C	97-047	4/10/02	0.4800	0.4800	DMISCEL
Wilroad Associates c/o Hines	Wilshire Rodeo Plaza	BEVERLY HILLS	CAG994001	4B196000355	6679	3C	97-045	4/10/02	0.0490	0.0490	DMISCEL
Wilshire Borgata Owner Assoc.	Gw-60 Units Condominium	LOS ANGELES	CAG994001	4B196000161	7465	3C	97-045	4/10/02	0.0007	0.0007	DMISCEL
Wilshire Owners Association	Wilshire Owners Association	LOS ANGELES	CAG994001	4B196000366	6879	3C	97-045	4/10/02	0.1000	0.1000	DMISCEL
Wilshire West Executive Center	Wilshire West Executive Center	LOS ANGELES	CAG994001	4B196000422	6953	3C	97-045	4/10/02	0.0100	0.0100	DMISCEL
Wilshire West Partners	Gw-Wilshire Renaissance Apts.	LOS ANGELES	CAG994002	4B196100020	6977	3B	97-043	4/10/02	0.0100	0.0100	DMISCEL
World Oil Marketing Co.	Tank Leak-World Oil Marketing2	LOS ANGELES	CAG834001	4B196600101	7788	2B	97-046	4/10/02	0.028	0.0280	HCNWTRS
WRC Properties, Inc.	Office Building, La	LOS ANGELES	CAG994001	4B196000414	6705	3C	97-045	4/10/02	0.0450	0.0450	DMISCEL
Writers Guild Of A. West Inc.	Gw-Fairfax Plaza	LOS ANGELES	CAG994001	4B196000153	7454	3C	97-045	4/10/02	0.021	0.0210	DMISCEL
*General permit dischargers	will be reviewed and may not be	"renewed" but allowed to co	ontinue with e	nrollment							

CAG674001	4
CAG834001	14
CAG914001	6
CAG994001	113
CAG994002	18
CAG994003	6

DCNWTRS 7 DCONTAC 1 DDOMEST 2 DDOMIND 3 DFILBRI 1 DMISCEL 131 DNONCON 5 NNONCON 1 DPROCESS 2 DSTORMS 2 HCNWTRS 16 NCNWTRS 1 NMISCEL 3 NCNSOIL 1 HSTORMS 1 IMISCEL 10

Discharger*	Facility	City	NPDES No.	WDID No.	CI No.	Rating	Order No.	Exp.or Review Date	Design Q (MGD)	Baseline Q (MGD)	Waste Type
LOS ANGELES RIVER WATE	ERSHED			<u> </u>	<u> </u>						
Majors											
Burbank, City Of Public Works	Burbank WWRP, NPDES	BURBANK	CA0055531	4B190101001	4424	1A	98-052	5/10/03	9.0000	5.4190	DDOMIND
LA City Bureau of Sanitation	Tillman WWRP, NPDES	VAN NUYS	CA0056227	4B190106004	5695	1A	98-046	5/10/03	80.000	60.0000	DDOMIND
LA City Bureau of Sanitation	L.AGlendale WWRP, NPDES	LOS ANGELES	CA0053953	48190106001	5675	1A	98-047	6/15/03	20.0000	20.0000	DDOMIND
Las Virgenes MWD	Tapia WWRP, NPDES	CALABASAS	CA0064271	4B191040004	8059	1A	99-066	11/15/01	2.0000	2.0000	DDOMEST
Long Beach City Of	Long Beach City	LONG BEACH	CAS004003	4B190105032	8052	1A	99-06 0	6/29/04	0.0000	0.0000	DSTORMS
Southern California Edison	Dominguez Hills Fuel Oil Fac	COMPTON	CA0052949	4B192111004	5841	3C	99-043	4/10/04	4.3200	4.3200	DMISCEL
The Boeing Company	Rocketdyne Div Santa Susana	SIMI HILLS	CA0001309	4B562013002	6027	1B	98-051	5/10/03	178.0000	15.0000	DSTORMS
Minors											
3M Pharmaceuticals	3M Pharmaceuticals	NORTHRIDGE	CA0063312	4B192594001	7482	2A	98-033	4/10/03	0.1440	0.2440	HCNWTRS
Atlantic Richfield Company	East Hynes Facility	LONG BEACH	CA0059561	4B192010016	6710	3 B	97-019	2/10/02	0.1900	0.1900	DSTORMS
Bank Of America	Nt & Sa L.A. Data Center	LOS ANGELES	CA0057690	4B192475001	6203	2 B	97-126	8/10/02	0.0150	0.0150	DMISCEL
Certainteed Corp.	Asphalt Roofing Mfg, La	LOS ANGELES	CA0001899	4B192355001	0642	2C	98-097	11/10/03	0.1200	0.0500	DSTORMS
Chevron U.S.A. Inc.	Van Nuys Terminal	VAN NUYS	CA0059293	4B192113025	6659	ЗC	96-018	3/10/01	0.0500	0.0500	DSTORMS
Coltec Industries Inc.	Former Menasco Aerosystem Faci	BURBANK	CA0064319	4B191318001	8044	3B	99-088	9/16/04	0.0140	0.0140	DCNWTRS
Consolidated Drum Recondition	Oil Drum Recycling, South Gate	SOUTH GATE	CA0059242	4B192178001	6637	3Ċ	97-024	2/10/02	0.0085	0.0085	DSTORMS
Dial Corp, The	Southwest Grease Business	COMMERCE	CA0062022	4B192545001	6984	3C	99-045	4/10/04	0.0288	0.0288	DSTORMS
Eastman Chemical Co	Eastman Chemical Co	LYNWOOD	CA0063908	4B191297001	7655	2B	99-053	5/10/04	0.0750	0.0750	DCNWTRS
Edington Oil Co.	Long Beach Refinery - Rainfall	LONG BEACH	CA0057363	4B192326003	6181	2B	98-095	11/10/03	0.5600	0.5600	DSTORMS
Exxon Co., U.S.A.	Exxon Company U.S.A.	RANCHO DOMINGUEZ	CA0058971	4B192134001	6522	3C	99-058	5/10/04	0.0320	0.0320	DSTORMS
ExxonMobil Refining Supply Co.	RAS#7-8712	TORRANCE	CA0063304	4B191015005	7394	1A	00-042	4/10/05	0.0010	0.0010	DMISCEL
Filtrol Corp.	Filtrol Corp.	LOS ANGELES	CA0057886	48192488001	6242	2C	97-056	3/10/02	0.8970	0.8970	DSTORMS
Kaiser Aluminum Extruded Prod.	Kaiser Aluminum Extruded Prod.	COMMERCE	CA0000892	4B192389001	6010	3C	99-044	4/10/04	0.1250	0.1500	DPROCES
Kaiser Marquardt, Inc.	Ramjet Testing, Van Nuys	VAN NUYS	CA0003344	4B192070001	1265	3C	98-054	5/10/03	0.0240	0.0240	DCONTAC
LA Co Dept of Public Works	Mun Separate Storm Sewer, MS4s	LOS ANGELES	CAS614001	4B190107099	6948	3C	96-054	7/10/01	0.0010	0.0010	DSTORMS
Lincoln Avenue Water Co.	South Coulter Water Treatment	ALTADENA	CA0064068	4B191300001	7752	3C	97-002	12/10/01	0.0185	5 0.0185	DMISCEL
Los Angeles City of DWP	General Office Building	LOS ANGELES	CA0056855	4B190106035	4135	зC	97-054	4/10/02	1.5000	0 1.5000	DMISCEL
Los Angeles City of DWP	Tunnel # 105	NEWHALL	CA0064149	4B190106099	7839	3B	98-007	1/10/03	0.0059	9 0.0059	DMISCEL
Los Angeles City Of Rec&Parks	Los Angeles Zoo Griffith Park	LOS ANGELES	CA0056545	4B190106036	4551	2B	98-053	5/10/03	2.010	2.0100	DDOMEST

Discharger*	Facility	City	NPDES No.	WDID No.	CI No.	Rating	Order No.	Exp.or Review Date	Design Q (MGD)	Baseline Q (MGD)	Waste Type
Los Angeles County MTA	Metro Lines-Segments 1 & 2a	LOS ANGELES	CA0064092	48192515004	7759	1A	97-049	4/10/02	0.5000	0.5000	HCNWTRS
Los Angeles Turf Club	Santa Anita Park	ARCADIA	CA0064203	4B191319001	8102	3C	99-109	9/10/04	12.7000	12.7000	DMISCEL
Mairoll, Inc.	Voi-Shan Chatsworth	CHATSWORTH	CA0064084	4B191306001	7762	3B	97-016	2/10/02	0.0144	0.0144	DMISCEL
MCA / Universal City Studios	Universal City Studios	UNIVERSAL CITY	CA0002739	4B199017001	5988	3C	96-083	10/10/01	0.1690	0.1690	DFILBRI
Metropolitan Water Dist. Of SC	Rio Hondo Power Plant	SOUTH GATE	CA0059633	4B190115005	6742	3C	97-051	4/10/02	0.0500	0.0500	DNONCON
Owens-Brockway Glass Container	Glass Container Div, Vernon	VERNON	CA0056464	48192085002	6079	2C	97-017	2/10/02	0.4081	0.4081	DNONCON
Pabco Paper Products	Paperboard & Carton Mfg, Vernon	VERNON	CA0057274	48192486001	4671	3C	98-098	11/10/03	0.7458	0.2760	DSTORMS
Pasadena, City Of, DWP	Dept. Of Water & Power	PASADENA	CA0063355	4B190138001	7576	3C	98-057	5/10/03	0.4110	0.4110	DNONCON
Sta - Lube/CRC Industries Inc.	Sta - Lube/CRC Industries Inc.	RANCHO DOMINGUEZ	CA0064025	48191293001	7742	2B	96-089	11/10/01	0.1500	0.0600	DPROCES
Water Repenishment Dist Of S.C	West Coast Basin Desalter	TORRANCE	CA0064238	4B190140001	7949	3 B	99-042	4/10/02	2.2000	2.2000	DFILBRI
General											
21300 Victory Blvd. Ltd. Co.	Warner Corperate Center	WOODLAND HILLS	CAG994002	4B196100001	7794	3B	97-043	4/10/02	0.0100		DMISCEL
550 S. Hope Street Associates	Gw-550 S. Hope St. Building	LOS ANGELES	CAG994001	4B196000003	7063	3C	97-045	4/10/02	0.0001		DMISCEL
5th Street Properties, LLC	Trillium Towers	WOODLAND HILLS	CAG994001	4B196000398	6833	3C	97-045	4/10/02	0.0720	0.0720	DMISCEL
Ah Warner Center Properties	Plaza Six, Warner Center	WOODLAND HILLS	CAG994001	48196000389	6926	3C	97-045	4/10/02	0.0150		DMISCEL
Ah Warner Center Properties	Gw-Warner' Center Plaza 3	WOODLAND HILLS	CAG994001	4B196000313	7792	3C	97-045	4/10/02	0.0113		DMISCEL
Alpha Therapeutic Corp	Blood Fractionation & Process	LOS ANGELES	CAG994003	4B196400043	6453	3C	98-055	5/10/03	0.0200	0.0200	DNONCON
APW ZERO CASES	ZERO CORPZERO WEST DIVISION	BURBANK	CAG994001	4B196000531	7399	3C	97-045	4/10/02	0.0000	0.0000	DCNWTRS
Aramark Uniform Services	Former Aratex Services	LONG BEACH	CAG914001	4B196800021	7395	2 B	97-044	4/10/02	0.0576	0.0576	DCNWTRS
Archdiocese of Los Angeles Cat	Calvary Cernetery	LOS ANGELES	CAG994002	4B196100070	8248	3 B	97-043	4/10/02	0.9000	0.9000	DCNWTRS
Atlantic Richfield Company	Ht-West Hynes Pump Station	LONG BEACH	CAG674001	4B196300062	7770	3C	97-047	4/10/02	0.8000	0.8000	DMISCEL
Atlantic Richfield Company	Former Arco Service Stn. #1860	LOS ANGELES	CAG834001	48196600144	8265	2B	97-046	4/10/02	0.014	0.0140	DCNWTRS
Bank Of America	Bank of America	LOS ANGELES	CAG994001	48196000028	7099	3C	97-045	4/10/02	0.000	0.0001	DMISCEL
Burbank, City Of Public Servic	Gw-Burbank Public Service Dept	BURBANK	CAG994001	4B196000043	7132	3C	97-045	4/10/02	0.100	0.1000	DMISCEL
Burbank, City Of Public Servic	Gw2-Reservoir Forebay	BURBANK	CAG994002	4B196100009	7316	3B	97-043	4/10/02	2.160	2.1600	DMISCEL
California American Water Co.	Gw-Arlington Well # 2	LOS ANGELES	CAG994001	4B196000149	7441	3C	97-045	4/10/02	1.730	0 1.7300	DMISCEL
California Credit Union	California Credit Union	LOS ANGELES	CAG994001	4B196000427	6882	3C	97-045	4/10/02	0.005	0.0050	DMISCEL
California Water Service Co.	Well 27201 & 29001	LONG BEACH	CAG994001	4B196000311	7782	3C	97-045	4/10/02	5.600	5.6000	NMISCEL
California Water Service Co.	Well #'s 21501 & 21502	LONG BEACH	CAG994001	4B196000375	7830	3C	97-045	4/10/02	2.800	2.8000	DMISCEL
California Water Service Co.	Well # 29401	LONG BEACH	CAG994001	4B196000374	7831	3C	97-045	4/10/02	2.200	0 2.2000	DMISCEL

Discharger*	Facility	City	NPDES No.	WDID No.	CI No.	Rating	Order No.	Exp.or Review Date	Design Q (MGD)	Baseline Q (MGD)	Waste Type
California Water Service Co.	Weil # 29701	LONG BEACH	CAG994001	4B196000442	7948	3C	97-045	4/10/02	1.0800	1.0800	DMISCEL
Caltrans	LA-105 Garfield/Ardis Ave.	DOWNEY	CAG914001	4B196800025	8068	2B	97-044	4/10/02	13.7000	13.7000	DCNWTRS
Caltrans	Los Angeles River Watershed	LOS ANGELES	CAG994001	4B196000286	7731	3C	97-045	4/10/02	0.0004	0.0004	DMISCEL
Capital & Conuties U.S.A., Inc.	Capital & Counties U.S.A., Inc.	LOS ANGELES	CAG994001	4B196000493	6972	3C	97-045	4/10/02	0.0005	0.0005	HCNWTRS
CarrAmerica Realty Corp.	CarrAmerica Office Building	WOODLAND HILLS	CAG994001	4B196000474	6917	3C	97-045	4/10/02	0.0001	0.0001	DNONCON
City of Monterey Park	Well No. 12	ROSEMEAD	CAG914001	48196800037	8277	2B	97-044	4/10/02	2.5000	1.0000	NCNWTRS
City of Pasadena	Well #58	PASADENA	CAG994001	4B196000576	8278	3C	97-045	4/10/02	0.0370	0.0370	NMISCEL
Coast Packing Co.	Nc-Coast Packing Co.	VERNON	CAG994003	4B196400003	7652	зC	98-055	5/10/03	0.9900	0.9900	DNONCON
Compton Municipal Water Dept.	Municipal Water Supply Wells	COMPTON	CAG994002	4B196100044	8147	ЗB	97-043	4/10/02	2.1600	2.1600	DMISCEL
Cornerstone Suburban Office,L	First Financial plaza	ENCINO	CAG994001	4B196000399	6713	3C	97-045	4/10/02	0.0280	0.0280	DMISCEL
Crescenta Valley Water Distric	Water Well No. 15	VERDUGO CITY	CAG994002	4B196100059	8181	3B	97-043	4/10/02	1.5000	1.5000	DMISCEL
Darling International Inc.	Darling International Inc.	LOS ANGELES	CAG994001	4B196000569	8250	3C (97-045	4/10/02	1.0000	1.0000	NCNWTRS
Dba "Ultimate"	Nc-Dba "Ultimate"	LOS ANGELES	CAG994003	4B196400005	7679	3C	98-055	5/10/03	0.0001	0.0001	DNONCON
DDR Urban LP	Queens Way Bay Retail Entertai	LONG BEACH	CAG994001	4B196000590	8295	3C	97-045	4/10/02	0.9800	0.9800	IMISCEL
DTSC/England & Assoc.	Former Southland Oil Site	COMMERCE	CAG914001	4B196800033	8152	2B	97-044	4/10/02	0.0140	0.0140	DCNWTRS
Equilon Enterprises, LLC	Shell Station	LYNWOOD	CAG834001	4B196600131	8169	2B	97-046	4/10/02	0.0432	0.0432	DCNWTRS
ExxonMobil Oil Corporation	Tank Leak-Mobil Ss#11-Fm	ENCINO	CAG834001	4B196600097	7760	2B	97-046	4/10/02	0.2940	0.2940	HCNWTRS
Fashion Square Car Wash	Fashion Square Car Wash	SHERMAN OAKS	CAG834001	4B196600127	8081	28	97-046	4/10/02	0.0720	0.0720	DCNWTRS
Figueroa at Wilshire LLC	Gw-Sanwa Bank Plaza	LOS ANGELES	CAG994001	4B196000324	6986	3C	97-045	4/10/02	0.0020	0.0020	DMISCEL
Former Shell SS/Equilon Enter.	Hanna's Arco		CAG834001	4B196600019	7609	2B	97-046	4/10/02	0.0280	0.0280	HCNWTRS
G & K Management Co., Inc.	Gw-Grand Promenade	LOS ANGELES	CAG994001	4B196000135	7611	3C	97-045	4/10/02	0.0110	0.0110	DMISCEL
Glendale Adventist Med. Center	Physicians Medical Terrace	GLENDALE	CAG994003	4B196400017	7448	зC	98-055	5/10/03	0.0129	0.0129	DNONCON
Glendale li Associates, Ltd.	Nc-Glendale Galleria Office	GLENDALE	CAG994003	4B196400006	6683	3C	98-055	5/10/03	0.0025	0.0025	DNONCON
Glendale Memorial Hospital	Health Center	GLENDALE	CAG994003	4B196400022	6903	3C	98-055	5/10/03	0.0210	0.0210	DMISCEL
Grand Central Square	Gw-Parking Structure	LOS ANGELES	CAG994001	4B196000035	7127	3C	97-045	4/10/02	0.0290	0.0290	DMISCEL
Gross Enterprises, Inc.	Encino Executive Plaza	ENCINO	CAG994002	4B196100014	6722	3B	97-043	4/10/02	0.2160	0.2160	DMISCEL.
Hilton Glendale	Red Lion Hotel	GLENDALE	CAG994003	4B196400015	7353	3C	98-055	5/10/03	0.0060	0.0060	DNONCON
Home Savings	Gw-Sherman Oaks Branch	SHERMAN OAKS	CAG994001	4B196000144	7407	3C	97-045	4/10/02	0.0072	2 0.0072	DMISCEL
Interstate Brands Corp.	Tank Leak-Interstate Brands	GLENDALE	CAG834001	4B196600103	7212	2B	97-046	4/10/02	0.1500	0.0038	HCNWTRS
JEFFERSON SMURFIT CORP	Jefferson Smurfit Corporation	LOS ANGELES	CAG994001	4B196000581	8297	3C	97-045	4/10/02	1.0000	1.0000	IMISCEL

Discharger*	Facility	City	NPDES No.	WDID No.	CI No.	Rating	Order No.	Exp.or Review Date	Design Q (MGD)	Baseline Q (MGD)	Waste Type
Jet Propulsion Laboratory	Jet Propulsion Lab.	PASADENA	CAG994001	4B196000430	7480	3C	97-045	4/10/02	0.0070	0.0070	DMISCEL
L & R Auto Parks, Inc.	Parking Structure 220 S.Spring	LOS ANGELES	CAG994003	4B196400051	7013	3C	98-055	5/10/03	0.0280	0.0280	DMISCEL
LA Co Dept of Public Works	Alamitos Barrier Project 1,2&3	LONG BEACH	CAG994001	4B196000501	8066	3C	97-045	4/10/02	0.1440	0.1440	DMISCEL
LA Co Dept of Public Works	Project 9037 Unit 4	LONG BEACH	CAG994002	4B196100058	8162	3B	97-043	4/10/02	0.0360	0.0360	IMISCEL
Laeroc 1998 Income Fund, L.P.	Carbon Cannister Water Trt Sys	LOS ANGELES	CAG994003	4B196400048	6915	3C	98-055	5/10/03	0.0045	0.0045	DCNWTRS
Lasmo Petroleum Inc.	Carson Tank Farm	CARSON	CAG834001	4B196600077	7642	2B	97-046	4/10/02	0.0216	0.0216	HCNWTRS
Long Beach Building Materials	Long Beach Building Materials	LONG BEACH	CAG834001	4B196600128	8123	2B	97-046	4/10/02	0.0600	0.0600	ICNWTRS
Los Angeles City of DWP	Roscoe Tank Line No. 2	CANOGA PARK	CAG674001	4B196300097	7999	3C	97-047	4/10/02	0.4500	0.4500	DMISCEL
Los Angeles City of DWP-	East Valley Water Recycling Pj	SAN FERNANDO	CAG674001	4B196300089	7943	3C	97-047	4/10/02	0.3600	0.3600	DMISCEL
Los Angeles City of DWP	Valley Generating Station	SUN VALLEY	CAG674001	4B196300129	8244	зC	97-047	4/10/02	0.0300	0.0300	
Los Angeles City of DWP	Sepulveda Trunk Line Project	GRANADA HILLS	CAG674001	4B196300132	8245	3C	97-047	4/10/02	1.0000	1.0000	NMISCEL
Los Angeles City of DWP	Burbank Trunk Line	LOS ANGELES	CAG674001	4B196300131	8262	3C	97-047	4/10/02	1.0000	1.0000	
Los Angeles City of DWP	Pollock Wells Treatment Plant	LOS ANGELES	CAG914001	4B196800016	7637	2B	97-044	4/10/02	0.3200	0.3200	DMISCEL
Los Angeles City of DWP	Burbank Trunk Line	LOS ANGELES	CAG994002	4B196100072	8260	3 B	97-043	4/10/02	0.1500	0.1500	HCNWTRS
Los Angeles City of DWP	Sepulveda Trunk Line Project	GRANADA HILLS	CAG994002	4B196100071	8269	3 B	97-043	4/10/02	0.5830	0.1510	DCNWTRS
Los Angeles County DPW	Laurel Park Road Pumping Plant	RANCHO DOMINGUEZ	CAG994002	4B196100073	8301	3 B	97-043	4/10/02	0.0200	0.0200	NCNWTRS
Los Angeles County I.S.D.	Gw-W. San Fernando Courthouse	CHATSWORTH	CAG994001	4B196000093	7273	3C	97-045	4/10/02	0.0280	0.0280	DMISCEL
Los Angeles County Parking Aut	Gw-Watt Disney Hall Parking	LOS ANGELES	CAG994001	4B196000076	7227	3C	97-045	4/10/02	0.0360	0.0360	DMISCEL
Los Angeles Unified School Dis	Tank Leak-Los Angeles Unified	LOS ANGELES	CAG834001	4B196600066	7521	2 B	97-046	4/10/02	0.001	5 0.0015	HCNWTRS
Lubricating Specialties Co.	Lubricating Specialties Co.	VERNON	CAG994003	4B196400044	6761	3C	98-055	5/10/03	0.1200	0.0000	DSTORMS
Maguire Partners	The Gas Company Tower	LOS ANGELES	CAG994003	4B196400050	7005	3C	98-055	5/10/03	0.014	4 0.0144	NDRILLS
Mammoth Apartments, LLC	Mammoth Apartments	SHERMAN OAKS	CAG994001	4B196000546	8172	3C	97-045	4/10/02	0.000	3 0.0008	IMISCEL
Metropolitan Water Dist. Of SC	Greg Avenue Power Plant	SUN VALLEY	CAG994003	4B196400029	7588	3C	98-055	5/10/03	0.007	5 0.0075	DMISCEL
Mobil Oil Corp.	Vernon Terminal	VERNON	CAG674001	4B196300120	8160	3C	97-047	4/10/02	0.610	0.6100	IMISCEL
Monrovia, City of	Well # 6	MONROVIA	CAG994001	4B196000387	7870	3C	97-045	4/10/02	5.800	5.8000	DMISCEL
Newtone Properties c/o HMC	Newton Properties c/o HMC	LOS ANGELES	CAG914001	4B196800012	7837	2B	97-044	4/10/02	0.288	0 0.2880	DMISCEL
Norwalk, City Of	Gw-G. W. Wells Nos. 3, 4, 5, 8	NORWALK	CAG994001	4B196000063	7188	3C	97-045	4/10/02	0.240	0 0.2400	DMISCEL
One California Plaza	Gw-One California Plaza	LOS ANGELES	CAG994001	4B196000193	7560	3C	97-045	4/10/02	0.000	5 0.0005	DMISCEL
Pacific Pipeline System, LLC.	West Hynes Station	LONG BEACH	CAG674001	4B196300115	8122	3C	97-047	4/10/02	0.080		DMISCEL
Pico Water District	Gw-Pico Water District	PICO RIVERA	CAG994001	4B196000114	7317	3C	97-045	4/10/02	3.000	0 3.0000	DMISCEL

Discharger*	Facility	City	NPDES No.	WDID No.	Cl No.	Rating	Order No.	Exp.or Review Date	Design Q (MGD)	Baseline Q (MGD)	Waste Type
California Water Service Co.	Well # 29701	LONG BEACH	CAG994001	4B196000442	7948	3C	97-045	4/10/02	1.0800	1.0800	DMISCEL
Caltrans	LA-105 Garfield/Ardis Ave.	DOWNEY	CAG914001	4B196800025	8068	2B	97-044	4/10/02	13.7000	13.7000	DCNWTRS
Caltrans	Los Angeles River Watershed	LOS ANGELES	CAG994001	4B196000286	7731	3C	97-045	4/10/02	0.0004	0.0004	DMISCEL
Capital & Conuties U.S.A., Inc.	Capital & Counties U.S.A., Inc.	LOS ANGELES	CAG994001	4B196000493	6972	3C	97-045	4/10/02	0.0005	0.0005	HCNWTRS
CarrAmerica Realty Corp.	CarrAmerica Office Building	WOODLAND HILLS	CAG994001	4B196000474	6917	3C	97-045	4/10/02	0.0001	0.0001	DNONCON
City of Monterey Park	Well No. 12	ROSEMEAD	CAG914001	4B196800037	8277	2B	97-044	4/10/02	2.5000	1.0000	NCNWTRS
City of Pasadena	Well #58	PASADENA	CAG994001	4B196000576	8278	3C	97-045	4/10/02	0.0370	0.0370	NMISCEL
Coast Packing Co.	Nc-Coast Packing Co.	VERNON	CAG994003	4B196400003	7652	3C	98-055	5/10/03	0.9900	0.9900	DNONCON
Compton Municipal Water Dept.	Municipal Water Supply Wells	COMPTON	CAG994002	4B196100044	8147	3B	97-043	4/10/02	2.1600	2.1600	DMISCEL
Cornerstone Suburban Office,L	First Financial plaza	ENCINO	CAG994001	4B196000399	6713	3C	97-045	4/10/02	0.0280	0.0280	DMISCEL
Crescenta Valley Water Distric	Water Well No. 15	VERDUGO CITY	CAG994002	4B196100059	8181	3B	97-043	4/10/02	1.5000	1.5000	DMISCEL
Darling International Inc.	Darling International Inc.	LOS ANGELES	CAG994001	4B196000569	8250	3C (97-045	4/10/02	1.0000	1.0000	NCNWTRS
Dba "Ultimate"	Nc-Dba "Ultimate"	LOS ANGELES	CAG994003	4B196400005	7679	3C	98-055	5/10/03	0.0001	0.0001	DNONCON
DDR Urban LP	Queens Way Bay Retail Entertai	LONG BEACH	CAG994001	4B196000590	8295	3C	97-045	4/10/02	0.9800	0.9800	IMISCEL
DTSC/England & Assoc.	Former Southland Oil Site	COMMERCE	CAG914001	4B196800033	8152	2B	97-044	4/10/02	0.0140	0.0140	DCNWTRS
Equilon Enterprises, LLC	Shell Station	LYNWOOD	CAG834001	4B196600131	8169	2B	97-046	4/10/02	0.0432	0.0432	DCNWTRS
ExxonMobil Oil Corporation	Tank Leak-Mobil Ss#11-Fm	ENCINO	CAG834001	4B196600097	7760	2B	97-046	4/10/02	0.2940	0.2940	HCNWTRS
Fashion Square Car Wash	Fashion Square Car Wash	SHERMAN OAKS	CAG834001	4B196600127	8081	2B	97-046	4/10/02	0.0720	0.0720	DCNWTRS
Figueroa at Wilshire LLC	Gw-Sanwa Bank Plaza	LOS ANGELES	CAG994001	4B196000324	6986	зC	97-045	4/10/02	0.0020	0.0020	DMISCEL
Former Shell SS/Equilon Enter.	Hanna's Arco		CAG834001	4B196600019	7609	2B	97-046	4/10/02	0.0280	0.0280	HCNWTRS
G & K Management Co., Inc.	Gw-Grand Promenade	LOS ANGELES	CAG994001	48196000135	7611	3C	97-045	4/10/02	0.0110	0.0110	DMISCEL
Glendale Adventist Med. Center	Physicians Medical Terrace	GLENDALE	CAG994003	4B196400017	7448	3C	98-055	5/10/03	0.0129	0.0129	DNONCON
Glendale li Associates, Ltd.	Nc-Glendale Galleria Office	GLENDALE	CAG994003	4B196400006	6683	3C	98-055	5/10/03	0.0025	5 0.0025	DNONCON
Glendale Memorial Hospital	Health Center	GLENDALE	CAG994003	4B196400022	6903	3C	98-055	5/10/03	0.0210	0.0210	DMISCEL
Grand Central Square	Gw-Parking Structure	LOS ANGELES	CAG994001	4B196000035	7127	3C	97-045	4/10/02	0.0290	0.0290	DMISCEL
Gross Enterprises, Inc.	Encino Executive Plaza	ENCINO	CAG994002	4B196100014	6722	3B	97-043	4/10/02	0.2160	0.2160	DMISCEL
Hilton Glendale	Red Lion Hotel	GLENDALE	CAG994003	4B196400015	7353	3C	98-055	5/10/03	0.0060	0.0060	DNONCON
Home Savings	Gw-Sherman Oaks Branch	SHERMAN OAKS	CAG994001	4B196000144	7407	3C	97-045	4/10/02	0.0072	2 0.0072	DMISCEL
Interstate Brands Corp.	Tank Leak-Interstate Brands	GLENDALE	CAG834001	4B196600103	7212	2B	97-046	4/10/02	0.1500	0.0038	HCNWTRS
JEFFERSON SMURFIT CORP	Jefferson Smurfit Corporation	LOS ANGELES	CAG994001	4B196000581	8297	3C	97-045	4/10/02	1.000	0 1.0000	IMISCEL

Discharger*	Facility	City	NPDES No.	WDID No.	CI No.	Rating	Order No.	Exp.or Review Date	Design Q (MGD)	Baseline Q (MGD)	Waste Type
Jet Propulsion Laboratory	Jet Propulsion Lab.	PASADENA	CAG994001	4B196000430	7480	3C	97-045	4/10/02	0.0070	0.0070	DMISCEL
L & R Auto Parks, Inc.	Parking Structure 220 S. Spring	LOS ANGELES	CAG994003	4B196400051	7013	3C	98-055	5/10/03	0.0280	0.0280	DMISCEL
LA Co Dept of Public Works	Alamitos Barrier Project 1,2&3	LONG BEACH	CAG994001	4B196000501	8066	3C	97-045	4/10/02	0.1440	0.1440	DMISCEL
LA Co Dept of Public Works	Project 9037 Unit 4	LONG BEACH	CAG994002	48196100058	8162	3 B	97-043	4/10/02	0.0360	0.0360	IMISCEL
Laeroc 1998 Income Fund, L.P.	Carbon Cannister Water Trt Sys	LOS ANGELES	CAG994003	4B196400048	6915	3C	98-055	5/10/03	0.0045	0.0045	DCNWTRS
Lasmo Petroleum Inc.	Carson Tank Farm	CARSON	CAG834001	4B196600077	7642	2B	97-046	4/10/02	0.0216	0.0216	HCNWTRS
Long Beach Building Materials	Long Beach Building Materials	LONG BEACH	CAG834001	4B196600128	8123	2B	97-046	4/10/02	0.0600	0.0600	ICNWTRS
Los Angeles City of DWP	Roscoe Tank Line No. 2	CANOGA PARK	CAG674001	4B196300097	7999	3C	97-047	4/10/02	0.4500	0.4500	DMISCEL
Los Angeles City of DWP.	East Valley Water Recycling Pj	SAN FERNANDO	CAG674001	4B196300089	7943	3C	97-047	4/10/02	0.3600	0.3600	DMISCEL
Los Angeles City of DWP	Valley Generating Station	SUN VALLEY	CAG674001	4B196300129	8244	3C	97-047	4/10/02	0.0300	0.0300	
Los Angeles City of DWP	Sepulveda Trunk Line Project	GRANADA HILLS	CAG674001	4B196300132	8245	3C	97-047	4/10/02	1.0000	1.0000	NMISCEL
Los Angeles City of DWP	Burbank Trunk Line	LOS ANGELES	CAG674001	4B196300131	8262	3C	97-047	4/10/02	1.0000) 1.0000	
Los Angeles City of DWP	Pollock Wells Treatment Plant	LOS ANGELES	CAG914001	4B196800016	7637	2B	97-044	4/10/02	0.3200	0.3200	DMISCEL
Los Angeles City of DWP	Burbank Trunk Line	LOS ANGELES	CAG994002	4B196100072	8260	3B	97-043	4/10/02	0.1500	0.1500	HCNWTRS
Los Angeles City of DWP	Sepulveda Trunk Line Project	GRANADA HILLS	CAG994002	4B196100071	8269	3 B	97-043	4/10/02	0.583	0.1510	DCNWTRS
Los Angeles County DPW	Laurel Park Road Pumping Plant	RANCHO DOMINGUEZ	CAG994002	4B196100073	8301	3B	97-043	4/10/02	0.020	0.0200	NCNWTRS
Los Angeles County I.S.D.	Gw-W. San Fernando Courthouse	CHATSWORTH	CAG994001	4B196000093	7273	3C	97-045	4/10/02	0.028	0.0280	DMISCEL
Los Angeles County Parking Aut	Gw-Walt Disney Hall Parking	LOS ANGELES	CAG994001	4B196000076	7227	3C	97-045	4/10/02	0.036	0.0360	DMISCEL
Los Angeles Unified School Dis	Tank Leak-Los Angeles Unified	LOS ANGELES	CAG834001	4B196600066	7521	2B	97-046	4/10/02	0.001	5 0.0015	HCNWTRS
Lubricating Specialties Co.	Lubricating Specialties Co.	VERNON	CAG994003	4B196400044	6761	3C	98-055	5/10/03	0.120	0.0000	DSTORMS
Maguire Partners	The Gas Company Tower	LOS ANGELES	CAG994003	4B196400050	7005	3C	98-055	5/10/03	0.014	4 0.0144	NDRILLS
Mammoth Apartments, LLC	Mammoth Apartments	SHERMAN OAKS	CAG994001	4B196000546	8172	3C	97-045	4/10/02	0.000	8 0.0008	IMISCEL
Metropolitan Water Dist. Of SC	Greg Avenue Power Plant	SUN VALLEY	CAG994003	4B196400029	7588	3C	98-055	5/10/03	0.007	5 0.0075	DMISCEL
Mobil Oil Corp.	Vernon Terminal	VERNON	CAG674001	4B196300120	8160	3C	97-047	4/10/02	0.610	0 0.6100	IMISCEL
Monrovia, City of	Well # 6	MONROVIA	CAG994001	4B196000387	7870	3C	97-045	4/10/02	5.800	0 5.8000	DMISCEL
Newtone Properties c/o HMC	Newton Properties c/o HMC	LOS ANGELES	CAG914001	4B196800012	7837	2B	97-044	4/10/02	0.288	0 0.2880	DMISCEL
Norwalk, City Of	Gw-G. W. Wells Nos. 3, 4, 5, 8	NORWALK	CAG994001	4B196000063	7188	3C	97-045	4/10/02	0.240	0 0.2400	DMISCEL
One California Plaza	Gw-One California Plaza	LOS ANGELES	CAG994001	4B196000193	7560	3C	97-045	4/10/02	0.000	5 0.0005	DMISCEL
Pacific Pipeline System, LLC.	West Hynes Station	LONG BEACH	CAG674001	4B196300115	8122	3C	97-047	4/10/02	0.080	0.0800	DMISCEL
Pico Water District	Gw-Pico Water District	PICO RIVERA	CAG994001	4B196000114	7317	3C	97-045	4/10/02	3.000	0 3.0000	DMISCEL

Discharger⁴	Facility	City	NPDES No.	WDID No.	CI No.	Rating	Order No.	Exp.or Review Date	Design Q (MGD)	Baseline Q (MGD)	Waste Type
Robert Chan	B.C. Plaza	LOS ANGELES	CAG994003	4B196400047	6885	3C	98-055	5/10/03	0.0120	0.0120	DMISCEL
Sierracin/Sylmar Corp.	Nc-Sierracin.Sylmar Corp.	SYLMAR	CAG994003	4B196400009	6008	3C	98-055	5/10/03	0.0100	0.0100	DNONCON
South Gate, City Of	Gw-South Gate Park Reservoir	SOUTH GATE	CAG994001	4B196000071	7295	3C	97-045	4/10/02	0.0005	0.0005	DMISCEL
South Gate, City Of	Gw-Well-Head Wts Const.	SOUTH GATE	CAG994001	4B196000105	7304	3C	97-045	4/10/02	21.1800	21.1800	DMISCEL
Southern California Edison	EPTC Pipeline (Los Angele Riv)		CAG674001	4B196300111	8096	3C	97-047	4/10/02	0.4200	0.4200	IMISCEL
Southern California Edison	Tank Leak-Compton Service Cen.	COMPTON	CAG834001	48196600108	7210	2B	97-046	4/10/02	0.0051	0.0037	HCNWTRS
Southern California Edison	GW-EDISON PIPELINE & TERMINAL	LOS ANGELES	CAG994001	4B196000322	7811	3C	97-045	4/10/02	0.2200	0.2200	DMISCEL
Southern California Gas Co.	Line 120 Pipeline Relocation Pj	VAN NUYS	CAG674001	4B196300117	8155	3C	97 -047	4/10/02	0.5000	0.5000	IMISCEL
Southern California Water Co.	Chanslor Well	BELL	CAG994001	4B196000519	8112	3C	97-045	4/10/02	0.0010	0.0010	IMISCEL
Southern California Water Co.	Goodyear Site	LOS ANGELES	CAG994002	4B196100045	8134	3B	97-043	4/10/02	0.4800	0.4800	IMISCEL
Southern California Water Co.	Priory Site	BELL GARDENS	CAG994002	4B196100050	8141	3B	97-043	4/10/02	0.4800	0.4800	IMISCEL
Southern California Water Co.	Nadeau Site	LOS ANGELES	CAG994002	4B196100052	8143	3 B	97-043	4/10/02	0.4800	0.4800	IMISCEL
Southern California Water Co.	Gage Site Water Wells	BELL GARDENS	~ CAG994002	4B196100061	8184	3B	97-043	4/10/02	1.4400	1.4400	DCNWTRS
Southern California Water Co.	Clara Site	BELL GARDENS	CAG994002	4B196100054	8145	3B	97-043 [°]	4/10/02	0.4800	0.4800	NMISCEL
Southern California Water Co.	Hoffman Plant	CUDAHY	CAG994003	4B196400056	8064	3C	98-055	5/10/03	0.0300	0.0300	IMISCEL
Southern California Water Co.	Century Site	PARAMOUNT	CAG994003	4B196400070	8240	зC	98-055	5/10/03	0.4800	0.4800	IMISCEL
Southern California Water Co.	San Gabriel Plant	ROSEMEAD	CAG994003	4B196400074	8252	ЗC	98-055	5/10/03	0.0210	0.0210	IFILBRI
The Pacific Condo Assoc.	The Pacific	LONG BEACH	CAG994001	4B196000453	6973	3C	97-045	4/10/02	0.0130	0.0130	DMISCEL
Thrifty Oil Co.	Thrifty Oil Co. # 132	TARZANA	CAG834001	4B196600118	6942	2B .	97-046	4/10/02	0.1000	0.1000	HCNWTRS
TOSCO MARKETING COMPANY	76 Products Station #1747	STUDIO CITY	CAG834001	4B196600148	8290	2B	97-046	4/10/02	0.0150	0.0150	DCNWTRS
Tract 349 Mutual Water Company	Well 2 & 3 and 2 Tanks	CUDAHY	CAG994003	4B196400059	8070	3C	98-055	5/10/03	0.7200	0.7200	IMISCEL
Two Calif Plaza/Arden Realty	Two Calif Plaza/Equity Office	LOS ANGELES	CAG994001	4B196000027	7098	3C	97-045	4/10/02	0.0001	0.0001	DMISCEL
United Storm Water, Inc.	Storm Drain Cleaning I	LOS ANGELES	CAG994002	4B196100034	8024	3B	97-043	4/10/02	0.0432	0.0432	• DMISCEL
United Storm Water, Inc.	Storm Drain Cleaning II	LOS ANGELES	CAG994002	4B196100035	8025	3B	97-043	4/10/02	0.0432	2 0.0432	DMISCEL
University Of Southern Calif.	Center for Health Professions	LOS ANGELES	CAG994001	4B196000450	7961	3C	97-045	4/10/02	0.0300	0.0300	DMISCEL
Vopak USA Inc.	Vopak USA Inc.	LOS ANGELES	CAG914001	4B196800038	8315	2B	97-044	4/10/02	0.1400	0.1400	HMISCEL
Walnut Park Mutual Water Co.	Well # 11	HUNTINGTON PARK	CAG994001	4B196000437	7942	3C	97-045	4/10/02	3.0000	.3.0000	DMISCEL
Warner Brothers Inc.	Warner Brothers Studio Facilit	BURBANK	CAG994003	4B196400053	8060	3C	98-055	5/10/03	1.5120	0 1.5120	IMISCEL
Water Repenishment Dist Of S.C	Dominguez Monitoring Wells	WILMINGTON	CAG994001	4B196000403	7895	3C	97-045	4/10/02	0.000	3 0.0003	DMISCEL
Westland Investment	Central Stocker Ltd.	GLENDALE	CAG994003	4B196400011	6762	3C	98-055	5/10/03	0.002	0 0.0020	DNONCON

Discharger*	Facility	City	NPDES No.	WDID No.	CI No.	Rating	Order No.	Exp.or Review Date	Design Q (MGD)	Baseline Q (MGD)	Waste Type
World Oil Marketing Co.	Tank Leak-World Oil Marketing1	ARTESIA	CAG834001	4B196600080	7667	2B	97-046	4/10/02	0.7200	0.7200	HCNWTRS
*General permit discharg	jers will be reviewed and may not be	"renewed" but allo	wed to continue wi	th enrollment			-				
CAG674001 10	DCNWTRS 14										
CAG834001 13	DCONTACT 1									-	
CAG914001 7	DDOMEST 2										
CAG994001 45	DDOMIND 3										
CAG994002 17	DFILBRI 2										
CAG994003 20	DMISCEL 58									-	
	DNONCON 12										
	DPROCES 2 DSTORMS 12	•									
	HCNWTRS 12										
	NDRILL 1										
	HMISCEL 1							•			
	ICNWTRS 1		.								
	NCNWTRS 3										
	IFILBRI 1										
	IMISCEL 15										
	NMISCEL 3										
		· · · ·									
			•								
-								•			

. 2

Discharger*	Facility	City	NPDES No.	WDID No.	CI No.	Rating	Order No.	Exp. or Review Date	Design Q (MGD)	Baseline Q (MGD)	Waste Type
SAN GABRIEL RIVER WATERS	SHED						•				
Majors											
AES Alamitos, L.L.C.	Alamitos Generating Station	LONG BEACH	CA0001139	4B192111006	6113	1A	00-082	5/10/05	1275.0000	1275.0000	DPROCES
Cenco Refining Co.	Santa Fe Springs Refinery	SANTA FE SPRINGS	CA0057177	4B192093001	6154	1A	00-068	4/10/05	4.7600	4.7600	DSTORMS
Long Beach City Of	Long Beach City	LONG BEACH	CAS004003	4B190105032	8052	1A ⁻	99-060	6/29/04	0.0000	0.0000	DSTORMS
Los Angeles City of DWP	Haynes Generating Station	LONG BEACH	CA0000353	4B193500002	2769	1A	00-081	5/10/05	1011.0000	1011.0000	DCONTAC
Los Angeles County San Dist	Long Beach WWRP, NPDES	LONG BEACH	CA0054119	4B190107014	5662	1A	95-076	5/10/00	25.0000	19.5000	DDOMIND
Los Angeles County San Dist	Whittier Narrows WWRP, NPDES	EL MONTE	CA0053716	4B190107016	2848	1A	95-082	5/10/00	15.0000	10.6900	DDOMIND
Los Angeles County San Dist	Los Coyotes WWRP, NPDES	CERRITOS	CA0054011	4B190107015	5059	1A	95-077	5/10/00	37.5000	33.4000	DDOMIND
Los Angeles County San Dist	San Jose Creek WWRP, NPDES	WHITTIER	CA0053911	4B190107020	5542	1A	95-079	5/10/00	100.0000	84.0000	DDOMIND
Los Angeles County San Dist	Whittier Narrows WWRP, NPDES	EL MONTE	CA0053716	4B190107016	2848	1A	95-082	5/10/00	15.0000	10.6900	DDOMIND
Los Angeles County San Dist	Pomona WWRP, NPDES	POMONA	CA0053619	4B190107019	0755	1A	95-078	5/10/00	15.0000	15.0000	DDOMIND
Minors											
Norwalk Industries Co.	Ecology Auto Wrecking	SANTA FE SPRINGS	CA0056928	4B199032001	6041	1C	97-076	5/10/02	2.1000	2.1000	DSTORMS
California Dairies Inc.	California Dairies Inc.	ARTESIA	CA0057371	4B192454001	6166	3C	99-136	12/9/04	0.2200	0.2200	DMISCEL
California State University	CSU, Long Beach, Pool, Etc	LONG BEACH	CA0054267	4B190800001	2952	3C	94-034	4/10/99	0.0500	0.0120	DMISCEL
Covina Irrigating Co.	Treatment Plant #1	GLENDORA	CA0060577	4B192526001	6849	зC	99-137	12/9/04	0.1725	0.1725	DPROCES
ExxonMobil Refining Supply Co.	RAS#7-8712	TORRANCE,	CA0063304	4B191015005	7394	1A	00-042	4/10/05	0.0010	0.0010	DMISCEL
Golden West Refining Co.	Santa Fe Springs Refinery	SANTA FE SPRINGS	CA0055115	4B192162001	6083	2A	00-051	3/10/05	17.2140	17.2140	DSTORMS
Hemlock Mutual Water Company	Hemlock Mutual Water Company	EL MONTE	CA0059552	4B191152001	6706	3C	97-108	7/10/02	0.0022	0.0022	DWSHWTR
LACnty. FairHotel&Expo Complex	Fairplex	POMONA	CA0064254	4B190144001	8101	3C	99-107	9/10/04	14.3300	14.3300	DMISCEL
Libbey Glass Inc.	City Of Industry Facility	CITY OF INDUSTRY	CA0001821	4B192085001	2955	3C	99-132	11/10/04	0.5200	0.5200	DCONTAC
Los Angeles City of DWP	Tank A,B,C,D Area,Haynes PI,Lb	LONG BEACH	CA0057649	4B190106007	6208	3C	00-025	2/10/05	0.4200	0.1500	DSTORMS
Los Angeles City of DWP	Tank E Area, Haynes Pit, Lb	LONG BEACH	CA0057665	4B190106049	6209	3C	00-026	2/10/05	0.2200	0.0500	DSTORMS
Los Angeles City of DWP	Tank F,G Area,Haynes Plt, Lb	LONG BEACH	CA0057673	4B190106050	6210	3C	00-027	2/10/05	0.5900	0.0600	DSTORMS
Los Angeles City of DWP	Tank H, J Area, Haynes Plt. Lb	LONG BEACH	CA0056995	4B190106042	6142	3C	00-028	2/10/05	0.7150	0.1000	DSTORMS
Lubricating Specialties Co.	Pico Rivera, Oil Blending	PICO RIVERA	CA0059013	4B192127001	6521	3C	97-052	4/10/02	0.2580	0.2580	DSTORMS
Metropolitan Water Dist. Of SC	Weymouth Softening&Filtration	LA VERNE	CA0057070	4B190115004	6141	3B	99-102	10/28/05	0.1500	0.1500	IMISCEL
Royal Catering	Royal Catering, El Monte	EL MONTE	CA0053392	4B191106001	5849	2C	00-112	6/10/05	0.0500	0.0500	DSTORMS
Saint-Gobain Containers,LLC	Saint-Gobain Containers, LLC	EL MONTE	CA0000884	48192262001	5720	3C	98-096	11/10/03	0.8000	0.8000	DPROCES

Discharger*	Facility	City	NPDES No.	WDID No.	CI No.	Rating	Order No.	Exp. or Review Date	Design Q (MGD)	Baseline Q (MGD)	Waste Type
SFPP, LP	Norwalk Pump Station	NORWALK	CA0063509	4B192597001	7497	1A	00-088	5/10/05	0.1440	0.0720	HCNWTRS
TRW Inc.	Ground Water Treatment	CITY OF INDUSTRY	CA0064114	4B192557004	7531	3 B	97-057	4/10/02	0.0720	0.0720	HCNWTRS
U.S. Gypsum Co.	U.S. Gypsum Co.	LA MIRADA	CA0063461	4B191287001	7481	2A	00-066	4/10/05	0.0500	0.0500	HCNWTRS
Unocal Corp.	Former La Mirada Plant	LA MIRADA	CA0063975	4B192131031	7688	-3C	99-138	11/10/04	0.0072	0.0072	DCONTAC
US Navy Defense Fuel Supply Ce	Defense Fuel Supply - Norwalk	NORWALK	CA0059137	4B190705001	6572	3B	99-133	10/10/04	0.5400	0.5400	DSTORMS
Wheelabrator Norwalk Energy Co	State Hospital Cogeneration Pt	NORWALK	CA0059927	4B191168001	6767	3B	00-008	12/10/05	0.1177	0.1177	DNONCON
General											
Adams Ranch Mutual Water Co.	Adams Ranch Mutual Water Co.	ROSEMEAD	CAG994001	4B196000574	8286	3C	97-045	4/10/02	0.4320	0.4320	NCNWTRS
Arco Products Co.	Arco Facility No. 5217	LAKEWOOD	CAG834001	4B196600141	8253	2B	97-046	4/10/02	0.0080	0.0080	IDOMEST
Ashland Chemical Company	Ashland Chemical Company	SANTA FE SPRINGS	CAG914001	4B196800001	7785	2B	97-044	4/10/02	0.2160	0.2160	HCNWTRS
B F Goodrich Aerospace	B F Goodrich Aerospace Carbon	SANTA FE SPRINGS	CAG994003	4B196400039	7963	3C	98-055	5/10/03	0.0240	0.0240	DMISCEL
Bell Gardens, City Of, DPW	Gw-Domestic Water Well	BELL GARDENS	CAG994001	4B196000276	7708	3C	97-045	4/10/02	0.0010	0.0010	DMISCEL
Bumble Bee Seafoods, Inc.	Santa Fe Springs Facility	SANTA FE SPRINGS	CAG994003	4B196400062	6913	3C	98-055	5/10/03	0.2500	0.2500	DNONCON
California American Water Co.	Hall Well Site	TEMPLE CITY	CAG994001	48196000446	7957	3C	97-045	4/10/02	1.4400	1.4400	DMISCEL
California American Water Co.	Longden Well	SAN MARINO	CAG994001	4B196000377	7843	3C	97-045	4/10/02	1.1400	1.1400	DMISCEL
Caltrans	LA-105 Woodruff Ave	DOWNEY	CAG914001	48196800026	8069	2 B	97-044	4/10/02	3.6000	3.6000	DCNWTRS
Caltrans	San Gabriel River Watershed	WHITTIER	CAG994001	4B196000285	7730	3C	97-045	4/10/02	0.0004	0.0004	DMISCEL
Caltrans	Route 10 Pavement Rehab. Pj.	POMONA	CAG994001	4B196000504	8072	3C	97-045	4/10/02	0.4560	0.4560	DMISCEL
Candet Properties Inc.	Diamond Crest Plaza	CERRITOS	CAG994003	4B196400061	6914	3C	98-055	5/10/03	0.0053	0.0053	DCNWTRS
Carrier Corporation	VOC-Carrier Coporation	CITY OF INDUSTRY	CAG914001	4B196800002	7786	2B	97-044	4/10/02	1.2000	1.2000	HCNWTRS
Cerritos, City Of	Gw-Cerritos Sheriff Station	CERRITOS	CAG994001	4B196000216	7604	3C	97-045	4/10/02	0.0220	0.0220	DMISCEL
Cerritos, City Of	C-5 Water Well	CERRITOS	CAG994001	4B196000538	8164	3C	97-045	4/10/02	3.0000	3.0000	IMISCEL
CH2M Hill	Whittier Narrows Early Action	SOUTH EL MONTE	CAG914001	4B196800030	8056	2B	97-044	4/10/02	0.0015	0.0015	DCNWTRS
DEFENSE ENERGY SUPPLY CENTER	DFSP Norwalk Facility	NORWALK	CAG834001	4B196600136	7585	2B	97-046	4/10/02	0.1440	0.1440	
Downey, City Of, Water Supply	Gw-Water Supply Well # 11	DOWNEY	CAG994001	4B196000148	7431	3C	97-045	4/10/02	0.1350	0.0270	DMISCEL
East Pasadena Water Co.	Water Well No. 10	PASADENA	CAG994001	4B196000550	8131	3C	97-045	4/10/02	3.0000	3.0000	IMISCEL
Equilon Enterprises, LLC	Shell Service Station	CERRITOS	CAG834001	4B196600139	8230	2B	97-046	4/10/02	0.0100	0.0100	DCNWTRS
EQUIVA SERVICES LLC	MTBE Remediation Project	CITY OF INDUSTRY	CAG834001	4B196600147	8294	2B	97-046	4/10/02	0.0150	0.0150	HCNWTRS
Eric Reatty	VOC-Eric Realty	LA MIRADA	CAG914001	4B,196800006	7798	2B	97-044	4/10/02	0.0080	0.0080	HCNWTRS

.

Discharger*	Facility	City	NPDES No.	WDID No.	CI No.	Rating	Order No.	Exp. or Review Date	Design Q (MGD)	Baseline Q (MGD)	Waste Type
Fairchild Holding Corp.	Fairchild Fasteners Screwcorp	CITY OF INDUSTRY	CAG914001	4B196800017	7980	2B	97-044	4/10/02	0.1440	0.1440	DMISCEL
Goulds Pumps Inc.	Goulds Pumps Inc.	CITY OF INDUSTRY	CAG674001	4B196300092	7965	3C	97-047	4/10/02	0.2000	0.2000	DMISCEL
Hermetic Seal Corp.	Hermetic Seal Corp.	ROSEMEAD	CAG914001	4B196800031	7699	2B	97-044	4/10/02	0.7200	0.7200	HCNWTRS
Hermetic Seal Corp.	Hermetic Seal Corp.	ROSEMEAD	CAG994003	4B196400038	2937	3C	98-055	5/10/03	0.0030	0.0030	DMISCEL
Industry Urban Devel. Agency	Industry Urban Devel. Agency	CITY OF INDUSTRY	CAG834001	4B196600135	8216	2B	97-046	4/10/02	0.0070	0.0070	DCNWTRS
J. A. B. Holdings, Inc.	J. A. B. Holdings	EL MONTE	CAG914001	4B196800015	7402	2B	97-044	4/10/02	0.0720	0.0720	DMISCEL
Kinneloa Irrigation Dist.	GW-K3 Water Well	PASADENA	CAG994001	4B196000011	7066	зC	97-045	4/10/02	0.0032	0.0032	DMISCEL
La Habra Heights Co. Water Dis	Well # 10	LA HABRA HEIGHTS	CAG994001	4B196000444	7953	3C	97-045	4/10/02	2.0000	2.0000	DMISCEL
La Puente Valley Water Distric	Water Well No. 3	BALDWIN PARK	CAG914001	4B196800024	8050	2B	97-044	4/10/02	0.0025	0.0025	DMISCEL
La Verne, City of	Wheeler Park	LA VERNE	CAG994001	4B196000429	7914	3C	97-045	4/10/02	2.0000	0.5000	DMISCEL
Lakewood, City Of	Well # 14, Lakewood	LAKEWOOD	CAG994001	4B196000571	8259	3C	97-045	4/10/02	0.3360	0.3360	ICNWTRS
Main San Gabriel Basin Water	Strategic Well Testing	AZUSA	CAG914001	4B196800034	7718	2B	97-044	4/10/02	0.8000	0.8000	DMISCEL
McKesson Corporation	VOC-Former McKesson Facilty	SANTA FE SPRINGS	CAG914001	4B196800003	7789	2B	97-044	4/10/02	0.0720	0.0720	HCNWTRS
Montebelio Land & Water Co	Well No. 14, Southeast Corner	LOS ANGELES	CAG994001	4B196000465	7988	3C	97-045	4/10/02	4.3200	4.3200	DMISCEL
PASADENA CITY OF	Well #59	PASADENA	CAG994001	4B196000449	7960	3C	97-045	4/10/02	1.0800	1.0800	DMISCEL
Pasadena, City Of, DWP	Gw-Garfield Well	PASADENA	CAG994001	48196000042	7151	3C	97-045	4/10/02	0.0075	0.0075	DMISCEL
Rockview Dairies, Inc.	Gw-Potable Water Well	SOUTH GATE	CAG994001	4B196000315	7801	3C	97-045	4/10/02	0.3000	0.3000	DMISCEL
Rowland Water District	Well # 1	CITY OF INDUSTRY	CAG994002	4B196100029	7978	3B	97-043	4/10/02	0.4320	0.4320	DMISCEL
San Gabriel Valley Water Co.	San Gabriel Valley Water-Pt.2	EL MONTE	CAG674001	4B196300069	7857	3C	97 -047	4/10/02	0.0250	0.0250	DMISCEL
San Gabriel Valley Water Co.	Plant No. 8 Treatment Facility	SOUTH EL MONTE	CAG914001	4B196800036	8263	2B	97-044	4/10/02	0.3600	0.3600	ICNWTRS
San Gabriel Valley Water Co.	Plant No. 8 Well 8F	EL MONTE	CAG994001	4B196000445	7955	3C	97-045	4/10/02	2.8800	2.8800	DMISCEL
San Gabriel Valley Water Co.	Plant 1 & Well 1E	EL MONTE	CAG994001	4B196000476	8011	3C	97-045	4/10/02	0.9600	0.9600	IMISCEL
San Gabriel Valley Water Co.	San Gabriel Valley Water Co	CITY OF INDUSTRY	CAG994001	4B196000248	7657	ЗC	97-045	4/10/02	6.7000	6.7000	DMISCEL
San Gabriel Valley Water Co.	Plant B7 -Weil B7E	CITY OF INDUSTRY	CAG994001	4B196000264	7703	3C	97-045	4/10/02	0.3600	0.3600	DMISCEL
San Gabriel Valley Water Co.	SGVWC Plant B5	CITY OF INDUSTRY	CAG994001	4B196000331	7826	3C	97-045	4/10/02	12.9600	12.9600	DMISCEL
San Gabriel Valley Water Co.	San Gabriel Valley Water W6	WHITTIER	CAG994001	4B196000382	7849	3C	97-045	4/10/02	1.4400	1.4400	IMISCEL
San Gabriel Valley Water Co.	Plant W1 & Well W1C & W1E	WHITTIER	CAG994001	4B196000475	8010	3C	97-045	4/10/02	0.9600	0.9600	IMISCEL
South Montebello Irrigation	Gw-Water Well # 6	MONTEBELLO	CAG994001	4B196000319	7803	3C	97-045	4/10/02	0.0600	0.0600	DMISCEL
South Montebello Irrigation	Gw-Water Well #7	MONTEBELLO	CAG994001	4B196000321	7808	3C	97-045	4/10/02	4.3000	0.1200	DMISCEL

Discharger*	Facility	City	NPDES No.	WDID No.	CI No.	Rating	Order No.	Exp. or Review Date	Design Q (MGD)	Baseline Q (MGD)	Waste Type
Southern California Edison	Alamitos Generating Station	LONG BEACH	CAG674001	48196300100	8007	3C	97-047	4/10/02	1.4400	1.4400	DMISCEL
Southern California Edison	EPTC Pipeline (San Gabriel Ri)		CAG674001	4B196300104	8079	3C	97-047	4/10/02	0.4200	0.4200	IMISCEL
Southern California Edison	EPTC Pipeline (San Gabriel Ri)		CAG994002	4B196100040	8125	3 B	97-043	4/10/02	0.0720	0.0720	DMISCEL
Southern California Water Co.	Centralia Plant	SANTA FE SPRINGS	CAG994001	4B196000383	7850	3C	97-045	4/10/02	0.0350	0.0350	DMISCEL
Southern California Water Co.	Centralia Site	HAWAIIAN GARDENS	CAG994002	4B196100046	8135	3B	97-043	4/10/02	0.4800	0.4800	IMISCEL
Southern California Water Co.	Hawaiian Site	HAWAIIAN GARDENS	CAG994002	4B196100047	8136	3B	97-043	4/10/02	0.4800	0.4800	IMISCEL
Southern California Water Co.	Vine Site	ARTESIA	CAG994002	4B196100051	8142	3 B	97-043	4/10/02	0.4800	0.4800	IMISCEL
Southern California Water Co.	Imperial Site	NORWALK	CAG994002	4B196100053	8144	. 3B	97-043	4/10/02	0.4800	0.4800	IMISCEL
Southern California Water Co.	Juan Plan Site	HAWAIIAN GARDENS	CAG994003	4B196400069	8239	3C	98-055	5/10/03	0.0500	0.0500	IFILBRI
Southern California Water Co.	Encinita WTP	TEMPLE CITY	CAG994003	4B196400057	8065	3C	98-055	5/10/03	0.0210	0.0210	IMISCEL
Southern California Water Co.	DACE Plant	NORWALK	CAG994003	4B196400055	8063	3C	98-055	5/10/03	0.0210	0.0210	IMISCEL
Spyglass Homeowners Associatio	Gw-Sptglass Homeowners Assoc.	WHITTIER	CAG994001	4B196000188	7555	3C	97-045	4/10/02	0.2500	0.0576	DMISCEL
Suburban Water Systems	Plant 409, Well # 2	LA MIRADA	CAG994001	4B196000152	7446	3C	97-045	4/10/02	0.0600	0.0600	DMISCEL
Suburban Water Systems	La Mirada Plant	LA MIRADA	CAG994001	48196000278	7717	3C	97-045	4/10/02	0.0100	0.0100	DMISCEL
Suburban Water Systems	Plant 140	LOS ANGELES	CAG994001	4B196000133	7368	3C	97-045	4/10/02	0.0001	0.0001	DMISCEL
Suburban Water Systems	Plant 147, Well 3	LA PUENTE	CAG994001	4B196000494	8047	3C	97-045	4/10/02	0.0600	0.0600	IMISCEL
Suburban Water Systems	Plant 139, Well #2,4,5,6	WEST COVINA	CAG994001	48196000215	7607	3C	97-045	4/10/02	0.0600	0.0600	DMISCEL
The Boeing Company	C1 (Long Beach) Facility	LONG BEACH	CAG994003	4B196400063	6116	3C	98-055	5/10/03	0.4550	0.4550	DSTORMS
TRW Inc.	Monadnock Facility	CITY OF INDUSTRY	CAG994001	4B196000343	7531	3C	97-045	4/10/02	0.0020	0.0020	DMISCEL
Valencia Heights Water Co.	Valencia Heights Water Well 6	WEST COVINA	CAG994001	4B196000570	8256	3C	97-045	4/10/02	0.7200	0.2400	NCNWTRS
Walnut Valley Water District	Well Facility	POMONA	CAG994001	4B196000555	8211	3C	97-045	4/10/02	0.7200	0.0070	IMISCEL
Walnut Valley Water District	Thatcher Well	DIAMOND BAR	CAG994001	4B196000572	8255	3C	97-045	4/10/02	0.7200	0.7200	NMISCEL
World Oil Marketing Co.	World Oil Station # 61	CERRITOS	CAG834001	4B196600063	7494	2B	97-046	4/10/02	0.0300	0.0300	HCNWTRS
Xerox Corporation	VOC-Xerox Pomona Facility	POMONA	CAG914001	4B196800005	6783	2B	97-044	4/10/02	0.7200	0.7200	HCNWTRS
LOS CERRITOS WMA Minors	•										
Arco Petroleum Products Co.	Tank Leak-16804 Downey Ave.	PARAMOUNT	CA0059731	4B192208004	6730	ЗA	91-048	4/10/96	0.1440	0.1440) HCNWTRS
Atlantic Richfield Company	Hathaway Terminal Tank Farm	SIGNAL HILL	CA0058343	4B192187001	6297	3 B	97-018	2/10/02	0.0460	0.0460	DSTORMS
Long Beach Unified School Dist	Millikan High Sch Natatorium	LONG BEACH	CA0056120	4B190120001	1003	3C	97-055	4/10/02	0.0150	0.0150) DFILBRI

Discharger*	Facility	City	NPDES No.	WDID No.	CI No.	Ratin	ng Order No.	Exp. or Review Date	Design Q (MGD)	Baseline Q (MGD)	Waste Type
Paramount Petroleum Corp.	Paramount Refinery	PARAMOUNT	CA0056065	4B192348001	6038	2B	99-131	10/10/04	4.2000	0.8000	DSTORMS
General				1010000101							
Arco Terminal Services Corp.	Arco Terminal Hathway FAC	SIGNAL HILL	CAG674001	4B196300134	8306	30	97-047	4/10/02	0.7000	0.7000	IMISCEL
Certified Alloy Products, Inc.	Certified Alloy Products, Inc.	LONG BEACH	CAG994003	4B196400064	6734	3C	98-055	5/10/03	0.0085	0.0085	DSTORMS
Equilon Enterprises, LLC	Tank Leak-Signal Hill Bulk Plt	LONG BEACH	CAG834001	4B196600025	7338	2B	97-046	4/10/02	0.0576	0.0576	HCNWTRS
LA Co Dept of Public Works	Alamitos Barrier Project 1,2&3	LONG BEACH	CAG994001	4B196000500	6056	3C	97-045	4/10/02	0.1440	0.1440	DMISCEL
Long Beach Water Dept.	S12 Sewer Force & Gravity Main	LONG BEACH	CAG994001	4B196000548	8179	3C	97-045	4/10/02	0.0500	0.0500	IMISCEL
Southern California Edison	EPTC Pipeline (San Gabriel Ri)		CAG674001	48196300104	8 079	3C	97-047	4/10/02	0.4200	0.4200	IMISCEL
TAIT Environmental Management	BOEING C-1 FACILITY	LONG BEACH	CAG994002	4B196100079	8319	3B	97-043	4/10/02	0.1000	0.1000	HCNWTRS
The Boeing Company	Former McDonnell Douglas Aeros	LONG BEACH	CAG994003	4B196400068	7613	3C	98-055	5/10/03	0.0060	0.0060	DNONCON
CHANNEL ISLANDS WMA											
Major											
Avalon, City Of	Avalon WWTP, NPDES	AVALON	CA0054372	4B190100001	0066	1A	94-069	7/10/99	1.2000	0.8000	DDOMEST
General											
Southern California Edison	Pebbly Beach Desalination Plt	AVALON	CA0061191	4B192111010	6899	2C	89-117	11/10/94	0.8640	0.8640	DFILBRI
University Of Southern Calif.	Wrigley Institute For Environ.	TWO HARBORS	CA0056651	4B191035002	6068	3C	00-140	11/12/05	0.1800	0.1800	DMISCEL
US Navy Naval Air Weapons Stat	San Nicholas Island Desalinati	SAN NICHOLAS	CA0061794	4A560703007	6971	3 B	00-074	7/10/05	0.0670	0.0670	DFILBRI
US Navy Region Southwest	NALF, San Clemente Island WWTP	SAN CLEMENTE	CA0110175	4B190703003	6432	1B	00-090	7/10/05	0.0600	0.0250	DDOMEST
	s will be reviewed and may not be	"renewed" but al	lowed to cont	tinue with en	rollmen	t					
San Gabriel River Watershed CAG674001 4 DCNWTR: CAG834001 6 DCONTAC CAG914001 13 DDOMINE CAG994001 38 DMISCEL CAG994002 6 DNONCO CAG994003 8 DPROCES DSTORM HCNWTR IMISCEL NCNWTR IFILBRI 1	2 3 IDOMEST 1 9 6 42 N 2 S 3 S 13 R 1 S 11 15 _ 1 S 2	Los Cerritos CAG994003 CAG834001 CAG994001 CAG674001 CAG674002	1 2 2	HCNWTRS DSTORMS DFILBRI DMISCEL IMISCEL DNONCOM	5 3 1 1 3		DDC	nnel Islands WMA DMEST 2 BRI 2 SCEL 1	· ·	•	

Discharger*	Facility	City	NPDES No.	WDID No.	CI No.	Rating	Order No.	Exp. or Review Date	Design Q (MGD)	Baseline Q (MGD)	Waste Type
VENTURA RIVER WATER	SHED										
Major											
Ojai Valley San Dist	Ojai Valley WWTP, NPDES	VENTURA	CA0053961	4A560104001	4245	1A	96-041	5/10/01	3.0000	2.2800	DDOMIND
General						•					
San Buenaventura City Of	Foster Park Well Field	VENTURA	CAG994001	4A566000579	8279	3C	97-045	4/10/02	0.7200	0.7200	IMISCEL
Southern California Edison	EPTC Pipeline (Ventura River)	PORT HUENEME NAVAL CONSTR. BATT. CTR	CAG674001	4A566300112	8104	3C	97-047	4/10/02	0.4200	0.4200	DMISCEL
Southern California Edison	EPTC Pipeline (Ventura River)	PORT HUENEME NAVAL CONSTR. BATT. CTR	CAG994001	4A566000518	8111	3C -	97-045	4/10/02	0.0720	0.0720	DMISCEL
Southern California Water Co.	Ojai System	OJAI	CAG674001	4A566300096	7986	3C	97-047	4/10/02	0.3600	0.3600	DMISCEL
MISCELLEANOUS VENTU Majors	IRA COASTAL WMA										
Oxnard Wastewater Division	Oxnard WWTP, NPDES	OXNARD	CA0054097	4A560105001	2022	1A	94-045	5/10/99	31.7000	18.2000	DDOMIND
Reliant Energy	Mandalay Generating Station	OXNARD	CA0001180	4A562019001	2093	1A	01-057	4/26/06	255.3000	255.3000	DPROCES
Reliant Energy	Ormond Beach Generating Statio	OXNARD	CA0001198	4A562019002	5619	1A	01-092	6/28/06	688.2000	688.2000	DNONCON
Minors											•
Anacapa Marine Services	Anacapa Marine Services	OXNARD	CA0063886	4A562442001	7654	3B	96-016	3/10/01	0.0010	0.0006	DMISCEL
Channel Island Marine Resource	Channel Island Marine Resource	VENTURA ,	CA0064131	4B191309001	7854	3C	01-076	4/10/06	1.0800	1.0800	DMISCEL
Culligan Industrial Water Trea	Puretec Harris Ind. Water	VENTURA	CA0059935	4A562432001	6760	3C	96-081	10/10/01	0.1500	0.1500	DPROCES
Harris Water Conditioning	Culligan Water	VENTURA	CA0060267	4A561037001	6818	3C	96-095	11/10/01	0.0700	0.0700	DMISCEL
Naval Base Ventura County	Building #272 & #73	PORT HUENEME	CA0059447	4A560703005	6720	3B	97-031	2/10/02	0.7000	0.2000	DFILBRI
Pneumo Abex Aerospace, Inc.	Pneumo Abex Aerospace Corp.	OXNARD	CA0063894	4A561058001	7669	3A	96-027	5/10/01	0.8640	0.8640	DMISCEL
Rayne Water Systems Of Ventura	Soft Water Sales & Svc, Ventura	VENTURA	CA0002658	4A569002001	3070	3B	96-082	10/10/01	0.0500	0.0500	DFILBRI
Southern California Edison	Port Hueneme Fuel Oil Supply	PORT HUENEME	CA0057932	4A562019005	6291	3C	95-008	12/10/99	0.2160	0.1320	DSTORMS
Stellar Biotechnologies Inc.	Stellar Biotechnologies Inc.	PORT HUENEME	CA0063070	4B195004002	7219	3C	01-075	4/10/06	4.3200	0.4320	DMISCEL
TOSCO Marketing Co.	Gasoline Service Stations	OXNARD	CA0064360	4A561300001	8127	3B	00-007	12/20/04	0.0002	0.0002	DCNWTRS
Ventura Co Flood Control Dist.	Storm Drains	VENTURA	CAS063339	4A560120001	7388	1A	94-082	8/10/99	1.0000	1.0000	DSTORMS
Ventura Port District	Ventura Marina	VENTURA	CA0057738	4A560117001	6205	3C	96-080	10/10/01	0.0001	0.0001	DWSHWTR
Vintage Petroleum, Inc.	Grubb- Rincon	VENTURA	CA0000761	4A562004001	5358	3C	95-094	7/10/00	0.2450	0.2450	DMISCEL

4.1-27

Discharger*	Facility	City	NPDES No.	WDID No.	CI No.	Rating	Order No.	Exp. or Review Date	Design Q (MGD)	Baseline Q (MGD)	Waste Type
General											
Caltrans	DOT District 7	OXNARD	CAG994001	4B196000577	8296	3C	97-045	4/10/02	0.2000	0.2000	IDOMEST
LB/L-SunCal Mandalay, LLC	Westport at Manday Bay	OXNARD	CAG994001	4A566000573	8282	3C	97-045	4/10/02	1.5000	1.5000	DCNWTRS
Pacific Communities Builder	Tract Map No. 5171 (APN 222- 01	OXNARD	CAG994001	4A566000566	8241	3C	97-045	4/10/02	1.0000	1.0000	NMISCEL
RMR, Inc.	Spinnaker Lift Station Project	VENTURA	CAG994001	4A566000541	8171	3C	97-045	4/10/02	0.5000	0.5000	IMISCEL
Southern California Edison	EPTC Pipeline (Ventura River)	PORT HUENEME NAVAL CONSTR. BATT, CTR	CAG674001	4A566300112	8104	3C	97-047	4/10/02	0.4200	0.4200	DMISCEL
Southern California Edison	EPTC Pipeline (Ventura River)	PORT HUENEME NAVAL CONSTR. BATT, CTR	CAG674001	4A566300112	8104	3C	97-047	4/10/02	0.4200	0.4200	DMISCEL
Southern California Edison	EPTC Pipeline (Ventura River)	PORT HUENEME NAVAL CONSTR. BATT. CTR	CAG994001	4A566000518	8111	ЗC	97-045	4/10/02	0.0720	0.0720	DMISCEL
Southern California Edison	EPTC Pipeline (Ventura River)	PORT HUENEME NAVAL CONSTR. BATT. CTR	CAG994001	4A566000518	8111	3C	97-045	4/10/02	0.0720	0.0720	DMISCEL
SANTA CLARA RIVER WATERSHED Majors											
City of Santa Paula/OMI	Santa Paula WWRP, NPDES	SANTA PAULA	CA0054224	4A560108001	1759	1A	97-041	3/10/02	2.5500	1.8900	DDOMIND
Los Angeles County San Dist	Saugus WWRP, NPDES	SAUGUS	CA0054313	4A190107021	2960	1A	95-080	5/10/00	6.9800	6.9800	DDOMIND
Los Angeles County San Dist	Valencia WWRP, NPDES	VALENCIA	CA0054216	4A190107023	4993	1A	95-081	5/10/00	11.0000	8.2200	DDOMIND
San Buenaventura City Of	Ventura WWRP, NPDES	VENTURA	CA0053651	4A560107001	1822	1A	00-143	9/10/00	14.0000	10.5000	DDOMIND
Minors											
Castaic Lake Water Agency	Earl Schmidt Filtration Plant	CASTAIC	CA0059030	4A190116001	6544	3C	97-030	3/10/02	12.5000) 12.5000	DMISCEL
Dept. Of Water Resources	William E. Warne Power Plant	PYRAMID LAKE	CA0059188	4A190805002	6610	3C	99-015	4/10/04	1.7520	1.7520	DPROCES
Fillmore, City of	Fillmore WWTP, NPDES	FILLMORE	CA0059021	4A560101002	6523	2A	92-023	4/10/97	1.3300	0.4800	DDOMIND
H. R. Textron Inc.	Valencia Facility	VALENCIA	CA0003271	4A192332001	6024	3C	96 -066	9/10/01	0.1000	0.0720	DMISCEL
H. R. Textron Inc.	Valencia Facility	VALENCIA	CA0064017	4A192332003	3 7727	3C	96-078	9/10/01	0.0500	0.0500	HCNWTRS
Keysor-Century Corp	Pvc-Pva Copolymer Mfg, Saugus	SAUGUS	CA0057126	4A19200001	1954	2C	98-032	5/10/03	0.0950		DSTORMS
Los Angeles City of DWP	Castaic Power Plant	CASTAIC	CA0055824	4A19350000	5 6112	2B	98-020	2/10/03	13.4000	0 13.4000	DPROCES

Discharger*	Facility	City	NPDES No.	WDID No.	CI No.	Rating	Order No.	Exp. or Review Date	Design Q (MGD)	Baseline Q (MGD)	Waste Type
Los Angeles City of DWP	Tunnel Nos. 104	SANTA CLARITA	CA0058432	4B190106061	6313	3B	98-006	1/10/03	0.0170	0.0170	DCNWTRS
Los Angeles County Parks & Rec	Val Verde Co. Park Swirn Pool	SAUGUS	CA0062561	4A190107086	7140	3C	97-062	3/10/02	0.0100	0.0050	DMISCEL
Metropolitan Water Dist. Of SC	Foothill Feeder Power Plant	CASTAIC	CA0059641	4A190115006	6743	3C	98-066	9/10/03	0.0691	0.0691	DNONCON
Santa Clarita, City Of	Outdoor Project Homes	SANTA CLARITA	CA0061638	4A191142001	6945	3C	96-079	9/10/01	0.0460	0.0460	DMISCEL
Six Flags Magic Mountain	Amusement Park, Valencia	VALENCIA	CA0003352	4A199002002	6045	2B	98-005	1/10/03	1.0000	0.0950	DMISCEL
Texaco Group Inc.	Pacific Coast Pipeline Site	FILLMORE	CA0063240	4A561057001	7346	3 B	95-146	9/10/00	0.2500	0.2500	DCNWTRS
General											
Castaic Lake Water Agency	Lateral Extension Pipeline	LA COUNTY	CAG994001	4A196000397	7882	3 C 1	97-045	4/10/02	5.0000	5.0000	DMISCEL
Chevron U.S.A. Inc.	Former Service Station 9-2521	OXNARD	CAG834001	4A566600124	8012	2 B	97-046	4/10/02	0.1440	0.1440	HCNWTRS
City of Santa Paula/OMI	Well #11	SANTA PAULA	CAG994001	4A566000580	8292	3C	97-045	4/10/02	1.0000	0.5000	NMISCEL
Enloe Well Drilling	Peter J. Pictchess Honor Ranch	SAUGUS	CAG994001	4A196000492	8040	3C	97-045	4/10/02	4.3200	4.3200	IMISCEL
ExxonMobil Oil Corporation	Service Station # 18-KCM	SANTA CLARITA	CAG834001	4B196600125	8035	2B	97-046	4/10/02	0.0072	0.0072	DCNWTRS
ExxonMobil Oil Corporation	Newhall Station	SANTA CLARITA	CAG834001	4A196600132	8178	2B	97-046	4/10/02	0.1500	0.1500	DWSHWTR
Los Angeles County San Dist	Valencia Water Reclamation	VALENCIA	CAG994001	4A196000102	7296	3C	97-045	4/10/02	0.6000	0.6000	DMISCEL
Los Angeles County San Dist	Dist. 32 Main Trunk Sewer	VALENCIA	CAG994001	4A196000424	7906	3C	97-045	4/10/02	4.3200	4.3200	DMISCEL
McDonald's Restaurant	GW-Mcdonald's Restaurant	GORMAN	CAG994001	4A196000160	7464	3C	97-045	4/10/02	0.0120	0.0120	DMISCEL
Mobil Oil Corp.	Mobil Oil Corp. Newhall Statio	VALENCIA	CAG674001	4A196300133	8291	3C	97-047	4/10/02	0.5000	0.5000	IMISCEL
Newhall Land	Well #162	CASTAIC	CAG994001	4B196000588	8314	3C	97-045	4/10/02	1.0000	1.0000	IMISCEL
Newhall Land	Decoro Drive Bridge	SANTA CLARITA	CAG994001	4A196000534	8153	3C	97-045	4/10/02	0.9000	0.9000	IMISCEL
Newhall Land	East Creek Channel Lining Proj	SANTA CLARITA	CAG994001	4A196000539	8165	3C	97-045	4/10/02	0.9000	0.9000	IMISCEL
Newhall Land	West Creek Stabilization Proj	SANTA CLARITA	CAG994001	4A196000557	8190	3C	97-045	4/10/02	0.9000	0.9000	IMISCEL
Newhall Land	Creekside Bank Stabilization	SANTA CLARITA	CAG994001	4A196000558	8191	3C	97-045	4/10/02	0.9000	0.9000	IMISCEL
Newhall Land	Del Lago Dewatering Proj.	SANTA CLARITA	CAG994001	4A196000455	7968	3C	97-045	4/10/02	28.0800	28.0800	IMISCEL
Newhall Land	South River Dewatering Proj.	SANTA CLARITA	CAG994001	4A196000467	7990	3C	97-045	4/10/02	2.3040	2.3040	IMISCEL
Newhall Land	Avenue Scott Bridge	SANTA CLARITA	CAG994001	4A196000473	8004	3C	97-045	4/10/02	2.3000	2.3000	IMISCEL
Ogden Constructors	Santa Paula Improvement, Reach2	SANTA PAULA	CAG994001	4A566000472	8002	3C	97-045	4/10/02	0.0070	0.0070	IMISCEL
Reyes Construction Inc.	Santa Paula Creek	SANTA PAULA	CAG994001	4A566000582	8303	3C	97-045	4/10/02	0.0070	0.0070	DCNWTRS
Robinson Development Services	Sand Canyon Bridge Widening	SANTA CLARITA	CAG994001	4A196000506	8078	3C	97-045	4/10/02	1.4400	1.4400	IMISCEL

4.1-29

~

Discharger*	Facility	City	NPDES No.	WDID No.	CI No.	Rating	Order No.	Exp. or Review Date	Design Q (MGD)	Baseline Q (MGD)	Waste Type
Santa Clarita Community Colleg	College Of The Canyons	SANTA CLARITA	CAG994003	4A196400040	7324	3C	98-055	5/10/03	0.2750	0.0010	DMISCEL
Santa Clarita Water Company	Santa Clarita Water Co. Well 5	SANTA CLARITA	CAG994001	4A196000567	8233	3C	97-045	4/10/02	2.5000	1.0000	NMISCEL
Santa Clarita, City Of	GW - Four Oak Wells	SANTA CLARITA	CAG994001	4A196000323	7812	3C	97-045	4/10/02	9.5040	9.5040	DMISCEL
Santa Clarita, City Of	Golden Valley Road Extension	SANTA CLARITA	CAG994001	4A196000510	8090	3C	97-045	4/10/02	1.4400	1.4400	IMISCEL
Southern California Gas Co.	Lines 235/335	SANTA CLARITA	CAG674001	4A196300108	8091	3C	97-047	4/10/02	0.0600	0.0600	IMISCEL
Southern California Gas Co.	Southern California Gas Co.	SANTA CLARITA	CAG674001	4A196300124	8209	3C	97-047	4/10/02	0.0140	0.0140	IMISCEL
Southern California Gas Co.	Lines 235/335	SANTA CLARITA	CAG674001	4A196300125	8210	3C	97-047	4/10/02	0.1730	0.1730	IMISCEL
Valencia Water Company	Water Well No. 205	SANTA CLARITA	CAG994001	4B196000466	7989	3C	97-045	4/10/02	0.0375	0.0375	IMISCEL
Valencia Water Company	Wells 10, S6, S7, and S8	SANTA CLARITA	CAG994001	4A196000499	8054	3C	97-045	4/10/02	3.0000	3.0000	IMISCEL
CALLEGUAS CREEK WA	ITERSHED										
Camarillo Sanitary District	Camarillo WWRP, NPDES	CAMARILLO	CA0053597	4A560100001	1278	1A	96-042	5/10/01	6.7500	4.2700	DDOMIND
Simi Valley, City Of	Simi Valley WWRP, NPDES	SIMI VALLEY	CA0055221	4A560110001	3021	1A	97-122	5/10/01	12.5000	9.1000	DDOMIND
Thousand Oaks City Of DPW	Hill Canyon WWRP, NPDES	CAMARILLO	CA0056294	4A560112001	4917	1A	97-123	5/10/01	10.8000	9.0780	DDOMIND
Minors						•					
Camrosa Water District	Camrosa WWRP, NPDES	CAMARILLO	CA0059501	4A560106003	6769	ЗA	00-009	12/10/03	1.5000	1.5000	DDOMEST
Cemex, Inc	Cemex, Inc	MOORPARK	CA0059315	4A562022001	6658	3C	96-046	5/10/01	0.0050	0.0050	DMISCEL
Conexant Systems, Inc.	Tank Leak-Hillcrest Facility	NEWBURY PARK	CA0060348	4A562074001	6808	3B	96-048	5/10/01	0.0216	0.0216	HCNWTRS
Emery Worldwide	Pti Technologics	NEWBURY PARK	CA0064050	4A562443001	7743	2B	96-090	11/10/01	0.0290	0.0290	HCNWTRS
ExxonMobil Refining Supply Co.	RAS#7-8712	TORRANCE	CA0063304	4B191015005	7394	1A	00-042	4/10/05	0.0010	0.0010	DMISCEL
Teleflex Inc.	The Talley Site, Newbury Park	NEWBURY PARK	CA0059609	4A562397002	6729	2B	97-032	2/10/02	0.1150	0.0750	HCNWTRS
Thousand Oaks City Of DPW	Oisen Road WWRP, NPDES	THOUSAND OAKS	CA0056359	4A560112002	4761	2B	97-124	5/10/01	0.7500	0.2040	DDOMIND
Tosco Corp.	Tosco Gasoline Service Station		CA0064343	4B192131032	8089	3B	99-130) 11/9/04	0.0002	0.0002	DCNWTRS
Ventura Co Water Works Dist.	Moorpark WWTP	MOORPARK	CA0063274	4A560103003	7513	3 2A	00-049	12/10/03	1.5000	1.5000	DDOMIND
General											
Calleguas Municipal Water Dist	Grimes Canyon Road Wellfiel	MOORPARK	CAG994001	4A566000190	7556	3C	97-04	5 4/10/02	2.0000	2.0000	DMISCEL
Calleguas Municipal Water Dist	Grimes Canyon Welffield #2	MOORPARK	CAG994001	4A566000317	7817	7 3C	97-04	5 4/10/02	0.0010	0.0010	DMISCEL
Calleguas Municipal Water Dist	Well Nos. ASR-17 and ASR-18	MOORPARK	CAG994001	4A566000464	7985	5 3C	97-04	5 4/10/02	2.8800	2.8800	IMISCEL

Discharger*		Facility	City	NPDES No.	WDID No.	CI No.	Rating	Order No.	Exp. or Review Date	Design Q (MGD)	Baseline Q (MGD)	
Calleguas Municipal	Water Dist	Fairview Pump Station	MOORPARK	CAG994001	4A566000049	7149	3C	 97-045	4/10/02	0.0100	0.0100	DMISCEL
Calleguas Municipal	Water Dist	Calleguas Conduit North Branch	SIMI VALLEY	CAG994001	4A566000508	8087	3C	97-045	4/10/02	0.0000	0.0000	DMISCEL
ExxonMobil Oil Con	poration	Tank Leak-Mobil Ss#11-H7a	NEWBURY PARK	CAG834001	4A566600116	7192	2B [']	97-046	4/10/02	0.0430	0.0050	HCNWTRS
Naval Base, Point M	lugu	Tank Leak-Navy Exchange Gas St	POINT MUGU	CAG834001	4A566600084	6961	2B	97-046	4/10/02	0.0120	0.0120	HCNWTRŞ
Thousand Oaks City	Of DPW	City of Thousand Oaks	THOUSAND OAKS	CAG994001	4A566000563	8231	3C	97-045	4/10/02	0.1000	0.1000	NMISCEL
Unocal Corp.		Former Unocal Station #4687	THOUSAND OAKS	CAG834001	4A566000129	8150	2B	97-046	4/10/02	0.0100	0.0100	DCNWTRS
Ventura County Fire	Dept.	Ventura County Fire Station#30	THOUSAND OAKS	CAG834001	4A566600133	8198	2B	97-046	4/10/02	0.0290	0.0290	HCNWTRS
*General permi	t dischargers	will be reviewed and may no	t be "renewed" but a	lowed to con								
Ventura River Wate	rshed	Misc. Ventur	a Coastal WMA		Santa Clara	River Wa	atershed			Calleguas	s Creek Wa	tershed
DDOMIND 1 IMISCEL 1 DMISCEL 3	CAG674001 CAG994001		CAG994001 6 1 1 2 1		DDOMIND IMISCEL 18 DMISCEL 18 DSTORMS DCNWTRS DPROCESS DWSHWTR HCNWTRS DNONCON NMISCEL 2	B 1 4 5 2 1 2 1	CAG8 CAG9	74001 4 34001 3 34001 22 34003 1		DDOMINI IMISCEL DMISCEL HCNWTF NMISCEL DCNWTF	1 . 6 IS 6 . 1	CAG834001 CAG994001

4.1-31

Waste Types Categories (prior to treatment or disposal)
DCNWTRS - nonhazardous (designated) contaminated groundwater
DNONCON – nonhazardous (designated) noncontact cooling water
DPROCES - nonhazardous (designated) process waste (produced as part of industrial/manufacturing process)
DSTORMS – nonhazardous (designated) stormwater runoff
HCNWTRS – hazardous contaminated groundwater
DFILBRI - nonhazardous (designated) filter backwash brine waters
DDOMIND - nonhazardous (designated) domestic sewage & industrial waste
DWSHWTR - nonhazardous (designated) washwater waste (photo reuse washwater, vegetable washwater)
IMISCEL - inert wastes from dewatering, rec. lake overflow, swimming pool wastes, water ride wastewater, or groundwater seepage
HCONTAC - hazardous contact cooling water
HSTORMS – hazardous (designated) stormwater runoff
NCNWTRS - nonhazardous contaminated groundwater
NFILBRI – nonhazardous filter backwash brine waters
NCNSOIL – nonhazardous contaminated soil
NNONCON – nonhazardous noncontact cooling water
NDRILLS – nonhazardous drilling muds
IFILBRI – inert filter backwash brine waters
IDOMEST - inert domestic sewage
DMISCEL - nonhazardous (designated) wastes from dewatering, rec. lake overflow, swimming pool wastes, water ride wastewater, or groundwater
seepage
HCNWTRS – hazardous contaminated groundwater
DCONTAC - nonhazardous (designated) contact cooling water
DDOMEST nonhazardous (designated) domestic sewage NMISCEL nonhazardous wastes from dewatering, rec. lake overflow, swimming pool wastes, water ride wastewater, or groundwater seepage
ICNWTRS - inert contaminated groundwater
ICITY ING - mer contaminated goundwater

Hazardous – influent or solid wastes that contain toxic, corrosive, ignitable, or reactive substances (prior to treatment or disposal) managed according to applicable Department of Health Services standards Designated – influent or solid wastes that contain nonhazardous wastes (prior to treatment or disposal) that pose a significant threat to water quality because of their high concentrations Inert – influent or solid wastes that do not contain soluble pollutants or organic wastes (prior to treatment or disposal) and have little adverse impact on water quality Nonhazardous – influent or solid wastes that do not contain soluble pollutants or organic wastes (prior to treatment or disposal) and have little adverse impact on water quality

Discharge "Ratings" are alphanumeric codes where:

"A" = Any major NPDES facility or any small-volume complex facility

"B" = Any facility having a physical, chemical, or biological waste treatment system (except for septic systems with subsurface disposal) "C" = Any facility not included in "A" or "B"

"1" = Major threat to water quality

"2" = Moderate threat to water quality

"3" = Minor threat to water quality

There are three Municipal Storm Water Permits in Region 4:

The Ventura County Municipal Storm Water Permit is scheduled for renewal in 2005.

The Los Angeles County Municipal Storm Water Permit is scheduled for renewal in 2007.

The City of Long Beach Municipal Storm Water Permit is scheduled for renewal in 2004.

The following are the Pretreatment Programs in Region 4 and their schedule for audit. The pretreatment compliance inspections are scheduled annually in years than an audit is not performed:

PROGRAM_

AUDIT

2002

Burbank Camarillo SD Las Virgenes MWD Los Angeles CSD City of Los Angeles Ojai Valley SD Oxnard San Buenaventura Simi Valley CSD Thousand Oaks Moorpark WTP Santa Paula

All major NPDES dischargers will be inspected at least once per year. All minors will be inspected at least once during the life of the permit.

÷

Landfill Waste Discharge Requirements Status and Proposed Reissuance for Priority Watersheds

Groundwater programs (including landfills) have not been officially integrated into the watershed approach. We expect to integrate these programs increasingly over the next several years. In the meantime, to the extent practicable, landfill issues will be considered when completing "State of the Watershed Reports" and designing watershed monitoring programs.

Our current priority (for the next two years) are the Dominguez Channel and Santa Monica Bay WMAs. We are providing the current status and projected revision dates for landfills in these watersheds:

Dominguez Channel WMA

City of Los Angeles, Gaffey St Site

Current WDR: Adopted in 1955 Landfill is closed WDR will be rescinded in 2002

Santa Monica Bay WMA

Sanitation Districts of Los Angeles County, Calabasas Landfill No. 5 Current WDR: Adopted in 1989 WDR scheduled to be reviewed in 2005

* Indicates that WDRs were revised in 1993 to reflect 40 CFR, Part 258 (Subtitle D) requirements

Non-Chapter 15 Waste Discharge Requirements (WDRs) DRAFT Review and Update Strategy Los Angeles Region FY 2002/2003 and 2003/2004

The Groundwater Regulatory Unit Programs (WDRs and landfills) has been integrated as much as feasible into the watershed approach. The workplans for the next two years will focus on reducing the review backlog, and to the extent practicable, reviewing and renewing (if appropriate) permits in the targeted watersheds. These facilities will also be considered when designing watershed monitoring programs.

The following tables list all WDRs in the Dominguez Channel WMA, (targeted watershed for FY02/03) and Santa Monica Bay WMA (targeted watershed for FY03/04), and all WDRs due for review in FY02/03 and 03/04.

Discharger	Facility	City	WDID#	Exp. Date	Waste Type
<u>threat to water quality 1</u>					
Port Of Long Beach	Dredging-Pier T Marine Termina	LONG BEACH	4B190105030	11/2/03	DDREDGS
threat to water quality 2					
Kinder Morgan (Former GATX)	Carson-Closure Of Surface Impo	CARSON	4B192238004	10/28/04	DCNSOIL
Port Of Long Beach	Dredging-L.B.Harbor 5 Yr Maint	LONG BEACH	4B190105026	6/30/02	DDREDGS
Shell Oil Products Co.	Former Shell Wilmington Plant	CARSON	4B192108020	10/28/04	DCNSOIL
Tosco Corp.	L.A.Refinery-Wilm. Land Treat	WILMINGTON	4B192131028	12/7/06	DCNSOIL
threat to water quality 3					
Lasmo Petroleum Inc.	Carson Tank Farm	CARSON	4B192516001	1/22/02	DCNWTRS
Mobil Oil Corp.	Mobil Oil Corp.	TORRANCE	4B192079025	1/26/13	DCNSOIL
Port of Los Angeles	Dredging Berth 167-169	SAN PEDRO	4B190106112	6/30/02	DDREDGS
Port of Los Angeles	Dredging Berths 212-215	SAN PEDRO	4B190106113	6/30/02	DDREDGS
Port of Los Angeles	Dredging Berths 148-151		4B190106114	6/30/02	DDREDGS
Carnival Corporation	Passenger termial facility /LB	LONG BEACH	4B190105035	6/30/02	DDREDGS
Port of Long Beach	Piers G/J Terminal Project		4B190105034	6/30/02	DDREDGS
Alameda Corridor Trans. Author	Fish Harbor Offset Dredging Pr	SAN PEDRO	4B191382001	5/26/11	DDREDGS
Port of Los Angeles	Dredging-Berth 144 Wharf Rep.	SAN PEDRO	4B190106103	5/18/13	DDREDGS
Port of Los Angeles	Dredging-Channel Deepening	SAN PEDRO	4B190106109	8/3/13	DDREDGS
Port of Long Beach	Dredging-Berths J245-J247	LONG BEACH	4B190105031	6/30/00	DDREDGS
Port of Los Angeles	Berth 71 Maintenance Dredging	SAN PEDRO	4B190106110	6/30/02	DDREDGS
Port of Long Beach	Dredging-Terminal Island Conta	LONG BEACH	4B190105033	6/30/03	DDREDGS
Port of Los Angeles	Dredging Berths 261-265	SAN PEDRO	4B190106115	6/30/02	DDREDGS
Hugo Neu-Proler Co.	Hugo Neu-Proler Co.	TERMINAL ISLAND	4B191298001	3/29/11	HCNSOIL

Non-Chapter 15 Active Permits in the Dominguez Channel WMA, by Threat to Water Quality (FY02/03)

Discharger	Facility	Facility City	WDID No.	Expiration or Review Date	Waste Type
threat to water quality 2					
Chevron U.S.A. Inc.	El Segundo Groundwater Recycle	EL SEGUNDO	4B192113002	8/25/02	DMISCEL
LA Co Dept of Public Works	Debris Basins Maintenance	LOS ANGELES	4B190107103	9/10/02	IDREDGS
Westar Properties, Inc.	Commercial Development	ACTON	4A191148001	10/17/02	DDOMEST
BKK Corporation	Cogeneration Plant	WEST COVINA	4B190308007	12/5/02	DNONCON
Acton Plaza Shopping Center	Acton Plaza Shopping Center	ACTON	4A191149001	4/4/03	DDOMEST
threat to water quality 3	·				
Ferro Cast Company	Ventura Non-NPDES, Wash Water	VENTURA	4A562366002	9/24/02	DWSHWTR
Limoneira Co.	Limoneira&Olivelands Sewer Frm	SANTA PAULA	4A565014002	1/21/03	DDOMEST
22601 PCH Associates	Retail Shopping Center	MALIBU	4B191171001	8/20/02	DDOMEST
Long Beach City Of	Dredging-East Beach Area	LONG BEACH	4B190105006	2/18/03	DDREDGS
Long Beach City Of	Dredging-West Beach Area	LONG BEACH	4B190105018	2/18/03	DDREDGS
Port of Long Beach	Dredging-Terminal Island Conta	LONG BEACH	4B190105033	6/30/03	DDREDGS

Non-Chapter 15 Active Permits in Region 4, by Threat to Water Quality, then Review Date FY02/03

Discharger	Facility	Facility City	WDID No.	Exp. or Review Date	Waste Type
threat to water quality 1					
Las Virgenes MWD	Tapia WWRP, Non-NPDES	CALABASAS	4B190104003	6/22/90	DDOMIND
West Basin Municipal Water Dis	West Basin Water Recycling Pt.	EL SEGUNDO	4B190137003	1/23/00	DDOMEST
Las Virgenes MWD	Sludge Inj,Rancho Las Virgenes	CALABASAS	4B190310002	6/23/84	HSLDWST
threat to water quality 2				·	
LA City Bureau of Sanitation	Hyperion WWRP, Non-NPDES	PLAYA DEL REY	4B190106016	10/22/84	DDOMIND
Chevron U.S.A. Inc.	El Segundo Groundwater Recycle	EL SEGUNDO	4B192113002	8/25/02	DMISCEL
Los Angeles County Prob Dept	Camp Miller & Kilpatric-Malibu	MALIBU	4B190107011	12/1/05	DDOMEST
Top-O-Topanga Parteners Ltd.	Topanga Canyon Mobile Homes	TOPANGA	4B191012001	5/12/07	DDOMEST
LA Co Dept of Public Works	Malibu WWRP	MALIBU	4B190107003	11/2/08	DDOMEST
Marblehead Land Comapny	Pt Dume Club WWRP, Non- NPDES	MALIBU	4B191025004	4/22/09	DDOMEST
LA Co Dept of Public Works	Trancas WWTP, Non-NPDES	MALIBU	4B190107004	3/2/10	DDOMEST
Malibu Creek Preservation Co.	Malibu Cr Plaza Shopping Ctr	MALIBU	4B191342002	1/11/11	
Lunita Partners, L.L.C.	Lunita Par., L.L.CTract 42687	MALIBU	4B191305001	3/1/07	DDOMEST
Los Angeles County I.S.D.	Forester & Fire Warden Camp 13	MALIBU	4B190107010	7/27/10	DDOMEST
threat to water quality 3					
Sinai Temple Expansion	Sinai Temple Expansion	LOS ANGELES	4B196700012	1/25/08	DMISCEL
Las Virgenes MWD	Tapia WWRP, Las Virg, Malibu	CALABASAS	4B191023001	6/13/99	DDOMEST
Dept Of Parks And Recreation	Topanga State Park	TOPANGA	4B190801002	6/18/02	DDOMEST
li Rancho Malibu Limited Part.	Tract 46277	MALIBU	4B190107100	1/24/06	DDOMEST
Kramer & Co. & Harshaw Chem.	Kramer & Co. & Harshaw Chem.	EL SEGUNDO	4B191281001	3/31/09	DMISCEL
Malibu Gardens Homeowners Asso	Malibu Gardens Condo	MALIBU	4B191005001	12/1/09	DDOMEST
LA Co Dept of Public Works	Malibu Mesa WWRP	MALIBU	4B190107055	11/9/15	DDOMEST
Stocker Resources, Inc.	Inj, Inglewood Oil Field	INGLEWOOD	4B192041001	8/22/95	DDRIBRI
22601 PCH Associates	Retail Shopping Center	MALIBU	4B191171001	8/20/02	DDOMEST
Long Beach City Of	Dredging-East Beach Area	LONG BEACH	4B190105006	2/18/03	DDREDGS
Long Beach City Of	Dredging-West Beach Area	LONG BEACH	4B190105018	2/18/03	DDREDGS
Westcom Property Services	The Pointe At Malibu	MALIBU	4B191224001	2/22/05	DDOMEST
Koss Real Estate Investment	Malibu Cross Creek Center	MALIBU	4B191131001	10/18/05	DDOMEST
Marc Winnikoff	Malibu Media Center	MALIBU	4A191143001	1/24/06	DDOMEST
Los Angeles County Fire Dept	Fire Camp #8, Malibu	MALIBU	4B190107031	3/30/10	DDOMEST
Malibu Colony West H.O.A.	Malibu Colony West H.O.A.	MALIBU	4B191074001	5/11/10	DDOMEST
Dept Of Parks And Recreation	Pt Mugu State Park	MALIBU	4A560801001	6/8/10	DDOMEST
West Basin Municipal Water Dis	West Basin Water Recycling Fac	EL SEGUNDO	4B190137002	3/29/11	DDOMEST
HRL Laboratories, LLC	HRL Labs,LLC - Malibu Facility	MALIBU	4B192053005	1/26/13	DDOMIND
Tivoli Cove Homeowners Associa	Tivoli Cove WWTP	MALIBU	4B191097001	4/13/15	DDOMEST
Serra Canyon Company Ltd.	Malibu Beach R.V. Park	MALIBU	4B191025003	1/11/16	DDOMEST
Malibu Bay Club, Inc	Malibu Bay Club	MALIBU	4B561004001	1/11/16	DDOMEST

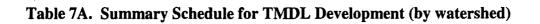
Non-Chapter 15 Active Permits in the Santa Monica Bay WMA, by Threat to Water Quality (FY03/04)

Non-Chapter 15 Active Permits in Region 4, by Threat to Water Quality, then Review Date FY03/04

a

< ۲

Discharger	Facility	Facility City	WDID No.	Exp. or Review Date	Waste Type
threat to water quality 1					
Port of Long Beach	Dredging-Pier T Marine Termina	LONG BEACH	4B190105030	11/2/03	DDREDGS
threat to water quality 2					
North Shore Mandalay Bay	North Shore Mandalay Bay Devlp	OXNARD	4A561311001	12/7/03	•
US Navy Naval Air Weapons Stat	San Nicolas Island WWTP	SAN NICHOLAS ISLAND	4A560703001	1/29/04	DDOMEST
Los Angeles County Health Dept	Warm Springs Rehabilition Ctr.	CASTAIC	4A190107005	2/26/04	DDOMEST
threat to water quality 3					
Trans Technology Corp.	Non-NPDES	CANYON COUNTRY	4A192528002	2/24/04	DCNWTRS
Thrifty Oil Co.	Tank Leak-Arco SS#9614	THOUSAND OAKS	4A562433001	4/20/04	HCNWTRS
CALMAT CO.,	Saticoy Facility	OXNARD	4A562003001	11/25/03	DMISCEL



4.7-2

Ventura River Watershed

303(d) Listed Waterbody(Reach)	Pollutant	Type of TMDL	TMDL Start Date - FY (start of monitoring)	TMDL Completion Date - FY (Basin Plan Amendment)	Comments
Ventura River Estuary	DDT	DDT	2001/02	2005/06	Further assessment needed
Ventura River Reach 2 (Main St. to Weldon Canyon)	algae	eutroph.	2000/01	2005/06	nitrogen monitoring
Ventura River Reach 1 (estuary to Main St.)	algae			-	
Ventura River Estuary	algae, eutroph.				
Ventura River Reach 4 (Coyote Creek to Carnino Cielo Rd.) Ventura River Reach 3 (Weldon Canyon to confl. w/ Coyote Cr.)	pumping, water diversions pumping, water diversions	diversions	2001/02	2005/06	
Ventura River Reach 2 (Main St. to Weldon Canyon)	Cu, Zn	metals	2001/02	2005/06	further monitoring
Ventura River Reach 2 (Main St. to Weldon Canyon)	Ag				U
Ventura River Reach 1 (estuary to Main St.)	Cu, Zn				
Ventura River Reach 1 (estuary to Main St.)	Ag				
Ventura River Estuary	trash	trash	2001/02	2005/06	
Ventura River Reach 2 (Main St. to Weldon Canyon)	Se	selenium	2001/02	2005/06	

Miscellaneous Ventura Coastal WMA

٠

303(d) Listed Waterbody(Reach)	Pollutant	Type of TMDL	TMDL Start Date - FY (start of monitoring)	TMDL Completion Date - FY (Basin Plan Amendment)	Comments
Ventura Harbor: Ventura Keys	Coliform	coliform	2001/02	2006/07	
McGrath Lake	chlordane, DDT, other pesticides	hist. p e st. and effects	2001/02	2006/07	
McGrath Lake	sediment	•			
Port Hueneme Harbor	DDT, PCBs	hist. organics	2001/02	2006/07	
Port Hueneme Harbor	PAHs	PAHs	2001/02	2006/07	
McGrath Beach McGrath Beach	Coliform beach	coliform and its effects	2000/01	2002/03	
Mandalay Beach	closures beach closures				
Port Hueneme Harbor	Zn	zinc	2002/03	2004/05	
Channel Islands Harbor	Pb, Zn	metals	2006/07	2010/11	
Port Hueneme Harbor	TBT	TBT	2006/07	2010/11	Further assessment needed TBT levels hav likely dropped since la

Santa Clara River Watershed

303(d) Listed Waterbody(Reach)	Pollutant	Type of TMDL	TMDL Start Date - FY (start of	TMDL Completion Date - FY	Comments
	1011000110		monitoring)	(Basin Plan Amendment)	
Santa Clara River Estuary	ChemA, toxaphene	hist. pest.	2001/02	2006/07	
Santa Clara River Reach 8 (W Pier Hwy 99 to Bouquet Cyn Rd Bridge)	chloride	chloride	1997/98	2001/02	
Santa Clara River Reach 7 (Blue Cut to West Pier Hwy 99)	chloride				
Santa Clara River Reach 3 (Dam to abv Sp. Crk./blw Timber Cyn)	chloride				
Santa Clara River Reach 9 (Bouquet Cyn Rd. to abv Lang Gaging)	coliform	coliform	2001/02	2005/06	
Santa Clara River Reach 8 (W Pier Hwy 99 to Bouquet Cyn Rd Bridge)	coliform				
Santa Clara River Estuary	Coliform				
Santa Clara River Estuary Beach/Surfers Knoll	Coliform				
Wheeler Canyon/Todd Barranca	nitrate +	nitrogen and	2001/02	2002/03	
Torrey Canyon Creek	nitrite nitrate + nitrite	its effects			
Brown Barranca/Long Canyon	nitrate + nitrite				
Mint Canyon Creek Reach 1	nitrate + nitrite				
Santa Clara River Reach 8 (W Pier Hwy 99 to Bouquet Cvn Rd Bridge) Santa Clara River Reach 8 (W Pier Hwy 99 to Bouquet	NH3, nítrate + nitrite org.				
Cyn Rd Bridge) Santa Clara River Reach 7 (Blue Cut to West Pier Hwy 99)	enrichment/l NH3, nitrate + nitrite				
Santa Clara River Reach 3 (Dam to abv Sp. Crk./blw Timber Cyn)	NH3				
Elizabeth Lake	Eutroph.	eutroph. and	2002/03	2004/05	
Elizabeth Lake	DO, pH	its effects			
Lake Hughes	Eutroph.				
Lake Hughes	fish kills				
Lake Hughes	algae				
Lake Hughes	odors				
Munz Lake	Eutroph.				
Elizabeth Lake	trash	trash	2004/05	2004/05	
Munz Lake	trash				
Lake Hughes	trash				

303(d) Listed Waterbody(Reach)	Pollutant	Type of TMDL	TMDL Start Date - FY (start of monitoring)	TMDL Completion Date - FY (Basin Plan Amendment)	Comments
Fox Barranca	nitrate + nitrite	Nitrogen and its effects	1997/98	2001/02	
Arroyo Las Posas Reach 1 (Lewis/Somis Rd. to Fox Barranca)	NH3				
Arroyo Las Posas Reach 1 (Lewis/Somis Rd. to Fox Barranca)	nitrate + nitrite				
Arroyo Las Posas Reach 2 (Fox Barranca to Moorpark Fwy (23))	NH3				
Arroyo Las Posas Reach 2 (Fox Barranca to Moorpark Fwy (23))	nitrate + nitrite			,	
Arroyo Simi Reach 1 (Moorpark Fwy (23) to Brea Cyn)	NH3				
Calleguas Creek Reach 1 (estuary to 0.5 mi. S. of Broome Rd.)	NH3				
Calleguas Creek Reach 1 (estuary to 0.5 mi. S. of Broome Rd.)	nitrogen				
Calleguas Creek Reach 2(0.5 mi. S. of Broome Rd. to Potrero Rd.)	NH3				
Calleguas Creek Reach 2(0.5 mi. S. of Broome Rd. to Potrero Rd.)	nitrogen				
Calleguas Creek Reach 3 (Potrero to Somis Rd.)	nitrate + nitrite				
Conejo Creek/Arroyo Conejo N. Fork	NH3				
Conejo Creek Reach 1 (confl. Calleguas to Santa Rosa Rd)	NH3				
Conejo Creek Reach 1 (confl. Calleguas to Santa Rosa Rd)	algae				
Conejo Creek Reach 1 (confl. Calleguas to Santa Rosa Rd)	low DO/org. enrichment				
Conejo Creek Reach 2 (Santa Rosa Rd. to Tho. Oaks city limit)	NH3				
Conejo Creek Reach 2 (Santa Rosa Rd. to Tho. Oaks city limit)	algae				
Conejo Creek Reach 2 (Santa Rosa Rd. to Tho. Oaks city limit)	low DO/org. enrichment				
Conejo Creek Reach 3 (Tho. Oaks city limit to Lynn Rd.)	NH3				
Conejo Creek Reach 3 (Tho. Oaks city limit to Lynn Rd.)	algae				
Conejo Creek Reach 4 (above Lynn Rd.)	NH3				
Conejo Creek Reach 4 (above Lynn Rd.) Conejo Creek Reach 4 (above Lynn Rd.)	algae Low DO/org. enrichment				
Revolon Slough Main Branch (Mugu Lagoon to Central Ave.)	nitrogen				
Revolon Slough Main Branch (Mugu Lagoon to Central Ave.)	algae	•			
Beardsley Channel (above Central Ave.)	nitrogen				
Beardsley Channel (above Central Ave.)	algae				
Mugu Lagoon	nitrogen		•		
Duck pond agric. drain/Mugu Drain/Oxnard Drain #2	nitrogen				

303(d) Listed Waterbody(Reach)	Pollutant	Type of TMDL	TMDL Start Date - FY (start of monitoring)	TMDL Completion Date - FY (Basin Plan Amendment)	Comments
Conejo Creek Reach 1 (confl. Calleguas to Santa Rosa	toxicity	water-soluble	1997/98	2003/04	
Rd)		pest. and			
Conejo Creek Reach 2 (Santa Rosa Rd. to Tho. Oaks city limit)	toxicity	effects			
Conejo Creek Reach 3 (Tho. Oaks city limit to Lynn Rd.)	toxicity				
Conejo Creek Reach 4 (above Lynn Rd.)	toxicity				
Calleguas Creek Reach 1 (estuary to 0.5 mi. S. of	toxicity				
Broome Rd.) Calleguas Creek Reach 2(0.5 mi. S. of Broome Rd. to Potrero Rd.)	toxicity				
Duck pond agric. drain/Mugu Drain/Oxnard Drain #2	toxicity				
Revolon Slough Main Branch (Mugu Lagoon to	toxicity				
Central Ave.)	ablamurifac				
Revolon Slough Main Branch (Mugu Lagoon to	chlorpyrifos				
Central Ave.) Beardsley Channel (above Central Ave.)	toxicity				
Beardsley Channel (above Central Ave.)	chlorpyrifos				
Fox Batranca	Boron.	salts	1997/98	2003/04	
	sulfate, TDS	34113	177/178	2005/04	
Tapo Canyon Reach 1	Boron, chloride, sulfate, TDS				
Arroyo Simi Reach 1 (Moorpark Fwy (23) to Brea	Boron,			(2001/02 for	
Cyn)	chloride,			chlorides)	
Arroyo Simi Reach 2 (above Brea Canyon)	sulfate, TDS Boron, sulfate, TDS				
Arroyo Las Posas Reach 2 (Fox Barranca to Moorpark Fwy (23))	chloride, sulfate, TDS				
Arroyo Las Posas Reach 1 (Lewis/Somis Rd. to Fox	chloride,				
Barranca)	sulfate, TDS				
Calleguas Creek Reach 3 (Potrero to Somis Rd.)	chloride, TDS				
Conejo Creek/Arroyo Conejo N. Fork	sulfate, TDS			•	
Conejo Creek Reach 1 (confl. Calleguas to Santa Rosa Rd)	sulfate, TDS				
Conejo Creek Reach 2 (Santa Rosa Rd. to Tho. Oaks	chloride,				
citv limit) Conejo Creek Reach 3 (Tho. Oaks city limit to Lynn Rd.)	sulfate. TDS sulfate, TDS				
Conejo Creek Reach 4 (above Lynn Rd.)	chloride, sulfate, TDS				

.

.

303(d) Listed Waterbody(Reach)	Pollutant	Type of TMDL	TMDL Start Date - FY (start of monitoring)	TMDL Completion Date - FY (Basin Plan Amendment)	Comments
Arroyo Las Posas Reach 1 (Lewis/Somis Rd. to Fox Barranca)	DDT	historic pest. and effects	1997/98	2004/05	
Arroyo Las Posas Reach 2 (Fox Barranca to Moorpark Fwy (23))	DDT	and vehicle of transport			
Conejo Creek/Arroyo Conejo N. Fork	chlordane, DDT				
Conejo Creek Reach 1 (confl. Calleguas to Santa Rosa Rd)	ChemA, dacthal, DDT, endosulfan, toxaphene				
Conejo Creek Reach 2 (Santa Rosa Rd. to Tho. Oaks city limit)	ChemA, dacthal, DDT, endosulfan,		·		
Conejo Creek Reach 3 (Tho. Oaks city limit to Lynn Rd.)	toxaphene ChemA, dacthal, DDT, endosulfan,				
Conejo Creek Reach 4 (above Lynn Rd.)	toxaphene ChemA, dacthal, DDT, endosulfan,				•
Calleguas Creek Reach 1 (estuary to 0.5 mi. S. of Broome Rd.) Calleguas Creek Reach 1 (estuary to 0.5 mi. S of Broome Rd.)	toxaphene sediment toxicity ChemA, chlordane, DDT, endosulfan,				
Calleguas Creek Reach 2(0.5 mi. S. of Broome Rd. to Potrero Rd.) Calleguas Creek Reach 2 (0.5 mi. S of Broome Rd. to Potrero Rd.)	toxaphene sediment toxicity ChemA, chlordane, dacthal, DDT, endosulfan,				
Duck pond agric. drain/Mugu Drain/Oxnard Drain #2	toxaphene ChemA, DDT, chlordane,				
Revolon Slough Main Branch (Mugu Lagoon to Central Ave.)	toxaphene ChemA, chlordane, dacthal, DDT, dieldrin, endosulfan,				
Beardsley Channel (above Central Ave.)	toxaphene ChemA, chlordane, dacthal, DDT, dieldrin, endosulfan,				
Mugu Lagoon	toxaphene siltation				

303(d) Listed Waterbody(Reach)	Pollutant	Type of TMDL	TMDL Start Date – FY (start of Monitoring)	TMDL Completion Date - FY (Basin Plan Amendment)	Comments
Mugu Lagoon	Sediment toxicity	historic pest. and effects and vehicle	,		
Duck pond agric. drain/Mugu Drain/Oxnard Drain #2	sediment	of transport			
Mugu Lagoon	toxicity Chlordane, dacthal, DDT, endosulfan, toxaphene	(cont'd)			
Arroyo Simi Reach 1 (Moorpark Fwy (23) to Brea	Cr, Ni, Ag,	metals	2002/03	2005/06	
Cyn) Conejo Creek Reach 3 (Tho. Oaks city limit to Lynn Rd.)	Zn Cd, Cr, Ni, Ag Cd, Cr, Ni,				
Conejo Creek Reach 2 (Santa Rosa Rd. to Tho. Oaks city limit)	Ag				<i>;</i>
Conejo Creek Reach 1 (confl. Calleguas to Santa Rosa	Cd, Cr, Ni,		•		
Rd)	Ag			· · · · · · · · · · · · · · · · · · ·	
Calleguas Creek Reach 1 (estuary to 0.5 mi. S of	PCBs	PCBs	2001/02	2004/05	
Broome Rd.) Calleguas Creek Reach 2 (0.5 mi. S of Broome Rd. to Potrero Rd.)	PCBs				
Revolon Slough Main Branch (Mugu Lagoon to Central Ave.)	PCBs				
Beardsley Channel (above Central Ave.)	PCBs				
Mugu Lagoon	PCBs				
Rio de Santa Clara/Oxnard Drain #3	PCBs	sedbound organics	2005/06	2008/09	
Rio de Santa Clara/Oxnard Drain #3	ChemA, chlordane, DDT,	And effects			
Rio de Santa Clara/Oxnard Drain #3	toxaphene sediment toxicity				
Mugu Lagoon	Hg	mercury	2005/06	2008/09	
Mugu Lagoon	Cu, Ni, Zn	other metals	2005/06	2008/09	
Revolon Slough Main Branch (Mugu Lagoon to Central Ave.)	trash	trash	2005/06	2008/09	
Beardsley Channel (above Central Ave.)	trash		2005/07	2008/00	
Rio de Santa Clara/Oxnard Drain #3	nitrogen	nitrogen	2005/06	2008/09 2008/09	
Arroyo Simi Reach 1 (Moorpark Fwy (23) to Brea Cyn) Revolon Slough Main Branch (Mugu Lagoon to Central Ave.)	Se Se	selenium	2003/00	2000/09	

Dominguez Channel and Los Angeles/Long Beach Harbor WMA

303(d) Listed Waterbody(Reach)	Pollutant	Type of TMDL	TMDL Start Date - FY (start of monitoring)	TMDL Completion Date - FY (Basin Plan Amendment)	Comments
Dominguez Channel Estuary (to Vermont)	benthic comm. effects	PCBs, DDT, other hist. Pest. and their effects	2004/05	2007/08	
Dominguez Channel Estuary (to Vermont)	ChemA, chlordane, DDT, PCBs			-	
Dominguez Channel Estuary (to Vermont)	aldrin, dieldrin				
Dominguez Channel (above Vermont)	ChemA, chlordane, DDT, PCBs				
Dominguez Channel (above Vermont)	aldrin, dieldrin bonthio				
Los Angeles Harbor: Consolidated Slip	benthic comm. effects				
Los Angeles Harbor: Consolidated Slip	DDT, PCBs				
Los Angeles Harbor: Consolidated Slip	chlordane				
Los Angeles Harbor (part. Main Ch., Fish Hbr,	DDT, PCBs				
Cabrillo Pier. and breakwater) Los Angeles Harbor: Southwest Slip	DDT, PCBs				
Los Angeles Harbor: Southwest Slip	sediment toxicity				
San Pedro Bay nearshore and offshore zone: Cabrillo Pier area	DDT, PCBs				
San Pedro Bay nearshore and offshore zone: Cabrillo Pier area	sediment toxicity				
Cabrillo Beach (Inner)	DDT, PCBs				
Long Beach Harbor, part. Main Ch., SE Basin, West Basin, Pier J, and breakwater	benthic comm.				
	effects				
Long Beach Harbor, part. Main Ch., SE Basin, West Basin, Pier J, and breakwater	DDT, PCBs				
Long Beach Harbor, part. Main Ch., SE Basin, West Basin, Pier J, and breakwater Machado Lake (Harbor Lake)	sediment toxicity ChemA, chlordane,				
	DDT, PCBs			<u></u>	
Dominguez Channel (above Vermont)	PAHs	PAHs	2004/05	2007/08	
Dominguez Channel Estuary (to Vermont)	PAHs				
Los Angeles Harbor: Consolidated Slip Los Angeles Harbor (part. Main Ch., Fish Hbr,	PAHs PAHs				
Cabrillo Pier, and breakwater) Long Beach Harbor, part. Main Ch., SE Basin, West	PAHs				
Basin, Pier J, and breakwater San Pedro Bay nearshore and offshore zone: Cabrillo Pier area	PAHs				•
Los Angeles Harbor (part. Main Ch., Fish Hbr, Cabrillo Pier, and breakwater)	beach closure	Effects of coliform	2000/01	2002/03	Further Assessmen Needed
Cabrillo Beach (Inner)	beach closures				

, **...**

Dominguez Channel and Los Angeles/Long Beach Harbor WMA

303(d) Listed Waterbody(Reach)	Pollutant	Type of TMDL	TMDL Start Date - FY (start of monitoring)	TMDL Completion Date - FY (Basin Plan Amendment)	Comments
Torrance Carson Channel	Cu, Pb	Metals	2003/04	2006/07	
Wilmington Drain	Cu, Pb				
Dominguez Channel (above Vermont)	Cu, Pb				
Dominguez Channel (above Vermont)	Cr				
Dominguez Channel (above Vermont)	Zn	•			
Dominguez Channel Estuary (to Vermont)	Cu, Pb				
Dominguez Channel Estuary (to Vermont)	Cr				
Dominguez Channel Estuary (to Vermont)	Zn				
Los Angeles Harbor: Consolidated Slip	Рb				
Los Angeles Harbor: Consolidated Slip	Cr, Zn				
Machado Lake (Harbor Lake)	algae, eutroph.	nitrogen and its effects	2006/07	2010/11	
Machado Lake (Harbor Lake)	NH3				
Machado Lake (Harbor Lake)	odors				
Wilmington Drain	NH3	ammonia	2005/06	2007/08	
Dominguez Channel (above Vermont)	NH3				
Dominguez Channel Estuary (to Vermont)	NH3				
San Pedro Bay nearshore and offshore zone: Cabrillo Pier area	Zn, Cu, Cr	metals	2006/07	2010/11	
Los Angeles Harbor: Consolidated Slip Los Angeles Harbor (part. Main Ch., Fish Hbr, Cabrillo Pier, and breakwater)	TBT TBT	ТВТ	2006/07	2010/11	Further assessment
Dominguez Channel (above Vermont)	coliform	coliform	2000/01	2002/03	
Dominguez Channel Estuary (to Vermont)	coliform				
Torrance Carson Channe!	coliform				
Wilmington Drain	coliform				
Machado Lake (Harbor Lake)	trash	trash	2006/07	2007/08	

.

303(d) Listed Waterbody(Reach)	Pollutant	Type of TMDL	TMDL Start Date - FY (start of monitoring)	TMDL Completion Date - FY (Basin Plan Amendment)	Comments
Marina del Rey Harbor Beach	beach closures	coliform and its effect	1998/99	2003/04	
Marina del Rey Harbor Beach	coliform	is chect			
Marine del Rey Harbor - Back Basins	coliform				
Medea Creek Reach 2 (abv. confl. with Lindero)	coliform	coliform and its effect	1998/99	2001/02	
Medea Creek Reach 1 (lake to confl. with Lindero)	coliform				
Las Virgenes Creek	coliform				
Malibu Lagoon	swimming restrictions				
Malibu Lagoon	shellfish				
	harvesting				
	ad.				
Malibu Creek: lagoon to Malibu Lake	coliform				
Stokes Creek	Coliform				
Lindero Creek Reach 1	coliform coliform				
Lindero Creek Reach 2 (above lake) Palo Comado	Coliform				
Malibu Beach	beach	coliform and	1998/99	2001/02	
	closures	its effect		-	
Malibu Lagoon Beach (Surfrider)	coliform				
Dockweiler Beach	beach				
Dockweiler Beach	closures coliform				
Redondo Beach	beach			,	
	closures				
Redondo Beach	coliform				
Santa Monica Beach	beach closures				
Santa Monica Beach	coliform				
Paradise Cove Beach	beach				
	closures				
Paradise Cove Beach	coliform				
Topanga Beach	beach closures				
Topanga Beach	coliform				
Las Flores Beach	coliform				
Forrance Beach	beach				
Terrer on Deset	closures				
Forrance Beach Francas Beach (Broad Beach)	coliform beach				
I TAILLAS DEALII (DIVAU DEALII)	closures				*.
Trancas Beach (Broad Beach)	coliform		2		
Will Rogers Beach	beach				
Will Doger Beach	closures coliform				
Will Rogers Beach Big Rock Beach	coliform				
Cabrillo Beach (Outer)	beach				
	closures				
Cabrillo Beach (Outer)	coliform				
Venice Beach	beach closures				
Venice Beach	coliform				
Dan Blocker Memorial Beach	coliform				
Leo Carillo Beach (south of County line)	Beach				
as Carillo Bosch (south of County line)	closures coliform		4		
Leo Carillo Beach (south of County line) Long Point Beach	coliform				
Big Rock Beach	beach				
	closures				

Santa Monica Bay WMA

303(d) Listed Waterbody(Reach)	Pollutant	Type of TMDL	TMDL Start Date - FY (start of monitoring)	TMDL Completion Date - FY (Basin Plan Amendment)	Comments
Whites Point Beach	beach	coliform and			
Point Dume Beach	closures beach closures	its effect (cont'd)			
Las Tunas Beach	beach closures			•	
Point Vicente Beach	beach closures		·		
Malaga Cove Beach	béach closures				
Lunada Bay Beach	beach closures				
Zuma (Westward Beach)	beach closures				
Point Fermin Park Beach	beach closures				
Puerco Beach	beach				
Portugese Bend Beach	beach closures				
Royal Palms Beach	beach closures				
Sea Level Beach	beach closures				
Rocky Point Beach	beach closures				
Resort Point Beach	beach closures				,
Robert H. Meyer Memorial Beach	beach closures				•
Abalone Cove Beach	beach closures				
Flat Rock Point Beach Area	beach closures				
Escondido Beach	beach closures				
Carbon Beach	· beach closures				
Castlerock Beach	beach closures				
La Costa Beach	beach closures				
Bluff Cove Beach	beach closures				
Inspiration Point Beach	beach closures				
Nicholas Canyon Beach	Beach closures				
Palos Verdes Shoreline Point Beach	pathogens				
Santa Monica Canyon	coliform				
Ashland Avenue Drain	coliform				
Sepulveda Canyon	coliform				
	coliform	coliform and	1998/99	2003/04	
Ballona Creek Estuary	shellfish	its effect			
Ballona Creek Estuary	harvesting adv.	•	,		

,

303(d) Listed Waterbody(Reach)	Pollutant	Type of TMDL	TMDL Start Date - FY (start of monitoring)	TMDL Completion Date - FY (Basin Plan Amendment)	Comments
Malibu Lagoon	eutroph.	nutrients and their effect	1998/99	2001/02	
Malibu Creek: Lagoon to Malibu Lake	nutrients (algae)				
Malibu Creek: lagoon to Malibu Lake	unnatural scum/foam				
Las Virgenes Creek	nutrients (algae)				
Las Virgenes Creek	unnatural scum/foam				
Las Virgenes Creek	low DO, org. enrichment				
Lindero Creek Reach 2 (above lake)	unnatural scum/foam				
Lindero Creek Reach 2 (above lake)	algae				
Lindero Creek Reach 1	unnatural scum/foam				
Linders Orach Devel 1					
Lindero Creek Reach 1	algae				а. —
Medea Creek Reach 2 (abv. confl. with Lindero) Medea Creek Reach 1 (lake to confl. with Lindero)	algae algae				
Malibou Lake	algae, eutroph.				
Malibou Lake	low DO, org. enrichment				
Lake Lindero	eutroph., algae				
Lake Lindero	odors				
Westlake Lake	NH3				
Westlake Lake	eutroph., algae				
Westlake Lake	low DO, org. enrichment			:	
Lake Sherwood	NH3			•	
Lake Sherwood	Eutroph., algae		-		
Lake Sherwood	low DO, org. enrichment				
Lake Calabasas	NH3				
Lake Calabasas	Eutroph.				
Lake Calabasas	Low DO, org.				
Lake Calabasas	enrichment pH				
Ballona Wetland	trash	trash	1998/99	2001/02	
Ballona Creek	trash				
Santa Monica Bay Nearshore and Offshore Zone Santa Monica Bay Nearshore and Offshore Zone	Hg Cd, Cu, Pb,	metals	2000/01	2004/05	
· · · · · · · · · · · · · · · · · · ·	Ni, Ag, Zn			·····	
Santa Monica Bay Nearshore and Offshore Zone	chlordane	chlordane	2004/05	2005/06	
Santa Monica Bay Nearshore amd Offshore Zone	DDT, PCBs	pest. and hist. PCBs,	2005/06	2009/10	
Santa Monica Bay Nearshore and Offshore Zone	sediment toxicity	and effects			
Santa Monica Bay Nearshore and Offshore Zone	fish consumption				
Nicholas Canyon Beach	advisory DDT, PCBs				
Paradise Cove Beach	DDT, PCBs	•			
Robert H. Meyer Memorial Beach	DDT, PCBs				
Point Dume Beach	DDT, PCBs				
Sea Level Beach	DDT, PCBs				

303(d) Listed Waterbody(Reach)	Pollutant	Type of TMDL	TMDL Start Date - FY (start of monitoring)	TMDL Completion Date - FY (Basin Plan Amendment)	Comments
Whites Point Beach	DDT. PCBs	hist. PCBs.			
Trancas Beach (Broad Beach)	DDT, PCBs	pest. and			
Topanga Beach	DDT, PCBs	Effects			i
Royal Palms Beach	DDT, PCBs	(cont'd)		• •	
Point Fermin Park Beach	DDT, PCBs				
Redondo Beach	DDT, PCBs				
Puerco Beach	DDT, PCBs DDT, PCBs				
Portugese Bend Beach Amarillo Beach	• •				
Zuma (Westward Beach)	DDT, PCBs DDT, PCBs				
Malibu Lagoon Beach (Surfrider)	DDT, PCBs				
La Costa Beach	DDT, PCBs				
Big Rock Beach	DDT, PCBs				
Bluff Cove Beach	DDT, PCBs				
Cabrillo Beach (Outer)	DDT, PCBs		.•		
Carbon Beach	DDT, PCBs				
Castlerock Beach	DDT, PCBs				•
Escondido Beach	DDT, PCBs				
Flat Rock Point Beach Area	DDT, PCBs				
	-				
Inspiration Point Beach	DDT, PCBs DDT, PCBs				
Las Tunas Beach Abalone Cove Beach	•				
Malaga Cove Beach	DDT, PCBs DDT, PCBs				
Las Flores Beach	DDT, PCBs				
	DDT, PCBs				
Long Point Beach	DDT, PCBS				
Malibu Beach Palos Verdes Shoreline Point Beach	pesticides				
	DDT, PCBs,	hist. PCBs,	2001/02	2003/04	<u> </u>
Marina del Rey Harbor - Back Basins	chlordane	pest. and	2001/02	2003/04	
Marina del Rey Harbor - Back Basins	dieldrin	effects			
Marina del Rey Harbor - Back Basins	benthic comm.	CHECES			
	effects			,	
Marina del Rey Harbor - Back Basins	fish				
	consumption				
	advisory				
Ballona Creek	PCBs, DDT,	hist. PCBs,	2001/02	2004/05	
	ChemA,	pest. and			·
	chlordane,	effects			
	dieldrin				
Ballona Creek	sediment				
	toxicity				
Ballona Creek Estuary	PCBs, DDT, chlordane		,		
Pallona Creak Echiany	sediment				
Ballona Creek Estuary	toxicity				
Sepulveda Canyon	NH3	ammonia	2006/07	2009/10	
Pico Kenter Drain	NH3				
Marina del Rey Harbor - Back Basins	Pb	metals	2001/02	2004/05	
Marina del Rey Harbor - Back Basins	Cu, Zn				
Topanga Cyn Creek	Pb	metals and	2004/05	2006/07	
Sepulveda Canyon	Pb	their effects			
• •	Pb				
Pico Kenter Drain					
Pico Kenter Drain	Cu				
Pico Kenter Drain	toxicity				
Santa Monica Canyon	Pb				

303(d) Listed Waterbody(Reach)	Pollutant	Type of TMDL	TMDL Start Date - FY (start of monitoring)	TMDL Completion Date - FY (Basin Plan Amendment)	Comments
Ballona Creek	Pb, Ag	metals and	2000/01	2003/04	
Ballona Creek	As, Cu, Cd	their effects			
Ballona Creek	toxicity				
Ballona Creek Estuary	Pb, Zn				
Ballona Wetland	As			·	
Westlake Lake	chlordane	hist. pest.	2006/07	2009/10	
Malibou Lake	chlordane,	•			
	PCBs				
Lake Calabasas	DDT				
Ashland Avenue Drain	low DO, org. enrichment	DO	2006/07	2008/09	Drain is diverted during dry weather flow
Medea Creek Reach 2 (abv. confl. with Lindero)	trash	trash	2005/06	2006/07	110
Medea Creek Reach 1 (lake to confl. with Lindero)	trash		2000/00	200007	
Lake Lindero	trash				
Lindero Creek Reach 2 (above lake)	trash				
Lindero Creek Reach 2 (above lake)	trash				
Malibu Creek: lagoon to Malibu Lake Las Virgenes Creek	trash trash		i		
Pico Kenter Drain	trash	trash	2008/09	2009/10	· · · · · · · · · · · · · · · · · · ·
Ballona Wetland	exotic	unknown	2006/07	2009/10	
	vegetation	unknown	2000/07	2009/10	
Ballona Wetland	habitat				
	alteration,				
	hydromodi-				
	fication,			• .	
	reduced tidal			2	
Santa Monica Bay Nearshore and Offshore Zone	flushing debris	debris	2006/07	2009/10	· · · · · · · · · · · · · · · · · · ·
ake Lindero	chloride, spec. cond.	chloride	2006/07	2009/10	
Westlake Lake	РЪ	metals	2005/06	2007/08	
Westlake Lake	Cu				
Malibou Lake	Cu				
ake Sherwood	Hg				
ake Calabasas	Zn				
ake Calabasas	Cu				
ake Lindero	Se				
Friunfo Cyn Creek Reach 1	Pb, Hg				
Friunfo Cyn Creek Reach 2	Pb, Hg				
Medea Creek Reach 2 (abv. confl. with Lindero)	Se				
Medea Creek Reach 1 (lake to confl. with Lindero)	Se				
as Virgenes Creek	Se				
indero Creek Reach 2 (above lake)	Se				
indero Creek Reach 1	Se				
Ashland Avenue Drain	toxicity	N/A	2006/07	2009/10	Cause of toxicity needs to be determined. Drain i diverted during dry weather flow.
Ballona Creek	ТВТ	ТВТ	2006/07	2009/10	TBT levels have likely dropped since last sampling.
Aarina del Rey Harbor - Back Basins	ТВТ				

Los Angeles River Watershed

303(d) Listed Waterbody (Reach)	Pollutant	Type of TMDL	TMDL Start Date - FY (start of monitoring)	TMDL Completion Date - FY (Basin Plan amendment)	Comments
Sepulveda Channel/Canyon	NH3	nitrogen and related effects	1999/00	2001/02	
Tujunga Wash (d/s Hansen Dam to Los Angeles River)	NH3				
Tujunga Wash (d/s Hansen Dam to Los Angeles River)	scum, odors			·	
Los Angeles River Reach 5 (within Sepulveda Basin)	NH3				
Los Angeles River Reach 5 (within Sepulveda Basin)	scum, odors				
Los Angeles River Reach 4 (Sepulveda Dam to Riverside Dr.)	NH3				
Los Angeles River Reach 4 (Sepulveda Dam to Riverside Dr.)	scum, odors				
Los Angeles River Reach 3 (Riverside Dr. to Figueroa St.)					
Los Angeles River Reach 3 (Riverside Dr. to Figueroa St.)	odors, scum				
Los Angeles River Reach 2 (Figueroa St. to u/s Carson St.)	NH3				
Los Angeles River Reach 2 (Figueroa St. to u/s Carson St.)	odors, scum				
Los Angeles River Reach 1(u/s Carson St. to estuary)	NH3				
Los Angeles River Reach 1(u/s Carson St. to estuary)	pH				
Los Angeles River Reach 1(u/s Carson St. to estuary)	scum				
Burbank Western Channel	NH3				
Burbank Western Channel	Algae				
Verdugo Wash (Reaches 1 & 2)	algae				
Arroyo Seco Rch 1 (d/s Devil's Gate Dam) & Rch 2 (W. Holly Ave. to Devil's Gate)	algae		·		
Rio Hondo Reach 1 (Santa Ana Fwy to Los Angeles	NH3				
River) Rio Hondo Reach 1 (Santa Ana Fwy to Los Angeles River)	рН				
Rio Hondo Reach 2 (from Whittier Narrows Flood Control Basin to Spreading Grounds)	NH3		•		
Compton Creek	рН				
Tujunga Wash (d/s Hansen Dam to Los Angeles	coliform	coliform	1999/00	2001/02	
River) Los Angeles River Reach 6 (u/s of Sepulveda Basin)	coliform				
Los Angeles River Reach 4 (Sepulveda Dam to Riverside Dr.)	coliform				
Los Angeles River Reach 2 (Figueroa St. to u/s Carson St.)	coliform				
Los Angeles River Reach 1(u/s Carson St. to estuary)	coliform				
Verdugo Wash (Reaches 1 & 2)	Coliform	. *			
Arroyo Seco Rch 1 (d/s Devil's Gate Dam) & Rch 2 (W. Holly Ave. to Devil's Gate)	Coliform				
Rio Hondo Reach 1 (Santa Ana Fwy to Los Angeles River)	coliform			·	
Rio Hondo Reach 2 (from Whittier Narrows Flood Control Basin to Spreading Grounds)	coliform				
Compton Creek	coliform	۰ 			

Los Angeles River Watershed

303(d) Listed Waterbody (Reach)	Pollutant	Type of TMDL	TMDL Start Date - FY (start of monitoring)	TMDL Completion Date - FY (Basin Plan amendment)	Comments
Tujunga Wash (d/s Hansen Dam to Los Angeles	trash	trash	1999/00	2001/02	· ·
River)					
Los Angeles River Reach 5 (within Sepulveda Basin)	trash				
Los Angeles River Reach 4 (Sepulveda Dam to Riverside Dr.)	trash				
Los Angeles River Reach 3 (Riverside Dr. to Figueroa St.)	trash				
Los Angeles River Reach 2 (Figueroa St. to u/s Carson St.)	trash				
Los Angeles River Reach 1(u/s Carson St. to estuary)	trash				
Burbank Western Channel	trash				
Verdugo Wash (Reaches 1 & 2)	trash				
Arroyo Seco Reach 1 (d/s Devil's Gate Dam) & Reach 2 (W. Holly Ave. to Devil's Gate)	trash				
Rio Hondo Reach 1 (Santa Ana Fwy to Los Angeles River)	trash				
Tujunga Wash (d/s Hansen Dam to Los Angeles River)	Cu	metals	2000/01	2003/04	
Compton Creek	Cu, Pb				
Burbank Western Channel	Cd				
Los Angeles River Reach 1(u/s Carson St. to estuary)	Рb				
Los Angeles River Reach 2 (Figueroa St. to u/s Carson St.)	РЪ				
Los Angeles River Reach 4 (Sepulveda Dam to Riverside Dr.)	РЪ				1
Rio Hondo Reach 1 (Santa Ana Fwy to Los Angeles River)	Cu, Zn				
Monrovia Cyn Creek	РЬ				
Aliso Canyon Wash	Se				
Peck Rd Lake	trash	trash	2008/09	2010/11	
Echo Park Lake	trash				
Lincoln Park Lake	trash				
Los Angeles River Reach 5 (within Sepulveda Basin)	chlorpyrifos	pesticide	2007/08	2010/11	
Peck Rd Lake	low DO, org. enrichment	nitrogen and its effects	2007/08	2010/11	
Peck Rd Lake	odors				
Lincoln Park Lake	NH3				
Lincoln Park Lake	Low DO				
Lincoln Park Lake	Eutroph.				
Lincoln Park Lake	odors				
Echo Park Lake	pH				
Echo Park Lake Echo Park Lake	Eutroph., NH3, algae odors				

Los Angeles River Watershed

303(d) Listed Waterbody (Reach)	Pollutant	Type of TMDL	TMDL Start Date - FY (start of monitoring)	TMDL Completion Date - FY (Basin Plan amendment)	Comments
Los Angeles River Reach 5 (within Sepulveda Basin)	ChemA	historic pest.	2002/03	2005/06	
Echo Park Lake	PCBs	PCBs and historic pest.	2007/08	2010/11	
Peck Rd Lake	DDT, chlordane				
Peck Rd Lake	РЪ	metals	2007/08	2010/11	
Lincoln Park Lake	РЪ				
Echo Park Lake	Cu, Pb				
Los Angeles River Reach 5 (within Sepulveda Basin)	oil	oil	2007/08	2010/11	Further assessment needed
Los Angeles River Reach 2 (Figueroa St. to u/s Carson St.)	oil				
Los Angeles River Reach 6 (u/s of Sepulveda Basin)	Volatile organics	VOCs	2007/08	2010/11	

San Gabriel River Watershed

303(d) Listed Waterbody(Reach)	Pollutant	Type of TMDL	TMDL Start Date - FY (start of monitoring)	TMDL Completion Date - FY (Basin Plan Amendment)	Comments
San Gabriel River Reach 3 (Whittier Narrows to	toxicity	nitrogen and its	1999/00	2004/05	
Ramona) San Gabriel River Reach 2 (Firestone to Whittier Narrows Dam)	NH3	effects			
San Gabriel River Reach 1 (Estuary to Firestone)	NH3				
San Gabriel River Reach 1 (Estuary to Firestone)	algae				
San Gabriel River Reach 1 (Estuary to Firestone)	toxicity				
San Jose Creek Reach 2 (Temple to I-10 at White Ave.)	NH3				
San Jose Creek Reach 2 (Temple to I-10 at White Ave.)	algae				
San Jose Creek Reach 1 (SG confluence to Temple St.)	NH3				
San Jose Creek Reach 1 (SG confluence to Temple St.)	algae				
Coyote Creek	NH3				
Coyote Creek	algae				
Coyote Creek	toxicity				
Walnut Creek	toxicity				
Walnut Creek	рН				
San Gabriel River East Fork	trash	trash	1998/99	1999/00	Completed
Legg Lake	trash	trash	2000/01	2008/09	· · · · · · · · · · · · · · · · · · ·
Puddingstone Reservoir	DDT, PCBs, chlordane	PCBs & pest.	2000/01	2005/06	
El Dorado Lakes	Hg	metals	2000/01	2005/06	
El Dorado Lakes	Cu, Pb				
Puddingstone Reservoir	Hg				
legg Lake	Cu, Pb				
Santa Fe Dam Park Lake	Pb, Cu				
Coyote Creek	abnormal fish histology	Dependent on cause	2000/01	2005/06	Further Assessment needed - cause of abnormalities unknown
San Gabriel River Reach 1 (Estuary to Firestone)	abnormal fish histology				
San Gabriel River Estuary	abnormal fish histology				
El Dorado Lakes	algae, NH3, eutroph.	nitrogen and its effects	2001/02	2003/04	
El Dorado Lakes	рН				
Crystal Lake	algae,				
	nutrients				
egg Lake	NH3				
egg Lake	pH				
egg Lake ruddingstone Reservoir	odors low DO, org. enrichment				
anta Fe Dam Park Lake	pН				
an Gabriel River Reach 2 (Firestone to Whittier larrows Dam)	Pb	metals	2000/01	2004/05	
an Gabriel River Estuary	As				
Coyote Creek	Ag				

San Gabriel River Watershed

303(d) Listed Waterbody(Reach)	Pollutant	Type of TMDL	TMDL Start Date - FY (start of monitoring)	TMDL Completion Date - FY (Basin Plan Amendment)	Comments
San Jose Creek Reach 1 (SG confluence to Temple St.)	coliform	coliform	2000/01	2002/03	
San Jose Creek Reach 2 (Temple to I-10 at White Ave.)	coliform				
San Gabriel River Reach 2 (Firestone to Whittier Narrows Dam)	coliform				
San Gabriel River Reach 1 (Estuary to Firestone)	coliform				
Coyote Creek	coliform				

Los Cerritos Channel and Alamitos Bay WMA

303(d) Listed Waterbody(Reach)	Pollutant	Type of TMDL	TMDL Start Date - FY (start of monitoring)	TMDL Completion Date - FY (Basin Plan Amendment)	Comments
Colorado Lagoon	DDT, PCBs, chlordane	hist. pest. and effects	2001/02	2004/05	
Colorado Lagoon	dieldrin				
Colorado Lagoon	sediment				
Colorado Lagoon Colorado Lagoon	PAHs Pb, Zn	runoff - metals & PAHs	2001/02	2004/05	7
Los Cerritos Channel	Zn	metals	2001/02	2004/05	
Los Cerritos Channel	Cu, Pb				
Los Cerritos Channel	NH3	ammonia	2001/02	2004/05	
Los Cerritos Channel	coliform	coliform	2001/02	2004/05	

TABLE 7B. DETAILED SCHEDULE OF TMDL ACTIVITIES (STARTED IN THE NEXT FIVE YEARS)

Assumes these activities are funded to adhere to this schedule

.

Watershed	Waterbody (Reach)	Pollutant	Develop Technical TMDL	Develop Implementation Plan	Plan: Amendment
Calleguas	Conejo Creek/Arroyo Conejo N. Fork	Nitrogen and its effects:	00/01	01/02	01/02
Creek WMA	Calleguas Creek Reaches 1, 2 and 3 Duck pond ag drain/Mugu Drain/Oxnard Drain #2 Conejo Creek Reaches 1, 2, 3, and 4 Rio de Santa Clara (tributary to Mugu Lagoon) Arroyo Las Posas Reaches 1 and 2 Revolon Slough and Beardsley Wash Arroyo Simi Reach 1 Fox Barranca	nitrate + nitrite nitrogen ammonia algae low DO/org. enrichment	RB/SH co-leads	RB/SH co-lead	RB lead
	Mugu Lagoon Fox Barranca		01/02	03/04 for other salts	03/04 for
	Fox Barranca Tapo Canyon Reach 1 Arroyo Simi Reaches 1 and 2 Arroyo Las Posas Reaches 1 and 2 Calleguas Creek Reach 3	Salts: boron sulfate TDS (total dissolved solids)	for other salts RB lead	RB/SH co-lead	other salts RB lead
	Conejo Creek/Arroyo Conejo N Fork Conejo Creek Reaches 1, 2, 3 and 4	chloride	00/01 for chlorides	00/01 for chlorides	01/02 for Chlorides
	Revolon Slough and Beardsley Wash Calleguas Creek Reaches 1 and 2 Duck pond ag drain/Mugu Drain/Oxnard Drain #2	Water-soluble pesticides and effects: chlorpyrifos toxicity	01/02 RB lead	02/03 RB/SH co-lead	03/04 RB lead
	Conejo Creek Reaches 1, 2, 3 and 4 Arroyo Las Posas Reaches 1 and 2 Conejo Creek/Arroyo Conejo N. Fork	Historic pesticides and effects, siltation: DDT	03/04	03/04	04/05
	Conejo Creek Reaches 1, 2, 3 and 4 Calleguas Creek Reaches 1 and 2 Duck pond ag drain/Mugu Drain/Oxnard Drain #2 Revolon Slough and Beardsley Wash Mugu Lagoon	dacthal endosulfan ChemA toxaphene dieldrin sediment toxicity	RB lead	RB/SH co-lead	RB lead
	Arroyo Simi Reach 1 Conejo Creek Reach 3 Conejo Creek Reach 2 Conejo Creek Reach 1	Metals: Cr, Ni, Ag, Zn Cd	04/05 RB lead	05/06 RB/SH co-lead	05/06 RB lead

ВВ]сяq 03\0 1	KB/SH co-lead 07/03	RB/SH co-lead 01/02	Coliform and its effects: coliform beach closures	Marina del Rey Harbor Beach Marina del Rey Harbor - Back Basins	Santa Monica Bay WWA - Marina del Rey Harbor
			iow dissolved oxygen algae eutrophication organic enrchment nutrients odors	Lake Lindero Malibou Lake Lindero Creek Reaches 1 and 2 Medea Creek Reaches 1 and 2 Las Virgenes Creek Malibu Creek: Iagoon to Malibu Lake Malibu Lagoon	
RB lead 01/02	BB/SH co-lead	10/00 BB/SH co-lead	Nutrients and their effects (Phase I): ammonia pH	Lake Calabe Lake Lake Sherwood Westlake Lake	
				Palo Comado Malibu Creek: lagoon to Malibu Lake Malibu Lagoon	
KB lead	RB/SH co-lead	RB/SH co-lead	دمانامىتى يەنسىيانىۋ بويلىندىنمىم مەنالاتەل لىغىرەچىلىق مۇمايەرىخ	Las Virgenes Creek	
50/#0	10/00	10/00	PCBs Coliform and effects:	Calleguas Creek Reach I (estuary to 0.5 mi. 5 of Broome Rd.) Calleguas Creek Reach 2 (0.5 mi. 5 of Broome Rd. to Potreto Rd.) Revolon Slough Main Branch (Mugu Lagoon to Central Ave.) Beardsley Channel (above Central Ave.) Mugu Lagoon Medea Creek Reaches I and 2	Santa Monica
Basin Plan Jnembnent	Dévelop Implementation: Plan	Develop, Technical TMDL TMDL	Pollutant	(fice States), (Reach)	Watershed

1

.

Watershed	Waterbody (Reach)	Pollutant	Technical TMDL	SPACE TO THE REAL PROPERTY AND A DESCRIPTION OF THE REAL PROPERTY AND A DESCRIPTION OF THE REAL PROPERTY AND A	Plan Amendment
	Marina del Rey Harbor - Back Basins	Historic PCBs, pesticides and effects: DDT, PCBs, chlordane PCBs chlordane dieldrin benthic comm. effects fish consumption advisory	03/04 RB/SH co-lead	03/04 RB/SH co-lead	03/04 RB lead
	Marina del Rey Harbor - Back Basins	metals: Pb, Cu, Zn	03/04 RB/SH co-lead	03/04 RB/SH co-lead	04/ 05 RB lead
Santa Monica Bay WMA - greater Santa Monica Bay	Greater Santa Monica Bay beaches	coliforms, pathogens, beach closures (Phase I)	00/01 RB/SH co-lead	00/01 RB/SH co-lead	01/ 02 RB lead
	Santa Monica Bay Nearshore and Offshore Zone	Metals: Hg, Cd, Cu, Pb, Ni, Ag, Zn	02/03 RB/SH co-lead	02/03 RB/SH co-lead	04/ 05 RB lead
·	Santa Monica Bay Nearshore and Offshore Zone	chlordane	04/05 RB/SH co-lead	05/06 RB/SH co-lead	05/06 RB lead
Santa Monica Bay WMA - Ballona Creek	Ballona Creek Ballona Wetland	trash	99/00 RB/SH co-lead	00/01 RB/SH co-lead	01/02 RB lead
	Ballona Estuary	coliform shellfish harvesting advisory	01/02 RB/SH co-lead	01/02 RB/SH co-lead	02/03 RB lead
	Ballona Creek Ballona Creek Estuary Ballona Wetland	Metals and its effects: Pb, Ag, As, Cu, Cd, Zn toxicity	02/03 RB/SH co-lead	02/03 RB/SH co-lead	03/04 RB lead

- .

RB lead	RB/SH co-lead	દ્રા કરત		Burbank Western Channel Verdugo Wash Reaches I and 2 Arroyo Seco Reach I Rio Hondo Reach I Tujunga Wash (d/s Hansen Dam to LA River)	
20/10	10/00	00/66	dsaT	Los Angeles River Reaches I, 2, 3, 4, and 5	
KB lead	RB/SH co-lead	RB lead		Los Angeles River Reaches 1, 2, 4, and 6 Tujunga Wash (d/s Hansen Dam to LA River) Verdugo Wash Reaches 1 and 2 Arroyo Seco Reach 1 Rio Hondo Reaches 1 and 2 Compton Creek	
	10/00	10/00	Coliform	Abr A C Londoned rouid relean A rou	
			oqots	Compton Creek Sepulveda ChanneVCanyon Tujunga Wash (d/s Hansen Dam to LA River)	
			unos	Rio Hondo Reaches I and 2	
RB lead			pH . Bigae	Verdugo Wash Reaches I and 2 Arroyo Seco Reach I	AMW
Pttau	RB/SH co-lead	KB lead	- sinomme		River
20/10	10/00	10/00	Nitrogen and related effects:	Los Angeles River Reaches 1, 2, 3, 4, and 5	zələgnA zoJ
-			P4, CU toxicity	Sepulveda Canyon Pico Kenter Drain Pico Kenter Drain Pico Kenter Drain Santa Monica Canyon	
L0/90	<u></u>	90/\$0	Metals and its effects:	Topanga Cyn Creek	
			ChemA chlordane dieldrin sediment toxicity		
KB lead	RB/SH co-lead	RB/SH co-lead	DDL		
\$0/170	03/04	03\04	Historic PCBs , Pesticides and effects: PCBs		
лэтраэту	-nsl¶.	TONL			
A starting to the starting s	Develop Develop	Develop Teonical Teonical	Pollutant	Маterbody (R each)	, Matershed

•

			· · · · · · · · · · · · · · · · · · ·		
				Sam Petro Bay nearshore and offshore zone: Cabrillo Pier area Cabrillo Beach (Inner) Long Beach Harbor, part. Main Ch., SE Basin, West Basin, Pier J, and breakwater	
80/20	80/20	<i>L</i> 0/90	SHA9	Domingues Channel Estuary (to Vermont) Domingues Channel (above Vermont) Los Angeles Harbor (part. Main Ch., Fish Hbr, Cabrillo Pier, and Dreakwater)	
		•		Los Angeles Harbor: Southwest Sup San Pedro Bay nearshore and offshore zone: Cabrillo Pier area Cabrillo Beach (Inner) Long Beach Harbor, part. Main Ch., SE Basin, West Basin, Pier J, and breakwater Machado Lake (Harbor Lake)	
80/20	80/20	20/90	Historic pesticides and their effects: ChemA, chlordane, DDT, PCBs aldrin, dieldrin sediment toxicity, benthic comm. effects	Dominguez Channel Estuary (to Vermont) Dominguez Channel (above Vermont) Los Angeles Harbor: Consolidated Slip Los Angeles Harbor (part. Main Ch., Fish Hbr, Cabrillo Pier, and Dreakwater)	
KB 1689 03/03	KB/SH co-lead 01/02	KB/SH co-lead 01/05	beach closures	Cabrillo Beach (inner) Cabrillo Beach (inner)	Dominguez Channel AMA
KB 163d 02/06	KB/SH co-lead 05/06	BB lead 04/05	Historic pesticide: chemA	Los Angeles River Reach 5 (within Sepulveda Basin)	
ા લ્ય	RySH co-lead	RB lead	copper lead selenium selenium muimba	Andrews Actives Commerce Composit Canyon Creek Rio Hondo Reach I Tujunga Wash (dis Hansen Dam to L.A Rivet) Aliso Canyon Creek	
03/04	£0/Z0	£0/Z0	Metals:	Los Angeles River Reaches 1, 2, and 4 Burbank Western Channel	
Plan Amendment	ក្រសាស ខ្លាំងក្រុម ព្រំអា	Technical TMDL	Pollutant	Waterbody (Reach)	bədrəjasi W
- niss8 - ?	Develop	-Develop'			

-					
N	Ventura River Reach 2 (Main Sc. to Weldon Canyon) Ventura River Reach I (estuary to Main St.) Ventura River Estuary	eutrophication	03/0 4	03/04	90/50
Ventura River V Watershed	Ventura River Estuary	DDT	\$0/170	90/50	90/50
d	Port Hueneme Harbor	uZ	¢0/£0	03/04	\$0/#0
ď	Port Hueneme Harbor	श्रम _व	90/50	L0/90	<i>L0/90</i>
d	Port Hueneme Harbor	Historic Organics DDT, PCBs	90/S0	<i>L</i> 0/90	<u> </u>
4	McGrath Lake	Historic Pesticides and their effects: Chlordane, DDT, other pesticides Sediment toxicity	90/50	<i>L</i> 0/90	<i>L</i> 0/90
Δ	Ventura Harbor: Ventura Keys	coliform	90/50	<i>L</i> 0/90	<i>L</i> 0/90
	Mandalay Beach Mandalay Beach	Coliform and its effects: coliform beach closures	 BR/SH co-lead 01/ 02	BVSH co-lead 01/02	KB (ध्वप 037 03
a M	Torrance Carson Channel Witmington Drain Dominguez Channel (above Vermont) Dominguez Channel Estuary (to Vermont)	Coliform	20/10	20/10	£0/70
a	Wilmington Drain Dominguez Channel (above Vermont) Dominguez Channel Estuary (to Vermont) Los Angeles Harbor: Consolidated Slip	Cu, Pb, Cr, Zn,			
T	Torrance Carson Channel	Metals:	90/SO	<u> </u>	<i>L0/90</i>
	Waterbody (Reach)	Pollutant	Technical TMDL	Implementation Plan M	Plan Amendment
Watershed			Develop	Develop	niss8 -210

.

Watershed	Waterbody (Reach)	Pollutant	and the second of the second		Basin Plan Amendment
	Ventura River Reach 2 (Main St. to Weldon Canyon) Ventura River Reach 1 (estuary to Main St.)	Metals: Cu, Zn, Ag,	04/05	05/06	05/06
	Ventura River Estuary	Trash	04/05	05/06	05/06
	Ventura River Reach 2 (Main St. to Weldon Canyon)	Se	04/05	05/06	05/06
Santa Clara River WMA	Santa Clara River Reaches 3, 7, and 8	Chloride	00/01 RB/SH co-lead	99/00 RB/SH co-lead	01/02 RB lead
	Santa Clara River Reaches 3, 7, and 8 Mint Canyon Reach 1 Brown Barranca/Long Canyon Torrey Canyon Creek Wheeler Canyon/Todd Barranca	Nitrogen and its effects: nitrate + nitrite ammonia organic enrichment low dissolved oxygen	01/02 RB/SH co-lead	01/02 RB/SH co-lead	01/02 RB lead
	Santa Clara River Estuary	Historic Pesticides: ChemA, toxaphene	05/06	06/07	06/07
	Santa Clara River Reach 9 (Bouquet Cyn Rd. to abv Lang Gaging) Santa Clara River Reach 8 (W Pier Hwy 99 to Bouquet Cyn Rd Bridge) Santa Clara River Estuary Santa Clara River Estuary Beach/Surfers Knoll	Coliform	04/05	05/06	05/06
	Elizabeth Lake Munz Lake Lake Hughes	Eutrophication and its effects: Low DO, fish kills, algae odors	03/04	03/04	04/05
	Elizabeth Lake Munz Lake Lake Hughes	Trash	04/05	04/05	04/05

,

新意志。	. Waterbody,(Reach)	Pollutant	Technical TMDL		Plan Amendmen
an Gabriel River WMA	San Gabriel River Reaches 1, 2, and 3 San Jose Creek Reaches 1 and 2 Walnut Creek Coyote Creek	Nitrogen and its effects: ammonia toxicity pH algae	01/02 RB/SH co-lead	01/02 RB/SH co-lead	04/05 RB lead
	San Gabriel River East Fork	Trash	99/00 RB/SH co-lead	99/00 RB/SH co-lead	RB adoption on 10/29/99
	San Gabriel River Reach 2 San Gabriel River Estuary Coyote Creek	Metals: Pb As Ag	04/05 RB/SH co-lead	04/05 RB/SH co-lead	04/05 RB lead
	San Gabriel River Reaches 1 and 2 San Jose Creek Reaches 1 and 2 Coyote Creek	coliform	02/03 RB/SH co-lead	02/03 RB/SH co-lead	02/03 RB lead
ł	Puddingstone Reservoir	PCBs and Pesticides: DDT, chlordane, PCs	04/05	05/06	05/06
	El Dorado Lakes Puddingstone Reservoir Legg Lake Santa Fe Dam Park Lake	Metals: Hg, Cu, Pb	04/05	05/06	05/06
	Coyote Creek San Gabriel River Reach 1 (Estuary to Firestone) San Gabriel River Estuary	abnormal fish histology Cause unknown	04/05	05/06	05/06
	El Dorado Lakes Puddingstone Reservoir Legg Lake Santa Fe Dam Park Lake Crystal Lake	Nitrogen and its effects: Eutrophication, algae, NH3, pH, Nutrients, orders, low DO, enrichment	03/04	03/04	03/04

4.7-31

Watershed .	Waterbody (Reach)	Pollütant	Develop Technical TMDL		and the second
Los Cerritos Channel and Alamitos Bay WMA	Colorado Lagoon	Historic pesticides and effects: DDT, PCBs, Chlordane, Dieldrin Sediment toxicity	03/04	04/05	04/05
	Colorado Lagoon	Metals & PAHs: Za, Cu, Pb, PAHs	03/04	04/05	04/05
	Los Cerritos Channel	Metals: Za, Cu, Pb	03/04	04/05	04/05
	Los Cerritos Channel	Ammonia	03/04	04/05	04/05
	Los Cerritos Channel	coliform	03/04	04/05	04/05

د د بند په منتخب سيديونين /

	Waterbody (Reach)	Pollutant	IMDL		- Plan Amendment
San Gabriel River WMA	San Gabriel River Reaches 1, 2, and 3 San Jose Creek Reaches 1 and 2 Walnut Creek Coyote Creek	Nitrogen and its effects: ammonia toxicity pH algae	01/02 RB/SH co-lead	01/02 RB/SH co-lead	04/05 RB lead
	San Gabriel River East Fork	Trash	99/00 RB/SH co-lead	99/00 RB/SH co-lead	RB adoption on 10/29/99
	San Gabriel River Reach 2 San Gabriel River Estuary Coyote Creek	Metals: Pb As Ag	04/05 RB/SH co-lead	04/05 RB/SH co-lead	04/05 RB lead
	San Gabriel River Reaches 1 and 2 San Jose Creek Reaches 1 and 2 Coyote Creek	coliform	02/03 RB/SH co-lead	02/03 RB/SH co-lead	02/03 RB lead
ì	Puddingstone Reservoir	PCBs and Pesticides: DDT, chlordane, PCs	04/05	05/06	05/06
	El Dorado Lakes Puddingstone Reservoir Legg Lake Santa Fe Dam Park Lake	Metals: Hg, Cu, Pb	04/05	05/06	05/06
	Coyote Creek San Gabriel River Reach 1 (Estuary to Firestone) San Gabriel River Estuary	abnormal fish histology Cause unknown	04/05	05/06	05/06
	El Dorado Lakes Puddingstone Reservoir Legg Lake Santa Fe Dam Park Lake Crystal Lake	Nitrogen and its effects: Eutrophication, algae, NH3, pH, Nutrients, orders, low DO, enrichment	03/04	03/04	03/04

• ,

		Sector Sect		Develop	Basin
Watershed	Waterbody (Reach)	Pollutant	Technical TMDL		Amendment
	Ventura River Reach 2 (Main St. to Weldon Canyon) Ventura River Reach 1 (estuary to Main St.)	Metals: Cu, Zn, Ag,	04/05	05/06	05/06
	Ventura River Estuary	Trash	04/05	05/06	05/06
	Ventura River Reach 2 (Main St. to Weldon Canyon)	Se	04/05	05/06	05/06
Santa Clara River WMA	Santa Clara River Reaches 3, 7, and 8	Chloride	00/01 RB/SH co-lead	99/00 RB/SH co-lead	01/02 RB lead
WMA	Santa Clara River Reaches 3, 7, and 8 Mint Canyon Reach 1 Brown Barranca/Long Canyon Torrey Canyon Creek Wheeler Canyon/Todd Barranca	Nitrogen and its effects: nitrate + nitrite ammonia organic enrichment low dissolved oxygen	01/02 RB/SH co-lead	01/02 RB/SH co-lead	01/02 RB lead
	Santa Clara River Estuary	Historic Pesticides: ChemA, toxaphene	05/06	06/07	06/07
	Santa Clara River Reach 9 (Bouquet Cyn Rd. to abv Lang Gaging) Santa Clara River Reach 8 (W Pier Hwy 99 to Bouquet Cyn Rd Bridge) Santa Clara River Estuary Santa Clara River Estuary Beach/Surfers Knoll	Coliform	04/05	05/06	05/06
	Elizabeth Lake Munz Lake Lake Hughes	Eutrophication and its effects: Low DO, fish kills, algae odors	03/04	03/04	04/05
	Elizabeth Lake Munz Lake Lake Hughes	Trash	04/05	04/05	04/05

Table 8A2001 Triennial Review: Ranking of High Priority Items

Item	Project	PYs	Rank
TMDL-1	Adopt TMDLs as Basin Plan amendments as required under the Consent Decree	(12.5)**	1
WQO-1	Update ammonia objectives per U.S. EPA 1999 criteria guidance	0.3	2
WQO-2	Update REC1 bacteria objectives per U.S. EPA 1986 criteria guidance and State law	0.3	3
BU-2	A. Evaluate specific proposals for changes to beneficial uses	0.25	4
	B. Address top 1 to 3 beneficial use revisions over next 3 years based on evaluation	0.5	
WQO-11	Review and revise residual chlorine objective to be fully protective of aquatic life	0.5	5
PP-6	Remove Basin Plan provision suspending application of new effluent limits based on protection of Potential "Municipal and Domestic Supply" for discharges to waterbodies so designated under the State "Sources of Drinking Water Policy"	0.3	6
BU-6	Evaluate regulatory alternatives to de-designating waterbodies listed as Potential "Municipal and Domestic Supply"	1.0	7
PP-7	Consider adopting a compliance schedule provision to authorize the use of permit-specified compliance schedules in NPDES permits	0.1	8 ,
PP-2	Develop guidelines for interpreting narrative objectives in the Basin Plan (nutrients followed by other narrative objectives)	0.5	9
PP-10	Clarify mixing zone policy	0.5	10
WQO-9	Develop nutrient objectives to prevent cultural eutrophication and protect aquatic life	2.0	11
PP-4	Determine the most appropriate approach to address effluent and agriculturally dominated waterbodies	0.5	12
PP-13	Develop a nonpoint source enforcement policy	0.2	13
WQO-14	Update implementation procedures for narrative and numeric toxicity objectives	(0.3)	14
WQO-12	Develop objectives for sediment quality	1.0	15
BU-7	Evaluate adding or creating a subcategory of a beneficial use to better account for subsistence fishing as well as sport fishing in inland waters	0.5*	16
PP-8	Consider adopting a variance policy for short-term discharges with no significant potential environmental impacts	0.5	17
PP-15	Develop a 401 policy outlining steps of avoidance, minimization, and mitigation based on US EPA 404(b)(1) guidance		18
PP-14	Develop an instream mining policy	(0.5)	19
0-2	Make Basin Plan accessible on Regional website	(0.25)	20
0-3	Update maps, reach boundaries, and estuary boundaries, and revise beneficial uses accordingly	(1.0)	21

Table 8A2001 Triennial Review: Ranking of High Priority Items

Item	Project	PYs	Rank
PP-9	Develop a general waiver policy and evaluate existing and proposed categorical waivers	(1.0)	22
PP-12	Evaluate appropriateness of a reservoir sluicing prohibition	(0.5)	23
O-5	Develop a policy balancing strong support for cooperative watershed efforts with the need to ensure timely enforcement of water quality standards		24
BU-3	Create a subcategory, or new beneficial use, to provide elevated levels of protection for a broader range of significant regional resources than provided under the existing "Preservation of Biological Habitats" use		25
WQO-4	Re-evaluate dissolved oxygen objectives to ensure protection of all life stages for aquatic life	0.2	26
WQO-6	Review objective for MBAS	0.2	27
WQO-3A	Develop and adopt narrative biological objectives	0.5	28
PP-3	Help prepare a regional guide on developing site-specific objectives	0.3	29
WQO-8	Develop more quantitative objectives for selected narrative objectives such as BOD, suspended solids, and oil and grease	1.0	30
PP-1	Expand discussion of Antidegradation Policy	0.5	31
TMDL-2	Consider adopting provisions for 303(d) listing process and TMDL development	0.3	32
PP-18	Enact prohibition on wet excavations	(0.5)	33
BU-1	Update beneficial uses, in particular "Rare, Threatened, or Endangered Species" designations	1.0*	34

Notes:

PYs in parentheses are funded through programs other than Basin Planning.

Cut-off for what can be accomplished in 3 years given existing Basin Planning resources of 1 PY/year is below Rank #7. * Would require contract also

** 0.5 PY per TMDL

Table 8B 2001 Triennial Review: Summary of Basin Planning Priorities (Sorted by topic)

:

Item	Project	Priority	PYs	Length (years)
Beneficial	Uses		·	
BU-1	Update beneficial uses, in particular "Rare, Threatened, or Endangered Species" designations	н	1.0*	2.0
BU-2	Evaluate proposals for specific changes to beneficial uses of waterbodies	Н	0.75	ongoing
BU-3	Create a subcategory, or new beneficial use, to provide elevated levels of protection for a broader range of significant regional resources than provided under the existing "Preservation of Biological Habitats" use	Н	0.5	1.5
BU-4	Create a "Sole Source Aquifer" beneficial use for groundwater	М	1.0	1.0
BU-5	Re-evaluate Potential "Municipal and Domestic Supply" designations for selected waterbodies ⁱ	L	2.0	5.0
BU-6	Evaluate regulatory alternatives to de-designating waterbodies listed as Potential "Municipal and Domestic Supply"	н	1.0	1.0
BU-7	Evaluate adding or creating a subcategory of a beneficial use to better account for subsistence fishing as well as sport fishing in inland waters	н	0.5*	2.0
BU-8	Clarify the applicability of the tributary rule	М	0.5	0.5
BU-9	Re-evaluate beneficial use designations for shallow perched and semi-perched groundwater	М	1.0	1.0
	Total Estimated PYs for Beneficial Uses		8.25	
Water Qua	ality Objectives	<u> </u>		
WQO-1	Update ammonia objective per US EPA 1999 criteria guidance	Н	0.3	0.5
WQO-2	Update REC1 bacteria objectives per US EPA 1986 criteria guidance and State regulations	н	0.3	0.5
WQO-3	A. Develop and adopt narrative biological objectives	н	0.5	0.5
	B. Develop and adopt numeric biological objectives	м	1.0	5.0
WQO-4	Re-evaluate dissolved oxygen objectives to ensure protection of all life stages for aquatic life	н	0.2	0.5
WQO-5	Revise narrative objective for exotic vegetation to more broadly apply to invasive species (i.e., plants and animals)	М	0.2	0.5
WQO-6	Review objective for MBAS	н	0.2	0.5
WQO-7	Develop mineral quality objectives for selected waters and re-evaluate objectives based on background concentrations	L	1.0	2.0
WQO-8	Develop more quantitative objectives for selected narrative objectives such as BOD, suspended solids, and oil and grease	L	1.0	2.0
WQO-9	Develop nutrient objectives to prevent cultural eutrophication and protect aquatic life per US EPA's expectations	н	2.0	3.0

Table 8B 2001 Triennial Review: Summary of Basin Planning Priorities (Sorted by topic)

Item	Project	Priority	PYs	Length (years)
WQO-10	Review and comment on any revisions to numeric criteria for priority toxic pollutants such as mercury, selenium, pentachlorophenol and selected metals	L	0.5	1.0
WQO-11	Review and revise residual chlorine objective to be fully protective of aquatic life	Н	0.5	1.0
WQO-12	Develop objectives for sediment quality	Н	1.0	2.0
WQO-13	Review temperature objective to ensure protection of aquatic species during all life stages	М	0.2	1.0
WQO-14	Update implementation procedures for narrative and numeric toxicity objectives	Н	0.3	0.5
WQO-15	Develop aquifer specific mineral quality objectives	L	1.0	2.0
WQO-16	Develop aquifer specific nitrate objectives	L	1.0	2.0
	Total Estimated PYs for Water Quality Objectives		11.2	
Total Ma	ximum Daily Load (TMDL) Studies	*	• 	
TMDL-1	Adopt TMDLs as Basin Plan amendments as required under the Consent Decree (25 TMDLs to be completed in next 3 years @ 0.5 PY & 4 mos./TMDL)	н	12.5	3.0
TMDL-2	Consider adopting provisions for 303(d) listing process and TMDL development	н	0.3	1.0
	Total Estimated PYs for TMDL Basin Plan amendments		12.8	
Implemen	tation Plans and Policies	L	••••••••••••••••••••••••••••••••••••••	· ·
PP-1	Expand discussion of Antidegradation Policy	н	0.5	1.5
PP-2	Develop guidelines for interpreting narrative objectives in the Basin Plan	н	0.5	0.75
PP-3	Help prepare a regional guide on developing site-specific objectives	н	0.3	1.5
PP-4	Determine the most appropriate approach to address effluent and agriculturally dominated waterbodies	Н	0.5	2.0
PP-5	Convene a workgroup to develop a narrative objective or policy on minimum flow	м	0.5	2.0
PP-6	Remove Basin Plan provision suspending application of new effluent limits based on protection of "Municipal and Domestic Supply" for discharges to waterbodies designated Potential "Municipal and Domestic Supply" under the State "Sources of Drinking Water Policy"	н	0.3	0.5
PP-7	Consider adopting a compliance schedule provision to authorize the use of permit- specified compliance schedules in NPDES permits	н	0.1	0.25
PP-8	Consider adopting a variance policy for short-term discharges with no significant potential environmental impacts	н	0.5	1.0
PP-9	Develop a general waiver policy and evaluate existing and proposed categorical waivers	н	1.0	2.0
PP-10	Clarify mixing zone policy	н	0.5	1.5
PP-11	Develop a policy for addressing emerging chemicals such as MTBE and perchlorate	М	0.3	0.5

Table 8B 2001 Triennial Review: Summary of Basin Planning Priorities

(Sorted by topic)

Item	Project	Priority	PYs	Length (years)
PP-12	Evaluate appropriateness of a reservoir sluicing prohibition	н	0.5	1.5
PP-13	Develop a nonpoint source enforcement policy	н	0.2	0.5
PP-14	Develop an instream mining policy	н	0.5	1.0
PP-15	Develop a 401 policy outlining steps of avoidance, minimization, and mitigation based on EPA's 404(b)(1) guidance	н	0.2	0.5
PP-16	Develop a pesticide management policy	М	0.5	1.0
PP-17	Enact a prohibition on exotic species introductions	М	1.0	2.0
PP-18	Enact a prohibition on wet excavations	н	0.5	1.0
	Total Estimated PYs for Implementation Plans & Policies		8.4	
Other B	asin Planning Priorities		•	
0-1	Evaluate methods for incorporating rapidly changing watershed information into the Basin Plan	L	0.3	0.3
0-2	Make Basin Plan accessible on Regional website	н	0.25	0.25
O-3	Update maps, reach boundaries, and estuary boundaries, and revise beneficial uses accordingly	н	1.0	1.0
O-4	Develop web-based interactive maps allowing users to click on a waterbody and see beneficial uses and relevant water quality objectives, as well as any impairments and links to water quality data	L	1.0	1.5-2.0
O-5	Develop a policy balancing strong support for cooperative watershed efforts with the need to ensure timely enforcement of water quality standards	н	0.25	0.5
	Total Estimated PYs for Other Basin Planning Priorities		2.8	
· ·	Total Estimated PYs for All Items		43.45	

Notes:

* Would require contract also

ⁱ If the regulatory alternatives referred to in BU-6 prove infeasible as determined by the Regional Board, the staff will be directed to re-evaluate the Potential MUN designation resulting from the State Board "Sources of Drinking Water Policy."