


Sources: Plan Area, ICF 2012; Area of Additional Analysis, ICF 2012; KOP, ICF 2013; Alignment, HDR 2011; Constructability (Rev 10), DHCCP DWR 2012; Constructability (Rev 3b), DHCCP DWR 2012; Constructability (Rev 2b), DHCCP DWR 2013

Figure 17-1 Key Observation Points and Proposed Photosimulation Locations

KOP 1. View from SR 160 looking southwest toward proposed Intake 1 East (Alternatives 1A, 1B, 2A, 2B, 3, 5, 6A, and 6B).



January 2012.



July 2013.

KOP 3. View from CH E9 looking southwest toward proposed Intake 1 East (Alternatives 1A, 1B, 2A, 2B, 3, 5, 6A, and 6B).



January 2012.



July 2013.

KOP 4. View from SR 160 looking east toward proposed Intake 1 East (Alternatives 1A, 1B, 2A, 2B, 3, 5, 6A, and 6B).



January 2012.



July 2013.

KOP 12. View from CH E9 at Clarksburg, near Clarksburg Marina, looking southeast toward proposed Intake 2 West (Alternatives 1C, 2C, and 6C).



January 2012.



KOP 16. View from CH E9 looking southwest down CR 141 toward proposed Intake 2 West, canal, and the spoil/borrow site (Alternatives 1C, 2C, and 6C).



January 2012.



July 2013.

KOP 18. View from SR 160 looking north toward proposed Intake 2 East (Alternatives 1A, 1B, 2A, 2B, 3, 4, 6A, 6B, 7, and 8).



January 2012.



July 2013.

KOP 19. View from CH E9 looking west toward the proposed spoil/borrow site (Alternatives 1C, 2C, and 6C).



January 2012.



KOP 20. View from SR 160 looking west toward the proposed spoil/borrow site (Alternatives 1C, 2C, and 6C).



January 2012.



July 2013.

KOP 26. View from Clarksburg Fishing Access off of CH E9 looking southeast toward proposed Intake 3 East (Alternatives 1A, 1B, 2A, 2B, 4, 6A, 6B, 7, and 8).




January 2012.



KOP 30. View from CH E9 looking south toward proposed Intake 3 West (Alternatives 1C, 2C, and 6C) and proposed Intake 4 East (Alternatives 1A, 1B, 2A, 2B, 6A, and 6B).



January 2012.



July 2013.

KOP 38. View from CH E9 looking east toward Hood and proposed Intake 4 East (Alternatives 1A, 1B, 2A, 2B, 6A, and 6B).



January 2012.



July 2013.

KOP 41. View from SR 160 looking north toward Hood and proposed Intake 4 East (Alternatives 1A, 1B, 2A, 2B, 6A, and 6B).



January 2012.



July 2013.

KOP 42. View from CH E9 looking west toward the proposed canal and the proposed concrete batch plant and fuel station (Alternatives 1C, 2C, and 6C).



January 2012.



July 2013.

KOP 49. View from CH E9 looking northeast at proposed Intake 4 West (Alternatives 1C, 2C, and 6C).



January 2012.



July 2013.

KOP 54. View from Lambert Road looking east toward the proposed intermediate forebay (Alternatives 1A, 2A, 3, 5, 6A, 7, and 8).



January 2012.



July 2013.

KOP 55. View from SR 160 looking northeast toward proposed Intake 5 East (Alternatives 1A, 1B, 2A, 2B, 4, 6A, 6B, 7, and 8).



January 2012.



July 2013.

KOP 56. View from CH E9 looking east at proposed Intake 5 West (Alternatives 1C, 2C, and 6C).



January 2012.



July 2013.

KOP 62. View from SR 160 looking northeast toward proposed Intake 6 East (Alternatives 2A and 2B).



January 2012.



July 2013.

KOP 65. View from River Road looking northwest toward proposed Intake 6 East (Alternatives 2A and 2B).



January 2012.



KOP 68. View from River Road looking northwest toward proposed Intake 7 East (Alternatives 2A and 2B).



January 2012.



KOP 69. View from SR 160 looking southwest toward existing transmission lines common in the project area.



January 2012.



July 2013.

KOP 72. View from 5th Street in Hood looking northwest toward proposed Intake 3 East (Alternatives 1A, 1B, 2A, 2B, 4, 6A, 6B, 7, and 8).



January 2012.



July 2013.

KOP 73. View from 5th Street at Blair Street in Hood looking northeast toward the proposed canal (Alternatives 1B, 2B, and 6B).



January 2012.



July 2013.

KOP 74. View from Corky Lane in Hood looking north toward the proposed tunnel alignment or canal (Alternatives 1A, 1B, 2A, 2B, 3, 4, 5, 6A, 6B, 7, and 8).



January 2012.



July 2013.

KOP 76. View from SR 160 at Wilson Road looking east toward proposed Intake 6 East (Alternatives 2A and 2B).



January 2012.



July 2013.

KOP 84. View from Lambert Road looking east toward Snodgrass Slough and the proposed intermediate forebay (Alternatives 1A, 2A, 3, 5, 6A, 7, and 8), spoil/borrow area and canal (Alternatives 1B, 2B, and 6B), and ventilation shaft site (Alternative 4).



January 2012.



July 2013.

KOP 86. View from Lambert Road looking north toward the proposed intermediate forebay (Alternatives 1A, 2A, 3, 5, 6A, 7, and 8), spoil/borrow area and canal (Alternatives 1B, 2B, and 6B), and ventilation shaft site (Alternative 4).



January 2012.



July 2013.

KOP 86. View from Lambert Road looking northeast toward the proposed intermediate forebay (Alternatives 1A, 2A, 3, 5, 6A, 7, and 8), spoil/borrow area and canal (Alternatives 1B, 2B, and 6B), and ventilation shaft site (Alternative 4).



January 2012.



July 2013.

KOP 89. View from Herzog Road at Russell Road looking southwest toward proposed Intake 6 East (Alternatives 2A and 2B).



January 2012.



July 2013.

KOP 98. View from SR 12 looking northwest toward the proposed shaft site (Alternatives 1A, 2A, 3, 5, 6A, 7 and 8).



January 2012.



July 2013.

KOP 98. View from SR 12 looking south toward the proposed tunnel alignment (Alternatives 1A, 2A, 3, 5, 6A, 7, and 8) and shaft site and RTM area (Alternative 4).




January 2012.



July 2013.

KOP 101. View from Byron Hot Springs Road at Byron Highway looking northeast toward the existing Clifton Court Forebay and the proposed Byron Tract Forebay and the proposed spoil/borrow site (Alternatives 1C, 2C, and 6C) and RTM area (Alternative 4).



January 2012.



KOP 103. View from Byron Highway looking north toward the proposed Byron Tract Forebay (Alternatives 1A, 1B, 2A, 2B, 3, 5, 6A, 6B, 7, and 8), expanded Clifton Court Forebay (Alternative 4), and canal (Alternatives 1C, 2C, and 6C).



January 2012.



July 2013.

KOP 106. View from Mountain House Road at Byron Highway looking northeast toward the proposed concrete batch plant and fuel station (Alternatives 1A, 2A, 3, 5, 6A, 6B, 7, and 8).



January 2012.



July 2013.

KOP 107. View from Herdlyn Road at Lindemann Road looking north toward the proposed Byron Tract Forebay (Alternatives 1A, 1B, 2A, 2B, 3, 5, 6A, 6B, 7, and 8) and expanded Clifton Court Forebay (Alternative 4).



January 2012.



July 2013.

KOP 115. View from Twin Cities Road looking southwest toward the proposed canal and bridge (Alternatives 1B, 2B, and 6B) and RTM area (Alternative 4).



January 2012.



July 2013.

KOP 119. View from Blossom Road at Barber Road looking northwest toward the proposed canal, bridge, and the spoil/borrow site (Alternatives 1B, 2B, and 6B).



January 2012.



July 2013.

KOP 120. View from West Walnut Grove Road looking east toward the proposed canal and bridge (Alternatives 1B, 2B, and 6B).



January 2012.



July 2013.

KOP 124. View from Blossom Road at West Peltier Road looking east toward the proposed canal and bridge (Alternatives 1B, 2B, and 6B).



January 2012.



July 2013.

KOP 136. View from North Rio Blanco Road, near Paradise Point Marina, looking west toward the proposed canal (Alternatives 1B, 2B, and 6B).



January 2012.



July 2013.

KOP 140. View from Windmill Cove Road, near Windmill Cove Marina, looking northwest toward the proposed spoil/borrow site and canal (Alternatives 1B, 2B, and 6B).



January 2012.



July 2013.

KOP 141. View from West Mcdonald Road looking east toward the proposed canal and bridge (Alternatives 1B, 2B, and 6B).



January 2012.



KOP 152. View from South Tracy Boulevard looking north toward the proposed canal, bridge, and spoil/borrow site (Alternatives 1B, 2B, and 6B).



January 2012.



July 2013.

KOP 154. View from Clifton Court Road looking northwest toward the canal and bridge (Alternatives 1B, 2B, and 6B).



January 2012.



July 2013.

KOP 158. View from CH E19 looking southwest toward the proposed tunnel (Alternatives 1C, 2C, and 6C).



January 2012.



July 2013.

KOP 162. View from South Netherlands Road looking southwest toward the proposed canal, bridge, and spoil/borrow site (Alternatives 1C, 2C, and 6C).



January 2012.



July 2013.

KOP 165. View from SR 84 at North Courtland Road looking north toward the proposed canal, bridge, and spoil/borrow site (Alternatives 1C, 2C, and 6C).



January 2012.



July 2013.

KOP 168. View from CR 158 at SR 84 looking west toward the proposed canal, bridge, and spoil/borrow site (Alternatives 1C, 2C, and 6C).



January 2012.



July 2013.

KOP 173. View from SR 84 looking southwest toward the proposed canal and spoil/borrow site (Alternatives 1C, 2C, and 6C).



January 2012.



July 2013.

KOP 174. View from Holland Road looking northwest toward the proposed canal and spoil/borrow site (Alternatives 1C, 2C, and 6C).



January 2012.



July 2013.

KOP 176. View from SR 84 looking southeast toward the proposed canal and spoil/borrow site (Alternatives 1C, 2C, and 6C).



January 2012.



July 2013.

KOP 177. View from SR 84 at SR 220 looking east toward the proposed canal and bridge (Alternatives 1C, 2C, and 6C).



January 2012.



July 2013.

KOP 179. View from SR 220 looking west toward the proposed canal and bridge (Alternatives 1C, 2C, and 6C).



January 2012.



July 2013.

KOP 180. View from SR 84 looking east toward the proposed canal, spoil/borrow site, pumping plant, shaft site, and concrete batch plant and fuel station (Alternatives 1C, 2C, and 6C).



January 2012.



July 2013.

KOP 181. View from SR 12 looking north toward the proposed shaft site (Alternatives 1C, 2C, and 6C).



January 2012.



July 2013.

KOP 183. View from East Cypress Road at Bethel Island Road looking south toward the proposed canal (Alternatives 1C, 2C, and 6C).



January 2012.



July 2013.

KOP 184. View from Delta Road at Byron Highway looking east toward the proposed canal, bridge, and spoil/borrow site (Alternatives 1C, 2C, and 6C).



January 2012.



KOP 189. View from Balfour Road looking east toward the proposed canal, bridge, and spoil/borrow site (Alternatives 1C, 2C, and 6C).



January 2012.



July 2013.

KOP 192. View from Point of Timber Road at Bixler Road looking west toward the proposed canal, bridge, and spoil/borrow site (Alternatives 1C, 2C, and 6C).



January 2012.



July 2013.

KOP 197. View from SR 4, near Discovery Bay Boulevard, looking southwest toward the proposed canal and Byron Tract Forebay (Alternatives 1C, 2C, and 6C) and RTM area (Alternative 4).



January 2012.



July 2013.

KOP 198. View from Bixler Road looking north toward the proposed canal, bridge, and spoil/borrow site (Alternatives 1C, 2C, and 6C).



January 2012.



July 2013.

KOP 208. View in Locke looking south down Main Street (Alternative 9).



January 2012.



July 2013.

KOP 209. View from River Road at Locke looking south toward the proposed fish screen (Alternative 9).



January 2012.



July 2013.

KOP 212. View from SR 160 looking southeast toward Boathouse Marina at Locke and the proposed fish screen (Alternative 9).



January 2012.



KOP 217. View from SR 160 looking north toward Delta Cross Channel and the proposed fish screen (Alternative 9).



January 2012.



July 2013.

KOP 221. View from River Road at Walnut Grove looking north toward the proposed fish screen (Alternative 9).



January 2012.



July 2013.

KOP 222. View from SR 160 at Grand Island Estates looking northeast toward the proposed fish screen near Walnut Grove (Alternative 9).



January 2012.



July 2013.

KOP 228. View from River Road at Walnut Grove Bridge looking south toward the proposed fish screen (Alternative 9).



January 2012.



KOP 235. View from SR 160 looking northeast toward the proposed fish screen (Alternative 9).



January 2012.



July 2013.

KOP 236. View from Isleton Road along Georgiana Slough looking north toward the proposed fish screen (Alternative 9).



January 2012.



July 2013.

KOP 241. View from West Twitchell Island Road at Twitchell Island Ferry Road looking south toward the proposed shaft site (Alternatives 1C, 2C, and 6C).



January 2012.



July 2013.

KOP 254. View from Bacon Island Road looking north toward Bullfrog Landing Marina and proposed dredging areas on the Middle River (Alternative 9).



January 2012.



July 2013.

KOP 255. View from Bacon Island Road looking west toward the proposed operable barrier on Old River at Middle River (Alternative 9).



January 2012.



July 2013.

No January 2012 photo available.

January 2012.



July 2013.





Figure 17-76a
Existing and Simulated Views of Intake 3 East from SR 160 in January 2012
(Alternatives 1A, 1B, 2A, 2B, 6A, 6B, 7, and 8)





Figure 17-76b Existing and Simulated Views of Intake 3 East from SR 160 in July 2013 (Alternatives 1A, 1B, 2A, 2B, 6A, 6B, 7, and 8)





Figure 77
Existing and Simulated Views of Intake 2 West from SR 160
(Alternatives 1C, 2C, and 6C)





Figure 17-78
Existing and Simulated Views of Intake 4 East from SR 160
(Alternatives 1A, 1B, 2A, 2B, 6A, and 6B)





Figure 17-79
Existing and Simulated Views of Intermediate Forebay from SR 160
(Alternatives 1A, 2A, 3, 5, 6A, 7, and 8)







Figure 17-80 Existing and Simulated Views of Launch/Retrieval Shaft Site near Isleton Road (Alternatives 1A, 2A, 3, 5, 6A, 7, and 8)





Figure 17-81
Existing and Simulated Views of the East Canal from I-5 at Lambert Road
(Alternatives 1B, 2B, and 6B)





Figure 17-82
Existing and Simulated Views of the East Canal from SR 12
(Alternatives 1B, 2B, and 6B)






Figure 17-83
Existing and Simulated Views of the East Canal from SR 4
(Alternatives 1B, 2B, and 6B)





Figure 17-84
Existing and Simulated Views of the West Canal from SR 4
(Alternatives 1C, 2C, and 6C)





Figure 17-85
Existing and Simulated Views of Intake 2 East from South River Road
(Alternative 4)





Figure 17-86a Existing and Simulated Views of Intake 3 East from SR 160 in January 2012 (Alternative 4)





Figure 17-86b Existing and Simulated Views of Intake 3 East from SR 160 in July 2013 (Alternative 4)





Figure 17-87
Existing and Simulated Views of Intermediate Forebay from Twin Cities Road
(Alternative 4)






Figure 17-88
Existing and Simulated Views of the Delta Cross Canal Intake at Walnut Grove
(Alternative 9)





Figure 17-89
Existing and Simulated Views of the Operable Barrier Site on Threemile Slough at Brannan Island State Recreation Area (Alternative 9)






Figure 17-90 Existing and Simulated Views of the Channel Modification at Hammer Island (Alternative 9)