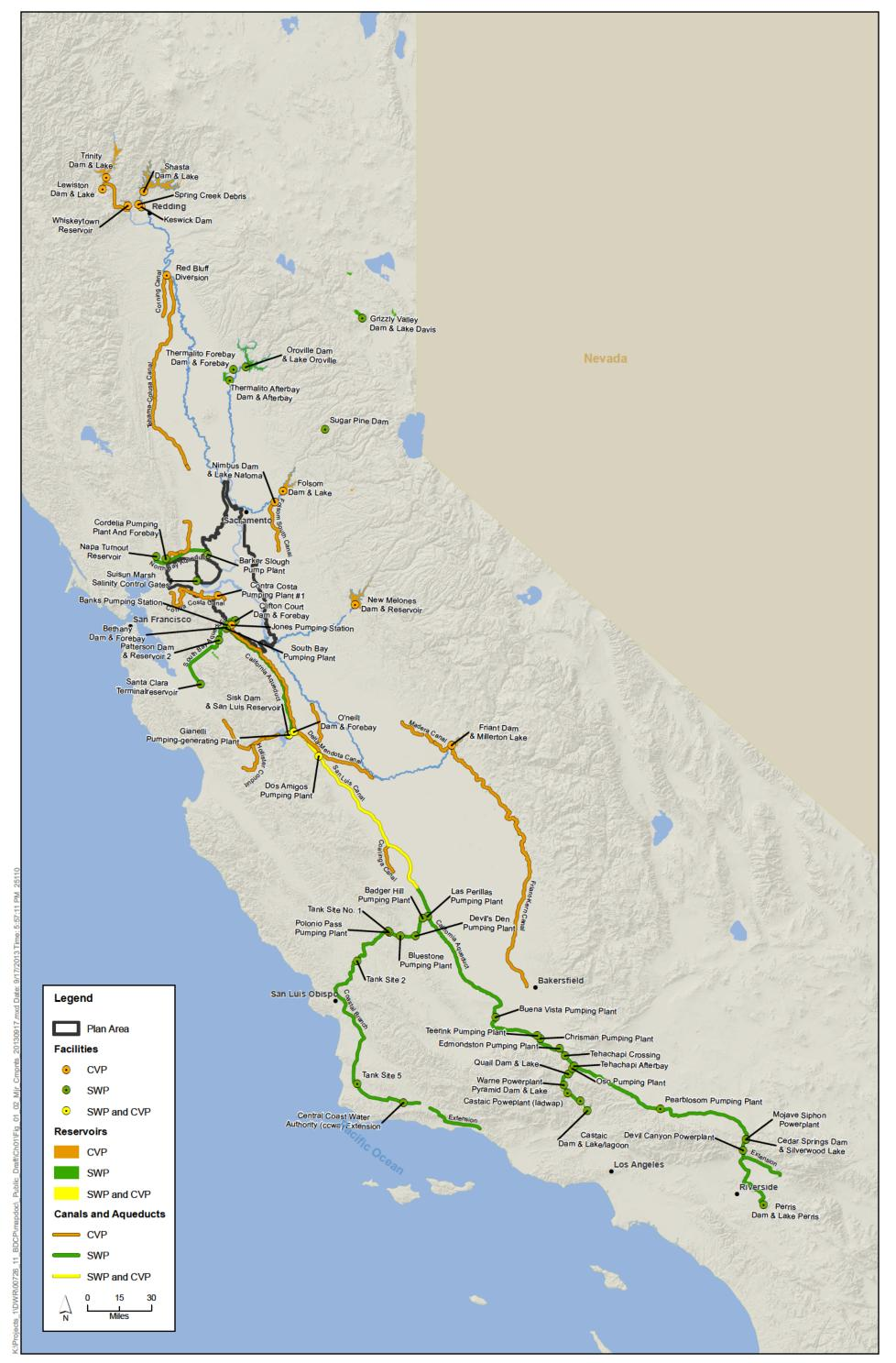
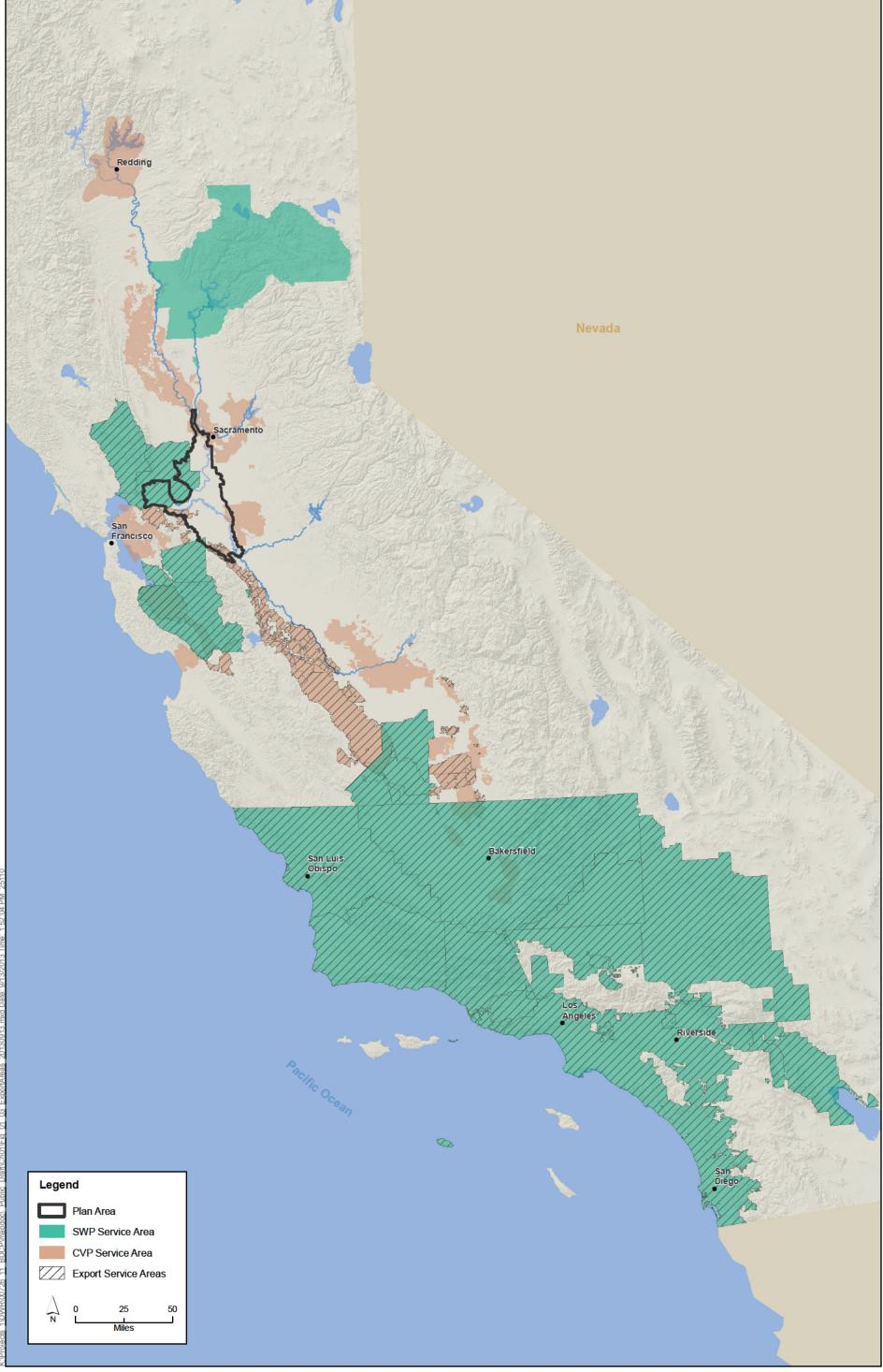


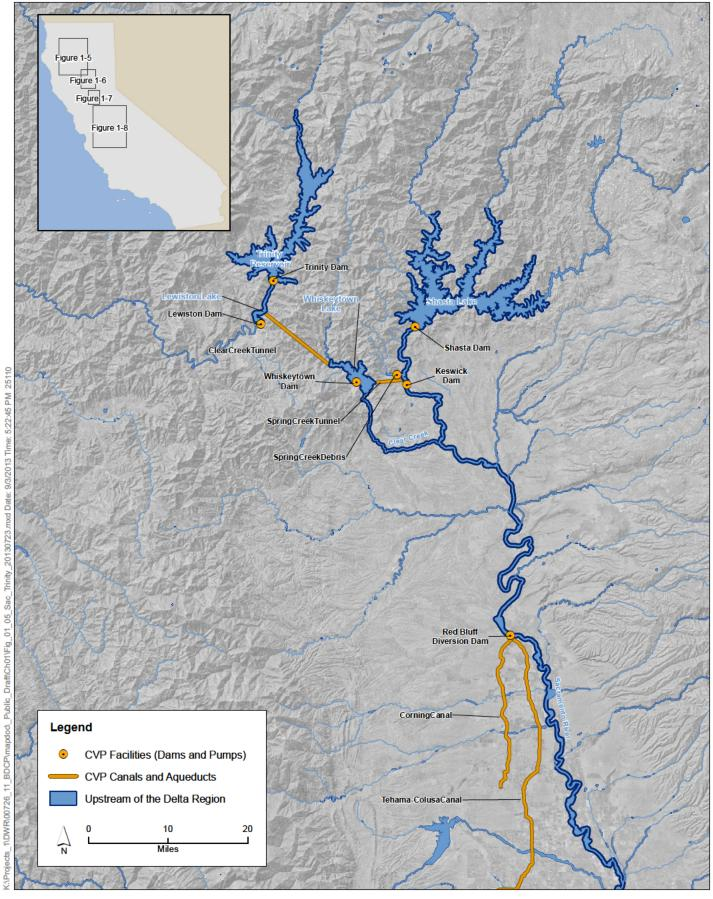
Sources: Plan Area, ICF 2012; Delta Boundary, DWR 2002; Islands, DWR 2004;

Figure 1-1 The Sacramento–San Joaquin Delta



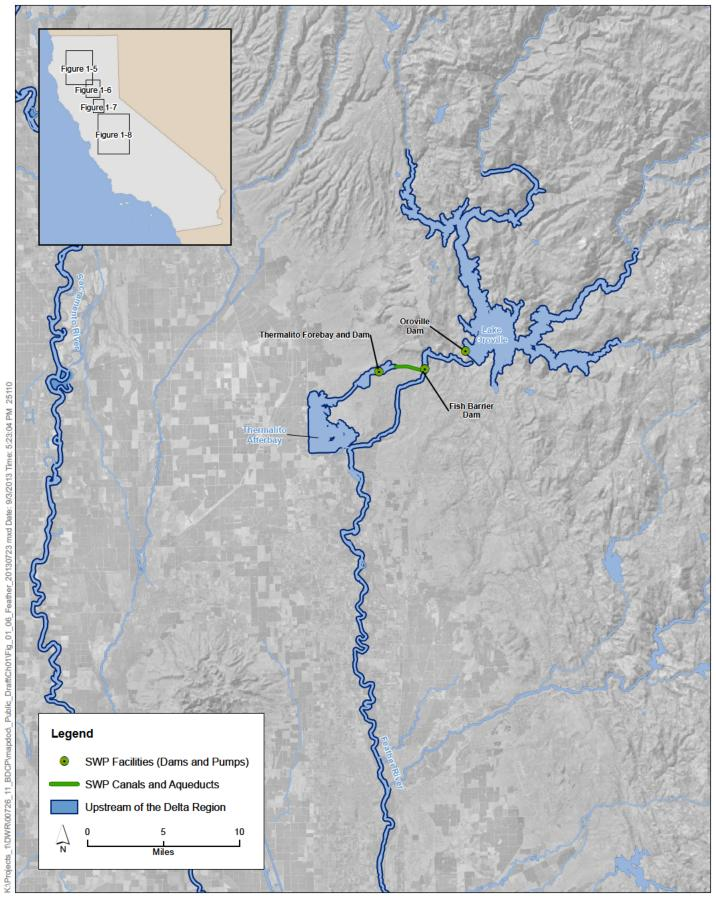






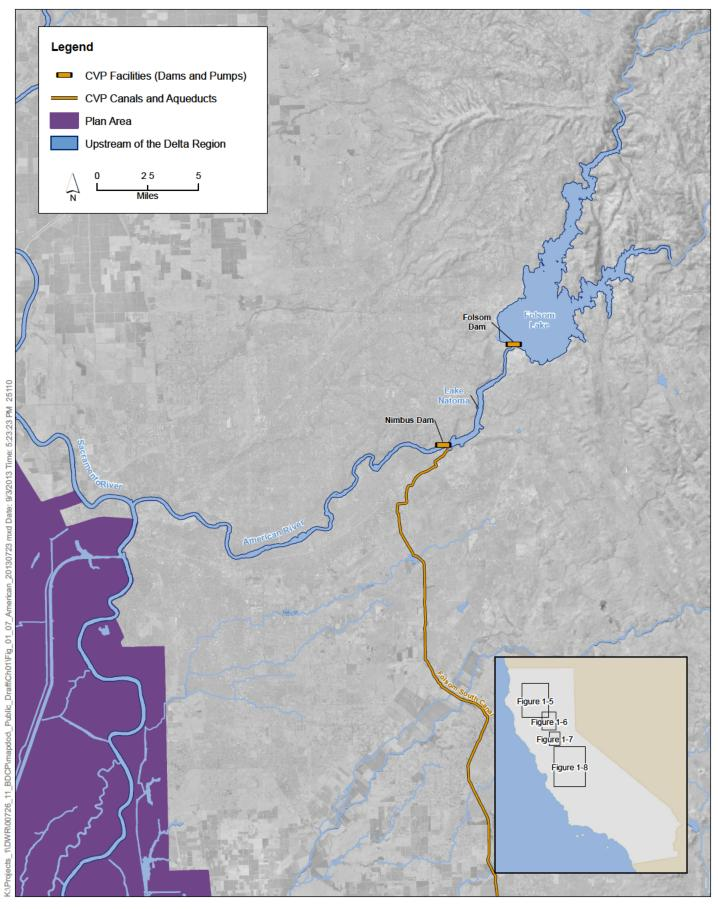
Sources: Facilities, Hydrology, DWR 2011. Canals and Aqueducts, Hydrology, DWR 2011. Upstream of the Delta Region,
Hydrology DWR 2011.

Upstream of the Delta Region—
Sacramento River and Trinity System (CVP Facilities)



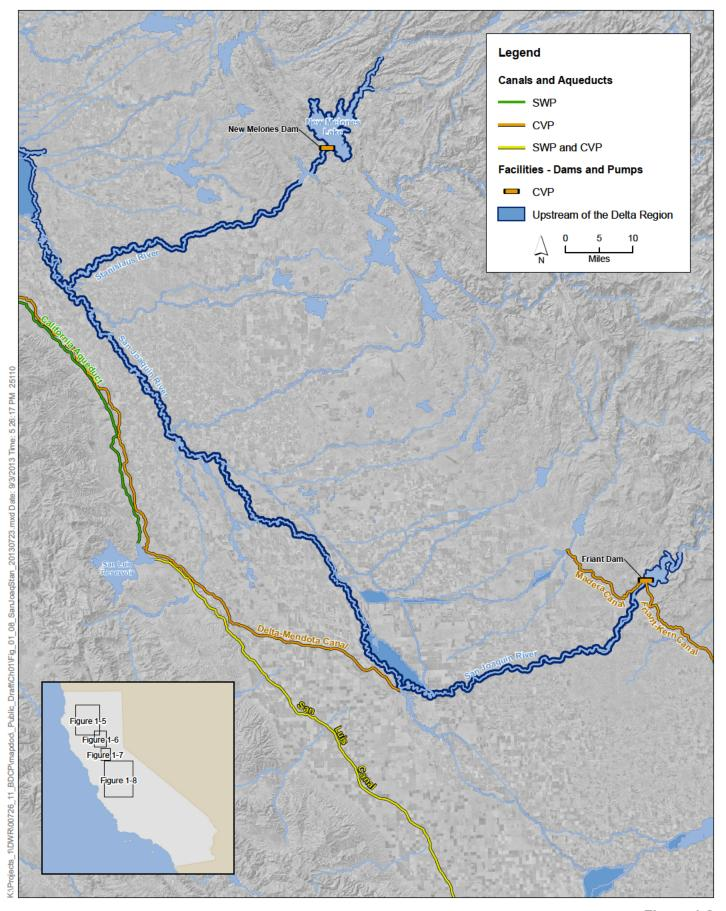
Sources: Facilities, Hydrology, DWR 2011 Upstream of the Delta Region, Hydrology, DWR 2011

Figure 1-6
Upstream of the Delta Region—
Feather River System (SWP Facilities)



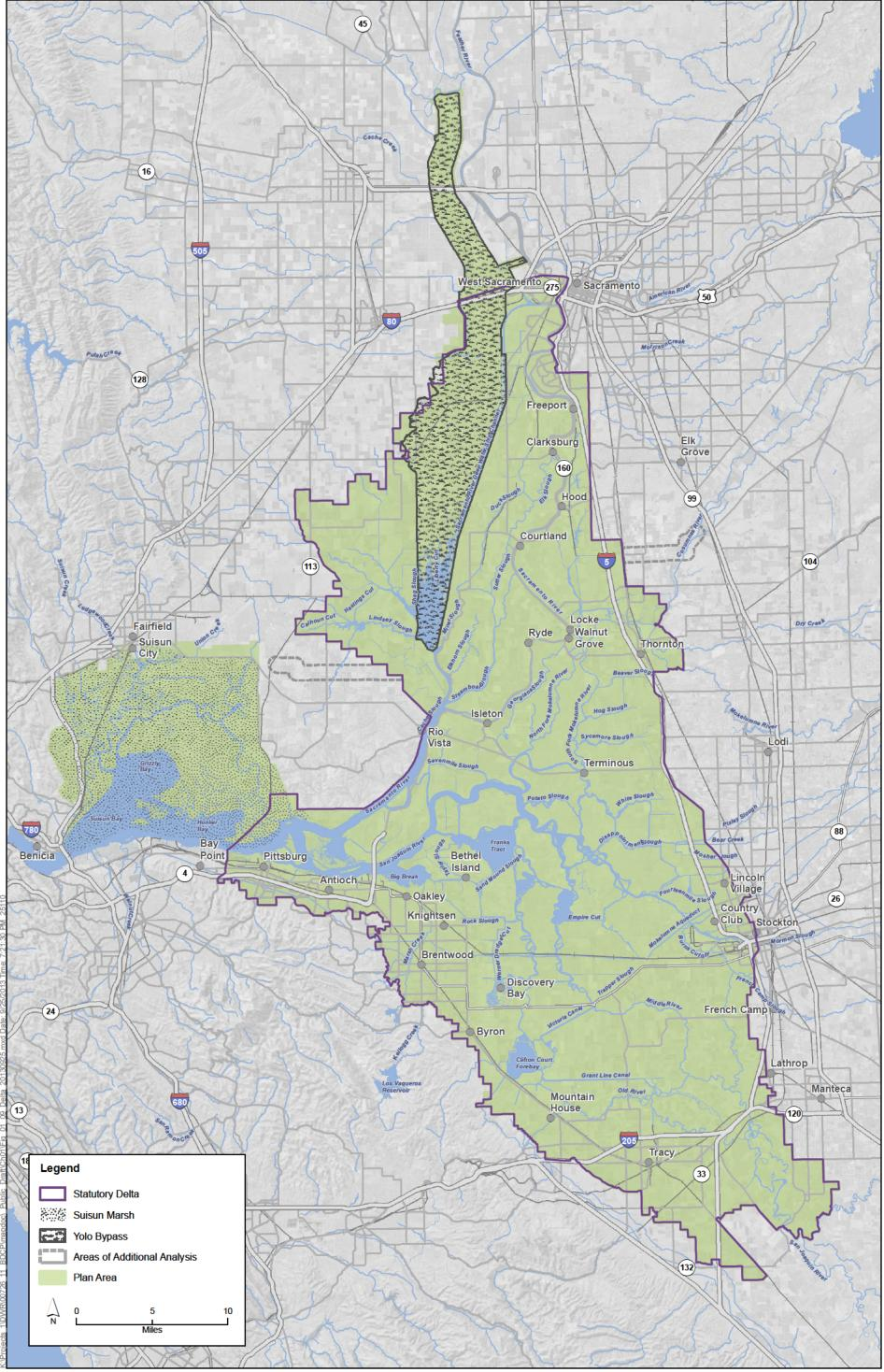
Sources:Statutory Delta Boundary, Administrative, DWR 2011. Facilities, Hydrology, DWR 2011. Canals and Aqueducts, Hydrology, DWR 2011. Upstream of the Delta Region, Hydrology DWR 2011.

Figure 1-7
Upstream of the Delta Region—
American River System (CVP Facilities)



Sources: Statutory Delta Boundary, Administrative, DWR 2011. Facilities, Hydrology, DWR 2011. Canals and Aqueducts, Hydrology, DWR 2011. Upstream of the Delta Region, Hydrology DWR 2011.

py, DWR 2011. Canals and Aqueducts, Figure 1-8
Upstream of the Delta Region—
San Joaquin and Stanislaus River System (CVP Facilities)



Sources: Plan Area, ICF 2012, Statutory Delta Boundary, DWR 2001; Suisun Marsh, BCDC 2011; Yolo Bypass, SAIC 2008