| Page  | 1 | of | 2 |
|-------|---|----|---|
| . ugc |   |    |   |

#### **Proposed Cease and Desist Order Hearing**

| Check one of the following: | Gallo Vineyards, Inc.  X Mark and Valla Dunkel |
|-----------------------------|--|
|                             | Mussi et al.                                   |
|                             | Yong Pak and Sun Young                         |

#### scheduled to commence May 5, 2010

#### **Exhibit Identification Index**

Modesto Irrigation District, State Water Contractors,

PARTICIPANT: and San Luis & Delta-Mendota Water Authority

| Exhibit<br>Identification<br>Number | Exhibit Description             | Stat       | tus of Evide | ence                  |
|-------------------------------------|---------------------------------|------------|--------------|-----------------------|
|                                     |                                 | Introduced | Accepted     | By Official<br>Notice |
| MSS 1                               | Testimony of Stephen R. Wee     |            |              |                       |
| MSS 1A                              | Wee Statement of Qualifications |            |              | ¥                     |
| MSS 1B                              | Chain of Title Summary          |            |              |                       |
| MSS 1C                              | Map #162-090-01-C               |            |              |                       |
| MSS 1D                              | Map #162-090-01-E               |            |              |                       |
| MSS 1E                              | Map #162-090-01-F               |            |              |                       |
| MSS 1F                              | June 8, 1891, Deed              |            |              |                       |
| MSS 1G                              | Map #162-090-01-G               |            |              |                       |
| MSS 1H                              | December 14, 1909, Deed         |            |              |                       |
| MSS 1I                              | Map #162-090-01-H               |            |              |                       |
| MSS 1J                              | Map #162-090-01-I               |            |              |                       |
| MSS 1K                              | September 29, 1911, Agreement   |            |              |                       |
| MSS 1L                              | September 29, 1911, Agreement   |            |              |                       |
| MSS 2A                              | Sequencing Map 1                |            |              |                       |
| MSS 2B                              | Sequencing Map 2                |            |              |                       |
| MSS 2C                              | Sequencing Map 3                |            |              |                       |
| MSS 2D                              | Sequencing Map 4                |            |              |                       |

| Page | 2 | of    | 2 |
|------|---|-------|---|
| 9-   |   | · · · |   |

### **Proposed Cease and Desist Order Hearing**

| Check one of the following: | Gallo Vineyards, Inc.  X Mark and Valla Dunke l |
|-----------------------------|---|
|                             | Mussi et al.                                    |
|                             | Yong Pak and Sun Young                          |

#### scheduled to commence May 5, 2010

#### **Exhibit Identification Index**

Modesto Irrigation District, State Water Contractors,

PARTICIPANT: and San Luis & Delta-Mendota Water Authority

| Exhibit<br>Identification<br>Number | Exhibit Description                   | Stat       | tus of Evide | ence                  |
|-------------------------------------|---------------------------------------|------------|--------------|-----------------------|
|                                     | ·                                     | Introduced | Accepted     | By Official<br>Notice |
| MSS 2E                              | Sequencing Map 5                      |            |              |                       |
| MSS 2F                              | Sequencing Map 6                      |            |              |                       |
| MSS 3                               | Testimony of Philip Johnson           |            |              |                       |
| MSS 3A                              | Johnson Statement of Qualifications   |            |              |                       |
| MSS 3B                              | August 1937 aerial photograph         |            |              |                       |
| MSS 3C                              | May 1940 aerial photograph            |            |              |                       |
| MSS 3D                              | July 1957 aerial photograph           |            |              |                       |
| MSS 3E                              | June 1963 aerial photograph           |            |              |                       |
| MSS 3F                              | August 1963 aerial photograph         |            |              |                       |
| MSS 3G                              | May 1968 aerial photograph            |            |              |                       |
| MSS 3H                              | June 1985 aerial photograph           |            |              |                       |
| MSS 3I                              | June 1987 aerial photograph           |            |              |                       |
| MSS 3J                              | March 1993 aerial photograph          |            |              |                       |
| MSS 3K                              | September 2000 aerial photograph      |            |              |                       |
| MSS 4                               | Testimony of David A. Goldhamer, Ph.D |            |              |                       |
| MSS 4A                              | Goldhamer Statement of Qualifications |            |              |                       |
| MSS 4B                              | Consumptive Use Chart                 |            |              |                       |

#### PROOF OF SERVICE

2

1

3

4

5

6 7

8

9

10

11

12

13

14 15

16

17

18

19

20 21

22

23

25 26

27

I Gilberto J. Castro declare as follows:

I am over 18 years of age and not a party to the within action; my business address is 400 Capitol Mall, Suite 1800, Sacramento, California, I am employed in Sacramento County, California.

On April 1, 2010, I served a copy of the following documents:

EXHIBIT IDENTIFICATION INDEX AND EXHIBITS FOR HEARING REGARDING ADOPTION OF DRAFT CEASE AND DESIST ORDER AGAINST: MARK AND VALLA DUNKEL (MIDDLE RIVER) - SAN JOAQUIN **COUNTY - SCHEDULED TO COMMENCE ON MAY 5, 2010** 

On the following interested parties in the above-referenced case number to the following:

#### SEE ATTACHED SERVICE LIST

[X] BY MAIL

By following ordinary business practice, placing a true copy thereof enclosed in a sealed envelope, for collection and mailing with the United States Postal Service where it would be deposited for first class delivery, postage fully prepaid, in the United States Postal Service that same day in the ordinary course of business.

I certify under penalty of perjury under the laws of the State of California that the foregoing is true and correct and that this declaration was executed on April 1, 2010, at Sacramento, California.

Gilberto J. Castro

DIEPENBROCK

- 1 -

| 1   | Serv   | ice List   |
|---|--|--|
| MARK AND VALLA c/o John Herrick, E 4255 Pacific Avenu Stockton, CA 9520 jherrlaw@aol.com  c/o Dean Ruiz, Esq Harris, Perisho & R 3439 Brookside Ro Stockton, CA 9521 dean@hpllp.com   | sq.<br>ie, Suite 2<br>7<br>i.<br>iuiz<br>ad, Suite 210 | DIVISION OF WATER RIGHTS PROSECUTION TEAM c/o David Rose State Water Resources Control Board 1001 I Street Sacramento, CA 95814 DRose@waterboards.ca.gov   |
| 9 CENTRAL DELTA c/o Dean Ruiz, Esq Harris, Perisho & R 3439 Brookside Ro Stockton, CA 9521 dean@hpllp.com   | luiz<br>ad, Suite 210                                  | SOUTH DELTA WATER AGENCY c/o John Herrick Attorney at Law 4255 Pacific Avenue, Suite 2 Stockton, CA 95207 jherrlaw@aol.com c/o Dean Ruiz, Esq. Harris, Perisho & Ruiz 3439 Brookside Road, Suite 210 Stockton, CA 95219 dean@hpllp.com |
| SAN JOAQUIN CO  | llick<br>slee<br>1-3020<br>com                         | STATE WATER CONTRACTORS c/o Stanley C. Powell Kronick, Moskovitz, Tiedemann & Girard 400 Capitol Mall, 27th Floor Sacramento, CA 95814 spowell@kmtg.com  |
| MODESTO IRRIGA<br>c/o Tim 0'Laughlin<br>Ken Petruzzelli<br>O'Laughlin & Paris<br>117 Meyers St., Su<br>P.O. Box 9259<br>Chico, CA 95927-9<br>towater@olaughling<br>kpetruzzelli@olaug | LLP<br>ite 110<br>259<br>paris.com                     | SAN JOAQUIN FARM BUREAU<br>c/o Bruce Blodgett<br>3290 North Ad Art Road<br>Stockton, CA 95215-2296<br>director@sjfb.org  |
| 8   |  |  |
|   |  |  |

DIEPENBROCH HARRISON

| 1<br>2    | CALIFORNIA DEPARTMENT OF WATER RESOURCES            |
|-----------|---|
| 3         | c/o Erick Soderlund<br>1416 Ninth Street, Room 1118 |
| 4         | Sacramento, CA 95814 esoderlu@water.ca.gov          |
| 5         |   |
| 6         |   |
| 7         | et et   |
| 8         | ·   |
| 9         |   |
| 10        |   |
| 11        |   |
| 12        |   |
| 13        |   |
| 14        |   |
| 15        |   |
| 16        |   |
| 17        |   |
| 18        |   |
| 19        |   |
| 20        |   |
| 21        |   |
| 22        |   |
| 23        |   |
| 24        |   |
| 25        |   |
| 26        |   |
| 27        |   |
| 28<br>DCK |   |
| N I       |   |

Proof of Service

DIEPENBROCK HARRISON

## MSS Exhibit 1

| 1        | Timothy O'Laughlin, State Bar No. 116807<br>Kenneth Petruzzelli, State Bar No. 227192                  |
|----------|--|
| 2        | O'LAUGHLIN & PARIS LLP<br>P.O. Box 9259  |
| 3        | Chico, California 95927 Telephone: (530) 899-9755  |
| 4        | Facsimile: (530) 899-1367  |
| 5        | Attorneys for MODESTO IRRIGATION DISTRICT  |
| 6        | Clifford W. Schulz, State Bar No. 039381<br>Stanley C. Powell, State Bar No. 254057                    |
| 7        | KRONICK, MOSKOVITZ, TIEDEMANN & GIRARD A Professional Corporation                                      |
| 8        | 400 Capitol Mall, 27th Floor<br>Sacramento, California 95814   |
| 9        | Telephone: (916) 321-4500<br>Facsimile: (916) 321-4555   |
| 10       | Attorneys for STATE WATER CONTRACTORS  |
| 11       | Jon D. Rubin, State Bar No. 196944   |
| 12<br>13 | Valerie C. Kincaid, State Bar No. 231815 DIEPENBROCK HARRISON A Professional Corporation               |
| 14       | 400 Capitol Mall, Suite 1800<br>Sacramento, CA 95814-4413  |
| 15       | Telephone: (916) 492-5000<br>Facsimile: (916) 446-4535   |
| 16       | Attorneys for SAN LUIS & DELTA-MENDOTA   |
| 17       | WATER AUTHORITY  |
| 18       | BEFORE THE CALIFORNIA  |
| 19       | STATE WATER RESOURCES CONTROL BOARD  |
| 20       |  |
| 21       | In the Matter of Draft Cease and Desist TESTIMONY OF STEPHEN R. WEE                                    |
| 22       | Order No. 2009-00XX-DWR Against Mark and Valla Dunkel  |
| 23       |  |
| 24       |  |
| 25       | My name is Stephen R. Wee and I am a principal with JRP Historical Consulting, LLC.                    |
| 26       | In this position, I have served as a consulting historian for major historical research investigations |
| 27       | covering a wide range of topics, including services as an expert historian in legal cases involving    |
| 28       | pre-1914 appropriative water rights, riparian water rights, historic inland navigation, and other      |
|          | -1-  |

environmental issues. My Statement of Qualifications is marked as MSS Exhibit 1A.

I, and other historians employed by JRP Historical Consulting, LLC working under my direct supervision, obtained the chain of title documents for San Joaquin County Assessor's Parcel Number (APN) 162-090-01 (Parcel) from the San Joaquin County Recorder's office in Stockton, the San Joaquin County Historical Society Museum in Micke Grove, Lodi, and the California State Lands Commission, in Sacramento. I reviewed each document for the chain of title and present a summary of each document in MSS Exhibit 1B. MSS Exhibit 1B includes information on: (1) instrument date; (2) date recorded; (3) grantor; (4) grantee; (5) document type; (6) document number; and (7) map number.

The documents for the chain of title for the Parcel indicate that on July 26, 1869, the State of California issued Certificate of Purchase No. 2864 to G. D. Roberts. *See* MSS Exhibit 1C. Certificate of Purchase No. 2864 issued pursuant to the "Swamp and Overflow Land Act of September 28, 1850" (9 Stats. 519). At the time the State of California issued Certificate of Purchase No. 2864, the Parcel was part of a larger tract that was contiguous to Burns Cutoff, the San Joaquin River, Whiskey Slough, and the Middle River. CP 2864 was transferred from Roberts to Tideland Reclamation Company in 1871 and from Tideland Reclamation Company to J.P. Whitney in 1875.

On November 24, 1876, the United States of America and California issued a patent to J. P. Whitney. That patent included approximately 40,213 acres, including all of the lands in Certificate of Purchase No. 2864 on Roberts Island, including the Parcel.

In 1877, the Parcel was transferred as part of a larger piece of land, containing 28,115 acres, to Morton C. Fisher ("1877 Tract"). *See* MSS Exhibit 1D. As a result of that transfer, the 1877 Tract remained contiguous to Burns Cutoff, the San Joaquin River, Whiskey Slough, and the Middle River.

On June 8, 1891, the Parcel was transferred as part of a larger piece of land to E. W. S. Woods ("1891 Tract"). See MSS Exhibit 1E. As a result of this transfer, the 1891 Tract remained contiguous to Middle River, but lost contiguity with Burns Cutoff and the San Joaquin River. The deed for the transfer of the 1891 Tract contains no language that preserved riparian

water rights to Burns Cutoff or the San Joaquin River. MSS Exhibit 1F. The deed for the transfer of the 1891 Tract states the transfer is made "together with all and singular the tenements, hereditaments and appurtenances thereunto belonging or in anywise appertaining, and the reversion and reversions, remainder and remainders, rents, issues and profits thereof."

On December 14, 1909, E.W.S. Woods transferred the Parcel as part of a larger piece of land to Jessie L. Wilhoit and Mary L. Douglass ("1909 Tract"). As a result of that transfer, the 1909 Tract lost contiguity with Middle River. MSS Exhibit 1G. The deed for the transfer of the 1909 Tract contains no language that preserved riparian water rights. MSS Exhibit 1H.

On November 29, 1911, the Parcel was transferred to W. B. and M. F. Walters, as part of a larger parcel. See MSS Exhibit 11.

The Parcel's current boundaries resulted from a transaction dated November 9, 1951. See MSS Exhibit 1J. From 1951 to 1991, the Parcel changed ownership multiple times. According to records of the San Joaquin County Recorder, Mark and Valla Dunkel are the current owners of the Parcel.

The changes reflected in the chain of title, described above, are depicted graphically in MSS Exhibits 2A-F.

I, and other historians employed by JRP Historical Consulting, LLC working under my direct supervision, reviewed files of the San Joaquin County Recorder's office in Stockton, the San Joaquin County Historical Society Museum in Micke Grove, Lodi, and the California State Lands Commission, in Sacramento, to determine if there was any evidence of water use on the Parcel prior to 1914. We found no notices of appropriation for water diversion and use filed pursuant to the 1872 Civil Code for the Parcel. In 1911, two agreements were executed between Wilhoit and Douglass and the Woods Irrigation Company. MSS Exhibits 1K and 1L.

27

28

### MSS Exhibit 1A

#### STEPHEN R. WEE

PRESIDENT, JRP HISTORICAL CONSULTING LLC

#### **EDUCATION**

M.A., History (United States), University of California, Davis

Emphasis on Environmental History, California and the American West

B.A., History, University of Washington, Seattle

Graduated *Magna Cum Laude*Emphasis on United States History

#### **BUSINESS AND PROFESSIONAL CREDENTIALS**

President, JRP Historical Consulting, LLC, 2006-present

Founding Partner and Principal, JRP Historical Consulting, 1981 - 2006

Superior Accomplishment Award in Recognition of Exceptional Performance, Director, California Department of Transportation, June 2002.

Information Center Procedural Advisory Committee, Standing Committee of the California Historic Resources Commission, 1999-2002

Political Action Committee/CHA Editorial Board (1986-1994), Board of Directors/ Executive Board (1997-1999), California Council for the Promotion of History

Commissioner, City of Davis Historical Resources Management Commission, 1990-1993

Historic Resources Subcommittee, California Heritage Resource Data Management Advisory Committee, California Office of Historic Preservation, 1987

Registered Professional Historian, California Council for the Promotion of History, 1985-present

Founding Partner, California-Pacific Research Associates, 1978-1980

Interagency Research Coordinator (Historical Studies), California State Lands Commission / Land Law Division, California Department of Justice, Office of the Attorney General, Sacramento, 1976-77

#### **EXPERT WITNESS TESTIMONY AND REPORTS**

Robert M. Harding, Plaintiff v. City of Elsinore; Santa Ana Watershed Project Authority, Case No. RIC 445294, Superior Court, State of California, County of Riverside, Western Division. Expert Historian deposition on behalf of defendants regarding history of public roads and trails and their dedication for public uses in Elsinore township and the townsite of Lake Elsinore, 1840s-1920s (October 21, 2009).

In Re the General Adjudication of Rights to the Use of Water from the Snake River Drainage Basin Water System, State of Idaho v. United States; State of Idaho; and all unknown claimants to the use of water from the Snake River Drainage Basin Water System, Subcase Nos. 63-30978 & 63-31973,

- District Court of the Fifth Judicial District of the State of Idaho, Twin Falls, ID. Submission of Expert Report regarding the U. S. Forest Service's Claims to groundwater on Idaho National Forests as a Federal Reserved Water Rights under the Organic Act of 1897, Boise: State of Idaho, Office of the Attorney General, 2008-present.
- Summary Report: Roberts Island and Union Island Riparian Water Rights Investigation, San Joaquin County, CA (June 2008), Appendix C to the San Joaquin River Group Authority, South Delta Hydrology and Water Rights, Report to the State Water Rights Control Board, Bay-Delta Strategic Workplan (2008).
- State Water Resources Control Board, Division of Water Rights, Lake Arrowhead Administrative Civil Liability Enforcement Hearing (CDO No. 262.31-18; ACL No. 262.5-40). Expert Report and Testimony before the SWRCB regarding pre-1914 consumptive water rights of the Lake Arrowhead Community Services District and Lake Arrowhead Country Club, November 8-9, 2005. Sacramento: Ellison, Schneider & Harris, LLP, Attorneys at Law, 2005.
- In Re the General Adjudication of Rights to the Use of Water from the Snake River Drainage Basin Water System, State of Idaho v. United States; State of Idaho; and all unknown claimants to the use of water from the Snake River Drainage Basin Water System, Case No. 39576, District Court of the Fifth Judicial District of the State of Idaho, Twin Falls, ID. Submission of Expert report and deposition testimony before US Attorney for Shoshone-Paiute Tribe related to Federal Reserved Water Right Claims for the Duck Valley Indian Reservation, Idaho and Nevada, based upon the purposes for the creation of the Duck Valley Indian Reservation. Boise: State of Idaho, Office of the Attorney General, 2004 2006.
- In the Matter of the Determination of the Relative Rights of the Waters the Klamath River a Tributary of the Pacific Ocean. Lead Case No. 003. Before the Hearing Office Panel for the State of Oregon Water Resources Department. Expert Report on behalf of Klamath Water Users Association and others regarding pre-1909 appropriative water rights claims for certain claimants under the U.S. Bureau of Reclamation's Klamath Irrigation Project, Upper Klamath River Basin, OR and CA. Sacramento: Somach, Simmons & Dunn, Sacramento, Attorneys at Law, 1997-2005.
- State Water Resources Control Board, Administrative Civil Liability Complaint Hearings Against Lloyd L. Phelps, Jr., Joey P. Ratto, Jr., and Ronald D. Conn and Ron Silva, et al. (Complaint Nos. 262.5-28 through 30; Water Right Order No. 2004-0004) regarding Riparian Water Right Claims on Roberts Island, San Joaquin County, CA. Testimony for South San Joaquin Water Users Association and O'Laughlin & Paris, Attorneys at Law, February 25, 2003.
- California Historic Resources Commission Hearing, Re. Coronado Belt Railroad Eligibility for Listing in the California Register of Historical Resources, Riverside Hearing, November 8, 2002. San Diego: Cities of San Diego, National City, Chula Vista and Imperial Beach, 2002. Provided an expert report and oral testimony before the Commission regarding the eligibility of the Coronado Belt Railroad for listing in the California Register of Historical Resources.
- Orradre v. Monterey County Water Resources Agency. Water Right Hearing State Water Resources Control Board: Application No. 30532 by Monterey County Water Resources Agency. Submission of declarations on behalf of the applicant relating to pre-1914 water claims for agricultural purposes in the Salinas Valley. Sacramento: Downey Brand Seymour & Rohwer, 2000 2001.

- In Re the General Adjudication of Rights to the Use of Water from the Snake River Drainage Basin Water System, State of Idaho v. United States; State of Idaho; and all unknown claimants to the use of water from the Snake River Drainage Basin Water System, Case No. 63-25243, District Court of the Fifth Judicial District of the State of Idaho, Twin Falls, ID. Submission of Expert Report and deposition testimony before US Attorneys for Department of Justice, Environmental and Natural Resources Division related to the U. S. Forest Service's Claims to Federal Reserved Water Rights under the Organic Act of 1897, Boise: State of Idaho, Office of the Attorney General, 1998.
- Putah Creek Water Cases. Solano Irrigation District v. The Names of All Appropriative Water Rights Holders in Upper Basin, et al., Solano Superior Court No. 108552 and Putah Creek Council v. Solano Irrigation District and Solano County Water Agency, Sacramento Superior Court No. 515766, 1996. Testimony for Solano Irrigation District and Solano County Water Agency.
- Nickel Enterprises v. State of California, Kern County Superior Court, 1993. Testimony for California Department of Justice, Office of the Attorney General. Historic navigation on the Kern River.

#### **LITIGATION RESEARCH SERVICES**

- Historical Water Use on the Coeur D'Alene Indian Reservation, Idaho. Northern Idaho Stream Adjudication: Coeur D'Alene Lake, Idaho. Boise: State of Idaho, Office of the Attorney General, 2010-present.
- History of Groundwater Development and Use in Antelope Valley to fulfill the changing military missions of Edwards Air Force Base, Kern, San Bernardino and Los Angeles Counties, CA. Historical research related to federal reserved water right claims for military purposes at Edwards AFB. Washington, D.C.: U. S. Department of Justice, 2008 to present.
- History of Fontana Union Water Company's Lytle Creek Diversion on the San Bernardino National Forest.

  Research and prepare a report documenting water diversion and intake facilities on Lytle Creek prior to the establishment of the national forest reserve in 1893. Prepared for Fontana Union Water Company, Cucamonga Valley Water District and San Gabriel Water District for submission to the Chief Counsel for Natural Resources, U. S. Department of Agriculture, 2009.
- Historical Research regarding history of public roads and trails and their dedication for public uses in Elsinore township and the townsite of Lake Elsinore, San Diego and Riverside Counties, CA, 1840s-1920s Riverside: Aklufi & Wysoki, Attorneys at Law, 2006-2009.
- Groundwater and Federal Reserved Water Rights Under the Organic Act of 1897. In Re the General Adjudication of Rights to the Use of Water from the Snake River Drainage Basin Water System, State of Idaho v. United States; State of Idaho; and all unknown claimants to the use of water from the Snake River Drainage Basin Water System. District Court of the Fifth Judicial District of the State of Idaho, Twin Falls, ID. Boise: State of Idaho, Office of the Attorney General, 2008-present.
- Due Diligence Research on Appropriative and Riparian Water Rights Associated with a large historic ranch in Madera County, CA, 2009 Present.
- Pre-1914 Water Rights Investigation: Merced County, CA, 2008 Present.

- Historic Meandering of the Blackfoot River within a U. S Army Corps of Engineers Flood Control Project Area involving Shoshone-Bannock Indian Lands within the Fort Hall Reservation, Idaho. Boise: Idaho Attorney General's Office, 2008.
- Historic Meandering of the River Bend Section of the Russian River, Sonoma County, CA. Sacramento: Lennihan Law, APC, 2008.
- Pre-1914 Water Rights Investigation, for a historic ditch on Sheridan Creek, near Inwood, Shasta County, CA. Sacramento: Lennihan Law, APC, 2007-2008.
- Historical Water Rights Investigation related to Federal Reserved Water Rights Claim to the Fort Boise Military Reservation, Boise, Idaho. In Re the General Adjudication of Rights to the Use of Water from the Snake River Drainage Basin Water System, State of Idaho v. United States; State of Idaho; and all unknown claimants to the use of water from the Snake River Drainage Basin Water System. District Court of the Fifth Judicial District of the State of Idaho, Twin Falls, ID. Boise: State of Idaho, Office of the Attorney General, 2007 2008.
- Riparian Lands and Agricultural Land Uses Investigation for Roberts and Union Islands, southern San Joaquin Delta, San Joaquin County, CA. Chico: O'Laughlin & Paris LLP, 2007 2009.
- Pre-1914 Water Rights Investigation for Idyllwild Water District regarding Strawberry Creek, a tributary to the San Jacinto River. SWRCB Complaint No. 33-05-01 In Re. Strawberry Creek, Riverside County, CA. Sacramento: Ellison, Schneider & Harris, Attorneys at Law, LLP, 2007 2008.
- Historical Water Rights Investigation: Upper and Middle Snake River Basin Water Development for Agriculture vs. Hydroelectric Power Uses, Idaho. In Re the General Adjudication of Rights to the Use of Water from the Snake River Drainage Basin Water System, State of Idaho v. United States; State of Idaho; and all unknown claimants to the use of water from the Snake River Drainage Basin Water System, Idaho Power Company Sub-cases. District Court of the Fifth Judicial District of the State of Idaho, Twin Falls, ID. Boise: State of Idaho, Office of the Attorney General, 2006 Present.
- Pre-1914 Water Rights Investigation: White Mallard Duck Club Property, Butte Creek, Colusa, Sutter and Butte Counties, CA. Sacramento: Lennihan Law, APC, 2006-2007.
- Historical Investigation of Pre-1914 and Riparian Water Rights to Big Springs (aka, Bass Springs), a Tributary of Montgomery Creek, Shasta County, CA. Chico: O'Laughlin & Paris, Attorneys at Law, 2005-2007.
- Historical Investigation and Expert Testimony on Pre-1914 Water Rights of the Lake Arrowhead Community Services District and Lake Arrowhead Country Club, Lake Arrowhead, San Bernardino County, CA. Sacramento: Ellison, Schneider & Harris, LLP, Attorneys at Law, 2004 2005.
- Historical Investigations on Water Quality of Upper Klamath Lake, Klamath County, Oregon, California. Sacramento: Ellison, Schneider & Harris, LLP, Attorneys at Law, 2004 2005.
- Historic Research related to the Federal Reserved Water Right Claims for the Duck Valley Indian Reservation, Idaho and Nevada, In Re the General Adjudication of Rights to the Use of Water from the Snake River Drainage Basin Water System, State of Idaho v. United States; State of Idaho; and all unknown claimants to the use of water from the Snake River Drainage Basin

- Water System, Case No. 39576, District Court of the Fifth Judicial District of the State of Idaho, Twin Falls, ID. Boise: State of Idaho, Office of the Attorney General, 2004 2007.
- Historical Investigations on the Klamath River Fishery, Klamath County, Oregon, and Siskiyou and Humboldt Counties, California. Sacramento: Ellison, Schneider & Harris, LLP, Attorneys at Law, 2004 2005.
- Riparian Water Rights Investigation, City of Santa Cruz, Santa Cruz County, CA. Sacramento: Lennihan Law, APC and City of Santa Cruz, 2004 2006.
- Research Related to Santa Clara Valley Water District's Water Rights Under the Central Valley Project and State Water Project and Related Matters, Duane, Morris & Heckscher, LLP, Attorneys at Law, 2004 2005.
- Historic Research related to the Federal Reserved Water Right Claims of the City of Pocatello (Claim No. 29-11609), In Re the General Adjudication of Rights to the Use of Water from the Snake River Drainage Basin Water System, State of Idaho v. United States; State of Idaho; and all unknown claimants to the use of water from the Snake River Drainage Basin Water System, Case No. 39576, District Court of the Fifth Judicial District of the State of Idaho, Twin Falls, ID. Boise: State of Idaho, Office of the Attorney General, 2004.
- Pre-1914 Water Rights Investigation for a Tract of Agricultural Land located on the Sacramento River above Knights Landing, Yolo County, CA. Downey Brand Seymour & Rohwer, Attorneys at Law, 2004-2005.
- Historical Investigation regarding Oroville Dam, Hydroelectric Power Production, and the California State Water Project. Metropolitan Water District of Los Angeles, 2003 2004.
- Pre-1914 Water Rights Investigation and Jurisdictional Water Rights History of Mathews Reservoir on Cajalco Creek, Riverside County, CA. Sacramento: Ellison, Schneider & Harris, LLP, Attorneys at Law for Metropolitan Water District of Los Angeles, 2003 2004.
- Pre-1914 Water Rights Investigation, Santa Cruz County, CA. Sacramento: Lennihan Law, APC and City of Santa Cruz, 2003 2004.
- Pre-1914 Water Rights Investigation: El Dorado Canal, South Fork of the American River Canyon, El Dorado County. Sacramento: Ellison, Schneider & Harris, LLP, Attorneys at Law, 2003 2004.
- Pre-1914 and Riparian Water Rights Investigation on 1,000 acres near Tracy, San Joaquin County. Sacramento: Lennihan Law, APC, and the City of Tracy, Public Works Department, 2003.
- Riparian Water Rights Investigation for Hearing before State Water Resources Control Board regarding Water Claims on Roberts Island, San Joaquin County, CA. Chico: O'Laughlin & Paris, Attorneys at Law, 2003.
- Water Rights Investigation for a Coastal Ranch in Monterey County, CA. Sacramento: Kronick, Moskovitz, Tiedemann & Girard, Attorneys at Law August 2002 2007.
- Legislative History of Selected Provisions of the California Water Code relating to Areas of Origin. Sacramento: Somach, Simmons & Dunn, Attorneys at Law, 2002-2003.
- Pre-1914 Water Right Investigation for Water Appropriations on the North Fork of the American River, Sacramento County. Sacramento: Ellison, Schneider & Harris, LLP, Attorneys at Law, 2002.

- Historical Occurrences of Salmon and Steelhead Migrations in Solano County Streams. Fairfield: Solano County Water Agency. September 2000 April 2001.
- Legislative History of Selected Provisions of the 1914 Water Code. Sacramento: Ellison & Schneider, LLP, Attorneys at Law, 2000-2001.
- Orradre v. Monterey County Water Resources Agency. Monterey County, CA. Research regarding pre-1914 and riparian water rights claims in the Salinas Valley. Sacramento: Downey Brand Seymour & Rohwer, Attorneys at Law, 2000 – 2001.
- State of California v. Schoendorf. Monterey County, CA. Research on land ownership, water rights and domestic water uses of springs located on a section of the Big Sur Coast. Sacramento: Downey Brand Seymour & Rohwer, Attorneys at Law, 2000 2001.
- Bovin Trust Claim Klamath River Adjudication. Research on pre-1909 water rights claim on the Link River, Klamath Falls, Oregon. Portland, OR: Davis Wright Tremaine, LLP, Attorneys at Law, 2000.
- Historical Research and expert witness services re. claims by the United States for Federal Reserved Water Rights under the Organic Act of 1897 for National Forests within the Snake River Basin. In Re the General Adjudication of Rights to the Use of Water from the Snake River Drainage Basin Water System, State of Idaho v. United States; State of Idaho; and all unknown claimants to the use of water from the Snake River Drainage Basin Water System, District Court of the Fifth Judicial District of the State of Idaho. Boise, ID: State Of Idaho, Office of the Attorney General, 1997-2000.
- Klamath River Basin Adjudication. Research services for a water rights adjudication on the Klamath River in Oregon. Historical research and expert witness services regarding land and water use, reclamation project development, and the California Oregon Interstate Compact. Sacramento: DeCuir & Somach (Somach, Simmons & Dunn), Sacramento, Attorneys at Law, 1997 2005.
- Salinas River Adjudication Hearings, Monterey County, California. State Water Resources Control Board Hearings, Pre-1914 Appropriative Water Rights Investigations for various irrigated properties in the upper and lower Salinas River Basin. Sacramento: Ellison & Schneider, Attorneys at Law, 1996-2000.
- Research on the legislative history of the Boulder Canyon Act for Metropolitan Water District of Southern California. Sacramento: Ellison & Schneider, Attorneys at Law, 1999.
- Riparian Water Rights Investigation. Research on riparian water rights claims in the Sacramento-San Joaquin Delta for the Bay-Delta Hearings before the State Water Resources Control Board. Chico, CA: O'Laughlin & Paris, et al., 1999 -2001.
- Pre-1914 and Riparian Water Rights Investigation. Land and Water Use history on a 5,400 acre ranch/vineyard in Alexander Valley, Sonoma County, CA. Sacramento: Ellison, Schneider & Harris, Attorneys at Law, 1998-2001.
- Stanislaus River Water Rights Adjudication. Research into the history of the State Water Commission adjudication (1923-26) of the waters of the Stanislaus River, Sacramento: Ellison & Schneider, Attorneys at Law, 1999.
- Pre-1914 and Riparian Water Rights Investigation. Land and Water Use history on a 1,400 acre vineyard in Knights Valley, Sonoma County, CA. Sacramento: Ellison, Schneider & Harris, Attorneys at Law, 1998-2001.

- Pre-1914 and Riparian Water Rights Investigation. Land and Water Use history on a 900 acre vineyard in West Fork Gualala River Valley, Sonoma County, CA. Sacramento: Ellison & Schneider, Attorneys at Law, 1999.
- Carmel River Adjudication, Monterey County, California. State Water Resources Control Board, Pre-1914 Appropriative Water Rights Investigation for lands in the Carmel River Basin. Sacramento: Ellison & Schneider, Attorneys at Law, 1995-1997.
- Blankenship v. California Coastal Commission. Investigation of Historical Uses of Roads and Trails in Escondido Canyon, Santa Monica Mountains, Los Angeles County, CA. Los Angeles: Lands and Natural Resources Division, California Department of Justice, Office of the Attorney General and the California Coastal Commission, 1995-1997.
- Solano Irrigation District v. The Names of All Appropriative Water Rights Holders in Upper Basin, et al., and Putah Creek Council v. Solano Irrigation District and Solano County Water Agency Putah Creek Water Adjudication: Historical research and expert witness testimony regarding Mexican Land Titles, Land Ownership and Agricultural Uses in the Putah Creek Riparian Corridor, and Historic Navigation on Putah Creek. Oroville: Minasian, Minasian, Minasian, Spruance, Baber, Meith & Soares, Attorneys at Law and Solano Irrigation District and Solano County Water Agency, 1994-1996.
- Pre-1914 Appropriative Water Rights Investigation: Bar X Ranch Irrigation System, Lake County, CA. Report prepared in support of State Water Resources Control Board, Division of Water Rights, "Statement of Water Diversion and Use." Oakland: Fitzgerald, Abbott & Beardsley, Attorneys at Law, 1996.
- Historical research and analysis of land and water rights for municipal water projects, City and County of San Francisco Public Utilities Commission and Water Department, City and County of San Francisco, 1988-present.
- Historical Research on the Presidio of San Francisco's Reserved Water Rights and the City of San Francisco's Water Claims under Spanish and Mexican Law, City and County of San Francisco Public Utilities Commission and Water Department, City and County of San Francisco, 1988-1990.
- Ziomek v. City and County of San Francisco. Research and declaration on a Right of Way over Public Lands and a Homestead in Tuolumne County. San Francisco: City Attorney's Office, 1995.
- Historical background of *Dana v. Jackson Street Wharf Co.* (1866), a California State Supreme Court decision regarding land formation and land ownership on San Francisco Bay. Sacramento: Lands and Natural Resources Division, California Department of Justice, Office of the Attorney General, 1994.
- California Coastal Commission Enforcement Action. Historic Coastal Shorezone Erosion in the Vicinity of Fariah Beach, Ventura County. Oakland: Lands and Natural Resources Division, California Department of Justice, Office of the Attorney General and Los Angeles: California Coastal Commission, 1994.
- Smith v. California. Historic Research on Reclamation of Tidelands and Swamp & Overflowed Lands in Alameda County, CA. Oakland: Lands and Natural Resources Division, California Department of Justice, Office of the Attorney General, 1993-1994.

- Tidewater v. California. Historic Research on Swamp & Overflowed lands, Tidelands, and Submerged Lands and Navigation of Tidal Inlets and Rivers on Suisun Bay, Contra Costa County, CA. Oakland: Lands and Natural Resources Division, California Department of Justice, Office of the Attorney General, 1993-1994.
- Nickel Enterprises v. California. Land Uses and Inland Navigation on the Lower Kern River, Kern County, California. Oakland: Lands and Natural Resources Division, California Department of Justice, Office of the Attorney General, 1992-1993.
- Pre-1914 Water Rights Investigation: Water and Land Uses on the San Gregorio Rancho, San Mateo County, CA. San Francisco: City Attorney's Office, 1992.
- Pre-1914 and Riparian Water Rights Investigation: Lytle Creek Basin, San Bernardino County, CA. Investigation included analysis of appropriative and riparian claims, mutual water company rights and transfers of water stock, underground flows in defined channels, and Mexican water rights. Fontana Union Water Company, Fontana, CA and Lagerlof, Senecal, Drescher & Swift, Attorneys at Law, Pasadena, CA, 1990-91.
- Walt Harvey (Lovelace) v. California. Historical Research Regarding Causes of River Bar Formation in the Lower Sacramento River in the Vicinity of Chicory Bend, CA, 1840-1960. Sacramento: Lands and Natural Resources Division, California Department of Justice, Office of the Attorney General, 1989-1991.
- San Pedro Gila River Adjudication. Federal Reserved Water Rights Investigation: Historical water use on federal reserved and acquired lands located within the Fort Huachuca Military Reservation, San Pedro River Basin, Arizona. U. S. Army Garrison, Fort Huachuca and U. S. Attorney's Office, Washington, D.C., 1990.
- Lighthouse Marina v. California. Historical Research Regarding Causes of River Bar Scouring in the Lower Sacramento River in the Vicinity of West Sacramento, CA, 1840-1960. Sacramento: Lands and Natural Resources Division, California Department of Justice, Office of the Attorney General, 1990.
- Sarah Court v. California. Inland Commercial Navigation on the American River, CA, 1825-1913. Sacramento: Lands and Natural Resources Division, California Department of Justice, Office of the Attorney General, 1984-1990.
- In the Matter of State Water Resources Control Board Application No. 28468. Pre-1914 Water Rights Investigation: Pacific Gas & Electric Company's completion of the ultimate plan for a stepped hydroelectric power development system on the North Fork of Feather River, Plumas and Butte Counties, CA, Part II: 1930-1988. San Francisco: Pacific Gas & Electric Company, 1984-1989.
- New Mexico v. United States. Federal Reserved Water Rights Investigation, San Juan River Basin: history of treaty negotiations, land settlement, water uses, reclamation projects, and Indian reserved water rights on the Navajo Indian Reservation, San Juan Basin, New Mexico. Santa Fe: New Mexico State Engineers Office, 1985-88.
- New Mexico v. United States. Federal Reserved Water Rights Investigation, San Juan River Basin: Jicarilla Apache Reservation, history of treaty negotiations, boundary changes, land uses, water development, and Indian reserved water rights. Santa Fe: New Mexico State Engineers Office, 1985-1987.

- In the Matter of State Water Resources Control Board Application No. 28468. Pre-1914 Appropriative Water Rights Investigation: History of Great Western Power Company's plans for and initial construction phases of a multi-staged hydroelectric power development project on the North Fork of the Feather River, Part I: 1902-1930. San Francisco: Pacific Gas & Electric Company, 1986-87.
- Investigation of Historic Navigation on Upper and Lower Alkali Lakes, Modoc County California.

  Sacramento: Lands and Natural Resources Division, California Department of Justice, Office of the Attorney General, 1985.
- Investigation of Inland Commercial Navigation on the Upper San Joaquin River, CA, 1825-1900.

  Sacramento: Lands and Natural Resources Division, California Department of Justice, Office of the Attorney General, 1985.
- New Mexico v. United States. Federal Reserved Water Rights Investigation, San Juan River Basin: Ute Mountain Ute Reservation, history of treaty negotiations, boundary changes, land uses, water development, and Indian reserved water rights. Santa Fe: New Mexico State Engineers Office, 1985.
- Pre-1914 Appropriative Water Rights Investigation: history of agricultural, mining, power and municipal water diversions from Butte Creek, Butte County California. San Francisco: Pacific Gas & Electric Company, 1984-85.
- Pre-1914 Appropriative Water Rights Investigation: history of agricultural, mining, power and municipal water diversions from West Branch of the North Fork Feather River, Butte and Plumas Counties California. San Francisco: Pacific Gas & Electric Company, 1985-86.
- Brandenberger v. California. History of commercial and recreational navigation on Donner Lake, Nevada County, California, 1844-1900. Sacramento: Lands and Natural Resources Division, California Department of Justice, Office of the Attorney General, 1980-1983.
- Investigation of Commercial and Recreational Navigation on Independence and Webber Lakes in the Sierra Nevada region, California, 1849-1900. Sacramento: Lands and Natural Resources Division, California Department of Justice, Office of the Attorney General, 1980-1983
- People v. Wallace et al. Historical land status report on swamp & overflowed lands in the Colusa Basin, Yolo and Colusa Counties, CA. Los Angeles: Land Law Division, California Department of Justice, 1982.
- Anchor Estates v. United States. Historical report on meandering of the Missouri River in its floodplain in the vicinity of Bismarck, North Dakota. Omaha: U.S. Army Corps of Engineers, December 30, 1982.
- Forest Access Road Histories: Utah. History of public uses of selected National Forest access roads in six National Forests in Utah. Ogden, UT: U.S. Forest Service, Intermountain Regional Office, 1980.
- Forgerty v. California. Historical study of natural and artificial high and low water levels at Lake Tahoe, CA and NV, 1840-1902. Sacramento: California State Lands Commission, 1976-77.
- Lyons v. California. Historical study of natural and artificial high / low water levels at Clear Lake, CA, 1850-1920. Sacramento: California State Lands Commission, 1976-77.

#### OTHER HISTORICAL LAND USE AND WATER RESOURCES STUDIES

- History of the State Plan of Flood Control, Sacramento and San Joaquin River Systems. Prepared for the California Deaprtment of Water Resources with MWH Global, Inc., 2010-present.
- Central Valley Flood Protection Plan: Preparation of Historic Resources technical studies for the Programmatic Environmental Impact Report. Prepared for the California Deaprtment of Water Resources with MWH Global, Inc., 2010-present.
- Historic Property Survey and Engineering Significance Evaluation of the concrete multiple arch dam at Lake Eleanor, constructed in 1918 as the first storage reservoir on the Hetch Hetchy Water and Power System of the City and County of San Francisco, Tuolumne County, CA. San Francisco Public Utilities Commission, 2009 2010.
- Historic Resources Context and Site Sensitivity Analysis: San Joaquin River Restoration Program, San Joaquin, Madera and Stanislaus counties, CA. Historical resources technical studies for Programmitic EIR for the U. S. Bureau of Reclamation. Sacramento: MWH, Global, Inc., 2007-2009.
- Planning, Construction, Modification and Performance Histories of Levees within Selective Portions of the the Sacramento River Flood Control Project. Prepared for the California Department of Water Resources with URS Corporation, Sacramento, 2009.
- Planning, Construction, Modification and Performance Histories of Levees within the Stockton Urban Area and the San Joaquin River Flood Control Project. Prepared for the California Department of Water Resources with Kleinfelder, Inc., Sacramento, 2008-09.
- Historic of Military-Related Land Use on San Miguel Island, Channel Islands, CA. NAVFAC, SWDIV, 2008-present.
- Historic Research on the Establishment of a Public Right of Way and Adoption of Various Alignments of the Old Coast Road, Big Sur Coastline, Monterey County, CA. James Hill, III, 2007.
- Historic Resources Context and Site Sensitivity Analysis: Raising of Shasta Dam and Reservoir Enlargement Alternatives, Shasta County, CA. Historical resources technical studies for Programmitic EIR for the U. S. Bureau of Reclamation. Sacramento: Montgomery, Watson, Herzogg, 2007-2008.
- Historic Context Development for the San Francisco Municipal Water System and Review of Historic Resources Technical Studies in support of San Francisco Public Utilities Commission and San Francisco Planning Department, Major Environmental Analyses Branch on proposed projects funded under the \$4.6 Billion Bond Act for Water System Improvement Projects. JRP serves as special staff to San Francisco Planning Department, Major Environmental Analysis branch to ensure adequacy of reports evaluating the historical significance of water system facilities. San Francisco: SFPUC, 2007 present.
- Cultural Resources Study: Washington County Water District Water Main Replacement Project, Washington, Nevada County, CA. Sacramento: Kleinfelder, Engineering, 2007.

- White Paper on Evaluation of Historic Resources for the San Francisco Water System Improvement Project. San Francisco: San Francisco Public Utilities Commission and URS Corporation, 2006-2007.
- Delta Risk Management Study Team Documentary Research Using Aerial Photography to Ascertain Historical Levees Conditions on Franks Tract, Contra Costa County, CA. Prepared for Benjamin & Association. 2007.
- Historic Resources Context and Site Sensitivity Analysis: Upper San Joaquin Basin Storage Alternatives above Friant Dam. San Joaquin / Madera Counties, CA. Historical resources technical studies for Programmitic EIR for the U. S. Bureau of Reclamation. Prepared with Far Western for U. S. Bureau of Reclamation, 2006-2007.
- History of the Holman Ranch, Carmel Valley, Monterey County, CA. 2006.
- Historic Resources Evaluation: Aloha Dam, Desolation Wilderness, El Dorado County, CA. Placerville: Prepared for El Dorado Irrigation District, 2004-2006.
- Historic Resources Evaluation: Echo Lake Conduit, El Dorado County, CA. Placerville: Prepared for El Dorado Irrigation District, 2004.
- Historic Resources Evaluation Report: Historic Drainage Ditch for Reclamation District No. 1665, Monterey County California. San Luis Obispo: California Department of Transportation, District 5, 2003.
- Historic Property Management Plan: FERC Project 184 Relicensing for the El Dorado Canal, El Dorado County, CA. Prepared for El Dorado Irrigation District, 2003.
- History of Ranching and Agricultural Land Uses on the Big Sur Coastline, Southern Monterey County Coastline, Sacramento: Kronick, Moskovitz, Tiedemann & Girard, 2002 2006.
- Historic Property Evaluation Report: El Dorado Powerhouse, El Dorado County, CA. Placerville: El Dorado Irrigation District, 2002.
- History of Bloomfield Ranch (Miller & Lux Ranch Headquarters), Santa Clara County, CA. San Luis Obispo: Caltrans, District 5, San Luis Obispo. July 2001-2002.
- Historic Resources Recordation: Bull Creek Tunnel on El Dorado Canal. Placerville: El Dorado Irrigation District, El Dorado County, CA, 2001.
- Water Conveyance Systems in California: Historic Context Development and Evaluation Procedures.

  Sacramento: California Department of Transportation Environmental Program/Cultural Studies
  Office, December 2000.
- Historic Study Report: Highway 299: The La Grange Hydraulic Gold Mine, Historic Water Conveyance Systems, and Oregon Summit Hydraulic Road Cut, Trinity County, CA. Redding: Caltrans District 2, 2000.
- National Register Evaluation: Tahoe Fish Hatchery, Tahoe City, Placer County, CA. Davis: Office of Budget and Planning, University of California, Davis. 1998-1999.
- Historic Properties Survey and Evaluation of Sacramento River Water Treatment Plant and E. A. Fairbairne Water Treatment Plant, Sacramento County, CA. Sacramento: Prepared for SWRI and the City of Sacramento, 1998.

- Historic Mining, Hydroelectric, Irrigation and Multi-purpose Canals of California. Volume 1: Historic Overview, Typology and Discussion of Previously Recorded Canals, and Volume 2: Canal Inventory and Evaluation Methods. Sacramento: California Department of Transportation, Headquarters Office, Sacramento, 1994-1995.
- Identification and evaluation of the historic significance of 89 historic water conveyance systems crossed by the proposed Mojave Gas Pipeline in Kern, Tulare, Kings, Fresno, Madera, Merced, Stanislaus, San Joaquin, Sacramento, Alameda, and Contra Costa counties, California. San Francisco: Woodward-Clyde Consultants for the Federal Energy Regulatory Commission, 1993.
- Identification and evaluation of the historic significance of six irrigation canals in Fresno County, CA. Fresno: California Department of Transportation, Fresno District Office, for the Federal Highway Administration, 1992.
- Identification and Evaluation of the Historic Significance of the 1873 El Dorado Water & Deep Gravel Mining Company Canal (El Dorado Canal), El Dorado County California. San Francisco: Pacific Gas & Electric Company for the El Dorado National Forest, July 1991.
- Engineers and Irrigation: Report of the Board of Commissioners on the Irrigation of the San Joaquin, Tulare, and Sacramento Valleys of the State of California, 1873, Engineer Historical Studies Number 5 Virginia: Office of History, U. S. Army Corps of Engineers, Fort Belvoir, Virginia, 1990.

#### **MEMBERSHIPS**

Western History Association Ninth Judicial Circuit Historical Society California State Library Foundation Sponsor California Council for the Promotion of History Water Resources Center Archives Associate California Historical Society National Coordinating Council for Promotion of History

### MSS Exhibit 1B

| INSTRUMENT | DATE      | GRANTOR                            | GRANTEE                                  | DOCUMENT TYPE  | DOCUMENT# | MAP#                         |
|------------|-----------|------------------------------------|--|--|-----------|------------------------------|
|            |           | currently 38.00 acr                | APN162-090-01;<br>es; in SE 1/4 of NE 1, | APN162-090-01;<br>currently 38.00 acres; in SE 1/4 of NE 1/4, Section 1, T1S/RSE |           | 162-090-01-A<br>162-090-01-B |
| 7/26/1869  |           | State of California                | G.D. Roberts                             | Certificate of Purchase  | CP #2864  | 162-090-01-C                 |
| 7/26/1869  | 11/7/1871 | State of California                | George D. Roberts                        | State of California George D. Roberts Certificate of Purchase                    | A:24:57   | 162-090-01-D                 |
| 7/30/1869  | 11/7/1871 | G.D. Roberts                       | Tideland<br>Reclamation<br>Company       | Assignment of<br>Certificate of Purchase<br>#2864                                | A:24:57   | -                            |
| 2/25/1875  | 3/27/1875 | Tideland<br>Reclamation<br>Company | Joel P. Whitney                          | Quitclaim Deed   | A:29:576  |                              |

| INSTRUMENT | DATE      | GRANTOR                                    | GRANTEE   | DOCUMENT TYPE | DOCUMENT# | MAP#         |
|------------|-----------|--|---|---------------|-----------|--------------|
| 11/24/1876 | 1/17/1877 | State of California                        | J.P. Whitney  | Patent        | P:3:444   |              |
| 1/15/1877  | 1/17/1877 | Joel P. Whitney                            | Morton C. Fisher  | Deed          | A:33:289  | 162-090-01-1 |
| 3/15/1877  | 9/11/1878 | Morton C. Fisher,<br>of London,<br>England | James R. Stewart, James Bunten, James King, all of Glascow, United Kingdom of Great Britain | Deed          | A:37:529  | 162-090-01-E |

| MAP#          |  | 162-090-01-F  |
|---------------|--|---|
| Ž             |  | 162-0   |
| DOCUMENT#     | A:62:350   | A:74:289  |
| DOCUMENT TYPE | Deed   | Deed  |
| GRANTEE       | J.R. Stewart, Sir<br>James King, James<br>Bunten, Plaintiffs           | John N. Woods<br>and E.W.S. Woods                         |
| GRANTOR       | John W. Ferris,<br>Receiver, Morton<br>C. Fisher, et al.<br>Defendants | Jas. Reid Stewart,<br>Jas. Clark Bunten,<br>and Jas. King |
| DATE          | 08/06/1887   | 06/17/1891  |
| INSTRUMENT    | 05/14/1877   | 06/08/1891  |

| INSTRUMENT | DATE       | GRANTOR                    | GRANTEE   | DOCUMENT TYPE   | DOCUMENT# | MAP#         |
|------------|------------|----------------------------|---|---|-----------|--------------|
| 12/14/1909 | 12/14/1909 | E.W.S. and Alice<br>Woods  | Jessie L. Wilhoit<br>and Mary L.<br>Douglass                          | Deed  | A:182:400 | 162-090-01-6 |
| 12/28/1909 | 12/28/1909 | Estate of John N.<br>Woods | John N. Woods & E.W.S. Woods, Jessie L. Wilhoit, and Mary L. Douglass | ohn N. Woods & E.W.S. Woods, Jessie L. Wilhoit, Decree of Distribution and Mary L. Douglass | A:181:131 |              |

| MAP#          |  |  |
|---------------|--|--|
| DOCUMENT#     | G:27:25                                      | G:27:28                                      |
| DOCUMENT TYPE | Agreement                                    | Agreement to furnish<br>water                |
| GRANTEE       | Woods Irrigation<br>Co.                      | Jessie L. Wilhoit<br>and Mary L.<br>Douglass |
| GRANTOR       | Jessie L. Wilhoit<br>and Mary L.<br>Douglass | Woods Irrigation<br>Co.                      |
| DATE          | 09/30/1911                                   | 09/30/1911                                   |
| INSTRUMENT    | 09/29/1911                                   | 09/29/1911                                   |

| MAP#          |  | 162-090-01-Н                                     |
|---------------|--|--|
| DOCUMENT#     | A:205:415  | A:206:434  |
| DOCUMENT TYPE | Deed   | Deed   |
| GRANTEE       | E.L. Wilhoit, M.D.<br>Eaton, and W.D.<br>Buckley | W.B. and M.F.<br>Walters                         |
| GRANTOR       | Jessie L. Wilhoit<br>and Mary L.<br>Douglass     | E.L. Wilhoit, M.D.<br>Eaton, and W.D.<br>Buckley |
| DATE          | 09/30/1911                                       | 11/29/1911                                       |
| INSTRUMENT    | 09/30/1911                                       | 11/29/1911                                       |

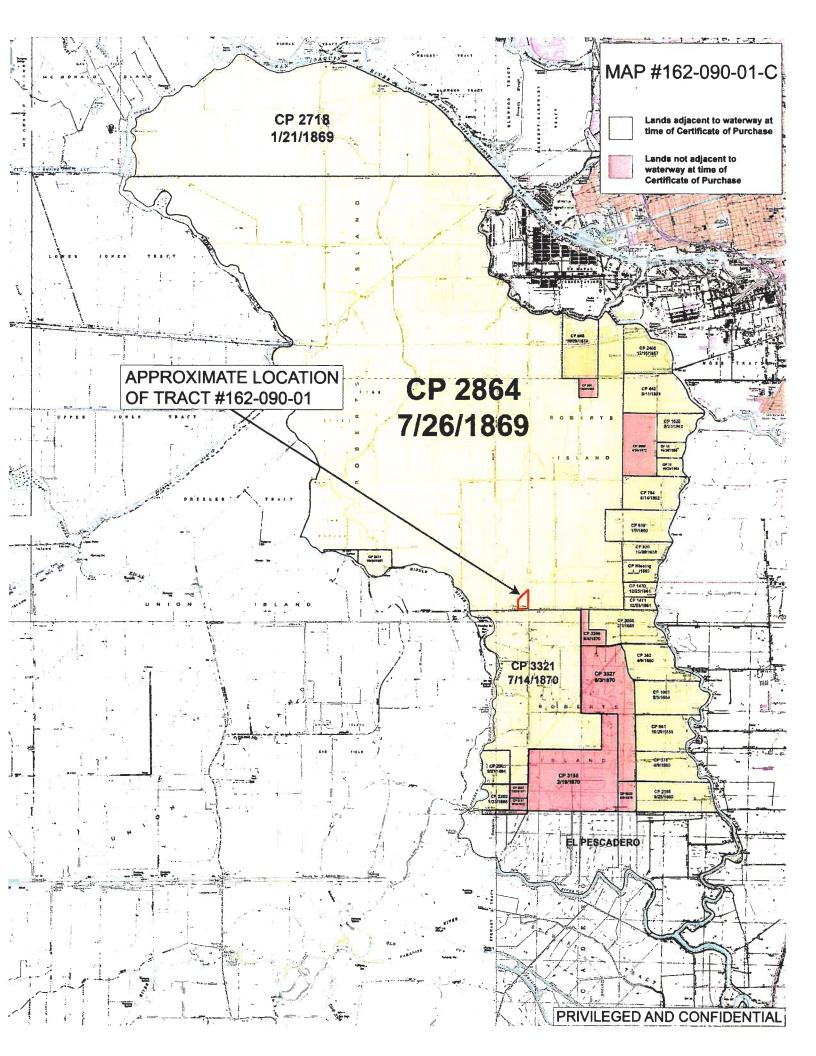
| r#            |                          | 4  |
|---------------|--------------------------|--|
| DOCUMENT#     | A:231:111                | OR:753:124   |
| DOCUMENT TYPE | Deed                     | Agreement  |
| GRANTEE       | M. Pardini               | E.W. Avila and<br>Bernice M. Avila,<br>joint tenants |
| GRANTOR       | W.B. and M.F.<br>Walters | M. Pardini and<br>Giovanna Pardini,<br>his wife      |
| DATE          | 10/02/1913               | 08/27/1941   |
| INSTRUMENT    | 10/01/1913               | 08/07/1941   |

| MAP #         | 162-090-01-                        |   |  |  |
|---------------|------------------------------------|---|--|--|
| DOCUMENT #    | OR:1373:369                        | 90052530  | 90052531   | 91117374   |
| DOCUMENT TYPE | Deed                               | Court Appointment                               | Quitclaim Deed   | Grant Deed   |
| GRANTEE       | E.W. Avila and<br>Bernice M. Avila | La Verne Helene<br>Avila and Manuel<br>Mendonca | Donald R. Silveira<br>and Mary Silveira,<br>his wife   | Mark and Valla-<br>Marie Dunkel,<br>Husband and Wife                                       |
| GRANTOR       | Giovanna Pardini,<br>a widow       | State of California,<br>County of<br>Sacramento | Estate of Edward Walter Avila, deceased; La Donald R. Silveira Verne Helene Avila and Mary Silveira, and Manuel his wife Mondonca, Co- Executors | Donald R. Silveira Mark and Valla-<br>and Mary Silveira, Marie Dunkel,<br>Husband and Wife |
| DATE          | 11/13/1951                         | 05/29/1990                                      | 05/29/1990   | 12/31/1991   |
| INSTRUMENT    | 11/09/1951                         | 04/26/1985                                      | 05/24/1990   | 10/17/1991   |

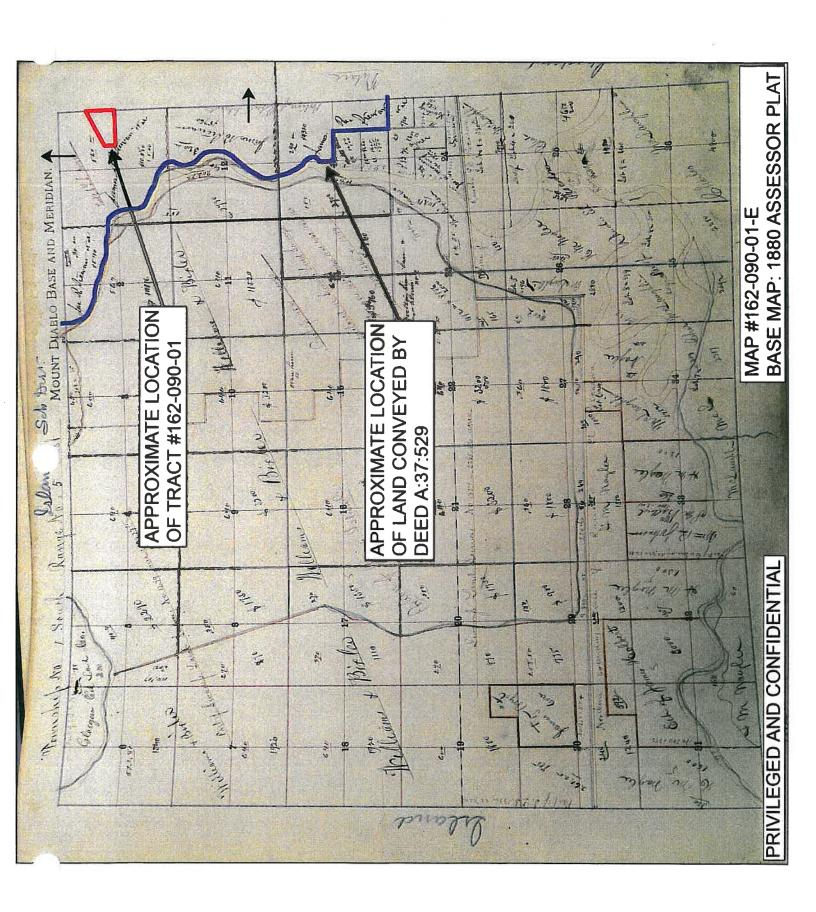
TRACT 162-090-01

| INSTRUMENT | DATE | GRANTOR       | GRANTEE                  | DOCUMENT TYPE | DOCUMENT# | MAP# |
|------------|------|---------------|--------------------------|---------------|-----------|------|
|            |      | Current Owner | Mark and Valla<br>Dunkel |               |           |      |


### MSS Exhibit 1C



## MSS Exhibit 1D



## MSS Exhibit 1E

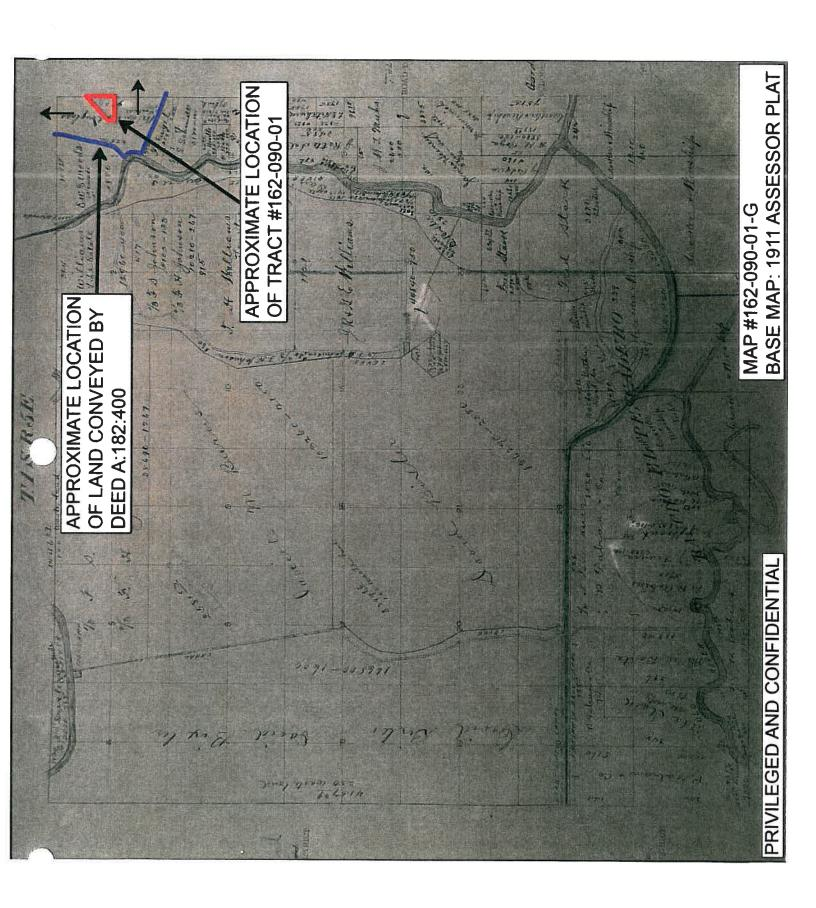


# MSS Exhibit 1F

Filed for record at the request of D. V. Fish frame 16th fas Clark Bunton Eighth day of June, in the year as thing Cas Reid Ditewart fas King Bolevern James Clark Runten, loten M. Woods. Treat Britain the harties of the first pant and John M. Words and E. W. Monds of the billy of Moreleton bounty of Banfoaquin and Itate of California. the franties of the second grant lithreseth: That the said fractics of the first part for and in consideration of the sum of Tens (1000) Dorears, Locd loon of the United States of america, to them in hand haid by the said fractics of the second hart, the receipt whereof is heavily acknowledged, do by these grant, transpain, sell, convery, and confirm unto the said fraction of the said - harties of the second partiand to their heirs and assigns forever, all those contain lots frieses, on horsels of land, situate, lying, and being in the bounty of Sanfrey State of California, and bounded and particularly described as follown, lount: Commencing at the Horth East corner of Section One (1) J. O. R. 5 E. Mit Neable Meridian: thomas running West 87 chains to Cast bank of Middle way, thence running along the egid teast bank in courses and distances as follows, vis: 2) 113 111 West I chain 90 links; 1161/5° West 2 chains 25 links fouth 23 3/4° East 2 chains 96 links, 1841 3/16 East 1 chains 93 links, South 33 3/4° East 6 chains 50 links, South 371/11° East 5 Chains 45 links, South 22 1/2 Coast & chains so links; South 6/20 East 4 Chains 70 links; South & chains so links; South 343/4 Gast 3 chains & links, fauth 770 East & chains 25 links South roc East 3 cho 30" links North 86"11" East 7 chains 13 links Douth 86/40 East I chain 30 links; South 63 3/40 East I chain 40 chains: Jouth 4/3/40 East 2 chains 30 links; Bouth 24/12 East Ichain 25 links: South 30% Coast & chains 15 links: to as states in the centre line of long the said centre line South 670 Coast to a states. 45 chains 37 links from its intersection with river bank aforesaid thence North Second: Commencing at the N. E. con of Suc. 1 T. C.R. 5-6. centre line of loross lever; thence along said centre line in courses and distances as follows, vi; \$663/4° & 8 chains 74 bill South 87° East 4 chains 05 links: South 63/2° East 3 ch- no 4 lenks. South 86 /2° East 3 chains tol links; East 24 chains 70 links, towatake; theree north 2 1/2 West 711 chains 111 links to a stake; thence West 40 chains to place of beginning content

305 140 acres.
Third: bommening at the Wh. co. new of S.E. 14 of too.
12 J. of R. S.E. Mt. C. M. Mener mining South 39 chains & links to a stake; there West 110 chains 70 links to East trank of Middle river; thence along said fronk in course and distances as follows, my: "North 11/10" East 15 chains 60 links N & chains 25 links; East 10 chains North 2-70 West 21. chains 30 links to a state things Coast 111 chains 51 links to place of beginning containing 152 % acres. are Brank & Brown lower langings Vogether with all and singular the tensment, theredilaments and apperlenant themente helonging or here anywers apportaining, and the remeision and remein tremainder and remainders, would insule and has file thereof themises, to gether with the appendingness, unto 1. land deeigny ..... In witness whereof, the said parties of the first part land nominale set their hands and scales the day and year instainer quillery. Segned, Sealed and delined in the gover has Reid Sterrant deal tad Charle Vounter boal Henry Mo. Me The ras King ned form l'a refer de l'eris Their allowing in and Itate of taliforma -leity and Country of Non Francisco) (Cut this 9th day of fune in the year and thousand eight hundred and ninety one defore me, Henry III The Viets a polary Rubber in and more and and minety one said bety and bounty, residing therein, deely commissioned and surror of borrown ally a placed John Wakefield Hornes have nown to me to be the ferror described in, and whose many is subscribed to the written Instrument, as the Cettorme fact of fames kind itemant, fames belante Bunten and the fames king and the said John Wakefuld Ferris acknowledged to me that he subscribed the normal of James Reid & terrait James Clark Bunton und Ber james thing thereundo as principals and his own na no as attimy thand and affixed my afficial lead, at my office in the leity and bounty of Jan Grancisco. the day and spear un this landificate first above youllon. - Nenny Mr. Mr. Vell (soal) Recorded at the Request of John M. Woods fine 17th 1891 at

# MSS Exhibit 1G



### MSS Exhibit 1H

said party of the second part and to his heirs and assigns forever.

In Witness Whereof the mid parthesof the first part have hereunte set their hands and scale no day and year first above written.

Bigned, scaled and delivered in the presence of

Jesnie Lee Wilhoit (SEAL)

M. H. Orr.

George E. Vil.oit (SEAL)

State of California,

Mary L. Douglass (SEAL)

County of San Joaquin.

On this 14" day of Genember in the year of our Lord nineteen hundred

and nine before me, Lizzie Doan e Notary Public in and for said Jounty and State, red ding therein, duly commissioned and qualified, personally appeared Jengie Lee Wilheit, Secret A. Wilheit her husband Mary L. Douglass and Reconald Dourlass her husband personally known to me to be the personal described in and whose names are subscribed to the mithin instrument and personal to me that they executed the same.

In Witness Whereof I have hereunto see my hand and affixed my official well at my office in the County of San Josquin, State of Collins in the day and year in the contificate first above written.

(SEAL)

Lizale Luan,

Woods, E. W. S. & Alice \$

to COMPARED FILL Douglass, Luy L.

Pouglass, Eliy L.

THIS DIDECTURE, while the late day of tree for the sand nine hundred and nine between E. 7. 3. Woods and Alice D. Whole ("is wife) of the City of Stockton, On the of San Calquin, State of California, pirties of the first pain and Jousie Lee Wilnoit and Mary L. Dud hass of the City of Stockton, Count of San Canquin,

State of California the parties of the second part,

withESSRTH: That the said parties of the first with for and in concidential of the limit of Ten Dollars Gold coin of the United States of America and other valuable and sufficient considerations to them in hand paid by the grid contries of the costal part, the receipt whereif is hereby acknowledged, do by these greatents grant, hereby, reall, which the writing time until the said parties of the second part, and to their heirs and applicable former, all of the ribut, title interest and estate of the rail parties of the first part of, in our to the cent in late, where and parcels of land bituate lying and being in the County of San Josephin, State or deligible and bounded and more partical ray described as follows, to-pit:

Beginning at the common corner of sections differen (19) and mineteen (10) in a 1 (no (1) North Ronge six (6) East, Meint Diable Erre and Meridian, and sections thirteen (10) and to day Sour (24) Township One (1) North Benga five (8) Best, Burn Date the Larce one Lerising and running thence due west along the section line 2396 from to the emptor of a meth direction of all thomse along the center line of said canol the following gareer of distributes, to with South 0° 45' East 2631- 8/10 feet; thence south 30° 56' West 315 feet to the Brit service line of the and south through section twenty four (2 ) Townskip One (3) I rath Renne Five (5) Elect. II no Diable Base and Meridian; thence south 9014.3 fort almost the half section line north and whath through sections thenty four (2 ) twenty five (25) and thirty six (35); thense scuti, 13° 42° Best 78-2/10 feet; thence south 95° 11' East 61-1/10 feet; thence south 48°15' East 1852-2/11 feet Thence south 32" 20' East 143-9/10 feet; thence south 6" 49' East 426-3/10 feet; thence south 23° 59' West 4661-8/10 feet; then so south 43° 50' West 600-4/10 feet to the right bonk of \_12416 ver; thence meandering the right bank of said Liddle River up str am to the center of the leves, between the Middle and Urper Divisions of Robert's Island; thence along the center of said cross levee in a southeasterly and easterly direction to the southwest corner of a 1000 sere tract of land as conveyed by R. B. Williamson and Saleni Williamson, dated April 29th 1889 and recorded in Back "A" of Deeds,

Vol. 99 page 575, San Josquin County Records; thence northerly slong the wost line of mild to the center of section six (5 Township One (1) South, hange six (6) East, Mount Diable Base and meridian; thonce cast along the half section line through said section six (6) to the southwast corner of that cortain 202.07 pero tract of land horetofore conveyed by John M. Woods widower and E.W.S.Weeds and Alice M. Woods his wife, to Constance M. Dixon a widow by deed dated November 14th 1900 and reported in Bock "A" of Doed:, Vol. 102 page 435 Sen Josquin County Records thence northerly along the west line of said tract of land to the northwest corner thereof (said northwest corner of sais treet being on the meril line of the south half of the southeast quarter of section thirty one (31) cowmitte One (1) Earth, which his (6) Rest, Equit Dieblo Bese and Moridium); thouse west to the southwest corner of that cortain tract of land herotofore conveyed by John M. Woods a widewer E.W.S. Woods and Aline L. Woods his wife, to M. D. Enton and W.D. Buckley by de didated December 13th 1902 and recorded in Look "A" of decds, Vel. 120 page 263, San Jonquin County Records; thereous to along the west line of said tract of land to the north went somer there f; thence east along the north line of soin treat of land to the section line between sections twenty since (39) and twirty (30) two metrip One (1) North Range six (6) Mest Downt Diable Ease and Meridian; thense morth on raid section line to the common corner of sections minoteen (19) Twenty (20) Twenty nine (29) and t inty (30) Township One (1) North Pangs six (5) East Mount Diable Ense and Meridian thence east along the section line between sections t inty (2.) and twenty nine (29) township One (1) North Nanne six (6) East, Mount Diablo Base and Meridian, 1980 thence north 2640 feet to the half section line east and west through said section thenty (20) thence west along the half section line through sections nineteen (19) and thmong (0%) Township One (2) Morth Renge six (3) Bost, Houst Diable Base and Moridian, to the southers't corner of the west half of the northeast quarter of seid scution im nineteen (19) nownonly and lange aforesals; then a morth to the postion line east and west between sections eighteen (18) and minoteen (19) its whip One (1) Herd. Romme six (6) East, Mount Diable Ease and Meridian; the see sout along said section line to the point of beginning, and being portion of sections minoteco (39) twenty (00) Thirty (20) and thirty one (21) in Township One (1) North Renge six (6) Lest Leunt Fishle base and Meridies, and Destions twenty four (24) Ewenty five (25) and thirty six (35) I waship One (1) North Renne five (5) East, Mount Diable Base and Meridian, and section One (1) Township One (1) South, Range Sive (5) East and Sections Six (6) and Seven (7) Township One (1) South White six (1) Best, Minnt Diable Base and Meridian as delineated upon that certain map estitled WMap of Woods Wilheit and Douglass' Lands on Eiddle Division of Noberta Island in the Jounty of Sun Josquin, tate of Californias filed in the office of the County Lesorsor of the County of San Josquin, State of Chiffornia, November 4th 1909 at 3;15 o'clock P.M.

Also commonsing at the point of intersection of the even line of the west one half of section circtem (38) Township Occ (1) North James 200 (1) Eart, Mount Diable Base and Meridian, with the center line of the right of way of the Atthinson Toreka and Senta Fe Railway Company as located by that certain deed laned May 21, 1898 and recorded in Book #A" of Deeds Vol. 96 purge 340 et seq. San Jonquin County Records as e and executed by John N. Woods and E.W.S. Woods to The San Francisco and San Joaquin Valley Reilway Company and running thence west along the center line of the right of way of said railway to the center of the levee known as the "High Ridge Levec\*; thence northeasterly slong the meanderings of the center line of said levee to the zouthwest corner of that certain 17.26 acre tract of land as conveyed by Jas. Reid Stewart Jas Clark Bunton and Jas King to Joseph and Louis Hansel by doed dated April 13th 1889 and recorded in book "A" of Deeds, Vol. 66 rage 389, Sen Josquin County Records; thence cast along the southern line of said tract of land to the southeast corner there f; thence northerly along the east M of said tract of land to the left bank of Burn's Cutt off; thence meandering the left bank of Burn's Cutt Off up stream to the east line of the northwest one quarter of the northwest quartered the northwest one quarter of section eighteen (18) Township One (1) Bergh & East, Mount Diable Base and Meridian; thence south 7.39 chains in content of

county of Sen Josquin, State of California, Lovember 445,20 9 at 7;16 c'elock, P.E.

Also that cortain perpotual right of way for the surpers of digning exhausting constructing repairing and using either as a canal or a flume or pipes or a canal flume and pipes for the purpose of conducting and carrying water from Barn's Cutt Off over that certain place or parcel of land and the loves thereon described as follows, to-with The Fractional Barth east quarter of the northwest quarter of the northwest quarter of the northwest quarter of section eighteen (10) sewablic One (1) Borth Range six (6) East, Bount Diablo Base and Barthian, sometimes 7.35 acres, to the lands of John B. Woods and B.W.S. Woods ar conveyed by James A. Barnett and Lillie D. Barthia, his wife, to John B. Woods and B.W.S. Woods by Beed inted Bottmbor 18th 1897, and resurred in Book "A" of Deeds, Vol. 58 page 859 et seq., San Braquin County Records.

Also all that perfion of Swamp and Overflowed land Survey No. 1199 haid notice of the contert line of the right of way of the Atchingen Topoka & Scrita Fell diwar Company, as located by that cortain deed dated May 21, 1898 and recorded in Book \*A\* of Deeds, Vol. 96 there 730 et leq., San Josquin County Records, made and executed by John M. Woods and M. W. J. Woods to The San Francisco and San Josquin Valley Reilway Company. Slid Swamp and it will swed Mana cracy M. 1192 being particularly described as follows, to-wit:

Beginning at the corner of sections pixteen (1.) Sever masen (.7) Fronty (1.) and thenty One (21) Township One (1) North Range cix (6) East Event Piabl. Lase and Serialian, run word of chains, thence north 61.88 chains to left bank of Sin Conquit. Hiver; thence meanaer the variety up stream North 64 3/4° Rast 8 chains; botth 84-3/4° East 7 chains; South 62-3/4° Mast 5 chains; South 28°co! East 12 suin; south 5.° 0.' Bust 3 chains; south 85 3/4° East 9 chains; south 68°co! East 12 suin; south 58°co! Bust 3 chains; south 28°co! East 5 chains; South 58°co! Bust 5 chains; south 68°co! Bust 5 chains; south 68°co! East 6 chins; South 58°co! Bust 6 3/4° West - chins; couth 9°co! East 9 chains; south 67°co! East 2.50 chins; them sent is "The prime to the place of beginning, containing 280.80 hores, as delineated a the set of containing map entitled." "Map of Voods Wilheit & Dourlass Lands on while Pivtal not Ecterta learns in the dual por dan Joaquin, State of California." Siled in the office of the 3 chins are contained to the first of State of California. Nove ber 4th, 1009 at 2015 of secan, P. D.

Also all the right, title, interest and set to of the right set is correctly at the circumstance for if, in and to those certain lots, percelo of land in the Chapter Stockton, Johns of San Casquil, State of Celifornia, and more particularly described as follows, to-vit:

All of Lots numbered two () Four (4) and bix (5) entail of Let an owich fairteen (14) lying south of miner Channel; all in Block seventy four (74) that or Jenter Street, in only dity of Stockton, according to the official map or plat of said City on file in the office of the Johnty Recorder of the County of Sen Joaquin, State of California;

Also all the right, title, claim and interest of Mary Ponlarson of, in and to all that a ration of Lot Fourtoen (14) in Block Seventy four (74) East of Center Street, in the Sit, of Stockton, thin lies in the Worth of Miner's Channel, as adopted by the City Council February 3, 1879, all with deed by Mary Henderson to J. N. and D.W.S. Woods of record in Book "A"

ruler the tomements, hereditaments and arpurtenances therounto

rents, iss uns and profits thereof.

To have and to hold all and singular the said promises, together with the appur unto the said parties of the second part and to their heirs and assigns forever.

In Witness Who eof the said parties of the first part have hereunte set their hands and sonis the day and year first above written.

Signod, scaled and delivered in the presence of E.H. Orr E. .S. Woods (SEAL)

State of Cilifornia Alice M. Woods (SEAL)

County of San Joaquin.

On this 14" day of Deep per in the year of our Lord minoteen hundred and nine before me Lizzie Fran a Letery Public in and for said County and State residing therein duly commissioned and qualified, personally appeared E.E.S. Woods and Alice H. Woods his wife, personally known to me to be the or rous discribed in and whose names are subscribed to the within instrument and achievaled red to me that they executed the same.

In Witness Whereof I have hereunts not my hold, on affixed my official seal at my office in the Jointy of Son Jongsin, State of Chilifornia, the day and year in this certificate first above written.

> (SEAL) Lizzie Lozn.

Notary Public in and for said dan praguen County , State of Celifornia. Recorded themerkers at the respect of F.R. Willicit & Sons, dec. 14, 1909 at 23 min.past 2 P.M. Pacific Improvement &c. & Freed No. 10007.

THIS DITENTIFE made the sixty (6th.) day of December in the Linta Illa. and B.A. year of our Lord nineteen hundred and nine (1909) between the # 2 THE POINT PERFERENCE FREE CAR sheifte Improvement Commonly, a componention under the laws of the State of Julitarnia, party of the first part and E. A. Lante and E.A. Banta of the County of San For quin and Otato of Colliberair, province of the see na port,

WITHERADTH: That to coin parties of the first part, for and in consideration of the sum of For (010.00) Dollars to it july, the read to error is bornty schembered doth by these presonts from an convey unto the said retries of the demai part all of that real preserty cituated in the lasm of Tracy, Jounty of Sen Jorquin, State of California, known and described on the official met of sail with filed in the offices the County Recorder June 29th 1899 as Lots numbers (no (1) ind (1) year three (3) in Elicib number sixty five (65).

And two coils printy of the first text coverance is warrent and defind the coils promises against all per one claiming by, to much or unlar or in company.

In Withres We reaf to Dail Troife I prover Not Jones y has assess tress greenests to be signed by its Pr signet or tem. the Secretary, July authorized and empowe red thereto by its by-laws and scaled with its normarate scal, the same and first stave written.

(CO RP(SEJL)

Preifie Improvement Company,

By H. G. Platt Precident pro tem-

State of California, City and County of San Francisio. And A. D. Shepard Secretary.

On this pleventh (11th.) day of Derember in the year one thousand nine hundred and nine (1909) before me E. E. Ryan a Motory Fublic in and for the City and County of Sch Greatisco, reciding therein, duly commissioned and sworm, percently appeared H.G.Platt known to me to be the President pro tem, and A.D. Shepard known to me to be the Secretary of the corporation that executed the witch i strument and composition to me that such corporation executes the same.

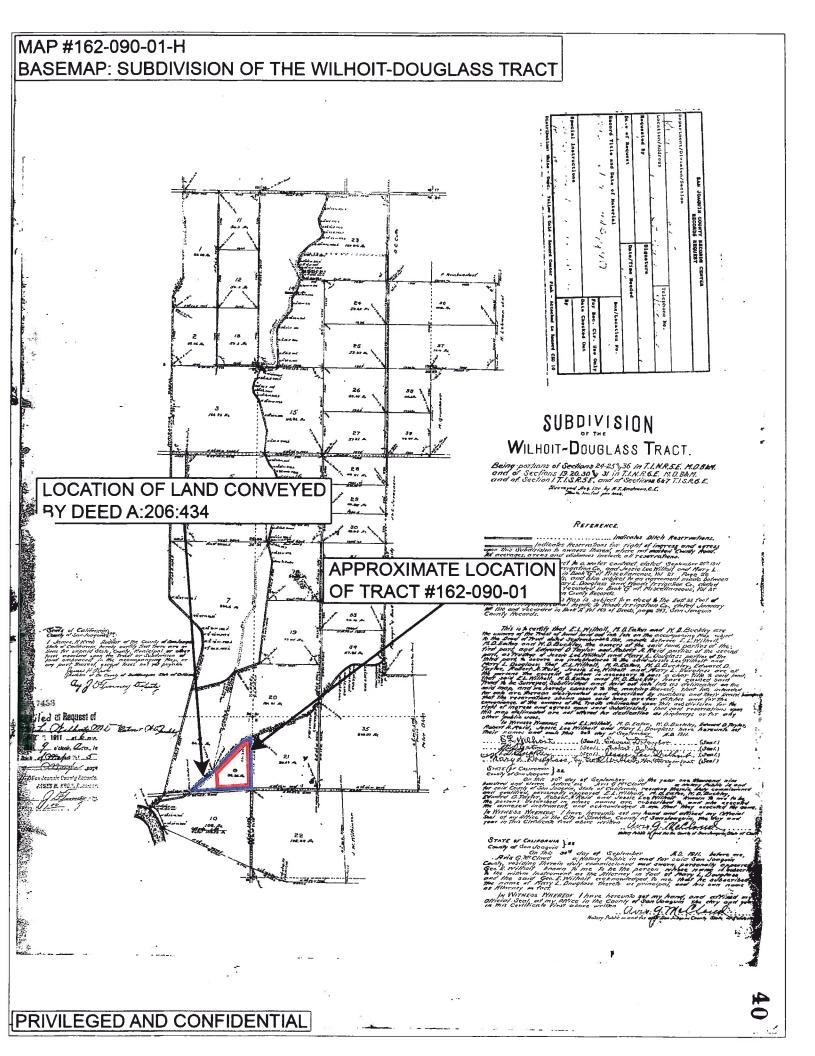
IN WITHESS WHEREOF I have herounto set my hand an anotherical seal thereby in this certificate first above written.

(REAL)

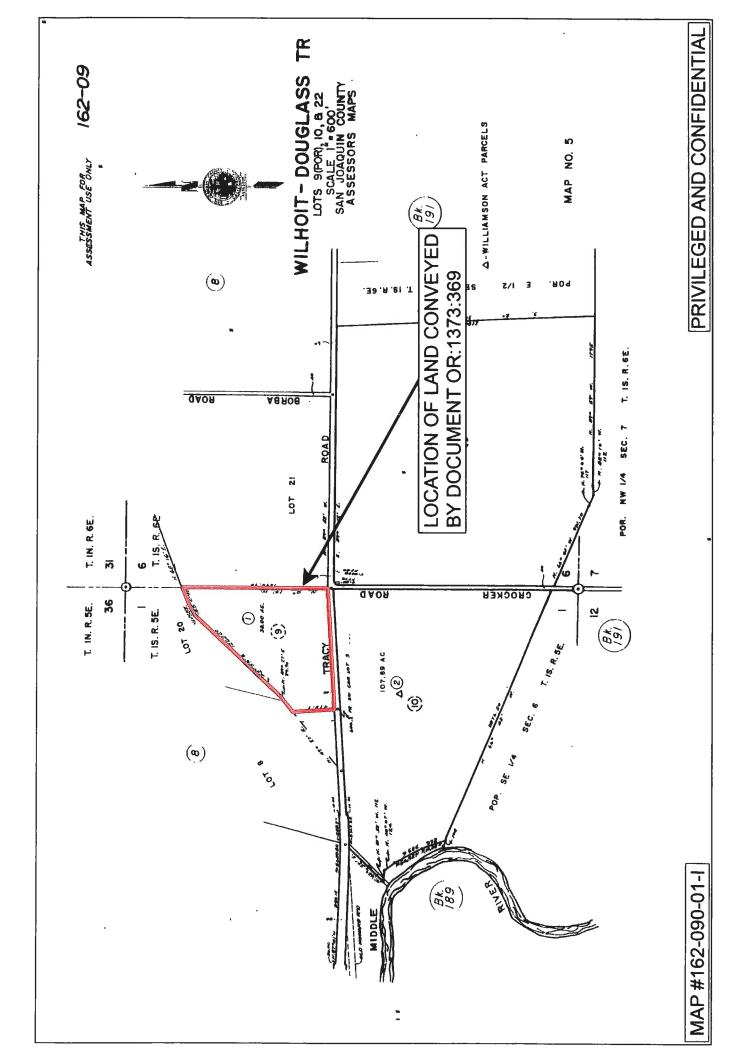
E. B. Ryan,

Hotary Public in and for the City and County of San Francisco California. the request of H. R. Youngblood, Doc. 15, 1909 at 22 minutes t

# MSS Exhibit 1I



### MSS Exhibit 1J



# MSS Exhibit 1K

parties hereto, their heirs and assigns. At the expiration, or sooner detarmination of this agreement, the parties of the second part agree to quit and surrender and leave said promines in a psaceable and proper manner. IN WITHERN WHEREOF, the parties hereto have hereunto set their hands and souls the day and year first above written. Mobert Albertson, garl. State of California, Beul. County of Alameda, ) Bu: A.E. Allington, On this 31st day of October, in the year of our Lord One Thousand Nine Hundred and Ten, before me, J.W. Clarke, a Notary Public in and for the Courty of Alameda, State of California, residing therein, duly commissioned and eworn, personally appeared Robert Alberteen, E.C. Allington, and A.E. Allington, known to me to be the persons described in and whose names are subscribed to the within instrument, and they acknowledged to me that they executed the BOME. III WITHERS WHEREOF, I have hereunto pet my hand and affixed my Official Soul the day and year in this certificate first above written. (Seal.) J. W. Clarke, Notary public in and for said county of Alameda, State of California. Recorded at Request of D.V.Marcoau, Rep. 27 1911 at 45 min past 11 clolock A.M. in Book G.Vol. 27 of Miscellaneous, page 23 Ean Josquin County Records. James H. Mroh, Recorder. John J. Anchro, Deputy. १९४८ ALL ISEN BY DEES PRESENTS: That I, the undersigned. BERTHEAU Dhirthey Max A. Benthomu, of the City of Stockton, County of San BROWN N.L. Joaquin, State of California, the owner in fee simple in "Completion of contract." the two One story frame bid ldings, situated on the West line of South American Street on Lots 9 and 11, Block 33, East of Center Street, as the said lots and block are designated on the official map of the City of Stockton, California. That on the 6" day of June, 1911, I entered into a contract with W.L. Brown, of the City of Stockton, County of Ban Joaquin, State of California, for the building of two frame buildings on the lots above described. That on the 27" day of September, 1911, the said buildings were actually completed and accepted by me as completed. Dated at Stockton, San Joaquin County, California, this 29° September, 1911, Max A. Bertheau Subscribed and sworn to before me, this 29" day of September, 1911. (Seal') John D. Maxey, Hotary Public in and for the County of Han Joaquin. state of California. Recorded at Request of Max A Bertheau, Sep. 29 1911 at 58 min past 3 o'clock P.N. in Book G. Vol 27 of Miscellaneous, page 25 San Joaquin County Records. James H.Kroh, Recorder. Fecs \$1.00. John J. Ansbro, Deputy. THIS AGREEMENT, Made and entered into the 29th, day of September. DOUGLASS MARY L. 1911, between Jessie Lee Wilhoit and Mary L. Douglass, of the WOODS IRRIGATION CO. City of Stock ton, County of San Joaquin, State of California, the "Agreement." parties of the first part, and Woods Irrigation Co. a Corporation organized and existing under the laws of the State of California, with its primipal place of business in the City of Stockton, County of Skn Joaquin, State of California, the party of the second part,

WITHESSETH: That the said parties of the first and second part for their mutual benefit and in consideration of the covenants and agreements herein contained do hereby agree as follows:

First: That in consideration that the party of the second part will operate and maintain a caral system and a drainage system through which the parties of the first part may receive

water for irrigation. And may dispose of drainage or waste waters, the parties of the first part do hereby grant in perpetuity the right to the party of the second part, to constituct, maintain, police, passed, operate, extend, widen and repair a series of canals for the purpose of irrigation and drainage, through, over and across that certain land situated in the County of Ban Jeaquin, State of California, and described as follows, to-wit:

Burgara Editar anggrey 1856 at a sada at a a s

Beginning at the common corner of Sections Eighteen (18) and Minsteen (18) Township One (1) North Range Six (6) East, Mount Diablo Dase and Meridian, and Sections Thirteen (13) and Twentyfour (24) Township One (1) North Range Five (5) East, Hount Diablo Base and Meridian, and running thence due West along the Section line 2598 feet to the center of a main irrigation canal; thence along the center line of said canal, the following courses and distances, to-wit: South 00 45' East 2631-8/10 feet; thence South 300 55' West 615 feet to the the half section line North and South through Section Twenty four (24) Township one (1) North, Range Five (5) East, yount Diablo Base and Meridian; thence South 9014.3 feet along the half section line North and South through Bections Twenty-four (24) Twenty-five (25) and Thirty-six (36) thence South 13° 41' East 78-2/10 feet; thence South 26° 11' East 61-1/10 feet; thence Bouth 48° 16' East 1232-2/10 feet; thence Bouth 52° 20' Rast 143-9/10 feet; thence Bouth 5-49' East 426-3/10 feet; thence Bouth 13-59' West 4661-8/10 feet; thence South 43-59' West 600-4/10 feet to the right bank of Middle River; thence meandering the right bank of said Middle River, up stream, to the center of the Cross Levee, between the Middle and Upper Divisions of Robert's Island; thence along the center line of said Cross leves in a South Easterly and Easterly direction to the South west comer of a certain 42-819/1000 acre tract of land, as conveyed by H.E.Williamson and Salenie Williamson, his wife, to J.W. Wilkinson, by Deed dated April 29th, 1899, and recorded in Book "A" of Deeds, Vol. 99 page 575 San Joaquin County Records; thence Northerly along the West line of said tract to the center of Section Six (6) Township One (1) South, Range Six (8) East, Mount Diablo Base and Meridian; thence East along the half section line through said Gention Six (6) to the South West corner of that certain 202.07 acre tract of land heretofore comeyed by John N.Woods, widower, and E.W.S.Woods, and Alice H. Woods, his wife, to Constance H. Dixon, a Widow, by Deed dated November 14th, 1900, and recorded in Book "A" of Deeds, Vol. 102 page 433 San Joaquin County Records; thence Northerly along the West line of said tract of land to the North West corner thereoff said North West corner of said tract being on the North line of the South half of the South East quarter of Section Thirty-one (31) Township One (1) North, Range Six (6) East, Mount Diablo Base and Meridian); thence West to the South West corner of that certain tract of land heretofore conveyed to John N. Woods, a Widower, F.W.F. Woods, and Alice M. Woods, his wife, to M.D. Eaton and W.D. Bickley, by Deed dated December, 13th, 1902, and resorded in Book "A" of Deeds, Vol 120 page 263 San Joaquir. County Records; thence North along the West line of said tract of land to the north West corner thereof; thence East along the North line of said tract of land to the section line between :Bections Twenty-nine (29) and Thirty (30) Township One (1) North Range Bix (6) East, Mount Diablo Base and Meridian; thence North on said Section line to the common corner of Sections Mineteen (19), Twenty (20) Twenty-nine (29) and Thirty (30) Township One (1) North, Range Six (6) East, Mount Diablo Base and Meridian; thence East along the Section line between Sections Twenty (20) and Twenty-nine (29) Township One (1) North, mange Six (6) Bast, Mount Diablo Base and Meridian, 1980 feet; thence North 2640 feet to the half section line East and West through said Section Twenty (20); thence West along the half Section line through Sections Mineteen (19) and Twenty (20) Township One (1) North, Range Six (6) East, Mount Diablo Base and Meridian to the South East corner of the West half of the North East quarter of said Section Mineteen (19) Township and Pange aforesaid; thence North to the section line East and West between Sections Eighteen (18) and Eineteen (19) Township One (1) Earth, Fange Six (6) East, Mount Diablo Base and Meridian; thence West along said Section line to the point of beginning, and being portion of Sections Bineteen (19) Twenty

the state of the s

(89) Thirty (30) and Thirty-she (31) in rownship One (1) North, Fange Six (6) Nest, Mount Diable Base and Meridian, and Sections Twentyfour (24) Tops: y\_fib- (88) and rmirty-six (86) Township One (1) North, Range Five (5) East, Mount Diablo Base and Meridian, and Geochian the (1) Township One (1) South, Range Five (5) East, and Section Six (6) and Seven (7) Township One (1) South Range Bix (6) Mast, Mount Diable Base and Meridian; as delineated upon that certain Map entitled "Nap of Woods Wilhoit & Douglass' Lands on Middle Div(sion of Robert's Island in the County of San Josquin, State of California, " filed in the office of the County Recorder of of the County of San Joaquin, State of California, November 4th, 1909, at 3.15 o'clock F.M Containing 3,286.37 acres, more or less.

Second? The party of the second part does covenant and agree that the parties of the first part may secure the delivery of water through the camale and ditches of the party of the second part, and that the parties of the first part may drain the excess or waste waters created by irrigation waters from the casal aparas of the passay of the second parts, into the drainage system of the party of the second part by contract, the cost and conditions to be set forth in the contract.

Third: The parties of the first part further agree that the party of the second part may have the right of ingress and egress upon, over and across the above described land for all the purposes appurtunant to the management and care of its irrigation and drainings system.

IN WITNESS WHEREOF, the said parties have hereunto set their hands and seals, and the said second party has hereunto caused its corporate name to be hereunto subscribed and its corporate seal to be hereunto affixed by its President and Secretary thereunto duly authorized the day and year first above written.

Jesnie Lee Wilhoit. Beal. Mary L. Douglass, Se By Geo. E. Wilhoit, Her Attomey in Fact. conferent

(Corp.Beal.)

Woods Irrigation Co.
By E.W.S.Woods, President.
By Geo. E.Wilhoit, Secretary.

State of Colifornia, County of Ban Joaquin,

on this 29th day of September, A.D. 1911, before me, Avis C McCloud, a Notary Public in and for the said San goaquin County, residing therein, duly commissioned and sworn, personally appeared Geo.E. Wilhoit, known to me to be the person whose name is subscribed to the within instrument as the Attorney in fact of Wary L. Douglass, and the said Geo. E. Wilhoit, adenowledged to me that he subscribed the name of Mary L. Douglass, thereto as principal and his own name as Attorney in fact.

IN WITNESS WHEREOF, I have hereunto set my hand and affixed my Official Beal, at my office in the County of Ban Jouquin, the day and year in this Certificate first above (Seal.) Avio G.McCloud, Notary Public in and for written.

said San Joaquin County, State of California. State of California, County of San Joaquin,

on this 29th day of Sertember, in the year one thousand nine hundred and eleven, before me, Avis G. McCloud, a Notary Public in and for said County and State, residing therein, duly commissioned and qualified, personally appeared E.W. S.Woods, known to me to be the President and Geo. B. Wilhoit, known to me to be the Secretary of the Corporation that executed the within instrument, and acknowledged to me that such Corporation executed the same

IN WITNESS WHEREOF, I have hereunto set my hand and affixed my Official Seal at my office in the Sounty of gan Joaquin, State of California, the day and year in this certificate first Avis G. McCloud, Notary Public in and for Land above written. San Joaquin County, State of California.

State of California, )
County of San Joaquin, ) BS:

On this 29th day of September, in the year one thousand nine hundred and eleven, before

no., Avis C.McCloud, a Notary Public in and for said County of San Joaquin, State of California, r siding therein, duly commissioned and qualified, personally appeared Jessie Lee Wilhoit, k own to me to be the person described in, whose name is subscribed to, and who executed the a nexed instrument, and acknowledged to me that she executed the same.

IN WITHESS WHELEOF, I have hereunto set my hand and affixed my Official Seal at my office 1 the City of Stockton, County of San Joaquin, the day and year in this certificate right whose written.

(Seal.)

Avis G.McCloud,
Notary Public in and

for the county of gan Josquin, State of California.

Recorded at Request of Woods Irrigation Co. Sept. 30 1911 at 16 min past 9 o'clock A.K. 14 Book G. Vol 27 of Miscellaneous, page 25 San Joequin County Records.

WCODE IRRIGATION CO.

WILHOIT JESSIE LEE. DOUGLASS MARY L.

"Agent. to furnish water."

Woods Irrigation Col and

Jessie Les Wilhoit and Mary L. Douglass,

THIS AGGERMENT, made the 20th day of September, 1911,

between the Woods Irrigation Co. a corporation, organized and existing under the laws of the State of California, the party of the first part, and hereinafter termed the Company and Jesuie Leo Wilhoit and Mary L.Douglass, of the County of San Joaquin, State of California; the second parties and hereinafter termed the consumer.

WITNESSETH: First: That in consideration of the sum of \$10.00 gold coin of the United States paid by the second parties to the first party, the receipt whereof is acknowledged, and in consideration of further sums of money hereinafter promised to be paid by the second parties, and in consideration of the reciprocal covenants herein tentained, the first party agrees under the terms, conditions, limitations, and restrictions herein stated, to furnish the second parties water, not exceeding at any one time 32.86 cubic feet per second.

The quantity of water herein agreed to be furnished by the first party to the second parties shall not exceed such quantity of water as may be required, when economically used, for irrigating that certain land situated in the County of mu Joaquin, State of California, and described as follows; and which is delineated upon a map hereunto attached. Said map sets forth said lands in sub-divisions which are numbered, and which may be hereinafter referred to in part by such numbers.

Beginning at the common corner of Sections Eighteen (18) and Mineteen (19) Township One (1) North, Range Six (6) East, Mount Diablo Base and Meridian, and Sections Thirteen (13) and Twenty-four (24) Township One (1) North, Range Five (5) East, Mount Diablo Base and Meridian, and running thence due West along the Section line 2396 feet to the center of a main irrigation count; thence along the center line of said canal, the following courses and distances. to-mit.

# MSS Exhibit 1L

. rie C. McCloud, a Motary Public in and for said County of San Jonquin, State of Unlifornia, residing therein, duly commissioned and qualified, parentally appeared Jessie Lee Vilheit, know to me to be the person described in, whose name is subscribed to, and who executed the ame, id instrument, and seknowledged to me that she executed the same.

IN WITHERS WHEREOF, I have hereunto set my hand and affixed my Official Seal at my office in the City of Stockton, County of Sen Joaquin, the day and year in this certificate first (Beal.) abbre written.

Avi- G. Mocloud, Notary Public in and

ti

for he county of San Jorquin, State of California.

Recorded at Request of Woods Irrigation Co. Sept. 30 1911 at 16 min past 9 o'clock A.M. in Book 6.701 27 of Miscellaneous, page 25 gan Joaquin County Records.

James M.Koh, Recorder. Free \$2.20. John J. And Dro. Deputy. WOODS TRREGATION CO. Contract to furnish water

between the Woods Irrigation Co.

JEBRIE LEE. DOUGLASS WARY L.

"Aunt. to furnish water."

Jessie Lee Wilhoit and Mary L. Douglass,

THIS ACCUMENT, made the 39th day of September, 1911, between the Woods Irrigation Co. a corporation, organized and existing under the laws of the State of California, the party of the first part, and hereinafter termed the Company and Jesuie Lee Wilholt and Mary L.Douglass, of the County of San Jonquin, State of California; the second para ties and hereinefter termed the consumer.

71 THE SEE TH: First: That in consideration of the sum of \$10.00 gold doin of the United ctites paid by the second parties to the first party, the receipt whereof is admissledged, and in conideration of further summ of money hersinafter promised to be paid by the vescond parties, and in consideration of the reciprocal coverants herein tentained, the first party agrees under the terms, conditions, limitations, and restrictions herein status, to furnish the second parties Water, not exceeding at any one time 32.86 cubic feet per second.

The quantity of water herein agreed to be furnished by the first party to the second parties shall not exceed such quantity of water as may be required, when economically used, or irrigating that cortain land eituated in the County of can Josquin, Otate of California, and described as follows; and which is delineated upon a map bermunto attached. Daid map sets forth said lands in sub-divisions which are numbered, and which may be hereinafter referred to in par by such numbers.

Baginning at the common comer of Sections Eighteen (19) and Mintteen (19) Township One (1) North, Range Six (5) Zast, Mount Diablo Base and Meridian, and Sections Thirtsen (13) and Twent; four (24) Township One (1) North, Range Five (5) East, Mount Diable Base and Meridian, and runnir . thence due West along the Section line 2396 fast to the center of a main irrigation canal; thence along the center line of said canal, the following courses and distances, to-wit: South \* 45' Rast 2631-8/10 feet; theme South 30\* 55' Test 615 feet to the half section line North and South through Section Twenty-four (24) Township One (1) North, Parge 71ve (5) East, Mount Lablo Rase and Meridian; thence South 9014.3 feet blong the helf section line North and South inrough Sections Twenty-four (24) Twenty-five (25) and Thirty-six (36) thence Bouth 13º 41' East 78-2/10 feet; thence South 26º 11' East 51-1/10 feet; thence South 48º 15' East 1232-2;10 feet; thence South 32\*20' Bast 143-9/10 feet; thence Bouth & 42' Zast, 426 3/10 feet; thence South 13° 59' West 4661-8/10 fart; thence South 45° 59' West 600-4/10 feet to the right ank of Middle River; theme meandering the right bank of said Middle River, up stream, ito the 'onter of the Cross Laves, between the Middle and Upper Divisions of Robert's Island; thence long the center line of said cross Levee in a Bouth Easterly and Easterly direction to the jouth West corner of a certain 42-519/1000 acre tract of land, as correyed by H. N. Wil Lameen and Seleni Williamson, his wife, to J.W. Wilkinson, by Deed datz: April 29th, lack, a 4 recorded in Book "A" of Deeds Vol. 99, page 575 San Josquin County Records; thence

(H) (H) (H) (H)

ie par-

t was

1 n

iin,

u1

.:

Fortsorty-along the West-Line of said track to they eaterwest to the plants. (1) Commiss, one (1) Solids, Market Dix Au), Mark, Mount Diable Same and Meridian; thouse East along the half section line through raid Section Six (6) to the Bruth West corner of that certain 202.07 acre that of land heratofore conveyed by John E. Woods, widowar, and E.W. S. Woods and Alice M. Woods, him wife, to Constance M. Dixon, a widow, by Deed dated November, 14th, 1900, and recorded in Book #A# of Deads, Vol 102 page 433 San Jonquin County Resords; thence Northerly along the West line of said tract of land to the Borth Wort owner thereof ( said North West corner of said tract being on the North line of the Bouth half of the Bouth East quarter of Section Thirty-one (31) Township One (1) North Range Six (6) East, Mount Diablo Base and Meridian); thence West to the fouth West comer of that certain tract of land heretofore convayed by John B. Woods, a widower, E.W.B. Woods, and Alice M. Woods, him wife, to M.D. Eston and W.D. Buokley, by Reed dated December 13th, 1902, and recorded in Book "A" of Deeds Vol 120 page 263 Ban Joaquin County Records; thence North along the West Line of said tract of land to the North West corner thereof; thence East along the North line of said tract of land to the section line between nections Twenty-nine (29) and Thirty (30) Township One (1) North, Range Six (6) gast, Mount Diable Base and meridian; thence Forth on said Section line to the common corner of sections Sineteen (12), Trenty (23) Trenty-nine (23) and Thirty (30) Township One (1) North, Range Six (C) Zant, Lorest Diatio Dame and Meridian; thence Tast along the Section line between Sections Twenty (20) and Twenty-nine (27) Fownship One (1) North, Range Six (6) East, Hount Diable Base and Meridian, 1980 feet; thence North #240 feet to the half esotion line Rant and West through said Dection Twenty (20); thence West along the half Section line through Sections Mineteen [19] and Twenty (23) Township One (1) North, Sange Six (6) Mant, Mount Diagle Base and Meridian to the South Kast corner of the West Half of the North Mast quarter of said Section Fineteen (19) Township and Pance aforesaid; thence North to the section line East and West between Problems Righteen (18) and Mineteen (19) Township One (1) North, Pange Six (6) East, Mount Dimble Empe and Keridian; thence West along said section line to the noint of beginning, and being portion of Septions Sineteen (19) Twenty (20) Thirty (30) and Thirty-one (31) in Township One (1) North, sunge Six (d) East, Mount Diable Ease and Meridian, and eactions wenty four (24) Twenty-five (25) and Thirty wix (35) Township One (1) Horth, Range Five (3) East, Mount Diable Base and Meridian, and paction One (1) Sownship One (1) South Pance Five (5) East, and gestions Six (6) and Seven (7) Township One (1) South Range Gix (4) East, Mount Diable Base and Meridian; as delineated upon that certain map entitled "Map of Woods, Without & Douglass' Lands on Middle Division of Tabert's Island in the county of San Jonquin, State of California." filed in the office of the County Recorder of the County of San Joaquin, State of California, Lovember 4th, 1909, at 3:15 o'clock P.M. Containing 3,286.37 mores, more or less.

The agreement of the first part to furnish water to the second parties hereby appressly limited to such water as may be used to irrigate the said lands above described, or any subdivision thereof. The said water shall be so furnished by the first party to the second party from the 29th day of peptember, 1911, until the 14th Cay of December, 1959, and thereafter in perpetuity.

It is unicrated and agreed between the parties hereto that this contract is not intended to and does not create or convey any lies, estate, essement, or servitude, legal or equitable, in any manuar upon or in the canal or ditch of the first party, or in or to the water flowing therein or which may hereafter them therein, nor does this contract create any equitable covered encumbering the said canals, and disposition thereof by the first party.

The rights of the second parties herein contracted for are to have the water furnished in perpetuity as provided in this contract by the first party, and in case of default of the Company to furnish water as herein agreed, where the same is caused by accident, hostile diversion, legal interference, or any act of God, the Company shall not in any way be held responsible for the damage caused by such default.

Second:- For the water herein agreed to be furnished, the consumer in consideration of the provises, hereby promised, promises and convenants to pay in gold coir of the United States to the Company or its agents as may hereafter be provided, at its or their office as follows:

Wat

1an

dim

1te

lan

and

ma ri

Wat

the

eut.

ans

800

高田

the

the

'ne

sul

OT

and

dha

GUI

wit

Con 1t

oth

the

Sho

tro

and

oth

hel

11

On the first Monday, in each September, after the first Monday in September, 1911, until the year of 1959, and on the first Monday of each September thereafter, so long as said water shall be firmished unfor said contract, the sum of \$1.00 together with that sum of money, the amount of which whall be determined as follows:

The total expense for the maintenance and replacement of the canal and structures, and the expense of the delivery of water, and of extension, and of the removal of secpage waters, after the same has reached the common out-let, or out-lete, as may be provided by the Company, and of the operation of the Company's affairs, all cost of litigation, and all other expense incidental to the operation of the canal system shall be pro-rated according to the acreage served with water by said Company and each and every acre herein above described shall contribute and pay that amount to the Company on the day as hereinabove set forth. The item of replacement shall be fixed by the Company, based upon the depreciation of the structures, and shall be kept by the Company and used for that purpose only. Should the fund created thereby, at may time, exceed the sum of the probable cost of the replacement, that particular part of the sum of money to be paid the Company shall be oritted until such a time as it would become recessoring to replanish the fund. The net revenue derived from the sale of atter to any other lands not described in this agreement shall be applied to the mainterance of the canal system and each and every acre shall receive its proportional decrease on account of such revenue.

Third: Should the consumer default in the payment of any sum or a una hermin promised to be paid at the time and in the manner as above specified, a suit may be commonded to enforce collection of the same by foreclosure and sale of the premises described above, or any sub-division thereof that may become delinquents.

The Company and the Consumer do hereby agree that the delivery of water and the maintenance and operation of the dank system shall be conducted according to a pertain set of rules and regulations, as adopted by the Company on the EYU day of first mber, 1911, and for a greater certainty a copy of the pure herein inserted and made a part of this agreement and are as follows:

There shall be an office of superintendent of canals and the holis shall serve at the pleasure of the Board of Directions, and shall receive such compensation as they may fix for his services. A part of the duties of the superintendent of canals shall be as follows:-

The duties of the superintendent of canals shall be to maintain the canal system; to supervise the delivery of the water in acco. The with the Company's rules and regulations; to make such replacements and extensions, while may include plans as I specifications, as furnished by the Board of Directors. He shall furnish and deliver monthly to the secretary of the Company, a full statement of all expenditures which shall include all labor and material used. He shall report monthly to the Company the delivery ofwater to the several Communers, giving date and place of consumption. He shall report the necessity of drainage, repair and replacement to the Board of Directors whenever it becomes evident of the necessity.

There shall be an officer of engineer, who shall serve at the pleasure of the Board of Directors and shall receive such compensation as the Board of Directors may agree upon. The duties of the engineer shall be to plan the construction of ditches, gates, etc. to report all engineering matters as the Board of Directors may direct, and to direct the Superintendent of canals in such work as the Board of Directors may instruct him.

#### GENERAL CONSTRUCTION:

The Company shall construct, maintain, and replace all main cenals, laterals, stream diversion gates, checks, drops and the side-gates as hereinafter provided, and all drainage gates, siphons, and structures necessary to suffice the complete drainage of the lands, after the water has been conveyed to the banks of the canals constructed by the Company for that purpose.

The main canal and laterals, as constructed by the Company, shall be such as to furnish water to all of the land at such places as may be seconsary to allow the subdivision of the land in tracts of 40 acres, being of the general dimensions of 10 by 20 chains, the lesser dimension sion bordering along the canal.

#### DATES , CINCK S AND STRUCTURES:

The Company shall construct all structures necessary to convey the waters through its canals and laterals and to maintain the water at such reasonable levels as to simply the land as hereinabove described, excepting therefrom such acres as are hereafter provided for, and all other tracts so situated as not to allow the placing of water upon them.

The side-gates shall be constructed by the Company and paid for by the consumer in the manner and at the time and place as hereinabove provided for the payment for the delivery of water. The Company shall have full charge and control of all side-gates and thall maintain them thereafter.

#### DUAL HAGE.

The Company shall construct and maintain drainage canals, pumps and supliances, sufficient to relieve the irrigated land of waste or surplus waters.

The cost of the construction of any drainage system, which suffices the drainage of any certain the t, under contract, shall be borne by that tract. The cost mail be promated according to acreage, and the payment for such drainage systems shall be one the and payable as provided able a for the payment of the delivery of water, and shall be an just to all of the terms and or adjations thereof.

The Company shall construct that part, or parts, of the drainings system in which more than one tract articipates and the cost shall be charges to the drainings account and shall be come propertionately by all land under this contract and all other lands coming under subsequent contracts. The Company shall have full charge of such drainings system and its maintenance the selfter shall be torne by the company.

The Consumer shall convey the water to the drainage sanal as constructed by the Company. Should it become evident that a consumer should be neglectful of the use of the water and create unnecessary seepage, the Company, at the election, may direct his method of irrigation and fix the amount of water he shall receive.

#### APPLICATION FOR WATER.

The Consumer shall make a written application for the delivery of water; said application shall be made at least five days prior to the time set forth in the application as the date of dul-very.

Should it be impossible or unreasonable for the Company to deliver the rater in accordance with the application, it will deliver the water as soon Unereniter as it is practical for the Company so to do. The Consumer must receive the water in rotation with other Consumers, should it by desmed the most practical method by the Company.

#### HANDLINGTHE GATES.

The Consumer shall not open the side-gates which furnishes water upon his or any other land or it any manner interfere or adjust the gates in the main canal or examples thereof, unless he be given written permission by the Company's superintendent to do so.

Should the Consumer violate this rule the company shall have the right to charge him for all trouble and expense incurred, and that charge shall become a part of the charge for water and relactable at the date and in the manner as specified in the contracts forwater. The Company shall be the sole judge of such trouble and expense.

#### USE OF WATER:

The Concurrer shall use the water in a most economical manner and shall not waste the water either by reglect or excessive use. Should the Consumer allow the water to demage any other property he shall be responsible for such damages and in no case shall the Company be held for such neglect.

The Consume . shall not sell or dispose of any of the water, furnished under this contract,

th any other land or person or allow the water to flow off his land upon the lands of others. Should the supply of water be diminished so that the quantity available would not furnish all of the lands with the amount desired, then in that event the quantity available shall be pro-rated according to the acreage of each Consumer. In ORDER AND MORRE. The authorized agent of the Company and his employees shall have true access at all times to the lands irrigated from the Company's Canal, to make surveys and measurements as despined in centary, to examine the flow of water, to patrol, police, repair, maintain and replace all canals and structures appartment thereto, both from the supply of irrigating waters and drainage and to use necessary earth to make to make such reappirs. Such respairs.

FOURTH: That the Consumer agrees that the Company may have the right to take charge of any camal which has been constructed by the Consumer for the purpose of supplying water to a part of his-presses, provided that the said-presses have been so subdivided as to leave a tract of land not adjacent to any canal. Then in the case of rubdivision of a tract and the sale of a part the rest, the granter shall provide means for the supplying of irrigating waters and the drainings of the tract so subdivided. The Company may at its election take possession of said supply branch and the tract so subdivided. The Company may at its election take possession of said supply branch and the tract so subdivided. The Company may at its election take possession of said supply branch and the tract so subdivided. The Company may at its election take possession of said supply branch and the tract so subdivided. The Company may at its election take possession of said supply branch and the tract so subdivided are 555.29 acres of land situated in the lett as delineated upon the may hereimable devaitor of the water in the Company's canals, and which are above the reasonable elevation of the water in the Company's canals, and which are above the reasonable elevation of the water in the Company's canals, and which are above the reasonable elevation of the water in the Company's canals, and which are the company's canal upon there "high lands" It is nutually understood that the water cannot like the Company's canal upon there "high lands?" It is hereby understood and agreed by the Company's and the Company of his intention; then and thereafter the said "high lands" at his alrotion; one different the Company of his intention; then and thereafter the said "high lands" or any part thereof, were considered and under the full conditions of this continue of this continue of the company has a sub-irrigated under the full conditions of his contract by serving written notice upon the content the bayeauth as provided for in the agreemen FOURTH: That the Consumer agrees that the Company may have the right to take charge of any upon the owner of the tract. Jixth: This agreement is to run with the land and bucome a part thereof, and shall be a lien upon the tract or any sub-division thereof; which lien may be fore-blosed to secure the payments as provided for in the agreement, and the sub-division and sale of any of all of the hereinabove described tract shall in no way effect this agreement, and the agreement find two with each and every sub-division thereof as though it were the whole.

If WITHERS REMEMBER, the said first party, termed the "Company" has caused the corporate none to be herein subgribed and its corporate seal to be herein to affixed by its president and secretary thereunto duly authorized, and the second parties have hereunto et their hands and soulse.

(Jorn-Beal.) WOLD TRUE OATON CO.

By X.W.B.Woods,
And Goo. M. Witholt, Geal.

Jessie lee Witholt, Geal.

County of San Joaquin, )

On this 29th duy of Esptembor, A.D. 1911, before me,
Avis G.McCloud, a Notary Public in and for said Ean Joaq-State of California, )88.

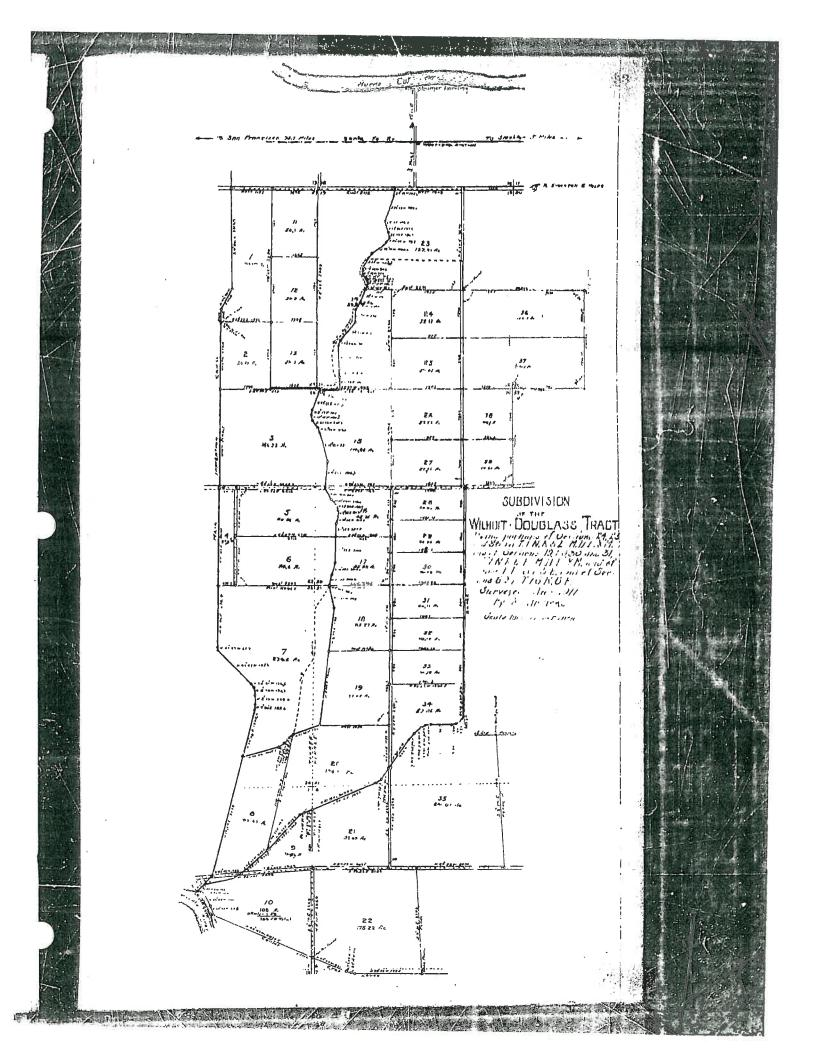
County of Sem Joaquin, )

On this 29th day of Beptember, A.R. 1911, before me, By R.L.Wilhoit Her attorney in a county of Sent Joaquin, and for said Sem Joaquin (ally openissione d and ever), personally appeared Geo.E.Vilhoit, known to me to be the person whose ware is subscribed to the within Instrument as the Attorney in fact of Mary L.Douglass, and the said Geo.E.Wilhoit, asknowledged to me that he subscribed the name of Mary L.Douglass, therete as principal and his own hand as attorney in fact. If WiThing WilkRoof, I have hereunto set my hand and affixed my official seal, at my office in the county of Ban Joaquin, the day and year in this Certificate first above written.

(Notary field.) Avis C. McCloud, Hotary Public in and for said San Joaquin County, State of California. Hitte of California,

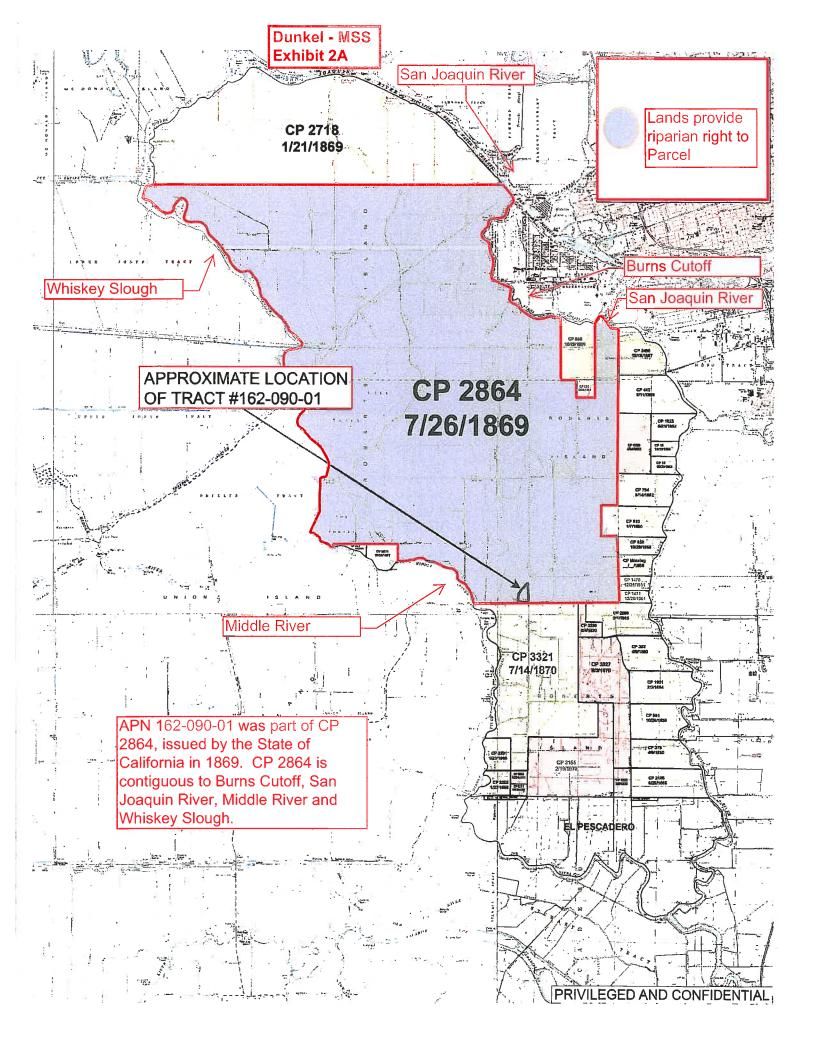
County of Ben Joaquin, ) 88: On this 29th day of September, in the year one thousand nine hunded and eleven, before me, Aris C. HoCloud, a Notury Public in and for said County and State, residing therein, duly commissioned and qualified, personally appeared 1.1. N. Woods, known to me to be the president and Geo.E. Wilhoit, known to me to be the Secretary of the Corporation, that executed the within instrument, and acknowledged to me that such Corporation executed the same. IN VITUESH WHEREOF, I have hereunto net my hand and affixed by official boal, at my office in the County of Ban Joaquin, State of California, the day and your first above written. (Scal.) Aris C. PoCloud, Do tary Public in and for said San Joaquin County, State of California. Sta w of California, inter of San Trigin, ) 88 On this 20th day of September, in the year ore thousand nim hundred and cloven, before me, Avis G.McCloud, Notary Public in and for said County of Ban Josephin, State of California, residing therein, duly commissioned and qualified, personally appeared, Jessie Lee Wilhoit, known to me to be the person described in, whose name is subscribed to , and who executed the ann xed instrument, and acknowledged to me that she executed the same IN WITHDEBS WHEREOF, I have hereunto set my hand and affixed my Official Scal, et my office in the City of Stockton, County of Ban Joaquin, the day and year in this certificate fir it above written. Avis G McClesa, (Notary Seal.) Hotary Public

in wid for the County of Ran Joaquin, State of California,

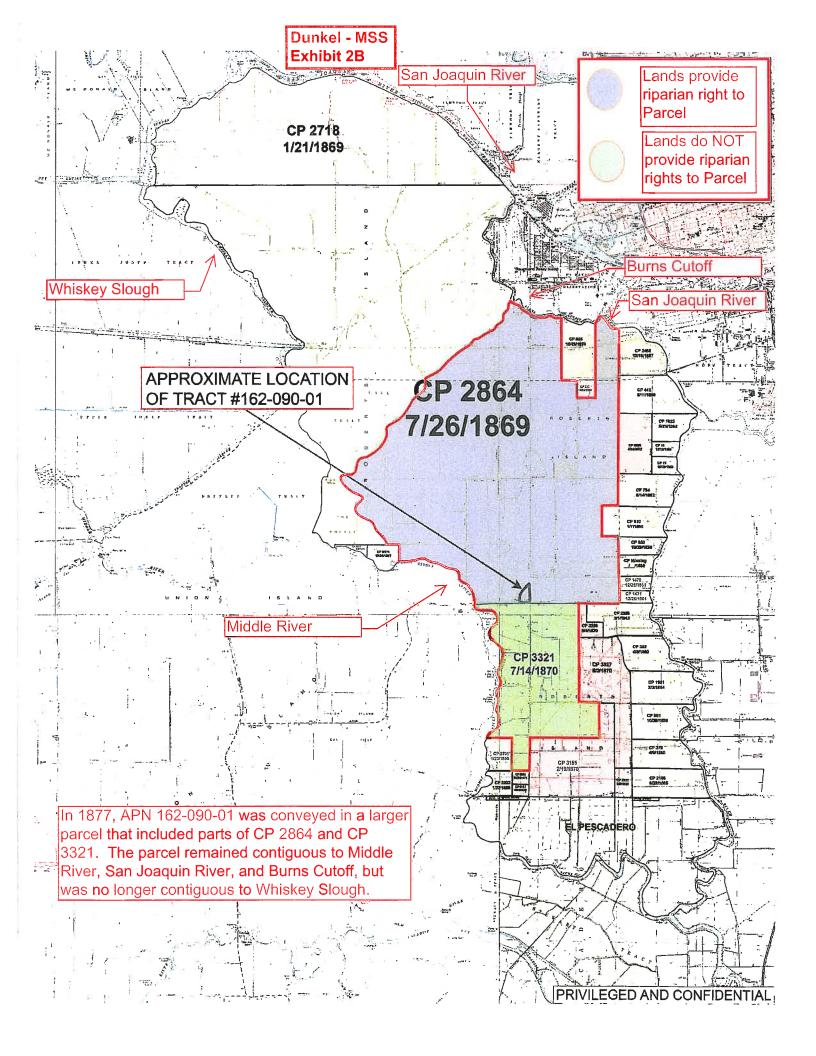


Regarded: at equest of Vilboit & Douglass, Sep. 30 1911 at 22 min 'past 9 0'clock A.M. in Book G. Vol 2' of Miscellaneous, page 20 mm Joaquin County Records H. Erch, Records Pece 48.60. John J. Ambro, Deputy.

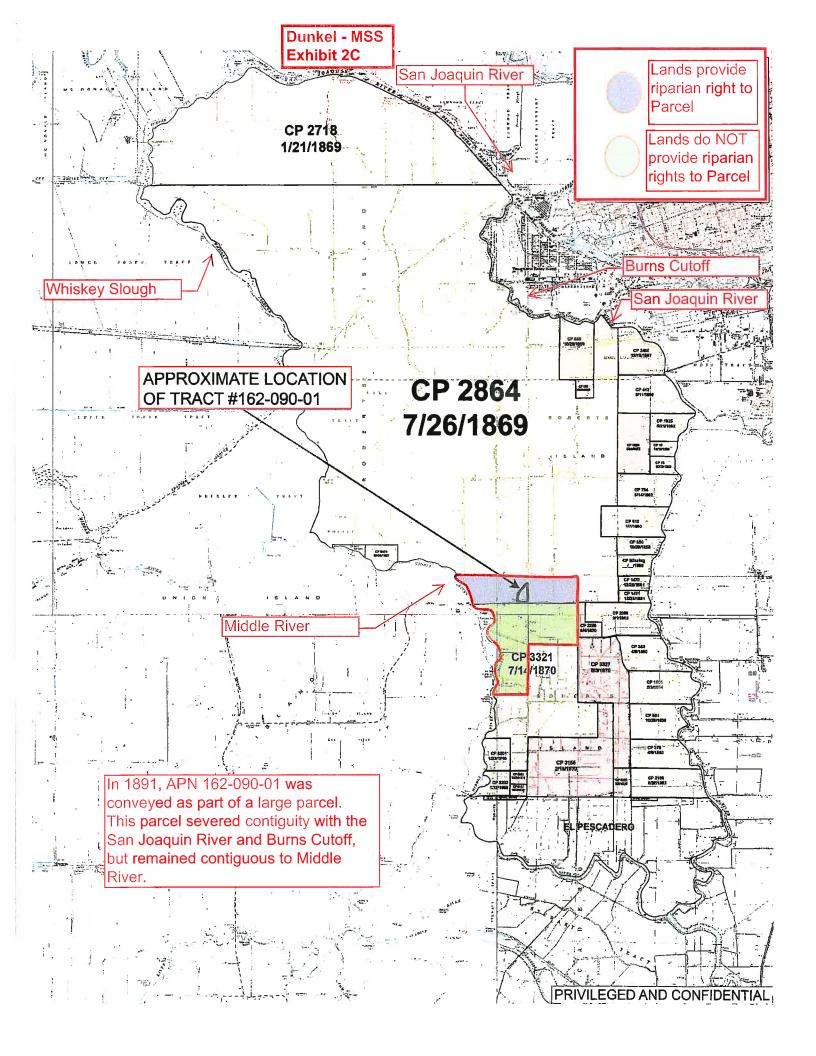
## MSS Exhibit 2A



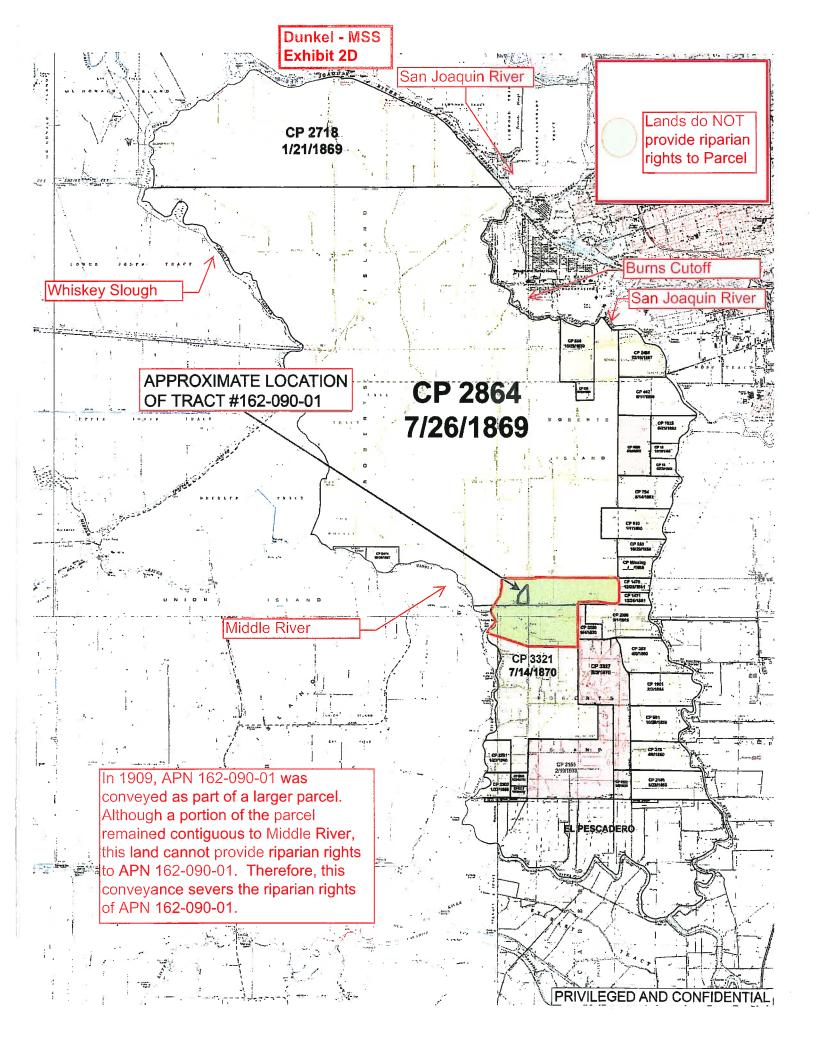
## MSS Exhibit 2B



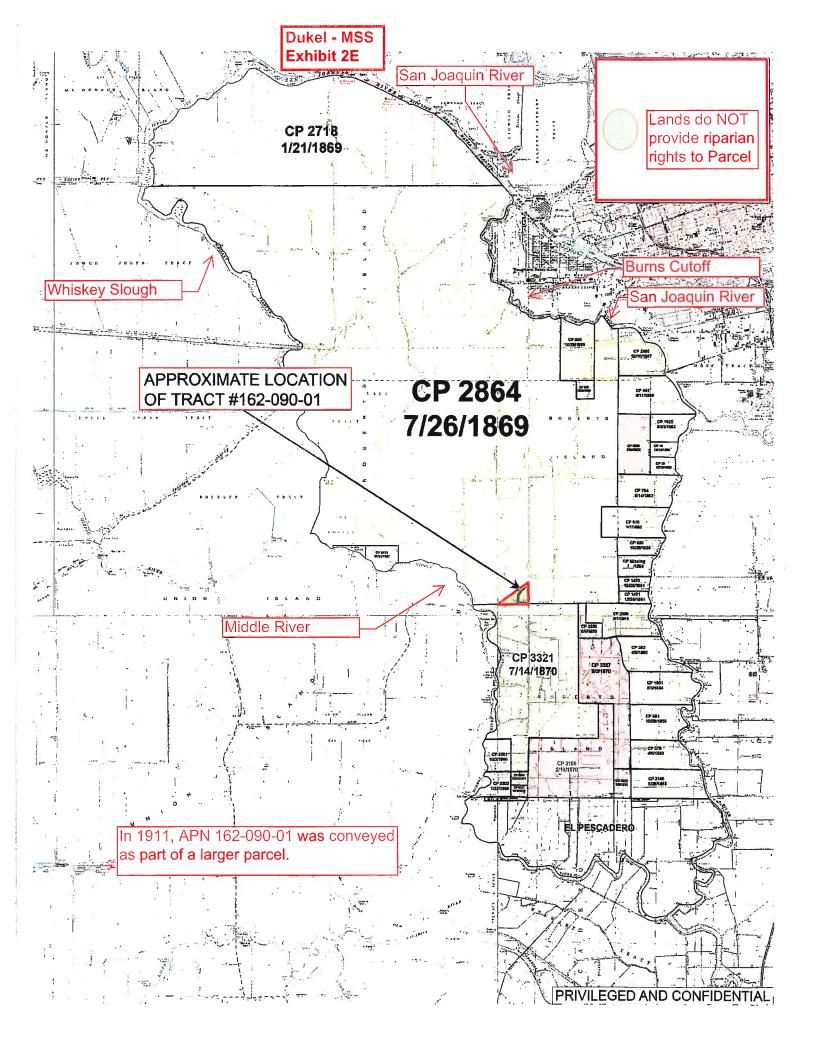
## MSS Exhibit 2C



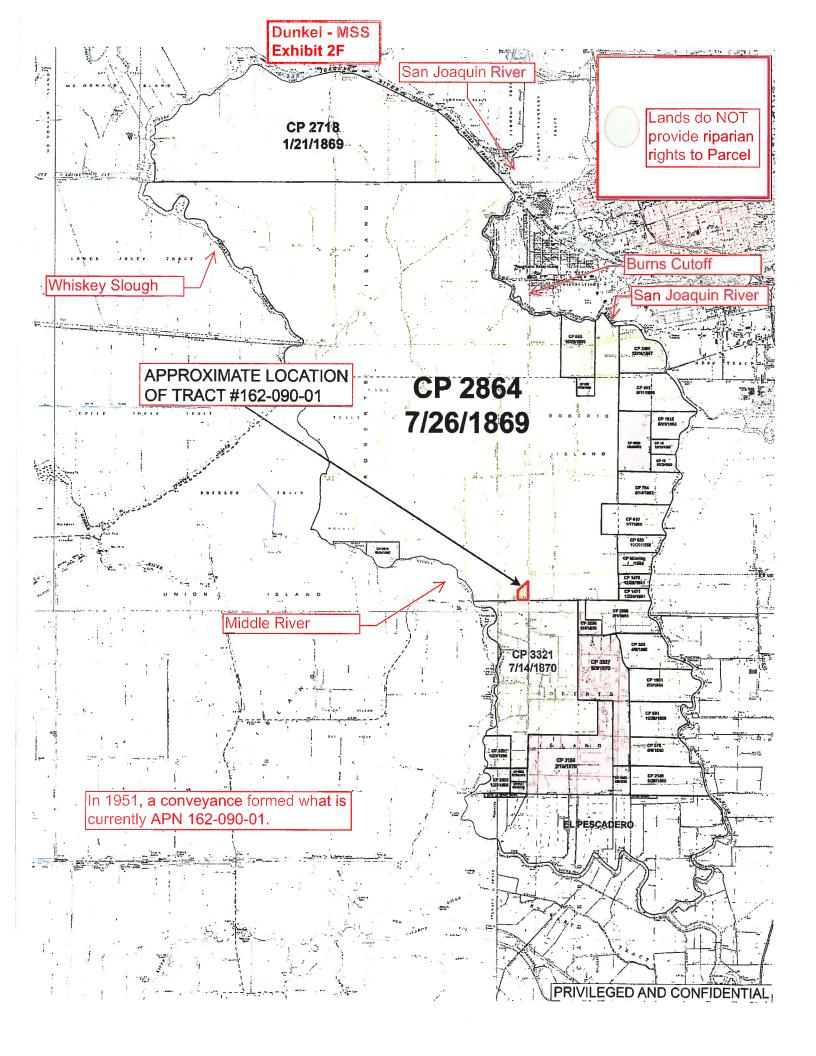
## MSS Exhibit 2D



### MSS Exhibit 2E



### MSS Exhibit 2F



# MSS Exhibit 3

| - 1 |  |
|-----|--|
| 1   | Timothy O'Laughlin, State Bar No. 116807<br>Kenneth Petruzzelli, State Bar No. 227192              |
| 2   | O'LAUGHLIN & PARIS LLP P.O. Box 9259   |
| 3   | Chico, California 95927  |
| 4   | Telephone: (530) 899-9755<br>Facsimile: (530) 899-1367   |
| 5   | Attorneys for MODESTO IRRIGATION DISTRICT  |
| 6   | Clifford W. Schulz, State Bar No. 039381<br>Stanley C. Powell, State Bar No. 254057                |
| 7   | KRONICK, MOSKOVITZ, TIEDEMANN & GIRARD   |
| 8   | A Professional Corporation 400 Capitol Mall, 27th Floor  |
| 9   | Sacramento, California 95814 Telephone: (916) 321-4500   |
| 10  | Facsimile: (916) 321-4555  |
| 11  | Attorneys for STATE WATER CONTRACTORS  |
| 12  | Jon D. Rubin, State Bar No. 196944  Valerie C. Kincaid, State Bar No. 231815  DIEPENBROCK HARRISON |
| 13  | A Professional Corporation 400 Capitol Mall, Suite 1800  |
| 14  | Sacramento, CA 95814-4413 Telephone: (916) 492-5000  |
| 15  | Facsimile: (916) 446-4535  |
| 16  | Attorneys for SAN LUIS & DELTA-MENDOTA WATER AUTHORITY   |
| 17  | BEFORE THE CALIFORNIA  |
| 18  |  |
| 19  | STATE WATER RESOURCES CONTROL BOARD  |
| 20  | ·  |
| 21  | In the Matter of Draft Cease and Desist  TESTIMONY OF PHILIP JOHNSON                               |
| 22  | Order No. 2009-00XX-DWR Against Mark and Valla Dunkel  |
| 23  |  |
| 24  | My name is Philip Johnson, I am a supervising engineering geologist at Cotton, Shires and          |
| 25  | Associates. I have over 19 years experience in the field of engineering geology, working on        |
| 26  |  |
| 27  | projects throughout California, including geologic investigations involving slope stability,       |
| 28  | seismic hazards, sea bluff retreat, groundwater, sedimentary geology, and other geotechnical       |
|     | -1-  |

### MSS Exhibit 3A

### Philip L. Johnson

Supervising Engineering Geologist

#### Registration

Registered Geologist in California, RG 6196 Certified Engineering Geologist in California, CEG 2019

#### Education

M.S., Geology: San Jose State University, San Jose, California, 1990 B.A., Geology: San Francisco State University, San Francisco, California, 1987

#### Areas of Specialty

Investigation and repair of landslides; landslide mapping and aerial photograph interpretation; subsurface investigation of landslides; geotechnical construction defect litigation support; dam site investigations; seismic hazard assessment; and sedimentary geology

#### Representative Experience

Mr. Johnson has over 19 years of experience in the field of engineering geology, working on projects throughout California. He has been involved with numerous geologic investigations involving slope stability, seismic hazards, sea bluff retreat, groundwater, and other geotechnical issues. He also regularly participates in peer review for communities in the San Francisco bay area. He has a variety of areas of expertise including:

- Geologic characterization of landslides for design of mitigation measures. He has investigated numerous landslides ranging from large, deep-seated landslide complexes to shallow colluvial landslides and debris flows.
- Landslide mapping and aerial photograph interpretation. He has mapped landslides in a wide variety of terrain utilizing both field mapping and aerial photograph interpretation.
- Subsurface investigation utilizing downhole logging of large-diameter boreholes, core logging, and trench logging methods.
- Engineering geologic aspects of surface mine reclamation with emphasis on stability of former mine slopes.
- Assessment of seismic ground shaking and fault rupture hazards for large engineered structures as well as light construction. Projects include fault rupture hazard and paleoseismic investigations on the San Andreas, Las Positas, and Valley Side faults.
- Investigation of geotechnical construction defect and building distress related to expansive soils, fill settlement, incipient slope deformation, and landsliding.
- Engineering geologic investigation of dam sites. He was Project Geologist for two potential dam sites for East Bay Municipal Utility District. He also participated in a seismic hazard investigation of

the Foothills fault system for the New Hogan Dam in the Sierra Nevada foothills. He also mapped the geology exposed during construction of a soft ground tunnel at Crystal Springs Reservoir. Recently, he conducted subsurface investigation, field mapping, and permeability testing at an existing dam on the Stanislaus River.

- Fluvial sedimentology with particular emphasis on the use of detailed fluvial architecture to evaluate tectonic basin subsidence and basin history.
- Hydrostratigraphic investigations utilizing core samples, borehole geophysical, and hydrogeologic data.

Recent projects include photogeologic and field mapping of landslides in the Ridge Basin in Los Angeles County; photogeologic mapping of fluvial geomorphic features in the San Joaquin River delta; downhole logging of large-diameter borings during investigation of landslides in the City of Richmond; inspection and evaluation of quarry slopes in Santa Clara County; investigation of an incipient landslide in Clayton; evaluation of fault rupture hazards on the east side of the Coast Ranges; investigation of debris flows in Pacifica, Lafayette, and Orinda; photogeologic evaluation of landslide and fault rupture hazards in Santa Rosa; subsurface investigation of a large, deep-seated landslide in Santa Barbara; a fault rupture hazard investigation along the San Andreas fault in Pacifica; investigation of a large, deep-seated coastal bluff failure in Daly City; subsurface investigation of a gravel quarry slope failure in alluvial and lacustrine sediments in Livermore; photogeologic and field mapping to evaluate geologic constraints to a proposed bicycle trail alignment adjacent to a large landslide complex in San Jose.

As a graduate student, Mr. Johnson studied Tertiary fluvial rocks exposed on the flanks of the Rock Springs Uplift in southwest Wyoming. Based on the spacing of fluvial channels within overbank deposits and thickening of synorogenic sedimentary packages, he was able to evaluate the timing and pattern of Paleocene to early Eocene subsidence across the southern Greater Green River Basin and relate this to thrust faulting within the Uinta and Rock Springs uplifts.

#### Professional History

Supervising Engineering Geologist, 1995-Present; Cotton, Shires and Associates, Los Gatos, California
Staff Geologist, 1992-1995; Dames & Moore, San Francisco, California
Staff Geologist, 1990-1992; Earth Sciences Associates, Palo Alto, California

#### **Professional Affiliations**

American Geophysical Union Association of Engineering Geologists Geological Society of America International Association of Sedimentologists Society for Sedimentary Geology (SEPM)

#### **Publications**

Johnson, Philip L. 2009, Landslides and geomorphic mapping along the Rodgers Creek - Healdsburg fault, Sonoma County, California: in *Proceedings of the 52nd Annual Meeting of the Association of Engineering and Environmental Geologists*, Lake Tahoe, California, p. 81

Johnson, Philip L. and David W. Andersen, 2009, Concurrent growth of uplifts with dissimilar orientations in the southern Green River Basin, Wyoming: implications for Paleocene-Eocene patterns of foreland shortening: *Rocky Mountain Geology*, v. 44, p. 1-16

Johnson, Philip L., Marcum, Dale R. 2007, The Northridge Bluff Landslide: rapid bluff retreat associated with a major coastal landslide in Daly City, California: in Schaefer, V. R., Schuster, R. L., and Turner, A. K., eds., Conference *Presentations, First North American Landslide Conference*, . Association of Environmental and Engineering Geologists Special Publication No. 23, p. 1694-1706

Johnson, Philip L., Shires, Patrick, O., 2007, Engineering geologic evaluation of quarry slopes and compliance with California's Surface Mining and Reclamation Act: in *Proceedings of the 50th Annual Meeting of the Association of Engineering Geologists*, Los Angeles, California p. 94

Johnson, Philip L., 2005, The Glen Creek Landslide: a case study in the misuse of the Jahnsian steps during hillslope development: in Ehlen, J., Haneberg, W.C., and Larson, R. (eds.) *Humans as Geologic Agents*, Geological Society of America, Reviews in Engineering Geology, v.11, no. 1, p. 111-121.

Johnson, Philip L., and Cotton, William L., 2005, The Santiago landslide and associated ridge-top graben: implications for paleoseismic landslide studies: *Environmental and Engineering Geoscience* v. 11, no. 1, p. 5-16

Johnson, Philip L. and Cotton, William R., 2003, An alluvium-buttressed landslide complex and the impact of late Quaternary sea level change on landslide topography [abs.]: in *Proceedings of the 46st Annual Meeting of the Association of Engineering Geologists*, Vail, Colorado, p. 62.

Johnson, Philip L. and Cotton, William R., 2002, The Santiago Landslide and associated ridge-top graben: implications for paleoseismic landslide studies [abs.]: in *Proceedings of the 45nd Annual Meeting of the Association of Engineering Geologists*, Reno, Nevada, p. 70-71.

Johnson, Philip L. and Cole, William F., 2001, The use of large-diameter boreholes and downhole logging in landslide investigations: in Horacio Ferriz (ed.) *Engineering Geology in Northern California*, California Department of Conservation, Division of Mines and Geology, Bulletin 210, p. 95-106.

Wallace, J.M. and Johnson, Philip L., 1999, The use of large-diameter boreholes and downhole logging techniques in landslide investigations [abs.]: in *Proceedings of the 42nd Annual Meeting of the Association of Engineering Geologists*, Salt Lake City, Utah, p. 88.

Johnson, P.L., 1990, Laramide basin subsidence and fluvial architecture of the Fort Union and Wasatch Formations in the southern greater Green River basin [abs.]: *American Association of Petroleum Geologists Bulletin*, v. 74, p. 687.

### MSS Exhibit 3B



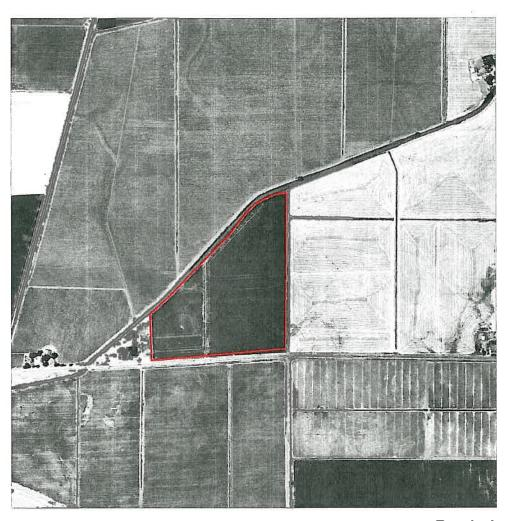
Dunkel APN 162-090-01 August 1937

### MSS Exhibit 3C



Dunkel APN 162-090-01 May 1940

### MSS Exhibit 3D



Dunkel APN 162-090-01 July 1957

# MSS Exhibit 3E



Dunkel APN 162-090-01 June 1963

# MSS Exhibit 3F



Dunkel APN 162-090-01 August 1963

# MSS Exhibit 3G




Dunkel APN 162-090-01 May 1968

# MSS Exhibit 3H



Dunkel APN 162-090-01 June 1985

### MSS Exhibit 3I




Dunkel APN 162-090-01 June 1987

### MSS Exhibit 3J



Dunkel APN 162-090-01 March 1993

### MSS Exhibit 3K



Dunkel APN 162-090-01 September 2000

### MSS Exhibit 4

| - 1 |  |
|-----|--|
| 1   | Timothy O'Laughlin, State Bar No. 116807<br>Kenneth Petruzzelli, State Bar No. 227192            |
| 2   | O'LAUGHLIN & PARIS LLP<br>P.O. Box 9259  |
| 3   | Chico, California 95927  |
| 4   | Telephone: (530) 899-9755<br>Facsimile: (530) 899-1367   |
| 5   | Attorneys for MODESTO IRRIGATION DISTRICT  |
| 6   | Clifford W. Schulz, State Bar No. 039381   |
| 7   | Stanley C. Powell, State Bar No. 254057<br>KRONICK, MOSKOVITZ, TIEDEMANN & GIRARD                |
| 8   | A Professional Corporation 400 Capitol Mall, 27th Floor  |
|     | Sacramento, California 95814   |
| 9   | Telephone: (916) 321-4500<br>Facsimile: (916) 321-4555   |
| 10  | Attorneys for STATE WATER CONTRACTORS  |
| 11  | Jon D. Rubin, State Bar No. 196944   |
| 12  | Valerie C. Kincaid, State Bar No. 231815   |
| 13  | DIEPENBROCK HARRISON A Professional Corporation  |
| 14  | 400 Capitol Mall, Suite 1800<br>Sacramento, California 95814-4413                                |
|     | Telephone: (916) 492-5000  |
| 15  | Facsimile: (916) 446-4535  |
| 16  | Attorneys for SAN LUIS & DELTA-MENDOTA WATER AUTHORITY   |
| 17  |  |
| 18  | BEFORE THE CALIFORNIA  |
| 19  | STATE WATER RESOURCES CONTROL BOARD  |
| 20  |  |
| 21  | In the Matter of Draft Cease and Desist TESTIMONY OF DAVID A.                                    |
| 22  | Order No. 2009-00XX-DWR Against Mark GOLDHAMER, Ph.D   |
| 23  | and Valla Dunkel   |
| 24  |  |
| 25  | My name is David Goldhamer, I am a retired Water Management Specialist and                       |
|     | previously worked in the Department of Land, Air, and Water Resources at the University of       |
| 26  | California at Davis. I have over 30 years experience in the fields of soil and water science. My |
| 27  | work includes investigating water management for crops, plant-water relations, regulated deficit |
| 28  | irrigation in California, water use requirements in response to sustained water deficits, and    |
|     | -1-  |

irrigation scheduling. My curriculum vitae is marked as MSS Exhibit 4A.

My testimony calculates the net irrigation requirements for Assessor Parcel Number 131-180-07, in San Joaquin County, California (Parcel) in the three years for which crop information was provided in the December 14, 2009, Draft Cease and Desist Order No. 2009-00XX-DWR Against Yong Pak and Sun Young (Draft CDO) – 2007. My calculations are summarized in MSS Exhibit 4B.

I calculated the net irrigation requirements to be 48 acre-feet of water in 2007.

The net irrigation requirements are based on estimates of total crop consumptive uses plus the leaching requirements, minus the total contribution of perched water and effective rainfall.

My calculation of net irrigation requirements are based on the following:

The Crops: In the Draft CDO, it states the Parcel was planted with corn in 2007.

Total Crop Consumptive Uses: Total crop consumptive uses are based upon (1) the 10-year mean reference crop water use values from the Manteca weather station available through the California Irrigation Management Information System ("CIMIS) program<sup>1</sup>, and (2) crop coefficient values.

<u>Effective Rainfall</u>: Effective rainfall is 50 percent of the 10 year mean (2000-2009) of total seasonal rainfall provided by the Manteca CIMIS weather station.

<u>Perched Water</u>: Contribution of perched water is based upon an assumed depth of 4 feet and root zones depths published by the United States Bureau of Reclamation's Pacific Northwest Cooperative Agricultural Weather Network,<sup>2</sup> and information on root zone depth published by the University of Tennessee Agricultural Extension Service.<sup>3</sup>

<u>Leaching Requirements</u>: The leaching requirement was estimated assuming a desired leaching fraction of 20 percent, based on *Salt Tolerance of Crops in the Southern Sacramento-San Joaquin Delta*, by Glenn Hoffman.<sup>4</sup>

<sup>&</sup>lt;sup>1</sup>CIMIS data is available online at: <a href="http://www.imis.water.ca.gov/cimis/welcome.jsp">http://www.imis.water.ca.gov/cimis/welcome.jsp</a>.

<sup>&</sup>lt;sup>2</sup> Data available from the United States Bureau of Reclamation, Pacific Northwest Cooperative Agricultural Weather Network, at <a href="http://www.usbr.gov/pn/agrimet/irrigation.html#Root">http://www.usbr.gov/pn/agrimet/irrigation.html#Root</a>.

<sup>&</sup>lt;sup>3</sup> Rutledge, Alvin D., James B. Will, Steve Bost. *Commercial Tomato Production*. Agricultural Production Service, University of Tennessee PB737 (available at http://www.utextension.utk.edu/publications/pbfiles/pb737.pdf).

<sup>&</sup>lt;sup>4</sup> Hoffman, Glenn. J. 2010. Salt Tolerance of Crops in the Southern Sacramento-San Joaquin Delta. Pp. 51-56.

### MSS Exhibit 4A

#### Curriculum vitae

Name:

David Goldhamer

Title:

Water Management Specialist

Department of Land, Air, and Water Resources

University of California, Davis

Contact Information: Kearney Agricultural Center 9240 South Riverbend Avenue

> Parlier, CA 93648 Phone: 559-903-3355 Fax 559-646-6593

Email: dagoldhamer@ucdavis.edu

Degrees:

B.S., Soil and Water Science, UC Davis, 1971

M.S., Water Science, UC Davis, 1974 Ph.D., Soil Science, UC Davis, 1980

Institution/Location: Kearney Ag. Center, 9240 S. Riverbend Ave. Parlier, CA 93648

#### Research Statement:

There continues to be high demand for information on optimizing irrigation for California's horticultural and agronomic crops. It's clear that while weather-induced droughts will continue to be a periodic problem, institutional-related restrictions in water supply due to demand from municipal and environmental interests must also be addressed. My applied research program deals with developing information on regulated deficit irrigation (RDI). This technique purposely stresses plants at stress-tolerant periods of the season in order to both reduce the consumptive use of water and not lessen but rather possibly enhance grower profit by improved fruit quality. It is a true savings of water. Additionally, I've developed information on using plant-based electronic sensors and thermal data from aerial images to detect water stress in order that RDI be more precisely imposed.

#### **International Experience:**

#### TURKMENISTAN

1998 Flood Irrigation/Water Control/Water Users Groups. Charchow, Turkmenistan, USAID/ACDI.

#### **MACEDONIA**

1994 Potential of Drip Irrigation in Macedonia. Skopje, Macedonia, USAID/ACDI. 1996 Adoption of Drip Irrigation in Macedonia. Bitola, Macedonia, USAID/ACDI.

#### **International Invited Presentations**

- 1995 Curso International de Riego. Chillan, Chile.
- 1995 Curso International de Suelo, Riego, y Nutricion. General Roca, Argentina.
- 1996 Agritech. Tel Aviv, Israel
- 1997 El Gran Debat de L'Augua. Lleida, Spain
- 1998 Olives Australia Expo. Hunter Valley, NSW, Australia.
- 1999 El Cultivo del Olivo in el Norte de Mexico. Caborca, Mexico.
- 1999 3<sup>rd</sup> International Symposium on Irrigation of Horticultural Crops. Lisbon, Portugal
- 1999 International Olive Congress. Sevilla, Spain.
- 2003 Australia Fresh Fruit Growing Company Workshop, Melbourne, Australia
- 2005 5<sup>th</sup> International Symposium on Irrigation of Horticultural Crops. Mildura, Australia

### PUBLICATIONS RELEVANT TO IRRIGATION AND WATER MANAGEMENT

- Goldhamer, D.A. and B. Faber. Irrigation in UC Citrus Production Manual. L. Ferguson (ed.). (In Press)
- Goldhamer, D.A. 2008. Irrigation management <u>in</u> UC Pistachio Production Manual. L. Ferguson (ed.). 5<sup>th</sup> edition. Chapter 13 pages 108-123.
- Iniesta, F., L. Testi, D.A. Goldhamer and E. Fereres. 2008. Quantifying reductions in consumptive water use under regulated deficit irrigation in pistachio (Pistacia vera L.). Agricultural Water Management 95(7): 877-886
- Testi, L., D. A. Goldhamer, F. Iniesta and M. Salinas. 2008. Crop water stress index is a sensitive water stress indicator in pistachio trees. Irrigation Science 26(5): 395-405.
- Goldhamer, D.A., M. Viveros, and M. Salinas. 2006. Regulated deficit irrigation in almonds: effects of variations in applied water and stress timing on yield and yield components. Irrigation Science 24:101-114.
- Goldhamer, D.A. and Beede, R.H. 2005. Effects of water stress on olive tree performance in Olive Production Manual. (2<sup>nd</sup> edition). S. Sibbett and L. Ferguson (eds.). UC-DANR Publication 3353, pp. 71-74.
- Beede, R.H. and D.A. Goldhamer. 2005. Olive Irrigation Management in Olive Production Manual (2<sup>nd</sup> edition). S. Sibbett and L. Ferguson (eds.). UC-DANR Publication 3353, pp. 61-69.
- Goldhamer, D.A. 2005. Irrigation management <u>in</u> Pistachio Production Manual. L. Ferguson (ed.). 4<sup>th</sup> edition. Pages 103-128.
- Goldhamer, D.A. and E. Fereres. 2004. Irrigation scheduling of almond trees with trunk diameter sensors. Irrigation Science 23:11-19.

- Goldhamer, D. A. and R.H. Beede. 2004. Regulated deficit irrigation effects on yield, nut quality and water-use efficiency of mature pistachio trees. J. Hort. Sci. and Biotech. 79(4):538-545.
- Fereres, E. and D.A. Goldhamer, D. A. 2003. Suitability of stem diameter variations and water potential as indicators for irrigation scheduling of almond trees. J. Hort Sci and Biotech. 78(2):139-144.
- Goldhamer, D.A., E. Fereres, and M. Salinas. 2003. Can almond trees directly dictate their irrigation needs? California Agriculture 57(4):138-144.
- Goldhamer, D.A. 2003. Irrigation Scheduling with Plant Indicators: Field Applications in Encyclopedia of Water Science. Marcel Dekker, Inc. pp. 512-518.
- Goldhamer, D.A. 2003. Irrigation Scheduling with Plant Indicators: Measurement <u>in Encyclopedia of Water Science</u>. Marcel Dekker, Inc. pp. 519-522.
- Fereres, E., D. A. Goldhamer, L. R. Parsons. 2003. Irrigation water management of horticultural crops. HortSci. 38(5): 1036-1042.
- Girona, J, M. Mata, E. Fereres, D. A. Goldhamer, and M. Cohen. 2002. Evapotranspiration and soil water dynamics of peach trees under water deficits. Agricultural Water Management 54:107-122.
- Goldhamer, D.A., T.J. Michailides, and D.P. Morgan. 2002. Buried drip irrigation reduces fungal disease in pistachio orchards. California Agriculture 56(4):133-138.
- Goldhamer, D.A., M. Salinas, C. Crisosto, K.R. Day, M. Soler, and A. Moriana. 2002. Effects of regulated deficit irrigation and partial root zone drying on late harvest peach tree performance in Proceedings of the 5<sup>th</sup> International Society on Peach. Acta Hort 592, p. 343-350.
- Goldhamer, D. A., M. Salinas, M. S. Anaya, and A. M. Elvira. 2001. Peach trees perform similarly despite different irrigation scheduling methods. California Agriculture 55(1):25-29.
- Doster, M. A. T. J. Michailides, D. A. Goldhamer, and D. P. Morgan. 2001. Insufficient spring irrigation increases abnormal splitting of pistachio nuts. California Agriculture 55(3): 28-31.
- Goldhamer, D. A. and E. Fereres. 2001. Simplified tree water status measurements can aid almond irrigation. California Agriculture 55(3): 32-37.
- Teviotdale, B. L. D. A. Goldhamer, and M. Viveros. 2001. Effects of deficit irrigation on hull rot disease of almond trees caused by *Monilinia fructicola* and *Rhizopus stolonifer*. Plant Disease 85(4):399-403.
- M. Cohen, D. A. Goldhamer, E. Fereres, J. Girona, and M. Mata. 2001. Assessment of peach tree responses to irrigation water deficits by continuous monitoring of trunk diameter changes. J. Hort. Sci. and Biotech 76(1):55-60.
- Goldhamer, D. A. and E. Fereres. 2001. Irrigation scheduling protocols using continuously recorded trunk diameter measurements. Irrig. Sci. 20:115-125.
- Goldhamer, D. A. and M. Viveros. 2000. Effects of preharvest irrigation cutoff durations and

- postharvest water deprivation on almond tree performance. Irrig. Sci. 19:125-131.
- Fereres, E. and D. A. Goldhamer. 2000. Avances recientes en la programacion de los riegos. Ingenieria del Agua 7(1):47-53.
- Goldhamer, D. A., E. Fereres, M. Cohen, J. Girona, and M. Mata. 2000. Comparison of continuous and discrete plant-based monitoring for detecting tree water deficits and barriers to grower adoption for irrigation management. Acta. Hort. 537:431-445.
- Goldhamer, D. A. and M. Salinas. 2000. Evaluation of regulated deficit irrigation on mature orange trees grown under high evaporative demand. Proceedings of the International Society of Citriculture IX Congress. Orlando, FL. December 3-7, 2000: 227-231.
- Goldhamer, D.A. 1999. Regulated deficit irrigation for California canning olives. Acta Horticulturae 474(1):369-372.
- Goldhamer, D.A., E. Fereres, M. Mata, J. Girona, and M. Cohen. 1999. Sensitivity of continuous and discrete plant and soil water status monitoring in peach trees subjected to deficit irrigation. J. Amer. Soc. Hort. Sci. 124(4):437-444.
- Mata, M., J. Girona, D. Goldhamer, E. Fereres, M. Cohen, and S. Johnson. 1999. Water relations of lysimeter-grown peach trees are sensitive to deficit irrigation. California Agriculture 53(4):17-21.
- Fereres, E., D. Goldhamer, M. Cohen, J. Girona, and M. Mata. 1999. Continuous trunk diameter recording can reveal water stress in peach trees. California Agriculture 53(4):21-25.
- Goldhamer, D.A. and M. Salinas. 1999. Black Mission fig production responds favorably to relatively heavy irrigation. California Agriculture 53(6).
- Goldhamer, D. A. 1998. Chapter 20 Irrigation scheduling for walnut orchards <u>In</u> Walnut Production Manual. D. E. Ramos (ed.). University of California Publication No. 3373. pp.159-166.
- Hanson, B.R., A.E. Fulton, and D.A. Goldhamer. 1998. Cracks affect infiltration of furrow crop irrigation. California Agriculture 52(2):38-42.
- Goldhamer, D.A., T. J. Michailides, and D. P. Morgan. 1997. Buried drip irrigation reduces alternaria late blight in pistachio. Acta Horticulturae 449(1):335-340.
- Shackel, K., H. Ahmadi, W. Biasi, R. Buchner, D. Goldhamer, S. Gurusinghe, J. Hasey, D. Kester, B. Krueger, B. Lampinen, G. McGourty, W. Micke, E. Mitcham, B. Olson, K. Pelletrau, H. Philips, D. Ramos, L. Schwankl, S. Sibbett, R. Snyder, S. Southwick, M. Stevenson, M. Thorpe, S. Weinbaum, and J. Yeager. 1997. Plant water status as an index of irrigation need in deciduous fruit trees. HorTechnology Jan.-Mar.:23-29.
- Goldhamer, D. A. 1995. Water Management of Almond Trees, In Almond Production Manual. W. Micke (ed.). University of California Publication No. 3364. pp. 171-178.
- Goldhamer, D. A. and T. Smith. 1995. Single season drought irrigation strategies influence almond production. California Agriculture, Vol. 49, No. 1, pp. 19-22.

- Goldhamer, D. A., R. H. Beede, G. S. Sibbett, R. K. Kjelgren, R. C. Phene, and D. E. Ramos. 1995. Hedgerows use more water but increase efficiency and profit in developing walnuts. California Agriculture, Vol. 49, No. 4, pp. 24-28.
- Lampinen, B. D., K. A. Shackel, S. M. Southwick, D. A. Goldhamer, W. Olson, and J. T. Yeager. 1995. Sensitivity of yield and fruit quality of French prune to water deprivation at different fruit growth stages. J. Amer. Soc. Hort. Sci. 120(2):139-147.
- Teviotdale, B. L., T. J. Michailides, D. A. Goldhamer, and M. Viveros. 1995. Reduction of almond hull rot disease caused by <u>Rhizopus stolonifer</u> by early termination of preharvest irrigation. Plant Disease 79(4):402-405.
- Goldhamer, D. A., G. S. Sibbett, R. C. Phene, and D. G. Katayama. 1994. Early irrigation cutoff has little effect on French prune production. California Agriculture. Vol. 48, No. 4, pp. 13-17.
- Gulick, S. H., D. W. Grimes, D. S. Munk, and D. A. Goldhamer. 1994. Cover-crop-enhanced water infiltration of a slowly permeable fine sandy loam. Soil Soc. Am. J. 58:1539-1546.
- Teviotdale, B. L., T. Michailides, D. A. Goldhamer, M. Viveros, L. Schmidt, and V. Hines. 1994. Cutting off irrigation early may reduce almond hull rot. California Agriculture. Vol. 48, No. 3, pp. 33-36.
- Goldhamer, D. A., J. Dunai, and L. Ferguson. 1994. Irrigation requirements of olive trees and responses to sustained deficit irrigation. Acta Horticulturae 356, pp. 172-175.
- Beede, R. H. and D. A. Goldhamer. 1994. Olive irrigation management In <u>Olive Production Manual</u>, L. Ferguson, G. S. Sibbett, and G. C. Martin, eds. University of California Publication 3353. pp. 61-68.
- Metheney, P. D., L. Ferguson, D. A. Goldhamer, and J. Dunai. 1994. Effects of irrigation on Manzanillo olive flowering and shoot growth. Acta Horticulturae 356, pp. 168-171
- Buchner, R. P., D. A. Goldhamer, and D. A. Shaw. 1994. Irrigation scheduling In <u>Kiwifruit Growing and Handling</u>, J. K. Hasey, R. S. Johnson, J. A. Grant, and W. O. Reil, eds. University of California Publication 3344. pp. 43-49.
- Goldhamer, D. A., J. Dunai, and L. Ferguson. 1993. Water use requirements of Manzanillo olives and responses to sustained deficit irrigation. Acta Horticulturae 335, pp. 365-371.
- Girona, J., M. Mata, D. A. Goldhamer, R. S. Johnson, and T. M. DeJong. 1993. Patterns of soil and tree water status and leaf functioning during regulated deficit irrigation scheduling in peach. J. Amer. Soc. Hort. Sci. 118(5):580-586
- Fulton, A. E., J. D. Oster, B. R. Hanson, C. J. Phene and D. A. Goldhamer. 1991. Reducing drainwater: Furrow vs. subsurface drip irrigation. Calif. Ag. 45(2):4-8.
- Fereres, E. and D. A. Goldhamer. 1991. Plastic mulch increases cotton yield, reduces need for preseason irrigation. Calif. Ag. 45(3):25-28.
- Fereres, E. and D. A. Goldhamer. 1990. Irrigation of deciduous fruit and nut trees. <u>ASA Monograph No. 11 Irrigation of Agricultural Crops.</u> B. A. Stewart and D. R. Nielsen, (eds.). American Society

- of Agronomy, Madison, WI. pp. 987-1017.
- Grimes, D. W., D. S. Munk, and D. A. Goldhamer. 1990. Drip irrigation emitter depth placement in a slowly permeable soil. <u>In Visions of the Future</u>. Proc. 3rd Nat'l Irrig. Sym. Am. Soc. Ag. Engr. Pub. 04-90, pp. 248-254.
- Goldhamer, D. A. 1989. Drought Irrigation Strategies for Deciduous Orchards. University of California Division of Agricultural and Natural Resources. Publication No. 21453. 15 p.
- Goldhamer, D. A. and R. L. Snyder (eds). 1989. Irrigation Scheduling -- A Guide for Efficient On-farm Water Management. University of California Division of Agricultural and Natural Resources. Publication No. 21454. 67 p.
- Grimes, D. W. and D. A. Goldhamer. 1989. Irrigating with plant-based monitoring: pressure bomb.

  <u>Irrigation Scheduling</u>. D. A. Goldhamer and R. L. Snyder (eds.). University of California Division of Agricultural and Natural Resources Publication No. 21454. pp. 19-21.
- Goldhamer, D. A., R. L. Snyder, and R. M. Hagan. 1989. Implementing an irrigation strategy on the farm. <u>Irrigation Scheduling</u>. D. A. Goldhamer and R. L. Snyder (eds.). University of California Division of Agricultural and Natural Resources Publication No. 21454. pp. 51-53.
- Post, S. E. C., T. L. Prichard, and D. A. Goldhamer. 1989. Soil moisture sampling -- gravimetric. <u>Irrigation Scheduling</u>. University of California Division of Agricultural and Natural Resources Publication No. 21454. pp. 10-11.
- Goldhamer, D. A. 1989. Irrigation scheduling with the water budget. <u>Peaches, Plums, and Nectarines-Growing and Handling for Fresh Market</u>. J. H. LaRue and R. S. Johnson (eds.). University of California Division of Agriculture and Natural Sciences Publication No. 3331. pp. 85-91.
- Alemi, M. H. and D. A. Goldhamer. 1988. Surge irrigation optimization model. TRANSACTIONS of the ASAE 31(2):519-526.
- Alemi, M. H., D. A. Goldhamer, and D. R. Nielsen. 1988. Selenate transport in steady-state, water-saturated soil columns. Journal of Environmental Quality 17(4):608-613.
- Alemi, M. H., D. A. Goldhamer, M. E. Grismer, and D. R. Nielsen. 1988. Elution of selenium from contaminated evaporation pond sediments. Journal of Environmental Quality 17(4):613-618.
- Goldhamer, D. A., M. H. Alemi, and R. C. Phene. 1987. Surge vs. continuous flow irrigation. California Agriculture 41(9&10):29-32.
- Howell, T. A., D. A. Bucks, D. A. Goldhamer, and J. Lima. 1986. Management principles irrigation scheduling. <u>Trickle Irrigation for Crop Production</u>. F. S. Nakayama and D. A. Bucks, (eds.). Elsevier Publishing Co. Amsterdam, Netherlands. pp. 241-279.
- Hanson, B., D. Lancaster, and D. A. Goldhamer. 1986. Evaluating continuous move sprinkler machines using time series statistics. Agricultural Water Management 12:87-97.
- Goldhamer, D. A. 1985. Irrigation Scheduling in <u>Walnut Orchard Management</u>. University of California Division of Agriculture and Natural Resources Publication No. 21410. pp. 102-108.

- Fischer, B. B., D. A. Goldhamer, T. Babb, and R. Kjelgren. 1985. Weed control under drip and low-volume sprinkler irrigation. California Agriculture 39(11&12):24-25. Nov.-Dec. 1985.
- Goldhamer, D. A. and C. M. Peterson. 1984. Comparison of Furrow and Linear Move Sprinkler Irrigation on Cotton Case Study. Land, Air and Water Resources Paper No. 10012. Dept. of LAWR, Univ. of Calif., Davis, CA. February 1984.

### MSS Exhibit 4B

|                     |             |          |         |             |          |              |                |                 |      |           |             | Assuming     |                 | Assuming     |
|---------------------|-------------|----------|---------|-------------|----------|--------------|----------------|-----------------|------|-----------|-------------|--------------|-----------------|--------------|
|                     |             |          |         |             |          |              |                |                 |      |           |             | May 1 to     |                 | May 1 to     |
|                     |             |          |         | Seasonal    |          | Contribution | Suggested      | Net             | Αc   |           | Seasonal    | Sep 2 Silage | Net             | Sep 2 Silage |
| Grower; Parcel Crop | Crop        | Planting | Harvest | Potential   |          | of           | Leaching       | Irrigation      | .⊑   |           | Potential   | Total        | Irrigation      | Total        |
| Acreage SJC         |             |          | Date    | Consumptive | Rainfall |              | Requirement Re | Requirement**** | *    | Estimated | Consumptive | Potential    | Requirement**** | Irrigation   |
|                     |             |          |         | Use*        |          | Water**      | Corn***        |                 | Ē    |           | Use*        | 23           |                 | Requirement  |
|                     |             |          |         | (inches)    | (inches) |              | (inches)       | (inches)        | (a)  |           | (acre ft)   | (acre ft)    | (acre ft)       | (acre ft)    |
| Dunkel              | Silage Corn | Apr 15   | Jul 13  |             | 9 9      | 0 1.7        | 3.3            |                 | 12.3 | 30.5      | 42.2        |              | 31.             | 3            |
|                     | Silage Corn | Apr 15   | Aug 17  | 23.2        | . 9      | 0 2.3        | 4.6            |                 | 19.5 | 30.5      | 58.9        |              | 49.7            | 7            |
| 38 ac               | Silage Corn | May 1    | Sep 2   |             | ) 6.1    | 0 2.3        | 4.6            |                 | 19.2 | 30.5      | 58.1        | 58.1         | 48.8            | 8 48.8       |
|                     | Grain Com   | May 1    | Sep 30  |             | . 6.1    | 0 2.6        | 5.1            |                 | 22.1 | 30.5      | 64.8        |              | .92             | 1            |

\* Based on the daily 10 year mean (2000-2009) of reference crop water use (ETo) provided by the Manteca (No. 70) automated CIMIS weather station and published crop coefficient values (KC). See individual crop sheets.
\*\*\*Based on the 10 year mean (2000-2009) of total seasonal rainfall provided by the Manteca (No. 70) automated CIMIS weather station and then assuming that effective rainfall is 50% of total.
\*\*\*\*Estimated from published root zone depths for different crops and assuming perched water located at about 4 ft depth.
\*\*\*\*Estimated assuming a desired leaching fraction of 20%.
\*\*\*\*\*Sum of potential consumptive use minus effective rainfall minus the contribution of perched water plus the leaching requirement.