Public Workshop on the Mono Lake Drought Response Considerations



Item 3: Mono Lake Current Conditions





Geoff McQuilkin, Executive Director Mono Lake Committee, *monolake.org*

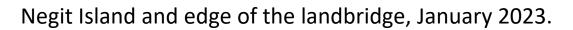




Landbridge expansion due to falling lake level, September 2022.























1962 1995



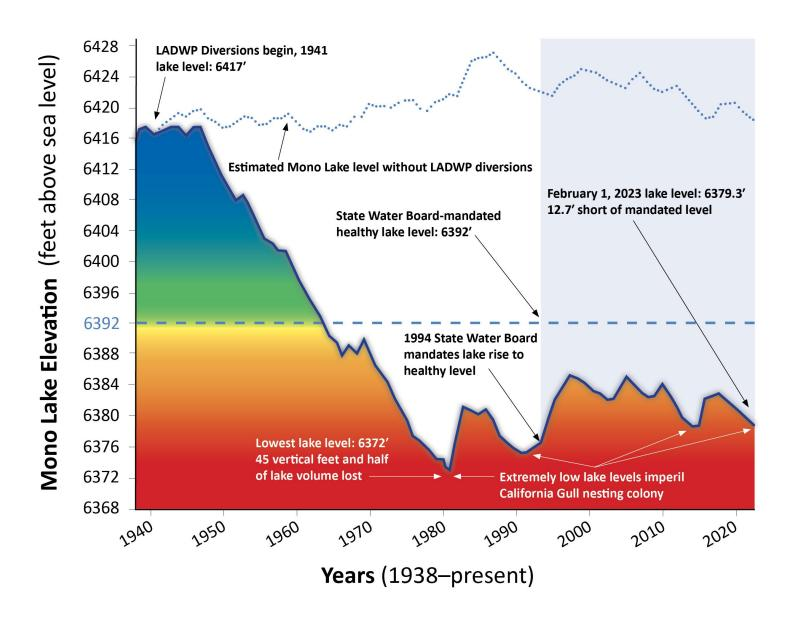


"This decision ... amends Los Angeles's water right licenses to include specified water diversion criteria which are intended to gradually restore the average water elevation of Mono Lake to approximately 6,392 feet above mean sea level in order to protect public trust resources at Mono Lake."

—State Water Resources Control Board
Decision 1631, p195
emphasis added




Mono Lake Surface Elevation



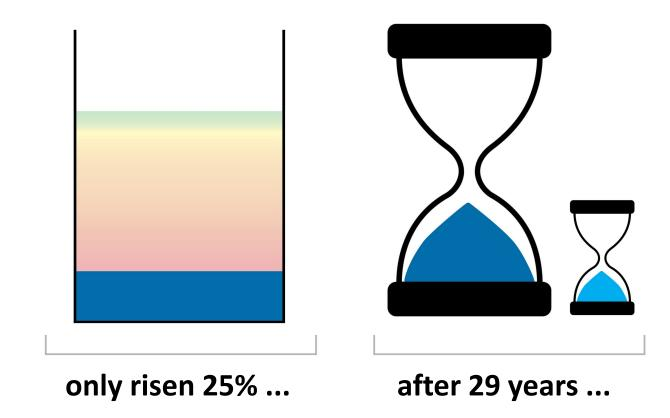



The State Water Board expected that Mono Lake would ...





Instead, as of today, Mono Lake has ...





and LADWP has received all the water the Board expected ... and more.

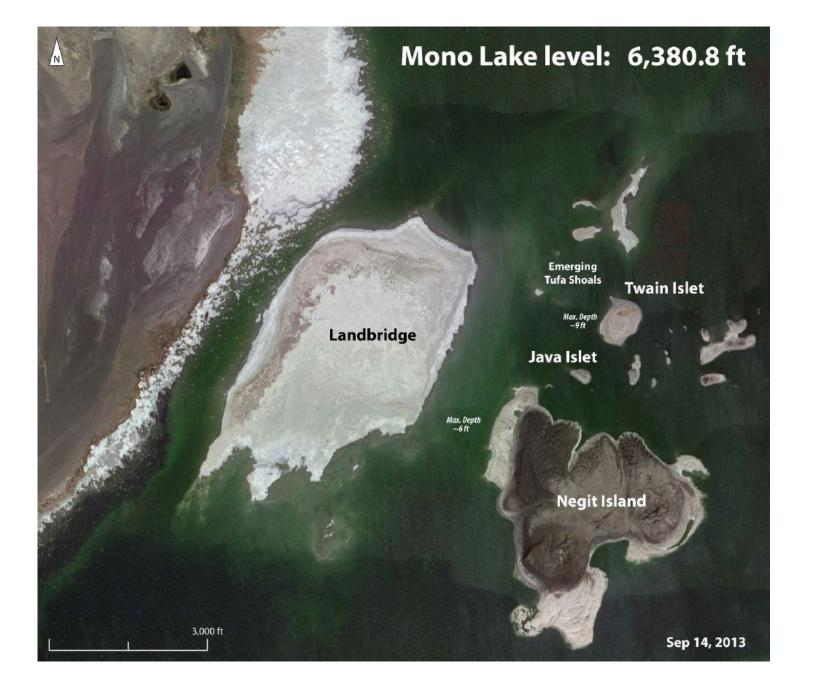




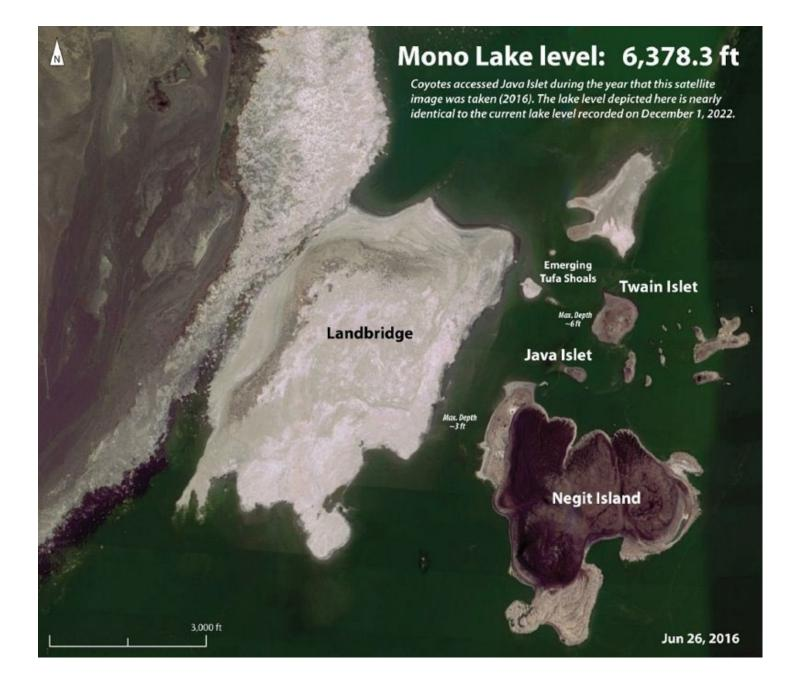


















Point Blue California Gull Project

1983-2022 — 40 Year Study

Annual Monitoring of nesting population number & productivity

Ground Based 1983–2019, Remotely Sensed 2018–2022





California Gull Population

World breeding population estimated at ~400,000 birds

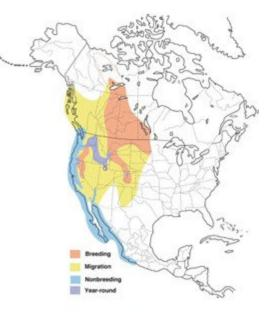
Mono Lake

45,000 in mid 1990's

28,000 in 2021

Great Salt Lake population ~100,000

South S.F. Bay population — 200 in 1980, ~50,000 in 2020







Mono Lake California Gull Population in Decline

Average loss of 285 nests per year





Terrestrial Predators are a Threat

"Nesting islands secure from predators and human disturbance are nesting gulls' greatest need" – Shuford & Ryan 2000.

- ➤ Negit supported majority of gull nests until 1979
- Land bridge connected Negit to mainland in late 1970's
- Coyotes raided colony multiple years in late 1970's until it was abandoned
- Colony moved to Negit Islets (primarily Twain in early 1980's)





Recent Evidence of Coyote Impacts to Gulls

- 2016 confirmed coyote presence on Negit & Java, suspected presence on Twain
- Lake level was 6378.2 in June 2016
- Java 439 nests in 2015, 60 nests in 2016, 0 from 2017–2022
- Accessed Negit by wading/short swim, swam at least 200 yards to Java
- Once they figure it out incentive to come back is great
- Once Negit islets are accessible there is no where left to go



Great Salt Lake Population Imperiled

- ➤ Largest Breeding Population ~100,000 birds in late 1980's
- 25% of world breeding population
- No recent survey
- Climate-change, drought, water diversion threaten ecosystem collapse



Great Salt Lake on track to disappear in five years, scientists warn

By South Kopion and Study Detroit January 6, 2023 at 7:22 p.m. 657

Without dramatic cuts to water communities, Utaly's Great Salt Lake is on track to dampear within five years, a dire new report warns, imperiling accordance and expensing millions of people to tonic dust from the drying lake hed.

The report, led by researchers of Brigham Young University and published this week, found that uncertainable water use has shrunk the lake to just 37 persons of fix factors volume. The Wint's ongoing negadrough! — a cross made worse by climate change — has accelerated its decline to rates far factor than scientists had predicted.

But current conservation measures are critically insufficient to replace the roughly 40 billion gallons of water the bale has best annually once 2000, the scientists said.

The report calls on Utsh and nearby states to curb water consumption by a third to a half, allowing 2.5, million save feet of water to flow from streams and stores directly into the hale for the next couple of years. Otherwise, it said, the Great Salt Lake is headed for inverteable collapse.

"This is a crisis," and Erigham Young University ecologist Den Abbott, a lead outlier of the report. "The ecosystem is on life support, [and] we need to have this emergency intervention to make our if doesn't daugeout."





South S.F. Bay Population

50,000 breeding birds

Population exploded after Negit Island colony abandonment in 1980

Using artificial salt pond habitat/land fills

Threat to Forster's Tern, American Avocet, Western Snowy Plover

Salt pond habitat is being converted to tidal marsh – gulls being displaced







If Not Mono Lake, then Where?



"In addition to its increasing numbers, the California Gull was not included on the current list because the main threat to the breeding population was reduced by a state water board order that will maintain lake levels at Mono Lake that will protect the state's largest colony from ground predators (Shuford and Ryan 2000, Strong et al. 2004)." Shuford & Gardali eds. 2008. California Bird Species of Special Concern





"Based on the evidence in the record, the SWRCB concludes that a lake level of 6,384 feet would protect the gulls from coyote access to Negit Island and nearby islets, and would maintain a buffer for continued protection during periods of extended drought. A water level of 6,390 would completely inundate the landbridge between Negit Island and the shore, and would provide additional deterrence to potential terrestrial predators."

—State Water Resources Control Board,
Decision 1631, p106
emphasis added





Next Steps

- 1. Hold the hearing required by D-1631 to change the diversion rules—this year.
- 2. Implement stream diversion reductions before April 1, 2024.



Los Angeles Annual Water Supply 2016–2020 Average

