Welcome to the Salton Sea Management Program Annual Workshop

waterboards.ca.gov/saltonsea

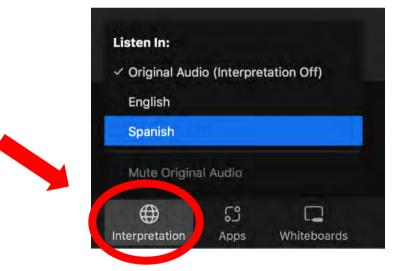
May 16, 2023

Water Boards

Language Interpretation

Live interpretation is available in Spanish

To hear Spanish audio, click the "Interpretation" globe button on the toolbar to switch audio channels

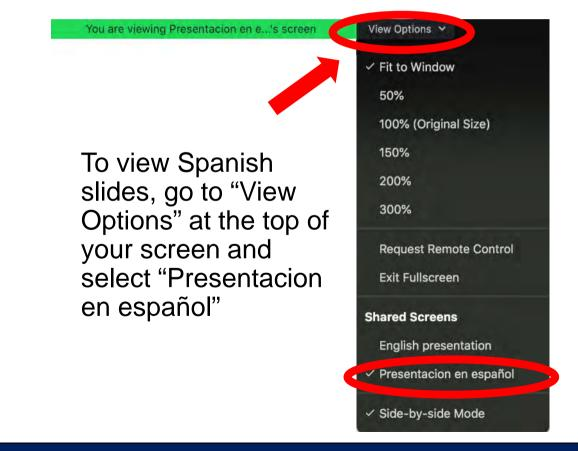


English audio will be on "Original audio"

English YouTube stream: bit.ly/yt-May16

Spanish & English streams: video.calepa.ca.gov

To provide comment: bit.ly/ss-speaker-form



Welcome to the Salton Sea Management Program Annual Workshop

waterboards.ca.gov/saltonsea

May 16, 2023

Water Boards

Opening remarks



Chairman Thomas Tortez

TORRES MARTINEZ DESERT CAHUILLA INDIANS

Opening remarks 1



Secretary Wade Crowfoot

CALIFORNIA NATURAL RESOURCES AGENCY (CNRA)

Opening remarks 2

Elected officials

6

The State Water Board's Role in the Salton Sea Management Program

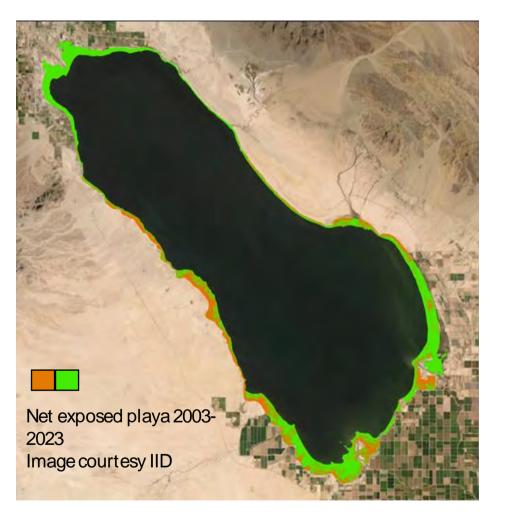
Stephanie Holstege Senior Environmental Scientist May 16-17, 2023

Water Boards

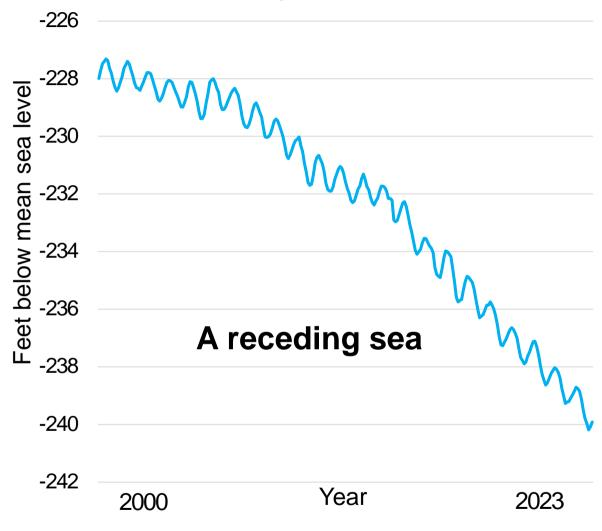
7

Conditions at the Salton Sea

Monthly Surface Elevation

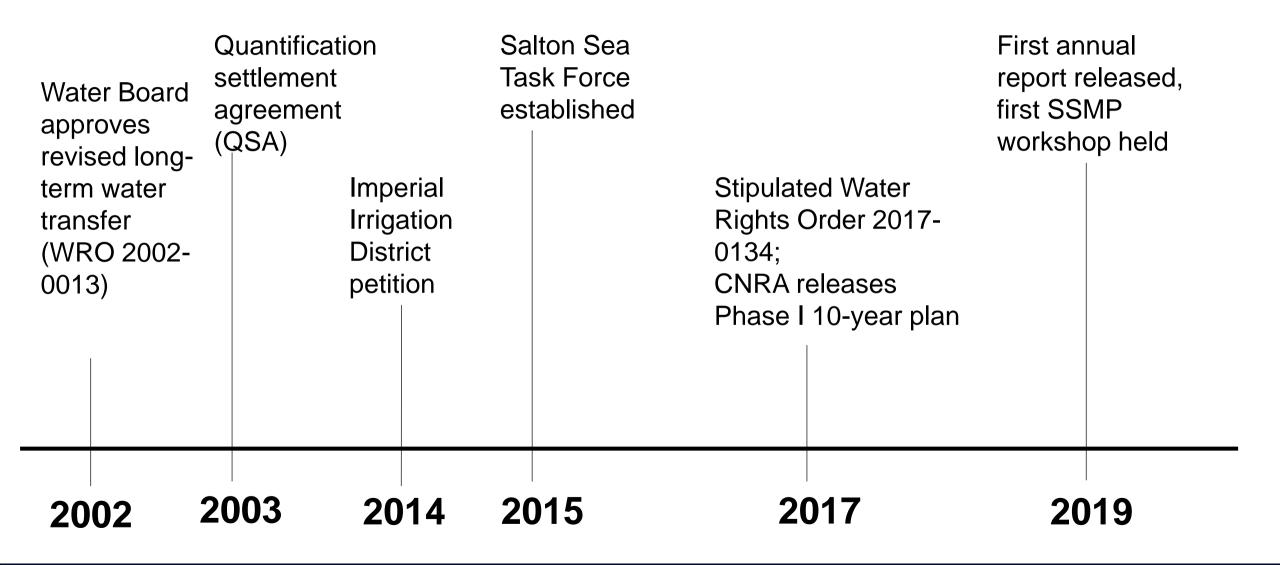


Net exposed playa: 17,400 acres (27 square miles)



Change from 2003 baseline elevation: -10.8 feet

Background of Board Actions



Stipulated Order: Conditions 24 & 25

Year	Annual acreage milestone	Cumulative acreage milestone	20.000
2018	500	500	30,000
2019	1,300	1,800	Cumulative acreage
2020	1,700	3,500	milestone
2021	3,500	7,000	20,000
2022	1,750	8,750	
2023	2,750	11,500	
2024	2,700	14,200	
2025	3,400	17,600	10,000
2026	4,000	21,600	Annual acreage
2027	4,000	25,600	milestone
2028	4,200	29,800	

11

Salton Sea Long-Range Plan

December 2022



SALTON SEA MANAGEMENT PROGRAM



Stipulated Order: Condition 26

- CNRA will develop subsequent 10-year phases of the SSMP
- CNRA will complete long-term plan by no later than December 31, 2022

Stipulated Order: Condition 28

- Requirement to Hold a Public Workshop
- Public forum of Board meetings provide opportunity for public input and brings transparency of the SSMP before the public

Required Annual Report from California Natural Resources Agency

- Completed projects and milestones achieved
- Amount of acreage of completed projects
- Upcoming projects

13

- The status of financial resources and permits
- Any anticipated departures from the annual milestone targets
- Progress toward development of the long-term plan

Salton Sea Management Program 2023 Annual Report

Year	Annual acreage milestone	Acres completed (wildlife & dust suppression)	Date report submitted to State Water Board
2018	500	0	March 15, 2019
2019	1,300	0	February 24, 2020
2020	1,700	755	March 5, 2021
2021	3,500	522 (1,000-2,000)*	February 24, 2022
2022	1,750	290	March 22, 2023



*Reported values differ in 2022 and 2023 reports

Written Comments

Written comments on the annual report were due by May 2nd.

We received 5 comment letters which are available on our website or by request

Workshop Agenda

May 16th, 12:00 - 4:00pm

- Opening remarks
- Salton Sea Phase 1 Update
- Panel 1: Hydrology and Colorado River Drought
- Panel 2: Habitat and Wildlife
- Overview of Monitoring Implementation Plan
- Public comments

May 17th, 5:00 – 9:00pm

- Overview of Community Needs Strategy
- Panel 3: Air Quality and Public Health
- Panel 4: Water Quality
- Panel 5: Community Voices and Projects
- Recap of Long-Range Plan
- Feasibility Study Process
- Public comments

The State Water Board's Role in the Salton Sea Management Program Stephanie Holstege Senior Environmental Scientist

<u>Stephanie.Holstege@waterboards.ca.gov</u> waterboards.ca.gov/saltonsea

Water Boards

Salton Sea Management Program

Phase 1 Update

May 16, 2023





Presentation Overview

- SSMP General Overview
- SSMP Project Delivery
- Partnerships and Community Engagement
- Planning and Next Steps





SSMP General Overview



Salton Sea Management Program Agencies









- Collaborative efforts with the SSMP are underway to implement projects.
- The state is committed to construct nearly 30,000 acres of habitat and dustsuppression projects by 2028 through SSMP 10-Year Plan
- Nearly 6,000 acres of project work are now underway and an additional 8,000 acres of projects are planned for implementation by 2024.
- A Long-Range Plan was developed this year to provide vision beyond the 10-year plan

What is Happening to Improve Conditions?





- Drive the implementation of the Phase I: 10-Year Plan.
- Work with federal partners and the Salton Sea Authority (SSA) to develop and complete the *Imperial Streams Salton Sea and Tributaries Feasibility Study* to identify actions for long-term restoration of the Sea.
- Strengthen partnerships and institutionalize inclusive community engagement.

Key Priorities of the Salton Sea Management Program







CALIFORNIA NATURAL RESOURCES AGENCY Annual Report on the Salton Sea Management Program

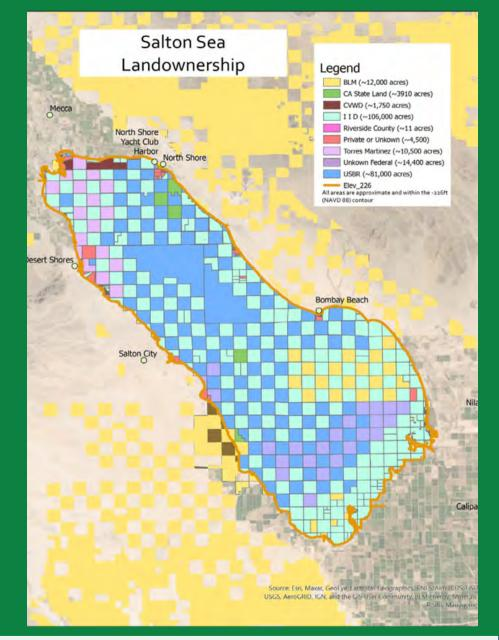
March 2023

- 25
 - Dust from exposed lakebed may affect air quality and public health for surrounding communities.
 - Increased salinity in the waters of the Sea is unable to sustain many forms of aquatic life.
 - Habitat values are being lost, including for several bird species on the Pacific Flyway.
 - Drought and Water availability

Salton Sea Challenges

Land Access remains an Important Driver of Project Timelines

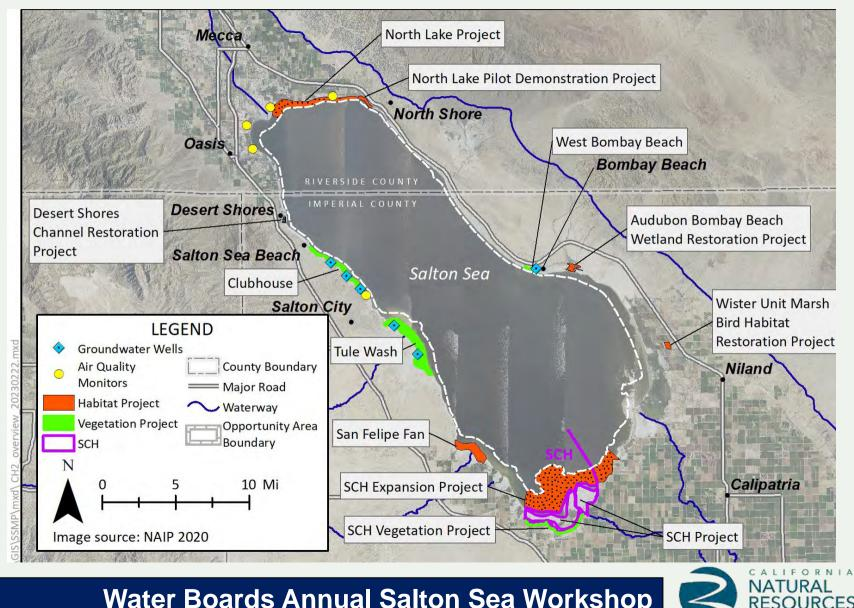
- Collaboration with landowners is critical to land access.
- Lack of state-owned lands and the checkerboard land ownership creates some challenges affecting planning and project delivery
- The Salton Sea Commitment Agreement will allow the Department of Interior, IID, and CVWD to establish programmatic land access agreements to implement projects timely at the Sea.







Salton Sea Projects in Progress



SSMP Project Delivery





- State's first large-scale project at the Sea.
- 4,100-acre project will create a network of ponds and wetlands to provide important fish and bird habitat.
- Chosen because the southern end of the Sea will experience some of the earliest lakebed exposure given its shallow depth.

Species Conservation Habitat (SCH) Project Overview








Species Conservation Habitat (SCH) Project

- State awarded contract to Kiewit Infrastructure West Co. in September 2020.
- Construction began in January 2021.
- Major construction has been completed.
- On schedule to be completed by the end of 2023.
- Dust suppression maintained during project construction.

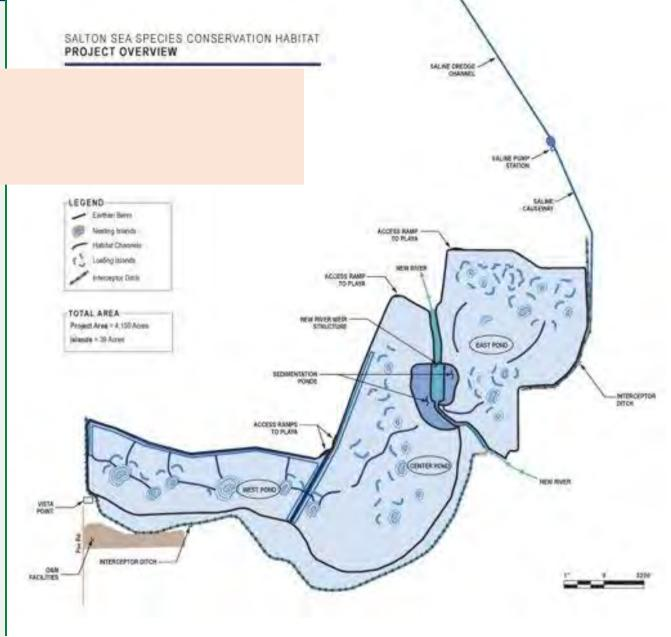



















The causeway connecting the saline pump station to the habitat ponds has been completed.





New River Diversion Structure







New River Diversion Structure



SCH Construction Update



All berms, nesting and loafing islands are complete. Major earth moving activities are also complete






Vegetation Enhancement Projects

The goal of these projects is to suppress dust in exposed lakebed areas around the Salton Sea through native vegetation establishment and enhancement of existing vegetation stands.

Projects total ≈1,700 acres

- Clubhouse 400 acres
- Tule Wash 1,215 acres
- West Bombay Beach 90 acres








Vegetation Enhancement Projects 1







Vegetation Enhancement Project Concept









Vegetation Enhancement Projects 2







Projects in Planning Phases

- SCH Expansion Project (≈ 7,000 acres of aquatic)
- North Lake Project Full Lake
 (≈ 1,615 acres of aquatic)
- 3. San Felipe Fan Project (660 acres of vegetation)
- Wister Unit Marsh Bird Habitat Restoration Project (≈ 150 acres of aquatic)
- 5. SCH Vegetation Project(≈ 600 acres of vegetation)

Collaborative Projects with SSMP Support

Audubon Bombay Beach

Wetland Enhancement Project

(832 acres of aquatic)

- North Lake Pilot Demonstration Project
 (≈ 160 acres of aquatic)
- Desert Shores Channel Restoration
 Project (≈ 30 acres of aquatic)







Audubon Bombay Beach Wetland Enhancement Project (832 acres)

- In coordination with Audubon
- Located adjacent to the Bombay Beach community
- The project aims to stabilize, preserve, and enhance an existing emergent wetland
- First SSMP project to receive a CEQA statutory exemption for restoration projects
- Key next steps for this project include:
 - Audubon to secure additional funding
 - Develop design and land access agreements
 - Permitting initiated







North Lake Pilot Demonstration Project (160 acres)

- In partnership with Salton Sea Authority and Riverside County
- The project will create both shallow- and deep-water habitat near the North Shore Beach and Yacht Club Community Center
- A two-year agreement was signed with Dudek Consulting for design and engineering services
- A water supply analysis was completed, initial land access was obtained, survey work began







Desert Shores Channel Restoration Project (≈ 30 acres)

- Collaborating with Imperial County, Reclamation, and SSA
- Located adjacent to the Desert Shores community in the marina that has become disconnected from the Sea
- The project will refill the five southernmost boat channels in the Desert Shores Marina
- Key next steps for this project include:
 - SSA to hire a consultant to develop the project
 - Gain site control
 - Complete permitting processes







- QSA Projects led by IID
- Torres Martinez Wetland and Vegetation Restoration
- New River Improvement Project (City of Calexico with State Funding)
- Middle Salt Creek Tamarisk Removal (Living Desert Zoo and Gardens)

Non SSMP Projects led by Partner Organizations





45

Partnerships and Community Engagement





SSMP Partners

- Alianza Coachella Valley
- Audubon California
- Cabazon Band of Mission Indians
- California Air Resources Board
- California Energy Comission
- California State Parks
- Coachella Valley Water District
- Colorado River Regional Water Quality Control Board
- Comite Civico Del Valle
- Defenders of Wildlife
- Imperial Irrigation District
- Imperial County

- Imperial County Air Pollution Control District
- Konkuey Design Initiative
- Leadership Counsel for Justice and Accountability
- Loma Linda University School of Public
 Health
- Natural Resources Conservation Service
- Pacific Institute
- Riverside County
- Salton Sea Action Committee
- Salton Sea Authority
- Salton Sea Coalition
- San Diego County Water Authority

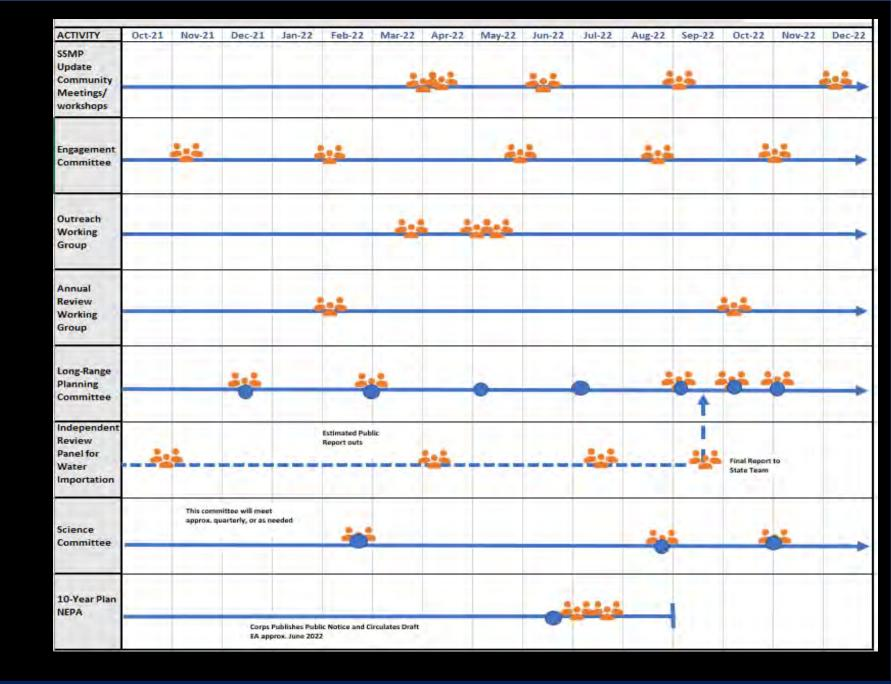
- Save Our Sea/EcoMedia Compass
- Sierra Club California
- South Coast Air Quality Management District
- State Water Resources Control Board
- Torres Martinez Desert Cahuilla Indians
- US Army Corps of Engineers
- US Bureau of Land Management
- US Bureau of Reclamation
- US Fish and Wildlife Service
- US Geological Survey






2021-2022 SSMP Public Engagement Schedule

Public Meeting Committee Meeting







- The Strategy identifies core needs for the Salton Sea communities and outlines recommendations for the SSMP, its state partners, local government, and others in the Salton Sea region to advance community needs.
- Vital needs identified by communities and addressed within the Strategy include the following:
 - Tribal partnerships and consultation
 - Equitable outdoor access
 - Public health
 - Workforce and economic development
 - Climate Resilience
 - Transportation
 - Broadband access

The Salton Sea Community Needs Strategy





Developing the Strategy

- Informed by the community's lived experience and expertise.
- Reviewed public comments and reports from over the last decade on the Salton Sea.
- Convened a Salton Sea Regional Community Benefits Working Group.
- Direct community outreach and engagement.









Planning and Next Steps







Phase 1: 10-Year Plan

- The SSMP Team continues to work with the Corps and the federal cooperating agencies to complete the NEPA EA for the Phase I: 10-Year Plan.
- Draft EA published in June 2022, and a revised final version is planned for release in Summer 2023.
- At completion of EA, we will identify the planned comprehensive suite of 29,800 acres of projects







Monitoring Implementation Plan (MIP)

- Regional-scale monitoring plan for Salton Sea ecosystem
- Describe monitoring activities to measure conditions of water, air quality, land cover, biological resources, and socioeconomics
- Provides a framework for future projectscale monitoring plans
- Completed and translated
- Posted at SSMP Website







Phase 2: Long-Range Plan

- The Salton Sea Management Program prepared this draft Long-Range Plan (LRP or Plan) to comply with State Water Board Revised Order WR 2002-0013.
- Developed with support from Tribal leadership, community-based organizations, and local, state, and federal agencies, the draft plan identifies concepts for long-term restoration of the Sea beyond the scope of the SSMP's Phase 1: 10-Year Plan.

Salton Sea Long-Range Plan

Public Draft



SALTON SEA MANAGEMENT PROGRAM







The goal of the LRP is to protect or improve air quality, water quality, and wildlife habitat to prevent or reduce health and environmental consequences anticipated from the long-term recession of the Salton Sea.

To achieve this goal, the following objectives must be met:

- Protect or improve air quality to reduce public health consequences
- Protect or improve water quality to provide opportunities for beneficial uses and reduce environmental consequences
- Restore long-term stable aquatic and shoreline habitat to historic levels and diversity of fish and wildlife that depend on the Salton Sea.

Goal and Objectives of the LRP





Cost-Share Agreement



Signatories of a Cost-Share Agreement

G. Patrick O'Dowd, Executive Director/ General Manager, Salton Sea Authority (Left); Col. Julie Balten, Commander, Los Angeles District, U.S. Army Corps of Engineers (center); Cindy Messer, Lead Deputy Director, California Department of Water Resources (Right).





- Authorized for Appropriation: \$682.4 million (as of 9/30/2022)
- Additional Anticipated Funding Sources
 - Salton Sea Commitment Agreement from US Department of Interior.
 - \$20 million in near-term funding
 - Up to \$228 million over the next four years from the U.S. Bureau of Reclamation, <u>contingent on water</u> <u>conservation measures</u>.
 - Senate Bill 125. Excise tax on lithium extraction.
 - 20% for maintenance and development of Salton Sea restoration projects.

Funding Status and Planning





Looking Ahead

- Completing the Phase I: 10-Year Plan projects now in progress. Advance habitat and dust suppression projects to meet the cumulative State Water Board acreage targets.
- Work will continue with the Corps and other cooperating agencies to finalize the EA and to establish the Letter of Permission procedures to start developing projects.
- Continue to work with partner landowners to expedite and develop programmatic land access agreements.
- Continue to support the Corps on the Salton Sea Feasibility Study.









https://saltonsea.ca.gov/



Email the SSMP team at: <u>cnra-saltonsea@resources.ca.gov</u>

Thank you!

15 minute break

Panel 1: Hydrology and the Colorado River Drought

Colorado River Solutions and Challenges: The Impact of Drought and Conservation at the Salton Sea

> Michael Cohen, Pacific Institute SWRCB Salton Sea Workshop May 16, 2023

Colorado River Solutions and Challenges

Michael Cohen Facilitator, Pacific Institute Senior Associate

Jacklynn "Jaci" Gould Lower Colorado Basin Bureau of Reclamation Regional Director
Chris Harris Colorado River Board of California Executive Director
Tina Shields Imperial Irrigation District Water Department Manager

Upper and Lower Basins

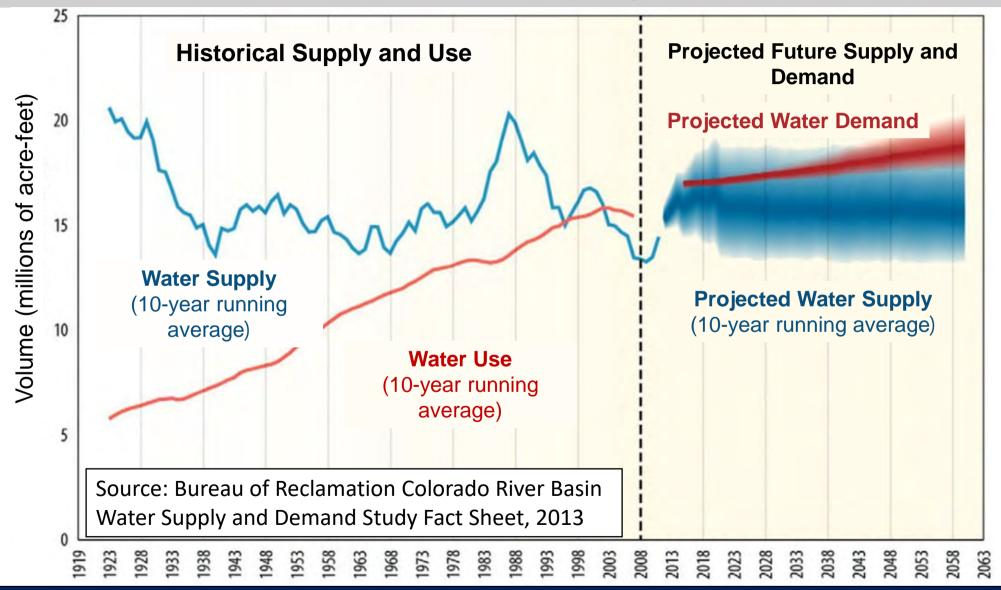




Recent Colorado River Agreements

- Interim Surplus Guidelines (2001)
- Quantification Settlement Agreement (2003)
- Shortage Guidelines/Reservoir Operations (2007)
- IBWC Minutes 316-323 (2010-2017)
- Drought Contingency Plan (2019)
- 500+ Plan (2021)
- SEIS (spring/summer 2023)

66 Historical Supply and Use and Projected Future Colorado River Basin Water Supply and Demand





— BUREAU OF — RECLAMATION

Jaci Gould

US BUREAU OF RECLAMATION

WY-2023 Operations, Draft SEIS, Post-2026 Process Chris Harris, Colorado River Board





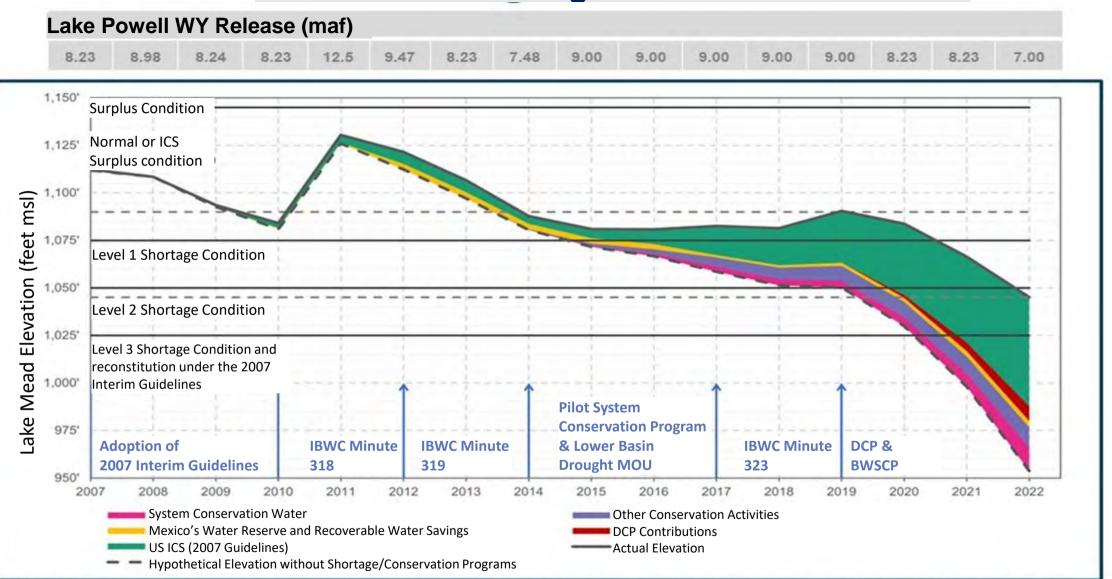
WY-21/22 and the Call to "Protect Critical Infrastructure"

- 2020-2022 lowest consecutive years of inflow on record.
- WY-21, Upper Basin "emergency" drought ops. releases was provided.
- WY-22, the annual Glen Canyon Dam release reduced by 480 KAF and an additional 500 KAF drought ops. release was provided.
- In June 2022, USBR called for "2-4 MAF of annual water use reductions".
- In November 2022, USBR announced intention to prepare SEIS to evaluate potential modifications to the 2007 ISG.



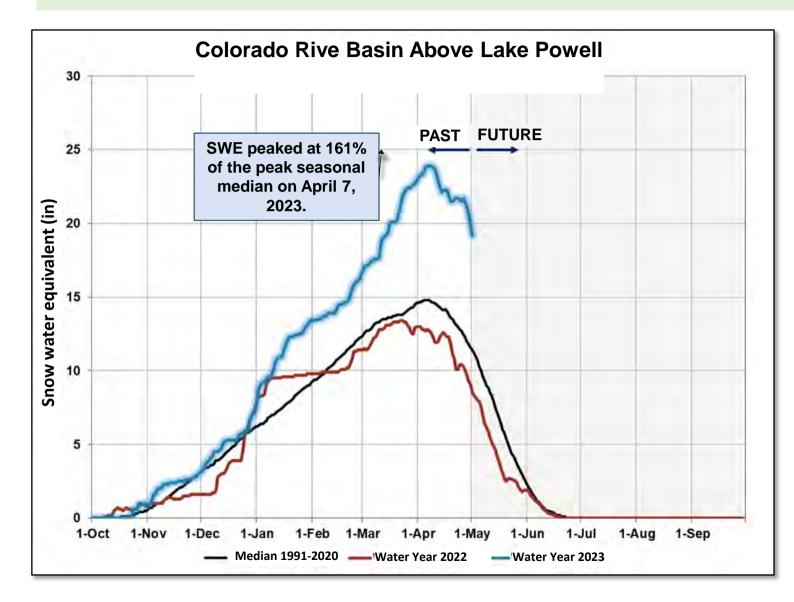


Lake Mead Storage and Conservation 1



¹End of calendar year 2022 balances of U.S. ICS and Mexico's Water Reserve, system conservation water, and other voluntary contributions to Lake Mead are provisional and are subject to change.

Water Year Snowpack and Precipitation¹ as of May 1, 2023



71

Colorado Basin River Forecast Center

Dated April 17, 2023

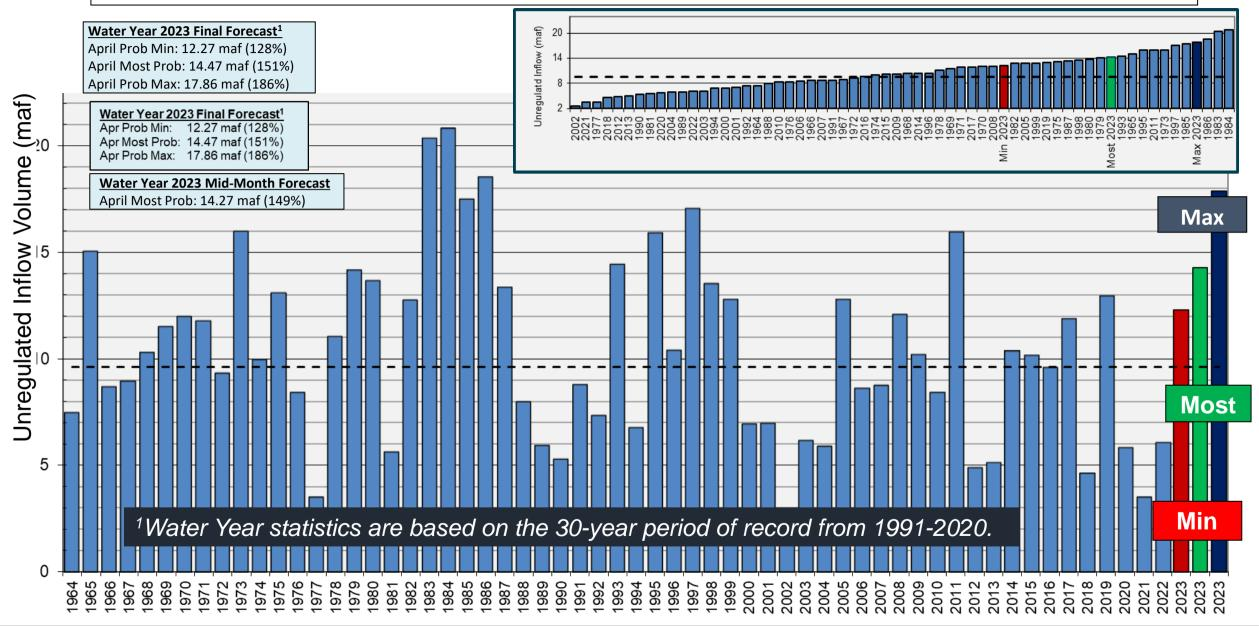
Lake Powell Unregulated Inflow Forecast	maf	% of Average
April – July 2023	11.10	174%
Water Year 2023	14.27	149%

Water Year 2023 Precipitation (year-to-date)= 124 % of Average

Current Snowpack= 164% of median

¹Statistics are based on the 30-year period of record from 1991-2020.


Lake Powell Water Year Unregulated Inflow 1964- April 2023



Colorado River Basin Storage as of April 2023

Reservoir	Percent Full	Storage (maf)	Elevation (feet)					
Lake Powell	24%	5.54	3,524.99					
Lake Mead	29%	7.66	1,049.69					
Total System Storage	34%	19.80						

Total system storage: 34% of capacity, or 20.45 maf in storage, at this time last year.



Next Steps

Supplemental EIS to modify 2007 ISG

- Could provide additional technical and/or administrative actions to protect the reservoir system.
- Actions could be implemented as soon as August 2023.
- Three alternatives: No Action and Action Alts. 1 & 2.
- Lower Basin States working to develop consensus-based agreements/activities to inform Final SEIS/ROD.

BIL/IRA-Funded Conservation Programs

 BIL & IRA funding is intended to support voluntary water conservation, water use and system efficiency projects in ag/urban sectors.

WY-2023 Operations

- Powell/Mead balancing operations (9.0-9.5 MAF).
- Recovery of prior DROA release volumes (up to 620 KAF).

⁷⁵ Colorado River Solutions and Challenges: The Impact of Drought and Conservation at the Salton Sea

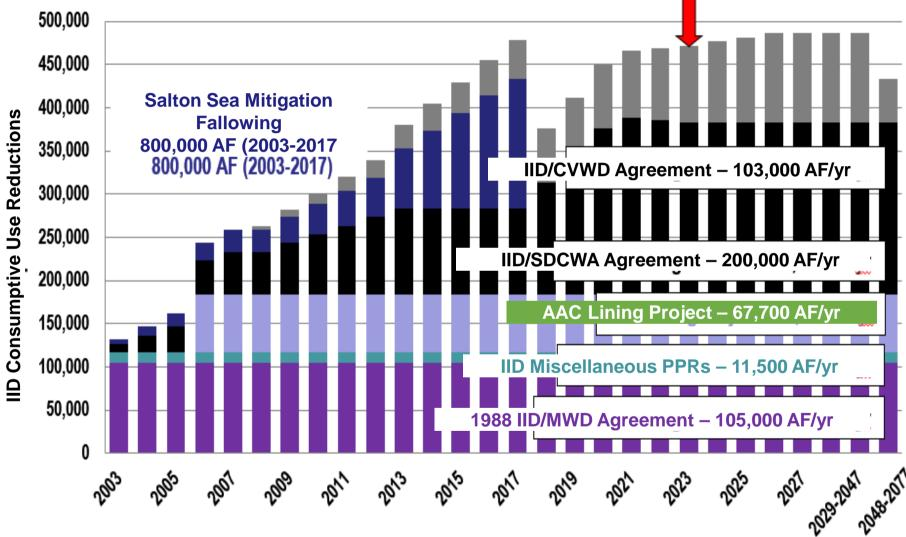
SWRCB 2023 Salton Sea Workshop

Tina Shields

PE Water Manager



The California Solution: QSA Water Conservation & Transfer Programs



QSA Conservation Programs

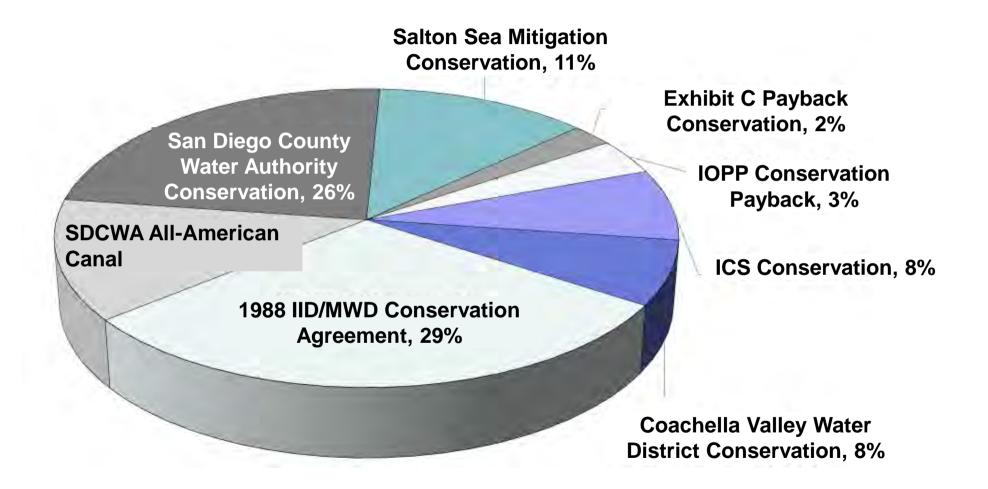
A suite of capital improvement infrastructure projects that conserve water and provide operational flexibility to support an on-farm efficiency conservation program. These conserve 105,000 AFY for MWD, 200,000 AFY for SDCWA and 103,000 AFY for CVWD, but reduce Salton Sea inflows.





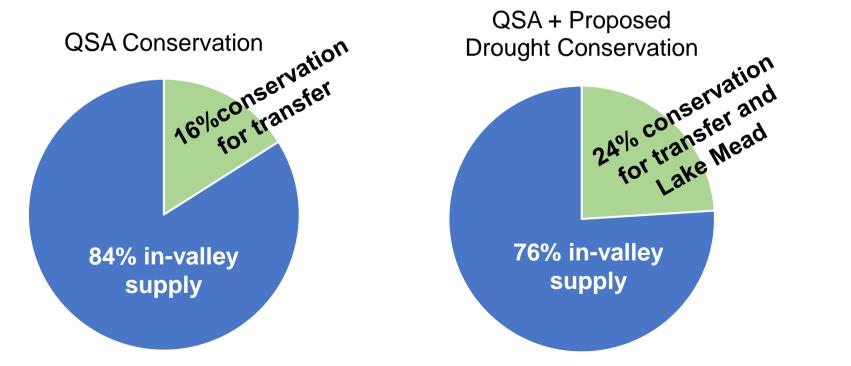


IID's QSA Water Conservation & Transfer Summary (2003-2022 Total = 7,250,852 acre-feet)



IID's Additional Conservation Proposal

- An additional 250,000 AFY of conservation through 2026, a more than 50 percent increase from 2022 conservation levels.
- IID's conservation was pre-conditioned, in part, on a state/federal commitment to address mitigation and funding of Salton Sea impacts related to accelerated playa exposure.



Salton Sea Management Commitment related to Conservation in the Lower Colorado River Basin



system conservation activities is expected to accelerate the exposure of lakebed and increase the salinity of the Salton Sea. State and federal agencies and local water agencies have estimated that up to 6,000 to 8,000 acres of lakebed may be exposed six to eight years sooner than had this reduction in water usage not occurred. Salinity concentrations are expected to increase by 6.2 to 9.0 parts per thousand by the year 2027. These increases in lakebed In 2022, USBR, CNRA, IID and CVWD authorized a letter of commitment providing \$250 million in federal funding and agency partnerships to accelerate implementation of the state's Salton Sea Management Program dust suppression and aquatic habitat projects.

Panel 1 Q&A

Panel 2: Habitat and Wildlife

Charles Land, Facilitator; California Department of Fish and Wildlife
Dan Orr - Audubon California
Paisley Ramstead - Torres Martinez Desert Cahuilla Indians
Razia Shafique-Sabir - Sonny Bono Salton Sea National Wildlife Refuge

Salton Sea Birds and Habitats



Daniel Orr, Andrea Jones, Frank Ruiz, Camila Bautista,

Keilani Bonis-Ericksen May 2023; Photo by Marcelle Shoop

Salton Sea: Importance to Birds

Pacific Flyway

Salton Sea – Important stopover and wintering ground for migrating birds

84



Wetland Habitat Loss

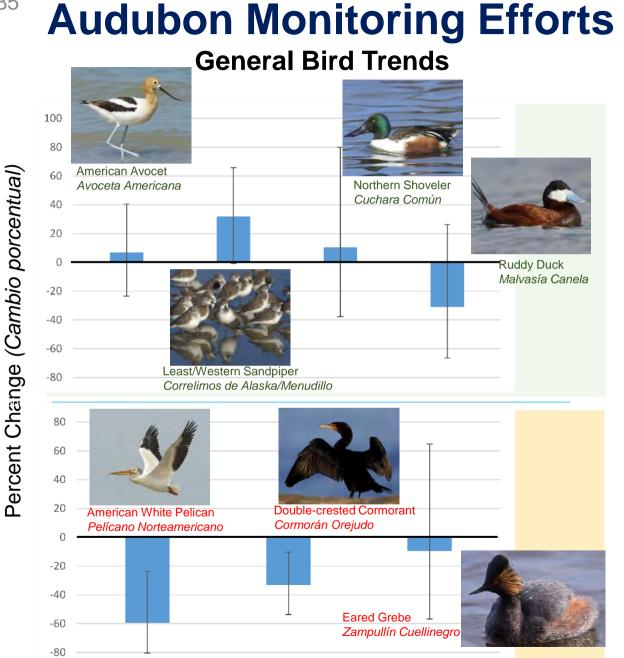
California has lost over 90% of wetlands



Saline Lakes System

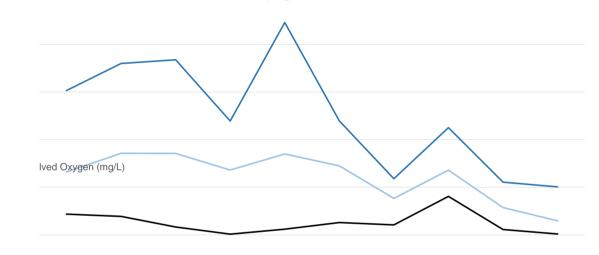


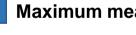
Great Backyard Bird Count;





Dissolved Oxygen Over Time





Maximum measured DO

Mean DO

Oxygen (mg/L)

Dissolved

Minimum measured DO

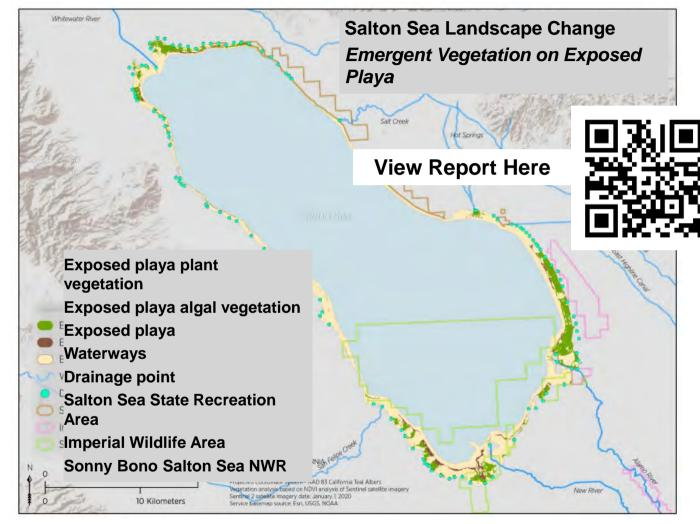
General trend of decreasing Dissolved Oxygen (Values below 3 are concerning, values below 1 are hypoxic)

Analyses of New Emerging Wetlands

Vegetation analyses quantified over 6,000 acres of emerging wetland habitat on exposed playa These can and should be leveraged for habitat restoration.







Habitat Restoration – Bombay Beach Wetland

Utilizing Audubon Vegetation analyses

Proof of concept – leveraging emerging wetlands for restoration

- Planning phase
- Enhance and stabilize existing wetlands





New Work Underway

Suitability Analysis for Public Access



Habitat Suitability Modeling



Jane Hemmerich/Audubon Photography Awards

Biofilm Study



Stefan Kathman/Audubon Photography Awards





Paisley Ramstead

TORRES MARTINEZ DESERT CAHUILLA INDIANS

Sonny Bono Salton Sea National Wildlife Refuge

Raza Shafique-Sabir

U.S. Fish and Wildlife Service Wildlife Biologist





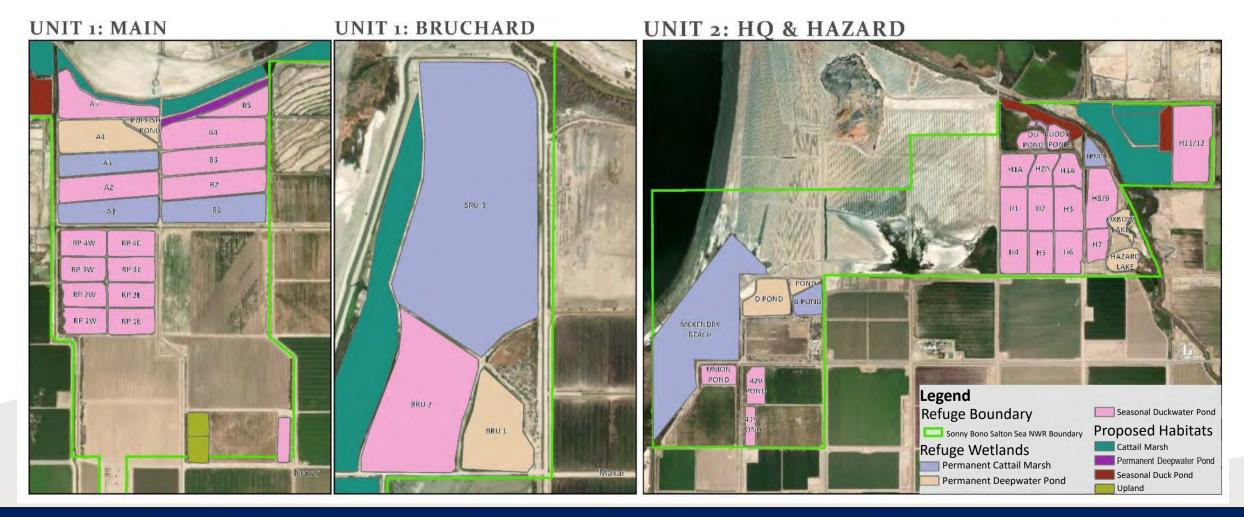
Refuge Establishment - Uplands

ESTABLISHED IN 1930 UNDER EXECUTIVE ORDER: CONSERVING 37,900 ACRES OF UPLAND, WETLAND, AND DEEP WATER HABITAT.

UNIT 1 **UNIT 2** 421 Field Schoneman Tract Middle Caltrans C Tract South 420 Field Caltrans North 461 Field North Johnson Flammang 419 Field South South Flammang Johnson Legend Refuge Fields Grass Field Flammang Willow Orchard Thumb **Refuge Boundary** Sonny Bono Salton Sea NWR Boundary

Refuge Establishment - Wetlands


ESTABLISHED IN 1930 UNDER EXECUTIVE ORDER: CONSERVING 37,900 ACRES OF UPLAND, WETLAND, AND DEEP-WATER HABITAT.



The Future

- Budgetary cuts leading to less funding for habitat management.
 - Cooperative farming.
 - Increased spill water use.
 - Shorter flooding periods.
- Aridification affecting the viability of waterbird habitats.
 - Convert deep water ponds to wetlands that have a lower evaporation rate and water demand.
 - Drought-tolerant year-round upland vegetation like Sudan grass or tall fescue.
- Possibility of serious heavy metal contamination despite the use of clean Colorado River water.
 - Use of cattails, surface scraping, and prescribed burns

Current Management Issues & Mitigation







Thank you

Razia Shafique-Sabir Razia_Shafique@fws.gov



Panel 2 Q&A

Monitoring Implementation Plan Overview








Ramona Swenson, ESA

May 16, 2023

Goals of MIP



- Identify and prioritize monitoring activities that will measure current and future conditions within the Salton Sea ecosystem.
- Establish milestones against which data gathered during long-term monitoring can be compared.
- Establish methods for measuring and reporting these metrics.
- Identify and prioritize filling of existing data gaps.
- Describe a framework to store, manage, and make monitoring data publicly available in a timely manner.





ALLEORNIA

NATURA

MIP Development Process



- Why What is purpose of this data? How can it inform management?
- What Type of metrics, prioritization
- Where Sampling locations, intensity
- When Timing, frequency, duration
- How Methods of sample collection and analysis
- Who Coordination and data sharing among partners

Water Boards Annual Salton Sea Workshop



CALIFORNIA

NATURAL

MIP- Resource Areas

- Hydrology and Water Quality
- Air Quality
- Geography (land cover)
- Biological Resources
- Socioeconomics
- Data Management





IFORNIA





MIP – Indicators (example)

INDICATOR			TIMING									PARTNER								
	Indicator	Metric	Priority	Method Frequency		cy Q1					Aqu	uatic			Terre	Terrestrial			aged eas	
Resource					Frequency		Q2	Q3	Q4	Salton Sea	Vearshore Sea	Rivers, Creeks	Drains	Shoreline, Playa	Netlands	Halophytic Scrub	Riparian, Uplands	Dust Control Areas	Implementing Partn	Implementing Partner
	Surface Water	Lake elevation	1	Gaging station	Continuous	-	-	-	-	X	-					-			0.0	USGS
Hydrology		Inflow-rivers and creeks	1	Gaging station	Continuous	-	-	-	-			x								USGS
		Inflow-direct drains	1	Pump rates, or field measurements	Monthly	000	000	000	000				X							IID/CVWD
	Groundwater	Groundwater elevation	1	Wells	Continuous	-	-	-	-					x				х	?	DWR, IID
	Stratification	Conductivity, DO, temperature	1	Sonde vertical profile; same profile as water quality	Monthly	00♦	00♦	00\$	00♦	x	?									Reclamation, DWR
		Conductivity, DO,	1	Sonde vertical profile in central Salton Sea	Monthly	000	000	000	000	х										
		temperature, pH, turbidity,	1	Sonde (handheld) in nearshore, rivers, drains	Quarterly	0	0	0	0		x	х	x							Reclamation, DWR
		Chl a	1	Sonde installed in impoundment	Continuous (or monthly)	-	-	-	-										х	
		TDS, TSS	2	Grab sample (water), lab analysis	Quarterly (or annually in winter)	•	0	0	0	х	x	х	x						х	Reclamation, DWR
10/	Surface Water and Sediments	Nutrients	1	Grab sample (water), lab analysis	Quarterly (or annually in winter)	•	0	0	0	х	x	х	x						х	Reclamation, DWR
Water Quality		Contaminants (pesticides, herbicides)	2	Grab sample (water and sediment), lab analysis	Quarterly (sediments annually in winter)	0				x	x	x	x					x	x	Reclamation, DWR
		Contaminants (metals such as arsenic, boron)	2	Grab sample (water), lab analysis	Quarterly (sediments annually in winter)	0				x	x			x					х	
		Harmful algal blooms	1	TBD (DNA probes)	Summer and early fall			0												
		Pathogens	3	Grab sample (water), lab analysis of pathogenic bacteria, viruses	To be determined					x	x									
Geography	Land Cover	Land cover, habitat types	1	Aerial imagery	Every three years (triennial)		0			х	x	х	x	x	x	x	x	x	х	DWR, Audubon
Geography	Playa	Playa extent	1	Aerial imagery	Annual									x				x		DWR
		Meteorology/climate	1	Fixed-site meteorological stations (temporary and permanent)	Continuous	-	-	-	-									x		IID, Torres Martinez. SCAQMD, ICAPCD
Air Quality		PM ₁₀ concentrations	1	Fixed-site air monitoring stations (temporary and permanent, nonregulatory)	Continuous	-	-	-	-					x				x		IID, Torres Martinez, SCAQMD, ICAPCD
		PM _{2.5} concentrations	2	Fixed-site air monitoring stations (temporary and permanent, nonregulatory)	Continuous									x						IID, Torres Martinez, SCAQMD, ICAPCD
		PM ₁₀ constituent analysis	3	Focused study	To be determined															TBD
		Hydrogen sulfide (H ₂ S) concentrations	2	Fixed-site air monitoring stations	Continuous	-	-	-	-					x				x		SCAQMD
Biological	Birds	Waterbirds at sea	1	General waterbird shoreline survey (19 survey areas)	Five times annually (late winter: January– February; spring: March–May; breeding: February–October; early fall: July–August; early winter: November–December)	000	♦ 0 ♦	♦ 00	00\$	x				x						CDFW, USFWS, Audubon, OBO, Point Blue
Resources		Piscivorous birds	1	Aerial survey (26 aerial survey transect points and four aerial survey zones)	Five times annually (late winter: January– February; spring: March–May; breeding: February–October; early fall: September– November; early winter: December–January)	000	♦ 0 ♦	00\$	00\$	x				x	x					CDFW





MIP and MAMP comparison

MIP

- Regional monitoring plan for Salton Sea ecosystem
- Measure status and trends
 of resources
- Describe activities to measure conditions of water, air quality, land cover, biological resources, and socioeconomics
- Provides a framework for future project-scale monitoring plans

Project Monitoring Plan

- Project-level monitoring plan for individual project
- Measure performance and progress toward project objectives
- Guide management
 and operations of the
 project



Next Steps

- Developing Annual Workplan
- Surveyed partner entities about monitoring anticipated in 2023-24



Members

- Volunteers with certain scientific expertise.
- Were either on the committee in the past or were nominated for the position.
- No SSMP team member, consultant or their agencies are on the committee
- Charter includes process for nominating members to meet SSMP science needs

Member Meetings

- SSMP requests reviews as needed during Member Meetings
- Public meetings to commence reviews and share information
- Working sessions scheduled as needed

Water Boards Annual Salton Sea Workshop

SSMP Science Committee

2022 Science Committee Members

- Carol Roberts, USFWS (Chair)
- Tom Anderson, USFWS
- Blake Barabee, Point Blue Conservation
- Tim Bradley, PhD, UC Irvine
- Mike Chotkowski, PHD, USGS
- Courtney Conway, PhD, USGS
- Susan de la Cruz, PhD, USGS
- Paolo D'Odorico, PhD, UC Berkeley
- Amato Evan, PhD, UCSD Scripps Inst. Oceanography
- Andrea Jones, Audubon California

- Kurt Leuschner, College of the Desert
- Robert McKernan, Oasis Bird Observatory
- Geoff Schladow, PhD, ME, UC Davis
- Ryan Sinclair, PhD, MPH, Loma Linda Univ.
- Isa Woo, PhD, USGS

No longer on Committee

- Marilyn Fogel, PhD, UC Riverside
- Kathy Molina, LA County Natural History Museum (ret.)







Thank you for attending



