## Appendix M

Water Supply/Water Rights

December 2018 Volume II

Upstream of Iron Gate Dam, the mainstem Klamath River is controlled by several dams operated by PacifiCorp for hydropower generation. Downstream from Iron Gate Dam, the mainstem Klamath River flows freely for approximately 190 miles through Siskiyou, Humboldt, and Del Norte Counties to the Pacific Ocean. A query on California's Electronic Water Rights Information Management System (eWRIMS) provided six water rights listings upstream of Iron Gate Dam and 42 water right listings downstream from Iron Gate Dam with the Klamath River or a California Lower Klamath Project reservoir (i.e. Iron Gate, Copco No 1, and Copco No. 2 Reservoirs) as the water source. Four water right listings have Fall Creek as their water source. This appendix contains the query results and maps displaying the locations.

Table M-1. Water Rights on Klamath River: Upstream from Iron Gate Dam.

| Application ID | Source           | County     | Direct<br>Diversion<br>Amount | Diversion<br>Units          | Diversion<br>Status | Water<br>Right<br>Type         | Water<br>Right<br>Status | Entity Type | Holder<br>Name | Additional<br>Information   |
|----------------|------------------|------------|-------------------------------|-----------------------------|---------------------|--------------------------------|--------------------------|-------------|----------------|---|
| Downstream     | from Oreg        | on-Califor | nia State Lin                 | е                           |                     |                                |                          |             |                |   |
| S015377        | Klamath<br>River | Siskiyou   | 10                            | Cubic<br>Feet per<br>Second | Active              | Statement<br>of Div and<br>Use | Claimed                  | Corporation | PacifiCorp     | 2,200 acre-feet per<br>year to irrigate 43 acres<br>and stock watering<br>between April and<br>October.   |
| S015737        | Klamath<br>River | Siskiyou   | 0                             | Gallons<br>per Day          | Active              | Statement<br>of Div and<br>Use | Claimed                  | Corporation | PacifiCorp     | 2,700 acre-feet per<br>year to irrigate 58.3<br>acres and stock<br>watering between April<br>and October.   |
| S015378        | Klamath<br>River | Siskiyou   | 5                             | Cubic<br>Feet per<br>Second | Active              | Statement<br>of Div and<br>Use | Claimed                  | Corporation | PacifiCorp     | 575 acre-feet per year to irrigate 8 acres and stock watering between April and October.  |
| Copco Lake     |                  |            |                               |                             |                     |                                |                          |             |                |   |
| S015375        | Copco<br>Lake    | Siskiyou   | 3200                          | Cubic<br>Feet per<br>Second | Active              | Statement<br>of Div and<br>Use | Claimed                  | Corporation | PacifiCorp     | Average diversion of approximately 1,400 to 1,900 cfs per month for hydropower and impoundment at Copco 1 Powerhouse, nonconsumptive use and Copco Lake. In conjunction with S015364. |

| Application ID | Source        | County   | Direct<br>Diversion<br>Amount | Diversion<br>Units          | Diversion<br>Status | Water<br>Right<br>Type         | Water<br>Right<br>Status | Entity Type | Holder<br>Name | Additional<br>Information   |
|----------------|---------------|----------|-------------------------------|-----------------------------|---------------------|--------------------------------|--------------------------|-------------|----------------|---|
| S015374        | Copco<br>Lake | Siskiyou | 3200                          | Cubic<br>Feet per<br>Second | Active              | Statement<br>of Div and<br>Use | Claimed                  | Corporation | PacifiCorp     | Water is stored in Copco Lake. Average use approximately 1,000 to 1,200 cfs per month for impoundment of water and generation of electric power, nonconsumptive use. FERC license #2082. In conjunction with S013375. |
| S015376        | Copco<br>Lake | Siskiyou | 3200                          | Cubic<br>Feet per<br>Second | Active              | Statement<br>of Div and<br>Use | Claimed                  | Corporation | PacifiCorp     | Average diversion of approximately 1,300 to 1,900 cfs per month for hydropower and impoundment at Copco 2 Powerhouse and Copco Lake.  |

Source: California Electronic Water Rights Information Management System (eWRIMS) (State Water Board 2017) Notes:

Active Claims (Claimed): Riparian and pre-1914 appropriative rights predate the Water Commission Act that established the water rights permitting system, and the precursor to the State Water Board. Riparian rights exist due to ownership of parcels abutting a watercourse. Entities that hold either of these rights are not required to obtain a permit from the State Water Board.

<sup>&</sup>lt;sup>1</sup> Status Definitions:

<sup>&</sup>lt;sup>2</sup> cfs = cubic feet per second, gpm = gallons per minute, gpd = gallons per day

 Table M-2.
 Water Rights on Klamath River: Downstream from Iron Gate Dam.

| Application ID | Source           | County   | Direct<br>Diversion<br>Amount | Diversion<br>Units          | Diversion<br>Status | Water<br>Right<br>Type | Water<br>Right<br>Status | Entity Type                         | Holder<br>Name | Additional<br>Information  |
|----------------|------------------|----------|-------------------------------|-----------------------------|---------------------|------------------------|--------------------------|-------------------------------------|----------------|--|
| Downstream     | from Iron (      | Gate Dam | •                             |                             |                     | <u> </u>               | 1                        |                                     |                |  |
| A017527        | Klamath<br>River | Siskiyou | 3300                          | Cubic<br>Feet per<br>Second | Active              | Approp.                | Licensed                 | Government<br>(State/<br>Municipal) | PacifiCorp     | 1,800 cfs for power generation, 50 cfs for fish propagation facilities, 3,300 cfs to refill regulatory storage space in Iron Gate Reservoir. Direct diversion amount not to exceed 3,300 cfs. Permit for January 1— December 31. Other previsions include maximum diversion not to exceed 120,000 acre-feet in a water year, maximum flow rate not to exceed 300 cfs May 16—September 15, and not to exceed 100 cfs September 16—May 15. |
| A016958        | Klamath<br>River | Siskiyou | 0                             | Acre-feet<br>per Year       | Active              | Approp.                | State Filing             | Government<br>(State/<br>Municipal) | SWRCB          | Diversion storage<br>amount 60,000<br>acre-feet  |

| Application ID | Source           | County   | Direct<br>Diversion<br>Amount | Diversion<br>Units          | Diversion<br>Status | Water<br>Right<br>Type         | Water<br>Right<br>Status | Entity Type                         | Holder<br>Name                                       | Additional<br>Information   |
|----------------|------------------|----------|-------------------------------|-----------------------------|---------------------|--------------------------------|--------------------------|-------------------------------------|--|---|
| A016957        | Klamath<br>River | Siskiyou | 0                             | Gallons<br>per Day          | Active              | Approp.                        | State Filing             | Government<br>(State/<br>Municipal) | SWRCB  | Diversion storage<br>amount 60,000<br>acre-feet   |
| S012968        | Klamath<br>River | Siskiyou | 48                            | Cubic<br>Feet per<br>Second | Active              | Statement<br>of Div and<br>Use | Claimed                  | Corporation                         | PacifiCorp   | Direct diversion<br>amount 48 cfs   |
| A019478        | Klamath<br>River | Siskiyou | 0.1                           | Cubic<br>Feet per<br>Second | Active              | Approp.                        | Licensed                 | Government<br>(State/<br>Municipal) | Klamath River Country Estates Owners Association Inc | Direct diversion<br>amount 0.1 cfs,<br>May 1–October 31<br>for irrigation of 8<br>acres. Can<br>increase diversion<br>rate, but must not<br>interfere with other<br>vested water rights<br>or go over flow<br>allowance in a 30-<br>day period. |
| S016524        | Klamath<br>River | Siskiyou | 126.8                         | Acre-feet<br>per Year       | Active              | Statement of Div and Use       | Claimed                  | Corporation                         | R- Ranch<br>POA                                      | Direct diversion<br>amount 126.8 acre-<br>feet per year   |

| Application ID | Source           | County   | Direct<br>Diversion<br>Amount | Diversion<br>Units          | Diversion<br>Status | Water<br>Right<br>Type         | Water<br>Right<br>Status | Entity Type | Holder<br>Name   | Additional<br>Information  |
|----------------|------------------|----------|-------------------------------|-----------------------------|---------------------|--------------------------------|--------------------------|-------------|--|--|
| S000708        | Klamath<br>River | Siskiyou | 0                             | Gallons<br>per Day          | Active              | Statement<br>of Div and<br>Use | Claimed                  | Corporation | Klamath<br>River<br>Country<br>Estates<br>Owners<br>Association<br>Inc | Irrigation of 8 acres. The Statement of Water Diversion and Use includes use during May 1–October 31; maximum flow rate of 25 gallons per minute (gpm) but flow volume used per month changes. There is an approximate total use of 1.6 million gallons annually |
| D031134R       | Klamath<br>River | Siskiyou | 4500                          | Gallons<br>per Day          | Active              | Registrati<br>on<br>Domestic   | Registered               | Individual  | -  | Direct diversion<br>amount shall not<br>exceed 4,500<br>gallons per day<br>(gpd) during<br>January 1—<br>December 31 for<br>domestic use. Max<br>diversion not to<br>exceed 5 acre-feet<br>per year.   |
| S011340        | Klamath<br>River | Siskiyou | 9000                          | Gallons<br>per Day          | Inactive            | Statement<br>of Div and<br>Use | Inactive                 | -           | -  | Direct diversion<br>amount 9,000 gpd,<br>no name of file<br>since 2007.  |
| S023523        | Klamath<br>River | Siskiyou | 2.67                          | Cubic<br>Feet per<br>Second | Active              | Statement of Div and Use       | Claimed                  | Individual  | -  | -  |

| Application ID | Source           | County    | Direct<br>Diversion<br>Amount | Diversion<br>Units          | Diversion<br>Status | Water<br>Right<br>Type         | Water<br>Right<br>Status | Entity Type | Holder<br>Name          | Additional<br>Information   |
|----------------|------------------|-----------|-------------------------------|-----------------------------|---------------------|--------------------------------|--------------------------|-------------|-------------------------|---|
| S017637        | Klamath<br>River | Siskiyou  | 2.673                         | Cubic<br>Feet per<br>Second | Inactive            | Statement<br>of Div and<br>Use | Inactive                 | Individual  | -                       | -   |
| S021731        | Klamath<br>River | Siskiyou  | 0.11                          | Cubic<br>Feet per<br>Second | Active              | Statement<br>of Div and<br>Use | Claimed                  | Individual  | -                       | -   |
| S001040        | Klamath<br>River | Siskiyou  | 8.91                          | Cubic<br>Feet per<br>Second | Inactive            | Statement<br>of Div and<br>Use | Inactive                 | Individual  | -                       | Direct diversion amount 8.9 cfs   |
| S009616        | Klamath<br>River | Siskiyou  | 1.1                           | Cubic<br>Feet per<br>Second | Inactive            | Statement<br>of Div and<br>Use | Inactive                 | Corporation | E M<br>ROSTON<br>& SONS | Direct diversion amount 1.1 cfs   |
| S009617        | Klamath<br>River | Siskiyou  | 3.56                          | Cubic<br>Feet per<br>Second | Inactive            | Statement<br>of Div and<br>Use | Inactive                 | Corporation | E M<br>ROSTON<br>& SONS | Direct diversion<br>amount 3.56 cfs, no<br>updated address<br>on file, status is<br>inactive. |
| Downstream     | from Cotto       | nwood Cre | ek                            |                             |                     |                                |                          |             |                         |   |
| S009618        | Klamath<br>River | Siskiyou  | 0.45                          | Cubic<br>Feet per<br>Second | Inactive            | Statement<br>of Div and<br>Use | Inactive                 | Corporation | E M<br>ROSTON<br>& SONS | Direct diversion<br>amount 0.45 cfs, no<br>updated address<br>on file, status is<br>inactive. |
| S022031        | Klamath<br>River | Siskiyou  | 0.38                          | Cubic<br>Feet per<br>Second | Active              | Statement<br>of Div and<br>Use | Claimed                  | Individual  | -                       | -   |
| S013204        | Klamath<br>River | Siskiyou  | 0.134                         | Cubic<br>Feet per<br>Second | Inactive            | Statement<br>of Div and<br>Use | Inactive                 | Individual  | -                       | Direct diversion amount 0.134 cfs   |
| S014586        | Klamath<br>River | Siskiyou  | 0.11                          | Cubic<br>Feet per<br>Second | Active              | Statement<br>of Div and<br>Use | Claimed                  | Individual  | -                       | Direct diversion<br>amount 0.11 cfs,<br>Diversion 1.4 acre-<br>feet                           |

| Application ID | Source           | County   | Direct<br>Diversion<br>Amount | Diversion<br>Units          | Diversion<br>Status | Water<br>Right<br>Type         | Water<br>Right<br>Status | Entity Type | Holder<br>Name             | Additional<br>Information   |
|----------------|------------------|----------|-------------------------------|-----------------------------|---------------------|--------------------------------|--------------------------|-------------|----------------------------|---|
| S014788        | Klamath<br>River | Siskiyou | 1.1                           | Cubic<br>Feet per<br>Second | Active              | Statement<br>of Div and<br>Use | Claimed                  | Individual  | -                          | Direct diversion<br>amount 1.1 cfs,<br>Diversion 1,000<br>acre-feet         |
| S021741        | Klamath<br>River | Siskiyou | 0                             | Cubic<br>Feet per<br>Second | Active              | Statement<br>of Div and<br>Use | Claimed                  | Individual  | -                          | -   |
| S021740        | Klamath<br>River | Siskiyou | 0                             | Cubic<br>Feet per<br>Second | Active              | Statement<br>of Div and<br>Use | Claimed                  | Individual  | -                          | -   |
| S016753        | Klamath<br>River | Siskiyou | 0                             | Acre-feet<br>per Year       | Active              | Statement<br>of Div and<br>Use | Claimed                  | Individual  | -                          | Direct diversion<br>amount 0 acre-<br>feet/yr                               |
| S025997        | Klamath<br>River | Siskiyou |                               |                             | Active              | Statement<br>of Div and<br>Use | Claimed                  | Individual  | -                          | -   |
| S020130        | Klamath<br>River | Siskiyou | 0                             | Cubic<br>Feet per<br>Second | Active              | Statement<br>of Div and<br>Use | Claimed                  | Individual  | -                          | -   |
| S013405        | Klamath<br>River | Siskiyou | 14400                         | Gallons<br>per Day          | Inactive            | Statement<br>of Div and<br>Use | Inactive                 | Corporation | The Rea<br>Family<br>Trust | Direct diversion amount 14,400 gpd  |
| S010021        | Klamath<br>River | Siskiyou | 100                           | Gallons<br>per Day          | Active              | Statement<br>of Div and<br>Use | Claimed                  | Individual  | -                          | Direct diversion<br>amount 100 gpd for<br>irrigation and stock<br>watering. |
| S013406        | Klamath<br>River | Siskiyou | 7200                          | Gallons<br>per Day          | Active              | Statement<br>of Div and<br>Use | Claimed                  | Individual  | -                          | Direct diversion amount 7,200 gpd   |
| D032742        | Klamath<br>River | Siskiyou |                               |                             | Active              | Registrati<br>on<br>Domestic   | Pending                  | Individual  | -                          | -   |

| Application ID | Source           | County   | Direct<br>Diversion<br>Amount | Diversion<br>Units          | Diversion<br>Status | Water<br>Right<br>Type         | Water<br>Right<br>Status | Entity Type                         | Holder<br>Name | Additional<br>Information  |
|----------------|------------------|----------|-------------------------------|-----------------------------|---------------------|--------------------------------|--------------------------|-------------------------------------|----------------|--|
| S025885        | Klamath<br>River | Siskiyou | 14                            | Gallons<br>per Minute       | Active              | Statement of Div and Use       | Claimed                  | Individual                          | -              | -  |
| S014172        | Klamath<br>River | Siskiyou | 0.33                          | Cubic<br>Feet per<br>Second | Active              | Statement<br>of Div and<br>Use | Claimed                  | Individual                          | 1              | Direct diversion<br>amount 0.33 cfs,<br>Diversion 30 acre-<br>feet |
| A017036        | Klamath<br>River | Siskiyou | 0                             | Gallons<br>per Day          | Active              | Approp.                        | State Filing             | Government<br>(State/Munic<br>ipal) | SWRCB          | Diversion storage<br>amount 1,850,000<br>acre-feet                 |
| A017035        | Klamath<br>River | Siskiyou | 0                             | Gallons<br>per Day          | Active              | Approp.                        | State Filing             | Government<br>(State/Munic<br>ipal) | SWRCB          | Diversion storage<br>amount 1,850,000<br>acre-feet                 |
| Downstream     | from Seiac       | l Valley |                               |                             |                     |                                |                          |                                     |                |  |
| S023407        | Klamath<br>River | Siskiyou | 0.004                         | Cubic<br>Feet per<br>Second | Inactive            | Statement of Div and Use       | Inactive                 | Individual                          | -              | -  |
| A017034        | Klamath<br>River | Siskiyou | 0                             | Gallons<br>per Day          | Active              | Approp.                        | State Filing             | Government<br>(State/<br>Municipal) | SWRCB          | Diversion storage<br>amount 1,850,000<br>acre-feet                 |
| A017033        | Klamath<br>River | Siskiyou | 0                             | Gallons<br>per Day          | Active              | Approp.                        | State Filing             | Government<br>(State/<br>Municipal) | SWRCB          | Diversion storage<br>amount 4,120,000<br>acre-feet                 |

| Application ID | Source           | County   | Direct<br>Diversion<br>Amount | Diversion<br>Units          | Diversion<br>Status | Water<br>Right<br>Type | Water<br>Right<br>Status | Entity Type                         | Holder<br>Name | Additional<br>Information   |
|----------------|------------------|----------|-------------------------------|-----------------------------|---------------------|------------------------|--------------------------|-------------------------------------|----------------|---|
| A021640        | Klamath<br>River | Humboldt | 0.13                          | Cubic<br>Feet per<br>Second | Active              | Approp.                | Licensed                 | Individual                          | -              | Direct diversion<br>amount 0.13 cfs,<br>max 0.15 cfs as<br>long as not to<br>exceed 7.8 acre-<br>feet in 30 days.<br>Maximum amount<br>allowed in a year<br>39 acre-feet. Use<br>is for irrigation<br>purposes for 19<br>acres; use May 1–<br>December 1. |
| A017032        | Klamath<br>River | Humboldt | 0                             | Gallons<br>per Day          | Active              | Approp.                | State Filing             | Government<br>(State/<br>Municipal) | SWRCB          | Diversion storage<br>amount 5,480,000<br>acre-feet  |
| A017031        | Klamath<br>River | Humboldt | 0                             | Gallons<br>per Day          | Active              | Approp.                | State Filing             | Government<br>(State/<br>Municipal) | SWRCB          | Diversion storage<br>amount 5,480,000<br>acre-feet  |
| A017038        | Klamath<br>River | Humboldt | 0                             | Gallons<br>per Day          | Active              | Approp.                | State Filing             | Government<br>(State/<br>Municipal) | SWRCB          | Diversion storage<br>amount 1,940,000<br>acre-feet  |
| A017037        | Klamath<br>River | Humboldt | 0                             | Gallons<br>per Day          | Active              | Approp.                | State Filing             | Government<br>(State/<br>Municipal) | SWRCB          | Diversion storage<br>amount 1,940,000<br>acre-feet  |

| Application ID | Source           | County    | Direct<br>Diversion<br>Amount | Diversion<br>Units          | Diversion<br>Status | Water<br>Right<br>Type | Water<br>Right<br>Status | Entity Type                         | Holder<br>Name                        | Additional<br>Information   |
|----------------|------------------|-----------|-------------------------------|-----------------------------|---------------------|------------------------|--------------------------|-------------------------------------|---------------------------------------|---|
| A023121        | Klamath<br>River | Del Norte | 0.5                           | Cubic<br>Feet per<br>Second | Active              | Approp.                | Permitted                | Government<br>(State/<br>Municipal) | Klamath<br>Comm.<br>Services<br>Dist. | Direct diversion<br>amount 0.5 cfs,<br>Diversion 210 acre-<br>feet per year |

Source: California Electronic Water Rights Information Management System (eWRIMS) (State Water Board 2017)

**Active Claims (Claimed):** Riparian and pre-1914 appropriative rights predate the Water Commission Act that established the water rights permitting system, and the precursor to the State Water Board. Riparian rights exist due to ownership of parcels abutting a watercourse. Entities that hold either of these rights are not required to obtain a permit from the State Water Board.

**Inactive:** Claimed riparian or pre-1914 right that are currently unexercised.

Licensed: A license indicates that the conditions of development of the project is complete and diversion and use has occurred, as contemplated under the permit.

Permitted: A permit is an authorization that allows for the development of a project to divert and use water with due diligence, under permitted conditions.

**Registered:** Entities can register to divert and use a small amount of water from a stream for domestic purposes or the use of a small amount of water for livestock. In such cases, the use is registered with the State Water Board and must follow conditions set by the CDFW to protect fish and wildlife.

**State filing:** State filing applications are made by the State Water Board in trust for the people of California, in order to preserve water for future use and development consistent with a coordinated plan such as the State's Water Plan or a County General Plan. If "assignment" of the state filing application is requested and approved, an applicant to develop a water right may use the water right priority of the state filing, allowing the new project to be senior to certain existing diverters.

<sup>&</sup>lt;sup>1</sup> Status Definitions:

 $<sup>^{2}</sup>$  cfs = cubic feet per second, gpm = gallons per minute, gpd = gallons per day

Table M-3. Water Rights on Fall Creek.

| Application ID | Source        | County   | Direct<br>Diversion<br>Amount | Diversion<br>Units    | Diversion<br>Status | Water<br>Right<br>Type         | Water<br>Right<br>Status | Entity Type                         | Holder<br>Name                      | Additional<br>Information |
|----------------|---------------|----------|-------------------------------|-----------------------|---------------------|--------------------------------|--------------------------|-------------------------------------|-------------------------------------|---------------------------|
| S015373        | Fall<br>Creek | Siskiyou | -                             | -                     | Active              | Statement of Div and Use       | Claimed                  | Corporation                         | PacifiCorp                          | Hydropower generation     |
| S015372        | Fall<br>Creek | Siskiyou | -                             | -                     | Active              | Statement<br>of Div and<br>Use | Claimed                  | Corporation                         | PacifiCorp                          | Hydropower generation     |
| A022551        | Fall<br>Creek | Siskiyou | 6,300                         | Acre-feet<br>per year | Active              | Approp.                        | Permitted                | Government<br>(State/Munici<br>pal) | City of<br>Yreka                    | Municipal water supply    |
| A025896        | Fall<br>Creek | Siskiyou | 5,465                         | Acre-feet<br>per year | Active              | Approp.                        | Licensed                 | Government<br>(State/Munici<br>pal) | CA Dept. of<br>Fish and<br>Wildlife | Fish<br>propagation       |

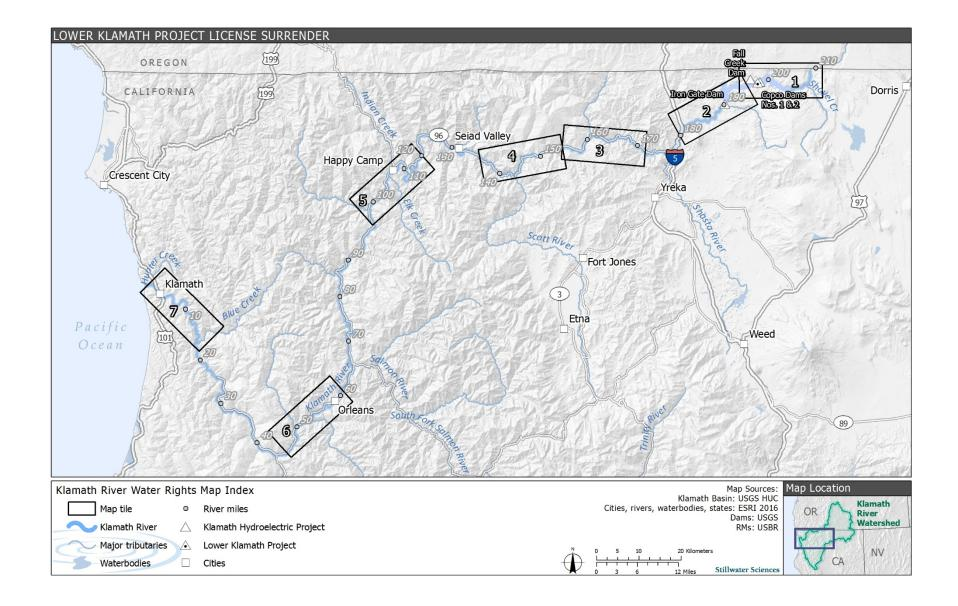
Source: California Electronic Water Rights Information Management System (eWRIMS) (State Water Board 2017) Notes:

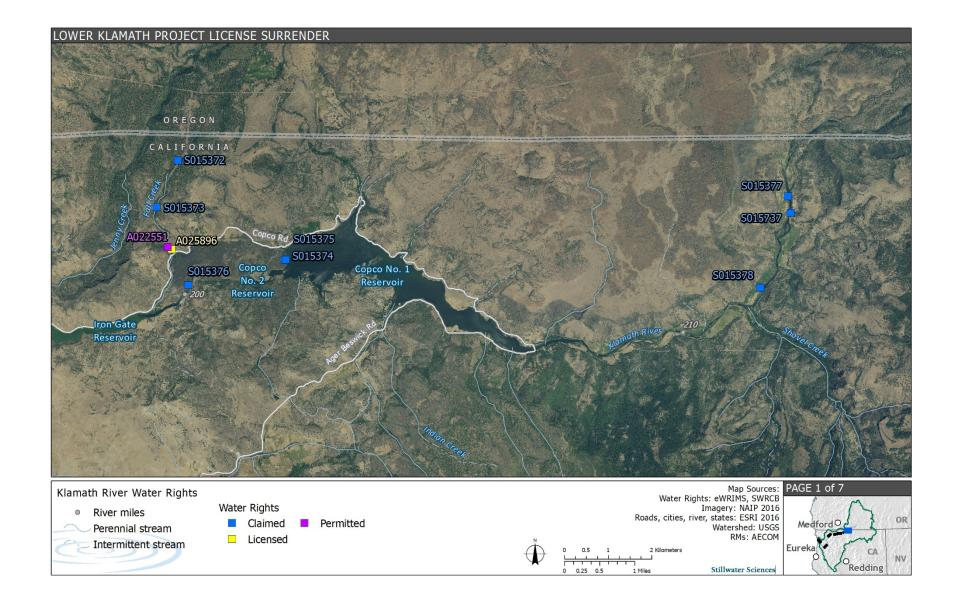
Active Claims (Claimed): Riparian and pre-1914 appropriative rights predate the Water Commission Act that established the water rights permitting system, and the precursor to the State Water Board. Riparian rights exist due to ownership of parcels abutting a watercourse. Entities that hold either of these rights are not required to obtain a permit from the State Water Board.

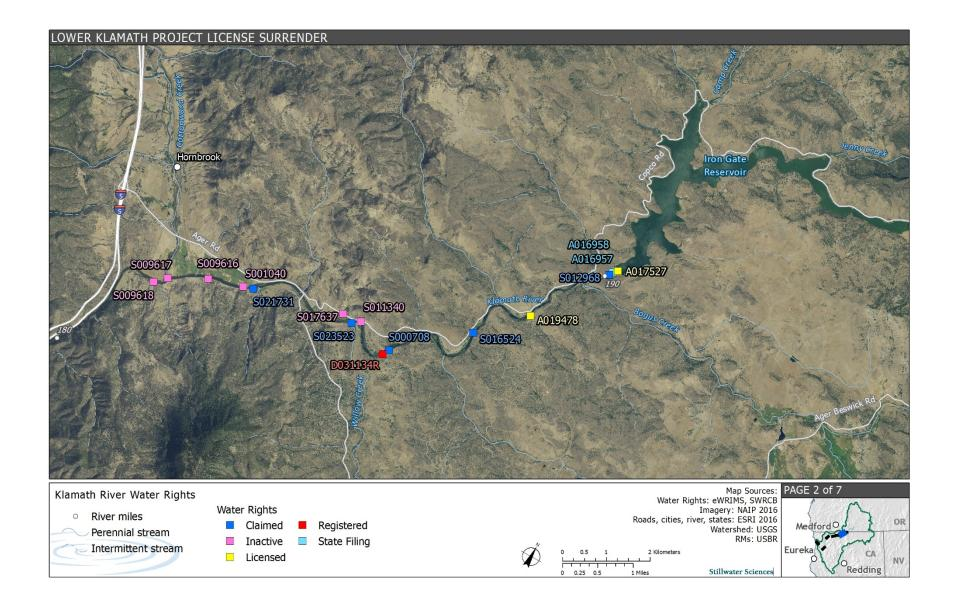
**Licensed:** A license indicates that the conditions of development of the project is complete and diversion and use has occurred, as contemplated under the permit.

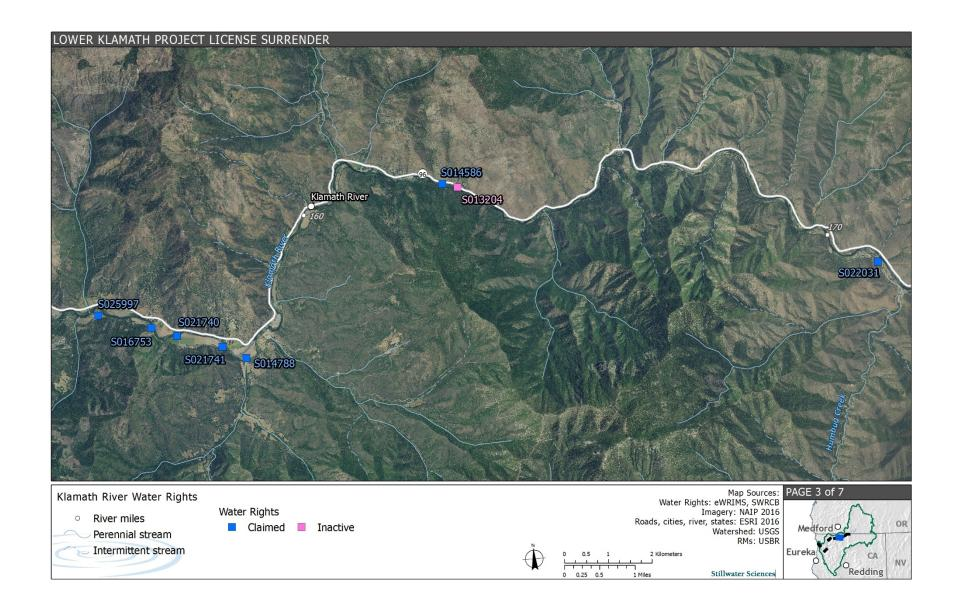
Permitted: A permit is an authorization that allows for the development of a project to divert and use water with due diligence, under permitted conditions.

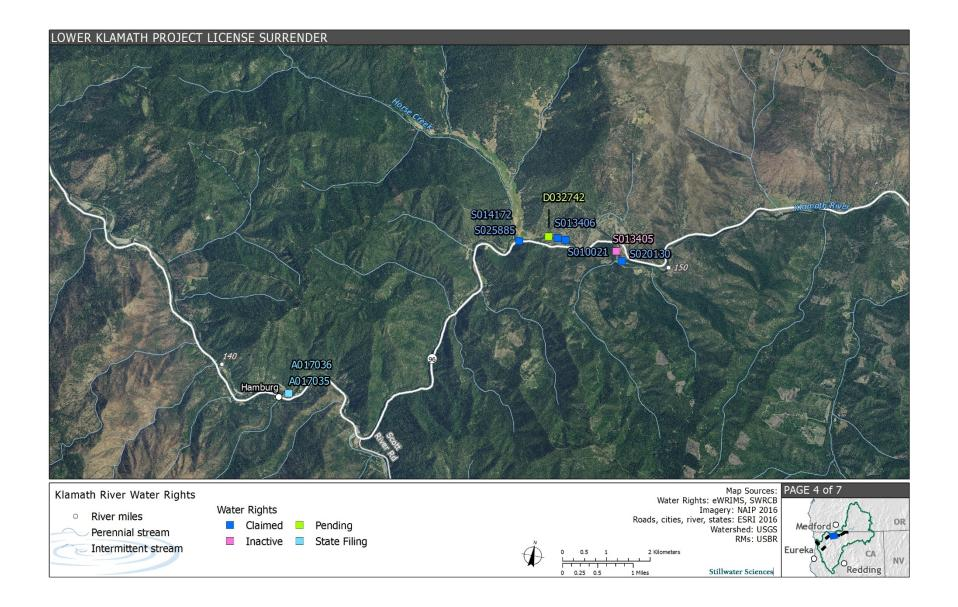
<sup>&</sup>lt;sup>1</sup> Status Definitions:

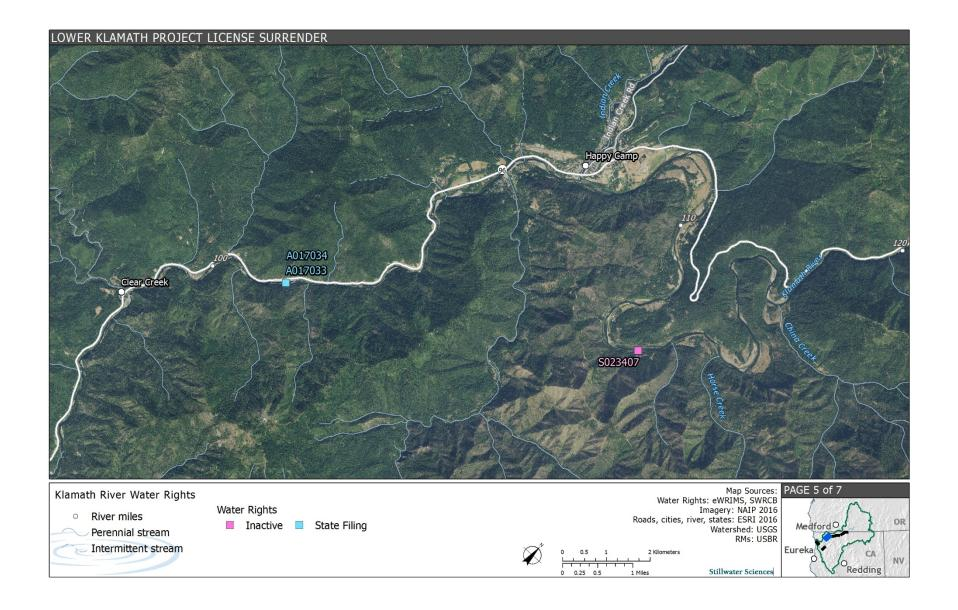


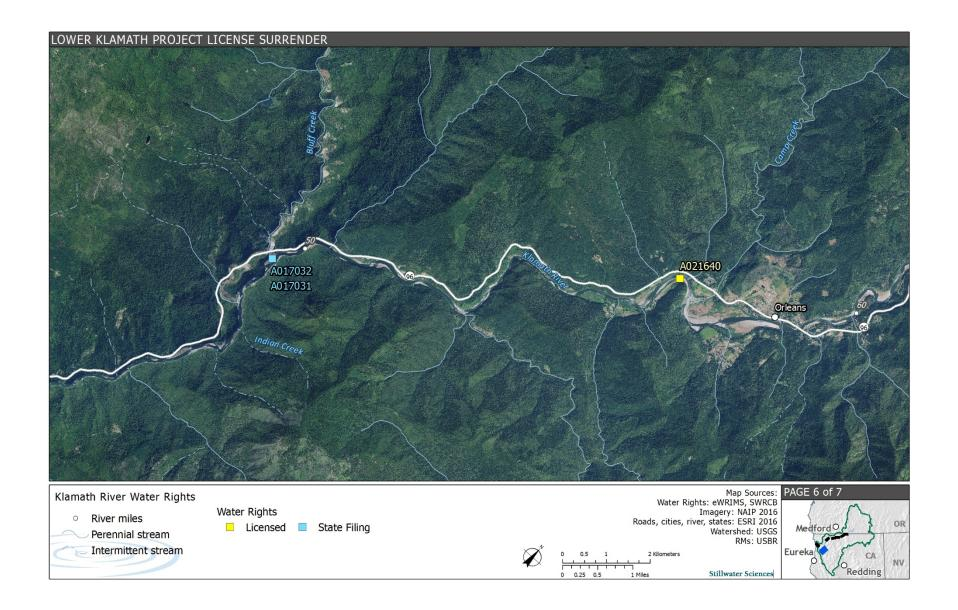


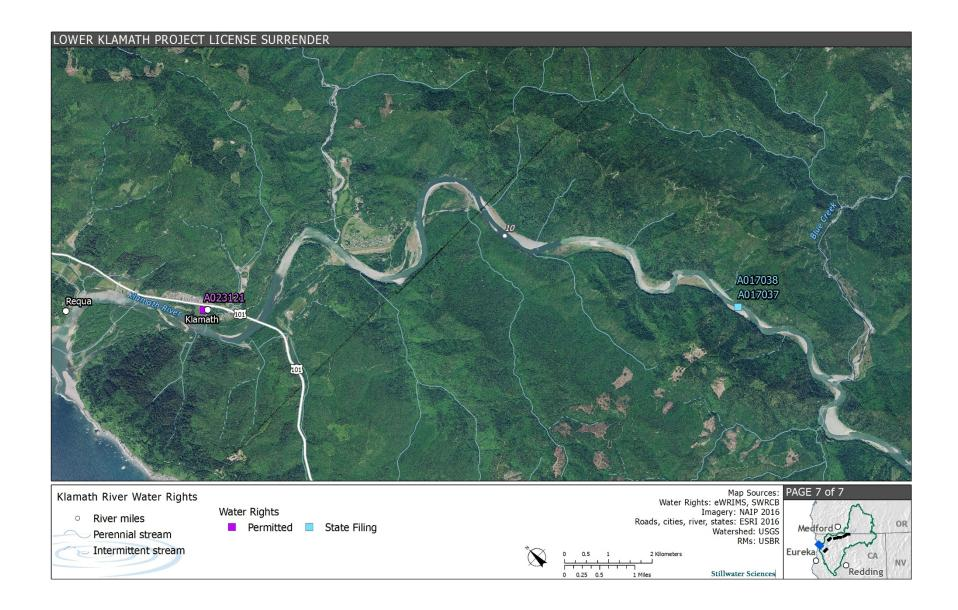












## M.1 References

State Water Board (State Water Resource Control Board). 2017. California Electronic Water Rights Information Management System. Accessed at http://www.swrcb.ca.gov/ewrims/. [Accessed October 24, 2017].